STATE OF NEW MEXICO ENERGY, MINERALS AND NATURAL RESOURCES DEPARTMENT OIL CONSERVATION DIVISION

APPLICATION OF WHIPTAIL MIDSTREAM LLC FOR HEARING ON REMEDIATION AND CLOSURE PLAN, RIO ARRIBA COUNTY, NEW MEXICO

Case No. 22782

MOTION FOR SUMMARY JUDGMENT AND CLOSURE

Whiptail Midstream LLC, ("Whiptail"), through its undersigned attorneys, moves the New Mexico Oil Conservation Division ("Division" or "OCD") to issue an order in the above-referenced case that provides Whiptail final closure in Incident ID No. nAPP2125652492/Action ID No. 61609 as a matter of law under NMAC Title 19, Chapter 15, Part 29 ("Motion for Summary Judgment" or "Motion"). Whiptail respectfully submits that its actions and efforts in addressing the specific facts and circumstances of this case satisfy the Division's rules justifying the issue of a final order closing the incident and returning the status of the Whiptail's facility to full compliance. In support of its Motion, Whiptail provides the following:

I. Factual and Procedural Background:

- 1. Whiptail discovered a release of produced water on Friday, September 10, 2021, at the MC COM #160, a midstream transfer site located in Section 35, Township 24 North, Range 7 West, Rio Arriba County, New Mexico. The release consisted of a volume of approximately 210 bbls of produced water released into the lined containment area, classifying it as a major release.
- 2. On the same day as its discovery, Whiptail reported the release to the Division by phone call to Cory Smith, OCD Environmental Specialist Supervisor, and filed Form C-141, executed and dated September 10, 2021, which was received by the OCD on Monday, September

- 13, 2021. *See* Exhibit 1, Form C-141, pp. 1-3, attached hereto. Application ID Nos. 48186-87 were initially assigned to the incident. *See* Exhibit 2, attached hereto.
- 3. Whiptail promptly removed all standing liquids, consisting of approximately 210 bbls, via vac truck and pulled back the liner to examine certain places of the liner believed to be compromised. WSP USA Inc. ("WSP") was hired to conduct clean-up and remediation of the release. The spill was contained within areas reasonably needed for production operations and did not extend beyond areas reasonably necessary for operating the midstream transfer site. *See* Exhibit 1, aerial photo of spill area, p. 10, attached hereto.
- 4. Upon completion of remediation, including sampling and testing of designated compounds, which measured below, thus satisfying, the threshold concentration levels in Table I of NMAC 19.15.29.12, Whiptail timely executed and submitted to the Division, on or about November 12, 2021, the follow-up sections to Form C-141, which included the Site Assessment/Characterization and Closure section, and which detailed the remediation report, showing requirements were met and requesting closure, as is standard practice among operators in New Mexico seeking closure. *See* Exhibit 1, Form C-141, pp. 4-6, attached hereto.
- 5. Whiptail's Form C-141 and its request for closure appeared to have been reviewed and approved under Application ID Nos. 48186-87. *See* Exhibit 2, attached hereto, showing approval; *see also* Exhibit 3, attached hereto, re: email correspondence with the OCD.
- 6. Based on this approval, Whiptail assumed the matter had been fully addressed, its obligations satisfied, and the incident closed. Approximately 5 ½ months later, Whiptail received an email from the OCD dated February 26, 2022, stating that approval for the C-141 previously submitted has been rejected and returned to "Under OCD Review" status for "re-evaluation." *See* Exhibit 3, attached hereto.

- 7. Sometime on or between February 24, 2022, and March 23, 2022, approval of Whiptail's remediation and closure request in Application ID Nos. 48186-87 had been rescinded and the new Application ID No. 61609 had been assigned to the matter. *See* Incident Events listed in Exhibit 4, attached hereto. *See also* Exhibit 3, email correspondence with the OCD.
- 8. On March 23, 2022, after its re-evaluation, the Division denied Whiptail's completed Form C-141 and its request for closure, stating as follows:
 - "Closure request denied based on bullets 1 & 2.
 - 1. Sample depth not recorded.
 - 2. Chlorides &/or Total Petroleum Hydrocarbons not fully delineated based on closure standards established for 0 to 4 feet below grade 19.15.29.12C(2) then to 19.15.29.13D."

See Exhibit 1, p. 1, attached hereto.

- 9. On April 21, 2022, Whiptail filed an application for a hearing pursuant to NMAC 19.15.29.12(E)(2). A number of status conferences have been held in this case since the application was filed. At the last status conference on December 15, 2022, the Division described the procedural posture of the case as follows: "I don't think that there's a factual dispute here. I do think it is a matter of rule interpretation and application of the rules, in particular 19.15.19.13. There's a provision regarding the top four feet and whether or not it needs to be reclaimed." Hearing Transcript, Case No. 22782, dated December 15, 2022, at 22:19-24. Both Whiptail and the Division have expressed their agreement that the facts are not in dispute and the outcome of the case relies on the proper construction and application of the rules.
- 10. Furthermore, the Division has expressed its intent to create and assign Whiptail to a new category of classification recently designed for these types of matters that, as Whiptail understands, would not provide Whiptail with closure of the incident but would maintain an open and active incident report. Under the specific facts and circumstances of this case, Whiptail views such action as an unwarranted and unnecessary burden that would result in harm to the company.

- 11. Because there is no dispute of material fact in these matters, Whiptail submits this Motion as a motion for summary judgment requesting closure as a matter of law based on the proper application of the rules in Part 29. *See Bauer v. College of Santa Fe,* 2003-NMCA-121, ¶ 2 (stating that summary judgment is proper when there is no genuine issue of material fact, and the moving party is entitled to judgment as a matter of law) (citations omitted).
 - II. The proper methods for interpreting, construing, and apply agency rules are clearly prescribed under New Mexico Law and are presented herein as the standard for review.
- 12. Under New Mexico case law, the courts construe administrative agency rules in the same manner as they interpret and construe statutes. *See New Mexico Dept. of Health v. Ulibarri* 1993-NMCA-048, ¶10; Nmma v. N.M. Water Quality Control Comm., 2007-NMCA-010, ¶12 ("Agency rules are construed in the same manner as statutes"); *Bass Enters. Prod. Co. v. Mosaic Potash Carlsbad Inc.*, 2010-NMCA-065, ¶12 (same). The courts determine the intent of a rule or statute by first looking to the plain language, giving the words their ordinary meaning. *See Marbob Energy v. N.M. Oil Conservation Comm*, 2009-NMSC-013, ¶ 9. "When statutory language is clear and unambiguous, [this Court] must give effect to that language and refrain from further statutory interpretation." *Id.* (brackets in the original) (*citing Anadarko Petroleum Corp. v. Baca*, 1994-NMSC-019; *see also State v. Maestas*, 2007-NMSC-001, ¶14 ("Unless ambiguity exists, this Court must adhere to the plain meaning of the language)."
- 13. Furthermore, the courts will look to each part of a statutory or regulatory scheme, reviewing how one provision may affect other provisions to produce a harmonious whole. *See Marbob* at ¶17; *Key v. Chrysler Motors Corp*, 1996-NMSC-038, ¶14 ("We are to read the statute in its entirety and construe each part in connection with every other part to produce a harmonious whole."); *Bd. of Cnty. Comm'rs of Cnty. of Rio Arriba v. Bd. of Cmm'rs of Cnty. of Santa Fe*,

2020-NMCA-017, ¶13 (noting that the Legislature [or by analogy, the drafting agency] knows how to include or omit language if it so desires) (bracketed phrase added for clarity). Finally, when comparing provisions in this manner, the courts will acknowledge that specific language in a provision will qualify and limit the meaning of more general language. *See Marbob* at ¶ 15 (*citing Lubbock Steel & Supply, Inc. v. Gomez* 1987-NMSC-025, ¶ 6: "As a general rule of statutory construction,...general language in a statute is limited by specific language.").

- III. Bullet 1 should not be grounds for denial of closure because Whiptail satisfied all sampling criteria, including depths, location, and concentration levels, of NMAC 19.15.29.12.
- 14. In Bullet 1, the Division states that it denied closure request because "[s]ample depths not recorded." *See* Exhibit 1, p. 1, attached hereto.
- 15. In response, Whiptail affirms that it strictly followed the plain language and closure requirements of Rule 19.15.29.12, and more specifically, the relevant sampling requirements of Rule 19.15.29.12D(1), which required Whiptail to "test the remediated areas for contamination with representative five-point composite samples from the walls and base, and individual grab samples from any wet or discolored areas."
- 16. Whiptail did abide: As described in its WSP report under Soil Sampling Activities, Whiptail satisfied these requirements by promptly removing the top two to four inches in depth of impacted material and identifying any remaining wet or discolored areas. *See* Exhibit 1, p. 8, attached hereto. WSP then collected one composite sample from every approximately 200 sq. ft. of the impacted area at these depths, totaling 33 soil samples that covered the full extent, and potential extent, of the spill. *See id.* Such actions and activities taken by Whiptail are sufficient to satisfy the plain language of Rule 19.15.29.12(D) for proper sampling.
 - 17. There are no specific depth measurements listed in Rule 19.15.29.12 that inform a

party of required depths for sampling; and Whiptail, in accordance with the plain language of the Rules, collected samples below the removed impacted area that covered the full extent of the spill, which was the basis of Whiptail's sampling activities in satisfaction of the "composite and grab sample plan" that form the sampling requirements under the Rules. *See, specifically,* NMAC 19.15.29.12D(1) and D(1)(b). Accordingly, Whiptail respectfully submits that it has satisfied the sampling requirements of Rule 12.15.29.12D, and therefore, OCD's objection based on sample depths, as listed in Bullet 1, should not be grounds for denial of closure

- IV. Application of NMAC 19.15.29.13 under the facts does not require Whiptail to engage in the form of reclamation, based on the four-foot rule, described in Bullet 2.
- 18. In Bullet 2, the Division lists its primary reason for denying closure, stating: "Chlorides &/or Total Petroleum Hydrocarbons not fully delineated based on closure standards established for 0 to 4 feet below grade 19.15.29.12C(2), then to 19.15.29.13D." *See* Exhibit 1, p. 1, attached hereto. The main issue in these proceedings, as described by the Division, concerns whether Whiptail is required to reclaim the top four (4) feet of the soil in the spill area pursuant to 19.15.29.13D and meet concentration standards for vegetation as described in NMAC 19.15.29.13D(1). *See* Hearing Transcript for Case No. 22782, dated December 15, 2022, at 22:19-24 (*Counsel stating*: "There's a provision regarding the top four feet and whether or not it needs to be reclaimed.").
- 19. First, it should be noted that "remediation" and "reclamation" are two separate processes with separate criteria regarding whether a party is required to perform either one or both for purposes of obtaining closure. *See* OCD's Letter: "Procedures for Implementation of the Spill Rule (19.15.29 NMAC)" dated September 6, 2019, Para I (stating that "[i]t is important to understand that remediation, reclamation, and restoration do not all mean the same thing.

Remediation means cleaning up or removing contaminated soils. Reclamation and/or restoration mean replacing removed material, including topsoil along with contouring of the surface to replicate the original surface drainage, and getting vegetation to grow once again.").

- 20. Rule 19.15.29.12C(2), addressing Remediation and Closure, states that "[t]he responsible party shall [first] restore the impacted surface area of a release occurring on a developed well pad, central tank battery, drilling site, compressor site or other exploration, development, production, or storage sites to meet the standards of Table I of 19.15.29.12 NMAC or other applicable remediation standards and [second] restore and reclaim the area pursuant to 19.15.29.13 NMAC." (brackets added for clarity). Thus, under the plain language of this Rule, Whiptail first is required to meet the remediation standards of Table I of 19.15.29.12 NMAC, and then "restore and reclaim the area" but only as to the requirements in and meaning of NMAC 19.15.20.13.
- 21. Whiptail has clearly satisfied the requirements for remediation in Rule 19.15.29.12 by providing samples with concentration levels below the threshold measurements listed in Table I of NMAC 19.15.29.12(E)(2). See Exhibit 1, Soil Analytic Results, pp. 11-59, attached hereto. Since Whiptail has met the concentration levels in its samplings that satisfy the requirements of, and approval for, remediation pursuant to NMAC 19.15.29.12, and more specifically, pursuant to Rule 19.15.29.12C(2), the remaining issue is whether Whiptail has also satisfied the plain language of NMAC 19.15.20.13 regarding the remaining reclamation and restoration obligations.
- 22. The Division claims that it cannot grant closure to Whiptail because, as stated in Bullet 2, Whiptail has not delineated Chlorides and/or Total Hydrocarbons based on standards established for 0 to 4 feet below grade, which is a standard listed only in NMAC 19.15.29.13(D)(1). Whiptail has shown herein that it has met the concentration levels prescribed

by NMAC 19.15.29.12C(2) and submits that NMAC 19.15.29.13(D)(1) and its four-foot rule for chloride concentrations less than 600 mg/kg do not apply to Whiptail under the circumstances and facts of this case.

- As asserted in New Mexico case law, each part of a statute or rule, in this instance NMAC 19.15.29.13, must be read in relation to the other parts. *See Marbob*, 2009-NMSC-013, ¶ 17. Immediately prior to 19.15.29.13(D)(1) asserting the four-foot rule, NMAC 19.15.29.13(D) clearly states: "The responsible party shall reclaim all areas disturbed by the remediation and closure, *except areas reasonably needed for production operations or for subsequent drilling operations*, as early and as nearly as practical to their original condition or their final land use and maintain those areas to control dust and minimize erosion to the extent practicable." (emphasis added).
- 24. Thus, Rule 19.15.29.13(D), which governs and controls the meaning of its Sub-Rule 19.15.29.13(D)(1), makes an exception to the reclamation requirement, by including a phrase that carves out "areas reasonably needed for production operations" and excepts such areas from reclamation. As a result, when 19.15.29.13(D)(1) subsequently states that "[t]he reclamation must contain a minimum of four feet of non-waste containing, uncontaminated, earthen material with chloride concentration less than 600 mg/kg" in order to establish vegetation, the specific carve-out phrase in 19.15.29.13(D) limits the scope and application of (D)(1) by excepting and therefore excluding from reclamation "areas reasonably needed for production operations."
- 25. These interpretations and applications proposed by Whiptail for Rules 19.15.29.13(D) and (D)(1) conform precisely with the standards of construction in New Mexico case law. Since as a legal rule of interpretation and construction, the more specific language in 19.15.29.13(D) -- the language excepting areas needed for operation -- limits the meaning and

scope of the general term "reclamation," that appears subsequently in 19.15.29.13(D)(1), the four-foot rule of (D)(1) should not apply to Whiptail's spill area, and therefore, the four-foot rule should not be used to deny closure. *See, i.e., Marbob,* 2009-NMSC-013, ¶ 15.

- As can be seen by photos of the spill area in Exhibit 1, p. 10, attached hereto, the spill was contained within, and only affects, areas reasonably needed for production operations. For purposes of closure, it should not be required that such areas needed for operations be primed for vegetation or re-vegetation by application of the four-foot rule. In other words, the plain language of 19.15.29.13(D) limits the four-foot rule to lands outside the areas reasonably needed for production operations, such as pasture, forest, or grass lands adjacent to areas of operation. Thus, Whiptail has satisfied the requirements for closure under Rule 19.15.29.13(D).
 - V. The plain language of NMAC 19.15.29.13(E) further confirms that under the facts herein, Whiptail should be granted closure and returned to a status of compliance.
- 27. The subject lands in this case are federal lands, which have separate jurisdictional considerations as identified and defined by the Division in NMAC 19.15.29.13(E). The Division's Rules in Part 29 clearly assign the Division direct authority to oversee and enforce "remediation" and "closure" requirements on all lands pursuant to NMAC 19.15.29.12; but when the only lands involved in the spill incident are federal lands, the Rules place certain limitations and restrictions on the requirements of NMAC 19.15.29.13 as they apply to "restoration, reclamation, and revegetation." *See* NMAC 19.15.29.13(E) (stating that the "surface restoration, reclamation and revegetation obligations imposed by federal or state agencies or tribes on lands managed or owned by those agencies *supersede* these provisions [in 19.15.29.13] and govern the obligations of any responsible party subject to those provisions, provided that the other requirements provide equal or better protection of fresh water, human health, and the environment) (emphasis added).

- 28. Whiptail has in place with the BLM an existing reclamation plan that imposes stringent restoration, reclamation, and re-vegetation requirements, governed by the terms of the agreement itself as well as by federal regulation and statute. *See* Exhibit 5, attached hereto, showing provisions of Whiptail's existing reclamation plan with the BLM; *see also* Exhibit 6, attached hereto, showing that Whiptail assumed all obligations of the BLM reclamation agreement when Whiptail was assigned and received ownership of the transfer site from WPX SJB Gathering, LLC.
- 29. Therefore, under the plain language of NMAC 19.15.29.13(E), the surface restoration, reclamation, and re-vegetation obligations imposed on Whiptail by its existing plan with the BLM supersede the provisions of Rule 19.15.29.13. Consequently, under the circumstances of this case, no provision of NMAC 19.15.29.13 should act as a basis for the Division's denial of closure because the Division's approval will not preclude or prevent the protection of the lands under federal enforcement; the subject lands will receive proper restoration, reclamation, and re-vegetation measures pursuant to the federal plan in place to which Whiptail is bound and obligated.

VI. Conclusion:

For the foregoing reasons, Whiptail respectfully requests that the Division grant Whiptail's Motion for Summary Judgment, and in doing so, grant full closure as a matter law for Incident ID No. nAPP2125652492/Action ID No. 61609 under the facts and circumstances of this case, thereby restoring Whiptail to a status of full compliance in these matters, based on the following findings and conclusions:

- 1. That there are no material facts in dispute in this case;
- 2. That Whiptail's samplings and testing met satisfactory concentration levels in Table I

- of NMAC 19.15.29.12(E) and that Whiptail met all criteria in NMAC 19.15.29.12 for remediation and closure;
- 3. That the spill was limited to areas reasonably needed for production operations, pursuant to NMAC 19.15.29.13D, and therefore, the four-foot rule in NMAC 19.15.29.13D(1) cannot be the basis for the denial of closure; and
- 4. That the federal lands are currently protected by an existing reclamation agreement with the BLM which supersedes the reclamation provisions of NMAC 19.15.29.13, pursuant to NMAC 19.25.29.13(E).

Respectfully submitted,

ABADIE& SCHILL, PC

/s/ Darin C. Savage

Darin C. Savage

William E. Zimsky
Andrew D. Schill
214 McKenzie Street
Santa Fe, New Mexico 87501
Telephone: 970.385.4401
Facsimile: 970.385.4901

darin@abadieschill.com bill@abadieschill.com andrew@abadieschill.com

Attorneys for Whiptail Midstream LLC

CERTIFICATE OF SERVICE

I hereby certify that a true and correct copy of the foregoing was filed with the New Mexico Oil Conservation Division and was served on counsel of record via electronic mail on January 23, 2023:

JesseK.Tremaine@emnrd.nm.gov

New Mexico Oil Conservation Division

/s/ Darin C. Savage

Darin C. Savage

District I 1625 N. French Dr., Hobbs, NM 88240 District II 811 S. First St., Artesia, NM 88210 District III 1000 Rio Brazos Road, Aztec, NM 87410 District IV 1220 S. St. Francis Dr., Santa Fe, NM 87505

State of New Mexico Energy Minerals and Natural Resources Department

Oil Conservation Division 1220 South St. Francis Dr. Santa Fe, NM 87505

Form C-141 Revised August 24, 2018 Submit to appropriate OCD District office

Incident ID	nAPP2125652492
District RP	

Closure request denied based on bullets 1 & 2.

1. Sample depths not recorded

2. Chlorides &/or Total Petroleum Hydrocarbons not fully delineated based on closure standards established for 0 to 4 feet below grade - 19.15.29.12C (2), then to 19.15.13.D (1). See document within OCD's web site referred to as

'Procedures for implementation of the Spill Rule: September 6, 2019".

3. Responsible party must re-submit closure report by May 25, 2022 (approximately 60 days from this

NOT APPROVED

Latitude 36.265271°_

Release Notification

03/23/2022 NV

Responsible Party

Responsible Party Whiptail Midstream LLC	OGRID 373240 notification).
Contact Name: Ernest Johnson	Contact Telephone 918.289.2147
Contact email: ernie.johnson@whiptailmidstream.com	Incident # (assigned by OCD)
Contact mailing address 15 W. 6 th Street, Suite 2901, Tulsa, OK 74119	

Location of Release Source

Longitude -107.537467°_

Site Name: M	AC COM #1	60	(NAD 83 in a	lecimal de	grees to 5 decimal places) Site Type: Transfer Lo	ocation		
Site Name: MC COM #160		Site Type. Transfer Lo	Cation					
Date Release Discovered: 9/10/2021 API# N/A								
<u> </u>								
Unit Letter	Section	Township	Range		County			
I	35	24N	7W	Rio	Arriba			
Surface Owner: State Federal Private (Name:)								

Nature and Volume of Release

Material(s) Released (Select all that apply and attach calculations or specific justification for the volumes provided below)

Crude Oil	Volume Released (bbls)	Volume Recovered (bbls)
Produced Water	Volume Released (bbls) 210+ bbls	Volume Recovered (bbls) 210 bbls
	Is the concentration of dissolved chloride in the produced water >10,000 mg/l?	☐ Yes ☐ No
Condensate	Volume Released (bbls)	Volume Recovered (bbls)
Natural Gas	Volume Released (Mcf)	Volume Recovered (Mcf)
Other (describe)	Volume/Weight Released (provide units)	Volume/Weight Recovered (provide units)

EXHIBIT

State of New Mexico Oil Conservation Division

Incident ID	nAPP2125652492
District RP	
Facility ID	
Application ID	

Cause of Release		
Arriba County. The volve released outside of couthe above ground line filled the containment removed 210 bbls of s	release on September 10, 2021, at the MC COM #160 located in section 35, T24N, R7W in Rio lume of produced water released is estimated at 210+ bbls at this time, of which some bbls were ntainment. The release was caused by a failure in the threads of a 2 inch to 1 inch reducer fitting on downstream of the produced water discharge pump. The discharge line where the fitting failed with produced water mixed with some oil and the liner is believed to be compromised. Whiptail standing liquids via vac truck and are pulling back the liner to investigate potential impact to soil. A has been retained to oversee remediation of the release.	
Was this a major	If YES, for what reason(s) does the responsible party consider this a major release?	
release as defined by 19.15.29.7(A) NMAC?	An unauthorized release greater than 25 bbls.	
⊠ Yes □ No		
Z 1 €5		
If YES, was immediate no	otice given to the OCD? By whom? To whom? When and by what means (phone, email, etc)?	
Verbal notification (via phours of discovering the r	hone/voicemail) was provided to the NMOCD (Cory Smith) by Whiptail Midstream (Ernie Johnson) within 24 release on 09/10/21.	
	Initial Response	
The responsible p	party must undertake the following actions immediately unless they could create a safety hazard that would result in injury	
The source of the rele	aga hag haan stannad	
<u></u>		
 ☑ The impacted area has been secured to protect human health and the environment. ☑ Released materials have been contained via the use of berms or dikes, absorbent pads, or other containment devices. 		
All free liquids and recoverable materials have been removed and managed appropriately.		
If all the actions described above have <u>not</u> been undertaken, explain why:		
	<u> </u>	
Dor 10 15 20 9 D (4) NIM	AC the recognished party may commone remediation immediately often discovery of a valence. If we disting	
has begun, please attach	AC the responsible party may commence remediation immediately after discovery of a release. If remediation a narrative of actions to date. If remedial efforts have been successfully completed or if the release occurred at area (see 19.15.29.11(A)(5)(a) NMAC), please attach all information needed for closure evaluation.	

State of New Mexico Oil Conservation Division

Incident ID	nAPP2125652492
District RP	
Facility ID	
Application ID	

I hereby certify that the information given above is true and complete to the regulations all operators are required to report and/or file certain release notify public health or the environment. The acceptance of a C-141 report by the O failed to adequately investigate and remediate contamination that pose a three addition, OCD acceptance of a C-141 report does not relieve the operator of a and/or regulations.	ications and perform corrective actions for releases which may endanger CD does not relieve the operator of liability should their operations have at to groundwater, surface water, human health or the environment. In
Printed Name:Ernest Johnson	Title: Director of Risk and Engineering Services
Signature: Enest Johnson	Date:9/10/21
email:ernie.johnson@whiptailmidstream.com	Telephone:918.289.2147
OCD Only	
Received by:	Date:

State of New Mexico Oil Conservation Division

Incident ID	nAPP2125652492
District RP	
Facility ID	
Application ID	

Site Assessment/Characterization

This information must be provided to the appropriate district office no later than 90 days after the release discovery date.

What is the shallowest depth to groundwater beneath the area affected by the release?	> <u>100(ft bgs)</u>
Did this release impact groundwater or surface water?	Yes X No
Are the lateral extents of the release within 300 feet of a continuously flowing watercourse or any other significant watercourse?	Yes X No
Are the lateral extents of the release within 200 feet of any lakebed, sinkhole, or playa lake (measured from the ordinary high-water mark)?	Yes No
Are the lateral extents of the release within 300 feet of an occupied permanent residence, school, hospital, institution, or church?	Yes X No
Are the lateral extents of the release within 500 horizontal feet of a spring or a private domestic fresh water well used by less than five households for domestic or stock watering purposes?	Yes X No
Are the lateral extents of the release within 1000 feet of any other fresh water well or spring?	Yes x No
Are the lateral extents of the release within incorporated municipal boundaries or within a defined municipal fresh water well field?	Yes X No
Are the lateral extents of the release within 300 feet of a wetland?	Yes X No
Are the lateral extents of the release overlying a subsurface mine?	Yes X No
Are the lateral extents of the release overlying an unstable area such as karst geology?	Yes X No
Are the lateral extents of the release within a 100-year floodplain?	Yes X No
Did the release impact areas not on an exploration, development, production, or storage site?	Yes X No

Attach a comprehensive report (electronic submittals in .pdf format are preferred) demonstrating the lateral and vertical extents of soil contamination associated with the release have been determined. Refer to 19.15.29.11 NMAC for specifics.

Characterization Report Checklist: Each of the following items must be included in the report.
x Scaled site map showing impacted area, surface features, subsurface features, delineation points, and monitoring wells. x Field data x Data table of soil contaminant concentration data x Depth to water determination x Determination of water sources and significant watercourses within ½-mile of the lateral extents of the release x Boring or excavation logs x Photographs including date and GIS information x Topographic/Aerial maps x Laboratory data including chain of custody

If the site characterization report does not include completed efforts at remediation of the release, the report must include a proposed remediation plan. That plan must include the estimated volume of material to be remediated, the proposed remediation technique, proposed sampling plan and methods, anticipated timelines for beginning and completing the remediation. The closure criteria for a release are contained in Table 1 of 19.15.29.12 NMAC, however, use of the table is modified by site- and release-specific parameters.

State of New Mexico Oil Conservation Division

Incident ID	nAPP2125652492
District RP	
Facility ID	
Application ID	

I hereby certify that the information given above is true and complete to the regulations all operators are required to report and/or file certain release not public health or the environment. The acceptance of a C-141 report by the Gailed to adequately investigate and remediate contamination that pose a threaddition, OCD acceptance of a C-141 report does not relieve the operator of and/or regulations.	fications and perform corrective actions for releases which may endanger DCD does not relieve the operator of liability should their operations have eat to groundwater, surface water, human health or the environment. In
Printed Name: Ernest Johnson	Title: Director of Risk and Engineering Services
Signature: Enest Johnson	Date:11/12/2021
email: ernie.johnson@whiptailmidstream.com	Telephone: (918) 289-2147
OCD Only	
Received by:	Date:

State of New Mexico Oil Conservation Division

Incident ID	nAPP2125652492
District RP	
Facility ID	
Application ID	

Closure

The responsible party must attach information demonstrating they have complied with all applicable closure requirements and any conditions or directives of the OCD. This demonstration should be in the form of a comprehensive report (electronic submittals in .pdf format are preferred) including a scaled site map, sampling diagrams, relevant field notes, photographs of any excavation prior to backfilling, laboratory data including chain of custody documents of final sampling, and a narrative of the remedial activities. Refer to 19.15.29.12 NMAC.

Closure Report Attachment Checklist: Each of the following	items must be included in the closure report.
X A scaled site and sampling diagram as described in 19.15.29.	11 NMAC
X Photographs of the remediated site prior to backfill or photos must be notified 2 days prior to liner inspection)	s of the liner integrity if applicable (Note: appropriate OCD District office
X Laboratory analyses of final sampling (Note: appropriate OD	C District office must be notified 2 days prior to final sampling)
Description of remediation activities	
and regulations all operators are required to report and/or file certar may endanger public health or the environment. The acceptance of should their operations have failed to adequately investigate and rehuman health or the environment. In addition, OCD acceptance of compliance with any other federal, state, or local laws and/or regularestore, reclaim, and re-vegetate the impacted surface area to the coaccordance with 19.15.29.13 NMAC including notification to the Coaccordance.	ations. The responsible party acknowledges they must substantially onditions that existed prior to the release or their final land use in OCD when reclamation and re-vegetation are complete. Title: Director of Risk and Engineering Services
OCD Only	
Received by:	Date:
remediate contamination that poses a threat to groundwater, surface party of compliance with any other federal, state, or local laws and $\mathcal{N}\mathcal{V}$	of liability should their operations have failed to adequately investigate and water, human health, or the environment nor does not relieve the responsible for regulations.
Denied Closure Approved by: Velson Velez Printed Name: Nelson Velez	Date:03/23/2022
Printed Name: Nelson Velez	Title:Environmental Specialist - Adv



November 10, 2021

New Mexico Oil Conservation Division 1000 Rio Brazos Road Aztec, New Mexico 87410

Subject: Closure Request

Whiptail Midstream LLC.

MC COM #160

Incident #NAPP2125652492 Rio Arriba County, New Mexico

To Whom It May Concern:

WSP USA Inc. (WSP), on behalf of Whiptail Midstream, LLC (Whiptail), presents the following Closure Request (Request) detailing soil sampling and remediation activities at the MC COM #160 (Site). The Site is located in Section 35, Township 24 North, Range 7 West, in Rio Arriba County, New Mexico (Figure 1). The purpose of the soil sampling activities was to confirm the presence or absence of impacts to soil following a release of produced water at the Site. Based on field observations, field screening, and laboratory analytical results from soil sampling activities, Whiptail is submitting this Closure Request for the release at the Site.

RELEASE BACKGROUND

On September 10, 2021, a failure in the threads of 2-inch to 1-inch reducer fitting on an aboveground pipeline downstream of the produced water discharge pump caused a release of produced water. The release filled the lined containment area and a small amount of fluid flowed outside the containment area. This release caused 210 barrels (bbls) of produced water to be released onto the ground. Using a vacuum truck, approximately 210 bbls of fluid were recovered within the containment area. Following the release, Whiptail personnel used hand tools and a hydrovac to remove the top two to four inches of material (comprised of soil and gravel) with observable odors and/or staining. Approximately 51 cubic yards of material were removed and disposed of offsite at Envirotech, Inc. Landfarm (Envirotech), located in Farmington, New Mexico.

Whiptail provided immediate notification of the release to the New Mexico Oil Conservation Division (NMOCD) via phone/email to Cory Smith on September 10, 2021. A Release Notification and Corrective Action Form C-141 (Form C-141) was submitted to the NMOCD on September 10, 2021. The NMOCD assigned incident number NAPP2125652492 to the release.

SITE DESCIPTION AND CHARACTERIZATION

WSP characterized the Site according to Table 1, Closure Criteria for Soils Impacted by a Release, of Title 19, Chapter 15, Part 29, Section 12 (19.15.29.12) of the New Mexico Administrative Code (NMAC). Depth to groundwater at the Site is estimated to be greater than 100 feet below ground surface (bgs) based on the nearest groundwater well data. The closest permitted groundwater well with depth to groundwater data is New Mexico Office of State Engineer (NMOSE) well SJ 01507, located approximately 2.42 miles southwest of the Site. The groundwater well has a depth to groundwater of approximately 900 feet bgs and a total depth of 1,709 feet bgs. Ground surface elevation at the groundwater well location is approximately 7,247 feet above mean sea level (amsl), which is approximately 426 feet higher in elevation than the Site.

The closest significant watercourse to the Site is an intermittent dry wash, and a first order tributary to Johnson Canyon, located approximately 1,078 feet north of the Site. The Site is greater than 200 feet from a lakebed, sinkhole, or playa lake and greater than 300 feet from an occupied residence, school, hospital, institution, church, or

WSP USA 848 EAST 2ND AVENUE DURANGO, CO 81301

Tel.: 970-385-1096 wsp.com



wetland. The Site is greater than 1,000 feet to a freshwater well or spring and is not within a 100-year floodplain or overlying a subsurface mine. The Site is located in a low potential karst area. Figure 2 shows the Site in relation to the above potential receptors.

Based on the results of the Site Characterization, the following NMOCD Table 1 Closure Criteria (Closure Criteria) apply:

— Benzene: 10 milligrams per kilogram (mg/kg)

Benzene, toluene, ethylbenzene, and total xylenes (BTEX): 50 mg/kg

— Total petroleum hydrocarbons (TPH)-gasoline range organics (GRO) and TPH-diesel range organics

(DRO): 1,000 mg/kg
— TPH: 2,500 mg/kg
— Chloride: 20,000 mg/kg

SOIL SAMPLING ACTIVITIES

Whiptail personnel removed the top two to four inches of impacted material immediately after the release occurred. Due to heavy density of existing above- and below-ground active infrastructure, soil removal inside the containment was limited to manual removal with shovels. Whiptail used a hydro-vac to remove impacted soil outside the containment area. Figure 3 shows the general area of the Site impacted by the release. On September 28, 2021, WSP collected soil samples from the area of the release to assess the presence or absence of impacted soil following the initial excavation activities. One composite sample was collected from every approximately 200 square feet of the impacted area, totaling 33 composite soil samples. Each composite sample consisted of five aliquot soil samples. Aliquot points were composited by adding the soil to a sealed Ziplock bag, homogenizing the material within the bag, and collecting a sample from the homogenized material. Figure 3 depicts the area of the release and the thirty-three areas from which composite samples were collected. Because the excavation was so shallow, samples were representative of the sidewalls and floor of the excavation.

The composite soil samples were placed directly into pre-cleaned glass jars, labeled with the location, date, time, sampler name, method of analysis, and immediately placed on ice. The soil samples were shipped at or below 4 degrees Celsius (°C) under strict chain-of-custody (COC) procedures to Hall Environmental Analysis Laboratory (Hall) in Albuquerque, New Mexico for the following analysis:

- BTEX by United States Environmental Protection Agency (EPA) Method 8021B
- TPH-GRO, TPH-DRO, and TPH-motor oil range organics (MRO) by EPA Method 8015M/D
- Chloride by EPA Method 300.0

ANALYTICAL RESULTS

Analytical results indicated that TPH concentrations ranged from below laboratory reporting limits (SS06, SS07, SS09, SS13, SS14, SS23, SS27, SS28 SS31, and SS33) to 890 milligrams per kilogram (mg/kg) in SS25. All TPH concentrations were below the NMOCD closure criteria. BTEX compounds were not detected in any of the composite soil samples above laboratory-reporting limits. Chloride concentrations ranged from below laboratory reporting limits in SS31 to 3,100 mg/kg in SS20 and SS30 and were compliant with NMOCD Table 1 Closure Criteria. Laboratory analytical reports and COC documentation for the composite soil samples are included as Enclosure A. Analytical results are summarized on Table 1. A photographic log from the sampling is included as Enclosure B.

CLOSURE REQUEST

Following the release, Whiptail initiated excavation efforts around active infrastructure and equipment removing as much impacted soil as practicable without disrupting active operations. Confirmation soil-sampling activities conducted by WSP indicated that the laboratory analytical results for all composite soil samples were below the NMOCD Table 1 Closure Criteria.



Based on the results presented in this report, impacted soil has been remediated at the Site. In accordance with 19.15.29.12 E NMAC, Whiptail is requesting no further action for this release.

If you have any questions or comments, please do not hesitate to contact Ms. Brooke Herb at (970) 385-1096.

Kind regards,

Josh Adams, P.G.

Geologist

Enclosures:

Figure 1 – Site Location Map

Figure 2 – Receptor Map

Figure 3 – Confirmation Soil Sample Locations

Table 1 – Soil Analytical Results

Enclosure A: Laboratory Analytical Report

Enclosure B: Photographic Log

Brooke Herb Senior Geologist




TABLE 1
SOIL ANALYTICAL RESULTS

MC COM #160 RIO ARRIBA COUNTY, NEW MEXICO WHIPTAIL MIDSTREAM LLC

Soil Sample Identification	Sample Date	Benzene (mg/kg)	Toluene (mg/kg)	Ethyl- benzene (mg/kg)	Total Xylenes (mg/kg)	Total BTEX (mg/kg)	Chloride (mg/kg)	GRO (mg/kg)	DRO (mg/kg)	GRO+DRO (mg/kg)	MRO (mg/kg)	TPH (mg/kg)
SS01	9/28/2021	<0.12	<0.23	<0.23	<0.47	<0.47	1,700	<23	23	23	<49	23
SS02	9/28/2021	<0.023	<0.046	<0.046	<0.093	<0.093	2,100	<4.6	11	11	<49	11
SS03	9/28/2021	<0.024	<0.049	<0.049	<0.097	<0.097	2,300	<4.9	160	160	190	350
SS04	9/28/2021	<0.024	<0.048	<0.048	<0.097	<0.097	2,500	<4.8	30	30	<48	30
SS05	9/28/2021	<0.025	<0.050	<0.050	<0.10	<0.10	1,400	<5.0	21	21	<49	21
90SS	9/28/2021	<0.023	<0.047	<0.047	<0.094	<0.094	620	<4.7	9.6>	9.6>	<48	<48
SS07	9/28/2021	<0.023	<0.046	<0.046	<0.093	<0.093	380	<4.6	<9.8	8.6>	<49	<49
80SS	9/28/2021	<0.12	<0.24	<0.24	<0.48	<0.48	2,100	<24	210	210	150	360
60SS	9/28/2021	<0.024	<0.048	<0.048	<0.097	<0.097	130	<4.8	6.6>	6.6>	<50	<50
SS10	9/28/2021	<0.012	<0.024	<0.024	<0.048	<0.048	2,200	<24	150	150	130	280
SS11	9/28/2021	<0.012	<0.023	<0.023	<0.047	<0.047	2,700	<23	330	330	270	009
SS12	9/28/2021	<0.024	<0.047	<0.047	<0.095	<0.095	2,100	<4.7	54	54	56	110
SS13	9/28/2021	<0.024	<0.047	<0.047	<0.094	<0.094	860	<4.7	<8.6	<8.6	<43	<43
SS14	9/28/2021	<0.025	<0.049	<0.049	<0.098	<0.098	80	<4.9	<9.2	<9.2	<46	<46
SS15	9/28/2021	<0.012	<0.024	<0.024	<0.048	<0.048	2,200	<24	150	150	130	280
SS16	9/28/2021	<0.025	<0.050	<0.050	<0.10	<0.10	870	<5.0	47	47	61	108
SS17	9/28/2021	<0.025	<0.049	<0.049	<0.099	<0.099	2,100	<4.9	92	92	130	222
SS18	9/28/2021	<0.024	<0.048	<0.048	<0.097	<0.097	630	<4.8	92	92	140	216
SS19	9/28/2021	<0.024	<0.047	<0.047	<0.095	<0.095	1,500	<4.7	8.6	8.6	<46	8.6
SS20	9/28/2021	<0.025	<0.050	<0.050	<0.099	<0.099	3,100	<5.0	70	70	29	137
SS21	9/28/2021	<0.024	<0.048	<0.048	<0.097	<0.097	520	<4.8	10	10	×44	10
SS22	9/28/2021	<0.012	<0.024	<0.024	<0.048	<0.048	096	<24	150	150	150	300
SS23	9/28/2021	<0.024	<0.047	<0.047	<0.095	<0.095	230	<4.7	<9.1	<9.1	<46	<46
SS24	9/28/2021	<0.012	<0.024	<0.024	<0.048	<0.048	1,400	<24	290	290	250	540
SS25	9/28/2021	<0.012	<0.024	<0.024	<0.047	<0.047	3,000	<24	490	490	400	890
SS26	9/28/2021	<0.024	<0.048	<0.048	960.0>	960.0>	190	<4.8	13	13	<48	13
SS27	9/28/2021	<0.025	<0.050	<0.050	<0.099	<0.099	550	<5.0	<9.1	<9.1	<45	<45
SS28	9/28/2021	<0.025	<0.050	<0.050	<0.10	<0.10	140	<5.0	<9.4	<9.4	<47	<47

WSP USA Inc.
P:\Whiptail Midstream LLC\MC COM #160\Tables\Table 1 - Soil Analytical Results.xlsx

SOIL ANALYTICAL RESULTS TABLE 1

RIO ARRIBA COUNTY, NEW MEXICO WHIPTAIL MIDSTREAM LLC MC COM #160

Soil Sample Identification	Sample Date	Benzene (mg/kg)	Toluene (mg/kg)	Ethyl- benzene (mg/kg)	Total Xylenes (mg/kg)	Total BTEX (mg/kg)	Chloride (mg/kg)	GRO (mg/kg)	DRO (mg/kg)	GRO+DRO (mg/kg)	MRO (mg/kg)	TPH (mg/kg)
SS29	9/28/2021	<0.024	<0.048	<0.048	<0.097	<0.097	2,200	<4.8	150	150	180	330
SS30	9/28/2021	<0.12	<0.24	<0.24	<0.48	<0.48	3,100	<24	300	300	230	530
SS31	9/28/2021	<0.024	<0.049	<0.049	<0.098	<0.098	09>	<4.9	9.6>	9.6>	<48	<48
SS32	9/28/2021	<0.12	<0.24	<0.24	<0.49	<0.49	1,600	<24	240	240	230	470
SS33	9/28/2021	<0.024	<0.048	<0.048	<0.096	<0.049	2,500	<4.8	<9.8	<9.8	<49	<49
NMOCD Clo	NMOCD Closure Criteria	10	NE	NE	NE	50	20,000	NE	NE	1,000	NE	2,500

NOTES:

BTEX - benzene, toluene, ethylbenzene, and total xylenes analyzed by US EPA Method 8021B

DRO - diesel range organics analyzed by US EPA Method 8015D

GRO - gasoline range organics analyzed by US EPA Method 8015D

mg/kg - milligrams per kilogram

MRO - motor oil range organics analyzed by US EPA method 8015D NE - not established

NMOCD - New Mexico Oil Conservation Division

TPH - total petroleum hydrocarbon (sum of GRO, DRO, and MRO)

< - indicates result is less than the stated laboratory reporting limit</p>

Bold - indicates value exceeds stated NMOCD Closure Criteria

ENCLOSURE A – LABORATORY ANALYTICAL REPORTS



Hall Environmental Analysis Laboratory 4901 Hawkins NE Albuquerque, NM 87109 TEL: 505-345-3975 FAX: 505-345-4107 Website: clients.hallenvironmental.com

October 15, 2021

Brooke Herb WSP 848 East 2nd Avenue Durango, CO 81301 TEL: (970) 946-1093

FAX

RE: MC COM 160 OrderNo.: 2109H25

Dear Brooke Herb:

Hall Environmental Analysis Laboratory received 33 sample(s) on 9/30/2021 for the analyses presented in the following report.

These were analyzed according to EPA procedures or equivalent. To access our accredited tests please go to www.hallenvironmental.com or the state specific web sites. In order to properly interpret your results, it is imperative that you review this report in its entirety. See the sample checklist and/or the Chain of Custody for information regarding the sample receipt temperature and preservation. Data qualifiers or a narrative will be provided if the sample analysis or analytical quality control parameters require a flag. When necessary, data qualifiers are provided on both the sample analysis report and the QC summary report, both sections should be reviewed. All samples are reported, as received, unless otherwise indicated. Lab measurement of analytes considered field parameters that require analysis within 15 minutes of sampling such as pH and residual chlorine are qualified as being analyzed outside of the recommended holding time.

Please don't hesitate to contact HEAL for any additional information or clarifications.

ADHS Cert #AZ0682 -- NMED-DWB Cert #NM9425 -- NMED-Micro Cert #NM0901

Sincerely,

Andy Freeman

Laboratory Manager

andel

4901 Hawkins NE

Albuquerque, NM 87109

Analytical Report

Lab Order **2109H25**

Date Reported: 10/15/2021

Hall Environmental Analysis Laboratory, Inc.

Client Sample ID: SS01

 Project:
 MC COM 160
 Collection Date: 9/28/2021 2:20:00 PM

 Lab ID:
 2109H25-001
 Matrix: SOIL
 Received Date: 9/30/2021 7:30:00 AM

Analyses	Result	PQL Qu	al Units	DF	Date Analyzed
EPA METHOD 8015M/D: DIESEL RANGE ORG	SANICS				Analyst: SB
Diesel Range Organics (DRO)	23	9.7	mg/Kg	1	10/7/2021 9:22:47 PM
Motor Oil Range Organics (MRO)	ND	49	mg/Kg	1	10/7/2021 9:22:47 PM
Surr: DNOP	110	70-130	%Rec	1	10/7/2021 9:22:47 PM
EPA METHOD 8015D: GASOLINE RANGE					Analyst: RAA
Gasoline Range Organics (GRO)	ND	23	mg/Kg	5	10/5/2021 10:55:40 PM
Surr: BFB	98.3	70-130	%Rec	5	10/5/2021 10:55:40 PM
EPA METHOD 8021B: VOLATILES					Analyst: RAA
Benzene	ND	0.12	mg/Kg	5	10/5/2021 10:55:40 PM
Toluene	ND	0.23	mg/Kg	5	10/5/2021 10:55:40 PM
Ethylbenzene	ND	0.23	mg/Kg	5	10/5/2021 10:55:40 PM
Xylenes, Total	ND	0.47	mg/Kg	5	10/5/2021 10:55:40 PM
Surr: 4-Bromofluorobenzene	85.3	70-130	%Rec	5	10/5/2021 10:55:40 PM
EPA METHOD 300.0: ANIONS					Analyst: JMT
Chloride	1700	59	mg/Kg	20	10/6/2021 7:00:07 PM

Refer to the QC Summary report and sample login checklist for flagged QC data and preservation information.

Qualifiers:

- Value exceeds Maximum Contaminant Level.
- D Sample Diluted Due to Matrix
- H Holding times for preparation or analysis exceeded
- ND Not Detected at the Reporting Limit
- PQL Practical Quantitative Limit
- S % Recovery outside of range due to dilution or matrix

- B Analyte detected in the associated Method Blank
- E Value above quantitation range
- J Analyte detected below quantitation limits
- P Sample pH Not In Range
- RL Reporting Limit

Page 1 of 41

Analytical Report

Date Reported: 10/15/2021

Lab Order 2109H25

Hall Environmental Analysis Laboratory, Inc.

Client Sample ID: SS02

 Project:
 MC COM 160
 Collection Date: 9/28/2021 2:22:00 PM

 Lab ID:
 2109H25-002
 Matrix: SOIL
 Received Date: 9/30/2021 7:30:00 AM

Analyses	Result	PQL Qu	al Units	DF	Date Analyzed
EPA METHOD 8015M/D: DIESEL RANGE ORG	ANICS				Analyst: SB
Diesel Range Organics (DRO)	11	9.8	mg/Kg	1	10/8/2021 9:53:38 PM
Motor Oil Range Organics (MRO)	ND	49	mg/Kg	1	10/8/2021 9:53:38 PM
Surr: DNOP	103	70-130	%Rec	1	10/8/2021 9:53:38 PM
EPA METHOD 8015D: GASOLINE RANGE					Analyst: RAA
Gasoline Range Organics (GRO)	ND	4.6	mg/Kg	1	10/5/2021 11:19:13 PM
Surr: BFB	93.0	70-130	%Rec	1	10/5/2021 11:19:13 PM
EPA METHOD 8021B: VOLATILES					Analyst: RAA
Benzene	ND	0.023	mg/Kg	1	10/5/2021 11:19:13 PM
Toluene	ND	0.046	mg/Kg	1	10/5/2021 11:19:13 PM
Ethylbenzene	ND	0.046	mg/Kg	1	10/5/2021 11:19:13 PM
Xylenes, Total	ND	0.093	mg/Kg	1	10/5/2021 11:19:13 PM
Surr: 4-Bromofluorobenzene	82.6	70-130	%Rec	1	10/5/2021 11:19:13 PM
EPA METHOD 300.0: ANIONS					Analyst: JMT
Chloride	2100	61	mg/Kg	20	10/6/2021 8:02:09 PM

Refer to the QC Summary report and sample login checklist for flagged QC data and preservation information.

Qualifiers:

- Value exceeds Maximum Contaminant Level.
- D Sample Diluted Due to Matrix
- H Holding times for preparation or analysis exceeded
- ND Not Detected at the Reporting Limit
- PQL Practical Quantitative Limit
- S % Recovery outside of range due to dilution or matrix

- B Analyte detected in the associated Method Blank
- E Value above quantitation range
- J Analyte detected below quantitation limits
- P Sample pH Not In Range
- RL Reporting Limit

Page 2 of 41

Analytical Report

Lab Order **2109H25**

Date Reported: 10/15/2021

Hall Environmental Analysis Laboratory, Inc.

Client Sample ID: SS03

 Project:
 MC COM 160
 Collection Date: 9/28/2021 2:23:00 PM

 Lab ID:
 2109H25-003
 Matrix: SOIL
 Received Date: 9/30/2021 7:30:00 AM

Analyses	Result	PQL Qu	al Units	DF	Date Analyzed
EPA METHOD 8015M/D: DIESEL RANGE ORG	ANICS				Analyst: SB
Diesel Range Organics (DRO)	160	9.8	mg/Kg	1	10/8/2021 10:17:55 PM
Motor Oil Range Organics (MRO)	190	49	mg/Kg	1	10/8/2021 10:17:55 PM
Surr: DNOP	111	70-130	%Rec	1	10/8/2021 10:17:55 PM
EPA METHOD 8015D: GASOLINE RANGE					Analyst: RAA
Gasoline Range Organics (GRO)	ND	4.9	mg/Kg	1	10/5/2021 11:42:39 PM
Surr: BFB	92.7	70-130	%Rec	1	10/5/2021 11:42:39 PM
EPA METHOD 8021B: VOLATILES					Analyst: RAA
Benzene	ND	0.024	mg/Kg	1	10/5/2021 11:42:39 PM
Toluene	ND	0.049	mg/Kg	1	10/5/2021 11:42:39 PM
Ethylbenzene	ND	0.049	mg/Kg	1	10/5/2021 11:42:39 PM
Xylenes, Total	ND	0.097	mg/Kg	1	10/5/2021 11:42:39 PM
Surr: 4-Bromofluorobenzene	82.5	70-130	%Rec	1	10/5/2021 11:42:39 PM
EPA METHOD 300.0: ANIONS					Analyst: JMT
Chloride	2300	60	mg/Kg	20	10/6/2021 8:39:23 PM

Refer to the QC Summary report and sample login checklist for flagged QC data and preservation information.

Qualifiers:

- Value exceeds Maximum Contaminant Level.
- D Sample Diluted Due to Matrix
- H Holding times for preparation or analysis exceeded
- ND Not Detected at the Reporting Limit
- PQL Practical Quanitative Limit

- B Analyte detected in the associated Method Blank
- E Value above quantitation range
- J Analyte detected below quantitation limits
- P Sample pH Not In Range
- RL Reporting Limit

Page 3 of 41

Analytical Report

Lab Order 2109H25

Date Reported: 10/15/2021

Hall Environmental Analysis Laboratory, Inc.

CLIENT: WSP Client Sample ID: SS04

 Project:
 MC COM 160
 Collection Date: 9/28/2021 2:25:00 PM

 Lab ID:
 2109H25-004
 Matrix: SOIL
 Received Date: 9/30/2021 7:30:00 AM

Analyses	Result	PQL Qu	al Units	DF	Date Analyzed
EPA METHOD 8015M/D: DIESEL RANGE OR	GANICS				Analyst: SB
Diesel Range Organics (DRO)	30	9.7	mg/Kg	1	10/8/2021 10:42:14 PM
Motor Oil Range Organics (MRO)	ND	48	mg/Kg	1	10/8/2021 10:42:14 PM
Surr: DNOP	108	70-130	%Rec	1	10/8/2021 10:42:14 PM
EPA METHOD 8015D: GASOLINE RANGE					Analyst: RAA
Gasoline Range Organics (GRO)	ND	4.8	mg/Kg	1	10/6/2021 12:06:05 AM
Surr: BFB	94.3	70-130	%Rec	1	10/6/2021 12:06:05 AM
EPA METHOD 8021B: VOLATILES					Analyst: RAA
Benzene	ND	0.024	mg/Kg	1	10/6/2021 12:06:05 AM
Toluene	ND	0.048	mg/Kg	1	10/6/2021 12:06:05 AM
Ethylbenzene	ND	0.048	mg/Kg	1	10/6/2021 12:06:05 AM
Xylenes, Total	ND	0.097	mg/Kg	1	10/6/2021 12:06:05 AM
Surr: 4-Bromofluorobenzene	85.1	70-130	%Rec	1	10/6/2021 12:06:05 AM
EPA METHOD 300.0: ANIONS					Analyst: JMT
Chloride	2500	150	mg/Kg	50	10/7/2021 11:19:13 PM

Refer to the QC Summary report and sample login checklist for flagged QC data and preservation information.

Qualifiers:

- * Value exceeds Maximum Contaminant Level.
- D Sample Diluted Due to Matrix
- H Holding times for preparation or analysis exceeded
- ND Not Detected at the Reporting Limit
- PQL Practical Quanitative Limit
- S % Recovery outside of range due to dilution or matrix

- B Analyte detected in the associated Method Blank
- E Value above quantitation range
- J Analyte detected below quantitation limits
- P Sample pH Not In Range
- RL Reporting Limit

Page 4 of 41

Analytical Report

Lab Order 2109H25

Date Reported: 10/15/2021

Hall Environmental Analysis Laboratory, Inc.

Client Sample ID: SS05

 Project:
 MC COM 160
 Collection Date: 9/28/2021 2:27:00 PM

 Lab ID:
 2109H25-005
 Matrix: SOIL
 Received Date: 9/30/2021 7:30:00 AM

Analyses	Result	PQL Qu	al Units	DF	Date Analyzed
EPA METHOD 8015M/D: DIESEL RANGE ORG	SANICS				Analyst: SB
Diesel Range Organics (DRO)	21	9.9	mg/Kg	1	10/8/2021 11:06:31 PM
Motor Oil Range Organics (MRO)	ND	49	mg/Kg	1	10/8/2021 11:06:31 PM
Surr: DNOP	107	70-130	%Rec	1	10/8/2021 11:06:31 PM
EPA METHOD 8015D: GASOLINE RANGE					Analyst: RAA
Gasoline Range Organics (GRO)	ND	5.0	mg/Kg	1	10/6/2021 12:29:29 AM
Surr: BFB	92.1	70-130	%Rec	1	10/6/2021 12:29:29 AM
EPA METHOD 8021B: VOLATILES					Analyst: RAA
Benzene	ND	0.025	mg/Kg	1	10/6/2021 12:29:29 AM
Toluene	ND	0.050	mg/Kg	1	10/6/2021 12:29:29 AM
Ethylbenzene	ND	0.050	mg/Kg	1	10/6/2021 12:29:29 AM
Xylenes, Total	ND	0.10	mg/Kg	1	10/6/2021 12:29:29 AM
Surr: 4-Bromofluorobenzene	81.9	70-130	%Rec	1	10/6/2021 12:29:29 AM
EPA METHOD 300.0: ANIONS					Analyst: JMT
Chloride	1400	60	mg/Kg	20	10/6/2021 9:04:11 PM

Refer to the QC Summary report and sample login checklist for flagged QC data and preservation information.

Qualifiers:

- Value exceeds Maximum Contaminant Level.
- D Sample Diluted Due to Matrix
- H Holding times for preparation or analysis exceeded
- ND Not Detected at the Reporting Limit
- PQL Practical Quantitative Limit
- S % Recovery outside of range due to dilution or matrix

- B Analyte detected in the associated Method Blank
- E Value above quantitation range
- J Analyte detected below quantitation limits
- P Sample pH Not In Range
- RL Reporting Limit

Page 5 of 41

Project:

Lab ID:

Analytical Report

Lab Order 2109H25

Date Reported: 10/15/2021

Hall Environmental Analysis Laboratory, Inc.

Client Sample ID: SS06

MC COM 160 Collection Date: 9/28/2021 2:31:00 PM 2109H25-006 Matrix: SOIL Received Date: 9/30/2021 7:30:00 AM

Analyses	Result	PQL Qua	Units	DF	Date Analyzed
EPA METHOD 8015M/D: DIESEL RANGE ORG	ANICS				Analyst: SB
Diesel Range Organics (DRO)	ND	9.6	mg/Kg	1	10/8/2021 11:30:45 PM
Motor Oil Range Organics (MRO)	ND	48	mg/Kg	1	10/8/2021 11:30:45 PM
Surr: DNOP	110	70-130	%Rec	1	10/8/2021 11:30:45 PM
EPA METHOD 8015D: GASOLINE RANGE					Analyst: RAA
Gasoline Range Organics (GRO)	ND	4.7	mg/Kg	1	10/6/2021 2:03:08 AM
Surr: BFB	95.2	70-130	%Rec	1	10/6/2021 2:03:08 AM
EPA METHOD 8021B: VOLATILES					Analyst: RAA
Benzene	ND	0.023	mg/Kg	1	10/6/2021 2:03:08 AM
Toluene	ND	0.047	mg/Kg	1	10/6/2021 2:03:08 AM
Ethylbenzene	ND	0.047	mg/Kg	1	10/6/2021 2:03:08 AM
Xylenes, Total	ND	0.094	mg/Kg	1	10/6/2021 2:03:08 AM
Surr: 4-Bromofluorobenzene	85.4	70-130	%Rec	1	10/6/2021 2:03:08 AM
EPA METHOD 300.0: ANIONS					Analyst: JMT
Chloride	620	59	mg/Kg	20	10/6/2021 9:16:36 PM

Refer to the QC Summary report and sample login checklist for flagged QC data and preservation information.

Qualifiers:

- Value exceeds Maximum Contaminant Level.
- D Sample Diluted Due to Matrix
- H Holding times for preparation or analysis exceeded
- ND Not Detected at the Reporting Limit
- PQL Practical Quanitative Limit
- S % Recovery outside of range due to dilution or matrix

- B Analyte detected in the associated Method Blank
- E Value above quantitation range
- J Analyte detected below quantitation limits
- P Sample pH Not In Range
- RL Reporting Limit

Page 6 of 41

Analytical Report
Lab Order 2109H25

Date Reported: 10/15/2021

Hall Environmental Analysis Laboratory, Inc.

CLIENT: WSP Client Sample ID: SS07

 Project:
 MC COM 160
 Collection Date: 9/28/2021 2:33:00 PM

 Lab ID:
 2109H25-007
 Matrix: SOIL
 Received Date: 9/30/2021 7:30:00 AM

Analyses	Result	PQL Qu	al Units	DF	Date Analyzed
EPA METHOD 8015M/D: DIESEL RANGE OR	GANICS				Analyst: SB
Diesel Range Organics (DRO)	ND	9.8	mg/Kg	1	10/8/2021 11:54:57 PM
Motor Oil Range Organics (MRO)	ND	49	mg/Kg	1	10/8/2021 11:54:57 PM
Surr: DNOP	107	70-130	%Rec	1	10/8/2021 11:54:57 PM
EPA METHOD 8015D: GASOLINE RANGE					Analyst: RAA
Gasoline Range Organics (GRO)	ND	4.6	mg/Kg	1	10/6/2021 2:26:29 AM
Surr: BFB	94.8	70-130	%Rec	1	10/6/2021 2:26:29 AM
EPA METHOD 8021B: VOLATILES					Analyst: RAA
Benzene	ND	0.023	mg/Kg	1	10/6/2021 2:26:29 AM
Toluene	ND	0.046	mg/Kg	1	10/6/2021 2:26:29 AM
Ethylbenzene	ND	0.046	mg/Kg	1	10/6/2021 2:26:29 AM
Xylenes, Total	ND	0.093	mg/Kg	1	10/6/2021 2:26:29 AM
Surr: 4-Bromofluorobenzene	84.7	70-130	%Rec	1	10/6/2021 2:26:29 AM
EPA METHOD 300.0: ANIONS					Analyst: JMT
Chloride	380	60	mg/Kg	20	10/6/2021 9:29:00 PM

Refer to the QC Summary report and sample login checklist for flagged QC data and preservation information.

Qualifiers:

- Value exceeds Maximum Contaminant Level.
- D Sample Diluted Due to Matrix
- H Holding times for preparation or analysis exceeded
- ND Not Detected at the Reporting Limit
- PQL Practical Quantitative Limit

- B Analyte detected in the associated Method Blank
- E Value above quantitation range
- J Analyte detected below quantitation limits
- P Sample pH Not In Range
- RL Reporting Limit

Page 7 of 41

Lab ID:

Project: MC COM 160

2109H25-008

Analytical Report

Lab Order **2109H25**

Date Reported: 10/15/2021

Hall Environmental Analysis Laboratory, Inc.

Client Sample ID: SS08

Collection Date: 9/28/2021 2:35:00 PM Received Date: 9/30/2021 7:30:00 AM

Analyses	Result	PQL Qu	al Units	DF	Date Analyzed
EPA METHOD 8015M/D: DIESEL RANGE (Analyst: SB				
Diesel Range Organics (DRO)	210	9.4	mg/Kg	1	10/9/2021 12:19:06 AM
Motor Oil Range Organics (MRO)	150	47	mg/Kg	1	10/9/2021 12:19:06 AM
Surr: DNOP	113	70-130	%Rec	1	10/9/2021 12:19:06 AM
EPA METHOD 8015D: GASOLINE RANGE					Analyst: RAA
Gasoline Range Organics (GRO)	ND	24	mg/Kg	5	10/6/2021 2:49:58 AM
Surr: BFB	94.7	70-130	%Rec	5	10/6/2021 2:49:58 AM
EPA METHOD 8021B: VOLATILES					Analyst: RAA
Benzene	ND	0.12	mg/Kg	5	10/6/2021 2:49:58 AM
Toluene	ND	0.24	mg/Kg	5	10/6/2021 2:49:58 AM
Ethylbenzene	ND	0.24	mg/Kg	5	10/6/2021 2:49:58 AM
Xylenes, Total	ND	0.48	mg/Kg	5	10/6/2021 2:49:58 AM
Surr: 4-Bromofluorobenzene	85.0	70-130	%Rec	5	10/6/2021 2:49:58 AM
EPA METHOD 300.0: ANIONS					Analyst: JMT
Chloride	2100	60	mg/Kg	20	10/6/2021 9:41:24 PM

Matrix: SOIL

Refer to the QC Summary report and sample login checklist for flagged QC data and preservation information.

Qualifiers:

- Value exceeds Maximum Contaminant Level.
- D Sample Diluted Due to Matrix
- H Holding times for preparation or analysis exceeded
- ND Not Detected at the Reporting Limit
- PQL Practical Quanitative Limit

- B Analyte detected in the associated Method Blank
- E Value above quantitation range
- J Analyte detected below quantitation limits
- P Sample pH Not In Range
- RL Reporting Limit

Page 8 of 41

Analytical Report

Lab Order 2109H25

Date Reported: 10/15/2021

Hall Environmental Analysis Laboratory, Inc.

CLIENT: WSP Client Sample ID: SS09

 Project:
 MC COM 160
 Collection Date: 9/28/2021 2:37:00 PM

 Lab ID:
 2109H25-009
 Matrix: SOIL
 Received Date: 9/30/2021 7:30:00 AM

Analyses	Result	PQL Qu	al Units	DF	Date Analyzed
EPA METHOD 8015M/D: DIESEL RANGE ORGANICS					Analyst: SB
Diesel Range Organics (DRO)	ND	9.9	mg/Kg	1	10/9/2021 12:43:18 AM
Motor Oil Range Organics (MRO)	ND	50	mg/Kg	1	10/9/2021 12:43:18 AM
Surr: DNOP	112	70-130	%Rec	1	10/9/2021 12:43:18 AM
EPA METHOD 8015D: GASOLINE RANGE					Analyst: RAA
Gasoline Range Organics (GRO)	ND	4.8	mg/Kg	1	10/6/2021 3:13:37 AM
Surr: BFB	92.8	70-130	%Rec	1	10/6/2021 3:13:37 AM
EPA METHOD 8021B: VOLATILES					Analyst: RAA
Benzene	ND	0.024	mg/Kg	1	10/6/2021 3:13:37 AM
Toluene	ND	0.048	mg/Kg	1	10/6/2021 3:13:37 AM
Ethylbenzene	ND	0.048	mg/Kg	1	10/6/2021 3:13:37 AM
Xylenes, Total	ND	0.097	mg/Kg	1	10/6/2021 3:13:37 AM
Surr: 4-Bromofluorobenzene	82.6	70-130	%Rec	1	10/6/2021 3:13:37 AM
EPA METHOD 300.0: ANIONS					Analyst: JMT
Chloride	130	60	mg/Kg	20	10/6/2021 9:53:49 PM

Refer to the QC Summary report and sample login checklist for flagged QC data and preservation information.

Qualifiers:

- Value exceeds Maximum Contaminant Level.
- D Sample Diluted Due to Matrix
- H Holding times for preparation or analysis exceeded
- ND Not Detected at the Reporting Limit
- PQL Practical Quantitative Limit
- S % Recovery outside of range due to dilution or matrix

- B Analyte detected in the associated Method Blank
- E Value above quantitation range
- J Analyte detected below quantitation limits
- P Sample pH Not In Range
- RL Reporting Limit

Page 9 of 41

Analytical Report

Lab Order **2109H25**Date Reported: **10/15/2021**

Hall Environmental Analysis Laboratory, Inc.

CLIENT: WSP Client Sample ID: SS10

 Project:
 MC COM 160
 Collection Date: 9/28/2021 2:39:00 PM

 Lab ID:
 2109H25-010
 Matrix: SOIL
 Received Date: 9/30/2021 7:30:00 AM

Analyses	Result	PQL Qu	al Units	DF	Date Analyzed
EPA METHOD 8015M/D: DIESEL RANGE ORG	Analyst: SB				
Diesel Range Organics (DRO)	150	9.1	mg/Kg	1	10/9/2021 1:55:58 AM
Motor Oil Range Organics (MRO)	130	45	mg/Kg	1	10/9/2021 1:55:58 AM
Surr: DNOP	107	70-130	%Rec	1	10/9/2021 1:55:58 AM
EPA METHOD 8015D: GASOLINE RANGE					Analyst: mb
Gasoline Range Organics (GRO)	ND	24	mg/Kg	5	10/5/2021 10:19:00 AM
Surr: BFB	110	70-130	%Rec	5	10/5/2021 10:19:00 AM
EPA METHOD 8021B: VOLATILES					Analyst: mb
Benzene	ND	0.12	mg/Kg	5	10/5/2021 10:19:00 AM
Toluene	ND	0.24	mg/Kg	5	10/5/2021 10:19:00 AM
Ethylbenzene	ND	0.24	mg/Kg	5	10/5/2021 10:19:00 AM
Xylenes, Total	ND	0.48	mg/Kg	5	10/5/2021 10:19:00 AM
Surr: 4-Bromofluorobenzene	97.5	70-130	%Rec	5	10/5/2021 10:19:00 AM
EPA METHOD 300.0: ANIONS					Analyst: JMT
Chloride	2200	60	mg/Kg	20	10/6/2021 10:31:02 PM

Refer to the QC Summary report and sample login checklist for flagged QC data and preservation information.

Qualifiers:

- Value exceeds Maximum Contaminant Level.
- D Sample Diluted Due to Matrix
- H Holding times for preparation or analysis exceeded
- ND Not Detected at the Reporting Limit
- PQL Practical Quanitative Limit

- B Analyte detected in the associated Method Blank
- E Value above quantitation range
- J Analyte detected below quantitation limits
- P Sample pH Not In Range
- RL Reporting Limit

Page 10 of 41

Lab Order 2109H25

Hall Environmental Analysis Laboratory, Inc.

Date Reported: 10/15/2021

CLIENT: WSP Client Sample ID: SS11

 Project:
 MC COM 160
 Collection Date: 9/28/2021 2:41:00 PM

 Lab ID:
 2109H25-011
 Matrix: SOIL
 Received Date: 9/30/2021 7:30:00 AM

Analyses	Result	PQL Qu	al Units	DF	Date Analyzed
EPA METHOD 8015M/D: DIESEL RANGE ORG	Analyst: SB				
Diesel Range Organics (DRO)	330	10	mg/Kg	1	10/9/2021 4:43:12 PM
Motor Oil Range Organics (MRO)	270	50	mg/Kg	1	10/9/2021 4:43:12 PM
Surr: DNOP	115	70-130	%Rec	1	10/9/2021 4:43:12 PM
EPA METHOD 8015D: GASOLINE RANGE					Analyst: mb
Gasoline Range Organics (GRO)	ND	23	mg/Kg	5	10/5/2021 11:18:00 AM
Surr: BFB	109	70-130	%Rec	5	10/5/2021 11:18:00 AM
EPA METHOD 8021B: VOLATILES					Analyst: mb
Benzene	ND	0.12	mg/Kg	5	10/5/2021 11:18:00 AM
Toluene	ND	0.23	mg/Kg	5	10/5/2021 11:18:00 AM
Ethylbenzene	ND	0.23	mg/Kg	5	10/5/2021 11:18:00 AM
Xylenes, Total	ND	0.47	mg/Kg	5	10/5/2021 11:18:00 AM
Surr: 4-Bromofluorobenzene	96.9	70-130	%Rec	5	10/5/2021 11:18:00 AM
EPA METHOD 300.0: ANIONS					Analyst: JMT
Chloride	2700	150	mg/Kg	50	10/7/2021 11:31:38 PM

Refer to the QC Summary report and sample login checklist for flagged QC data and preservation information.

Qualifiers:

- Value exceeds Maximum Contaminant Level.
- D Sample Diluted Due to Matrix
- H Holding times for preparation or analysis exceeded
- ND Not Detected at the Reporting Limit
- PQL Practical Quanitative Limit

- B Analyte detected in the associated Method Blank
- E Value above quantitation range
- J Analyte detected below quantitation limits
- P Sample pH Not In Range
- RL Reporting Limit

Page 11 of 41

Lab Order **2109H25**Date Reported: **10/15/2021**

Hall Environmental Analysis Laboratory, Inc.

CLIENT: WSP Client Sample ID: SS12

 Project:
 MC COM 160
 Collection Date: 9/28/2021 2:43:00 PM

 Lab ID:
 2109H25-012
 Matrix: SOIL
 Received Date: 9/30/2021 7:30:00 AM

Analyses	Result	PQL Qu	al Units	DF	Date Analyzed
EPA METHOD 8015M/D: DIESEL RANGE ORG	Analyst: SB				
Diesel Range Organics (DRO)	54	9.6	mg/Kg	1	10/9/2021 3:08:25 AM
Motor Oil Range Organics (MRO)	56	48	mg/Kg	1	10/9/2021 3:08:25 AM
Surr: DNOP	104	70-130	%Rec	1	10/9/2021 3:08:25 AM
EPA METHOD 8015D: GASOLINE RANGE					Analyst: mb
Gasoline Range Organics (GRO)	ND	4.7	mg/Kg	1	10/5/2021 12:16:00 PM
Surr: BFB	101	70-130	%Rec	1	10/5/2021 12:16:00 PM
EPA METHOD 8021B: VOLATILES					Analyst: mb
Benzene	ND	0.024	mg/Kg	1	10/5/2021 12:16:00 PM
Toluene	ND	0.047	mg/Kg	1	10/5/2021 12:16:00 PM
Ethylbenzene	ND	0.047	mg/Kg	1	10/5/2021 12:16:00 PM
Xylenes, Total	ND	0.095	mg/Kg	1	10/5/2021 12:16:00 PM
Surr: 4-Bromofluorobenzene	91.6	70-130	%Rec	1	10/5/2021 12:16:00 PM
EPA METHOD 300.0: ANIONS					Analyst: JMT
Chloride	2100	60	mg/Kg	20	10/6/2021 10:55:51 PM

Refer to the QC Summary report and sample login checklist for flagged QC data and preservation information.

Qualifiers:

- Value exceeds Maximum Contaminant Level.
- D Sample Diluted Due to Matrix
- H Holding times for preparation or analysis exceeded
- ND Not Detected at the Reporting Limit
- PQL Practical Quanitative Limit
- S % Recovery outside of range due to dilution or matrix

- B Analyte detected in the associated Method Blank
- E Value above quantitation range
- J Analyte detected below quantitation limits
- P Sample pH Not In Range
- RL Reporting Limit

Page 12 of 41

CLIENT: WSP

Analytical Report

Lab Order **2109H25**

Date Reported: 10/15/2021

Hall Environmental Analysis Laboratory, Inc.

Client Sample ID: SS13

 Project:
 MC COM 160
 Collection Date: 9/28/2021 2:45:00 PM

 Lab ID:
 2109H25-013
 Matrix: SOIL
 Received Date: 9/30/2021 7:30:00 AM

Analyses	Result	PQL Qu	al Units	DF	Date Analyzed
EPA METHOD 8015M/D: DIESEL RANGE ORG	Analyst: SB				
Diesel Range Organics (DRO)	ND	8.6	mg/Kg	1	10/9/2021 3:32:30 AM
Motor Oil Range Organics (MRO)	ND	43	mg/Kg	1	10/9/2021 3:32:30 AM
Surr: DNOP	103	70-130	%Rec	1	10/9/2021 3:32:30 AM
EPA METHOD 8015D: GASOLINE RANGE					Analyst: mb
Gasoline Range Organics (GRO)	ND	4.7	mg/Kg	1	10/5/2021 12:36:00 PM
Surr: BFB	105	70-130	%Rec	1	10/5/2021 12:36:00 PM
EPA METHOD 8021B: VOLATILES					Analyst: mb
Benzene	ND	0.024	mg/Kg	1	10/5/2021 12:36:00 PM
Toluene	ND	0.047	mg/Kg	1	10/5/2021 12:36:00 PM
Ethylbenzene	ND	0.047	mg/Kg	1	10/5/2021 12:36:00 PM
Xylenes, Total	ND	0.094	mg/Kg	1	10/5/2021 12:36:00 PM
Surr: 4-Bromofluorobenzene	89.1	70-130	%Rec	1	10/5/2021 12:36:00 PM
EPA METHOD 300.0: ANIONS					Analyst: JMT
Chloride	860	60	mg/Kg	20	10/6/2021 11:08:15 PM

Refer to the QC Summary report and sample login checklist for flagged QC data and preservation information.

Qualifiers:

- Value exceeds Maximum Contaminant Level.
- D Sample Diluted Due to Matrix
- H Holding times for preparation or analysis exceeded
- ND Not Detected at the Reporting Limit
- PQL Practical Quanitative Limit
- S % Recovery outside of range due to dilution or matrix

- B Analyte detected in the associated Method Blank
- E Value above quantitation range
- J Analyte detected below quantitation limits
- P Sample pH Not In Range
- RL Reporting Limit

Page 13 of 41

Lab Order 2109H25

Hall Environmental Analysis Laboratory, Inc.

Date Reported: 10/15/2021

CLIENT: WSP Client Sample ID: SS14

 Project:
 MC COM 160
 Collection Date: 9/28/2021 2:47:00 PM

 Lab ID:
 2109H25-014
 Matrix: SOIL
 Received Date: 9/30/2021 7:30:00 AM

Analyses	Result	PQL Qu	al Units	DF	Date Analyzed
EPA METHOD 8015M/D: DIESEL RANGE ORG	Analyst: SB				
Diesel Range Organics (DRO)	ND	9.2	mg/Kg	1	10/9/2021 4:20:35 AM
Motor Oil Range Organics (MRO)	ND	46	mg/Kg	1	10/9/2021 4:20:35 AM
Surr: DNOP	104	70-130	%Rec	1	10/9/2021 4:20:35 AM
EPA METHOD 8015D: GASOLINE RANGE					Analyst: mb
Gasoline Range Organics (GRO)	ND	4.9	mg/Kg	1	10/5/2021 12:56:00 PM
Surr: BFB	98.8	70-130	%Rec	1	10/5/2021 12:56:00 PM
EPA METHOD 8021B: VOLATILES					Analyst: mb
Benzene	ND	0.025	mg/Kg	1	10/5/2021 12:56:00 PM
Toluene	ND	0.049	mg/Kg	1	10/5/2021 12:56:00 PM
Ethylbenzene	ND	0.049	mg/Kg	1	10/5/2021 12:56:00 PM
Xylenes, Total	ND	0.098	mg/Kg	1	10/5/2021 12:56:00 PM
Surr: 4-Bromofluorobenzene	91.1	70-130	%Rec	1	10/5/2021 12:56:00 PM
EPA METHOD 300.0: ANIONS					Analyst: JMT
Chloride	80	60	mg/Kg	20	10/6/2021 11:20:40 PM

Refer to the QC Summary report and sample login checklist for flagged QC data and preservation information.

Qualifiers:

- Value exceeds Maximum Contaminant Level.
- D Sample Diluted Due to Matrix
- H Holding times for preparation or analysis exceeded
- ND Not Detected at the Reporting Limit
- PQL Practical Quanitative Limit

- B Analyte detected in the associated Method Blank
- E Value above quantitation range
- J Analyte detected below quantitation limits
- P Sample pH Not In Range
- RL Reporting Limit

Page 14 of 41

Lab Order **2109H25**Date Reported: **10/15/2021**

Hall Environmental Analysis Laboratory, Inc.

CLIENT: WSP Client Sample ID: SS15

 Project:
 MC COM 160
 Collection Date: 9/28/2021 2:49:00 PM

 Lab ID:
 2109H25-015
 Matrix: SOIL
 Received Date: 9/30/2021 7:30:00 AM

Analyses	Result	PQL Qu	al Units	DF	Date Analyzed
EPA METHOD 8015M/D: DIESEL RANGE O	Analyst: SB				
Diesel Range Organics (DRO)	150	9.5	mg/Kg	1	10/9/2021 4:44:36 AM
Motor Oil Range Organics (MRO)	130	47	mg/Kg	1	10/9/2021 4:44:36 AM
Surr: DNOP	108	70-130	%Rec	1	10/9/2021 4:44:36 AM
EPA METHOD 8015D: GASOLINE RANGE					Analyst: mb
Gasoline Range Organics (GRO)	ND	24	mg/Kg	5	10/5/2021 1:15:00 PM
Surr: BFB	112	70-130	%Rec	5	10/5/2021 1:15:00 PM
EPA METHOD 8021B: VOLATILES					Analyst: mb
Benzene	ND	0.12	mg/Kg	5	10/5/2021 1:15:00 PM
Toluene	ND	0.24	mg/Kg	5	10/5/2021 1:15:00 PM
Ethylbenzene	ND	0.24	mg/Kg	5	10/5/2021 1:15:00 PM
Xylenes, Total	ND	0.48	mg/Kg	5	10/5/2021 1:15:00 PM
Surr: 4-Bromofluorobenzene	98.2	70-130	%Rec	5	10/5/2021 1:15:00 PM
EPA METHOD 300.0: ANIONS					Analyst: JMT
Chloride	2200	60	mg/Kg	20	10/6/2021 11:33:04 PM

Refer to the QC Summary report and sample login checklist for flagged QC data and preservation information.

Qualifiers:

- Value exceeds Maximum Contaminant Level.
- D Sample Diluted Due to Matrix
- H Holding times for preparation or analysis exceeded
- ND Not Detected at the Reporting Limit
- PQL Practical Quanitative Limit
- S % Recovery outside of range due to dilution or matrix

- B Analyte detected in the associated Method Blank
- E Value above quantitation range
- J Analyte detected below quantitation limits
- P Sample pH Not In Range
- RL Reporting Limit

Page 15 of 41

Lab Order **2109H25**

Date Reported: 10/15/2021

Hall Environmental Analysis Laboratory, Inc.

CLIENT: WSP Client Sample ID: SS16

 Project:
 MC COM 160
 Collection Date: 9/28/2021 2:50:00 PM

 Lab ID:
 2109H25-016
 Matrix: SOIL
 Received Date: 9/30/2021 7:30:00 AM

Analyses	Result	PQL Qu	al Units	DF	Date Analyzed
EPA METHOD 8015M/D: DIESEL RANGE O	Analyst: SB				
Diesel Range Organics (DRO)	47	9.5	mg/Kg	1	10/9/2021 5:08:35 AM
Motor Oil Range Organics (MRO)	61	47	mg/Kg	1	10/9/2021 5:08:35 AM
Surr: DNOP	104	70-130	%Rec	1	10/9/2021 5:08:35 AM
EPA METHOD 8015D: GASOLINE RANGE					Analyst: mb
Gasoline Range Organics (GRO)	ND	5.0	mg/Kg	1	10/5/2021 1:35:00 PM
Surr: BFB	101	70-130	%Rec	1	10/5/2021 1:35:00 PM
EPA METHOD 8021B: VOLATILES					Analyst: mb
Benzene	ND	0.025	mg/Kg	1	10/5/2021 1:35:00 PM
Toluene	ND	0.050	mg/Kg	1	10/5/2021 1:35:00 PM
Ethylbenzene	ND	0.050	mg/Kg	1	10/5/2021 1:35:00 PM
Xylenes, Total	ND	0.10	mg/Kg	1	10/5/2021 1:35:00 PM
Surr: 4-Bromofluorobenzene	86.2	70-130	%Rec	1	10/5/2021 1:35:00 PM
EPA METHOD 300.0: ANIONS					Analyst: JMT
Chloride	870	60	mg/Kg	20	10/6/2021 11:45:29 PM

Refer to the QC Summary report and sample login checklist for flagged QC data and preservation information.

Qualifiers:

- Value exceeds Maximum Contaminant Level.
- D Sample Diluted Due to Matrix
- H Holding times for preparation or analysis exceeded
- ND Not Detected at the Reporting Limit
- PQL Practical Quanitative Limit
- S % Recovery outside of range due to dilution or matrix

- B Analyte detected in the associated Method Blank
- E Value above quantitation range
- J Analyte detected below quantitation limits
- P Sample pH Not In Range
- RL Reporting Limit

Page 16 of 41

Lab Order 2109H25

Hall Environmental Analysis Laboratory, Inc. Date Reported: 10/15/2021

CLIENT: WSP Client Sample ID: SS17

 Project:
 MC COM 160
 Collection Date: 9/28/2021 2:42:00 PM

 Lab ID:
 2109H25-017
 Matrix: SOIL
 Received Date: 9/30/2021 7:30:00 AM

Analyses	Result	PQL Qu	al Units	DF	Date Analyzed
EPA METHOD 8015M/D: DIESEL RANGE ORG	Analyst: SB				
Diesel Range Organics (DRO)	92	9.5	mg/Kg	1	10/9/2021 4:19:14 PM
Motor Oil Range Organics (MRO)	130	47	mg/Kg	1	10/9/2021 4:19:14 PM
Surr: DNOP	110	70-130	%Rec	1	10/9/2021 4:19:14 PM
EPA METHOD 8015D: GASOLINE RANGE					Analyst: mb
Gasoline Range Organics (GRO)	ND	4.9	mg/Kg	1	10/5/2021 1:54:00 PM
Surr: BFB	107	70-130	%Rec	1	10/5/2021 1:54:00 PM
EPA METHOD 8021B: VOLATILES					Analyst: mb
Benzene	ND	0.025	mg/Kg	1	10/5/2021 1:54:00 PM
Toluene	ND	0.049	mg/Kg	1	10/5/2021 1:54:00 PM
Ethylbenzene	ND	0.049	mg/Kg	1	10/5/2021 1:54:00 PM
Xylenes, Total	ND	0.099	mg/Kg	1	10/5/2021 1:54:00 PM
Surr: 4-Bromofluorobenzene	90.9	70-130	%Rec	1	10/5/2021 1:54:00 PM
EPA METHOD 300.0: ANIONS					Analyst: JMT
Chloride	2100	59	mg/Kg	20	10/6/2021 11:57:53 PM

Refer to the QC Summary report and sample login checklist for flagged QC data and preservation information.

Qualifiers:

- Value exceeds Maximum Contaminant Level.
- D Sample Diluted Due to Matrix
- H Holding times for preparation or analysis exceeded
- ND Not Detected at the Reporting Limit
- PQL Practical Quantitative Limit
- S % Recovery outside of range due to dilution or matrix

- B Analyte detected in the associated Method Blank
- E Value above quantitation range
- J Analyte detected below quantitation limits
- P Sample pH Not In Range
- RL Reporting Limit

Page 17 of 41

Analytical Report
Lab Order 2109H25

Date Reported: 10/15/2021

Hall Environmental Analysis Laboratory, Inc.

CLIENT: WSP Client Sample ID: SS18

 Project:
 MC COM 160
 Collection Date: 9/28/2021 2:53:00 PM

 Lab ID:
 2109H25-018
 Matrix: SOIL
 Received Date: 9/30/2021 7:30:00 AM

Analyses	Result	PQL Qu	al Units	DF	Date Analyzed
EPA METHOD 8015M/D: DIESEL RANGE (Analyst: SB				
Diesel Range Organics (DRO)	76	10	mg/Kg	1	10/9/2021 5:32:30 AM
Motor Oil Range Organics (MRO)	140	50	mg/Kg	1	10/9/2021 5:32:30 AM
Surr: DNOP	108	70-130	%Rec	1	10/9/2021 5:32:30 AM
EPA METHOD 8015D: GASOLINE RANGE					Analyst: mb
Gasoline Range Organics (GRO)	ND	4.8	mg/Kg	1	10/5/2021 2:14:00 PM
Surr: BFB	102	70-130	%Rec	1	10/5/2021 2:14:00 PM
EPA METHOD 8021B: VOLATILES					Analyst: mb
Benzene	ND	0.024	mg/Kg	1	10/5/2021 2:14:00 PM
Toluene	ND	0.048	mg/Kg	1	10/5/2021 2:14:00 PM
Ethylbenzene	ND	0.048	mg/Kg	1	10/5/2021 2:14:00 PM
Xylenes, Total	ND	0.097	mg/Kg	1	10/5/2021 2:14:00 PM
Surr: 4-Bromofluorobenzene	92.8	70-130	%Rec	1	10/5/2021 2:14:00 PM
EPA METHOD 300.0: ANIONS					Analyst: JMT
Chloride	630	60	mg/Kg	20	10/7/2021 12:10:18 AM

Refer to the QC Summary report and sample login checklist for flagged QC data and preservation information.

Qualifiers:

- Value exceeds Maximum Contaminant Level.
- D Sample Diluted Due to Matrix
- H Holding times for preparation or analysis exceeded
- ND Not Detected at the Reporting Limit
- PQL Practical Quantitative Limit

- B Analyte detected in the associated Method Blank
- E Value above quantitation range
- J Analyte detected below quantitation limits
- P Sample pH Not In Range
- RL Reporting Limit

Page 18 of 41

Analytical Report Lab Order 2109H25

Date Reported: 10/15/2021

Hall Environmental Analysis Laboratory, Inc.

CLIENT: WSP Client Sample ID: SS19

 Project:
 MC COM 160
 Collection Date: 9/28/2021 2:56:00 PM

 Lab ID:
 2109H25-019
 Matrix: SOIL
 Received Date: 9/30/2021 7:30:00 AM

Analyses	Result	PQL Qu	al Units	DF	Date Analyzed
EPA METHOD 8015M/D: DIESEL RANGE ORG	Analyst: SB				
Diesel Range Organics (DRO)	9.8	9.2	mg/Kg	1	10/9/2021 5:56:26 AM
Motor Oil Range Organics (MRO)	ND	46	mg/Kg	1	10/9/2021 5:56:26 AM
Surr: DNOP	104	70-130	%Rec	1	10/9/2021 5:56:26 AM
EPA METHOD 8015D: GASOLINE RANGE					Analyst: mb
Gasoline Range Organics (GRO)	ND	4.7	mg/Kg	1	10/5/2021 2:34:00 PM
Surr: BFB	107	70-130	%Rec	1	10/5/2021 2:34:00 PM
EPA METHOD 8021B: VOLATILES					Analyst: mb
Benzene	ND	0.024	mg/Kg	1	10/5/2021 2:34:00 PM
Toluene	ND	0.047	mg/Kg	1	10/5/2021 2:34:00 PM
Ethylbenzene	ND	0.047	mg/Kg	1	10/5/2021 2:34:00 PM
Xylenes, Total	ND	0.095	mg/Kg	1	10/5/2021 2:34:00 PM
Surr: 4-Bromofluorobenzene	92.4	70-130	%Rec	1	10/5/2021 2:34:00 PM
EPA METHOD 300.0: ANIONS					Analyst: JMT
Chloride	1500	60	mg/Kg	20	10/7/2021 12:22:42 AM

Refer to the QC Summary report and sample login checklist for flagged QC data and preservation information.

Qualifiers:

- Value exceeds Maximum Contaminant Level.
- D Sample Diluted Due to Matrix
- H Holding times for preparation or analysis exceeded
- ND Not Detected at the Reporting Limit
- PQL Practical Quantitative Limit
- S % Recovery outside of range due to dilution or matrix

- B Analyte detected in the associated Method Blank
- E Value above quantitation range
- J Analyte detected below quantitation limits
- P Sample pH Not In Range
- RL Reporting Limit

Page 19 of 41

Lab Order 2109H25

Date Reported: 10/15/2021

Hall Environmental Analysis Laboratory, Inc.

CLIENT: WSP Client Sample ID: SS20

 Project:
 MC COM 160
 Collection Date: 9/28/2021 2:57:00 PM

 Lab ID:
 2109H25-020
 Matrix: SOIL
 Received Date: 9/30/2021 7:30:00 AM

Analyses	Result	PQL Qu	al Units	DF	Date Analyzed
EPA METHOD 8015M/D: DIESEL RANGE ORG	Analyst: SB				
Diesel Range Organics (DRO)	70	9.3	mg/Kg	1	10/9/2021 6:20:13 AM
Motor Oil Range Organics (MRO)	67	47	mg/Kg	1	10/9/2021 6:20:13 AM
Surr: DNOP	105	70-130	%Rec	1	10/9/2021 6:20:13 AM
EPA METHOD 8015D: GASOLINE RANGE					Analyst: mb
Gasoline Range Organics (GRO)	ND	5.0	mg/Kg	1	10/5/2021 3:33:00 PM
Surr: BFB	101	70-130	%Rec	1	10/5/2021 3:33:00 PM
EPA METHOD 8021B: VOLATILES					Analyst: mb
Benzene	ND	0.025	mg/Kg	1	10/5/2021 3:33:00 PM
Toluene	ND	0.050	mg/Kg	1	10/5/2021 3:33:00 PM
Ethylbenzene	ND	0.050	mg/Kg	1	10/5/2021 3:33:00 PM
Xylenes, Total	ND	0.099	mg/Kg	1	10/5/2021 3:33:00 PM
Surr: 4-Bromofluorobenzene	89.1	70-130	%Rec	1	10/5/2021 3:33:00 PM
EPA METHOD 300.0: ANIONS					Analyst: JMT
Chloride	3100	150	mg/Kg	50	10/7/2021 11:44:02 PM

Refer to the QC Summary report and sample login checklist for flagged QC data and preservation information.

Qualifiers:

- Value exceeds Maximum Contaminant Level.
- D Sample Diluted Due to Matrix
- H Holding times for preparation or analysis exceeded
- ND Not Detected at the Reporting Limit
- PQL Practical Quanitative Limit
- S % Recovery outside of range due to dilution or matrix

- B Analyte detected in the associated Method Blank
- E Value above quantitation range
- J Analyte detected below quantitation limits
- P Sample pH Not In Range
- RL Reporting Limit

Page 20 of 41

Lab Order **2109H25**Date Reported: **10/15/2021**

Hall Environmental Analysis Laboratory, Inc.

CLIENT: WSP Client Sample ID: SS21

 Project:
 MC COM 160
 Collection Date: 9/28/2021 2:59:00 PM

 Lab ID:
 2109H25-021
 Matrix: SOIL
 Received Date: 9/30/2021 7:30:00 AM

Analyses	Result	PQL Qu	al Units	DF	Date Analyzed
EPA METHOD 8015M/D: DIESEL RANGE ORG	Analyst: SB				
Diesel Range Organics (DRO)	10	8.9	mg/Kg	1	10/9/2021 6:43:51 AM
Motor Oil Range Organics (MRO)	ND	44	mg/Kg	1	10/9/2021 6:43:51 AM
Surr: DNOP	105	70-130	%Rec	1	10/9/2021 6:43:51 AM
EPA METHOD 8015D: GASOLINE RANGE					Analyst: mb
Gasoline Range Organics (GRO)	ND	4.8	mg/Kg	1	10/5/2021 3:52:00 PM
Surr: BFB	96.1	70-130	%Rec	1	10/5/2021 3:52:00 PM
EPA METHOD 8021B: VOLATILES					Analyst: mb
Benzene	ND	0.024	mg/Kg	1	10/5/2021 3:52:00 PM
Toluene	ND	0.048	mg/Kg	1	10/5/2021 3:52:00 PM
Ethylbenzene	ND	0.048	mg/Kg	1	10/5/2021 3:52:00 PM
Xylenes, Total	ND	0.097	mg/Kg	1	10/5/2021 3:52:00 PM
Surr: 4-Bromofluorobenzene	87.8	70-130	%Rec	1	10/5/2021 3:52:00 PM
EPA METHOD 300.0: ANIONS					Analyst: VP
Chloride	520	60	mg/Kg	20	10/7/2021 2:32:16 PM

Refer to the QC Summary report and sample login checklist for flagged QC data and preservation information.

Qualifiers:

- Value exceeds Maximum Contaminant Level.
- D Sample Diluted Due to Matrix
- H Holding times for preparation or analysis exceeded
- ND Not Detected at the Reporting Limit
- PQL Practical Quantitative Limit
- S % Recovery outside of range due to dilution or matrix

- B Analyte detected in the associated Method Blank
- E Value above quantitation range
- J Analyte detected below quantitation limits
- P Sample pH Not In Range
- RL Reporting Limit

Page 21 of 41

CLIENT: WSP

Analytical Report

Lab Order **2109H25**

Date Reported: 10/15/2021

Hall Environmental Analysis Laboratory, Inc.

Client Sample ID: SS22

 Project:
 MC COM 160
 Collection Date: 9/28/2021 3:00:00 PM

 Lab ID:
 2109H25-022
 Matrix: SOIL
 Received Date: 9/30/2021 7:30:00 AM

Analyses	Result	PQL Qual	Units	DF	Date Analyzed
EPA METHOD 8015M/D: DIESEL RANGE ORGA	Analyst: SB				
Diesel Range Organics (DRO)	150	9.6	mg/Kg	1	10/9/2021 7:07:36 AM
Motor Oil Range Organics (MRO)	150	48	mg/Kg	1	10/9/2021 7:07:36 AM
Surr: DNOP	114	70-130	%Rec	1	10/9/2021 7:07:36 AM
EPA METHOD 8015D: GASOLINE RANGE					Analyst: mb
Gasoline Range Organics (GRO)	ND	24	mg/Kg	5	10/5/2021 4:12:00 PM
Surr: BFB	110	70-130	%Rec	5	10/5/2021 4:12:00 PM
EPA METHOD 8021B: VOLATILES					Analyst: mb
Benzene	ND	0.12	mg/Kg	5	10/5/2021 4:12:00 PM
Toluene	ND	0.24	mg/Kg	5	10/5/2021 4:12:00 PM
Ethylbenzene	ND	0.24	mg/Kg	5	10/5/2021 4:12:00 PM
Xylenes, Total	ND	0.48	mg/Kg	5	10/5/2021 4:12:00 PM
Surr: 4-Bromofluorobenzene	96.5	70-130	%Rec	5	10/5/2021 4:12:00 PM
EPA METHOD 300.0: ANIONS					Analyst: VP
Chloride	960	60	mg/Kg	20	10/7/2021 3:09:29 PM

Refer to the QC Summary report and sample login checklist for flagged QC data and preservation information.

Qualifiers:

- Value exceeds Maximum Contaminant Level.
- D Sample Diluted Due to Matrix
- H Holding times for preparation or analysis exceeded
- ND Not Detected at the Reporting Limit
- PQL Practical Quantitative Limit
- S % Recovery outside of range due to dilution or matrix

- B Analyte detected in the associated Method Blank
- E Value above quantitation range
- J Analyte detected below quantitation limits
- P Sample pH Not In Range
- RL Reporting Limit

Page 22 of 41

CLIENT: WSP

Analytical Report

Lab Order 2109H25

Date Reported: 10/15/2021

Hall Environmental Analysis Laboratory, Inc.

Client Sample ID: SS23

 Project:
 MC COM 160
 Collection Date: 9/28/2021 3:02:00 PM

 Lab ID:
 2109H25-023
 Matrix: SOIL
 Received Date: 9/30/2021 7:30:00 AM

Analyses	Result	PQL Qu	al Units	DF	Date Analyzed
EPA METHOD 8015M/D: DIESEL RANGE OR	GANICS				Analyst: SB
Diesel Range Organics (DRO)	ND	9.1	mg/Kg	1	10/9/2021 7:31:21 AM
Motor Oil Range Organics (MRO)	ND	46	mg/Kg	1	10/9/2021 7:31:21 AM
Surr: DNOP	103	70-130	%Rec	1	10/9/2021 7:31:21 AM
EPA METHOD 8015D: GASOLINE RANGE					Analyst: mb
Gasoline Range Organics (GRO)	ND	4.7	mg/Kg	1	10/5/2021 4:32:00 PM
Surr: BFB	102	70-130	%Rec	1	10/5/2021 4:32:00 PM
EPA METHOD 8021B: VOLATILES					Analyst: mb
Benzene	ND	0.024	mg/Kg	1	10/5/2021 4:32:00 PM
Toluene	ND	0.047	mg/Kg	1	10/5/2021 4:32:00 PM
Ethylbenzene	ND	0.047	mg/Kg	1	10/5/2021 4:32:00 PM
Xylenes, Total	ND	0.095	mg/Kg	1	10/5/2021 4:32:00 PM
Surr: 4-Bromofluorobenzene	90.4	70-130	%Rec	1	10/5/2021 4:32:00 PM
EPA METHOD 300.0: ANIONS					Analyst: VP
Chloride	230	60	mg/Kg	20	10/7/2021 3:46:45 PM

Refer to the QC Summary report and sample login checklist for flagged QC data and preservation information.

Qualifiers:

- Value exceeds Maximum Contaminant Level.
- D Sample Diluted Due to Matrix
- H Holding times for preparation or analysis exceeded
- ND Not Detected at the Reporting Limit
- PQL Practical Quanitative Limit

- B Analyte detected in the associated Method Blank
- E Value above quantitation range
- J Analyte detected below quantitation limits
- P Sample pH Not In Range
- RL Reporting Limit

Page 23 of 41

Analytical Report Lab Order 2109H25

Date Reported: 10/15/2021

Hall Environmental Analysis Laboratory, Inc.

CLIENT: WSP Client Sample ID: SS24

 Project:
 MC COM 160
 Collection Date: 9/28/2021 3:04:00 PM

 Lab ID:
 2109H25-024
 Matrix: SOIL
 Received Date: 9/30/2021 7:30:00 AM

Analyses	Result	PQL Qu	al Units	DF	Date Analyzed
EPA METHOD 8015M/D: DIESEL RANGE OR	GANICS				Analyst: SB
Diesel Range Organics (DRO)	290	9.9	mg/Kg	1	10/9/2021 7:55:13 AM
Motor Oil Range Organics (MRO)	250	50	mg/Kg	1	10/9/2021 7:55:13 AM
Surr: DNOP	107	70-130	%Rec	1	10/9/2021 7:55:13 AM
EPA METHOD 8015D: GASOLINE RANGE					Analyst: mb
Gasoline Range Organics (GRO)	ND	24	mg/Kg	5	10/5/2021 4:51:00 PM
Surr: BFB	108	70-130	%Rec	5	10/5/2021 4:51:00 PM
EPA METHOD 8021B: VOLATILES					Analyst: mb
Benzene	ND	0.12	mg/Kg	5	10/5/2021 4:51:00 PM
Toluene	ND	0.24	mg/Kg	5	10/5/2021 4:51:00 PM
Ethylbenzene	ND	0.24	mg/Kg	5	10/5/2021 4:51:00 PM
Xylenes, Total	ND	0.48	mg/Kg	5	10/5/2021 4:51:00 PM
Surr: 4-Bromofluorobenzene	98.4	70-130	%Rec	5	10/5/2021 4:51:00 PM
EPA METHOD 300.0: ANIONS					Analyst: VP
Chloride	1400	60	mg/Kg	20	10/7/2021 3:59:10 PM

Refer to the QC Summary report and sample login checklist for flagged QC data and preservation information.

Qualifiers:

- Value exceeds Maximum Contaminant Level.
- D Sample Diluted Due to Matrix
- H Holding times for preparation or analysis exceeded
- ND Not Detected at the Reporting Limit
- PQL Practical Quanitative Limit
- S % Recovery outside of range due to dilution or matrix

- B Analyte detected in the associated Method Blank
- E Value above quantitation range
- J Analyte detected below quantitation limits
- P Sample pH Not In Range
- RL Reporting Limit

Page 24 of 41

CLIENT: WSP

Analytical Report

Lab Order **2109H25**

Date Reported: 10/15/2021

Hall Environmental Analysis Laboratory, Inc.

Client Sample ID: SS25

 Project:
 MC COM 160
 Collection Date: 9/28/2021 3:06:00 PM

 Lab ID:
 2109H25-025
 Matrix: SOIL
 Received Date: 9/30/2021 7:30:00 AM

Analyses	Result	PQL Qu	al Units	DF	Date Analyzed
EPA METHOD 8015M/D: DIESEL RANGE ORG	ANICS				Analyst: SB
Diesel Range Organics (DRO)	490	9.8	mg/Kg	1	10/9/2021 5:07:10 PM
Motor Oil Range Organics (MRO)	400	49	mg/Kg	1	10/9/2021 5:07:10 PM
Surr: DNOP	114	70-130	%Rec	1	10/9/2021 5:07:10 PM
EPA METHOD 8015D: GASOLINE RANGE					Analyst: mb
Gasoline Range Organics (GRO)	ND	24	mg/Kg	5	10/5/2021 5:11:00 PM
Surr: BFB	113	70-130	%Rec	5	10/5/2021 5:11:00 PM
EPA METHOD 8021B: VOLATILES					Analyst: mb
Benzene	ND	0.12	mg/Kg	5	10/5/2021 5:11:00 PM
Toluene	ND	0.24	mg/Kg	5	10/5/2021 5:11:00 PM
Ethylbenzene	ND	0.24	mg/Kg	5	10/5/2021 5:11:00 PM
Xylenes, Total	ND	0.47	mg/Kg	5	10/5/2021 5:11:00 PM
Surr: 4-Bromofluorobenzene	96.1	70-130	%Rec	5	10/5/2021 5:11:00 PM
EPA METHOD 300.0: ANIONS					Analyst: JMT
Chloride	3000	150	mg/Kg	50	10/8/2021 7:18:20 AM

Refer to the QC Summary report and sample login checklist for flagged QC data and preservation information.

Qualifiers:

- Value exceeds Maximum Contaminant Level.
- D Sample Diluted Due to Matrix
- H Holding times for preparation or analysis exceeded
- ND Not Detected at the Reporting Limit
- PQL Practical Quantitative Limit
- S % Recovery outside of range due to dilution or matrix

- B Analyte detected in the associated Method Blank
- E Value above quantitation range
- J Analyte detected below quantitation limits
- P Sample pH Not In Range
- RL Reporting Limit

Page 25 of 41

Lab Order **2109H25**Date Reported: **10/15/2021**

Hall Environmental Analysis Laboratory, Inc.

CLIENT: WSP Client Sample ID: SS26

 Project:
 MC COM 160
 Collection Date: 9/28/2021 3:10:00 PM

 Lab ID:
 2109H25-026
 Matrix: SOIL
 Received Date: 9/30/2021 7:30:00 AM

Analyses	Result	PQL Qua	l Units	DF	Date Analyzed
EPA METHOD 8015M/D: DIESEL RANGE ORG	ANICS				Analyst: SB
Diesel Range Organics (DRO)	13	9.6	mg/Kg	1	10/9/2021 8:19:07 AM
Motor Oil Range Organics (MRO)	ND	48	mg/Kg	1	10/9/2021 8:19:07 AM
Surr: DNOP	102	70-130	%Rec	1	10/9/2021 8:19:07 AM
EPA METHOD 8015D: GASOLINE RANGE					Analyst: mb
Gasoline Range Organics (GRO)	ND	4.8	mg/Kg	1	10/5/2021 5:30:00 PM
Surr: BFB	100	70-130	%Rec	1	10/5/2021 5:30:00 PM
EPA METHOD 8021B: VOLATILES					Analyst: mb
Benzene	ND	0.024	mg/Kg	1	10/5/2021 5:30:00 PM
Toluene	ND	0.048	mg/Kg	1	10/5/2021 5:30:00 PM
Ethylbenzene	ND	0.048	mg/Kg	1	10/5/2021 5:30:00 PM
Xylenes, Total	ND	0.096	mg/Kg	1	10/5/2021 5:30:00 PM
Surr: 4-Bromofluorobenzene	90.6	70-130	%Rec	1	10/5/2021 5:30:00 PM
EPA METHOD 300.0: ANIONS					Analyst: VP
Chloride	190	60	mg/Kg	20	10/7/2021 7:42:36 PM

Refer to the QC Summary report and sample login checklist for flagged QC data and preservation information.

Qualifiers:

- Value exceeds Maximum Contaminant Level.
- D Sample Diluted Due to Matrix
- H Holding times for preparation or analysis exceeded
- ND Not Detected at the Reporting Limit
- PQL Practical Quanitative Limit

- B Analyte detected in the associated Method Blank
- E Value above quantitation range
- J Analyte detected below quantitation limits
- P Sample pH Not In Range
- RL Reporting Limit

Page 26 of 41

CLIENT: WSP

Analytical Report

Lab Order **2109H25**

Date Reported: 10/15/2021

Hall Environmental Analysis Laboratory, Inc.

Client Sample ID: SS27

 Project:
 MC COM 160
 Collection Date: 9/28/2021 3:11:00 PM

 Lab ID:
 2109H25-027
 Matrix: SOIL
 Received Date: 9/30/2021 7:30:00 AM

Analyses	Result	PQL Qu	al Units	DF	Date Analyzed
EPA METHOD 8015M/D: DIESEL RANGE ORG	ANICS				Analyst: SB
Diesel Range Organics (DRO)	ND	9.1	mg/Kg	1	10/9/2021 8:43:06 AM
Motor Oil Range Organics (MRO)	ND	45	mg/Kg	1	10/9/2021 8:43:06 AM
Surr: DNOP	100	70-130	%Rec	1	10/9/2021 8:43:06 AM
EPA METHOD 8015D: GASOLINE RANGE					Analyst: mb
Gasoline Range Organics (GRO)	ND	5.0	mg/Kg	1	10/5/2021 5:50:00 PM
Surr: BFB	100	70-130	%Rec	1	10/5/2021 5:50:00 PM
EPA METHOD 8021B: VOLATILES					Analyst: mb
Benzene	ND	0.025	mg/Kg	1	10/5/2021 5:50:00 PM
Toluene	ND	0.050	mg/Kg	1	10/5/2021 5:50:00 PM
Ethylbenzene	ND	0.050	mg/Kg	1	10/5/2021 5:50:00 PM
Xylenes, Total	ND	0.099	mg/Kg	1	10/5/2021 5:50:00 PM
Surr: 4-Bromofluorobenzene	88.9	70-130	%Rec	1	10/5/2021 5:50:00 PM
EPA METHOD 300.0: ANIONS					Analyst: VP
Chloride	550	60	mg/Kg	20	10/7/2021 7:55:01 PM

Refer to the QC Summary report and sample login checklist for flagged QC data and preservation information.

Qualifiers:

- Value exceeds Maximum Contaminant Level.
- D Sample Diluted Due to Matrix
- H Holding times for preparation or analysis exceeded
- ND Not Detected at the Reporting Limit
- PQL Practical Quanitative Limit
- S % Recovery outside of range due to dilution or matrix

- B Analyte detected in the associated Method Blank
- E Value above quantitation range
- J Analyte detected below quantitation limits
- P Sample pH Not In Range
- RL Reporting Limit

Page 27 of 41

Lab Order 2109H25

Date Reported: 10/15/2021

Hall Environmental Analysis Laboratory, Inc.

CLIENT: WSP Client Sample ID: SS28

 Project:
 MC COM 160
 Collection Date: 9/28/2021 3:12:00 PM

 Lab ID:
 2109H25-028
 Matrix: SOIL
 Received Date: 9/30/2021 7:30:00 AM

Analyses	Result	PQL Qu	al Units	DF	Date Analyzed
EPA METHOD 8015M/D: DIESEL RANGE ORG	ANICS				Analyst: SB
Diesel Range Organics (DRO)	ND	9.4	mg/Kg	1	10/9/2021 9:07:03 AM
Motor Oil Range Organics (MRO)	ND	47	mg/Kg	1	10/9/2021 9:07:03 AM
Surr: DNOP	102	70-130	%Rec	1	10/9/2021 9:07:03 AM
EPA METHOD 8015D: GASOLINE RANGE					Analyst: mb
Gasoline Range Organics (GRO)	ND	5.0	mg/Kg	1	10/5/2021 6:10:00 PM
Surr: BFB	97.7	70-130	%Rec	1	10/5/2021 6:10:00 PM
EPA METHOD 8021B: VOLATILES					Analyst: mb
Benzene	ND	0.025	mg/Kg	1	10/5/2021 6:10:00 PM
Toluene	ND	0.050	mg/Kg	1	10/5/2021 6:10:00 PM
Ethylbenzene	ND	0.050	mg/Kg	1	10/5/2021 6:10:00 PM
Xylenes, Total	ND	0.10	mg/Kg	1	10/5/2021 6:10:00 PM
Surr: 4-Bromofluorobenzene	88.8	70-130	%Rec	1	10/5/2021 6:10:00 PM
EPA METHOD 300.0: ANIONS					Analyst: VP
Chloride	140	61	mg/Kg	20	10/7/2021 8:07:26 PM

Refer to the QC Summary report and sample login checklist for flagged QC data and preservation information.

Qualifiers:

- Value exceeds Maximum Contaminant Level.
- D Sample Diluted Due to Matrix
- H Holding times for preparation or analysis exceeded
- ND Not Detected at the Reporting Limit
- PQL Practical Quantitative Limit
- S % Recovery outside of range due to dilution or matrix

- B Analyte detected in the associated Method Blank
- E Value above quantitation range
- J Analyte detected below quantitation limits
- P Sample pH Not In Range
- RL Reporting Limit

Page 28 of 41

Lab Order **2109H25**Date Reported: **10/15/2021**

Hall Environmental Analysis Laboratory, Inc.

CLIENT: WSP Client Sample ID: SS29

 Project:
 MC COM 160
 Collection Date: 9/28/2021 3:14:00 PM

 Lab ID:
 2109H25-029
 Matrix: SOIL
 Received Date: 9/30/2021 7:30:00 AM

Analyses	Result	PQL Qua	al Units	DF	Date Analyzed
EPA METHOD 8015M/D: DIESEL RANGE ORG	ANICS				Analyst: SB
Diesel Range Organics (DRO)	150	9.8	mg/Kg	1	10/9/2021 9:31:03 AM
Motor Oil Range Organics (MRO)	180	49	mg/Kg	1	10/9/2021 9:31:03 AM
Surr: DNOP	107	70-130	%Rec	1	10/9/2021 9:31:03 AM
EPA METHOD 8015D: GASOLINE RANGE					Analyst: mb
Gasoline Range Organics (GRO)	ND	4.8	mg/Kg	1	10/5/2021 6:29:00 PM
Surr: BFB	97.9	70-130	%Rec	1	10/5/2021 6:29:00 PM
EPA METHOD 8021B: VOLATILES					Analyst: mb
Benzene	ND	0.024	mg/Kg	1	10/5/2021 6:29:00 PM
Toluene	ND	0.048	mg/Kg	1	10/5/2021 6:29:00 PM
Ethylbenzene	ND	0.048	mg/Kg	1	10/5/2021 6:29:00 PM
Xylenes, Total	ND	0.097	mg/Kg	1	10/5/2021 6:29:00 PM
Surr: 4-Bromofluorobenzene	86.7	70-130	%Rec	1	10/5/2021 6:29:00 PM
EPA METHOD 300.0: ANIONS					Analyst: VP
Chloride	2200	60	mg/Kg	20	10/7/2021 8:19:51 PM

Refer to the QC Summary report and sample login checklist for flagged QC data and preservation information.

Qualifiers:

- Value exceeds Maximum Contaminant Level.
- D Sample Diluted Due to Matrix
- H Holding times for preparation or analysis exceeded
- ND Not Detected at the Reporting Limit
- PQL Practical Quanitative Limit

- B Analyte detected in the associated Method Blank
- E Value above quantitation range
- J Analyte detected below quantitation limits
- P Sample pH Not In Range
- RL Reporting Limit

Page 29 of 41

Lab Order 2109H25

Date Reported: 10/15/2021

Hall Environmental Analysis Laboratory, Inc.

CLIENT: WSP Client Sample ID: SS30

 Project:
 MC COM 160
 Collection Date: 9/28/2021 3:15:00 PM

 Lab ID:
 2109H25-030
 Matrix: SOIL
 Received Date: 9/30/2021 7:30:00 AM

Analyses	Result	PQL Qua	al Units	DF	Date Analyzed
EPA METHOD 8015M/D: DIESEL RANGE OF	RGANICS				Analyst: SB
Diesel Range Organics (DRO)	300	9.6	mg/Kg	1	10/5/2021 12:11:12 PM
Motor Oil Range Organics (MRO)	230	48	mg/Kg	1	10/5/2021 12:11:12 PM
Surr: DNOP	110	70-130	%Rec	1	10/5/2021 12:11:12 PM
EPA METHOD 8015D: GASOLINE RANGE					Analyst: mb
Gasoline Range Organics (GRO)	ND	24	mg/Kg	5	10/5/2021 8:27:00 PM
Surr: BFB	103	70-130	%Rec	5	10/5/2021 8:27:00 PM
EPA METHOD 8021B: VOLATILES					Analyst: mb
Benzene	ND	0.12	mg/Kg	5	10/5/2021 8:27:00 PM
Toluene	ND	0.24	mg/Kg	5	10/5/2021 8:27:00 PM
Ethylbenzene	ND	0.24	mg/Kg	5	10/5/2021 8:27:00 PM
Xylenes, Total	ND	0.48	mg/Kg	5	10/5/2021 8:27:00 PM
Surr: 4-Bromofluorobenzene	91.4	70-130	%Rec	5	10/5/2021 8:27:00 PM
EPA METHOD 300.0: ANIONS					Analyst: JMT
Chloride	3100	150	mg/Kg	50	10/8/2021 7:30:45 AM

Refer to the QC Summary report and sample login checklist for flagged QC data and preservation information.

Qualifiers:

- Value exceeds Maximum Contaminant Level.
- D Sample Diluted Due to Matrix
- H Holding times for preparation or analysis exceeded
- ND Not Detected at the Reporting Limit
- PQL Practical Quanitative Limit

- B Analyte detected in the associated Method Blank
- E Value above quantitation range
- J Analyte detected below quantitation limits
- P Sample pH Not In Range
- RL Reporting Limit

Page 30 of 41

CLIENT: WSP

Analytical Report

Lab Order 2109H25

Date Reported: 10/15/2021

Hall Environmental Analysis Laboratory, Inc.

Client Sample ID: SS31

 Project:
 MC COM 160
 Collection Date: 9/28/2021 3:17:00 PM

 Lab ID:
 2109H25-031
 Matrix: SOIL
 Received Date: 9/30/2021 7:30:00 AM

Analyses	Result	PQL Qu	al Units	DF	Date Analyzed
EPA METHOD 8015M/D: DIESEL RANGE ORG	GANICS				Analyst: SB
Diesel Range Organics (DRO)	ND	9.6	mg/Kg	1	10/5/2021 3:21:38 PM
Motor Oil Range Organics (MRO)	ND	48	mg/Kg	1	10/5/2021 3:21:38 PM
Surr: DNOP	102	70-130	%Rec	1	10/5/2021 3:21:38 PM
EPA METHOD 8015D: GASOLINE RANGE					Analyst: mb
Gasoline Range Organics (GRO)	ND	4.9	mg/Kg	1	10/5/2021 9:26:00 PM
Surr: BFB	100	70-130	%Rec	1	10/5/2021 9:26:00 PM
EPA METHOD 8021B: VOLATILES					Analyst: mb
Benzene	ND	0.024	mg/Kg	1	10/5/2021 9:26:00 PM
Toluene	ND	0.049	mg/Kg	1	10/5/2021 9:26:00 PM
Ethylbenzene	ND	0.049	mg/Kg	1	10/5/2021 9:26:00 PM
Xylenes, Total	ND	0.098	mg/Kg	1	10/5/2021 9:26:00 PM
Surr: 4-Bromofluorobenzene	88.3	70-130	%Rec	1	10/5/2021 9:26:00 PM
EPA METHOD 300.0: ANIONS					Analyst: VP
Chloride	ND	60	mg/Kg	20	10/7/2021 8:44:40 PM

Refer to the QC Summary report and sample login checklist for flagged QC data and preservation information.

Qualifiers:

- Value exceeds Maximum Contaminant Level.
- D Sample Diluted Due to Matrix
- H Holding times for preparation or analysis exceeded
- ND Not Detected at the Reporting Limit
- PQL Practical Quanitative Limit

- B Analyte detected in the associated Method Blank
- E Value above quantitation range
- J Analyte detected below quantitation limits
- P Sample pH Not In Range
- RL Reporting Limit

Page 31 of 41

Lab Order 2109H25

Date Reported: 10/15/2021

Hall Environmental Analysis Laboratory, Inc.

CLIENT: WSP Client Sample ID: SS32

 Project:
 MC COM 160
 Collection Date: 9/28/2021 3:19:00 PM

 Lab ID:
 2109H25-032
 Matrix: SOIL
 Received Date: 9/30/2021 7:30:00 AM

Analyses	Result	PQL Qu	al Units	DF	Date Analyzed
EPA METHOD 8015M/D: DIESEL RANGE ORG	ANICS				Analyst: SB
Diesel Range Organics (DRO)	240	10	mg/Kg	1	10/5/2021 2:33:53 PM
Motor Oil Range Organics (MRO)	230	50	mg/Kg	1	10/5/2021 2:33:53 PM
Surr: DNOP	109	70-130	%Rec	1	10/5/2021 2:33:53 PM
EPA METHOD 8015D: GASOLINE RANGE					Analyst: mb
Gasoline Range Organics (GRO)	ND	24	mg/Kg	5	10/5/2021 10:25:00 PM
Surr: BFB	111	70-130	%Rec	5	10/5/2021 10:25:00 PM
EPA METHOD 8021B: VOLATILES					Analyst: mb
Benzene	ND	0.12	mg/Kg	5	10/5/2021 10:25:00 PM
Toluene	ND	0.24	mg/Kg	5	10/5/2021 10:25:00 PM
Ethylbenzene	ND	0.24	mg/Kg	5	10/5/2021 10:25:00 PM
Xylenes, Total	ND	0.49	mg/Kg	5	10/5/2021 10:25:00 PM
Surr: 4-Bromofluorobenzene	98.0	70-130	%Rec	5	10/5/2021 10:25:00 PM
EPA METHOD 300.0: ANIONS					Analyst: VP
Chloride	1600	60	mg/Kg	20	10/7/2021 8:57:05 PM

Refer to the QC Summary report and sample login checklist for flagged QC data and preservation information.

Qualifiers:

- Value exceeds Maximum Contaminant Level.
- D Sample Diluted Due to Matrix
- H Holding times for preparation or analysis exceeded
- ND Not Detected at the Reporting Limit
- PQL Practical Quanitative Limit

- B Analyte detected in the associated Method Blank
- E Value above quantitation range
- J Analyte detected below quantitation limits
- P Sample pH Not In Range
- RL Reporting Limit

Page 32 of 41

Lab Order 2109H25

Date Reported: 10/15/2021

Hall Environmental Analysis Laboratory, Inc.

CLIENT: WSP Client Sample ID: SS33

 Project:
 MC COM 160
 Collection Date: 9/28/2021 3:20:00 PM

 Lab ID:
 2109H25-033
 Matrix: SOIL
 Received Date: 9/30/2021 7:30:00 AM

Analyses	Result	PQL Qu	al Units	DF	Date Analyzed
EPA METHOD 8015M/D: DIESEL RANGE OR	RGANICS				Analyst: SB
Diesel Range Organics (DRO)	ND	9.8	mg/Kg	1	10/5/2021 3:45:33 PM
Motor Oil Range Organics (MRO)	ND	49	mg/Kg	1	10/5/2021 3:45:33 PM
Surr: DNOP	104	70-130	%Rec	1	10/5/2021 3:45:33 PM
EPA METHOD 8015D: GASOLINE RANGE					Analyst: mb
Gasoline Range Organics (GRO)	ND	4.8	mg/Kg	1	10/5/2021 10:44:00 PM
Surr: BFB	102	70-130	%Rec	1	10/5/2021 10:44:00 PM
EPA METHOD 8021B: VOLATILES					Analyst: mb
Benzene	ND	0.024	mg/Kg	1	10/5/2021 10:44:00 PM
Toluene	ND	0.048	mg/Kg	1	10/5/2021 10:44:00 PM
Ethylbenzene	ND	0.048	mg/Kg	1	10/5/2021 10:44:00 PM
Xylenes, Total	ND	0.096	mg/Kg	1	10/5/2021 10:44:00 PM
Surr: 4-Bromofluorobenzene	92.1	70-130	%Rec	1	10/5/2021 10:44:00 PM
EPA METHOD 300.0: ANIONS					Analyst: JMT
Chloride	2500	150	mg/Kg	50	10/8/2021 7:43:10 AM

Refer to the QC Summary report and sample login checklist for flagged QC data and preservation information.

Qualifiers:

- Value exceeds Maximum Contaminant Level.
- D Sample Diluted Due to Matrix
- H Holding times for preparation or analysis exceeded
- ND Not Detected at the Reporting Limit
- PQL Practical Quanitative Limit

- B Analyte detected in the associated Method Blank
- E Value above quantitation range
- J Analyte detected below quantitation limits
- P Sample pH Not In Range
- RL Reporting Limit

Page 33 of 41

Hall Environmental Analysis Laboratory, Inc.

15-Oct-21

2109H25

WO#:

Client: WSP

Project: MC COM 160

Sample ID: MB-63095 SampType: mblk TestCode: EPA Method 300.0: Anions

Client ID: PBS Batch ID: 63095 RunNo: 81853

Prep Date: 10/6/2021 Analysis Date: 10/6/2021 SeqNo: 2895821 Units: mg/Kg

SPK value SPK Ref Val %REC LowLimit %RPD **RPDLimit** Analyte Result **PQL** HighLimit Qual

ND Chloride 1.5

TestCode: EPA Method 300.0: Anions Sample ID: LCS-63095 SampType: Ics

RunNo: 81853 Client ID: LCSS Batch ID: 63095

Prep Date: 10/6/2021 Analysis Date: 10/6/2021 SeqNo: 2895822 Units: mg/Kg

Analyte SPK value SPK Ref Val %REC HighLimit %RPD **RPDLimit** Qual

Chloride 14 1.5 15.00 94.0 110

Sample ID: MB-63116 SampType: MBLK TestCode: EPA Method 300.0: Anions

Client ID: PBS Batch ID: 63116 RunNo: 81856

Prep Date: 10/7/2021 Analysis Date: 10/7/2021 SeqNo: 2896811 Units: mg/Kg

Analyte Result PQL SPK value SPK Ref Val %REC LowLimit HighLimit %RPD **RPDLimit** Qual

Chloride ND 1.5

Sample ID: LCS-63116 SampType: LCS TestCode: EPA Method 300.0: Anions

Client ID: LCSS Batch ID: 63116 RunNo: 81856

Prep Date: 10/7/2021 Analysis Date: 10/7/2021 SeqNo: 2896812 Units: mg/Kg

Analyte PQL SPK value SPK Ref Val %REC %RPD **RPDLimit** Result LowLimit HighLimit Qual

Chloride 1.5 15.00 95 9

Sample ID: MB-63118 SampType: MBLK TestCode: EPA Method 300.0: Anions

Client ID: PBS Batch ID: 63118 RunNo: 81856

Prep Date: 10/7/2021 Analysis Date: 10/7/2021 SeqNo: 2896850 Units: mg/Kg

SPK value SPK Ref Val %REC LowLimit %RPD **RPDLimit** Analyte Result PQL HighLimit Qual

Chloride ND 1.5

Sample ID: LCS-63118 SampType: LCS TestCode: EPA Method 300.0: Anions

Client ID: LCSS Batch ID: 63118 RunNo: 81856

Prep Date: 10/7/2021 Analysis Date: 10/7/2021 SeqNo: 2896851

Units: mg/Kg SPK value SPK Ref Val %REC LowLimit %RPD Analyte HighLimit **RPDLimit** Qual

110 1.5 15.00 94.2 90 Chloride

Qualifiers:

Value exceeds Maximum Contaminant Level.

Sample Diluted Due to Matrix

Н Holding times for preparation or analysis exceeded

ND Not Detected at the Reporting Limit

PQL Practical Quanitative Limit % Recovery outside of range due to dilution or matrix Analyte detected in the associated Method Blank

Value above quantitation range

Analyte detected below quantitation limits

Sample pH Not In Range RL Reporting Limit

Page 34 of 41

Hall Environmental Analysis Laboratory, Inc.

370

6.0

9.7

48.31

4.831

2109H25 15-Oct-21

WO#:

Client: WSP

Diesel Range Organics (DRO)

Surr: DNOP

Project: MC COM 160

Sample ID: MB-63018	SampT	Гуре: М	BLK	Tes	tCode: E	PA Method	8015M/D: Die	esel Rang	e Organics	
Client ID: PBS	Batcl	h ID: 63	018	F	RunNo: 8	1800				
Prep Date: 10/4/2021	Analysis D	Date: 10	0/5/2021	9	SeqNo: 2	896369	Units: mg/K	(g		
Analyte	Result	PQL	SPK value	SPK Ref Val	%REC	LowLimit	HighLimit	%RPD	RPDLimit	Qual
Diesel Range Organics (DRO)	ND	10								
Motor Oil Range Organics (MRO)	ND	50								
Surr: DNOP	12		10.00		118	70	130			
Sample ID: LCS-63018	SampT	Гуре: LC	s	Tes	tCode: E	PA Method	8015M/D: Die	esel Rang	e Organics	
Client ID: LCSS	Batcl	h ID: 63	018	F	RunNo: 8	1800				
Prep Date: 10/4/2021	Analysis D	Date: 10	0/5/2021	5	SeqNo: 2	896370	Units: mg/K	(g		
Analyte	Result	PQL	SPK value	SPK Ref Val	%REC	LowLimit	HighLimit	%RPD	RPDLimit	Qual
Diesel Range Organics (DRO)	47	10	50.00	0	94.8	68.9	135			
Surr: DNOP	5.7		5.000		113	70	130			
Sample ID: 2109H25-030AMS	SampT	Гуре: М \$	S	Tes	tCode: E	PA Method	8015M/D: Die	esel Rang	e Organics	
Client ID: SS30	Batcl	h ID: 63	018	F	RunNo: 8	1800				
Prep Date: 10/4/2021	A	N-4 44	0/5/0004		Coallo: 2	000270	Units: mg/K	· ~		
1 10p Bate. 10/4/2021	Analysis D	pate: 10	0/5/2021		SeqNo: 2	0903/2	Office. Hig/F	.g		

Sample ID: 2109H25-030AM	SD SampT	уре: МS	SD	Tes	tCode: El	PA Method	8015M/D: Di	esel Rang	e Organics	
Client ID: \$\$30	Batch	1D: 63	018	R	RunNo: 8	1800				
Prep Date: 10/4/2021	Analysis D	ate: 10)/5/2021	S	SeqNo: 2	896373	Units: mg/k	(g		
Analyte	Result	PQL	SPK value	SPK Ref Val	%REC	LowLimit	HighLimit	%RPD	RPDLimit	Qual
Diesel Range Organics (DRO)	330	10	49.80	297.3	61.5	39.3	155	11.6	23.4	
Surr: DNOP	6.0		4.980		120	70	130	0	0	

297.3

147

124

39.3

70

155

130

Sample ID: MB-62999	SampT	уре: МЕ	BLK	Tes	tCode: El	PA Method	8015M/D: Die	esel Range	e Organics	
Client ID: PBS	Batch	1D: 62 9	999	F	RunNo: 8	1862				
Prep Date: 10/4/2021	Analysis D	ate: 10	0/7/2021	S	SeqNo: 28	897828	Units: mg/K	(g		
Analyte	Result	PQL	SPK value	SPK Ref Val	%REC	LowLimit	HighLimit	%RPD	RPDLimit	Qual
Diesel Range Organics (DRO)	ND	10								
Motor Oil Range Organics (MRO)	ND	50								
Surr: DNOP	13		10.00		129	70	130			

Qualifiers:

- * Value exceeds Maximum Contaminant Level.
- D Sample Diluted Due to Matrix
- H Holding times for preparation or analysis exceeded
- ND Not Detected at the Reporting Limit
- PQL Practical Quanitative Limit
 - S % Recovery outside of range due to dilution or matrix

- B Analyte detected in the associated Method Blank
- E Value above quantitation range
- J Analyte detected below quantitation limits
- P Sample pH Not In Range
- RL Reporting Limit

Page 35 of 41

Hall Environmental Analysis Laboratory, Inc.

2109H25 15-Oct-21

WO#:

Client: WSP

Project: MC COM 160

Sample ID: LCS-62999	SampT	ype: LC	S	Test	PA Method	8015M/D: Di	esel Rang	e Organics		
Client ID: LCSS	Batch	ID: 62 9	999	R	RunNo: 8	1862				
Prep Date: 10/4/2021	Analysis D	ate: 10)/7/2021	S	SeqNo: 28	897829	Units: mg/k	(g		
Analyte	Result	PQL	SPK value	SPK Ref Val	%REC	LowLimit	HighLimit	%RPD	RPDLimit	Qual
Diesel Range Organics (DRO)	57	10	50.00	0	114	68.9	135			
Surr: DNOP	6.7		5.000		134	70	130			S

Sample ID: MB-63004	SampT	ype: ME	BLK	Tes	tCode: El	e Organics				
Client ID: PBS	Batch	1D: 63 0	004	F	RunNo: 8	1862				
Prep Date: 10/4/2021	Analysis D	ate: 10)/9/2021	8	SeqNo: 29	900962	Units: mg/K	(g		
Analyte	Result	PQL	SPK value	SPK Ref Val	%REC	LowLimit	HighLimit	%RPD	RPDLimit	Qual
Diesel Range Organics (DRO)	ND	10								
Motor Oil Range Organics (MRO)	ND	50								
Surr: DNOP	12		10.00		123	70	130			

Sample ID: LCS-63004	SampT	ype: LC	s	Test	tCode: EI	PA Method	8015M/D: Die	esel Rang	e Organics	
Client ID: LCSS	Batch	ID: 63	004	R	RunNo: 8	1862				
Prep Date: 10/4/2021	Analysis D	ate: 10)/9/2021	S	SeqNo: 2	900963	Units: mg/K	(g		
Analyte	Result	PQL	SPK value	SPK Ref Val	%REC	LowLimit	HighLimit	%RPD	RPDLimit	Qual
Diesel Range Organics (DRO)	53	10	50.00	0	106	68.9	135			
Surr: DNOP	6.2		5.000		123	70	130			

Sample ID: 2109H25-010AMS	SampType: MS TestCode: EPA Method 8015M/D: Diesel Range Organics									
Client ID: SS10	Batch	ID: 63	004	R	RunNo: 8	1862				
Prep Date: 10/4/2021	Analysis D	ate: 10)/9/2021	S	SeqNo: 2	900965	Units: mg/K	(g		
Analyte	Result	PQL	SPK value	SPK Ref Val	%REC	LowLimit	HighLimit	%RPD	RPDLimit	Qual
Diesel Range Organics (DRO)	130	9.5	47.48	154.1	-47.9	39.3	155			S
Surr: DNOP	5.2		4.748		109	70	130			

Sample ID: 2109H25-010AMS	D SampT	ype: MS	SD	Tes	tCode: EI	PA Method	8015M/D: Die	esel Range	e Organics	
Client ID: SS10	Batch	ID: 63	004	F	RunNo: 8	1862				
Prep Date: 10/4/2021	Analysis D	ate: 10	0/9/2021	S	SeqNo: 2	900966	Units: mg/K	(g		
Analyte	Result	PQL	SPK value	SPK Ref Val	%REC	LowLimit	HighLimit	%RPD	RPDLimit	Qual
Diesel Range Organics (DRO)	180	9.5	47.44	154.1	61.0	39.3	155	32.9	23.4	R
Surr: DNOP	5.5		4.744		116	70	130	0	0	

Qualifiers:

- * Value exceeds Maximum Contaminant Level.
- D Sample Diluted Due to Matrix
- H Holding times for preparation or analysis exceeded
- ND Not Detected at the Reporting Limit
- PQL Practical Quanitative Limit
- S % Recovery outside of range due to dilution or matrix

- B Analyte detected in the associated Method Blank
- E Value above quantitation range
- J Analyte detected below quantitation limits
- P Sample pH Not In Range
- RL Reporting Limit

Page 36 of 41

Hall Environmental Analysis Laboratory, Inc.

15-Oct-21

2109H25

WO#:

Client: WSP

Project: MC COM 160

Sample ID: mb-62983	SampT	уре: МЕ	BLK	Tes	tCode: EI	PA Method	8015D: Gaso	line Rang	е	
Client ID: PBS	Batcl	n ID: 62 9	983	F	RunNo: 8	1809				
Prep Date: 10/1/2021	Analysis D	ate: 10	/5/2021	S	SeqNo: 2	893759	Units: mg/K	g		
Analyte	Result	PQL	SPK value	SPK Ref Val	%REC	LowLimit	HighLimit	%RPD	RPDLimit	Qual
Gasoline Range Organics (GRO)	ND	5.0								
Surr: RER	1100		1000		107	70	130			

Sample ID: mb-63008

SampType: MBLK TestCode: EPA Method 8015D: Gasoline Range Client ID: **PBS** Batch ID: 63008 RunNo: 81809 Prep Date: 10/4/2021 Analysis Date: 10/5/2021 SeqNo: 2893760 Units: mg/Kg Result **PQL** SPK value SPK Ref Val %REC LowLimit HighLimit %RPD **RPDLimit** Qual Analyte Gasoline Range Organics (GRO) ND 5.0 Surr: BFB 1000 1000 103 70 130

Sample ID: Ics-62983 SampType: LCS TestCode: EPA Method 8015D: Gasoline Range Client ID: LCSS Batch ID: 62983 RunNo: 81809 SeqNo: 2893761 Prep Date: 10/1/2021 Analysis Date: 10/5/2021 Units: mg/Kg Analyte Result PQL SPK value SPK Ref Val %REC LowLimit HighLimit %RPD **RPDLimit** Qual Gasoline Range Organics (GRO) 29 5.0 25.00 116 78.6 131 Surr: BFB 1200 1000 119 70 130

Sample ID: Ics-63008 SampType: LCS TestCode: EPA Method 8015D: Gasoline Range Client ID: LCSS Batch ID: 63008 RunNo: 81809 Prep Date: 10/4/2021 Analysis Date: 10/5/2021 SeqNo: 2893762 Units: mg/Kg **PQL** SPK value SPK Ref Val %REC LowLimit HighLimit %RPD **RPDLimit** Qual Gasoline Range Organics (GRO) 31 5.0 25.00 n 123 78.6 131 Surr: BFB 1200 1000 115 70 130

Sample ID: 2109H25-010ams TestCode: EPA Method 8015D: Gasoline Range SampType: MS Client ID: SS10 Batch ID: 62983 RunNo: 81809 Prep Date: 10/1/2021 Analysis Date: 10/5/2021 SeqNo: 2893763 Units: mg/Kg Analyte Result **PQL** SPK value SPK Ref Val %REC LowLimit HighLimit %RPD **RPDLimit** Qual Gasoline Range Organics (GRO) 35 24 23.97 146 61.3 114 S Surr: BFB 5700 4794 119 70 130

Sample ID: 2109H25-030ams SampType: MS TestCode: EPA Method 8015D: Gasoline Range Client ID: **SS30** Batch ID: 63008 RunNo: 81809 Prep Date: 10/4/2021 Units: mg/Kg Analysis Date: 10/5/2021 SeqNo: 2893764 Analyte Result SPK value SPK Ref Val %REC LowLimit HighLimit %RPD **RPDLimit**

Qualifiers:

Value exceeds Maximum Contaminant Level.

Sample Diluted Due to Matrix

Н Holding times for preparation or analysis exceeded

ND Not Detected at the Reporting Limit

PQL Practical Quanitative Limit

% Recovery outside of range due to dilution or matrix

Analyte detected in the associated Method Blank

Value above quantitation range

Analyte detected below quantitation limits

Sample pH Not In Range

RL

Page 37 of 41

Hall Environmental Analysis Laboratory, Inc.

2109H25 15-Oct-21

WO#:

Client: WSP

Project: MC COM 160

Sample ID: 2109H25-030ams	SampType: MS TestCode: EPA Method 8015D: Gasoline Range									
Client ID: \$\$30	Batch	1D: 63	008	R	RunNo: 8	1809				
Prep Date: 10/4/2021	Analysis D	ate: 10)/5/2021	S	eqNo: 2	893764	Units: mg/k	(g		
Analyte	Result	PQL	SPK value	SPK Ref Val	%REC	LowLimit	HighLimit	%RPD	RPDLimit	Qual
Gasoline Range Organics (GRO)	40	24	24.08	0	165	61.3	114			S
Surr: BFB	5600		4817		116	70	130			

Sample ID: 2109H25-010amsd	SampT	уре: МS	SD	Test	tCode: El	PA Method	8015D: Gaso	line Rang	е	
Client ID: SS10	Batch	1D: 62 9	983	R	RunNo: 8	1809				
Prep Date: 10/1/2021	Analysis D	ate: 10)/5/2021	S	SeqNo: 2	893765	Units: mg/K	(g		
Analyte	Result	PQL	SPK value	SPK Ref Val	%REC	LowLimit	HighLimit	%RPD	RPDLimit	Qual
Gasoline Range Organics (GRO)	32	24	23.85	0	132	61.3	114	10.5	20	S
Surr: BFB	5600		4771		117	70	130	0	0	

Sample ID: 2109H25-030amsd	I SampT	ype: M \$	SD	Tes	tCode: EI	PA Method	8015D: Gaso	line Rang	е	
Client ID: SS30	Batch	ID: 63	800	F	RunNo: 8	1809				
Prep Date: 10/4/2021	Analysis D	ate: 10	0/5/2021	S	SeqNo: 2	893766	Units: mg/K	g		
Analyte	Result	PQL	SPK value	SPK Ref Val	%REC	LowLimit	HighLimit	%RPD	RPDLimit	Qual
Gasoline Range Organics (GRO)	41	24	24.04	0	172	61.3	114	3.61	20	S
Surr: BFB	5500		4808		114	70	130	0	0	

Sample ID: Ics-62982	SampT	ype: LC	S	Tes	е					
Client ID: LCSS	Batch	n ID: 62	982	F	RunNo: 8	1821				
Prep Date: 10/1/2021	Analysis D	oate: 10)/5/2021	8	SeqNo: 2	894442	Units: mg/K	(g		
Analyte	Result	PQL	SPK value	SPK Ref Val	%REC	LowLimit	HighLimit	%RPD	RPDLimit	Qual
Gasoline Range Organics (GRO)	25	5.0	25.00	0	101	78.6	131			
Surr: BFB	1000		1000		104	70	130			

Sample ID: mb-62982	SampT	уре: МЕ	BLK	Test	tCode: El	PA Method	8015D: Gaso	line Rang	е	
Client ID: PBS	Batch	n ID: 62 9	982	R	RunNo: 8	1821				
Prep Date: 10/1/2021	Analysis D	ate: 10)/5/2021	S	SeqNo: 2	894443	Units: mg/K	(g		
Analyte	Result	PQL	SPK value	SPK Ref Val	%REC	LowLimit	HighLimit	%RPD	RPDLimit	Qual
Gasoline Range Organics (GRO)	ND	5.0								
Surr: BEB	960		1000		96.2	70	130			

Qualifiers:

* Value exceeds Maximum Contaminant Level.

D Sample Diluted Due to Matrix

H Holding times for preparation or analysis exceeded

ND Not Detected at the Reporting Limit

PQL Practical Quanitative Limit

% Recovery outside of range due to dilution or matrix

B Analyte detected in the associated Method Blank

E Value above quantitation range

J Analyte detected below quantitation limits

P Sample pH Not In Range

RL Reporting Limit

Page 38 of 41

Hall Environmental Analysis Laboratory, Inc.

2109H25 15-Oct-21

WO#:

Client: WSP

Project: MC COM 160

Sample ID: mb-62983	SampT	уре: МЕ	BLK	Tes	tCode: EI	PA Method	8021B: Volat	iles		
Client ID: PBS	Batcl	h ID: 62	983	F	RunNo: 8	1809				
Prep Date: 10/1/2021	Analysis D	Date: 10)/5/2021	S	SeqNo: 2	893811	Units: mg/K	(g		
Analyte	Result	PQL	SPK value	SPK Ref Val	%REC	LowLimit	HighLimit	%RPD	RPDLimit	Qual
Benzene	ND	0.025								
Toluene	ND	0.050								
Ethylbenzene	ND	0.050								
Xylenes, Total	ND	0.10								
Surr: 4-Bromofluorobenzene	0.93		1.000		92.7	70	130			

Sample ID: mb-63008	SampT	уре: МЕ	BLK	Test	tCode: El	PA Method	8021B: Volat	iles		•
Client ID: PBS	Batcl	h ID: 63	800	R	RunNo: 8	1809				
Prep Date: 10/4/2021	Analysis D	Date: 10)/5/2021	S	SeqNo: 2	893812	Units: mg/K	(g		
Analyte	Result	PQL	SPK value	SPK Ref Val	%REC	LowLimit	HighLimit	%RPD	RPDLimit	Qual
Benzene	ND	0.025								
Toluene	ND	0.050								
Ethylbenzene	ND	0.050								
Xylenes, Total	ND	0.10								
Surr: 4-Bromofluorobenzene	0.93		1.000		92.7	70	130			

Sample ID: Ics-62983	SampT	ype: LC	s	Tes	tCode: El	PA Method	8021B: Volat	tiles		
Client ID: LCSS	Batcl	h ID: 62 9	983	F	RunNo: 8	1809				
Prep Date: 10/1/2021	Analysis D	Date: 10)/5/2021	8	SeqNo: 2	893813	Units: mg/K	(g		
Analyte	Result	PQL	SPK value	SPK Ref Val	%REC	LowLimit	HighLimit	%RPD	RPDLimit	Qual
Benzene	1.0	0.025	1.000	0	104	80	120			
Toluene	1.0	0.050	1.000	0	100	80	120			
Ethylbenzene	1.0	0.050	1.000	0	103	80	120			
Xylenes, Total	3.1	0.10	3.000	0	103	80	120			
Surr: 4-Bromofluorobenzene	0.90		1.000		90.0	70	130			

Sample ID: Ics-63008	SampT	ype: LC	S	Tes	tCode: El	PA Method	8021B: Volat	tiles		
Client ID: LCSS	Batcl	h ID: 63 0	008	F	RunNo: 8	1809				
Prep Date: 10/4/2021	Analysis D	Date: 10	/5/2021	8	SeqNo: 2	893814	Units: mg/K	(g		
Analyte	Result	PQL	SPK value	SPK Ref Val	%REC	LowLimit	HighLimit	%RPD	RPDLimit	Qual
Benzene	0.97	0.025	1.000	0	97.1	80	120			
Toluene	1.0	0.050	1.000	0	100	80	120			
Ethylbenzene	0.98	0.050	1.000	0	97.7	80	120			
Xylenes, Total	3.0	0.10	3.000	0	99.6	80	120			
Surr: 4-Bromofluorobenzene	0.87		1.000		86.6	70	130			

Qualifiers:

- * Value exceeds Maximum Contaminant Level.
- D Sample Diluted Due to Matrix
- H Holding times for preparation or analysis exceeded
- ND Not Detected at the Reporting Limit
- PQL Practical Quanitative Limit
 - S % Recovery outside of range due to dilution or matrix

- B Analyte detected in the associated Method Blank
- E Value above quantitation range
- J Analyte detected below quantitation limits
- P Sample pH Not In Range
- RL Reporting Limit

Page 39 of 41

Hall Environmental Analysis Laboratory, Inc.

2109H25 15-Oct-21

WO#:

Client: WSP

Project: MC COM 160

Sample ID: 2109H25-011ams	SampT	уре: м	3	Tes	tCode: EI	PA Method	8021B: Volat	iles		
Client ID: SS11	Batch	n ID: 62 9	983	F	RunNo: 8	1809				
Prep Date: 10/1/2021	Analysis D	ate: 10)/5/2021	S	SeqNo: 2	893822	Units: mg/K	(g		
Analyte	Result	PQL	SPK value	SPK Ref Val	%REC	LowLimit	HighLimit	%RPD	RPDLimit	Qual
Benzene	1.0	0.12	0.9625	0	106	80	120			
Toluene	1.0	0.24	0.9625	0	108	80	120			
Ethylbenzene	1.0	0.24	0.9625	0	107	80	120			
Xylenes, Total	3.2	0.48	2.887	0	111	80	120			
Surr: 4-Bromofluorobenzene	4.5		4.812		93.2	70	130			

Sample ID: 2109H25-031ams	SampT	уре: М	3	Tes	tCode: El	PA Method	8021B: Volat	tiles	•	•
Client ID: SS31	Batcl	n ID: 63 0	800	F	RunNo: 8	1809				
Prep Date: 10/4/2021	Analysis D	oate: 10)/5/2021	S	SeqNo: 2	893823	Units: mg/K	(g		
Analyte	Result	PQL	SPK value	SPK Ref Val	%REC	LowLimit	HighLimit	%RPD	RPDLimit	Qual
Benzene	1.0	0.024	0.9533	0	109	80	120			
Toluene	1.0	0.048	0.9533	0	110	80	120			
Ethylbenzene	1.0	0.048	0.9533	0	110	80	120			
Xylenes, Total	3.2	0.095	2.860	0	111	80	120			
Surr: 4-Bromofluorobenzene	0.84		0.9533		88.2	70	130			

Sample ID: 2109H25-011ams	d SampT	уре: м S	SD	Tes	tCode: EI	PA Method	8021B: Volat	iles		
Client ID: SS11	Batch	ID: 62 9	983	F	RunNo: 8	1809				
Prep Date: 10/1/2021	Analysis D	ate: 10)/5/2021	S	SeqNo: 2	893827	Units: mg/K	(g		
Analyte	Result	PQL	SPK value	SPK Ref Val	%REC	LowLimit	HighLimit	%RPD	RPDLimit	Qual
Benzene	1.2	0.12	0.9355	0	129	80	120	16.3	20	S
Toluene	1.2	0.23	0.9355	0	132	80	120	16.5	20	S
Ethylbenzene	1.2	0.23	0.9355	0	132	80	120	18.3	20	S
Xylenes, Total	4.0	0.47	2.806	0	142	80	120	21.4	20	RS
Surr: 4-Bromofluorobenzene	4.3		4.677		92.0	70	130	0	0	

Sample ID: 2109H25-031am	sd SampT	уре: м S	SD	Tes	tCode: El	PA Method	8021B: Vola	tiles		
Client ID: SS31	Batch	n ID: 63 0	008	F	RunNo: 8	1809				
Prep Date: 10/4/2021	Analysis D	ate: 10)/5/2021	8	SeqNo: 2	893830	Units: mg/k	(g		
Analyte	Result	PQL	SPK value	SPK Ref Val	%REC	LowLimit	HighLimit	%RPD	RPDLimit	Qual
Benzene	1.0	0.024	0.9671	0	108	80	120	1.03	20	•
Toluene	1.0	0.048	0.9671	0	107	80	120	0.972	20	
Ethylbenzene	1.0	0.048	0.9671	0	106	80	120	2.29	20	
Xylenes, Total	3.0	0.097	2.901	0	105	80	120	4.19	20	
Surr: 4-Bromofluorobenzene	0.84		0.9671		86.9	70	130	0	0	

Qualifiers:

- * Value exceeds Maximum Contaminant Level.
- D Sample Diluted Due to Matrix
- H Holding times for preparation or analysis exceeded
- ND Not Detected at the Reporting Limit
- PQL Practical Quanitative Limit
 - S % Recovery outside of range due to dilution or matrix

- B Analyte detected in the associated Method Blank
- E Value above quantitation range
- J Analyte detected below quantitation limits
- P Sample pH Not In Range
- RL Reporting Limit

Page 40 of 41

Hall Environmental Analysis Laboratory, Inc.

2109H25 15-Oct-21

WO#:

Client: WSP

Project: MC COM 160

Sample ID: LCS-62982	Samp	Гуре: LC	S	Tes	tCode: EI	PA Method	8021B: Volat	iles		
Client ID: LCSS	Batc	h ID: 62 9	982	F	RunNo: 8	1821				
Prep Date: 10/1/2021	Analysis [Date: 10)/5/2021	8	SeqNo: 2	894544	Units: mg/K	(g		
Analyte	Result	PQL	SPK value	SPK Ref Val	%REC	LowLimit	HighLimit	%RPD	RPDLimit	Qual
Benzene	0.99	0.025	1.000	0	98.8	80	120			
Toluene	1.0	0.050	1.000	0	100	80	120			
Ethylbenzene	1.0	0.050	1.000	0	99.9	80	120			
Xylenes, Total	2.9	0.10	3.000	0	98.3	80	120			
Surr: 4-Bromofluorobenzene	0.87		1.000		86.6	70	130			

Sample ID: mb-62982	Samp ⁻	Type: ME	BLK	Tes	tCode: E	PA Method	8021B: Vola	tiles		
Client ID: PBS	Batc	h ID: 62	982	F	RunNo: 8	1821				
Prep Date: 10/1/2021	Analysis [Date: 10	0/5/2021	S	SeqNo: 2	894545	Units: mg/k	(g		
Analyte	Result	PQL	SPK value	SPK Ref Val	%REC	LowLimit	HighLimit	%RPD	RPDLimit	Qual
Benzene	ND	0.025								
Toluene	ND	0.050								
Ethylbenzene	ND	0.050								
Xylenes, Total	ND	0.10								
Surr: 4-Bromofluorobenzene	0.86		1.000		86.2	70	130			

Qualifiers:

- * Value exceeds Maximum Contaminant Level.
- D Sample Diluted Due to Matrix
- H Holding times for preparation or analysis exceeded
- ND Not Detected at the Reporting Limit
- PQL Practical Quanitative Limit
 - S % Recovery outside of range due to dilution or matrix

- B Analyte detected in the associated Method Blank
- E Value above quantitation range
- J Analyte detected below quantitation limits
- P Sample pH Not In Range
- RL Reporting Limit

Page 41 of 41



Hall Environmental Analysis Laboratory 4901 Hawkins NE Albuquerque, NM 87109 TEL 505-345-3075 F4X: 505-345-4107

Albuquerque. NM 87109
TEL: 505-345-3975 FAX: 505-345-4107
Website: clients.hallenvironmental.com

Client Name: WSP Work Order Number: 2109H25 RcptNo: 1 Received By: Cheyenne Cason 9/30/2021 7:30:00 AM Completed By: Isaiah Ortiz 9/30/2021 9:01:09 AM KRG 9 10/01/21 Reviewed By: KPG 10/01/41 Chain of Custody 1. Is Chain of Custody complete? Yes 🗸 No 🗌 Not Present 2. How was the sample delivered? Courier Log In 3. Was an attempt made to cool the samples? No 🗌 Yes V NA 🗍 Were all samples received at a temperature of >0° C to 6.0°C No L NA 🗌 Yes 🗸 5. Sample(s) in proper container(s)? No 🗌 Yes 🗸 6. Sufficient sample volume for indicated test(s)? Yes 🗸 No 🗌 7. Are samples (except VOA and ONG) properly preserved? No 🗌 Yes 🗸 8. Was preservative added to bottles? Yes 🗌 No V NA 🗌 Received at least 1 vial with headspace <1/4" for AQ VOA? No 🗌 NA V 10. Were any sample containers received broken? Yes 🗌 No V # of preserved bottles checked 11. Does paperwork match bottle labels? Yes 🗸 No L for pH: (Note discrepancies on chain of custody) (<2 or >12 unless noted) 12. Are matrices correctly identified on Chain of Custody? Adjusted⁴ Yes 🗸 No 🗌 13. Is it clear what analyses were requested? Yes V No 🗌 14. Were all holding times able to be met? Checked by Yes 🗸 No 🗌 (If no, notify customer for authorization.) Special Handling (if applicable) 15. Was client notified of all discrepancies with this order? Yes No 🗌 NA V Person Notified: Date: By Whom: Via: eMail Phone Fax In Person Regarding: Client Instructions: 16. Additional remarks: 17. Cooler Information Cooler No Temp °C Condition Seal Intact Seal No Seal Date Signed By 1 2.8 Good Not Present 2 1.4 Good Not Present 3 3.4 Good Not Present

Page 1 of 1

O	-uie	-of-Cu	Chain-of-Custody Record	Turn-Around Time:	d Time:					!	1	
Client:	3	WSP USA	SA Inc.	- XStandard	d 🗆 Rush	_		I	HALLE	INN	ENVIRONMENT	NTAL
	(A)	Scooke	e Iterb	Project Name:					w haller	OTO.	www.hallanvironmontal.com	ORY
ng A	Mailing Address:	848	E. 2nd Ave	JW	COM #	0°)1 ≠	4901	4901 Hawkins NE	3 1	buquerd	Albuquerque, NM 87109	
				Project #:			Tel. 5	Tel. 505-345-3975		Fax 50	505-345-4107	
Phone #:	100	85-0	970-385-1096						Ana	Analysis Request	quest	
il or	email or Fax#:	brook	brooke. herb@wsp. com	Project Manager:	ager:		_		10		(11	
C P	QA/QC Package:			,			MR				Jəsc	
区 Standard	ard		☐ Level 4 (Full Validation)	15rooke	e Herb	0	10				₹Vγ	
Accreditation:	tion:	□ Az Co	□ Az Compliance	77	, HSC	Adams	4.15.15	(r.				
□ NELAC		□ Other		On Ice:	Ves Ves	ON 🗆	ВО	b09	S			
	l ype)	LVL		# of Coolers		J., 1 (4	D (e	роц	Aeta	(∀		
				Container	Preservative	HEAL No.	81 Pes H:8015	təM) 80	78 A7:	OV) 05	illoO ls	
		Matrix	Sample Name	Type and #	Type	S2H6012	ЧT	33	RC	82		
1-28-7	1.430	Soil	5501	(1) toz.	1000	100	×		×			
	14))		5502			700	X		X			
	14,33		5503			5003	×		X			
-	14,35		5504			S	X		X			
	14127		5505			SOU	\times		\ \ \			
	1431		9055			32	メメ		1>			
	1433		5567		-	100	×		×			
_	1435		82508			m8	×		X			
^	1437		SSOCI		_	60	×		X			
-	1439		2510			010	X X		X			
	1441		5511			110	×		×			
	1443	>	5512	?	>	210	λ ×		X			
Date: Til	Time:	Relinquished by:	d by: Callums	Received by:	Via:	Date Time	Remarks: 2.8-022	902	C. 3	Coleman		
Date: Til	182V	Relinquished by:	d by:	Received by:	Via:	Date Time	3.4-0=3.4	3.4)	Josh	, actours a usp. com	on Sp. Com
	- 67	N IN S	1	,								

	Chain	of-C	Chain-of-Custody Record	Turn-Around Time:	d Time:						Page	U	, 01	\sim l	40	M
Client:	11			Standard	d 🗆 Rush	ų,			П	Ī	ALL	EN	VIE	NON	HALL ENVIRONMENT	FAL
				Project Name:								2	ח		ANALISIS LABORALORI	O.E.
Mailir	Mailing Address:	3:		1	MC COM	M # 160	0	4	901 H	w sniwk	ww.naii	Albud	nmeni	www.nailenvironmental.com	100	
				Project #:					Tel 50	505-345-3975	3975	Fax	505	505-345-4107	60 1	
Phone #:	e #:										Ā	Analysis Request	Red	uest		
email	email or Fax#:			Project Manager:	ager:				15			†C		(1		-
QA/Q(QA/QC Package:	a.s								5//	014)S Ԡ		uəsq		
□ St	□ Standard		☐ Level 4 (Full Validation)							VISC		04		ΙΑ∖Ιτ		
Accre	Accreditation:	□ Az Cc	☐ Az Compliance	Sampler:								O ^{5,}		ıəs		
□ NELAC	LAC	□ Other		On Ice:	Ø Yes	oN 🗆			100		10	N	(A	Pre		
	□ EDD (Type)			# of Coolers:	1						tals		_) ա		
				Cooler Temp(including CF):	(including CF):	See first page	(°C)				əM.			lifor		
				Container	-		NO.	/ XΞ	ed h	M) 8	8 AЯ	0 (Vo	8) 0	oO le		
Date	1	Matrix	Sample Name	Type and #	Type	212	52460				BCI			stoT		
K-88-9	5741 6	Soil	5513	(1) 402	000		013	\times								
	1444		SSIY	/			210	X				1	Ē			
-	1449		5515				015	X								
	1450		5516				918	X				1				
	1452		5517				7	X		-		1				
	1.453		\$518				810	X								
	1456		5519		_		019	X								
	1457	_	5520				070	X				1				
-	1459		1255				071	X		-						
	1500		5522				027	X			- 1	X				, -
~	1507	(5523				073	X			1					
>	1504	À	SS, AL	>	>		770	X			,	1				
Date:	Time:	Relinquished by:	ed by:	Received by:	/ Via:	Date		Remarks:	S:						1	
2	1203	7	gu union	I'M W	Mar	12/21	1203									
Date:		Relingdished by:	bed by:	Received by:	Via:	Date	Time									
12/621	1820	12h	not was	m	Gowlier.	9130pm	070									
	If necessary,	samples sub	If necessary, samples submitted to Hall Environmental may be subcontracted to other accredited laboratories. This serves as notice of this possibility. Any sub-contracted data will be clearly notated on the analytical report.	ontracted to other a	ccredited laborator	ries. This serves a	as notice of this p	ossibility.	Any sub	-contract	ed data w	I be clea	rly notate	d on the an	alytical report.	

Client: Mailing Address: Phone #: email or Fax#:			1									The second secon
Mailing Add			Standard	d 🗆 Rush				E S	LL E	STU	A POINT	HALL ENVIRONMENTAL
Mailing Add			Project Name:	2.0						1	1200	RAICE
Phone #:	ress:		MC	1 60M	9 #	4	901 Ha	www.	V.IIdilleliv		www.italietiviloliitietitäl.com 4901 Hawkins NF - Albuquerque NM 87400	100
Phone #:			Project #:				Tel 505	505-345-3975	975	Fay 50	Eay 505-345-4107	601
email or Fa									Inal	Analysis Request	equest	
00,40	:#:		Project Manager:	ager:					† C		(1	
Standard Standard	age:	Level 4 (Full Validation)				(8021		SMIS	OS '†O		nəsqy	
Accreditation:		Az Compliance	Complex				35 F		J ' ² '		дuə	
□ NELAC			On Ice:	NO.			308		NC			
□ EDD (Type)	1		# of Coolers:		ON I		/səp		_			
			Cooler Temp	:=.	- Bust was (°C)		ioite			(AC		
Date Time	e Matrix	Sample Name	Container Type and #	Preservative Tvpe	EO.	XEX / 108:H91	9081 Pe	DB (Me	SCRA 8) 09Z	oS) 0728	
150 150	1506 50:1	5825	11402	1007	\$20	X			9-	3		
0151	-	S526			07.6	X			1			
1151		5527			120	X			4			
(512)	8	8528			078	X			X			
1514	4	5529			620	X			X			
₹.	1515	5530			030	X			X			
1万円	t	5531			0.31	X			×			
	5.2	8532			750	X			×			
N 55	9	5533	K	16	0.33	X			X			
Date: Time:	Relimenished By:	ad By.	Donoting by:	Vie								
19		Callens		3	945/ 1/203	Kemarks:	:;					
Date: Time:	Relinquished by:	ed by:	Received by:	Via:	Ė							
728/1/12/621	100	182 / Wr was (on court 9/30/4 676	(m	COURT	9/30/a GTUC							

ENCLOSURE B – PHOTOGRAPHIC LOG



PHOTOGRAPHIC LOG					
WHIPTAIL MIDSTREAM	MC COM #160	31403189.002			
LLC	RIO ARRIBA COUNTY, NEW MEXICO				

Photo No. Date
1 9/28/2021

View of excavated area where

View of excavated area where release breeched containment. Area where SS33 was collected (looking west)



 Photo No.
 Date

 2
 9/28/2021

View of the center of the release/excavation area within the containment, showing various soil sample locations (looking south).





PHOTOGRAPHIC LOG						
WHIPTAIL MIDSTREAM	MC COM #160	31403189.002				
LLC	RIO ARRIBA COUNTY, NEW MEXICO					

Photo No.	Date
3	9/28/2021

View of the eastern side of the release/excavation area within the containment, showing various soil sample locations (looking east).



Photo No.	Date
4	9/28/2021

View of the western side of the release/excavation area within the containment, showing various soil sample locations (looking southwest).



HELP

DELLIS (FOR WHIPTAIL MIDSTREAM LLC) SIGN OUT

Searches

Districts:

Counties:

Operator Data

Aztec

Rio Arriba

Submissions

Administration

OCD Permitting

Action Search Results

[C-141] Release Corrective Action (C-141) Application

Submission Information

Submission ID:

[373240] Whiptail Midstream LLC

Description:

Operator:

Whiptail Midstream LLC [373240]

MC COM #160

nAPP2125652492 {Discovery: 09/10/2021, Active, , Federal}

Status:

APPROVED

Status Date:

09/13/2021

References (1):

nAPP2125652492

Forms

Attachments:

C-141

Questions

This submission type does not have questions, at this time.

Acknowledgments

This submission type does not have acknowledgments, at this time.

Comments

No comments found for this submission.

Conditions

Summary:

marcus (9/13/2021), When submitting future reports regarding this release, please submit the calculations used or specific justification for the volumes reported on the initial C-

141

Reasons

https://wwwapps.emnrd.nm.gov/OCD/OCDPermitting/OperatorData/Action...0&ef=83,236,243,190,32,61,182,86&gh=45,131,189,198,122,198,100,19

No reasons found for this submission.

	_	

Summary:			Created	Туре	Amount	Status	Saved
	DOYWJ-210913-C-1410	Fee	9/13/2021	SB553 A.(2) [ADMIN]	\$150.00	Paid [PAID]	9/13/2021
		Payment	9/13/2021	Credit Card [CC]	\$150.00	Paid [PAID]	9/13/2021

Go Back

New Mexico Energy, Minerals and Natural Resources Department | Copyright 2012 1220 South St. Francis Drive | Santa Fe, NM 87505 | P: (505) 476-3200 | F: (505) 476-3220

EMNRD Home OCD Main Page OCD Rules Help

DELLIS (FOR WHIPTAIL MIDSTREAM LLC) SIGN OUT HELP

Searches

Districts:

Counties:

Operator Data

Aztec

Rio Arriba

Submissions

Administration

OCD Permitting

Action Search Results

[NOTIFY] Notification Of Release (NOR) Application

Submission Information

Submission ID:

[373240] Whiptail Midstream LLC

Whiptail Midstream LLC [373240]

MC COM #160

nAPP2125652492 {Discovery: 09/10/2021, Active, , Federal}

Status: APPROVED Status Date: 09/13/2021

References (1): nAPP2125652492

Forms

Operator:

Description:

This application type does not have attachments.

Questions

Location of Release Source

Please answer all the questions in this group.

MC COM #160 Site Name Date Release Discovered 09/10/2021 Federal Surface Owner

Incident Details

Please answer all the questions in this group.

Incident Type Produced Water Release

Did this release result in a fire or is the result of a fire No Has this release reached or does it have a reasonable probability of reaching a No

Has this release endangered or does it have a reasonable probability of endangering

Has this release substantially damaged or will it substantially damage property or the

Is this release of a volume that is or may with reasonable probability be detrimental

to fresh water

Nature and Volume of Release

Material(s) released, please answer all that apply below. Any calculations or specific justifications for the volumes provided should be attached to the follow-up C-141 submission.

Crude Oil Released (bbls) Details

Produced Water Released (bbls) Details

Is the concentration of dissolved chloride in the produced water >10,000 mg/l

Condensate Released (bbls) Details

Not answered.

Not answered.

Not answered.

Not answered.

Not answered.

Other Released Details

Are there additional details for the questions above (i.e. any answer containing Other, Specify, Unknown, and/or Fire, or any negative lost amounts)

Not answered.

Yes, major release.

Not answered.

No, according to supplied volumes this does not appear to be a "gas only" report.

• Unauthorized release of a volume, excluding gases, of 25 barrels or more

Nature and Volume of Release (continued)

Is this a gas only submission (i.e. only significant Mcf values reported)

Was this a major release as defined by 19.15.29.7(A) NMAC

Reasons why this would be considered a submission for a notification of a major .

release

If YES, was immediate notice given to the OCD, by whom

If YES, was immediate notice given to the OCD, to whom

Not answered.

If YES, was immediate notice given to the OCD, when

Not answered.

If YES, was immediate notice given to the OCD, by what means (phone, email, etc.) Not answered.

With the implementation of the 19.15.27 NMAC (05/25/2021), venting and/or flaring of natural gas (i.e. gas only) are to be submitted on the C-129 form

Initial Response

The responsible party must undertake the following actions immediately unless they could create a safety hazard that would result in injury.

The source of the release has been stopped

True

The impacted area has been secured to protect human health and the environment

True

Released materials have been contained via the use of berms or dikes, absorbent

True

pads, or other containment devices

All free liquids and recoverable materials have been removed and managed

If all the actions described above have not been undertaken, explain why

Not answered.

Per 19.15.29.8 B. (4) NMAC the responsible party may commence remediation immediately after discovery of a release. If remediation has begun, please prepare and attach a narrative of actions to date in the follow-up C-141 submission. If remedial of been successfully completed or if the release occurred within a lined containment area (see 19.15.29.11(A)(5)(a) NMAC), please prepare and attach all information needed for closure evaluation in the follow-up C-141 submission.

Acknowledgments

1	Lacknowledge that I	am	authorized	to submit	notification	of a	releases	on heha	If of m	/ onerator

I acknowledge that upon submitting this application, I will be creating a new incident file (assigned to my operator) to track the notification(s) and corrective action(s) for a release, pursuant to NMAC 19.15.29.

I acknowledge that creating a new incident file will require my operator to file subsequent submission(s) of form "C-141, Application for administrative approval of a release notification and corrective action", pursuant to NMAC 19.15.29.

I hereby certify that the information given above is true and complete to the best of my knowledge and understand that pursuant to OCD rules and regulations all operators are required to report and/or file certain release notifications and perform corrective actions for releases which may endanger public health or the environment.

I acknowledge the fact that the acceptance of a C-141 report by the OCD does not relieve the operator of liability should their operations have failed to adequately investigate and remediate contamination that pose a threat to groundwater, surface water, human health or the environment.

📝 I acknowledge the fact that, in addition, OCD acceptance of a C-141 report does not relieve the operator of responsibility for compliance with any other federal, state, or local laws and/or regulations.

Comments

No comments found for this	submission.
Conditions	
Summary:	ejohnson (9/13/2021), When submitting future reports regarding this release, please submit the calculations used or specific justification for the volumes reported on the initial C-141.
Reasons	
No reasons found for this su	ubmission.
Fees	
No fees found for this subm	ission.
Go Back	
	New Marine Force: Mineral and Natural Bossumos Bossumos I Consider 2012

New Mexico Energy, Minerals and Natural Resources Department | Copyright 2012 1220 South St. Francis Drive | Santa Fe, NM 87505 | P: (505) 476-3200 | F: (505) 476-3220

EMNRD Home OCD Main Page OCD Rules Help

Subject: The Oil Conservation Division (OCD) has accepted the application, Application ID: 48187

Date: September 13, 2021 at 2:35 PM

To: Ernie Johnson ernie.johnson@whiptailmidstream.com



To whom it may concern (c/o Ernest Johnson for Whiptail Midstream LLC),

The OCD has accepted the submitted *Notification of a release* (NOR), for incident ID (n#) nAPP2125652492. with the following conditions:

• When submitting future reports regarding this release, please submit the calculations used or specific justification for the volumes reported on the initial C-141.

Please reference nAPP2125652492, on all subsequent C-141 submissions and communications regarding the remediation of this release

NOTE: As of December 2019, NMOCD has discontinued the use of the "RP" number.

If you have any questions regarding this application, or don't know why you have received this email, please contact us.

ocd.enviro@state.nm.us



Subject: The Oil Conservation Division (OCD) has approved the application, Application ID: 48186

Date: September 13, 2021 at 4:51 PM

To: Ernie Johnson ernie.johnson@whiptailmidstream.com

(0)

To whom it may concern (c/o Ernest Johnson for Whiptail Midstream LLC),

The OCD has approved the submitted Application for administrative approval of a release notification and corrective action (C-141), for incident ID (n#) nAPP2125652492, with the following conditions:

 When submitting future reports regarding this release, please submit the calculations used or specific justification for the volumes reported on the initial C-141

The signed C-141 can be found in the OCD Online: Imaging under the incident ID (n#).

If you have any questions regarding this application, please contact me.

Thank you, Ramona Marcus Compliance Officer Advanced 505-470-3044 Ramona.Marcus@state.nm.us



Subject: The Cil Conservation Division (OCD) is rereviewing the application, Application ID: 61609.

Date: February 25, 2022 at 10:54 AM

To: Ernie Johnson ernie.johnson@whiptailmidstream.com

To whom it may concern (c/o Ernest Johnson for Whiptail Midstream LLC),

The OCD has determined that the rejected submission Application for administrative approval of a release notification and corrective action (C-141), for incident ID (n#) nAPP2125652492,

should be returned to "Under OCD Review" status.

Sorry for any inconvenience.

You will receive another email when this re-evaluation is complete.

Thank you, Cory Smith 505-334-6178 cory.smith@state.nm.us

New Mexico Energy, Minerals and Natural Resources Department 1220 South St. Francis Drive

Santa Fe, NM 87505



Subject: The Oil Conservation Division (OCD) has rejected the application, Application ID: 61609

Date: March 23, 2022 at 10:36 AM

To: Ernie Johnson ernie.johnson@whiptailmidstream.com

To whom it may concern (c/o Ernest Johnson for Whiptail Midstream LLC),

The OCD has rejected the submitted Application for administrative approval of a release notification and corrective action (C-141), for incident ID (n#) nAPP2125652492, for the following reasons:

 1. Sample depths not recorded 2. Chlorides &/or Total Petroleum Hydrocarbons not fully delineated based on closure standards established for 0 to 4 feet below grade - 19.15.29.12C (2), then to 19.15.13.D (1). For further explanation, see document within OCD's web site referred to as "Procedures for Implementation of the Spill Rule: September 6, 2019"

The rejected C-141 can be found in the OCD Online: Permitting - Action Status, under the Application ID: 61609.

Please review and make the required correction(s) prior to resubmitting.

If you have any questions why this application was rejected or believe it was rejected in error, please contact me prior to submitting an additional C-141.

Thank you, Nelson Velez Environmental Specialist - Advanced 505-469-6146 Nelson.Velez@state.nm.us



Subject: The Oil Conservation Division (OCD) is rereviewing the application, Application ID: 61609.

Date: March 23, 2022 at 1:50 PM

To: Ernie Johnson ernie.johnson@whiptailmidstream.com

To whom it may concern (c/o Ernest Johnson for Whiptail Midstream LLC),

The OCD has determined that the rejected submission Application for administrative approval of a release notification and corrective action (C-141), for incident ID (n#) nAPP2125652492, should be returned to "Under OCD Review" status.

Sorry for any inconvenience.

You will receive another email when this re-evaluation is complete.

Thank you, Cory Smith 505-334-6178 cory.smith@state.nm.us



Subject: The Oil Conservation Division (OCD) has rejected the application, Application ID: 61609

Date: March 23, 2022 at 2:53 PM

To: Ernie Johnson ernie.johnson@whiptailmidstream.com

To whom it may concern (c/o Ernest Johnson for Whiptail Midstream LLC),

The OCD has rejected the submitted Application for administrative approval of a release notification and corrective action (C-141), for incident ID (n#) nAPP2125652492,

for the following reasons:

Closure request denied based on bullets 1 & 2. 1. Sample depths not recorded 2. Chlorides &/or Total Petroleum
Hydrocarbons not fully delineated based on closure standards established for 0 to 4 feet below grade - 19.15.29.12C
(2), then to 19.15.13.D (1). See document within OCD's web site referred to as "Procedures for implementation of the
Spill Rule: September 6, 2019". 3. Responsible party must re-submit closure report by May 25, 2022 (approximately
60 days from this notification).

The rejected C-141 can be found in the OCD Online: Permitting - Action Status, under the Application ID: 61609. Please review and make the required correction(s) prior to resubmitting.

If you have any questions why this application was rejected or believe it was rejected in error, please contact me prior to submitting an additional C-141.

Thank you, Nelson Velez Environmental Specialist - Advanced 505-469-6146 Nelson.Velez@state.nm.us



DELLIS (FOR WHIPTAIL MIDSTREAM LLC) SIGN OUT HELP

Searches

Operator Data

Submissions

Administration

OCD Permitting

Searches

hes Incider

Incident Details

NAPP2125652492 MC COM #160 @ I-35-24N-07W 1734N 225E

	nformation				Qui
Site Name: Well:	MC COM #160				 Ger Mat Eve
Facility:					• Ord
Operator:	[373240] Whiptail Mic	dstream LLC			
Status:	Closure Not Approve	d	Severity: Major		Ass
Type:	Produced Water Rele	ease	Surface Owner: Federal		• Inci
District:	Aztec		County: Rio Arriba (39)		Nev
					• New
Incident Location:	I-35-24N-07W 173	34 FNL 225 FEL			• New
Lat/Long:	36.265271,-107.5374	167 NAD83			• New
Directions:					• New
					 <u>New</u> <u>New</u>
otes					• New
Source of Referral:	Industry Rep		Action / Escalation: Referred to Enviror	mental Inspector	
Resulted In Fire:			Will or Has Reached Watercourse:		
Endangered Public He	ealth:		Property Or Environmental Damage:		
Fresh Water Contamir	nation.				
ontact Details Contact Name:	Ernest Johnson		Contact Title:		
vent Dates					
Date of Discovery:		09/10/2021	OCD Notified of Release:	09/10/2021	
Extension Date:		03/23/2022			
Initial C-141 Received	d:	09/13/2021	Cancelled Date:		
Characterization Repo	ort Received:		Characterization Report Approved:		
Remediation Plan Red	ceived:		Remediation Plan Approved:		
			Remediation Due:	05/25/2022	
Closure Report Recei	ved:		Closure Report Approved:		
Compositional Ana	alysis of Vented an	nd/or Flared Natural Gas			
o Compositional Analys	sis Found				
	S				
Incidents Materials					
ncidents Materials					
ncidents Materials		Volume			

https://www.apps.emnrd.nm.gov/OCD/OCDPermitting/Data/Incidents/IncidentDetails.aspx?id=nAPP2125652492.

Corrosion Other (Specify) Produced Water 210 210 BBL

Incident Events

Date	Detail
03/23/2022	The (03/23/2022, C-141) application [61609] was rejected by OCD. The operator was emailed with details of this event.
03/23/2022	Closure request denied based on bullets 1 & 2. 1. Sample depths not recorded 2. Chlorides &/or Total Petroleum Hydrocarbons not fully delineated based on closure standards established for 0 to 4 feet below grade - 19.15.29.12C (2), then to 19.15.13.D (1). See document within OCD's web site referred to as "Procedures for implementation of the Spill Rule: September 6, 2019". 3. Responsible party must re-submit closure report by May 25, 2022 (approximately 60 days from this notification).
03/23/2022	The (03/23/2022, C-141) application [61609] was returned to under OCD review.
03/23/2022	The (03/23/2022, C-141) application [61609] was rejected by OCD. The operator was emailed with details of this event.
02/25/2022	The (03/23/2022, C-141) application [61609] was returned to under OCD review.
02/24/2022	Closure report not approved. Explanation as follows: 1. Chloride >600 mg/Kg in soils 0'-4' below ground surface (b.g.s.) in 24 of 33 samples - 19.15.29.12C(2) & 19.15.29.13D(1) NMAC 2. Chlorides not fully delineated for the impacted area identified. 3. Depths b.g.s. per sample not recorded.
02/24/2022	The (03/23/2022, C-141) application [61609] was rejected by OCD. The operator was emailed with details of this event.
11/12/2021	The (03/23/2022, C-141) application [61609] was assigned to this incident.
09/13/2021	The (09/13/2021, C-141) application [48186] was accepted by OCD. The operator was emailed with details of this event.
09/13/2021	An application [48186] was submitted to OCD for review. It was submitted, indicating that it was an: [C-141] Application for administrative approval of a release notification and corrective action The operator was emailed confirmation of this event.
09/13/2021	The (09/13/2021, C-141) application [48186] was assigned to this incident.
09/13/2021	The (09/13/2021, NOR) application [48187] was assigned to this incident.
09/13/2021	Initial Response question & answers at the time of notification were as follows.
	The source of the release has been stopped: True.
	The impacted area has been secured to protect human health and the environment: True. The impacted area has been secured to protect human health and the environment: True. The impacted area has been secured to protect human health and the environment: True.
	 Released materials have been contained via the use of berms or dikes, absorbent pads, or other containment devices: True. All free liquids and recoverable materials have been removed and managed appropriately: True.
09/13/2021	New incident created by the operator, upon the submission of notification of release.
09/10/2021	C-141 received on 9/13/2021 for release on 9/10/2021. The cause of the release was reported as "Whiptail discovered a release on September 10, 2021, at the MC COM #160 located in section 7, T24N, R7W in Rio Arriba County. The volume of crude oil released is estimated at 210+ bbls at this time, of which some bbls were released outside of containment. The release was caused by a failure in the threads of a 2 inch to 1 inch reducer fitting on the above ground line downstream of the produced water discharge pump. The discharge line where the fitting failed filled the containment with produced water mixed with some oil and the liner is believed to be compromised. Whiptail removed 210 bbls of standing liquids via vac truck and are pulling back the liner to investigate potential impact to soil. A third party contractor has been retained to oversee remediation of the release."

Orders		
Gradio		

No Orders Found

New Mexico Energy, Minerals and Natural Resources Department | Copyright 2012 1220 South St. Francis Drive | Santa Fe, NM 87505 | P: (505) 476-3200 | F: (505) 476-3220

EMNRD Home OCD Main Page OCD Rules Help

WPX SJB Gating's Chaco 2407-351 Nos. 159H & 160m ll-Connect Pipeline (NMNM134452)/ Water System (NMNM134453) Plan of Development (POD)

A. PLAN OF DEVELOPMENT

1. Purpose and Need

- a. Purpose and need for the pipeline:
- b. The purpose of the proposed NMNM134452 well connect pipeline system & NMNM134453 waterline is to provide WPX access to public lands managed by BLM to build a pipeline and related facilities to access WPX Oil & Gas Minerals. The need for the proposed project is established by the BLM's responsibility under the Federal Land Policy and Management Act of 1976 to respond to a request for ROW grants over public lands.
- c. What will be constructed?

The proposed pipeline system will consist of two trenches. Trench 1 will have an 8-inch steel gas/liquids line and a 4-inch poly gas/liquids line. Trench 2 will have a 6-inch steel gas/liquids line and a 4-inch poly gas/liquids line. In addition, a 4-inch poly or steel water pipeline will be placed in either Trench 1 or 2. The trenches, which will be offset from one another by 5 feet, will both be located within the 40-foot-wide pipeline corridor ROW that is approximately 6,404.1 feet in length. Two SF299 applications have been submitted in regards to these authorizations, NMNM134452 is in regards to oil and gas and another SF299, NMNM134453, in regards to water.

d. Commodity to be transported and for what purpose:

Natural gas, water, and hydrocarbon liquids will be transported for the operation of WPX Energy's mineral lease.

e. <u>Is the pipeline for a gathering system, trunk line, or distribution line?</u> This pipeline will be part of WPX SJB Gathering's gathering system.

f. Will it be surface or subsurface?

This pipeline system will be subsurface.

g. Length and width of the right-of-way and the area needed for related facilities:

The pipeline will total approximately 6,383.8 feet on BLM lands and will be constructed within a 40-foot wide ROW.

h. Is this ancillary to an existing right-of-way?

The pipeline corridor parallels or overlaps the below listed existing disturbance areas:

- 1. Chaco 2407-35I Nos. 159H & 160H Well Pad
- 2. Existing Beeline pipeline corridor
- 3. Existing BLM resource road
- i. <u>List alternative routes or locations</u>:

No reasonable alternatives to the proposed action have been developed that would result in significantly fewer impacts or any clear advantages over the proposed action. The proposed pipeline corridor follows the most economic and direct route based on the location of existing WPX and WPX-SJB infrastructure, existing disturbance, and surface resources.

j. Estimated start date and duration of pipeline construction activities:

WPX-SJB plans to start construction immediately upon issuance of ROW grants and expects construction to last 4-6 weeks.

2. Right-of-way Location

a. Legal description:

Please see attached map labeled attachment #1

Section 34 & 35 in Township 24 North, Range 7 West and Section 3 in Township 23 North, Range 7 West. <u>Driving Directions:</u>

To access the project area, from the intersection of U. S. Highway 550 and U. S. Highway 64 in Bloomfield, New Mexico travel southerly on U.S. Highway 550 for 48.3 miles to Mile Marker (MM) 102.9. Turns left off highway and continue for 1.0 mile to fork in roadway, turn left at fork and continue for 0.4 miles down Rocky Berry hill to fork in roadway at the bottom of the hill. Turn left (Westerly) for 0.7 miles to 4-way intersection, continue straight (Northwesterly) for 0.1 miles to 4-way intersection. Go straight for 0.2 miles to fork in roadway. Turn right (Easterly) for 1.0 mile to 4-way intersection on the edge of an existing well pad. Go straight for 0.1 miles through an existing well pad to proposed Chaco 2407-35I Nos. 159H & 160H Well Pad.

b. Centerline survey for complete project:

Please see attached map labeled attachment #1

c. Additional site specific engineering surveys for critical areas:

There are no critical areas requiring engineered drawings for this authorization.

d. Maps and drawings showing river crossings:

There were no water drainage or erosion issues observed with the site.

e. Acre calculation of the right-of-way by land status and ownership: BLM public lands, 5.88 acres of ROW.



3. Government Agencies Involved

a. FERC, USFWS, BIA, USFS:

No involvement necessary for this authorization

b. Copy of FERC Sec. 7c Application, if applicable:

This is not a FERC regulated pipeline.

c. State and local agencies that may be involved:
No involvement necessary for this authorization

4. Facility Design Factors

a. Pipeline pressure standards:

1) pipe wall thickness:

Steel 4" nominal=0.188 in wt

Steel 6" nominal=0.188 in wt Poly 4" nominal=1.21 in wt

2) pounds per square inch (psi) rating:

Steel 4" & Steel 6"=1440 psi

1

Poly 4"= 1500psi

b. Type and toxicity of pipeline product:

Natural gas- non toxic

Water- non toxic

Hydrocarbon liquids- non toxic

c. Anticipated operating temperatures:

Steel 4" & Steel 6"= 50 to 120 degrees F Poly 4"= 180 degrees F

d. Depth of the pipeline:

- 1) road depth: minimum of 6 feet
- 2) drainage depth: minimum of 6 feet
- 3) normal depth: 4 feet
- e. Permanent width or size:

40 foot permanent ROW width

f. Location, purpose, dimensions, and acreage of any temporary use areas:

Vehicle, material and equipment staging and storage will be kept within the ROW.

g. required or proposed upgrades to existing access roads

No upgrades will be made to existing access roads as they will be used in "as is" condition and be brought up to FFO standards if necessary at end of the use.

5. Additional Components of the Right-of-Way

- a. Facilities at each end of the pipeline:
 - WPX SJB Gathering Chaco Trunk 4 Extension 3 Pipeline and Waterline (NMNM134452 & NMNM134453)
 - Chaco 2407-35I Nos. 159H & 160H Well Pad
 - Meter runs
 - Pig Launchers
 - Cross over valve assemblies
- b. Connection to an existing right-of-way:
 - 1) Existing components on or off public land
 No existing components on or off public land
 - 2) Possible future components

Meter run

Pig launcher

Cross over vale assembly

- c. Within a pipeline corridor:
 - 1) other pipelines within the corridor- parallels Beeline Pipeline and Enterprise Pipeline
 - 2) off-set requirements- 15 feet
- d. Location of pumping and/or compressor stations:

Chaco 2407-35I Nos. 159H & 160H Well Pad, Section 35, T24N, R7W, N.M.P.M.

e. Need for sand and gravel and where will it be obtained:

If a need for sand and gravel arises then it will be obtained at any available source on FFO BLM Public Lands within close proximity to project area coordination for source will take place with the FFO BLM roads specialist.

f. Communication facilities needed to operate the facility:

No communication facilities are necessary for this authorization

g. Location of staging or equipment storage, and include areas that may need remediation:

Vehicle, material, and equipment staging and storage will be kept within the ROW.

6. Construction of the Facilities

- a. Construction description:
 - 1) major facilities-

No major facilities to be constructed

- 2) ancillary facilities-
 - Chaco 2407-35I Nos. 159H & 160H Well Pad
 - WPX SJB Gathering Chaco Trunk 4 Extension 3 Pipeline
 - Meter runs
 - Pig Launchers
 - Cross over valve assemblies
 - Cathodic Protection Cathodic protection is an integral part of maintaining the integrity of pipelines, wellbores, and other sub-grade metallic structures. It is accomplished through the use of sacrificial anode beds. Anode beds consist of a sacrificial metal (anode), a rectifier, and cabling. The sacrificial metal is a more easily corroded metal. The purpose of the sacrificial anode beds is to provide the necessary material for the anodic process of cathodic protection. The rectifier and cabling provide the electrical current required to effectively protect the sub-grade structure (cathode).

1

b. Work force:

Approximately 5-10 pipeline construction personnel will be onsite during construction. Approximately 5-10 standard size oilfield pickups will be used to transport construction personnel and 5 transport truck loads to deliver equipment to location. Workers will be on-site 10 hours a day, 7 days a week, for the duration of construction. The majority of the workers will commute to the construction ROW early in the morning (between 6:00 a.m. and 7:00 a.m.) and will return in the evening during non-peak traffic hours (between 5:30 p.m. and 6:30 p.m.). Heavy equipment will be transported to the site and left on the ROW until construction is complete.

c. Flagging or staking the right-of-way:

ROW will be staked to ensure all activity is confined to authorized area. The centerline of the pipeline will be staked at 100 to 200 foot intervals to delineate the limits if the pipeline construction corridor and TUA's. All staking will be maintained for the duration of the pipeline construction.

d. Clearing and grading:

Within the approved pipeline corridor all vegetation will be cleared, the top 6 inches of topsoil (if available) will be salvaged and stockpiled. Vegetation removed during construction, including trees that measure less than 3 inches in diameter (at ground level) and slash/brush will be chipped or mulched and incorporated into top soil as additional organic matter. Trees 3 inches in diameter or greater will be cut to ground level and delimbed. Tree trunks and cut limbs will be stacked within the permitted project area for public access. The subsurface portion of trees (tree stumps) will be hauled to an approved disposal facility.

e. Description of construction process and facilities:

Construction methods will be in compliance with FFO BLM Gold Book Standards. After completion of clearing and grading activities trenching activities will be conducted using a trencher or track hoe. The pipeline trench will be a minimum of 4 feet in depth. Under watercourses, the trenches will be deep enough to allow for 6 feet of soil cover between the pipes and the wash. The trenches will be a minimum of 16 inches in width. Soft plugs will be placed every quarter of a mile within the trench. No more than half a mile of open trench or the amount of trench that can be worked in a day will be opened at a time unless a night watchman is utilized for open trench monitoring. Backfilling operations will be performed within a reasonable amount of time to ensure that the trench is not left open for more than 24 hours. If a trench is left open overnight, it will be fenced with a temporary fence or a night watchman will be utilized. After trenching and pipe placement in the trenches, the soils excavated from the trenches will be returned and compacted to prevent subsidence. The trenches will be compacted after approximately two feet of fill is placed within the trenches and after the ground surface has been leveled. After the pipe has been welded and coated a side-boom tractor will be used to place the pipe into the trench. After trenching and pipe placement in the trenches, the soils excavated from the trenches will be returned and compacted to prevent subsidence. The trenches will be compacted after approximately two feet of fill is placed within the trenches and after the ground surface has been leveled.

f. Cathodic Protection Installation:

To install an anode bed a vertical bore is drilled and casing of the specified size and amount is set. Casing is a minimum of 20 feet in length. Upon encountering ground water, drilling shall cease and depth to ground water (DTGW) recorded using a conductive tape technique (Wellsounder) before commencing to the desired bore depth. This information is recorded on the supplied groundwater depth log form. The bore will be completed to a desired vertical bore depth of approximately 300 feet. Given a 240 foot anode length and varying lengths of surface casing, the overall bore shall be allowed to vary by no more than ±60 feet from the standard 300 feet. Once the bore is completed and cased, the anode is installed in accordance with the manufacturer's specifications. The bore is then backfilled with Conducrete using a tremie tube technique starting from TD of the bore. The casing will be cut and capped 12 inches below the surface. The

specified flush grade valve is then installed directly over the bed. The bed k on (Lat/Long) is recorded and full drill log report is completed and filed with WPX. The bed will not be energized for a minimum of 45 days.

g. Access to, and along, right-of-way during construction:

Access to and along ROW will be utilizing existing roadways, two-tracks and approved ROW

h. Traffic control:

Traffic Control signage will be utilized within construction areas when needed. No thru traffic is anticipated to be impacted for the construction of this pipeline.

i. Engineering drawings and specifications for site-specific problems relating to surface use or special mitigation:

No site specific problems have been identified for this authorization.

j. <u>Diagrams</u>, drawings, and cross sections to help visualize the scope of the project:

Please see attached pipeline centerline drawing labeled attachment #1

k. Special equipment that will be utilized:

None

- Contingency planning:
 - Holder contacts
 WPX Energy
 Andrea Felix- Regulatory Specialist
 505-333-1849
 - 2. BLM contacts Realty Specialist Scott Hall 505-564-7721

m. Safety requirements:

Signage for traffic control will be utilized if needed. The NM One Call Notification System will be utilized prior to commencement of construction. WPX Energy and their contractors will follow Company Best Management Practices and Policies.

n. Industrial wastes and toxic substances:

No wastes will be stored and no toxic substances to be generated on ROW.

o. <u>Post-construction requirements and activities:</u>

Post-Construction requirements and activities will be followed as stipulated in the ROW grant.

7. Resource Values and Environmental Concerns

a. Address at level commensurate with anticipated impacts and location with regard to existing corridors:

The anticipated impacts are minimal and temporary in nature during construction as all disturbances will parallel the proposed access and all pipeline disturbances will be reclaimed.

b. Potential issues and/or conflicts regarding livestock grazing, public health and safety, and resources:

air. noise, geologic hazards, mineral and energy resources, paleontological resources, <u>cultural resources</u>, soils, water, <u>vegetation</u>, forest resources, wildlife, <u>migratory birds</u>, <u>threatened and endangered species</u>, visual resources, <u>noxious weeds</u>, <u>livestock grazing</u>, BLM projects, recreation activities, wilderness, etc.

The above <u>underlined</u> resources have the potential to be impacted by this project.

c. Project design features to mitigate the above issues and/or conflicts:

The following design features and best management practices in addition to the stipulations in the ROW grant and FFO BLM Gold Book Standards will be followed to mitigate the above identified issues and/or conflicts. For additional detailed information on the below listed design features and best management practices please refer to WPX Energy Production, LLC's Proposed Chaco 2407-35I Nos. 159H & 160H Oil and Natural Gas Wells Project Environmental Assessment

1. Control of Waste

- 5. Protection of Flora and Fauna, including SSS and Livestock
- 2. Protection of Cultural Resources3. Protection of Top Soil
- 6. Protection of the Public7. Protection of Air Resources
- 4. Prevention and Control of Weeds
- 8. Protection of Water Resources

- 8. Operation and Maintenance
 - a. Will new or expanded access be needed for operation and maintenance?

No new or expanded access will be needed for the operation or maintenance of this pipeline system once placed into service. If an event occurs that expanded access is needed a request to additional TUA will be submitted on an SF 299 to FFO BLM.

- b. Will there be hydrostatic testing and subsequent release of water and what is the anticipated volume?

 Yes, hydrostatic testing will occur on the new pipeline system. No, there will not be subsequent release of water, as we will haul the water used for hydrostatic testing to our nearest drilling rig for re use.
- c. Will removal and/or addition of pipe and/or pumps be required as part of pipeline maintenance?

No, there will be no remova installation of pipe or pumps as part of pipeline itenance.

d. Will all maintenance activities be confined within the right-of-way? Yes, all maintenance activities will be confined within existing ROW.

e. Safety:

All above ground equipment not subject to safety requirements will be painted the color stipulated in the ROW grant. A reflective material may be used to reduce hazards that may occur when structures are near a roadway.

- f. Will industrial wastes and toxic substances be generated or stored on right-of-way?

 No industrial wastes or toxic substances will be generated or stored on ROW.
- g. Inspection and maintenance schedules:
 - 1) will these be conducted on-the-ground and/or by aircraft: pipeline inspections will be conducted on the ground
 - 2) if by aircraft, will the aircraft require landing strips and/or heliports- Not by aircraft
- h. Work schedules:

Monday thru Sunday

i. Fire control:

In case of a fire emergency fire extinguishers are available in company vehicles.

j. Contingency planning:

Holder contacts
 WPX Energy
 Andrea Felix- Regulatory Specialist
 505-333-1849

2. BLM contacts Realty Specialist Scott Hall 505-564-7721

B. RECLAMATION PLAN- Please see attached labeled as attachment # 2

- 1. Cathodic Protection
 - a. P/A Process The decommissioning of the anode bed will be completed in accordance with all State, Federal and local regulatory requirements. The first step is to de-energize and lock out/tag out (LO/TO) the power source to the anode bed prior to disassembling the junction box. The junction box is then disassembled and any casing vaults and/or pads that may be present are removed. Personnel will mill and circulate as much backfill, cable, and residual anode material within the casing as practicable to the surface. All drill cuttings will be safely and securely contained during removal. If the casing is non-removable, the casing and conductors will be cut 4' below grade. The bed will then be completely pressure-filled with cement grout by using a tremie tube technique. The cement grout used shall be rated at 4000 psi (25.58 MPa). All cables and raceways installed to service the bed shall be excavated and removed. Once everything has been removed and/or cut, plugged with cement, and abandoned in place, all disturbed areas will be backfilled and graded.

and the viri

ATTACHMENT 1 - Survey Plats

Tugak in seria. Nekater sadirat di Trakia a shi shida yagiri seriali ya kakilasa iniya daki italika kisa ika i Takilasafata - Makakilasa ini a sari katapanganganga salikit ta matawaka dan salasa sigangaka sebilah jili tan

्**र्वेश्वरि**ष्टा कर प्राप्त कर है। के एक एक स्पार्ट कर प्रियमिक्क कर्नु हुए एक एक प्रियमिक क्षिति के कि कि कि कि

ી કહ્યું કે કુલ કરવા કરતા છે. કુલ કે કહ્યું કે માટે કે કહ્યું કે કહ્યું કહ્યું કે કે કુલ કરવા કરતા છે. જે કહ્ય આ પ્રાથમિક કહ્યું કરતા છે. જે કહ્યું કે કે કહ્યું કે કહ્યું કે કહ્યું કરતા હતા હતા. આ માટે કહ્યું કે કહ્યું કે તું કહ્યું કહ્યું કહ્યું કે ક

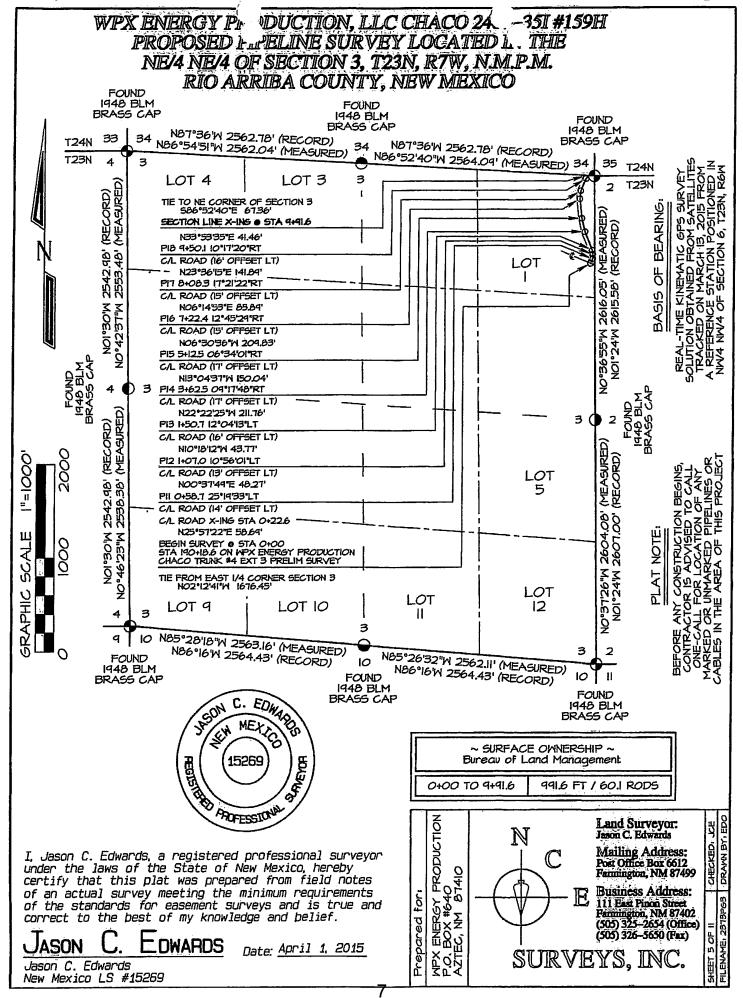
. International part

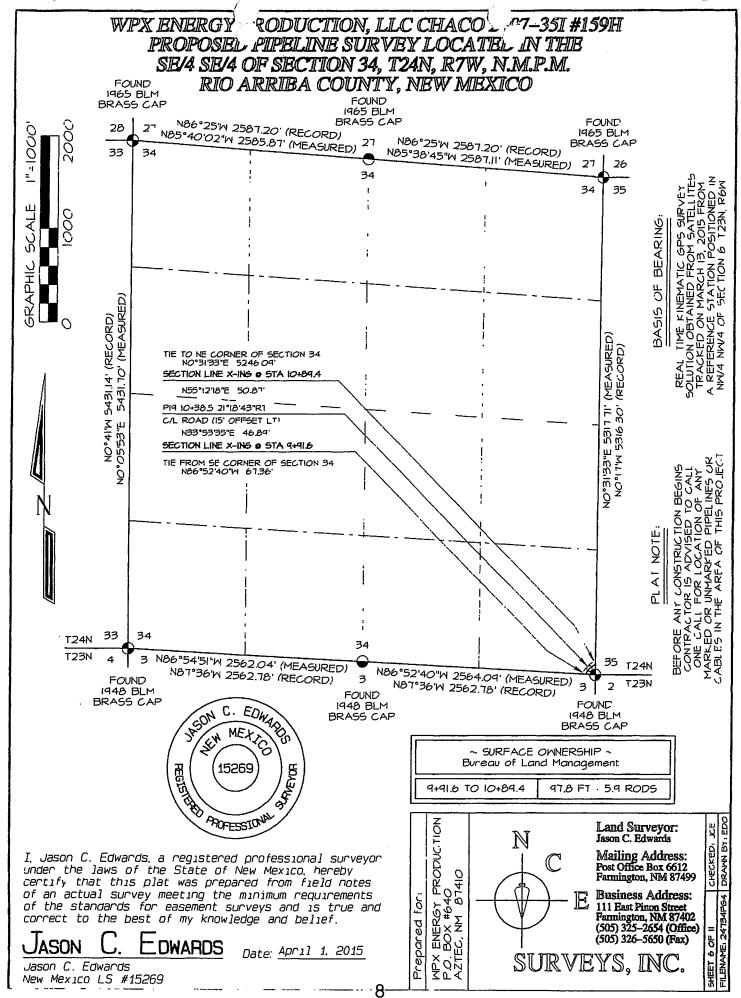
સ્કૂરિકોર્ટર, કુલ્લાનું કહ્યું કેલ્કિકોનું ફિલ્મ જિલ્લાના અસ્કેલુંકા પાલાના લોક લાઇ તમારે તે જોઈને કોઈને સ્કાન

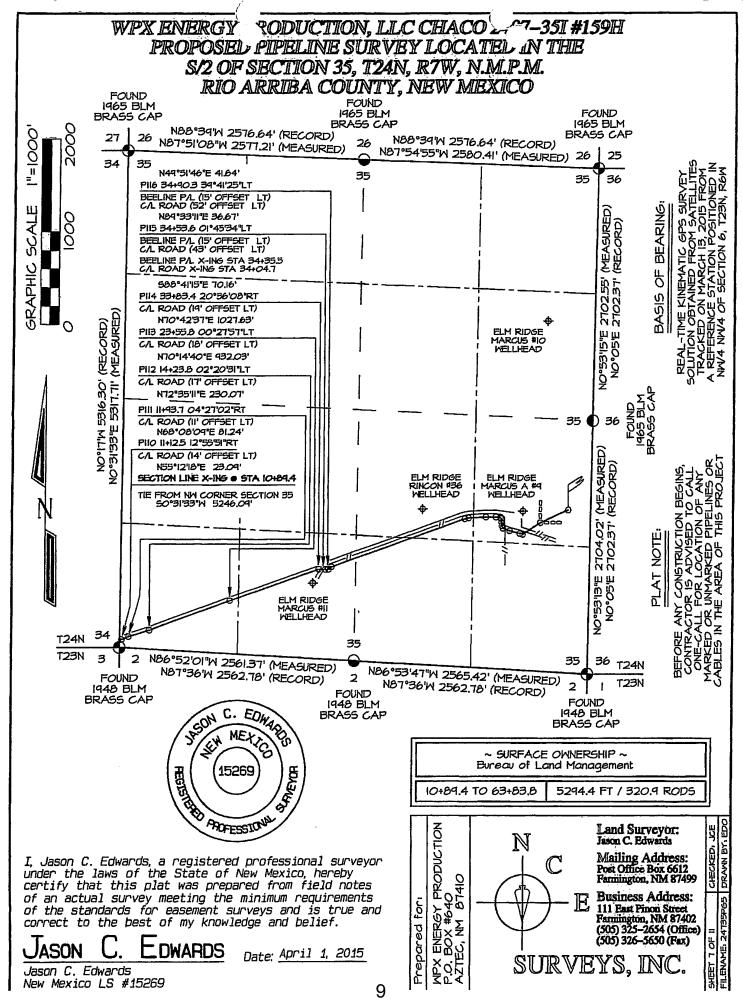
Here ka kalika ke lema terdah dia lemata semakan kalika kalika kelahisa dia kelahisa di kalika di kelahisa di Kalika kelahisa di kelahisa di mengalah kelahisa di kelahisa di kelahisa di kelahisa di kelahisa di kelahisa d

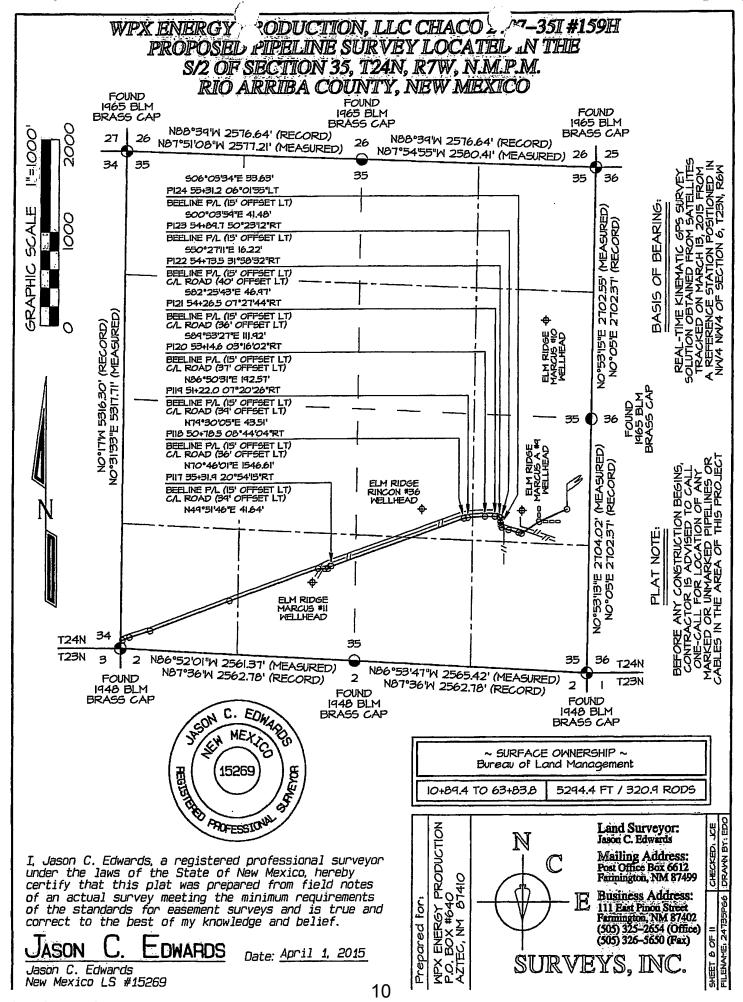
and through the parties of the control of the control of the control of the field of the field of the control o

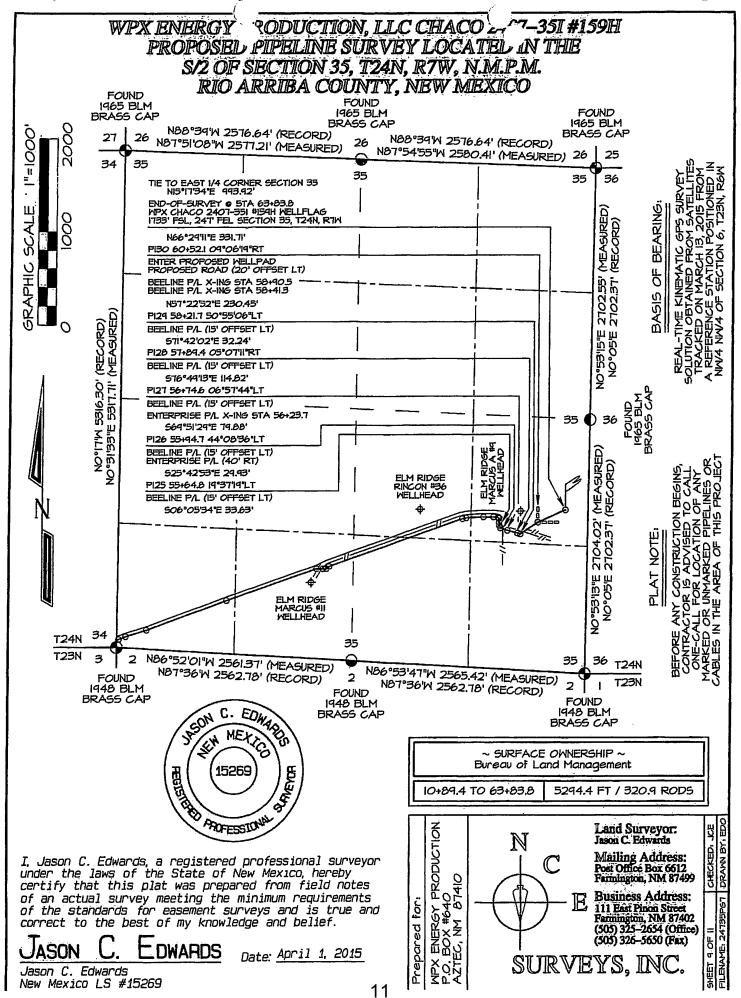
જુકા મહેલાકે કરો કરો તરા માત્રા કરતા છે. જિલ્લા કાલ કરો કરો કે મુખ્ય પ્રદાન કે કરાવાની પ્રાપ્ત કરી છે. પાર્ટિક આ માત્રો કોઇ કે કાર્ય કરો કે જુકા કરી તે માત્રા કરે હતી છે. જે માત્રો કે જિલ્લા કોઇ કરી પાર્ટિક કરી કરી છે. જો જુકા કુલ કોઈ કર્યા કરી પાર્ટિક કે કરી કે ફિલ્લા કરતા હતા કરી કરી હતી. જે પાર્ટિક કુલ કરી કરી પ્રદાન કરતા હતા ક

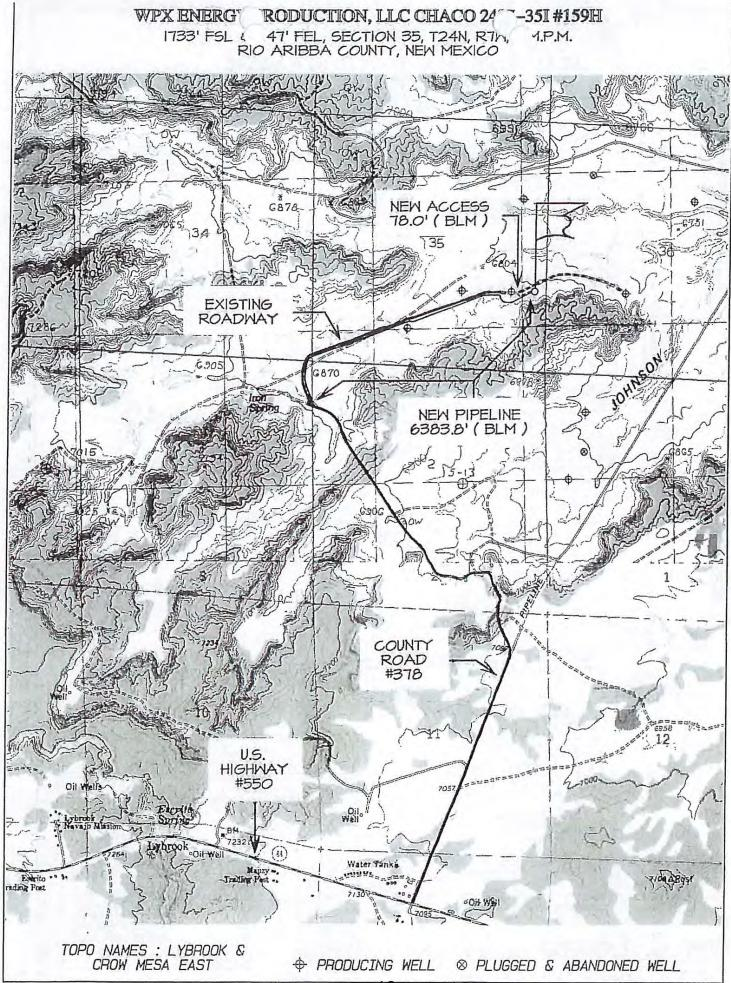












ATTACHMENT 2 - Reclamation Plan

有效 (12. 15.14) 化多数化 计多数数数数据 (13. 13. 13. 13.

with restricts of the few of their

e el co**le**nation

वेशको प्राप्तातः । वेदास्त्रीय व अन्तवन् । इक्षेत्रभागि

errore, errog o salvo

Maria de Problèm, la capada de 1965/ Labora de Labora de Labora Labora de 1964/2004, labora de Labora Labora de 1964/2004, labora de Labora

WPX Energy Production, LLC Reclamation Plan

Chaco 2407-35I Nos. 159H & 160H Oil and Natural Gas Well Pad, Access and Pipeline Project

April 2015



WPX Energy Production, LLC 721 South Main Avenue Aztec, New Mexico 87410 Phone: (505) 333-1800 FAX: (505) 333-1805

Developed by



Energy Inspection Services 752 Main Ave, Suite 201 Durango, CO 81301 970.422.8649

Reclamation Plan

Table of Contents

1.0 Introduction					
1.1 Vegetation Reclamation Procedure B					
1.2 Revision of the Reclamation Plan					
2.0 Project Description1					
2.1 Estimated Total Area of Disturbance					
3.0 Pre-Disturbance Site Visit3					
3.1 Vegetation Community3					
3.2 Proposed Reclamation Seed Mix					
3.3 Vegetation Reclamation Standards					
3.4 Pre-Disturbance Weed Survey					
3.5 Pre-Disturbance Soil Evaluation					
3.6 Pre-Disturbance Site Photographs5					
4.0 Reclamation Techniques for Successful Revegetation10					
4.1 Vegetation and Site Clearing					
4.2 Topsoil Stripping, Storage, and Replacement					
4.3 Water Management/Erosion Control Features					
4.4 Seedbed Preparation					
4.5 Soil Amendments					
4.6 Seeding					
4.7 Noxious and Invasive Weed Control					
5.0 Monitoring Requirements12					
5.1 Interim Reclamation					
5.1.1 Initiation					
5.1.2 Annual Monitoring and Reporting12					
5.1.3 Attainment of Vegetation Reclamation Standards					
5.2 Long-Term Monitoring13					
5.3 Final Abandonment					
5.4 Cessation of Monitoring13					
6.0 References					

15

Reclamation Plan

Li	ST	OF	T۵	BL	.ES

Table 2-1. Legal coordinates for the proposed wellhead and bottom hole locations	•
Table 3-2. Sagebrush Community seed mix	_
Table 3-3. Reclamation goal for Sagebrush Community vegetation cover	4
Table 3-4. List of required pre-disturbance site photographs	

ACRONYMS

BLM	Bureau of Land Management
FAN	final abandonment notice
FFO	Farmington Field Office
FSL	from the south line
FWL	from the west line
GPS	global positioning system
PLS	pure live seeds
ROW	right-of-way
TUA	temporary use areas
WPX	WPX Energy Production, LLC

Reclamation Plan (Procedure B)

Applicant	WPX Energy Production, LLC (WPX)
Project Type	Well Pad, Access Road, Pipeline
Well, Oil and Gas Lease, or Right-of-Way (ROW) Name	Chaco 2407-35I Nos. 159H & 160H
Legal Location	Chaco 2407-35I No. 159H: 1733 feet FSL and 247 feet FEL, Section 35, Township 24 North, Range 7 West, NMPM Rio Arriba County, New Mexico and Chaco 2407-35I No. 160H: 174 feet FSL and 225 feet FEL, Section 35, Township 24 North, Range 7 West, NMPM Rio Arriba County, New Mexico
Lease Number	NMSF 078354

1.0 Introduction

This reclamation plan has been prepared to meet the requirements and guidelines of the Bureau of Land Management (BLM) Farmington Field Office (FFO) Bare Soil Reclamation Procedures (BLM 2013a) and Onshore Oil and Gas Order No. 1.

The WPX Energy Production, LLC (WPX) contact person for this reclamation plan is:

Andrea Felix Regulatory Specialist WPX Energy Production LLC 721 South Main Avenue Aztec, New Mexico 87410 505-333-1849

1.1 Vegetation Reclamation Procedure B

Completion of a Vegetation Reclamation Plan in accordance with Procedure B of the BLM/FFO Bare Soil Reclamation Procedures is required for surface disturbing actions, grants, or permits authorized by the BLM/FFO that result in bare mineral soil across an area greater than or equal to 1 acre, not including a BLM/FFO-approved working area. Working areas include areas routinely used to operate and maintain facilities or improvements. The FFO makes no distinction between interim and final revegetation processes; revegetation processes and standards are the same for all revegetation activities.

1.2 Revision of the Reclamation Plan

WPX may submit a request to the BLM/FFO to revise the Reclamation Plan at any time during the life of the project in accordance to page 44 of the Gold Book (USDI-USDA 2007). WPX will include justification for the revision request.

2.0 Project Description

WPX is proposing to construct the Chaco 2407-35I Nos. 159H and 160H well pad, access road, and well-tie pipeline. The proposed project would be located on BLM-managed land and would access federal minerals administered by the BLM/FFO. The proposed project would be located within Rio Arriba County, New Mexico, approximately 39 miles south-southeast of the town of Bloomfield, New Mexico;

2.5 miles northeast of Lybrook, New Mexico; 2.5 miles north of U.S. Highway 550; and 0.6 mile west of County Road 378.

Two wells, the Chaco 2407-35I 159H and 160H, would be horizontally drilled from the proposed well pad. The wells would access the federal mineral estate administered by the BLM/FFO. The legal coordinates for the wellhead surface and bottom hole locations are listed in Table 2-1.

Table 0-1. Legal coordinates for the proposed wellhead and bottom hole locations

Well Number Location		Legal Description		
Wellhead		1733 feet FSL and 247 feet FEL, Section 35, Township 24 North, Range 7 West, NMPM Rio Arriba County, New Mexico		
159H Bottom hole	751 feet FSL and 230 feet FWL, Section 35, Township 24 North, Range 7 West, NMPM Rio Arriba County, New Mexico			
Wellhead		1734 feet FSL and 225 feet FEL, Section 35, Township 24 North, Range 7 West, NMPM Rio Arriba County, New Mexico		
160H Botto	Bottom hole	2282 feet FSL and 230 feet FWL, Section 35, Township 24 North, Range 7 West, NMPM Rio Arriba County, New Mexico		

Notes: FNL = from north line, FSL = from south line, FWL = from west line, FEL = from east line, NMPM = New Mexico Principal Meridian

WPX would construct a pipeline system in two trenches. Trench 1 will have an 8-inch steel gas/liquids line and a 6-inch poly gas/liquids line. Trench 2 will have two 6-inch steel gas/liquids lines. In addition, a 6-inch poly water pipeline will be placed in either Trench 1 or 2. The trenches, which will be offset from one another by 5 feet, will both be located within a 50-foot-wide pipeline/access road ROW corridor that is approximately 106 feet in length. The pipelines would be constructed in Section 35, in Township 24 North, Range 7 West, New Mexico Principal Meridian (NMPM). The proposed access road runs parallel to the proposed pipeline within the 50-foot wide ROW.

2.1 Estimated Total Area of Disturbance

Drilling of the proposed Chaco wells would require constructing an irregular shaped well pad, approximately 325-foot by 400-foot well pad (4.19 acres), with an additional 50-foot construction buffer zone on all four (2.14 acres). The resulting area would encompass a 6.33-acre working area and result in 6.00 acres of new surface disturbance.

To access the site, a 78-foot access road would be constructed within a 30-foot wide ROW (0.05 acres) from the start of the access to the edge of the well pad. Approximately 61 feet will overlap the proposed construction zone (0.06 acre). The proposed pipeline corridor would be 6,052.1 feet long from the edge of the well pad to the tie-in point on the Chaco Trunk 4 Extension 3 pipeline. This entire length will be within a 40-foot wide Right of Way (ROW) paralleling and adjacent to an existing access road (5.50 acres) with 59 feet overlapping the proposed construction zone. Approximately 331.1 feet would overlap the proposed 159H/160H well pad from the edge of the well pad to the proposed well heads. There would be approximately 3.44 acres of new surface disturbance. All disturbance would be fully reclaimed during interim reclamation.

All approved WPX wells may be utilized for staging areas. The following areas were identified at onsite for staging: WPX Chaco 168H/169H well pad and Chaco Trunk 4-2 CDP. WPX will repair and reclaim any impacts to staging areas.

After interim reclamation, 0.79 acres (0.76 acres associated with the well pad and 0.03 acres for the access road) would remain in use for operation (Table 2-3).

Table 0-2. Surface disturbance acreage

	Acreage		Description of Acreage Following Post-Construction Reclamation			
Feature	Total	New Disturbance	Fully Reclaimed (Reseeded and Recontoured)	Reseed Only	Long-term Disturbance	
Well Pad & Construction Zone	6.331	6.00	4.48	1.09	0.76	
Access Road Corridor	0.05	0.05	0.02	1-1-	0.03	
Pipeline Corridor	5.50 ²	3.44	5.50	-	÷	
Total	11.88	9.44	10.00	1.09	0.79	

¹ 0.05 acres of disturbance overlaps and has been accounted for in the Access Road Corridor.

3.0 Pre-Disturbance Site Visit

The pre-disturbance site visit occurred on February 10, 2015. Table 3-1 provides a list of individuals present at the site visit.

Table 0-1. Pre-disturbance site visit attendees

Name	Affiliation	Contact Number		
Roger Herrera	BLM/FFO	505-564-7703		
Tony Joe	Navajo HPD			
Andrea Felix	WPX	505-333-1849		
Mark Lepich	WPX	505-333-1803		
Johnny Stinson	Adobe Contractors, Inc.	505-632-1486		
Fred Harden	La Plata Archaeological Consultants	970-565-8708		
Jacob Brown NCE		505-486-1695		
Benito Casas	NCE	505-486-1695		
Mindy Paulek	Energy Inspection Services (EIS)	505-333-1894		

3.1 Vegetation Community

The proposed project area vegetation is classified as sagebrush shrubland community. The dominant species' throughout the project area is big sagebrush (*Artemisia tridentata*). No New Mexico Department of Agriculture Class A- or B- listed species were identified within the project area.

² 0.05 acres of disturbance overlaps and has been accounted for in the Well Pad & Construction Zone area.

3.2 Proposed Reclamation Seed Mix

Disturbance will be re-contoured, and topsoil will be redistributed and prepared for seeding by the construction contractor. Ripping, disking, and seeding of the site will be done by WPX using the BLM-approved seed mix, which is shown in Table 3-2. The proposed reclamation seed mix takes into account the existing vegetation on the proposed project site.

Table 0-2. Sagebrush Community seed mix

Common Name	Scientific Name	Variety	Season	Form	PLS lbs/acre ¹
Fourwing saltbush	Atriplex canescens	VNS	Cool	Shrub	2.0
Winterfat	Krascheninnikovia lanata	VNS	Cool	Shrub	2.0
Sand dropseed	Sporobolus cryptandrus	VNS	Warm	Bunch	0.5
Western wheatgrass	Pascopyrum smithii	Arriba	Cool	Sod- forming	4.0
Indian ricegrass	Achnatherum hymenoides	Paloma or Rimrock	Cool	Bunch	4.0
Bottle brush squirreltail	Elymus elymoides	Tusas or VNS	Cool	Bunch	3.0
Blue flax	Linum lewisii	Apar	Cool	Forb	0.25
Small burnet	Sanguisorba minor	Delar	Cool	Forb	2.0

¹Based on 60 pure live seeds (PLS) per square foot, drill seeded; double this rate (120 PLS per square foot) if broadcast or hydro-seeded.

3.3 Vegetation Reclamation Standards

Requirements for determining reclamation and its successful completion of the selected vegetation community are determined by the reclamation percent cover standards for the community, as outlined in Table 3-3. These standards must be met during post-disturbance monitoring procedures in order for the BLM/FFO to sign off on the attainment of vegetation reclamation standards.

Table 0-3. Reclamation goal for Sagebrush Community vegetation cover

Functional Group	Percent (%) Foliar Cover	Common Species
Trees/Shrubs/Grasses/Forbs	>35	Utah juniper, Piñon pine; big sagebrush, four-wing saltbush, antelope bitterbrush, alkali sacaton, Western wheatgrass, Indian ricegrass, galleta, sand dropseed, scarlet globemallow, wooly Indianwheat, fleabane, Penstemon spp., buckwheat, threadleaf groundsel.
Invasive/undesirables 10% allowed toward meeting standard of 35%.	≤10	Plants that have the potential to become a dominant species on a site where its presence is a detriment to revegetation efforts or the native plant community. Examples of invasive species include cheatgrass, Russian thistle, kochia.

3.4 Pre-Disturbance Weed Survey

During the onsite visits, the proposed action area was surveyed for noxious weeds listed on the New Mexico Department of Agriculture's A and B list. No New Mexico Department of Agriculture Class A- or

Chaco 2407-35I Nos. 159H & 160H Well Pad, Access Road, and Pipeline Project April 2015

B- listed species were identified within the project area. The Onsite Noxious Weed form was completed and signed by the BLM/FFO representative. The form is attached to this Reclamation Plan.

3.5 Pre-Disturbance Soil Evaluation

The BLM/FFO representative and WPX Representative collaboratively decided at the pre-disturbance site visit that no soil testing is necessary for the proposed project area.

3.6 Pre-Disturbance Site Photographs

Photographs were taken of the pre-disturbance site using a digital camera with 16-megapixel capability and without zoom or wide-angle adjustments. Each photograph in the Reclamation Plan is notated with the direction the photograph was taken and the location of the photo point. The photographs locations are listed in Table 3-4.

Table 0-4. List of required pre-disturbance site photographs

Photo Point	Photographs	Location Description		
А	1, 2, 3, 4	From each well pad corner, looking toward the center stake		
В	5, 6, 7, 8	Four Cardinal directions from the center stake		
C 9		Access Start		
D 10		Access End		




Photo Point:	Α	Location:	Chaco 2407-35I 159H and 160H (corner 6)
Photo Number:	1	Photo Direction:	Southeast



Photo Point:	А	Location:	Chaco 2407-35I 159H and 160H (corner 5)	
Photo Number:	2	Photo Direction:	Northwest	




Photo Point:	Α	Location:	Chaco 2407-35I 159H and 160H (corner 3)	
Photo Number:	3	Photo Direction:	Southwest	




Photo Point:	А	Location:	Chaco 2407-35I 159H and 160H (corner 2)	
Photo Number:	4	Photo Direction:	Southeast	



Photo Point:	В	Location:	Chaco 2407-35I 159H and 160H (center stake)
Photo Number:	5	Photo Direction:	North




Photo Point:	В	Location:	Chaco 2407-35I 159H and 160H (center stake)
Photo Number:	6	Photo Direction:	East



Photo Point:	В	Location:	Chaco 2407-35I 159H and 160H (center stake)
Photo Number:	7	Photo Direction:	South




Photo Point:	В	Location:	Chaco 2407-35I 159H and 160H (center stake)
Photo Number:	8	Photo Direction:	West



Photo Point:	C	Location:	Access Start
Photo Number:	9	Photo Direction:	East-southeast




Photo Point:	D	Location:	Access End	
Photo Number:	10	Photo Direction:	West-northwest	

4.0 Reclamation Techniques for Successful Revegetation

All activities associated with the construction, use/operation, maintenance, and abandonment or termination of the Chaco 2407-35I 159H and 160H wells are limited to areas approved in the Applications for Permit to Drill (APDs) and the Right-of-Way (ROW) Grants.

4.1 Vegetation and Site Clearing

Vegetation removed during construction, including trees that measure less than 3 inches in diameter (at ground level) and slash/brush, will be chipped or mulched and incorporated into the topsoil as additional organic matter. If trees are present, all trees 3 inches in diameter or greater (at ground level) will be cut to ground level and delimbed. Tree trunks (left whole) and cut limbs will be stacked. The subsurface portion of trees (tree stumps) will be hauled to an approved disposal facility.

4.2 Topsoil Stripping, Storage, and Replacement

The upper 6 inches of topsoil (if available) will be stripped following vegetation and site clearing. Topsoil will not be mixed with the underlying subsoil horizons and will be stockpiled as a berm along the perimeter of the well pad within the construction zone, separate from subsoil or other excavated material. Topsoil and sub-surface soils will be replaced in the proper order, prior to final seedbed preparation. Spreading shall not be done when the ground or topsoil is wet. Vehicle/equipment traffic will not be allowed to cross topsoil stockpiles. If topsoil is stored for a length of time such that nutrients are depleted from the topsoil, amendments will be added to the topsoil as advised by the WPX environmental scientist or appropriate agent/contractor.

Chaco 2407-35l Nos. 159H & 160H Well Pad, Access Road, and Pipeline Project
April 2015

4.3 Water Management/Erosion Control Features

The BLM/FFO representative and the WPX representative will work in collaboration to develop site-specific erosion control or water management features and to identify installation locations. Potential erosion control or water management features that may be used include (but are not limited to) waterbars or rolling dips for roads, sediment basins or sediment traps, check dams, silt fencing, outlet protection for culverts, erosion control blankets or geotextiles, and straw wattles.

WPX (or its contractors) may use erosion control blankets, straw bales, or straw wattles as appropriate to limit erosion and sediment transport from any stockpiled soils.

As determined during the on-site on February 10, 2015, the following best management practices will be implemented:

- No additional fill would be required to construct the pad.
- Silt traps will be built upstream of all culvert locations. Any additional need for water-control features, such as diversions and/or silt traps, will be determined at interim reclamation.

4.4 Seedbed Preparation

For cut-and-fill slopes, initial seedbed preparation will consist of backfilling and re-contouring. Disturbed areas will be re-contoured to blend with the surrounding landscape, emphasizing restoration of the existing drainage patterns and landform to pre-construction condition, to the extent practicable.

Within areas that will be reseeded, stockpiled topsoil will be evenly redistributed prior to final seedbed preparation. Topsoil will not be redistributed when the ground or topsoil is wet. Seedbed preparation within compacted areas will include ripping to a minimum depth of 18 inches and spacing furrows 2 feet apart. Ripping will be conducted perpendicularly in two phases, where practicable. If large clumps/clods result from the ripping process, disking will be conducted perpendicular to slopes in order to provide terracing and minimize runoff and erosion. Final seedbed preparation will consist of raking or harrowing the spread topsoil prior to seeding to promote a firm (but not compacted) seedbed without surface crusting. Seedbed preparation may not be necessary for topsoil storage piles or other areas of temporary seeding.

4.5 Soil Amendments

Soil amendments will be added to the topsoil, if needed, as advised by the WPX environmental scientist or appropriate agent/contractor.

4.6 Seeding

The seed mix chosen for this project area is listed in Table 3-2. Seeding will occur at the time of interim reclamation. A disc-type seed drill with two boxes for various seed sizes will be utilized for seeding the disturbed areas of the site. WPX or its reclamation subcontractor will ensure that perennial grasses and shrubs are planted at the appropriate depth. Intermediate size seeds (such as wheatgrasses and shrubs) will be planted at a depth of 0.5 inch, larger seeds (such as Indian ricegrass) will be planted at a depth of at 1 to 2 inches, and small seeds (such as alkali sacaton and sand dropseed) will be planted at a depth of 0.25 inch. In situations where differing planting depths are not practicable with the equipment being used, the entire mix will be planted no deeper than 0.25 inch. A drag, packer, or roller will follow the seeder to ensure uniform seed coverage and adequate compaction. Seeding will be run perpendicular to slopes in order to minimize runoff and erosion.

Drill seeding may be used on well-packed and stable soils that occur on gentler slopes and where tractors and drills can safely operate. Where drill seeding is not practicable due to topography, the contractor will hand-broadcast seed using a "cyclone" hand seeder or similar broadcast seeder. Broadcast application of seed requires a doubling of the drill-seeding rate. The seed will then be raked into the ground so the seed is planted no deeper than 0.25 inch below the surface.

4.7 Noxious and Invasive Weed Control

Should any noxious or invasive weeds be documented after earthwork and seeding activities, the BLM/FFO weed coordinator will provide WPX with specific requirements and instructions for weed treatments, including the period of treatment, list of approved herbicides, required documentation to be submitted to the BLM/FFO after treatment, and any other site-specific instructions that may be applicable.

5.0 Monitoring Requirements

Monitoring will be completed according to BLM/FFO Bare Soil Reclamation Procedure B (BLM 2013b). Monitoring activities will be initiated after the project is completed (Interim Monitoring), during the post-disturbance earthwork, and seeding inspection process.

5.1 Interim Reclamation

5.1.1 Initiation

During the post-disturbance inspection at the project site, the BLM/FFO representative (in collaboration with the WPX Representative) will determine site-specific monitoring locations for photo point monitoring and vegetation line point intercept transects. The BLM/FFO will GPS the monitoring locations, take the initial monitoring photographs, and complete the initial monitoring report within 60 days of the post-disturbance earthwork and seeding inspection. The initial report will be available from the BLM/FFO.

5.1.2 Annual Monitoring and Reporting

WPX will be responsible for annual monitoring of the photo points and the vegetation line point intercept transects for the on-lease well pad and access road starting two years after the completion and approval of the earthwork and seeding. BLM-FFO will be responsible for the annual monitoring of the off-lease pipeline. Monitoring may occur during any time of the year. WPX will submit the initial monitoring report to the BLM by December 31 of the year monitored.

Vegetation line point intercept transects will be monitored annually by the WPX until attainment of vegetation reclamation standards is met. The BLM-FFO will monitor the pipeline ROW annually until attainment of vegetation reclamation standards is met.

5.1.3 Attainment of Vegetation Reclamation Standards

When vegetation on a reclaimed site appears to meet the required percent revegetation standard (see Section 3.3), WPX may request BLM/FFO concurrence that vegetation percent cover standards have been attained any time after two calendar years of completion of earthwork and seeding. WPX will submit a written report identifying that revegetation standards have been attained. The BLM/FFO will reply to the operator to confirm concurrence (or not) with a rational for the determination within 60

Chaco 2407-35l Nos. 159H & 160H Well Pad, Access Road, and Pipeline Project April 2015

Reclamation Plan

days of receiving the request. When vegetation on the reclaimed pipeline ROW appears to meet the required percent revegetation standard (see Section 3.3), the BLM/FFO will submit a written report identifying that revegetation standards have been attained.

If the revegetation standards are not attained on any of the project, WPX and the BLM/FFO will analyze the issues that may have contributed to vegetation reclamation failure or lack of meaningful progress. Remedial actions will be developed in collaboration with the BLM if vegetation percent cover standards are not being attained.

5.2 Long-Term Monitoring

After the required percent revegetation standard has been attained, WPX and BLM-FFO will begin long-term monitoring of the respective portions of the project. Every fifth year after attainment, WPX and BLM-FFO will monitor the site at all established photo points to ensure the site remains productive and stable.

5.3 Final Abandonment

If 1 acre or more of bare soil results from earthwork required in preparation for final abandonment, WPX will follow the Vegetation Reclamation Plan in accordance with Procedure B of the BLM/FFO Bare Soil Reclamation Procedures (2013a).

If final abandonment or relinquishment earthwork results in less than 1 acre, but more than 0.1 acre of bare soil, WPX will initiate the Vegetation Reclamation Plan in accordance with Procedure A of the BLM/FFO Bare Soil Reclamation Procedures. Disturbed areas less than 0.1 acre are expected to revegetate naturally from seed sources adjacent to the disturbance (2013a).

Revegetation percent cover standards will be attained, documented, and submitted to the BLM/FFO by WPX or an exception granted before the BLM/FFO will approve a final abandonment notice (FAN) or relinquishment.

5.4 Cessation of Monitoring

Monitoring requirements will remain in effect as long as the permit, grant, or authorization remains in force and until all infrastructure or associated facilities are abandoned by established BLM procedure and a FAN or relinquishment is issued by the BLM/FFO. WPX will document that percent cover standards have been obtained when submitting a request for a FAN or a relinquishment.

6.0 References

- 43 CFR Part 3160, "Onshore Oil and Gas Order No. 1; Onshore Oil and Gas Operations; Federal and Indian Oil and Gas Leases; Approval of Operations," 72 Federal Register 44 (March 2007), pp. 10328-10338.
- BLM. 2013a. Farmington Field Office Bare Soil Reclamation Procedures. Available at: http://www.blm.gov/pgdata/etc/medialib/blm/nm/field_offices/farmington/farmington_planning/surface_use_plan_of.Par.69026.File.dat/FFO%20Bare%20Soil%20Reclamation%20Procedure s%202-1-13.pdf. Accessed September 2014.

Chaco 2407-35I Nos. 159H & 160H Well Pad, Access Road, and Pipeline Project April 2015

Reclamation Plan

- BLM. 2013b. Updated Reclamation Goals. Available at: http://www.blm.gov/nm/st/en/fo/Farmington_Field_Office/ffo_planning/surface_use_plan_of/updated_reclamation.html. September 2014.
- U.S. Department of the Interior U.S. Department of Agriculture (USDI-USDA). 2007. Surface Operating Standards and Guidelines for Oil and Gas Exploration and Development. BLM/WO/ST-06/021+307/REV 07. Bureau of Land Management. Denver, Colorado. 84 pp.

Reclamation Plan	Rec	lam	atior	ıP.	lar
------------------	-----	-----	-------	-----	-----

(1)	ncite	Noxious	Weed	Form
u a		1 2 0 L W 4 K 3 K 1 W 2	W G G W G H	13 · U 9 D M A M

If noxious weeds are found during the onsite, fill out form and submit to FFO weed coordinator
Operator WPK Energy Surveyor(s) Whitely Paulek
Well Name and Number Chaca 2407-35 I 169/160 Date 02/10/15
Location: Township, Range, Section Sec. 35, Ta44, Royw
Location of Project NAD 83 Decimal Degrees

Class A Noxious Weed - Check Box if Found

•	CIASS EXTINATOR	S WCCU — CHECK	L DUA II L'OULU	
Alfombrilla	Diffuse knapweed	Hydrilla	Purple starthistle	Yellow toadflax
Black henbane	Dyer's woad	Leafy spurge	Ravenna grass	
Camelthorm	Eurasian watermilfoil	Oxeye daise	Scotch thistle	
Canada thistle	Giant salvinia	Parrotfeather	Spotted knapweed	
Dalmation toadflax	Hoary cress	Purple loosestrife	Yellow starthistle	

Class B Noxious Weed - Check Box if Found

African rue	Perennial pepperweed	Russian knapwee	i	Tree of heaven
Chicory	Musk thistle	Poison hemlock		
Halogeton	Malta starthistle	Teasel		

Comments: None noted

FFO Representative:

sign and date

Operator Representative

sign and date

42

WPX SJB GATHERING, LLC ASSIGNMENT AND ACCEPTANCE OF LIMITED LIABILITY COMPANY INTEREST

FOR VALUE RECEIVED, and pursuant to that certain Membership Interest Purchase Agreement dated December 31, 2015 ("MIPA"), WPX Energy Holdings, LLC, a Delaware limited liability company (the "Assignor"), hereby assigns and transfers to Shiprock Midstream LLC (f/k/a Rimrock Energy Holdings LLC), a Delaware limited liability company (the "Assignee"), all of its interest in WPX SJB Gathering, LLC, a Delaware limited liability company (the "Company").

Effective March 9, 2016 (the "Closing Date"), Assignee shall have the right to receive from the Company the share of profits or other compensation to which the Assignor would otherwise be entitled, and the right to the return from the Company of the contribution of the Assignor to the capital of the Company. The Assignee shall upon the Closing Date have the right to exercise all of the rights and privileges which the Assignor, as a member, had in the Company.

Further, in consideration for the foregoing transfer, as of the Closing Date, Assignee does hereby assume and agree to be bound by all express and implied covenants, rights, benefits, conditions, obligations and liabilities under Limited Liability Company Agreement of Company dated effective as of April 24, 2014, and hereby ratifies and affirms such agreement by signature below.

[Signature pages follow]



IN WITNESS WHEREOF, Assignor and Assignee have executed this Assignment and Acceptance of Limited Liability Company Interest to be effective as of the date first written above.

WPX ENERGY HOLDINGS, LLC

By: Michael R. Fiser

Title: Senior Vice President Marketing

Date: March 7, 2016

	SHIPROCK	MIDSTRE	AM LLC
--	----------	---------	--------

By: Thomas Lefebvre
Title: Authorized Signatory

Date:



STATE OF NEW MEXICO SECRETARY OF STATE

April 2, 2016

CORPORATION SERVICE COMPANY

PO BOX 9315 SANTA FE NM 87504

RE: SHIPROCK MIDSTREAM LLC

In New Mexico, DBA: WHIPTAIL MIDSTREAM LLC

Entity ID: 5187222

The Office of the Secretary of State has approved and filed the Application For Amended Registration for the above captioned organization effective April 1, 2016. The enclosed Amended Certificate Of Registration is evidence of filing, and should become a permanent document of the organizations records.

The referenced approval does not constitute authorization for the above referenced organization to transact any business which requires compliance with other applicable federal or state laws, including, but not limited to, state licensing requirements. It is the organization's sole responsibility to obtain such compliance with all legal requirements applicable thereto prior to engaging in the business for which it has obtained approval of the referenced document.

Your canceled check, as validated by this office, is your receipt. If you have any questions please contact the Corporations Bureau at (505) 827-4508 or toll free at 1-800-477-3632 for assistance.

Corporations Bureau

OFFICE OF THE SECRETARY OF STATE NEW MEXICO

Amended Certificate Of Registration

OF

SHIPROCK MIDSTREAM LLC 5187222

DELAWARE

In New Mexico, DBA: WHIPTAIL MIDSTREAM LLC

The Office of the Secretary of State certifies that the Application For Amended Registration, duly signed and verified pursuant to the provisions of the

Limited Liability Company Act

(53-19-1 To 53-19-74 NMSA 1978)

have been received and are found to conform to law. Accordingly, by virtue of the authority vested in it by law, the Office of the Secretary of State issues this Amended Certificate Of Registration and attaches hereto a duplicate of the Application For Amended Registration.

Dated: April 1, 2016

In testimony whereof, the Office of the Secretary of State has caused this certificate to be signed on this day in the City of Santa Fe, and the seal of said office to be affixed hereto.

STATE OF SERVICE WAS A SECOND OF 1912 + COMPANY OF 1912 + COMPANY

Brad Winter Secretary of State SUBMIT ORIGINAL AND A COPY TYPE OR PRINT LEGIBLY



FILED SOS Corporation Bureau

APR 0.1 2016

Foreign Limited Liability Company APPLICATION FOR AMENDED CERTIFICATE OF REGISTRATION

The undersigned limited liability company, in order to apply for an Amended Certificate of Registration under the New Mexico Limited Liability Company Act, submits the following statement:

1. The name of the limited liability company is (include NM CORP #):

Shiprock Midstream LLC (NM Corp # 5187222)

2. A Certificate of Registration was issued to this company on: March 8, 2016

3. The limited liability company name has been changed to: Amending #2 to add

a d/b/a name: Whiptail Midstream LLC

4. If the identity of the persons in whom management of the limited liability company is vested has changed since the filing of the original application for Certificate of Registration, the names of the persons currently vested with management of the company are as follows:

Dated: March 28,2016

Shiprock Midstream LLC

Name of Limited Liability Company

Signature of Authorized Person

THIS APPLICATION MUST BE ACCOMPANIED BY AN ORIGINALLY AUTHENTICATED COPY OF THE AMENDED ARTICLES OF ORGANIZATION AS FILED IN THE DOMESTIC STATE.

Form FLLC-AM (revised 6/13)

APR 0 1 2016

Page 1



I, JEFFREY W. BULLOCK, SECRETARY OF STATE OF THE STATE OF DELAWARE, DO HEREBY CERTIFY "SHIPROCK MIDSTREAM LLC" IS DULY FORMED UNDER THE LAWS OF THE STATE OF DELAWARE AND IS IN GOOD STANDING AND HAS A LEGAL EXISTENCE SO FAR AS THE RECORDS OF THIS OFFICE SHOW, AS OF THE THIRD DAY OF MARCH, A.D. 2016.

AND I DO HEREBY FURTHER CERTIFY THAT THE SAID "SHIPROCK MIDSTREAM LLC" WAS FORMED ON THE TWENTY-THIRD DAY OF DECEMBER, A.D. 2015.

AND I DO HEREBY FURTHER CERTIFY THAT THE ANNUAL TAXES HAVE BEEN PAID TO DATE.

5916370 8300

SR# 20161481988

You may verify this certificate online at corp.delaware.gov/authver.shtml

Authentication: 201928711

Date: 03-03-16