District I
1625 N. French Dr., Hobbs, NM 88240
District II
811 S. First St., Artesia, NM 88210
District III
1000 Rio Brazos Road, Aztec, NM 87410
District IV
1220 S. St. Francis Dr., Santa Fe, NM 87505

State of New Mexico Energy Minerals and Natural Resources Department

Oil Conservation Division 1220 South St. Francis Dr. Santa Fe, NM 87505 Form C-141 Revised August 24, 2018 Submit to appropriate OCD District office

Incident ID	nAPP2129771036
District RP	
Facility ID	
Application ID	

Release Notification

Responsible Party

Responsible Party: Cimarex Energy Co.			OGRID: 2	215099		
Contact Nan	ne: Laci Luiş	g			Contact T	Telephone: (432) 571-7800
Contact email: lluig@cimarex.com		Incident #	# (assigned by OCD) nAPP2129771036			
Contact mail Midland, TX		: 600 N Marienfel	d Street, Ste. 600	0		
			Locatio	n of R	elease S	Source
Latitude 32.1	6723				Longitude	e -104.23641
			(NAD 83 in 6	decimal deg	rees to 5 deci	cimal places)
Site Name: T	aos Federal	5H			Site Type:	e: Battery
Date Release	Discovered	: 10/24/2021			API# (if ap	applicable)
TT '. T	I a .:					
Unit Letter	Section	Township	Range	F 1 1	Cou	unty
M	31	24S	27E	Eddy	•	
Surface Owne		Federal T	Nature ar	nd Vol	ume of	f Release fic justification for the volumes provided below)
Crude Oi		Volume Releas				Volume Recovered (bbls)
Noduced Produced	Water	Volume Releas	ed (bbls) 15			Volume Recovered (bbls) 15
Is the concentration of dissolved chloride produced water >10,000 mg/l?		d chloride	in the	☐ Yes ☐ No		
Condensa	ate	Volume Releas	ed (bbls)			Volume Recovered (bbls)
Natural C	3 as	Volume Releas	ed (Mcf)			Volume Recovered (Mcf)
Other (describe) Volume/Weight Released (provide units)			Volume/Weight Recovered (provide units)			
	d ball valve	on the water trans				a hole in the body of the valve. A vacuum truck ne containment will be washed. A liner inspection will be

Received by OCD: 12/27/2021 11:56:07 AM Form C-141 State of New Mexico Page 2 Oil Conservation Division

Page	2	of	14
71026			1

Incident ID	nAPP2129771036
District RP	
Facility ID	
Application ID	

Was this a major release as defined by 19.15.29.7(A) NMAC?	If YES, for what reason(s) does the res	sponsible party consider this a major release?
☐ Yes ⊠ No		
By: Laci Luig	otice given to the OCD? By whom? To Hensley, Robert Hamlet and BLM	whom? When and by what means (phone, email, etc)?
	Initial	Response
The responsible p	party must undertake the following actions immed	iately unless they could create a safety hazard that would result in injury
The source of the rele	ease has been stopped.	
☐ The impacted area ha	s been secured to protect human health	and the environment.
Released materials ha	we been contained via the use of berms	or dikes, absorbent pads, or other containment devices.
All free liquids and re	ecoverable materials have been removed	and managed appropriately.
If all the actions described	d above have <u>not</u> been undertaken, expla	in why:
Per 10 15 20 8 R (1) NM	[AC the responsible party may commen	ce remediation immediately after discovery of a release. If remediation
has begun, please attach	a narrative of actions to date. If remed	ial efforts have been successfully completed or if the release occurred c), please attach all information needed for closure evaluation.
		the best of my knowledge and understand that pursuant to OCD rules and
public health or the environr failed to adequately investig	ment. The acceptance of a C-141 report by that and remediate contamination that pose a	notifications and perform corrective actions for releases which may endanger the OCD does not relieve the operator of liability should their operations have threat to groundwater, surface water, human health or the environment. In r of responsibility for compliance with any other federal, state, or local laws
Printed Name: Laci Luig_		Title: ESH Specialist
Signature: \(\lambda \alpha \cdot\)		Date: 10/24/2021
email: lluig@cimarex.com	n	Telephone: (432) 208-3035
OCD O I		
OCD Only		12/25/2221
Received by: Ramona M	Marcus	Date:

	Page 3 of 1
Incident ID	nAPP2129771036
District RP	
Facility ID	
Application ID	

Site Assessment/Characterization

This information must be provided to the appropriate district office no later than 90 days after the release discovery date.

42 (ft bgs)			
☐ Yes ⊠ No			
☐ Yes ⊠ No			
☐ Yes ⊠ No			
☐ Yes ⊠ No			
☐ Yes ⊠ No			
☐ Yes ⊠ No			
☐ Yes ⊠ No			
☐ Yes ⊠ No			
☐ Yes ⊠ No			
⊠ Yes □ No			
☐ Yes ⊠ No			
☐ Yes ⊠ No			
Attach a comprehensive report (electronic submittals in .pdf format are preferred) demonstrating the lateral and vertical extents of soil contamination associated with the release have been determined. Refer to 19.15.29.11 NMAC for specifics.			
Scaled site map showing impacted area, surface features, subsurface features, delineation points, and monitoring wells. Field data Data table of soil contaminant concentration data Depth to water determination Determination of water sources and significant watercourses within ½-mile of the lateral extents of the release Boring or excavation logs Photographs including date and GIS information Topographic/Aerial maps Laboratory data including chain of custody			

If the site characterization report does not include completed efforts at remediation of the release, the report must include a proposed remediation plan. That plan must include the estimated volume of material to be remediated, the proposed remediation technique, proposed sampling plan and methods, anticipated timelines for beginning and completing the remediation. The closure criteria for a release are contained in Table 1 of 19.15.29.12 NMAC, however, use of the table is modified by site- and release-specific parameters.

Received by OCD: 12/27/2021 11:56:07 AM Form C-141 State of New Mexico Page 4 Oil Conservation Division

	Page 4 of	14
Incident ID	nAPP2129771036	
District RP		
Facility ID		
Application ID		

	otifications and perform corrective actions for releases which may endanger OCD does not relieve the operator of liability should their operations have reat to groundwater, surface water, human health or the environment. In
Printed Name: Laci Luig	Title: ESH Specialist
Signature: \ac'	Date: 12/27/2021
email: lluig@cimarex.com	Telephone: (432) 208-3035
OCD Only	
Received by: Ramona Marcus	Date: 12/27/2021

Incident ID nAPP2129771036 District RP Facility ID Application ID

Closure

The responsible party must attach information demonstrating they have complied with all applicable closure requirements and any conditions or directives of the OCD. This demonstration should be in the form of a comprehensive report (electronic submittals in .pdf format are preferred) including a scaled site map, sampling diagrams, relevant field notes, photographs of any excavation prior to backfilling, laboratory data including chain of custody documents of final sampling, and a narrative of the remedial activities. Refer to 19.15.29.12 NMAC.

Closure Report Attachment Checklist: Each of the following it	ems must be included in the closure report.
A scaled site and sampling diagram as described in 19.15.29.1	1 NMAC
Photographs of the remediated site prior to backfill or photos must be notified 2 days prior to liner inspection)	of the liner integrity if applicable (Note: appropriate OCD District office
Laboratory analyses of final sampling (Note: appropriate ODC	District office must be notified 2 days prior to final sampling)
Description of remediation activities	
and regulations all operators are required to report and/or file certain may endanger public health or the environment. The acceptance of	nediate contamination that pose a threat to groundwater, surface water, a C-141 report does not relieve the operator of responsibility for tions. The responsible party acknowledges they must substantially neditions that existed prior to the release or their final land use in
Printed Name: Laci Luig	Title: ESH Specialist
Signature:	Date: 12/27/2021
\sim	Telephone: (432) 208-3035
OCD Only	
Received by: Ramona Marcus	Date: 12/27/2021
	of liability should their operations have failed to adequately investigate and water, human health, or the environment nor does not relieve the responsible or regulations.
Closure Approved by:	Date:02/16/2022
Printed Name: Chad Hensley	Title: Environmental Specialist Advanced

NAPP2129771036

From: <u>Laci Luig</u>

To: Mike Bratcher, EMNRD; Chad Hensley, EMNRD; Robert Hamlet, EMNRD; BLM NM CFO Spill

Cc: <u>Christian Carnott</u>

Subject: nAPP2129771036 Taos Federal 5 liner inspection

Date: Friday, December 3, 2021 7:22:14 AM

Attachments: <u>image003.jpg</u>

A liner inspection at the Taos Federal 5 Battery has been scheduled for Wednesday, December 8th at 11:00am (MST)

Incident ID: nAPP2129771036 Coordinates: 32.16723, -104.23641

Thank you,



Laci Luig | Environmental Safety & Health Specialist
T: 432.571.7810 | M: 432.208.3035 | <u>lluig@cimarex.com</u> | <u>www.coterra.com</u>
Coterra Energy Inc. | 600 N. Marienfeld Street, Suite 600 | Midland, TX 79701

Coterra Energy Inc. is the result of the merger of Cimarex Energy Co. and Cabot Oil & Gas Corporation on October 1, 2021.



Received by OCD 10 2 12 12 12 136:07 AM

Square/Rectangle Contained Spill with Vessel Displacement NAPP2129771036

Taos federal 5H

L(Ft) W(Ft) D(In) Oil %

73

56

.35

0

Tank Size (Ft)

Tank Count

15.6

6





H20 Spill Before Disp: 21.23

Tank Displacement Vol: 5.96

Oil Spill Total: 0.00


15.28 H20 Spill Total:

Total Bbls Spilled: 15.28

Released to Imaging: 2/10/2022 Spilled: 641.65








































District I
1625 N. French Dr., Hobbs, NM 88240
Phone: (575) 393-6161 Fax: (575) 393-0720 District II

811 S. First St., Artesia, NM 88210 Phone:(575) 748-1283 Fax:(575) 748-9720 District III

1000 Rio Brazos Rd., Aztec, NM 87410 Phone:(505) 334-6178 Fax:(505) 334-6170

1220 S. St Francis Dr., Santa Fe, NM 87505 Phone:(505) 476-3470 Fax:(505) 476-3462

State of New Mexico Energy, Minerals and Natural Resources Oil Conservation Division 1220 S. St Francis Dr. **Santa Fe, NM 87505**

CONDITIONS

Action 68869

CONDITIONS

Operator:	OGRID:
CIMAREX ENERGY CO.	215099
600 N. Marienfeld Street	Action Number:
Midland, TX 79701	68869
	Action Type:
	[C-141] Release Corrective Action (C-141)

CONDITIONS

Created By	Condition	Condition Date
chensley	The OCD accepts your closure report.	2/16/2022