District I
1625 N. French Dr., Hobbs, NM 88240
District II
811 S. First St., Artesia, NM 88210
District III
1000 Rio Brazos Road, Aztec, NM 87410
District IV
1220 S. St. Francis Dr., Santa Fe, NM 87505

State of New Mexico Energy Minerals and Natural Resources Department

Oil Conservation Division 1220 South St. Francis Dr. Santa Fe, NM 87505 Form C-141
Revised August 24, 2018
Submit to appropriate OCD District office

Incident ID	
District RP	
Facility ID	
Application ID	

Release Notification

Accepted - 05/19/2023

Responsible Party

NV

Responsible Party: Enterprise Field Services, LLC	OGRID: 151618
Contact Name: Thomas Long	Contact Telephone: 505-599-2286
Contact email:tjlong@eprod.com	Incident # (assigned by OCD): NCS1923947897
Contact mailing address: 614 Reilly Ave, Farmington, NM 87401	

Location of Release Source

Material(s) Released (Select all that apply and attach calculations or specific justification for the volumes provided below)			
Crude Oil	Volume Released (bbls)	Volume Recovered (bbls)	
Produced Water Volume Released (bbls)		Volume Recovered (bbls)	
	Is the concentration of dissolved chloride in the produced water >10,000 mg/l?	☐ Yes ☐ No	
Condensate	Volume Released (bbls): 15-20 bbls	Volume Recovered (bbls): None	
Natural Gas	Volume Released (Mcf): < 1 MCF	Volume Recovered (Mcf): None	
Other (describe)	Volume/Weight Released (provide units):	Volume/Weight Recovered (provide units)	

Cause of Release: On August 15, 2019, Enterprise was cleaning the Lateral 2C-15 Pigging Receiver Sump and discovered that the sump had leaked. Enterprise began remediation of the release on August 16, 2019 and it was determined that the release was reportable per NMOCD regulation August 19, 2019, due to the volume of impacted subsurface soil. Approximately 3,094 cubic yards of hydrocarbon impacted soil were excavated and transported to a New Mexico Oil Conservation Division approved land farm facility. Additional remediation by excavating was terminated at the request of the Jicarilla Apache Environmental Protection Office and because of the hazardous work conditions associated with the excavation. In December 2019 and February 2020, site assessments were performed utilizing a hollow stem auger drilling rig. A total of nine (9) groundwater monitoring wells were installed. Groundwater monitoring activities continue at the site. The 2022 third party groundwater monitoring report is included with this C-141.

	Page 2 of 153
Incident ID	
District RP	
Facility ID	
Application ID	

Site Assessment/Characterization

This information must be provided to the appropriate district office no later than 90 days after the release discovery date.

What is the shallowest depth to groundwater beneath the area affected by the release?	$\frac{\sim 23}{\text{bgs}}$ (ft		
Did this release impact groundwater or surface water?	Yes \ No		
Are the lateral extents of the release within 300 feet of a continuously flowing watercourse or any other significant watercourse?	Yes No		
Are the lateral extents of the release within 200 feet of any lakebed, sinkhole, or playa lake (measured from the ordinary high-water mark)?	☐ Yes ⊠ No		
Are the lateral extents of the release within 300 feet of an occupied permanent residence, school, hospital, institution, or church?	☐ Yes ⊠ No		
Are the lateral extents of the release within 500 horizontal feet of a spring or a private domestic fresh water well used by less than five households for domestic or stock watering purposes?	☐ Yes ⊠ No		
Are the lateral extents of the release within 1000 feet of any other fresh water well or spring?	☐ Yes ⊠ No		
Are the lateral extents of the release within incorporated municipal boundaries or within a defined municipal fresh water well field?	☐ Yes ☐ No		
Are the lateral extents of the release within 300 feet of a wetland?	⊠ Yes □ No		
Are the lateral extents of the release overlying a subsurface mine?			
Are the lateral extents of the release overlying an unstable area such as karst geology?	☐ Yes ⊠ No		
Are the lateral extents of the release within a 100-year floodplain?	☐ Yes ⊠ No		
Did the release impact areas not on an exploration, development, production, or storage site?	☐ Yes ⊠ No		
Attach a comprehensive report (electronic submittals in .pdf format are preferred) demonstrating the lateral and vertical extents of soil			

Attach a comprehensive report (electronic submittals in .pdf format are preferred) demonstrating the lateral and vertical extents of soil contamination associated with the release have been determined. Refer to 19.15.29.11 NMAC for specifics.

	Characterization Report Checklist: Each of the following items must be included in the report.				
	_				
		Scaled site map showing impacted area, surface features, subsurface features, delineation points, and monitoring wells.			
		Field data			
	\boxtimes	Data table of soil contaminant concentration data			
	\boxtimes	Depth to water determination			
	\boxtimes	Determination of water sources and significant watercourses within ½-mile of the lateral extents of the release			
	\boxtimes	Boring or excavation logs			
	\boxtimes	Photographs including date and GIS information			
	\boxtimes	Topographic/Aerial maps			
	$\overline{\boxtimes}$	Laboratory data including chain of custody			
П					

If the site characterization report does not include completed efforts at remediation of the release, the report must include a proposed remediation plan. That plan must include the estimated volume of material to be remediated, the proposed remediation technique, proposed sampling plan and methods, anticipated timelines for beginning and completing the remediation. The closure criteria for a release are contained in Table 1 of 19.15.29.12 NMAC, however, use of the table is modified by site- and release-specific parameters.

Received by OCD: 3/1/2023 2:24:41 PM Form C-141 State of New Mexico Page 3 Oil Conservation Division

Page 3 of 153
Incident ID
District RP
Facility ID

Application ID

Page 4 of 153

Incident ID	
District RP	
Facility ID	
Application ID	

Remediation Plan

Remediation Plan Checklist: Each of the following items must be included in the plan.			
 Detailed description of proposed remediation technique Scaled sitemap with GPS coordinates showing delineation points Estimated volume of material to be remediated Closure criteria is to Table 1 specifications subject to 19.15.29.12(C)(4) NMAC Proposed schedule for remediation (note if remediation plan timeline is more than 90 days OCD approval is required) 			
<u>Deferral Requests Only</u> : Each of the following items must be con	firmed as part of any request for deferral of remediation.		
Contamination must be in areas immediately under or around predeconstruction.	roduction equipment where remediation could cause a major facility		
Extents of contamination must be fully delineated.			
Contamination does not cause an imminent risk to human health	n, the environment, or groundwater.		
I hereby certify that the information given above is true and complete to the best of my knowledge and understand that pursuant to OCD rules and regulations all operators are required to report and/or file certain release notifications and perform corrective actions for releases which may endanger public health or the environment. The acceptance of a C-141 report by the OCD does not relieve the operator of liability should their operations have failed to adequately investigate and remediate contamination that pose a threat to groundwater, surface water, human health or the environment. In addition, OCD acceptance of a C-141 report does not relieve the operator of responsibility for compliance with any other federal, state, or local laws and/or regulations.			
Printed Name: <u>Thomas Long</u>	Title: Senior Environmental Scientist		
Signature:	Date: _11/18/2021		
OCD Only			
Received by:	Date:		
Approved	Approval		
Signature:	Date:		



2022 Supplemental Delineation and Groundwater Monitoring Report

Property:

Lateral 2C-15 Pigging Receiver Sump (8/15/19)
Unit Letter K, Sec 27 T24N R5W
Rio Arriba County, New Mexico

February 21, 2023

Ensolum Project No. 05A1226105

Prepared for:

Enterprise Field Services, LLC 614 Reilly Avenue Farmington, NM 87401 Attn: Mr. Thomas Long

Prepared by:

Ranee Deechilly Project Manager Kyle Summers Senior Managing Geologist

Umms

TABLE OF CONTENTS

1.0	INTRODUCTION	1
1.1		′
1.2	Project Objective	2
2.0	SUPPLEMENTAL DELINEATION	2
2.1	Soil Boring Installation	2
2.2	Soil Laboratory Analytical Methods	3
2.3	Monitoring Well Installation	3
2.4	Soil Data Evaluation	
3.0	GROUNDWATER MONITORING	4
3.1	Groundwater Laboratory Analytical Methods	5
3.2	Groundwater Flow Direction	
3.3	Groundwater Data Evaluation	
4.0	FINDINGS	9
5.0	RECOMMENDATIONS	10
6.0	STANDARDS OF CARE, LIMITATIONS, AND RELIANCE	10
6.1	Standard of Care	
6.2	Limitations	
6.3	Reliance	
3.0		

LIST OF APPENDICES

Appendix A - Figures

Figure 1: Topographic Map

Figure 2: Site Vicinity Map

Figure 3: Site Map

Figure 4: 2022 Soil Boring/Monitoring Well Locations with Soil Analytical Results

Figure 5A: Groundwater Gradient Map (January 2022)

Figure 5B: Groundwater Gradient Map (May 2022)

Figure 5C: Groundwater Gradient Map (July 2022)

Figure 5D: Groundwater Gradient Map (October 2022)

Figure 6A: Groundwater Quality Standard (GQS) Exceedance Zone Map (January 2022)

Figure 6B: Groundwater Quality Standard (GQS) Exceedance Zone Map (May 2022)

Figure 6C: Groundwater Quality Standard (GQS) Exceedance Zone Map (July 2022)

Figure 6D: Groundwater Quality Standard (GQS) Exceedance Zone Map (October 2022)

Appendix B – Regulatory Correspondence

Appendix C - 2022 Soil Boring/Well Boring Logs

Appendix D – Executed C-138 Solid Waste Acceptance Form

Appendix E – Tables

Table 1: Soil Analytical Summary



2022 Supplemental Delineation and Groundwater Monitoring Report Enterprise Field Services, LLC Lateral 2C-15 Pigging Receiver Sump (8/15/19) February 21, 2023

Page ii

Table 2: Groundwater Analytical Summary

Table 3: Groundwater Elevations

Appendix F – Laboratory Data Sheets & Chain of Custody Documentation



1.0 INTRODUCTION

This report describes the supplemental delineation and groundwater monitoring activities conducted at the Lateral 2C-15 Pigging Receiver Sump (8/15/19) site, referred to hereinafter as the "Site".

1.1 Site Description & Background

Operator: Enterprise Field Services, LLC / Enterprise Products Operating LLC (Enterprise) Site Name: Lateral 2C-15 Pigging Receiver Sump (8/15/19)		
		NM EMNRD OCD Incident ID No.
Location:	36.282835° North, 107.351995° West Unit Letter K, Section 27, Township 24 North, Range 5 West Rio Arriba County, New Mexico	
Property:	Jicarilla Apache Nation	
Regulatory:	Jicarilla Apache Nation Environmental Protection Office (JAN-EPO)	

On August 15, 2019, natural gas condensate was released from the Enterprise Lateral 2C-15 pigging receiver sump. Excavation activities were performed at the Site during August and September 2019. Following the completion of excavation activities and off-site disposal of the removed hydrocarbon affected soils, confirmation soil samples and two groundwater samples were collected from the excavation by Rule Engineering, LLC (Rule). In addition, four soil samples were collected from shallow potholes advanced near the adjacent ephemeral wash. Analytical results indicated constituent of concern (COC) concentrations exceeding the New Mexico Energy, Minerals and Natural Resources Department (EMNRD) Oil Conservation Division (OCD) closure criteria for soils and the New Mexico Water Quality Control Commission (WQCC) Groundwater Quality Standards (GQSs) for groundwater. Soil exhibiting COC exceedances was identified on the northeast sidewall and the floor of the excavation. The excavation was backfilled with unaffected soils (*Lateral 2C-15 Pigging Receiver Sump Corrective Action Report*, Rule, August 8, 2020).

During December 2019, five soil borings (SB-1 through SB-5) were advanced on-Site by Rule. Subsequent to advancement, the soil borings were completed as 2-inch diameter groundwater monitoring wells (MW-1 through MW-5). Analytical results from the soil and groundwater sampling activities indicated COC concentrations were present in soil (at SB-1, immediately adjacent to the release and near the groundwater interface, and at SB-3, near the groundwater interface) above the applicable New Mexico EMNRD OCD closure criteria and in groundwater (monitoring wells MW-1, MW-3, and MW-5) above the New Mexico WQCC GQSs (*Lateral 2C-15 Pigging Receiver Sump Corrective Action Report*, Rule, August 8, 2020).

During February 2020, Rule completed four additional soil borings/monitoring wells (SB-6/MW-6, SB-7/MW-7, SB-8/MW-8, and SB-9/MW-9) to further delineate and evaluate the extent of COCs in soil and groundwater. Analytical results indicated COC exceedances above the New Mexico EMNRD OCD closure criteria for soil (SB-7) and above the New Mexico WQCC GQSs for groundwater (MW-7 and MW-9) (*Lateral 2C-15 Pigging Receiver Sump Corrective Action Report*, Rule, August 8, 2020).

Enterprise transferred environmental consulting oversight to Ensolum, LLC (Ensolum) during May 2020.



The Site is under the jurisdiction of the Jicarilla Apache Nation and is subject to regulatory oversight by the JAN-EPO. Ensolum deferred to the 19.15.29 New Mexico Administrative Code (NMAC), as guidance, which establishes investigation and abatement action requirements for oil and gas release sites that are subject to reporting and/or corrective action. Additionally, Ensolum utilized the New Mexico WQCC GQSs (20.6.2 NMAC *Ground and Surface Water Protection*) to evaluate groundwater conditions.

The Site location is depicted on **Figure 1** of **Appendix A** which was reproduced from a portion of a United States Geological Survey (USGS) 7.5-minute series topographic map. A **Site Vicinity Map**, created from an aerial photograph, is provided as **Figure 2**, and a **Site Map**, which indicates the approximate locations of the monitoring wells, the extent of the former excavation, excavation sample locations, and previous wash sample locations in relation to pertinent structures and general Site boundaries, is included as **Figure 3** of **Appendix A**.

1.2 Project Objective

The objective of the delineation activities was to further delineate the extent of hydrocarbon impact to soil and groundwater at the Site. Enterprise advanced seven soil borings in the vicinity of monitoring wells MW-1 and MW-9, and downgradient of monitoring well MW-3. Five of the soil borings were completed as permanent two-inch diameter groundwater monitoring wells.

2.0 SUPPLEMENTAL DELINEATION

During August 2022, supplemental delineation activities were initiated at the Site. Prior to drilling, the anticipated soil boring locations were "daylighted" to eight feet bgs utilizing a hydro-excavation vacuum truck (a soil sample was collected at five feet bgs utilizing a hand auger). The seven soil borings were then advanced utilizing a hollow-stem auger (HSA) drilling rig from eight feet bgs to termination. **Figure 4** (**Appendix A**) identifies the approximate soil boring/well sample locations. Regulatory correspondence is provided in **Appendix B**.

2.1 Soil Boring Installation

Soil samples were collected continuously utilizing five-foot core barrel samplers from eight feet bgs to the boring termination. Borehole SB-16 was an optional location and ultimately was not advanced beyond the eight-foot deep daylighting boring. Samples and drill cuttings were screened for visual and olfactory evidence of petroleum hydrocarbon impact. A field soil headspace analysis was conducted on each available soil sample interval by placing a representative portion of the sample into a plastic Ziplock® bag. The plastic bag was sealed, and the sample allowed to volatilize. The air above the sample, the headspace, was then evaluated using a photoionization detector (PID) capable of detecting volatile organic compounds (VOCs). The PID was calibrated utilizing an isobutylene standard prior to use in the field. PID readings of samples measured from the soil borings ranged from zero parts per million (ppm) to 1,763 ppm (SB-13/MW-13 @ 25'-27'). The field screening results are presented on soil boring logs included in **Appendix C**.

During the completion of each soil boring, an Ensolum environmental professional documented the subsurface lithology, color, and moisture content. A continuous profile of the soil column encountered from the ground surface to the boring terminus was prepared. Soil samples from each boring location were visually inspected and classified in the field. The lithologies observed during the advancement of soil borings generally consisted of sandy, clayey sand, sandy silt, silty sand, and silty clay. Detailed lithologic descriptions are presented on the soil boring logs included in **Appendix C**.



Up to five soil samples were collected for laboratory analysis from each soil boring. Samples were selected for analysis based on one or more of the following criteria:

- A depth interval exhibiting potential concentrations of VOCs based on PID evidence;
- An interval exhibiting visual/olfactory evidence of impairment;
- The capillary fringe zone;
- From a change in lithology; or,
- From the bottom of the boring.

Drill cuttings and hydro-excavation soil cuttings and water were transported to the Envirotech landfarm for remediation/disposal. The executed C-138 solid waste acceptance form is provided in **Appendix D**.

All soil samples were collected and placed in laboratory-prepared glassware. The containers were labeled and sealed using the laboratory-supplied labels and custody seals and were stored on ice in a cooler. The samples were relinquished to the courier for Hall Environmental Analysis Laboratory (HEAL) of Albuquerque, New Mexico, under proper chain-of-custody procedures.

2.2 Soil Laboratory Analytical Methods

The soil samples collected during the delineation activities were analyzed for total petroleum hydrocarbon (TPH) gasoline range organics (GRO), diesel range organics (DRO), and motor oil rang organics (MRO) utilizing United States (U.S.) Environmental Protection Agency (EPA) SW-846 Method# 8015; benzene, toluene, ethylbenzene, and xylene (BTEX) utilizing U.S. EPA SW-846 Method #8021 or #8260; and chloride utilizing U.S. EPA Method #300.0. The laboratory analytical results are summarized in **Table 1** in **Appendix E**. The executed chain-of-custody forms and laboratory data sheets are provided in **Appendix F**.

A summary of the analytes, sample type, and U.S. EPA or other approved methods is presented in the following table:

Analytes	Sample Type	No. of Samples	Method
BTEX	Soil	21	SW-846 8021/8260
TPH GRO/DRO/MRO	Soil	21	SW-846 8015
Chlorides	Soil	21	Method 300.0

2.3 Monitoring Well Installation

Five of the soil borings were completed as two-inch permanent groundwater monitoring wells. The monitoring wells were completed using the following methodology:

- Installation of 15 feet of two-inch diameter, 0.010-inch machine-slotted polyvinyl chloride (PVC) well screen with a threaded bottom cap;
- Installation of two-inch inside diameter, threaded flush joint PVC riser pipe to above the ground surface;
- Addition of pre-sieved, 10/20 grade, annular silica sand pack from the bottom of the soil boring to one to three feet above the top of the well screen;
- Placement of two or more feet of hydrated bentonite pellets above the sand pack;
- Addition of cement/bentonite slurry to the surface; and,
- Installation of an above-grade, steel-protective riser with an integrated padlock hasp or a flush mounted traffic well vault.



The well completion details are presented on the soil boring logs included in **Appendix C**.

2.4 Soil Data Evaluation

Ensolum compared the BTEX, TPH, and chloride laboratory analytical results or laboratory practical quantitation limits (PQLs) / reporting limits (RLs) associated with soil samples collected from SB-10/MW-10, SB-11/MW-11, SB-12/MW-12, SB-13/MW-13, SB-14/MW-14, SB-15, and SB-16 to the New Mexico EMNRD OCD closure criteria. All available soil analytical data (both current and historical) collected to date is presented in **Table 1** (**Appendix E**).

- The laboratory analytical results for all soil samples collected from the borings/monitoring
 wells indicate benzene is not present at concentrations greater than the laboratory PQLs/RLs,
 which are less than the applicable New Mexico EMNRD OCD closure criteria of 10 milligrams
 per kilogram (mg/kg).
- The laboratory analytical result for soil sample SB-15 (25'-27') indicates a total BTEX concentration of 180 mg/kg, which exceeds the applicable New Mexico EMNRD OCD closure criteria of 50 mg/kg. The laboratory analytical results for soil samples SB-13/MW-13 (25'-27') and SB-13/MW-13 (27'-28') indicate total BTEX concentrations of 11 mg/kg and 0.42 mg/kg, respectively, which are less than the applicable New Mexico EMNRD OCD closure criteria of 50 mg/kg. The laboratory analytical results for all other soil samples collected from the borings/monitoring wells indicate that total BTEX is not present at concentrations greater than the laboratory PQLs/RLs, which are less than the applicable New Mexico EMNRD OCD closure criteria of 50 mg/kg.
- The laboratory analytical results for soil samples SB-13/MW-13 (25'-27') and SB-15 (25'-27') indicate total combined TPH GRO/DRO/MRO concentrations of 540 mg/kg and 6,400 mg/kg, respectively, which exceed the applicable New Mexico EMNRD OCD closure criteria of 100 mg/kg. The laboratory analytical result for soil sample SB-13/MW-13 (27'-28') indicates a combined TPH GRO/DRO/MRO concentration of 29 mg/kg, which is less than the applicable New Mexico EMNRD OCD closure criteria of 100 mg/kg. The laboratory analytical results for all other soil samples collected from the borings/monitoring wells indicate total combined TPH GRO/DRO/MRO is not present at concentrations greater than the laboratory PQLs/RLs, which are less than the applicable New Mexico EMNRD OCD closure criteria of 100 mg/kg.
- The laboratory analytical results for soil samples SB-12/MW-12 (5'), SB-13/MW-13 (5'), SB-14/MW-14 (5'), SB-15 (5'), and SB-16 (5') indicate chloride concentrations ranging from 52 mg/kg (SB-16) to 160 mg/kg (SB-15), which are less than the applicable New Mexico EMNRD OCD closure criteria of 600 mg/kg. The laboratory analytical results for all other soil samples collected from the borings/monitoring wells indicate chloride is not present at concentrations greater than the laboratory PQLs/RLs, which are less than the applicable New Mexico EMNRD OCD closure criteria of 600 mg/kg.

3.0 GROUNDWATER MONITORING

During 2022, groundwater monitoring events were conducted during January, May, July, and October. Ensolum's groundwater sampling program consisted of the collection of one groundwater sample from each monitoring well at the Site, with the exception of MW-1 due to the presence of non-aqueous phase liquid (NAPL).

Ensolum's groundwater sampling program consisted of the following:

• Ensolum gauged the depth to fluids in each monitoring well using an interface probe capable of



detecting NAPL. During each of the four 2022 sampling events, monitoring well MW-1 exhibited a measurable thickness of NAPL and was not sampled.

- The monitoring wells were sampled utilizing micro-purge low-flow sampling techniques.
 Following the completion of the micro-purge process, one groundwater sample was collected from each monitoring well.
- Low-flow or low-stress sampling refers to sampling methods that are intended to minimize the
 stress that is imparted to the formation pore water in the vicinity of the well screen. Water level
 drawdown provides the best indication of the stress that is imparted by a given flow rate for a
 given hydrological situation. Pumping rates of 0.1 to 0.5 liters per minute (L/min) are typically
 maintained during the low-flow/low-stress sampling activities, using dedicated or
 decontaminated sampling equipment.
- During low-flow sampling, the groundwater samples are collected from each monitoring well
 once produced groundwater is consistent in color, clarity, pH, temperature, and conductivity.
 Measurements are typically observed every three to five minutes while purging. Purging is
 considered complete once key parameters (especially pH and conductivity) have stabilized
 for at least three consecutive readings.
- Groundwater samples were collected in laboratory-supplied containers (pre-preserved with mercuric chloride (HgCl₂)), labeled, and sealed using the laboratory supplied labels and custody seals, and stored on ice in a cooler. The groundwater samples were relinquished to the courier for HEAL of Albuquerque, New Mexico under proper chain-of-custody procedures.

3.1 Groundwater Laboratory Analytical Methods

The groundwater samples collected from the monitoring wells were analyzed for BTEX utilizing U.S. EPA Method SW-846 #8260. The laboratory analytical results are summarized in **Table 2** in **Appendix E**. The executed chain-of-custody forms and laboratory data sheets are provided in **Appendix F**.

A summary of the analyte, sample type, number of samples, and the U.S. EPA-approved method is presented in the following table:

Analyte	Sample Type	No. of Samples	Method
BTEX	Water	37	SW-846 8260

3.2 Groundwater Flow Direction

The groundwater flow direction at the Site is varied, but generally trends toward the west. The observed gradient during the 2022 monitoring events ranged from approximately 0.0004 feet per foot (ft/ft) to 0.001 ft/ft across the Site. Groundwater elevation data collected during the 2022 gauging events are presented in **Table 3** (**Appendix E**). Groundwater gradient maps for the 2022 gauging events are included as **Figure 4A** through **4D** (**Appendix A**).

3.3 Groundwater Data Evaluation

Ensolum compared the BTEX laboratory analytical results or laboratory PQLs / RLs associated with the groundwater samples collected from monitoring wells during the 2022 groundwater sampling events to the New Mexico WQCC GQSs. The results of the analyses are summarized in **Table 2** of **Appendix E**. Groundwater Quality Standard Exceedance Zone maps are provided as **Figures 5A** through **5D** of **Appendix A**.



January 2022

- Due to the presence of NAPL hydrocarbon on the initial groundwater-bearing unit at monitoring well MW-1, it was not sampled and is not part of the following discussion.
- The January 2022 analytical results for monitoring wells MW-3, MW-5, and MW-9 indicate benzene concentrations ranging from 53 micrograms per liter (μg/L) (MW-5) to 1,900 μg/L (MW-9), which exceed the WQCC GQS of 5 μg/L. The analytical results for the remaining monitoring wells do not indicate benzene concentrations above the laboratory PQLs/RLs, which are below the WQCC GQS of 5 μg/L.
- The January 2022 analytical result for monitoring well MW-9 indicates a toluene concentration
 of 2,300 μg/L, which exceeds the WQCC GQS of 1,000 μg/L. The analytical results for the
 remaining monitoring wells do not indicate toluene concentrations above the laboratory
 PQLs/RLs, which are below the WQCC GQS of 1,000 μg/L.
- The January 2022 analytical results for monitoring wells MW-3, MW-5, and MW-9 indicate ethylbenzene concentrations ranging from 1.5 μg/L (MW-5) to 160 μg/L (MW-9), which are below the WQCC GQS of 700 μg/L. The analytical results for the remaining monitoring wells do not indicate ethylbenzene concentrations above the laboratory PQLs/RLs, which are below the WQCC GQS of 700 μg/L.
- The January 2022 analytical result for monitoring well MW-9 indicates a total xylene concentration of 1,200 μg/L, which exceeds the WQCC GQS of 620 μg/L. The analytical results for the remaining monitoring wells do not indicate total xylenes concentrations above the laboratory PQLs/RLs, which are below the WQCC GQS of 620 μg/L.
- No data qualifier flags are associated with the January 2022 analytical results.

May 2022

- Due to the presence of NAPL hydrocarbon on the initial groundwater-bearing unit at monitoring well MW-1, it was not sampled and is not part of the following discussion.
- The May 2022 analytical results for monitoring wells MW-3, MW-5, and MW-9 indicate benzene concentrations ranging from 32 μg/L (MW-5) to 1,900 μg/L (MW-9), which exceed the WQCC GQS of 5 μg/L. The analytical results for the remaining monitoring wells do not indicate benzene concentrations above the laboratory PQLs/RLs, which are below the WQCC GQS of 5 μg/L.
- The May 2022 analytical result for monitoring well MW-9 indicates a toluene concentration of 2,400 μg/L, which exceeds the WQCC GQS of 1,000 μg/L. The analytical results for the remaining monitoring wells do not indicate toluene concentrations above the laboratory PQLs/RLs, which are below the WQCC GQS of 1,000 μg/L.
- The May 2022 analytical results for monitoring wells MW-3, MW-5, and MW-9 indicate ethylbenzene concentrations ranging from 2.7 μ g/L (MW-5) to 160 μ g/L (MW-9), which are below the WQCC GQS of 700 μ g/L. The analytical results for the remaining monitoring wells do not indicate ethylbenzene concentrations above the laboratory PQLs/RLs, which are below the WQCC GQS of 700 μ g/L.
- The May 2022 analytical result for monitoring well MW-9 indicates a total xylene concentration of 1,200 μg/L, which exceeds the WQCC GQS of 620 μg/L. The analytical result for monitoring



well MW-5 indicates a total xylene concentration of 5.8 μ g/L, which is below the WQCC GQS of 620 μ g/L. The analytical results for the remaining monitoring wells do not indicate total xylenes concentrations above the laboratory PQLs/RLs, which are below the WQCC GQS of 620 μ g/L.

No data qualifier flags are associated with the May 2022 analytical results.

July 2022

- Due to the presence of NAPL hydrocarbon on the initial groundwater-bearing unit at monitoring well MW-1, it was not sampled and is not part of the following discussion.
- The July 2022 analytical results for monitoring wells MW-3, MW-5, and MW-9 indicate benzene concentrations ranging from 17 μg/L (MW-5) to 2,100 μg/L (MW-9), which exceed the WQCC GQS of 5 μg/L. The analytical results for the remaining monitoring wells do not indicate benzene concentrations above the laboratory PQLs/RLs, which are below the WQCC GQS of 5 μg/L.
- The July 2022 analytical result for monitoring well MW-9 indicates a toluene concentration of 2,400 μg/L, which exceeds the WQCC GQS of 1,000 μg/L. The analytical results for the remaining monitoring wells do not indicate toluene concentrations above the laboratory PQLs/RLs, which are below the WQCC GQS of 1,000 μg/L.
- The July 2022 analytical results for monitoring wells MW-3, MW-5, and MW-9 indicate ethylbenzene concentrations ranging from 6.9 μg/L (MW-5) to 150 μg/L (MW-9), which are below the WQCC GQS of 700 μg/L. The analytical results for the remaining monitoring wells do not indicate ethylbenzene concentrations above the laboratory PQLs/RLs, which are below the WQCC GQS of 700 μg/L.
- The July 2022 analytical result for monitoring well MW-9 indicates a total xylene concentration
 of 1,100 μg/L, which exceeds the WQCC GQS of 620 μg/L. The analytical result for monitoring
 well MW-5 indicates a total xylene concentration of 14 μg/L, which is below the WQCC GQS
 of 620 μg/L. The analytical results for the remaining monitoring wells do not indicate total
 xylenes concentrations above the laboratory PQLs/RLs, which are below the WQCC GQS of
 620 μg/L.

July 2022 Data Qualifier Flags				
Sample IDs	Data Qualifier Flags	Comments/Reactions		
MW-2 (collected 7/21/2022)	SW-846 Method 8021 BTEX Surrogate Recovery was outside the accepted recovery limits.	The BTEX data is suitable for use as an estimated value. The BTEX Surrogate recovery was outside the acceptable recovery range due to matrix interference.		
MW-3 (collected 7/21/2022)	Sample Diluted Due to Matrix.	The sample was diluted due to matrix interference. The results are usable for the intended purpose.		
MW-3 (collected 7/21/2022)	SW-846 Method 8021 BTEX Surrogate Recovery was outside the accepted recovery limits.	The BTEX data is suitable for use as an estimated value. The BTEX Surrogate recovery was outside the acceptable recovery range due to matrix interference.		



July 2022 Data Qualifier Flags				
Sample IDs	Data Qualifier Flags	Comments/Reactions		
MW-4 (collected 7/21/2022)	SW-846 Method 8021 BTEX Surrogate Recovery was outside the accepted recovery limits.	The BTEX data is suitable for use as an estimated value. The BTEX Surrogate recovery was outside the acceptable recovery range due to matrix interference.		
MW-5 (collected 7/21/2022)	Sample Diluted Due to Matrix.	The sample was diluted due to matrix interference. The results are usable for the intended purpose.		
MW-5 (collected 7/21/2022)	SW-846 Method 8021 BTEX Surrogate Recovery was outside the accepted recovery limits.	The BTEX data is suitable for use for the intended purpose. The BTEX Surrogate recovery was slightly outside the acceptable recovery range due to matrix interference.		

October 2022

- Due to the presence of NAPL hydrocarbon on the initial groundwater-bearing unit at monitoring well MW-1, it was not sampled and is not part of the following discussion.
- The October 2022 analytical results for monitoring wells MW-3, MW-5, and MW-9 indicate benzene concentrations ranging from 6.0 μg/L (MW-5) to 58 μg/L (MW-3), which exceed the WQCC GQS of 5 μg/L. The analytical result for monitoring well MW-2 indicates a benzene concentration of 1.2 μg/L, which is below the WQCC GQS of 5 μg/L. The analytical results for the remaining monitoring wells do not indicate benzene concentrations above the laboratory PQLs/RLs, which are below the WQCC GQS of 5 μg/L.
- The October 2022 analytical results for monitoring wells MW-9 and MW-13 indicate toluene concentrations of 57 μg/L and 490 μg/L, which are below the WQCC GQS of 1,000 μg/L. The analytical results for the remaining monitoring wells do not indicate toluene concentrations above the laboratory PQLs/RLs, which are below the WQCC GQS of 1,000 μg/L.
- The October 2022 analytical results for monitoring wells MW-3, MW-5, MW-9, and MW-13 indicate ethylbenzene concentrations ranging from 2.3 μ g/L (MW-5) to 300 μ g/L (MW-13), which are below the WQCC GQS of 700 μ g/L. The analytical results for the remaining monitoring wells do not indicate ethylbenzene concentrations above the laboratory PQLs/RLs, which are below the WQCC GQS of 700 μ g/L.
- The October 2022 analytical result for monitoring well MW-13 indicates a total xylene concentration of 2,800 μg/L, which exceeds the WQCC GQS of 620 μg/L. The analytical result for monitoring wells MW-3, MW-5, and MW-9 indicates total xylene concentrations ranging from 2.5 μg/L (MW-3) to 30 μg/L (MW-9), which are below the WQCC GQS of 620 μg/L. The analytical results for the remaining monitoring wells do not indicate total xylenes concentrations above the laboratory PQLs/RLs, which are below the WQCC GQS of 620 μg/L.
- Ensolum suspects that a dilution factor may have been overlooked on the MW-9 sample, resulting in a biased low result.



October 2022 Data Qualifier Flags				
Sample IDs	Data Qualifier Flags	Comments/Reactions		
MW-7 (collected 10/20/2022)	SW-846 Method 8021 BTEX Surrogate Recovery was outside the accepted recovery limits.	The BTEX data is suitable for the intended use. The BTEX Surrogate recovery was slightly outside the acceptable recovery range due to matrix interference.		
MW-11 (collected 10/21/2022)	SW-846 Method 8021 BTEX Surrogate Recovery was outside the accepted recovery limits.	The BTEX data is suitable for the intended use. The BTEX Surrogate recovery was slightly outside the acceptable recovery range due to matrix interference.		

4.0 FINDINGS

Based on the evaluation of the analytical results from delineation and groundwater sampling activities, Ensolum presents the following findings:

- Seven soil borings were advanced at the Site. Five borings were completed as groundwater monitoring wells. Twenty-one soil samples were collected and submitted for laboratory analysis. Two of the soil samples collected from soil boring/well borings SB-13/MW-13 and SB-15 exhibited total combined TPH GRO/DRO/MRO concentrations above the applicable New Mexico EMNRD OCD soil closure criteria. In addition, one of the soil samples collected from soil boring SB-15 exhibited a total BTEX concentration above the applicable New Mexico EMNRD OCD soil closure criteria. All other soil samples collected from soil borings/well borings did not exhibit COC concentrations above the New Mexico EMNRD OCD soil closure criteria.
- During the 2022 groundwater monitoring events, monitoring well MW-1 exhibited measurable NAPL on the groundwater and was not sampled.
- The groundwater flow direction at the Site is generally towards the west, with a subtle approximate gradient ranging from 0.0004 ft/ft to 0.001 ft/ft across the Site.
- The analytical results for the groundwater samples collected from monitoring wells MW-3, MW-5, and MW-9 during the four 2022 monitoring events indicate that benzene concentrations are above the New Mexico WQCC GQSs. The analytical results for the groundwater samples collected from monitoring well MW-9 during the January, May, and July monitoring events indicate that toluene and total xylene concentrations are above the New Mexico WQCC GQSs. The analytical result for the groundwater sample collected from monitoring well MW-13 during the October monitoring event indicates total xylene concentrations are above the New Mexico WQCC GQSs. The analytical results for the groundwater samples collected from the remaining monitoring wells during the four 2022 monitoring events do not indicate COC concentrations above the applicable WQCC GQSs.
- The results from the monitoring events at the Site indicate decreasing COC concentrations at monitoring well MW-9.
- Ensolum suspects that a dilution factor may have been overlooked on the MW-9 sample, resulting in an inaccurate result.



February 21, 2023

Page 10

5.0 RECOMMENDATIONS

Based on the results of the delineation and groundwater monitoring activities, Ensolum has the following recommendations:

- Report the delineation and groundwater monitoring data to the JAN-EPO and New Mexico EMNRD OCD.
- Continue quarterly groundwater monitoring as requested by the JAN-EPO.
- Perform additional site assessment activities to fully define the groundwater plume and potentially further define the source area soil impacts where possible.
- Evaluate NAPL hydrocarbon removal options, soil remediation options.

6.0 STANDARDS OF CARE, LIMITATIONS, AND RELIANCE

6.1 Standard of Care

Ensolum's services were performed in accordance with standards customarily provided by a firm rendering the same or similar services in the area during the same time period. Ensolum makes no warranties, express or implied, as to the services performed hereunder. Additionally, Ensolum does not warrant the work of third parties supplying information used in the report (e.g., laboratories, regulatory agencies, or other third parties).

6.2 Limitations

Findings, conclusions, and recommendations resulting from these services are based upon information derived from the on-Site activities and other services performed under this scope of work, and it should be noted that this information is subject to change over time. Certain indicators of the presence of hazardous substances, petroleum products, or other constituents may have been latent, inaccessible, unobservable, or not present during these services, and Ensolum cannot represent that the Site contains no hazardous substances, toxic materials, petroleum products, or other latent conditions beyond those identified during the investigation. Environmental conditions at other areas or portions of the Site may vary from those encountered at actual sample locations. Ensolum's findings and recommendation are based solely upon data available to Ensolum at the time of these services.

6.3 Reliance

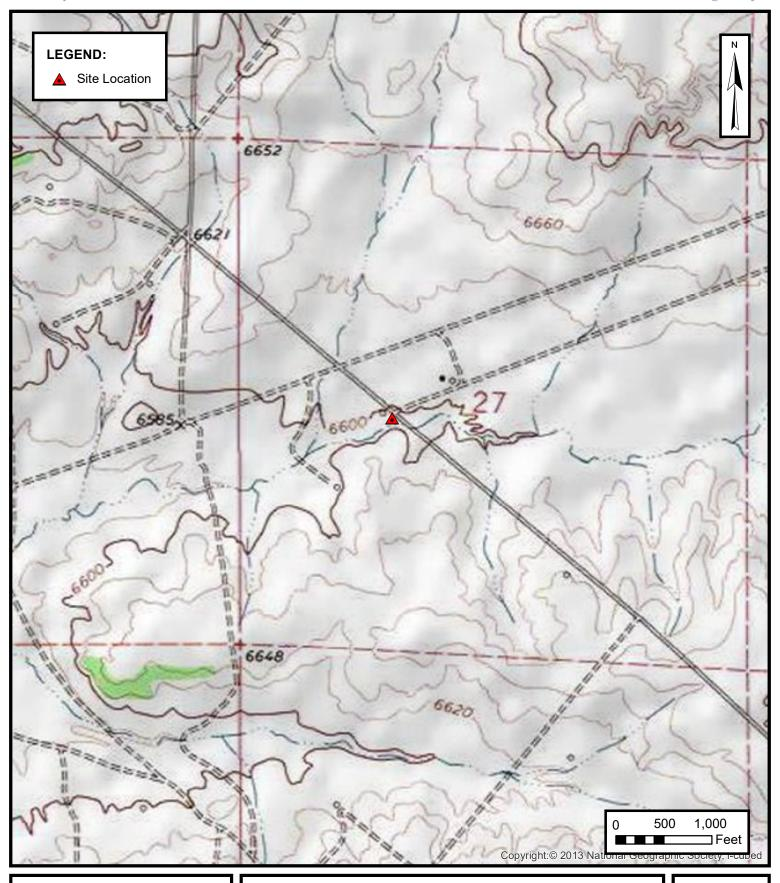
This report has been prepared for the exclusive use of Enterprise, and any authorization for use or reliance by any other party (except a governmental entity having jurisdiction over the Site) is prohibited without the express written authorization of Enterprise and Ensolum. Any unauthorized distribution or reuse is at the client's sole risk. Notwithstanding the foregoing, reliance by authorized parties will be subject to the terms, conditions, and limitations stated in the Closure Report and Ensolum's Master Services Agreement. The limitation of liability defined in the agreement is the aggregate limit of Ensolum's liability to the client.





APPENDIX A

Figures



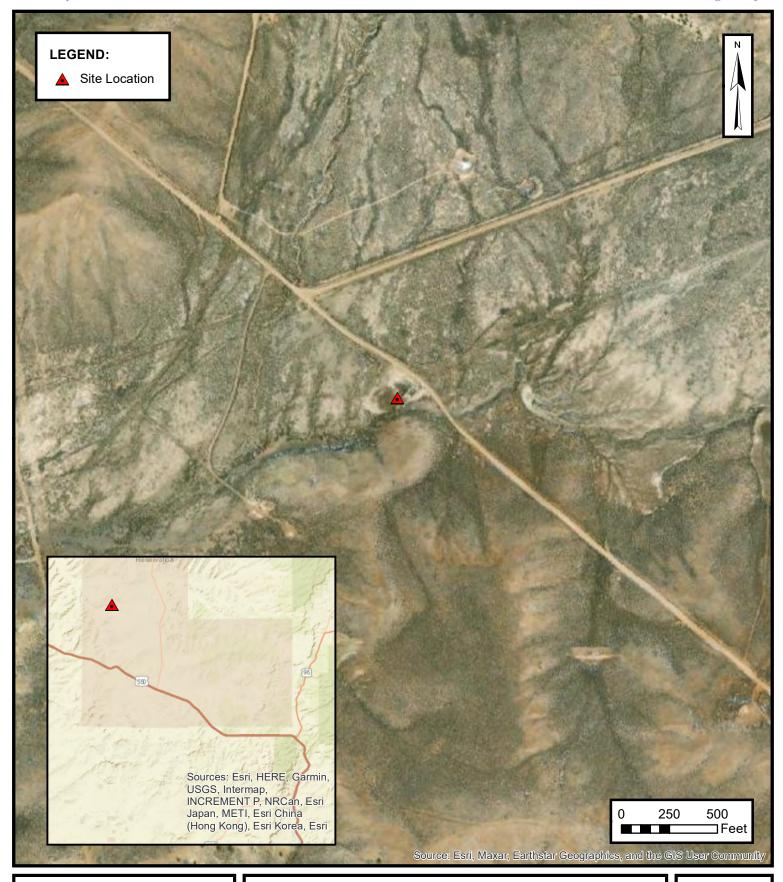


TOPOGRAPHIC MAP

ENTERPRISE FIELD SERVICES, LLC LATERAL 2C-15 PIGGING RECEIVER SUMP (8/15/19) Unit Letter K, S27 T24N R5W, Rio Arriba County, New Mexico 36.282835° N, 107.351995° W

PROJECT NUMBER: 05A1226105

FIGURE





SITE VICINITY MAP

ENTERPRISE FIELD SERVICES, LLC LATERAL 2C-15 PIGGING RECEIVER SUMP (8/15/19) Unit Letter K, S27 T24N R5W, Rio Arriba County, New Mexico 36.282835° N, 107.351995° W

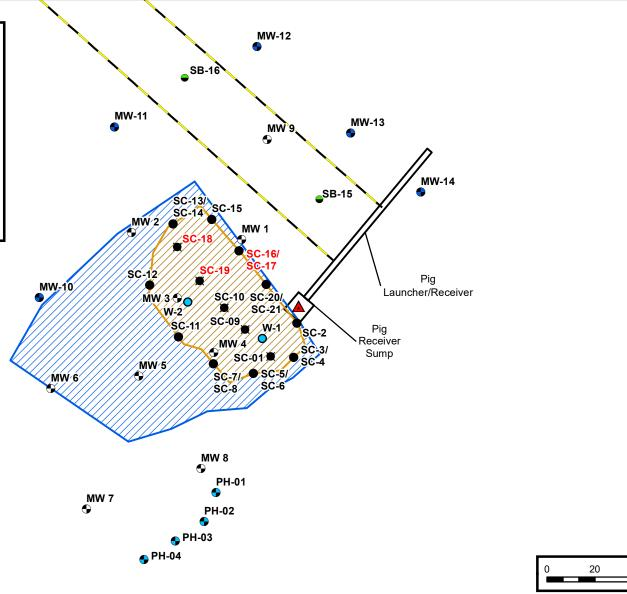
PROJECT NUMBER: 05A1226105

FIGURE

Received by OCD: 3/1/2023 2:24:41 PM Page 21 of 153

LEGEND:

- A Release Point
- Monitoring Well Location (Ensolum, 2022)
- Monitoring Well Location (Rule, 2019 & 2020)
- Soil Boring Location (Ensolum, 2022)
- Confirmation Wall Sample Location (Rule, 2019)
- Open Excavation Water Sample (Rule, 2019)
- Wash Sample Location (Rule, 2019)
- Extent of the Former Excavation (2019)
- Sloped Ramp (2019)
- Approximate Pipeline Location



NOTE:

Sample IDs in red exceed the applicable NM EMNRD OCD soil closure criteria.



SITE MAP

ENTERPRISE FIELD SERVICES, LLC LATERAL 2C-15 PIGGING RECEIVER SUMP (8/15/19) Unit Letter K, S27 T24N R5W, Rio Arriba County, New Mexico 36.282835° N, 107.351995° W

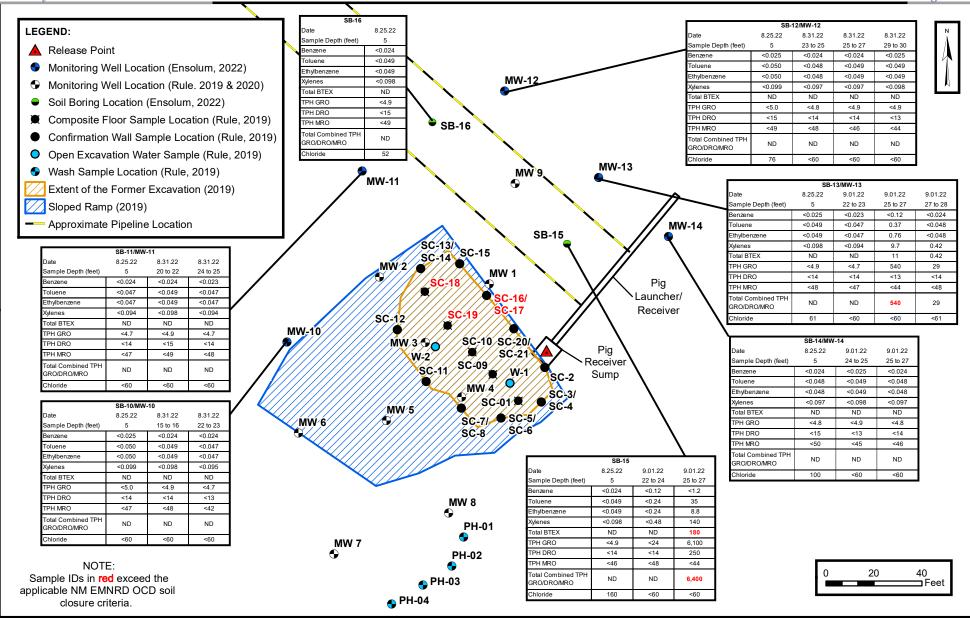
PROJECT NUMBER: 05A1226105

FIGURE

40

Received by OCD: 3/1/2023 2:24:41 PM

Page 22 of 153





2022 SOIL BORING/MONITORING WELL LOCATIONS WITH SOIL ANALYTICAL RESULTS

ENTERPRISE FIELD SERVICES, LLC LATERAL 2C-15 PIGGING RECEIVER SUMP (8/15/19) Unit Letter K, S27 T24N R5W, Rio Arriba County, New Mexico 36.282835° N, 107.351995° W

PROJECT NUMBER: 05A1226105

FIGURE 4

LEGEND:

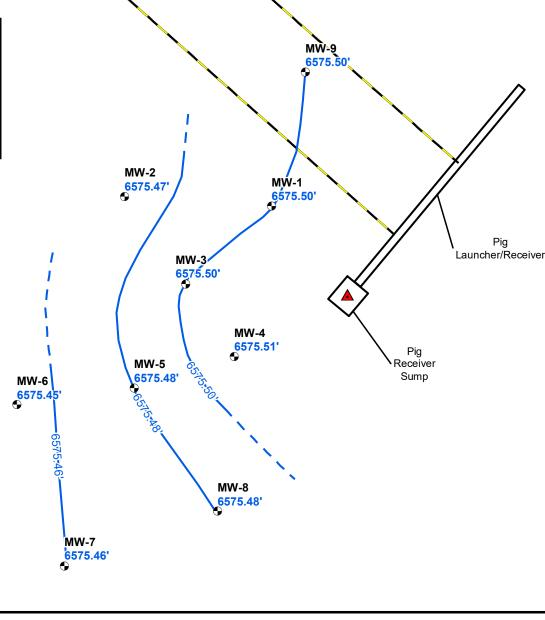
▲ Release Point

Monitoring Well Location (Rule, 2019 & 2020)

Groundwater Elevation Contour (Contour Interval = 0.02')

Inferred Groundwater Elevation Contour

- Approximate Pipeline Location



NOTE:

Groundwater elevations in **blue** are listed in feet as measured at a set OPUS adjusted central point.

Monitoring well MW-1 was corrected for the presence of phase-sepated hydrocarbon using an estimated product specific gravity of 0.825.



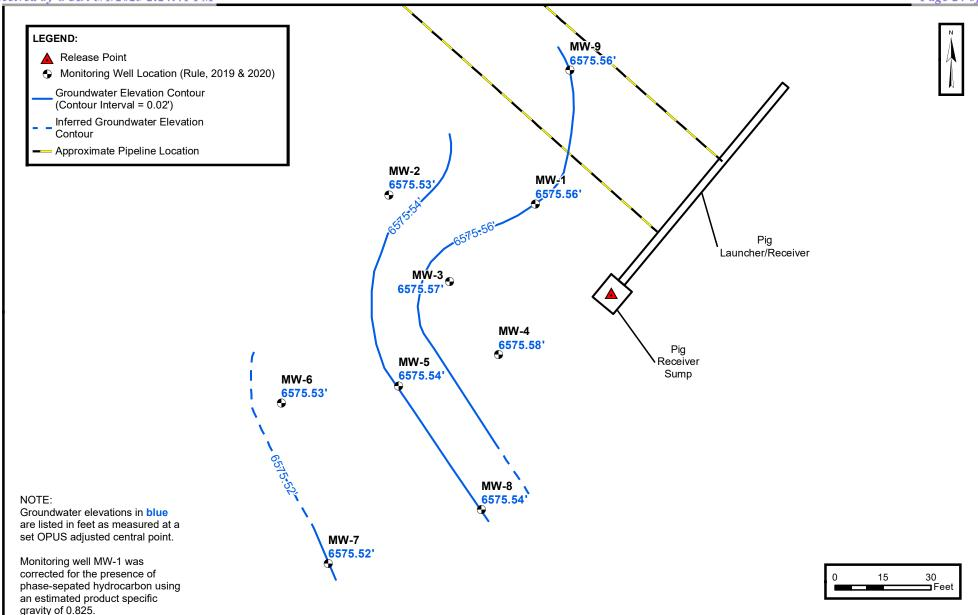
GROUNDWATER GRADIENT MAP (JANUARY 2022)

ENTERPRISE FIELD SERVICES, LLC LATERAL 2C-15 PIGGING RECEIVER SUMP (8/15/19) Unit Letter K, S27 T24N R5W, Rio Arriba County, New Mexico 36.282835° N, 107.351995° W

PROJECT NUMBER: 05A1226105

FIGURE **5A**

Feet



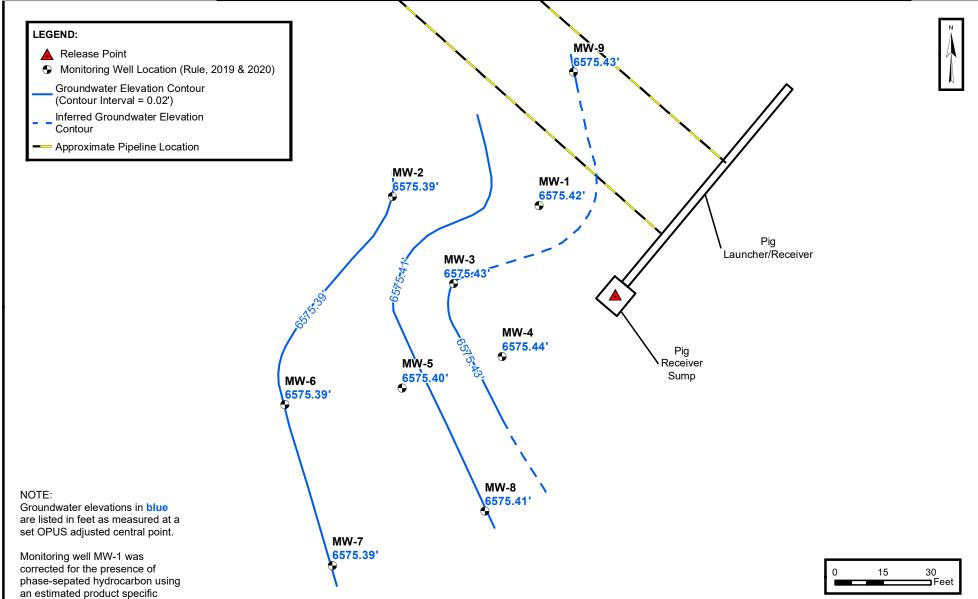


GROUNDWATER GRADIENT MAP (MAY 2022)

ENTERPRISE FIELD SERVICES, LLC LATERAL 2C-15 PIGGING RECEIVER SUMP (8/15/19) Unit Letter K, S27 T24N R5W, Rio Arriba County, New Mexico 36.282835° N, 107.351995° W

PROJECT NUMBER: 05A1226105

FIGURE **5B**





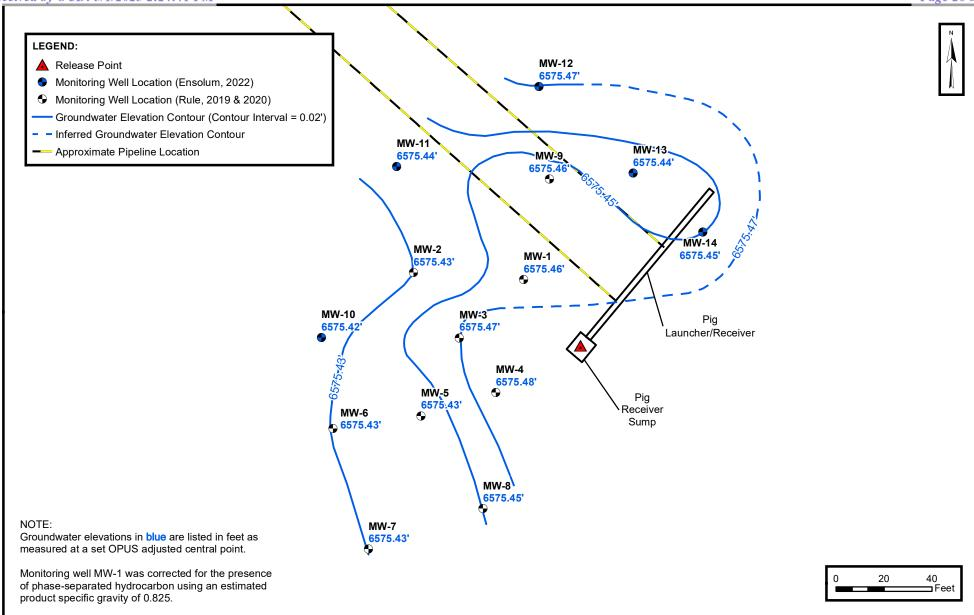
gravity of 0.825.

GROUNDWATER GRADIENT MAP (JULY 2022)

ENTERPRISE FIELD SERVICES, LLC LATERAL 2C-15 PIGGING RECEIVER SUMP (8/15/19) Unit Letter K, S27 T24N R5W, Rio Arriba County, New Mexico 36.282835° N, 107.351995° W

PROJECT NUMBER: 05A1226105

FIGURE **5C**





GROUNDWATER GRADIENT MAP (OCTOBER 2022)

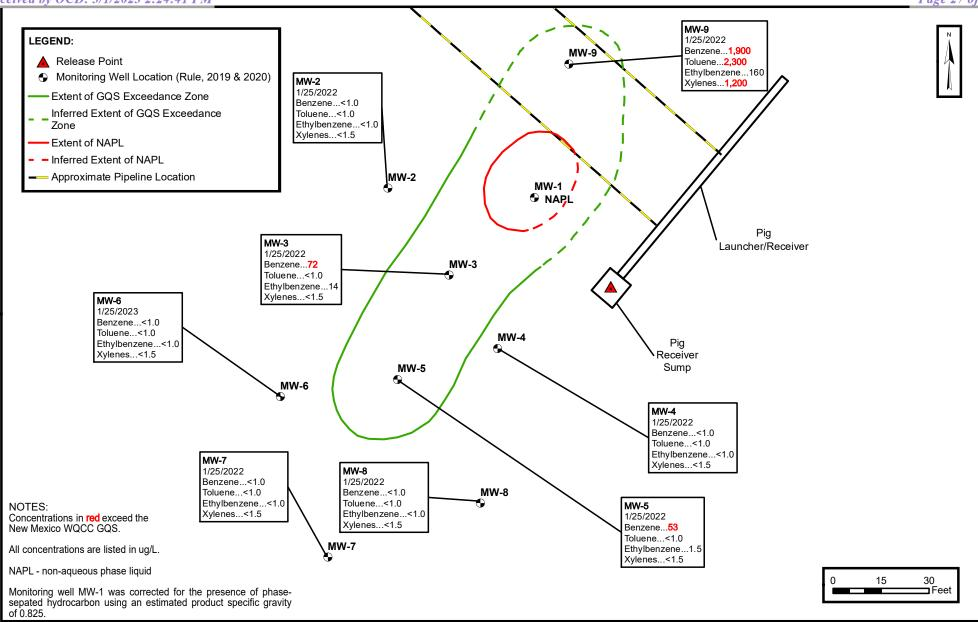
ENTERPRISE FIELD SERVICES, LLC LATERAL 2C-15 PIGGING RECEIVER SUMP (8/15/19) Unit Letter K, S27 T24N R5W, Rio Arriba County, New Mexico 36.282835° N, 107.351995° W

PROJECT NUMBER: 05A1226105

FIGURE **5D**

Received by OCD: 3/1/2023 2:24:41 PM

Page 27 of 153





GROUNDWATER QUALITY STANDARD (GQS) EXCEEDANCE ZONE MAP (JANUARY 2022)

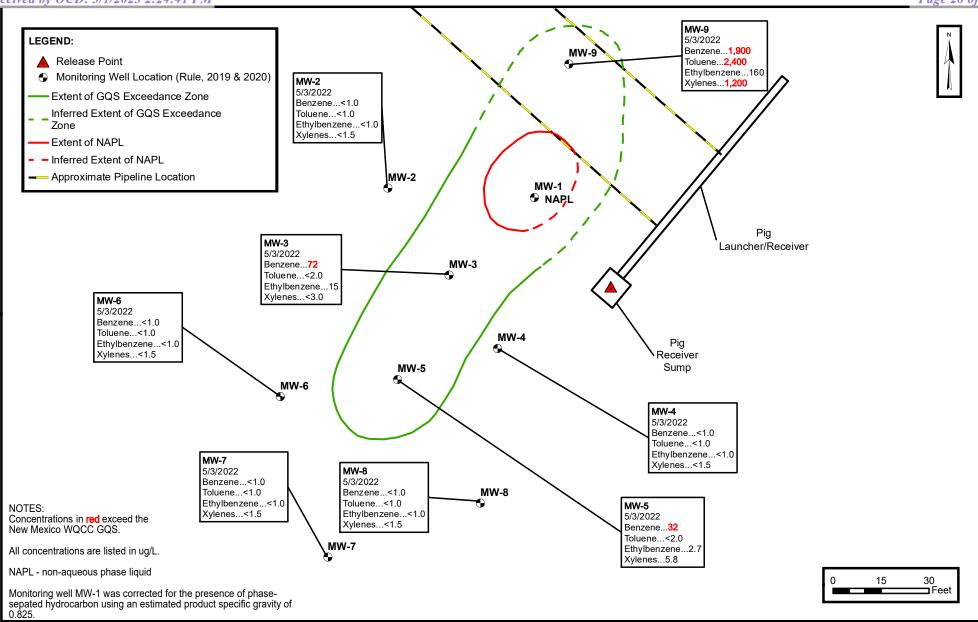
ENTERPRISE FIELD SERVICES, LLC
LATERAL 2C-15 PIGGING RECEIVER SUMP (8/15/19)
Light Letter K. S27 T24N P5W, Big Arriba County, New Mexico

Unit Letter K, S27 T24N R5W, Rio Arriba County, New Mexico 36.282835° N, 107.351995° W

PROJECT NUMBER: 05A1226105

FIGURE 6A

Received by OCD: 3/1/2023 2:24:41 PM Page 28 of 153





GROUNDWATER QUALITY STANDARD (GQS) EXCEEDANCE ZONE MAP (MAY 2022)

ENTERPRISE FIELD SERVICES, LLC LATERAL 2C-15 PIGGING RECEIVER SUMP (8/15/19) Unit Letter K, S27 T24N R5W, Rio Arriba County, New Mexico

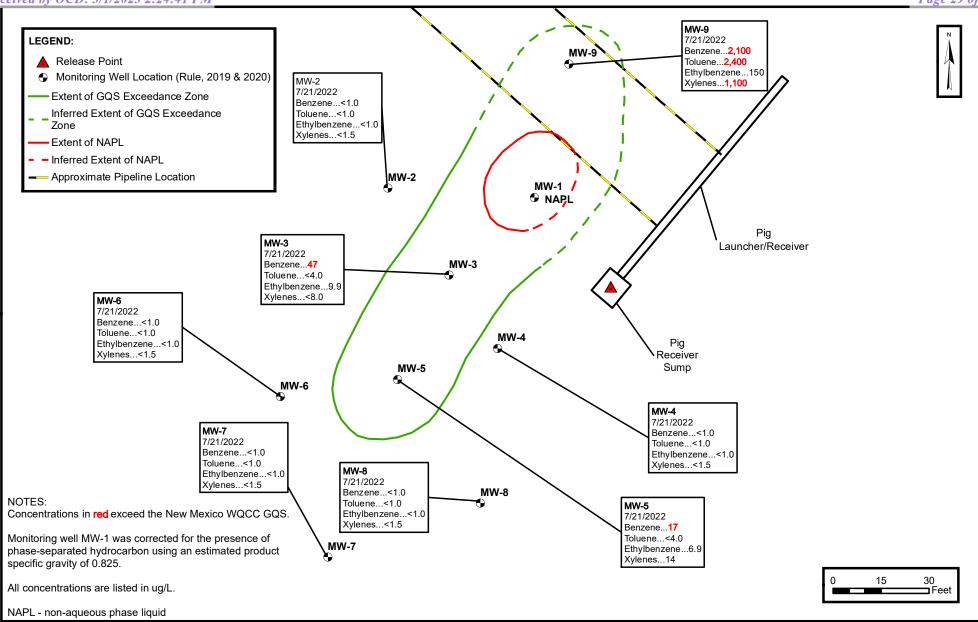
Jnit Letter K, S27 T24N R5W, Rio Arriba County, New Mexico 36.282835° N, 107.351995° W

PROJECT NUMBER: 05A1226105

FIGURE

6B

Received by OCD: 3/1/2023 2:24:41 PM Page 29 of 153





GROUNDWATER QUALITY STANDARD (GQS) EXCEEDANCE ZONE MAP (JULY 2022)

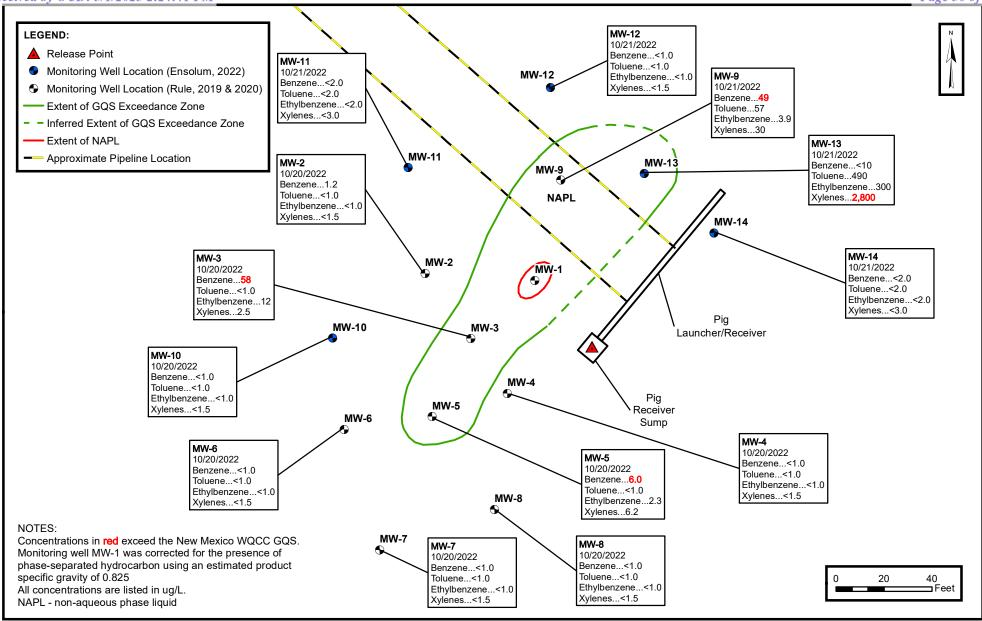
ENTERPRISE FIELD SERVICES, LLC LATERAL 2C-15 PIGGING RECEIVER SUMP (8/15/19) Unit Letter K, S27 T24N R5W, Rio Arriba County, New Mexico

Init Letter K, S27 T24N R5W, Rio Arriba County, New Mexico 36.282835° N, 107.351995° W

PROJECT NUMBER: 05A1226105

FIGURE 6C

Received by OCD: 3/1/2023 2:24:41 PM Page 30 of 153





GROUNDWATER QUALITY STANDARD (GQS) EXCEEDANCE ZONE MAP (OCTOBER 2022)

ENTERPRISE FIELD SERVICES, LLC LATERAL 2C-15 PIGGING RECEIVER SUMP (8/15/19)

Unit Letter K, S27 T24N R5W, Rio Arriba County, New Mexico 36.282835° N, 107.351995° W

PROJECT NUMBER: 05A1226105

FIGURE

6D



APPENDIX B

Regulatory Correspondence

From: Kyle Summers
To: Ranee Deechilly

Subject: Fwd: [EXTERNAL] Re: Lateral 2C-15 Pigging Sump Release Site - UL K Section 27 T 24N R 5W; 36.282835,

-107.351995

Date: Thursday, April 28, 2022 3:10:57 PM

Kyle Summers Principal 903-821-5603 Ensolum, LLC

From: Velez, Nelson, EMNRD < Nelson. Velez@state.nm.us>

Sent: Thursday, April 28, 2022 3:00:41 PM

Subject: RE: [EXTERNAL] Re: Lateral 2C-15 Pigging Sump Release Site - UL K Section 27 T 24N R 5W;

36.282835, -107.351995

[**EXTERNAL EMAIL**]

Tom,

Thank you for the notice. If an OCD representative is not on-site on the date &/or time given, please proceed with your sampling. For whatever reason, the sample collection timeframe is altered, please notify the OCD as soon as possible so we may adjust our schedule(s). Failure to notify the OCD of the rescheduling may result in the sample(s) not being accepted.

Please keep a copy of this communication for inclusion within the appropriate reporting documentation.

The OCD requires a copy of all correspondence related to remedial activities be included in all proposals, weekly/monthly/quarterly/semi-annual/annual, or final closure reports. Correspondence reporting requirements may include, but not limited to, time extension requests, sample event notifications, and variance requests.

If you have any questions, please contact me via email at your convenience.

Thanks again

Regards,

Nelson Velez • Environmental Specialist - Adv

Environmental Bureau | EMNRD - Oil Conservation Division 1000 Rio Brazos Road | Aztec, NM 87410 (505) 469-6146 | nelson.velez@state.nm.us

Hrs.: 7:00-11:00 am & 12:00-3:30 pm Mon.-Thur. 7:00-11:00 am & 12:00-4:00 pm Fri.

From: Long, Thomas <tjlong@eprod.com> **Sent:** Thursday, April 28, 2022 11:53 AM **To:** Yahoo Warning <kcmanwell@yahoo.com>

Cc: Stone, Brian

 Stone@eprod.com>; Velez, Nelson, EMNRD <Nelson.Velez@state.nm.us>; Kyle

Summers <ksummers@ensolum.com>

Subject: FW: [EXTERNAL] Re: Lateral 2C-15 Pigging Sump Release Site - UL K Section 27 T 24N R 5W;

36.282835, -107.351995

Keith,

This email is a notification that Enterprise will be conducting quarterly groundwater sampling at the Lateral 2C-15 Pigging Sump Release Site on May 3, 2022. If you have any questions, please call or email.

Thomas J. Long
Senior Environmental Scientist
Enterprise Products Company
614 Reilly Ave.
Farmington, New Mexico 87401
505-599-2286 (office)
505-215-4727 (Cell)
tilong@eprod.com



From: Long, Thomas

Sent: Monday, January 24, 2022 7:57 AM **To:** 'Yahoo Warning' < kcmanwell@yahoo.com

Cc: 'Velez, Nelson, EMNRD' < Nelson. Velez@state.nm.us >; Stone, Brian < bmstone@eprod.com > **Subject:** FW: [EXTERNAL] Re: Lateral 2C-15 Pigging Sump Release Site - UL K Section 27 T 24N R 5W;

36.282835, -107.351995

Keith,

This email is a notification that Enterprise will be conduct quarterly groundwater sampling at the Lateral 2C-15 Pigging Sump Release Site tomorrow. Sampling activities are anticipated to take one

day. If you have any questions, please call or email.

Thomas J. Long
Senior Environmental Scientist
Enterprise Products Company
614 Reilly Ave.
Farmington, New Mexico 87401
505-599-2286 (office)
505-215-4727 (Cell)
tilong@eprod.com



From: Yahoo Warning <<u>kcmanwell@yahoo.com</u>>

Sent: Tuesday, October 26, 2021 9:28 AM **To:** Long, Thomas <<u>tilong@eprod.com</u>>

Subject: Re: [EXTERNAL] Re: Lateral 2C-15 Pigging Sump Release Site - UL K Section 27 T 24N R 5W;

36.282835, -107.351995

[Use caution with links/attachments]

Thomas Long,

Enterprise should continue with proposed sampling event.

K.C. Manwell

On Tuesday, October 26, 2021, 07:14:11 AM MDT, Long, Thomas < tilong@eprod.com > wrote:

Keith,

May we proceed with the sampling event or should we reschedule?

Thomas J. Long

Senior Environmental Scientist

Enterprise Products Company

614 Reilly Ave.

Farmington, New Mexico 87401

505-599-2286 (office)

From: Kyle Summers
To: Ranee Deechilly
Cc: Landon Daniell

Subject: FW: [EXTERNAL] Re: Lateral 2C-15 Pigging Sump Release Site - UL K Section 27 T 24N R 5W; 36.282835,

-107.351995

Date: Tuesday, October 18, 2022 8:36:25 AM

Attachments: image002.png

image003.png image004.png



Kyle Summers Principal 903-821-5603 Ensolum, LLC

From: Long, Thomas <tjlong@eprod.com> **Sent:** Tuesday, October 18, 2022 7:09 AM **To:** Yahoo Warning <kcmanwell@yahoo.com>

Cc: Kyle Summers <ksummers@ensolum.com>; Stone, Brian <bmstone@eprod.com>; Velez, Nelson, EMNRD <Nelson.Velez@state.nm.us>

Subject: FW: [EXTERNAL] Re: Lateral 2C-15 Pigging Sump Release Site - UL K Section 27 T 24N R 5W; 36.282835, -107.351995

[**EXTERNAL EMAIL**]

Keith,

This email is a notification that Enterprise will be performing groundwater monitoring/sampling activities at the Lateral 2C-15

Pigging Sump Release Site on Thursday October 20, 2022. Groundwater monitoring/sampling activities are anticipated to take two days. If you have any questions, please call or email.

Thomas J. Long
Senior Environmental Scientist
Enterprise Products Company
614 Reilly Ave.
Farmington, New Mexico 87401
505-599-2286 (office)
505-215-4727 (Cell)
tilong@eprod.com



From: Long, Thomas

Sent: Thursday, August 25, 2022 7:37 AM **To:** 'Yahoo Warning' < kcmanwell@yahoo.com

Cc: 'Velez, Nelson, EMNRD' < Nelson. Velez@state.nm.us >; Stone, Brian < bmstone@eprod.com >;

'Kyle Summers' <<u>ksummers@ensolum.com</u>>

Subject: FW: [EXTERNAL] Re: Lateral 2C-15 Pigging Sump Release Site - UL K Section 27 T 24N R 5W;

36.282835, -107.351995

Keith,

This email is a notification that Enterprise will be installing soil borings and groundwater monitoring wells at the Lateral 2C-15 Pigging Receiver site beginning Monday, August 29, 2022. We will be hydro-excavating each soil boring and monitoring well location today to a depth of eight feet bgs to identify any underground utilities. We will potentially collect a soil samples from approximately five feet bgs during hydro-excavating activities today if you permit. If not, we will wait until Monday. If you have any questions, please call or email.

Thomas J. Long
Senior Environmental Scientist
Enterprise Products Company
614 Reilly Ave.
Farmington, New Mexico 87401
505-599-2286 (office)
505-215-4727 (Cell)
tilong@eprod.com



From: Long, Thomas

Sent: Monday, August 15, 2022 9:41 AM

To: 'Yahoo Warning' < kcmanwell@yahoo.com>

Cc: Stone, Brian < bmstone@eprod.com >; Velez, Nelson, EMNRD < Nelson.Velez@state.nm.us >

Subject: FW: [EXTERNAL] Re: Lateral 2C-15 Pigging Sump Release Site - UL K Section 27 T 24N R 5W;

36.282835, -107.351995

Keith,

Please find the attached draft tables, figures and lab reports for the Lateral 2C-15 Pigging Receiver Sump groundwater sampling. Enterprise will be compiling all the data for a complete report that will be finalized in the near future. Also, we are on schedule to install more soil borings and monitoring wells for the week for August 29, 2022. If you have any questions, please call or email.

Thomas J. Long
Senior Environmental Scientist
Enterprise Products Company
614 Reilly Ave.
Farmington, New Mexico 87401
505-599-2286 (office)
505-215-4727 (Cell)
tjlong@eprod.com



From: Long, Thomas

Sent: Tuesday, July 19, 2022 7:13 AM

To: 'Yahoo Warning' < kcmanwell@yahoo.com>; 'Velez, Nelson, EMNRD'

<<u>Nelson.Velez@state.nm.us</u>>

Cc: Kyle Summers < ksummers@ensolum.com>; Stone, Brian < bmstone@eprod.com>

Subject: FW: [EXTERNAL] Re: Lateral 2C-15 Pigging Sump Release Site - UL K Section 27 T 24N R 5W;

36.282835, -107.351995

Keith,

This email is a notification that Enterprise will be performing groundwater monitoring/sampling activities at the Lateral 2C-15

Pigging Sump Release Site on Thursday July, 21, 2022. Groundwater monitoring/sampling activities are anticipated to take one day. If you have any questions, please call or email.

Thomas J. Long
Senior Environmental Scientist
Enterprise Products Company
614 Reilly Ave.
Farmington, New Mexico 87401
505-599-2286 (office)
505-215-4727 (Cell)
tjlong@eprod.com



From: Long, Thomas

Sent: Monday, January 24, 2022 7:57 AM

To: 'Yahoo Warning' < kcmanwell@yahoo.com>

Cc: 'Velez, Nelson, EMNRD' < Nelson. Velez@state.nm.us >; Stone, Brian < bmstone@eprod.com > **Subject:** FW: [EXTERNAL] Re: Lateral 2C-15 Pigging Sump Release Site - UL K Section 27 T 24N R 5W;

36.282835, -107.351995

Keith,

This email is a notification that Enterprise will be conduct quarterly groundwater sampling at the Lateral 2C-15 Pigging Sump Release Site tomorrow. Sampling activities are anticipated to take one day. If you have any questions, please call or email.

Thomas J. Long
Senior Environmental Scientist
Enterprise Products Company
614 Reilly Ave.
Farmington, New Mexico 87401
505-599-2286 (office)
505-215-4727 (Cell)
tilong@eprod.com



From: Yahoo Warning <<u>kcmanwell@yahoo.com</u>>

Sent: Tuesday, October 26, 2021 9:28 AM **To:** Long, Thomas < tilong@eprod.com >

Subject: Re: [EXTERNAL] Re: Lateral 2C-15 Pigging Sump Release Site - UL K Section 27 T 24N R 5W;

36.282835, -107.351995

[Use caution with links/attachments]

Thomas Long,

Enterprise should continue with proposed sampling event.

K.C. Manwell

On Tuesday, October 26, 2021, 07:14:11 AM MDT, Long, Thomas < tilong@eprod.com > wrote:

Keith,

May we proceed with the sampling event or should we reschedule?

Thomas J. Long

Senior Environmental Scientist

Enterprise Products Company

614 Reilly Ave.

Farmington, New Mexico 87401

505-599-2286 (office)

505-215-4727 (Cell)

tilong@eprod.com



From: Yahoo Warning < kcmanwell@yahoo.com > Sent: Monday, October 25, 2021 4:06 PM

To: Long, Thomas < tilong@eprod.com >

Subject: Re: [EXTERNAL] Re: Lateral 2C-15 Pigging Sump Release Site - UL K Section 27 T 24N R 5W;

36.282835, -107.351995

[Use caution with links/attachments]

Thomas Long,

I have prior commitments on proposed groundwater sampling dates.

K.C. Manwell

On Monday, October 25, 2021, 01:17:51 PM MDT, Long, Thomas < tilong@eprod.com > wrote:

Keith,



APPENDIX C

2022 Soil Boring/Well Boring Logs



BORING LOG SB-10/MW-10

PROJECT NUMBER 05A1226105 PROJECT NAME Lateral 2C-15 Pigging Receiver DRILLING COMPANY Enviro-Drill Sump (8/15/19)

CLIENT Enterprise Field Services, LLC LOCATION Rio Arriba County, NM

DRILLING DATE 8/25/22 & 8/31/22 BORING METHOD Hand Auger/HSA TOTAL DEPTH 30 feet **BOREHOLE DIAMTER** 8.25"

NORTH COORDINATE 36.282876 N WEST COORDINATE 107.352347 W SURFACE COMPLETION Above Grade Vault LOGGED BY R.Deechilly SAMPLER R. Deechilly

Depth (ft)	PID (ppm) Samples Recovery (%) Water Graphic Log		Graphic Log	Material Description	Well Diagram	
2024610 - 12 - 14161810 - 121416121416121214161810121214161810121214161810121212121416181012	0.5 0.6 0.8 2.2 1.1 0.1 0.2 1.5 1.6	SB-10/MW-10 (5') SB-10/MW-10 (15'-16') SB-10/MW-10 (22'-23')	ν		Silty clay: dark yellowish brown (10YR 4/2), stiff, dry, no hydrocarbon odor Clayey silty sand: moderate yellowish brown (10YR 5/4) to dark yellowish brown (10YR 2/2), dry to moist, no hydrocarbon odor Silty sand to silty clay: dark yellowish brown (10YR 2/2), moist, stiff silty clay with occasional gypsum crystals, no hydrocarbon odor Sand: some silt, moderate yellowish brown (10YR 2/2), trace of natural occurring organics, wet, no hydrocarbon odor	-concrete cement grout -hydrated bentonite -sand pack
- - - - - - 32	1.5				TD at 30 ft bgs	



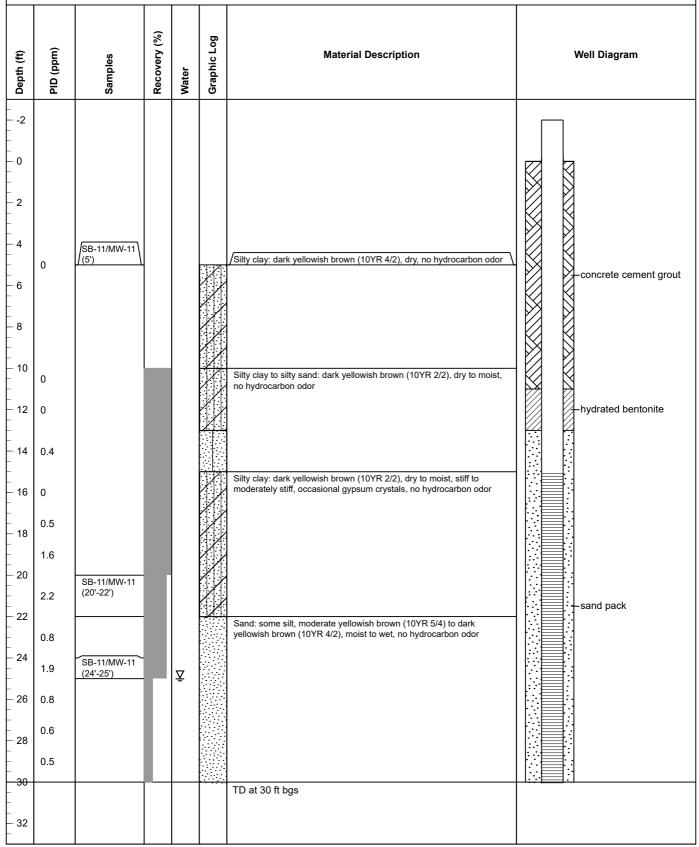
BORING LOG SB-11/MW-11

PROJECT NUMBER 05A1226105 PROJECT NAME Lateral 2C-15 Pigging Receiver DRILLING COMPANY Enviro-Drill Sump (8/15/19)

CLIENT Enterprise Field Services, LLC LOCATION Rio Arriba County, NM

DRILLING DATE 8/25/22 & 8/31/22 BORING METHOD Hand Auger/HSA TOTAL DEPTH 30 feet **BOREHOLE DIAMTER 8.25"**

NORTH COORDINATE 36.283045 N WEST COORDINATE 107.352249 W SURFACE COMPLETION Above Grade Vault LOGGED BY R.Deechilly SAMPLER R. Deechilly





BORING LOG SB-12/MW-12

PROJECT NUMBER 05A1226105 PROJECT NAME Lateral 2C-15 Pigging Receiver DRILLING COMPANY Enviro-Drill Sump (8/15/19)

CLIENT Enterprise Field Services, LLC LOCATION Rio Arriba County, NM

DRILLING DATE 8/25/22 & 8/31/22 BORING METHOD Hand Auger/HSA TOTAL DEPTH 30 feet **BOREHOLE DIAMTER** 8.25"

NORTH COORDINATE 36.283122 N WEST COORDINATE 107.352046 W SURFACE COMPLETION Below Grade LOGGED BY R.Deechilly SAMPLER R. Deechilly

Depth (ft)	PID (ppm) Samples Recovery (%) Water Graphic Log		Graphic Log	Material Description	Well Diagram	
2 4 6 10 12 14 16 18 18 20 22 24 26 28 28 28	0.1 1.6 0 1.5 0.7 0 1.6 1.7 2.3 3.8 2.7 4.9 5.5	SB-12/MW-12 (5') SB-12/MW-12 (23'-25') SB-12/MW-12 (25'-27')	w \		Silty clay: layer of clayey silt from 14'-16', dark yellowish brown (10YR 2/2), dry to moist, stiff to moderately stiff, some roots, no hydrocarbon odor Sand: some silt, moderate yellowish brown (10YR 5/4) to dark yellowish brown (10YR 4/2), fine to medium grained, moist to wet, no hydrocarbon odor	-hydrated bentonite
- - - - - - - 32	2.4	SB-12/MW-12 (29'-30')			moderately stiff, hard consolidated pieces of weathered sandstone at bottom, moist, no hydrocarbon odor TD at 30 ft bgs	



LOCATION Rio Arriba County, NM

BORING LOG SB-13/MW-13

PROJECT NUMBER 05A1226105 PROJECT NAME Lateral 2C-15 Pigging Receiver DRILLING COMPANY Enviro-Drill Sump (8/15/19) **CLIENT** Enterprise Field Services, LLC

DRILLING DATE 8/25/22 & 9/01/22 BORING METHOD Hand Auger/HSA TOTAL DEPTH 32.5 feet **BOREHOLE DIAMTER** 8.25"

NORTH COORDINATE 36.283051 N WEST COORDINATE 107.351920 W SURFACE COMPLETION Below Grade LOGGED BY R.Deechilly SAMPLER R. Deechilly

	combined		(9		5		
Depth (ft)	PID (ppm)	Samples	Recovery (%)	Water	Graphic Log	Material Description	Well Diagram
(#) Hdead	0 0.5 0.2 0.5 0 1.1 0	SB-13/MW-13 (5')	Recovery	i∖ Water	Graphic I	Silty clay: dark yellowish brown (10YR 4/2), dry, no hydrocarbon odor sand: minor clay, medium grained, dark yellowish brown (10YR 2/2), moist, no hydrocarbon odor Silty clay: clayey silt from 13'-19', dark yellowish brown (10YR 2/2), moist, stiff, occasional gypsum crystals, no hydrocarbon odor Silty sand to sand: very minor clay, moderate yellowish brown (10YR 2/2), moist, stiff, occasional gypsum crystals, no hydrocarbon odor Silty sand to sand: very minor clay, moderate yellowish brown (10YR 2/2), moist, stiff, occasional gypsum crystals, no hydrocarbon odor solvential to sand: very minor clay, moderate yellowish brown (10YR 5/4), dark yellowish brown (10YR 2/2) to medium light gray (N6), fine to medium grained, moist to wet, no hydrocarbon odor from 20'-24', hydrocarbon odor from 24.5'-28', faint to no hydrocarbon odor from 28'-30.5	-concrete cement grout -hydrated bentonite
- - 26 - -	1,763 1,120	SB-13/MW-13 (25'-27') SB-13/MW-13 (27'-28')	Γ			medium gray (N5) to medium dark gray (N4)	
- 28 - - - 30 - - - - 32	31 50.9					light olive gray (5Y 5/2) to light olive brown (5Y 5/6), minor oxidation from 28'-30'	
- - - 34 - -						TD at 32.5 ft bgs	



BORING LOG SB-14/MW-14

PROJECT NUMBER 05A1226105 PROJECT NAME Lateral 2C-15 Pigging Receiver DRILLING COMPANY Enviro-Drill Sump (8/15/19)

CLIENT Enterprise Field Services, LLC LOCATION Rio Arriba County, NM

DRILLING DATE 8/25/22 & 9/01/22 BORING METHOD Hand Auger/HSA TOTAL DEPTH 32 feet **BOREHOLE DIAMTER** 8.25"

NORTH COORDINATE 36.282958 N WEST COORDINATE 107.351840 W SURFACE COMPLETION Below Grade LOGGED BY R.Deechilly SAMPLER R. Deechilly

unon v	combined	·· 					
Depth (ft)	PID (ppm)	Samples	Recovery (%)	Water	Graphic Log	Material Description	Well Diagram
2							
-							
-0							
- - 2							
- 4	0	SB-14/MW-14 (5')				Silty clay: dark yellowish brown (10YR 4/2), dry, no hydrocarbon odor	
- - 6	O						
-							concrete cement grout
8	0					Silty clay: clayey silt from 14'-16.5', moderate yellowish brown (10YR 5/4) to dark yellowish brown (10YR 2/2), moist, stiff, occasional	
- - 10	O		L			gypsum crystals, trace of apparent charcoal, no hydrocarbon odor	
	0						
<u> </u>	0						
- - 14							hydrated bentonite
-	0						
- 16	0						
- - 18	0					Situ cond to conductor minor also moderate vallewish brown (40VP	
-	0					Silty sand to sand: very minor clay, moderate yellowish brown (10YR 5/4), dark yellowish brown (10YR 2/2) to medium light gray (N6), fine to medium grained, moist to wet, no hydrocarbon odor	
- 20 -	0						
_ _ 22	U						
-	0						sand pack
<u> </u>	0	SB-14/MW-14 (24'-25')		፟⊈			
_ _ 26	0	SB-14/MW-14 (25'-27')		-		anima madium linta may (NO)	
						minor medium light gray (N6)	
- 28 -							
30	0						
	0						
32					1-1777	TD at 32 ft bgs	
34							
		<u> </u>	İ	L	L		



BORING LOG SB-15

PROJECT NUMBER 05A1226105 PROJECT NAME Lateral 2C-15 Pigging Receiver DRILLING COMPANY Enviro-Drill Sump (8/15/19)

CLIENT Enterprise Field Services, LLC LOCATION Rio Arriba County, NM

DRILLING DATE 8/25/22 & 9/01/22 BORING METHOD Hand Auger/HSA TOTAL DEPTH 32 feet **BOREHOLE DIAMTER** 8.25"

NORTH COORDINATE 36.283000 N WEST COORDINATE 107.352002 W SURFACE COMPLETION Plugged LOGGED BY R.Deechilly SAMPLER R. Deechilly

Depth (ft)	PID (ppm)	Samples	Recovery (%)	Water	Graphic Log	Material Description
	0 40 49 51 33 24 17.5 50.2 103.8 280 1,128 414 165 105	SB-15 (5') SB-15 (22'-24') SB-15 (25'-27')		Ā		Silty clay: dark yellowish brown (10YR 4/2), dry, no hydrocarbon odor Silty clay (8'-12') to clayey silt (12'-16'), dark yellowish brown (10YR 2/2) to dusky yellowish brown (10YR 2/2), moist, faint to moderate hydrocarbon odor Silty sand to sand: very minor clay, moderate yellowish brown (10YR 5/4), dark yellowish brown (10YR 2/2) to medium light gray (N6), minor oxidation at 24', fine to medium grained, moist to wet, hydrocarbon odor from 16'-30', faint to no hydrocarbon odor from 30'-32'
- - - - 34 - -						TD at 32 ft bgs



BORING LOG SB-16

PROJECT NUMBER 05A1226105 PROJECT NAME Lateral 2C-15 Pigging Receiver DRILLING COMPANY NA Sump (8/15/19) **CLIENT** Enterprise Field Services, LLC LOCATION Rio Arriba County, NM

DRILLING DATE 8/25/22 **BORING METHOD** Hand Auger **TOTAL DEPTH** 8 feet **BOREHOLE DIAMTER** 8.25"

NORTH COORDINATE 36.283111 N WEST COORDINATE 107.352178 W SURFACE COMPLETION Plugged LOGGED BY R.Deechilly SAMPLER R. Deechilly

Notes: Hand auger borings were performed prior to hollow stem auger (HSA) activities to obtain additional shallow soil information.

Depth (ft)	PID (ppm)	Samples	Recovery (%)	Water	Graphic Log	Material Description
- 1 - 2 - 3 - 4		(SD 46 (E)				√Silty clay: dark yellowish brown (10YR 4/2), dry, no hydrocarbon odor
- 5 - - - 6 - - - 7 - - - 7	0	/SB-16 (5')				TD at 8 ft bgs
- - - 9 - - - - - 10						TD at 6 it bgs



APPENDIX D

Executed C-138 Solid Waste Acceptance Form

District I 1625 N. French Dr., Hobbs, NM 88240 District II 1301 W. Grand Avenue, Artesia, NM 88210 District III 1000 Rio Brazos Road, Aztec, NM 87410 District IV

1220 S. St. Francis Dr., Santa Fe, NM 87505

State of New Mexico
Energy Minerals and Natural Resources
Oil Conservation Division
1220 South St. Francis Dr.
Santa Fe, NM 87505

Form C-138 Revised 08/01/11

*Surface Waste Management Facility Operator and Generator shall maintain and make this documentation available for Division inspection.

REQUEST FOR APPROVAL TO ACCEPT SOLID WASTE

1. Generator Name and Address:	AFE: N43548
Enterprise Field Services, LLC, 614 Reilly Ave, Farmington NM 87401	PM: Dwayne Dixon
2. Originating Site:	Paykey: EM20767
Lateral 2C-15 Pigging Sump	
Butter at 20-15 Figging Sump	
3. Location of Material (Street Address, City, State or ULSTR):	,
UL K Section 27 T24N R5W	Aug/Sept.
4. Source and Description of Waste:	
Source: Hydrocarbon contaminated soil/sludge pigging sump remediation activities.	
Source: Hydrocarbon contaminated soil/sludge pigging sump remediation activities. Description: Hydrocarbon contaminated soil/sludge pigging sump remediation activities. Estimated Volume 20 yd3 bbl Known Volume (to be entered by the operator at the end	of the haul) // / yd³/bbls
5. GENERATOR CERTIFICATION STATEMENT OF WAS	/
I, Thomas Long horn Long, representative or authorized agent for Enterprise Products Operatin	g do hereby
Generator Signature	
certify that according to the Resource Conservation and Recovery Act (RCRA) and the US Enregulatory determination, the above described waste is: (Check the appropriate classification)	vironmental Protection Agency's July 1988
RCRA Exempt: Oil field wastes generated from oil and gas exploration and production exempt waste. **Operator Use Only: Waste Acceptance Frequency Monthly	
RCRA Non-Exempt: Oil field waste which is non-hazardous that does not exceed the characteristics established in RCRA regulations, 40 CFR 261.21-261.24, or listed hazardo subpart D, as amended. The following documentation is attached to demonstrate the above the appropriate items)	us waste as defined in 40 CFR, part 261,
☐ MSDS Information ☐ RCRA Hazardous Waste Analysis ☐ Process Knowledge ☐	Other (Provide description in Box 4)
GENERATOR 19.15.36.15 WASTE TESTING CERTIFICATION STATEM	ENT FOR LANDFARMS
I, Thomas Long 8-25-2022, representative for Enterprise Products Operating authorize Generator Signature the required testing/sign the Generator Waste Testing Certification.	ze to complete
1 Car Could be Environment Inc	de houses contify that
I, Grea Crubine , representative for Envirotech, Inc. representative samples of the oil field waste have been subjected to the paint filter test and test have been found to conform to the specific requirements applicable to landfarms pursuant to S of the representative samples are attached to demonstrate the above-described waste conform t 19.15.36 NMAC.	ection 15 of 19.15.36 NMAC. The results
5. Transporter: Riley Industrial	
OCD Permitted Surface Waste Management Facility	
Name and Facility Permit #: Envirotech, Inc. Soil Remediation Facility * Permit #: NM01-0011 Address of Facility: Hill Top, NM Method of Treatment and/or Disposal:	V = 1511
	Landfill U Other
Waste Acceptance Status: ☐ APPROVED ☐ DENIED	(Must Be Maintained As Permanent Record)
2	0/1
PRINT NAME: Greg Crabbrer TITLE: Enviro M.	MAJOR DATE: 8/25/22
SIGNATURE: TELEPHONE NO.: 5	505-632-0615

E N S O L U M

APPENDIX E

Tables



Sample I.D.	Date	Sample Depth	Benzene	Toluene	Ethylbenzene	Xylenes	Total BTEX ¹	TPH	TPH	TPH	Total Combined	Chloride
		(feet)	(mg/kg)	(mg/kg)	(mg/kg)	(mg/kg)	(mg/kg)	GRO	DRO	MRO	ТРН	
								(mg/kg)	(mg/kg)	(mg/kg)	GRO/DRO/MRO ¹ (mg/kg)	(mg/kg)
Res	o Energy Miner cources Departi tion Division C	ment	10	NE	NE	NE	50	NE	NE	NE	100	600
				Excavation	on Soil Samples	Collected by R	tule Engineering	g, LLC (2019)				
SC-1	8.23.19	24 to 26	<0.069	<0.14	<0.14	<0.28	ND	<14	<7.6	<38	ND	<60
SC-2	9.03.19	3 to 16	<0.12	<0.25	<0.25	<0.49	ND	<25	<9.8	<49	ND	<60
SC-3	9.03.19	0 to 13	<0.12	<0.24	<0.24	<0.48	ND	<24	<9.4	<47	ND	75
SC-4	9.03.19	13 to 26	<0.089	<0.18	<0.18	<0.36	ND	<18	<9.9	<49	ND	<60
SC-5	9.03.19	5 to 15	<0.12	<0.24	<0.24	<0.48	ND	<24	<9.4	<47	ND	<60
SC-6	9.03.19	15 to 25	<0.10	<0.20	<0.20	<0.41	ND	<20	<9.6	<48	ND	<60
SC-7	9.03.19	5 to 15	<0.099	<0.20	<0.20	<0.39	ND	<20	<9.3	<47	ND	67
SC-8	9.03.19	15 to 25	<0.094	<0.19	<0.19	<0.38	ND	<19	<9.5	<48	ND	<60
SC-9	9.04.19	24 to 26	<0.083	<0.17	<0.17	<0.33	ND	<17	<9.1	<45	ND	<60
SC-10	9.05.19	24 to 26	0.14	<0.17	<0.17	<0.34	0.14	<17	<8.8	<44	ND	<60
SC-11	9.05.19	14 to 24	<0.10	<0.20	<0.20	<0.41	ND	<20	<10	<50	ND	<60
SC-12	9.11.19	14 to 24	<0.022	<0.045	<0.045	<0.090	ND	<4.5	<9.7	<48	ND	<60
SC-13	9.11.19	0 to 13	<0.021	<0.042	<0.042	<0.084	ND	<4.2	<9.6	<48	ND	130
SC-14	9.11.19	13 to 26	<0.017	<0.035	<0.035	<0.070	ND	<3.5	<9.3	<47	ND	<60
SC-15	9.11.19	0 to 13	<0.094	<0.19	<0.19	<0.37	ND	<19	<9.2	<46	ND	350
SC-16	9.11.19	0 to 13	<0.020	<0.040	0.058	0.22	0.28	18	390	120	230	380
SC-17	9.11.19	13 to 26	<0.018	<0.037	<0.037	0.074	0.074	20	240	<50	260	<60
SC-18	9.11.19	24 to 26	0.088	0.61	0.15	2.6	3.4	180	15	<45	200	<60
SC-19	9.11.19	24 to 26	0.13	0.34	<0.16	1.9	2.4	160	<8.2	<41	160	<60
SC-20	9.18.19	0 to 13	<0.070	<0.14	<0.14	<0.28	ND	<14	<9.9	<50	ND	<60
SC-21	9.18.19	13 to 26	<0.066	<0.13	<0.13	<0.26	ND	<13	<9.7	<48	ND	<60



	SUIL ANALT HEAL SUMMART												
Sample I.D.	Date	Sample Depth	Benzene	Toluene	Ethylbenzene	Xylenes	Total BTEX ¹	TPH	TPH	TPH	Total Combined	Chloride	
		(feet)	(mg/kg)	(mg/kg)	(mg/kg)	(mg/kg)	(mg/kg)	GRO	DRO	MRO	TPH		
								(mg/kg)	(mg/kg)	(mg/kg)	GRO/DRO/MRO ¹ (mg/kg)	(mg/kg)	
								(9/1.9/	(9/1.9/	(9/1.9/	(9/1.9/	(9/1.9/	
New Mexico Energy Mineral & Natural Resources Department Oil Conservation Division Closure Criteria			10	NE	NE	NE	50	NE	NE	NE	100	600	
	Pothole Soil Sample Collected by Rule Engineering, LLC (2019)												
PH-1	9.13.19	3	<0.025	<0.049	<0.049	<0.098	ND	<4.9	<9.8	<49	ND	<60	
				Soil Borings/M	onitoring Wells	Advanced by R	Rule Engineering	g, LLC (2019-20	20)				
		10 to 11	<0.12	2.5	<0.23	14	17	470	360	<49	830	NA	
SB-1/MW-1	12.17.19	17.5 to 18.5	<0.025	<0.050	<0.050	<0.099	ND	<5.0	10	<48	10	NA	
OB I/MWV 1	12.17.13	22.5 to 23.5	<0.023	4.5	0.76	12	17	340	43	<44	380	NA	
		25 to 26	<0.023	<0.047	<0.047	<0.093	ND	<4.7	<9.5	<47	ND	NA	
SB-2/MW-2	12.18.19	20 to 21	<0.025	<0.049	<0.049	<0.099	ND	<4.9	<9.8	<49	ND	NA	
	12.10.19	22.5 to 23.5	<0.024	<0.047	<0.047	<0.094	ND	<4.7	<9.2	<46	ND	NA	
SB-3/MW-3	12.18.19	25 to 26	<0.12	<0.24	<0.24	2.5	2.5	160	54	<45	210	NA	
		27.5 to 28.5	0.098	<0.050	<0.050	<0.10	0.098	<5.0	<8.4	<42	ND	NA	
SB-4/MW-4	12.17.19	22.5 to 23.5	<0.023	<0.046	<0.046	<0.093	ND	<4.6	<9.8	<49	ND	NA	
OD-4/IVIVV-4	12.17.19	25 to 26	<0.024	<0.049	<0.049	<0.097	ND	<4.9	<8.6	<43	ND	NA	
SB-5/MW-5	12.17.19	20 to 21	<0.023	<0.047	<0.047	<0.094	ND	<4.7	15	<43	15	NA	
OD-3/WW-3	12.17.19	22.5 to 23	<0.024	<0.048	<0.048	<0.096	ND	<4.8	<8.4	<42	ND	NA	
SB-6/MW-6	2.27.20	20 to 21	<0.024	<0.049	<0.049	<0.097	ND	<4.9	<9.7	<48	ND	NA	
OB ONIVIVO	2.27.20	25 to 26	<0.023	<0.047	<0.047	<0.094	ND	<4.7	<9.4	<47	ND	NA	
SB-7/MW-7	2.26.20	20.5 to 21	<0.12	0.60	2.0	23	26	630	51	<49	680	NA	
OB THINV	2.20.20	25 to 26	<0.023	<0.046	<0.046	<0.092	ND	<4.6	<9.5	<48	ND	NA	
SB-8/MW-8	2.26.20	20 to 21	<0.024	<0.049	<0.049	<0.098	ND	<4.9	<9.4	<47	ND	NA	
OD O/IVIVV-0	2.20.20	25 to 26	<0.023	<0.047	<0.047	<0.094	ND	<4.7	<9.6	<48	ND	NA	
		12.5 to 13.5	<0.024	<0.048	<0.048	<0.096	ND	<4.8	<9.6	<48	ND	NA	
SB-9/MW-9	2.26.20	25 to 26	<0.025	<0.049	<0.049	<0.098	ND	<4.9	<9.2	<46	ND	NA	
		30 to 31	<0.025	<0.050	<0.050	<0.10	ND	<5.0	<9.3	<46	ND	NA	



Sample I.D.	Date	Sample Depth	Benzene	Toluene	Ethylbenzene	Xylenes	Total BTEX1	TPH	TPH	ТРН	Total Combined	Chloride
		(feet)	(mg/kg)	(mg/kg)	(mg/kg)	(mg/kg)	(mg/kg)	GRO	DRO	MRO	ТРН	
								(mg/kg)	(mg/kg)	(mg/kg)	GRO/DRO/MRO ¹ (mg/kg)	(mg/kg)
Rese	Energy Miner ources Departi ion Division C		10	NE	NE	NE	50	NE	NE	NE	100	600
				Soil Bor	ings/Monitoring	Wells Advanc	ed by Ensolum,	LLC (2022)				
	8.25.22	5	<0.025	<0.050	<0.050	<0.099	ND	<5.0	<14	<47	ND	<60
SB-10/MW-10	8.31.22	15 to 16	<0.024	<0.049	<0.049	<0.098	ND	<4.9	<14	<48	ND	<60
	8.31.22	22 to 23	<0.024	<0.047	<0.047	<0.095	ND	<4.7	<13	<42	ND	<60
	8.25.22	5	<0.024	<0.047	<0.047	<0.094	ND	<4.7	<14	<47	ND	<60
SB-11/MW-11	8.31.22	20 to 22	<0.024	<0.049	<0.049	<0.098	ND	<4.9	<15	<49	ND	<60
	8.31.22	24 to 25	<0.023	<0.047	<0.047	<0.094	ND	<4.7	<14	<48	ND	<60
	8.25.22	5	<0.025	<0.050	<0.050	<0.099	ND	<5.0	<15	<49	ND	76
SB-12/MW-12	8.31.22	23 to 25	<0.024	<0.048	<0.048	<0.097	ND	<4.8	<14	<48	ND	<60
3B-12/WW-12	8.31.22	25 to 27	<0.024	<0.049	<0.049	<0.097	ND	<4.9	<14	<46	ND	<60
	8.31.22	29 to 30	<0.025	<0.049	<0.049	<0.098	ND	<4.9	<13	<44	ND	<60
	8.25.22	5	<0.025	<0.049	<0.049	<0.098	ND	<4.9	<14	<48	ND	61
SB-13/MW-13	9.01.22	22 to 23	<0.023	<0.047	<0.047	<0.094	ND	<4.7	<14	<47	ND	<60
3B-13/WW-13	9.01.22	25 to 27	<0.12	0.37	0.76	9.7	11	540	<13	<44	540	<60
	9.01.22	27 to 28	<0.024	<0.048	<0.048	0.42	0.42	29	<14	<48	29	<61
	8.25.22	5	<0.024	<0.048	<0.048	<0.097	ND	<4.8	<15	<50	ND	100
SB-14/MW-14	9.01.22	24 to 25	<0.025	<0.049	<0.049	<0.098	ND	<4.9	<13	<45	ND	<60
	9.01.22	25 to 27	<0.024	<0.048	<0.048	<0.097	ND	<4.8	<14	<46	ND	<60



Sample I.D.	Date	Sample Depth	Benzene	Toluene	Ethylbenzene	Xylenes	Total BTEX ¹	TPH	TPH	TPH	Total Combined	Chloride
		(feet)	(mg/kg)	(mg/kg)	(mg/kg)	(mg/kg)	(mg/kg)	GRO (mg/kg)	DRO (mg/kg)	MRO (mg/kg)	TPH GRO/DRO/MRO ¹ (mg/kg)	(mg/kg)
Res	New Mexico Energy Mineral & Natural Resources Department Oil Conservation Division Closure Criteria		10	NE	NE	NE	50	NE	NE	NE	100	600
	8.25.22	5	<0.024	<0.049	<0.049	<0.098	ND	<4.9	<14	<46	ND	160
SB-15	9.01.22	22 to 24	<0.12	<0.24	<0.24	<0.48	ND	<24	<14	<48	ND	<60
	9.01.22	25 to 27	<1.2	35	8.8	140	180	6,100	250	<44	6,400	<60
SB-16	8.25.22	5	<0.024	<0.049	<0.049	<0.098	ND	<4.9	<15	<49	ND	52

Notes:

Concentrations in **bold** and yellow exceed the applicable NM EMNRD OCD Closure Criteria

¹ = Total combined concentrations are rounded to two (2) significant figures to match the laboratory resolution of the individual constituents. mg/kg = milligrams per kilograms

NA = Not Analyzed

ND = Not Detected above the Laboratory Practical Quantitation Limits (PQLs) / Reporting Limits (RLs)

NE = Not Established

BTEX = Benzene, Toluene, Ethylbenzene, and Total Xylenes

TPH = Total Petroleum Hydrocarbon

GRO = Gasoline Range Organics

DRO = Diesel Range Organics

MRO = Motor Oil/Lube Oil Range Organics



	Sample I.D. Sample Date Benzene Toluene Ethylbenzene Xylenes												
Sample I.D.	Sample Date	Benzene (μg/L)	Toluene (µg/L)	Ethylbenzene (µg/L)	Xylenes (μg/L)								
		(µg/L)	(µg/L)	(µg/L)	(µg/L)								
Comm	er Quality Control mission uality Standards	5	1,000	700	620								
	Monito	ring Wells Installed by Rule Engineering, LLC											
	12.20.19	900	150	2,000									
	5.28.20	1,600	9,000	300	5,100								
	10.15.20		N.A	\PL									
	1.12.21	NAPL											
	4.21.21		N.A	PL									
MW-1	7.9.21		N.A	\PL									
	10.28.21		N.A	\PL									
	1.25.22		N.A	\PL									
	5.3.22		N.A	\PL									
	7.21.22		N.A	\PL									
	10.20.22	NAPL											
	12.21.19	<2.0	<2.0	<2.0	390								
	5.28.20	<1.0	<1.0	<1.0	1.7								
	10.15.20	<1.0	<1.0	<1.0	63								
	1.12.21	<1.0	<1.0	<1.0	2.3								
	4.21.21	2.8	<1.0	<1.0	4.4								
MW-2	7.9.21	3.5	<1.0	1.4	5.7								
	10.28.21	<1.0	<1.0	1.3	5.8								
	1.25.22	<1.0	<1.0	<1.0	<1.5								
	5.3.22	<1.0	<1.0	<1.0	<1.5								
	7.21.22	<1.0	<1.0	<1.0	<1.5								
	10.20.22	1.2	<1.0	<1.0	<1.5								
	12.22.19	1,200	130	180	870								
	5.28.20	460	<25	56	<50								
	10.15.20	480	<5.0	60	<7.5								
	1.12.21	280	<5.0	42	<10								
	4.21.21	140	<5.0	27	<10								
MW-3	7.9.21	110	<1.0	26	10								
	10.28.21	89	<1.0	17	7.2								
	1.25.22	72	<1.0	14	<1.5								
	5.3.22	72	<2.0	15	<3.0								
	7.21.22	47	<4.0	9.9	<8.0								
	10.21.22	58	<1.0	12	2.5								



Sample I.D.	Sample Date	Benzene (μg/L)	Toluene (μg/L)	Ethylbenzene (μg/L)	Xylenes (μg/L)
Commi	er Quality Control mission uality Standards	5	1,000	700	620
	12.23.19	3.3	1.2	4.4	3.0
	5.28.20	<1.0	<1.0	<1.0	<1.5
	10.15.20	1.1	<1.0	3.0	<1.5
	1.12.21	<1.0	<1.0	1.1	<2.0
	4.21.21	1.6	<1.0	<1.0	<2.0
MW-4	7.9.21	1.9	<1.0	<1.0	<2.0
	10.28.21	<1.0	<1.0	<1.0	<2.0
1.25.22		<1.0	<1.0	<1.0	<1.5
	5.3.22		<1.0	<1.0	<1.5
	7.21.22	<1.0	<1.0	<1.0	<1.5
	10.20.22	<1.0	<1.0	<1.0	<1.5
	12.24.19	270	9.7	56	530
	5.28.20	110	<10	21	<15
	10.15.20	110	<5.0	16	45
	1.12.21	110	<5.0	13	<10
	4.21.21	120	<5.0	12	<10
MW-5	7.9.21	150	<1.0	23	56
	10.28.21	56	<1.0	6.0	5.9
	1.25.22	53	<1.0	1.5	<1.5
	5.3.22	32	<2.0	2.7	5.8
	7.21.22	17	<4.0	6.9	14
	10.21.22	6.0	<1.0	2.3	6.2



Sample I.D.	Sample Date	Benzene (µg/L)	Toluene (μg/L)	Ethylbenzene (μg/L)	Xylenes (μg/L)
Commi	er Quality Control mission uality Standards	5	1,000	700	620
	3.05.20	<1.0	<1.0	<1.0	<2.0
	5.28.20	<1.0	<1.0	<1.0	<1.5
	10.15.20	<1.0	<1.0	<1.0	<1.5
	1.12.21	<1.0	<1.0	<1.0	<2.0
	4.21.21	<1.0	<1.0	<1.0	<2.0
MW-6	7.9.21	<1.0	<1.0	<1.0	<2.0
	10.28.21	<1.0	<1.0	<1.0	<2.0
	1.25.22	<1.0	<1.0	<1.0	<1.5
	5.3.22	<1.0	<1.0	<1.0	<1.5
	7.21.22	<1.0	<1.0	<1.0	<1.5
	10.20.22	<1.0	<1.0	<1.0	<1.5
	3.05.20	2.9	19	48	750
	5.28.20		<1.0	<1.0	<1.5
	10.15.20	<1.0	<1.0	1.1	19
	1.12.21	<1.0	<1.0	<1.0	<2.0
	4.21.21	<1.0	<1.0	<1.0	<2.0
MW-7	7.9.21	<1.0	<1.0	<1.0	<2.0
	10.28.21	<1.0	<1.0	<1.0	<2.0
	1.25.22	<1.0	<1.0	<1.0	<1.5
	5.3.22	<1.0	<1.0	<1.0	<1.5
	7.21.22	<1.0	<1.0	<1.0	<1.5
	10.20.22	<1.0	<1.0	<1.0	<1.5
	3.05.20	<1.0	<1.0	<1.0	<2.0
	5.28.20	<1.0	<1.0	<1.0	<1.5
	10.15.20	<1.0	<1.0	<1.0	<1.5
	1.12.21	<1.0	<1.0	<1.0	<2.0
	4.21.21	<1.0	<1.0	<1.0	<2.0
MW-8	7.9.21	<1.0	<1.0	<1.0	<2.0
	10.28.21	<1.0	<1.0	<1.0	<2.0
	1.25.22	<1.0	<1.0	<1.0	<1.5
	5.3.22	<1.0	<1.0	<1.0	<1.5
	7.21.22	<1.0	<1.0	<1.0	<1.5
	10.20.22	<1.0	<1.0	<1.0	<1.5



Sample I.D.	Sample Date	Benzene (μg/L)	Toluene (μg/L)	Ethylbenzene (μg/L)	Xylenes (μg/L)
Commr	er Quality Control nission uality Standards	5	1,000	700	620
	3.05.20	490	860	65	680
	5.28.20	900	72	65	320
	10.15.20	1,100	1,000	110	660
	1.12.21	1,800	2,300	160	1,200
	4.21.21		2,400	170	1,200
MW-9	7.9.21	2,000	2,600	160	1,300
	10.28.21	2,000	2,800	170	1,400
	1.25.22	1,900	2,300	160	1,200
	5.3.22	1,900	2,400	160	1,200
	7.21.22	2,100	2,400	150	1,100
	10.21.22 ^A	49	57	3.9	30
MW-10	10.20.22	<1.0	<1.0	<1.0	<1.5
MW-11	10.21.22	<2.0	<2.0	<2.0	<3.0
MW-12	10.21.22	<1.0	<1.0	<1.0	<1.5
MW-13	10.21.22	<10	490	300	2,800
MW-14	10.21.22	<2.0	<2.0	<2.0	<3.0

Note: Concentrations in bold and yellow exceed the applicable WQCC GQS

Monitoring wells were sampled by Ensolum, LLC beginning May 2020

 μ g/L = microgram per liter

^A - Ensolum suspects that a dilution factor may have been overlooked on the MW-9 sample, resulting in a biased low result. NAPL = Non-Aqueous Phase Liquid

<1.0 = the numeral (in this case "1.0") identifies the laboratory PQL or RL



Well I.D.	Date	Depth to	Depth to Water	Product	Total Well	Screen Interval	TOC Elevations	Groundwater
		Product		Thickness	Depth			Elevation*
		(feet BTOC)	(feet BTOC)		(feet BTOC)	(feet BTOC)	(feet AMSL)	(feet AMSL)
	5.28.20	ND	24.32	ND			6599.87	
	8.18.20	24.52	24.83	0.31			6599.87	6575.30
	10.14.20	24.56	24.76	0.20			6599.87	6575.28
	1.27.21	24.44	24.54	0.10			6599.87	6575.41
	4.21.21	24.35	24.45	0.10			6599.87	6575.50
MW-1	7.9.21	24.42	24.71	0.29	30	15-30	6599.87	6575.40
	10.28.21	24.45	24.68	0.23			6599.87	6575.38
	1.25.22	24.36	24.44	0.08			6599.87	6575.50
	5.3.22	24.30	24.34	0.04			6599.87	6575.56
	7.21.22	24.41	24.64	0.23			6599.87	6575.42
	10.20.22	24.39	24.52	0.13			6599.87	6575.46
	5.28.20	ND	26.71	ND			6602.17	6575.46
	8.18.20	ND	26.91	ND			6602.17	6575.26
	10.14.20	ND	26.91	ND			6602.17	6575.26
	1.27.21	ND	26.76	ND			6602.17	6575.41
	4.21.21	ND	26.69	ND			6602.17	6575.48
MW-2	7.9.21	ND	26.82	ND	32.65	17.65-32.65	6602.17	6575.35
	10.28.21	ND	26.84	ND			6602.17	6575.33
	1.25.22	ND	26.70	ND			6602.17	6575.47
	5.3.22	ND	26.64	ND			6602.17	6575.53
	7.21.22	ND	26.78	ND			6602.17	6575.39
	10.20.22	ND	26.74	ND			6602.17	6575.43
	5.28.20	ND	26.20	ND			6601.65	6575.45
	8.18.20	ND	26.39	ND			6601.65	6575.26
	10.14.20	ND	26.37	ND			6601.65	6575.28
	1.27.21	ND	26.23	ND			6601.65	6575.42
	4.21.21	ND	26.15	ND			6601.65	6575.50
MW-3	7.9.21	ND	26.27	ND	32.67	17.67-32.67	6601.65	6575.38
	10.28.21	ND	26.30	ND			6601.65	6575.35
	1.25.22	ND	26.15	ND			6601.65	6575.50
	5.3.22	ND	26.08	ND			6601.65	6575.57
	7.21.22	ND	26.22	ND			6601.65	6575.43
	10.20.22	ND	26.18	ND			6601.65	6575.47



Well I.D.	Date	Depth to	Depth to Water	Product	Total Well	Screen Interval	TOC Elevations	Groundwater
1101111121	Dato	Product	Dopan to Water	Thickness	Depth		TOO Elovations	Elevation*
		(feet BTOC)	(feet BTOC)		(feet BTOC)	(feet BTOC)	(feet AMSL)	(feet AMSL)
	5.28.20	ND	25.17	ND			6600.64	6575.47
	8.18.20	ND	25.36	ND			6600.64	6575.28
	10.14.20	ND	25.36	ND			6600.64	6575.28
	1.27.21	ND	25.19	ND			6600.64	6575.45
	4.21.21	ND	25.13	ND			6600.64	6575.51
MW-4	7.9.21	ND	25.25	ND	32.27	17.27-32.27	6600.64	6575.39
	10.28.21	ND	25.26	ND			6600.64	6575.38
	1.25.22	ND	25.13	ND			6600.64	6575.51
	5.3.22	ND	25.06	ND			6600.64	6575.58
	7.21.22	ND	25.20	ND			6600.64	6575.44
	10.20.22	ND	25.16	ND			6600.64	6575.48
	5.28.20	ND	25.24	ND			6600.71	6575.47
	8.18.20	ND	25.44	ND			6600.71	6575.27
	10.14.20	ND	25.44	ND			6600.71	6575.27
	1.27.21	ND	25.29	ND			6600.71	6575.42
	4.21.21	ND	25.23	ND			6600.71	6575.48
MW-5	7.9.21	ND	25.35	ND	32.76	17.76-32.76	6600.71	6575.36
	10.28.21	ND	25.38	ND			6600.71	6575.33
	1.25.22	ND	25.23	ND			6600.71	6575.48
	5.3.22	ND	25.17	ND			6600.71	6575.54
	7.21.22	ND	25.31	ND			6600.71	6575.40
	10.20.22	ND	25.28	ND			6600.71	6575.43
	5.28.20	ND	25.61	ND			6601.06	6575.45
	8.18.20	ND	25.80	ND			6601.06	6575.26
	10.14.20	ND	25.96	ND			6601.06	6575.10
	1.27.21	ND	25.65	ND			6601.06	6575.41
	4.21.21	ND	25.60	ND			6601.06	6575.46
MW-6	7.9.21	ND	25.71	ND	28.53	13.53-28.53	6601.06	6575.35
	10.28.21	ND	25.73	ND			6601.06	6575.33
	1.25.22	ND	25.61	ND			6601.06	6575.45
	5.3.22	ND	25.53	ND			6601.06	6575.53
	7.21.22	ND	25.67	ND			6601.06	6575.39
	10.20.22	ND	25.63	ND			6601.06	6575.43



Well I.D.	Date	Depth to Product	Depth to Water	Product Thickness	Total Well Depth	Screen Interval	TOC Elevations	Groundwater Elevation*
		(feet BTOC)	(feet BTOC)		(feet BTOC)	(feet BTOC)	(feet AMSL)	(feet AMSL)
	5.28.20	ND	24.37	ND			6599.83	6575.46
	8.18.20	ND	24.57	ND			6599.83	6575.26
	10.14.20	ND	24.90	ND			6599.83	6574.93
	1.27.21	ND	24.42	ND			6599.83	6575.41
	4.21.21	ND	24.36	ND			6599.83	6575.47
MW-7	7.9.21	ND	24.43	ND	28.94	13.94-28.94	6599.83	6575.40
	10.28.21	ND	24.49	ND			6599.83	6575.34
	1.25.22	ND	24.37	ND			6599.83	6575.46
	5.3.22	ND	24.31	ND			6599.83	6575.52
	7.21.22	ND	24.44	ND			6599.83	6575.39
	10.20.22	ND	24.40	ND			6599.83	6575.43
	5.28.20	ND	23.55	ND			6599.02	6575.47
	8.18.20	ND	23.74	ND			6599.02	6575.28
	10.14.20	ND	23.76	ND			6599.02	6575.26
	1.27.21	ND	23.69	ND			6599.02	6575.33
	4.21.21	ND	23.53	ND			6599.02	6575.49
MW-8	7.9.21	ND	23.65	ND	29.03	14.03-29.03	6599.02	6575.37
	10.28.21	ND	23.66	ND			6599.02	6575.36
	1.25.22	ND	23.54	ND			6599.02	6575.48
	5.3.22	ND	23.48	ND			6599.02	6575.54
	7.21.22	ND	23.61	ND			6599.02	6575.41
	10.20.22	ND	23.57	ND			6599.02	6575.45
	5.28.20	ND	26.15	ND			6601.63	6575.48
	8.18.20	ND	26.33	ND			6601.63	6575.30
	10.14.20	ND	26.34	ND			6601.63	6575.29
	1.27.21	ND	26.19	ND			6601.63	6575.44
	4.21.21	ND	26.12	ND			6601.63	6575.51
MW-9	7.9.21	ND	26.24	ND	31	16-31	6601.63	6575.39
	10.28.21	ND	26.27	ND			6601.63	6575.36
	1.22.22	ND	26.13	ND			6601.63	6575.50
	5.3.22	ND	26.07	ND			6601.63	6575.56
	7.21.22	ND	26.20	ND			6601.63	6575.43
	10.20.22	ND	26.17	ND			6601.63	6575.46



Well I.D.	Date	Depth to Product (feet BTOC)	Depth to Water (feet BTOC)	Product Thickness	Total Well Depth (feet BTOC)	Screen Interval	TOC Elevations (feet AMSL)	Groundwater Elevation* (feet AMSL)
MW-10	10.20.22	ND	26.30	ND	32.84	17.84-32.84	6601.72	6575.42
MW-11	10.20.22	ND	27.66	ND	32.86	17.86-32.86	6603.10	6575.44
MW-12	10.20.22	ND	26.07	ND	30	15-30	6601.54	6575.47
MW-13	10.20.22	ND	26.12	ND	32.5	17.5-32.5	6601.56	6575.44
MW-14	10.20.22	ND	26.05	ND	32	17-32	6601.5	6575.45

Notes:

Monitoring wells surveyed July 30, 2020

BTOC - below top of casing

AMSL - above mean sea level

TOC - top of casing

^{* -} corrected for presence of phase-sepated hydrocarbon using an estimated product specific gravity of 0.825



APPENDIX F

Laboratory Data Sheets & Chain of Custody Documentation



Hall Environmental Analysis Laboratory 4901 Hawkins NE Albuquerque, NM 87109 TEL: 505-345-3975 FAX: 505-345-4107 Website: clients.hallenvironmental.com

February 07, 2022

Kyle Summers ENSOLUM 606 S. Rio Grande Suite A Aztec, NM 87410

TEL: (903) 821-5603

FAX

RE: Lateral 2C-15 OrderNo.: 2201981

Dear Kyle Summers:

Hall Environmental Analysis Laboratory received 8 sample(s) on 1/26/2022 for the analyses presented in the following report.

These were analyzed according to EPA procedures or equivalent. To access our accredited tests please go to www.hallenvironmental.com or the state specific web sites. In order to properly interpret your results, it is imperative that you review this report in its entirety. See the sample checklist and/or the Chain of Custody for information regarding the sample receipt temperature and preservation. Data qualifiers or a narrative will be provided if the sample analysis or analytical quality control parameters require a flag. When necessary, data qualifiers are provided on both the sample analysis report and the QC summary report, both sections should be reviewed. All samples are reported, as received, unless otherwise indicated. Lab measurement of analytes considered field parameters that require analysis within 15 minutes of sampling such as pH and residual chlorine are qualified as being analyzed outside of the recommended holding time.

Please don't hesitate to contact HEAL for any additional information or clarifications.

ADHS Cert #AZ0682 -- NMED-DWB Cert #NM9425 -- NMED-Micro Cert #NM0901

Sincerely,

Andy Freeman

Laboratory Manager

andyl

4901 Hawkins NE

Albuquerque, NM 87109

Date Reported: 2/7/2022

Hall Environmental Analysis Laboratory, Inc.

CLIENT: ENSOLUM Client Sample ID: MW-8

 Project:
 Lateral 2C-15
 Collection Date: 1/25/2022 10:40:00 AM

 Lab ID:
 2201981-001
 Matrix: AQUEOUS
 Received Date: 1/26/2022 7:30:00 AM

Analyses	Result	PQL Qu	al Units	DF	Date Analyzed	Batch
EPA METHOD 8260: VOLATILES SHORT LIST					Analyst	: CCM
Benzene	ND	1.0	μg/L	1	1/28/2022 5:14:00 PM	SL85487
Toluene	ND	1.0	μg/L	1	1/28/2022 5:14:00 PM	SL85487
Ethylbenzene	ND	1.0	μg/L	1	1/28/2022 5:14:00 PM	SL85487
Xylenes, Total	ND	1.5	μg/L	1	1/28/2022 5:14:00 PM	SL85487
Surr: 1,2-Dichloroethane-d4	108	70-130	%Rec	1	1/28/2022 5:14:00 PM	SL85487
Surr: 4-Bromofluorobenzene	102	70-130	%Rec	1	1/28/2022 5:14:00 PM	SL85487
Surr: Dibromofluoromethane	107	70-130	%Rec	1	1/28/2022 5:14:00 PM	SL85487
Surr: Toluene-d8	89.8	70-130	%Rec	1	1/28/2022 5:14:00 PM	SL85487

Refer to the QC Summary report and sample login checklist for flagged QC data and preservation information.

Qualifiers:

- * Value exceeds Maximum Contaminant Level.
- D Sample Diluted Due to Matrix
- H Holding times for preparation or analysis exceeded
- ND Not Detected at the Reporting Limit
- PQL Practical Quanitative Limit
- S % Recovery outside of range due to dilution or matrix interference
- B Analyte detected in the associated Method Blank
- E Estimated value
- J Analyte detected below quantitation limits
- P Sample pH Not In Range
- RL Reporting Limit

Page 1 of 10

Date Reported: 2/7/2022

Hall Environmental Analysis Laboratory, Inc.

CLIENT: ENSOLUM Client Sample ID: MW-7

 Project:
 Lateral 2C-15
 Collection Date: 1/25/2022 11:15:00 AM

 Lab ID:
 2201981-002
 Matrix: AQUEOUS
 Received Date: 1/26/2022 7:30:00 AM

Analyses	Result	PQL Qu	al Units	DF	Date Analyzed	Batch
EPA METHOD 8260: VOLATILES SHORT LIST					Analyst	: CCM
Benzene	ND	1.0	μg/L	1	1/28/2022 6:24:00 PM	SL85487
Toluene	ND	1.0	μg/L	1	1/28/2022 6:24:00 PM	SL85487
Ethylbenzene	ND	1.0	μg/L	1	1/28/2022 6:24:00 PM	SL85487
Xylenes, Total	ND	1.5	μg/L	1	1/28/2022 6:24:00 PM	SL85487
Surr: 1,2-Dichloroethane-d4	110	70-130	%Rec	1	1/28/2022 6:24:00 PM	SL85487
Surr: 4-Bromofluorobenzene	102	70-130	%Rec	1	1/28/2022 6:24:00 PM	SL85487
Surr: Dibromofluoromethane	113	70-130	%Rec	1	1/28/2022 6:24:00 PM	SL85487
Surr: Toluene-d8	91.2	70-130	%Rec	1	1/28/2022 6:24:00 PM	SL85487

Refer to the QC Summary report and sample login checklist for flagged QC data and preservation information.

Qualifiers:

- * Value exceeds Maximum Contaminant Level.
- D Sample Diluted Due to Matrix
- H Holding times for preparation or analysis exceeded
- ND Not Detected at the Reporting Limit
- PQL Practical Quanitative Limit
- S % Recovery outside of range due to dilution or matrix interference
- B Analyte detected in the associated Method Blank
- E Estimated value
- J Analyte detected below quantitation limits
- P Sample pH Not In Range
- RL Reporting Limit

Page 2 of 10

Date Reported: 2/7/2022

Hall Environmental Analysis Laboratory, Inc.

CLIENT: ENSOLUM Client Sample ID: MW-6

 Project:
 Lateral 2C-15
 Collection Date: 1/25/2022 11:45:00 AM

 Lab ID:
 2201981-003
 Matrix: AQUEOUS
 Received Date: 1/26/2022 7:30:00 AM

Analyses	Result	PQL Qu	al Units	DF	Date Analyzed	Batch
EPA METHOD 8260: VOLATILES SHORT LIST					Analyst	: CCM
Benzene	ND	1.0	μg/L	1	1/28/2022 6:47:00 PM	SL85487
Toluene	ND	1.0	μg/L	1	1/28/2022 6:47:00 PM	SL85487
Ethylbenzene	ND	1.0	μg/L	1	1/28/2022 6:47:00 PM	SL85487
Xylenes, Total	ND	1.5	μg/L	1	1/28/2022 6:47:00 PM	SL85487
Surr: 1,2-Dichloroethane-d4	109	70-130	%Rec	1	1/28/2022 6:47:00 PM	SL85487
Surr: 4-Bromofluorobenzene	105	70-130	%Rec	1	1/28/2022 6:47:00 PM	SL85487
Surr: Dibromofluoromethane	109	70-130	%Rec	1	1/28/2022 6:47:00 PM	SL85487
Surr: Toluene-d8	91.9	70-130	%Rec	1	1/28/2022 6:47:00 PM	SL85487

Refer to the QC Summary report and sample login checklist for flagged QC data and preservation information.

Qualifiers:

- * Value exceeds Maximum Contaminant Level.
- D Sample Diluted Due to Matrix
- H Holding times for preparation or analysis exceeded
- ND Not Detected at the Reporting Limit
- PQL Practical Quanitative Limit
- S % Recovery outside of range due to dilution or matrix interference
- B Analyte detected in the associated Method Blank
- E Estimated value
- J Analyte detected below quantitation limits
- P Sample pH Not In Range
- RL Reporting Limit

Page 3 of 10

Date Reported: 2/7/2022

Hall Environmental Analysis Laboratory, Inc.

CLIENT: ENSOLUM Client Sample ID: MW-2

 Project:
 Lateral 2C-15
 Collection Date: 1/25/2022 12:20:00 PM

 Lab ID:
 2201981-004
 Matrix: AQUEOUS
 Received Date: 1/26/2022 7:30:00 AM

Analyses	Result	PQL Qu	al Units	DF	Date Analyzed	Batch
EPA METHOD 8260: VOLATILES SHORT LIST					Analyst	: CCM
Benzene	ND	1.0	μg/L	1	1/28/2022 7:11:00 PM	SL85487
Toluene	ND	1.0	μg/L	1	1/28/2022 7:11:00 PM	SL85487
Ethylbenzene	ND	1.0	μg/L	1	1/28/2022 7:11:00 PM	SL85487
Xylenes, Total	ND	1.5	μg/L	1	1/28/2022 7:11:00 PM	SL85487
Surr: 1,2-Dichloroethane-d4	105	70-130	%Rec	1	1/28/2022 7:11:00 PM	SL85487
Surr: 4-Bromofluorobenzene	106	70-130	%Rec	1	1/28/2022 7:11:00 PM	SL85487
Surr: Dibromofluoromethane	107	70-130	%Rec	1	1/28/2022 7:11:00 PM	SL85487
Surr: Toluene-d8	89.4	70-130	%Rec	1	1/28/2022 7:11:00 PM	SL85487

Refer to the QC Summary report and sample login checklist for flagged QC data and preservation information.

Qualifiers:

- * Value exceeds Maximum Contaminant Level.
- D Sample Diluted Due to Matrix
- H Holding times for preparation or analysis exceeded
- ND Not Detected at the Reporting Limit
- PQL Practical Quanitative Limit
- S % Recovery outside of range due to dilution or matrix interference
- B Analyte detected in the associated Method Blank
- E Estimated value
- J Analyte detected below quantitation limits
- P Sample pH Not In Range
- RL Reporting Limit

Page 4 of 10

Date Reported: 2/7/2022

Hall Environmental Analysis Laboratory, Inc.

CLIENT: ENSOLUM Client Sample ID: MW-4

 Project:
 Lateral 2C-15
 Collection Date: 1/25/2022 12:45:00 PM

 Lab ID:
 2201981-005
 Matrix: AQUEOUS
 Received Date: 1/26/2022 7:30:00 AM

Analyses	Result	PQL Qu	al Units	DF	Date Analyzed	Batch
EPA METHOD 8260: VOLATILES SHORT LIST					Analyst	: CCM
Benzene	ND	1.0	μg/L	1	1/28/2022 7:34:00 PM	SL85487
Toluene	ND	1.0	μg/L	1	1/28/2022 7:34:00 PM	SL85487
Ethylbenzene	ND	1.0	μg/L	1	1/28/2022 7:34:00 PM	SL85487
Xylenes, Total	ND	1.5	μg/L	1	1/28/2022 7:34:00 PM	SL85487
Surr: 1,2-Dichloroethane-d4	109	70-130	%Rec	1	1/28/2022 7:34:00 PM	SL85487
Surr: 4-Bromofluorobenzene	97.1	70-130	%Rec	1	1/28/2022 7:34:00 PM	SL85487
Surr: Dibromofluoromethane	106	70-130	%Rec	1	1/28/2022 7:34:00 PM	SL85487
Surr: Toluene-d8	91.4	70-130	%Rec	1	1/28/2022 7:34:00 PM	SL85487

Refer to the QC Summary report and sample login checklist for flagged QC data and preservation information.

Qualifiers:

- * Value exceeds Maximum Contaminant Level.
- D Sample Diluted Due to Matrix
- H Holding times for preparation or analysis exceeded
- ND Not Detected at the Reporting Limit
- PQL Practical Quanitative Limit
- S % Recovery outside of range due to dilution or matrix interference
- B Analyte detected in the associated Method Blank
- E Estimated value
- J Analyte detected below quantitation limits
- P Sample pH Not In Range
- RL Reporting Limit

Page 5 of 10

Date Reported: 2/7/2022

Hall Environmental Analysis Laboratory, Inc.

CLIENT: ENSOLUM Client Sample ID: MW-5

 Project:
 Lateral 2C-15
 Collection Date: 1/25/2022 1:15:00 PM

 Lab ID:
 2201981-006
 Matrix: AQUEOUS
 Received Date: 1/26/2022 7:30:00 AM

Analyses	Result	PQL Qu	ıal Units	DF	Date Analyzed	Batch
EPA METHOD 8260: VOLATILES SHORT LIST					Analyst	: CCM
Benzene	53	1.0	μg/L	1	2/2/2022 4:24:00 PM	SL85557
Toluene	ND	1.0	μg/L	1	1/28/2022 7:58:00 PM	SL85487
Ethylbenzene	1.5	1.0	μg/L	1	1/28/2022 7:58:00 PM	SL85487
Xylenes, Total	ND	1.5	μg/L	1	1/28/2022 7:58:00 PM	SL85487
Surr: 1,2-Dichloroethane-d4	108	70-130	%Rec	1	1/28/2022 7:58:00 PM	SL85487
Surr: 4-Bromofluorobenzene	103	70-130	%Rec	1	1/28/2022 7:58:00 PM	SL85487
Surr: Dibromofluoromethane	108	70-130	%Rec	1	1/28/2022 7:58:00 PM	SL85487
Surr: Toluene-d8	91.8	70-130	%Rec	1	1/28/2022 7:58:00 PM	SL85487

Refer to the QC Summary report and sample login checklist for flagged QC data and preservation information.

Qualifiers:

- * Value exceeds Maximum Contaminant Level.
- D Sample Diluted Due to Matrix
- H Holding times for preparation or analysis exceeded
- ND Not Detected at the Reporting Limit
- PQL Practical Quanitative Limit
- S % Recovery outside of range due to dilution or matrix interference
- B Analyte detected in the associated Method Blank
- E Estimated value
- J Analyte detected below quantitation limits
- P Sample pH Not In Range
- RL Reporting Limit

Page 6 of 10

Date Reported: 2/7/2022

Hall Environmental Analysis Laboratory, Inc.

CLIENT: ENSOLUM Client Sample ID: MW-3

 Project:
 Lateral 2C-15
 Collection Date: 1/25/2022 1:50:00 PM

 Lab ID:
 2201981-007
 Matrix: AQUEOUS
 Received Date: 1/26/2022 7:30:00 AM

Analyses	Result	PQL Qu	al Units	DF	Date Analyzed	Batch
EPA METHOD 8260: VOLATILES SHORT LIST					Analyst	: ССМ
Benzene	72	1.0	μg/L	1	2/2/2022 4:48:00 PM	SL85557
Toluene	ND	1.0	μg/L	1	1/28/2022 8:21:00 PM	SL85487
Ethylbenzene	14	1.0	μg/L	1	1/28/2022 8:21:00 PM	SL85487
Xylenes, Total	ND	1.5	μg/L	1	1/28/2022 8:21:00 PM	SL85487
Surr: 1,2-Dichloroethane-d4	104	70-130	%Rec	1	1/28/2022 8:21:00 PM	SL85487
Surr: 4-Bromofluorobenzene	110	70-130	%Rec	1	1/28/2022 8:21:00 PM	SL85487
Surr: Dibromofluoromethane	107	70-130	%Rec	1	1/28/2022 8:21:00 PM	SL85487
Surr: Toluene-d8	88.4	70-130	%Rec	1	1/28/2022 8:21:00 PM	SL85487

Refer to the QC Summary report and sample login checklist for flagged QC data and preservation information.

Qualifiers:

- * Value exceeds Maximum Contaminant Level.
- D Sample Diluted Due to Matrix
- H Holding times for preparation or analysis exceeded
- ND Not Detected at the Reporting Limit
- PQL Practical Quanitative Limit
- S % Recovery outside of range due to dilution or matrix interference
- B Analyte detected in the associated Method Blank
- E Estimated value
- J Analyte detected below quantitation limits
- P Sample pH Not In Range
- RL Reporting Limit

Page 7 of 10

Analytical Report Lab Order 2201981

Date Reported: 2/7/2022

Hall Environmental Analysis Laboratory, Inc.

CLIENT: ENSOLUM Client Sample ID: MW-9

 Project:
 Lateral 2C-15
 Collection Date: 1/25/2022 2:30:00 PM

 Lab ID:
 2201981-008
 Matrix: AQUEOUS
 Received Date: 1/26/2022 7:30:00 AM

Analyses	Result	PQL Qu	al Units	DF	Date Analyzed	Batch
EPA METHOD 8260: VOLATILES SHORT LIST					Analyst	: CCM
Benzene	1900	50	μg/L	50	2/2/2022 5:12:00 PM	SL85557
Toluene	2300	50	μg/L	50	1/28/2022 8:44:00 PM	SL85487
Ethylbenzene	160	50	μg/L	50	1/28/2022 8:44:00 PM	SL85487
Xylenes, Total	1200	75	μg/L	50	1/28/2022 8:44:00 PM	SL85487
Surr: 1,2-Dichloroethane-d4	105	70-130	%Rec	50	1/28/2022 8:44:00 PM	SL85487
Surr: 4-Bromofluorobenzene	106	70-130	%Rec	50	1/28/2022 8:44:00 PM	SL85487
Surr: Dibromofluoromethane	106	70-130	%Rec	50	1/28/2022 8:44:00 PM	SL85487
Surr: Toluene-d8	91.5	70-130	%Rec	50	1/28/2022 8:44:00 PM	SL85487

Refer to the QC Summary report and sample login checklist for flagged QC data and preservation information.

Qualifiers:

- * Value exceeds Maximum Contaminant Level.
- D Sample Diluted Due to Matrix
- H Holding times for preparation or analysis exceeded
- ND Not Detected at the Reporting Limit
- PQL Practical Quanitative Limit
- S % Recovery outside of range due to dilution or matrix interference
- B Analyte detected in the associated Method Blank
- E Estimated value
- J Analyte detected below quantitation limits
- P Sample pH Not In Range
- RL Reporting Limit

Page 8 of 10

QC SUMMARY REPORT

Hall Environmental Analysis Laboratory, Inc.

WO#: **2201981**

07-Feb-22

Client: ENSOLUM
Project: Lateral 2C-15

Sample ID: 100ng Ics	SampT	SampType: LCS TestCode: EPA Method					8260: Volatile	es Short L	.ist	
Client ID: LCSW	Batch	Batch ID: \$L85487 RunNo: 85487								
Prep Date:	Analysis D	ate: 1/	28/2022	9	SeqNo: 3	008870	Units: µg/L			
Analyte	Result	PQL	SPK value	SPK Ref Val	%REC	LowLimit	HighLimit	%RPD	RPDLimit	Qual
Benzene	22	1.0	20.00	0	110	70	130			
Toluene	18	1.0	20.00	0	88.8	70	130			
Surr: 1,2-Dichloroethane-d4	11		10.00		108	70	130			
Surr: 4-Bromofluorobenzene	11		10.00		107	70	130			
Surr: Dibromofluoromethane	11		10.00		107	70	130			
Surr: Toluene-d8	8.9		10.00		89.0	70	130			

Sample ID: mb	SampT	уре: МВ	e: MBLK TestCode: EPA Method				od 8260: Volatiles Short List				
Client ID: PBW	Batch	ID: SL	85487	R	RunNo: 8	5487					
Prep Date:	Analysis D	ate: 1/2	28/2022	S	SeqNo: 30	008871	Units: µg/L				
Analyte	Result	PQL	SPK value	SPK Ref Val	%REC	LowLimit	HighLimit	%RPD	RPDLimit	Qual	
Benzene	ND	1.0								_	
Toluene	ND	1.0									
Ethylbenzene	ND	1.0									
Methyl tert-butyl ether (MTBE)	ND	1.0									
1,2,4-Trimethylbenzene	ND	1.0									
1,3,5-Trimethylbenzene	ND	1.0									
1,2-Dichloroethane (EDC)	ND	1.0									
1,2-Dibromoethane (EDB)	ND	1.0									
Naphthalene	ND	2.0									
1-Methylnaphthalene	ND	4.0									
2-Methylnaphthalene	ND	4.0									
Xylenes, Total	ND	1.5									
Surr: 1,2-Dichloroethane-d4	11		10.00		111	70	130				
Surr: 4-Bromofluorobenzene	10		10.00		102	70	130				
Surr: Dibromofluoromethane	11		10.00		111	70	130				
Surr: Toluene-d8	9.0		10.00		89.9	70	130				

Sample ID: 2201981-001ams	SampT	SampType: MS TestCode: EPA Method 8260: Volatiles Short List									
Client ID: MW-8	Batch	ı ID: SL	85487	RunNo: 85487							
Prep Date:	Analysis D	ate: 1/	28/2022	8	SeqNo: 3	008873	Units: µg/L				
Analyte	Result	PQL	SPK value	SPK Ref Val	%REC	LowLimit	HighLimit	%RPD	RPDLimit	Qual	
Benzene	24	1.0	20.00	0	121	70	130				
Toluene	20	1.0	20.00	0	98.4	70	130				
Surr: 1,2-Dichloroethane-d4	11		10.00		108	70	130				
Surr: 4-Bromofluorobenzene	10		10.00		105	70	130				
Surr: Dibromofluoromethane	11		10.00		108	70	130				
Surr: Toluene-d8	9.1		10.00		91.4	70	130				

Qualifiers:

- Value exceeds Maximum Contaminant Level.
- D Sample Diluted Due to Matrix
- H Holding times for preparation or analysis exceeded
- ND Not Detected at the Reporting Limit
- PQL Practical Quanitative Limit
- S % Recovery outside of range due to dilution or matrix interference
- B Analyte detected in the associated Method Blank
- E Estimated value
- J Analyte detected below quantitation limits
- P Sample pH Not In Range
- RL Reporting Limit

Page 9 of 10

QC SUMMARY REPORT

Hall Environmental Analysis Laboratory, Inc.

WO#: **2201981** *07-Feb-22*

Client: ENSOLUM
Project: Lateral 2C-15

Sample ID: 2201981-001amsd	SampT	ype: MS	SD	TestCode: EPA Method 8260: Volatiles Short List						
Client ID: MW-8	Batch	ID: SL	85487	F	5487					
Prep Date:	Analysis D	nalysis Date: 1/28/2022 SeqNo: 3008874 Units: μg/L								
Analyte	Result	PQL	SPK value	SPK Ref Val	%REC	LowLimit	HighLimit	%RPD	RPDLimit	Qual
Benzene	24	1.0	20.00	0	118	70	130	2.77	20	
Toluene	19	1.0	20.00	0	95.8	70	130	2.62	20	
Surr: 1,2-Dichloroethane-d4	11		10.00		108	70	130	0	0	
Surr: 4-Bromofluorobenzene	10		10.00		104	70	130	0	0	
Surr: Dibromofluoromethane	11		10.00		108	70	130	0	0	
Surr: Toluene-d8	9.1		10.00		91.4	70	130	0	0	

Sample ID: 100ng Ics	SampT	npType: LCS TestCode: EPA Method 8260: Volatiles Short List								
Client ID: LCSW	Batch	ID: SL	85557	R	RunNo: 8					
Prep Date:	Analysis Da	ate: 2/ 2	2/2022	S	SeqNo: 3	012148	Units: µg/L			
Analyte	Result	PQL	SPK value	SPK Ref Val	%REC	LowLimit	HighLimit	%RPD	RPDLimit	Qual
Benzene	20	1.0	20.00	0	100	70	130	•		
Surr: 1,2-Dichloroethane-d4	12		10.00		117	70	130			
Surr: 4-Bromofluorobenzene	11		10.00		109	70	130			
Surr: Dibromofluoromethane	11		10.00		112	70	130			
Surr: Toluene-d8	9.4		10.00		94.4	70	130			

Sample ID: mb	b SampType: MBLK TestCode: EPA Method 8260: Volatiles Sho							TestCode: EPA Method 8260: Volatiles Short List							
Client ID: PBW	Batch	ID: SL	85557	F	RunNo: 8										
Prep Date:	Analysis D	ate: 2/	2/2022	S	SeqNo: 3	012149	Units: µg/L								
Analyte	Result	PQL	SPK value	SPK Ref Val	%REC	LowLimit	HighLimit	%RPD	RPDLimit	Qual					
Benzene	ND	1.0													
Surr: 1,2-Dichloroethane-d4	12		10.00		119	70	130								
Surr: 4-Bromofluorobenzene	11		10.00		109	70	130								
Surr: Dibromofluoromethane	11		10.00		114	70	130								
Surr: Toluene-d8	9.5		10.00		94.9	70	130								

Qualifiers:

Value exceeds Maximum Contaminant Level.

D Sample Diluted Due to Matrix

H Holding times for preparation or analysis exceeded

ND Not Detected at the Reporting Limit

PQL Practical Quanitative Limit

S % Recovery outside of range due to dilution or matrix interference

B Analyte detected in the associated Method Blank

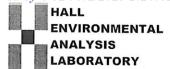
E Estimated value

J Analyte detected below quantitation limits

P Sample pH Not In Range

RL Reporting Limit

Page 10 of 10



Hall Environmental Analysis Laboratory 4901 Hawkins NE Albuquerque. NM 87109 TEL: 505-345-3975 FAX: 505-345-4107

Website: clients.hallenvironmental.com

Sample Log-In Check List

Client Name: ENSOLUM	Work Order Nu	mber: 2201981		RcptNo: 1	
Received By: Tracy Cast Completed By: Tracy Cast Reviewed By:					
Chain of Custody 1. Is Chain of Custody comp 2. How was the sample deliv		Yes 🗹	No 🗌	Not Present	
Log In 3. Was an attempt made to a	cool the samples?	Yes 🗸	No 🗌	NA 🗆	
4. Were all samples received	at a temperature of >0° C to 6.0°C	Yes 🗸	No 🗌	NA 🗆	
5. Sample(s) in proper conta	iner(s)?	Yes 🗹	No 🗌		
6. Sufficient sample volume f7. Are samples (except VOA8. Was preservative added to	and ONG) properly preserved?	Yes ✓ Yes ✓ Yes □	No ☐ No ☐ No ☑	NA □	
9. Received at least 1 vial wit	h headspace <1/4" for AQ VOA?	Yes 🗌	No 🗌	NA ☑	
10. Were any sample contained11. Does paperwork match bo (Note discrepancies on charge)12. Are matrices correctly iden	ttle labels? ain of custody)	Yes ✓ Yes ✓	No 🔽	# of preserved bottles checked for pH: (<2 or >1 Adjusted?	2 unless noted)
13 Is it clear what analyses with the second of the sec	ere requested? e to be met?	Yes 🗹	No 🗆 No 🗆	Offecked by:	n 126/22
Special Handling (if app 15. Was client notified of all d		Yes 🗌	No 🗆	NA 🗸	
Person Notified: By Whom: Regarding: Client Instructions:	Dat Via	e: [Phone Fax	☐ In Person	
16. Additional remarks:					
17. Cooler Information Cooler No Temp °C 1 0.7	Condition Seal Intact Seal No Good Yes	Seal Date	Signed By		

Page 77 of 153 Received by OCD: 3/1/2023 2:24:41 PM **ANALYSIS LABORATORY** HALL ENVIRONMENTAL If necessary, samples submitted to Hall Environmental may be officiontracted to other accredited laboratories. This serves as notice of this possibility. Any sub-contracted data will be clearly notated on the analytical report 4901 Hawkins NE - Albuquerque, NM 87109 Fax 505-345-4107 www.hallenvironmental.com Analysis Request Total Coliform (Present/Absent) (AOV-ima2) 07S8 (AOV) 09S8 NO2, PO4, SO4 NO3' Br, CI, F, Tel. 505-345-3975 RCRA 8 Metals 2MI20728 to 0168 yd 2HA9 EDB (Method 504.1) 8081 Pesticides/8082 PCB's Remarks: PH:8015D(GRO / DRO / MRO) WTBE / TMB's (8021) BTEX / > × (0e) 125/22 143 Time HEAL No. 1/26/22 2201981 900 800 003 400 002 8 700 202 0541226105 ºN □ K-Summers **E** Rush # of Coolers: 0 .0 -0 -1 Preservative -Danie HOCK, Wall, HACH HACE, 10° Cooler Temp(including CF): MAC 3 Yes Monda / Turn-Around Time: Type and # Type Lateral Project Manager: Project Name: 以 Standard 3x YouLVOA 2 YOULUCA 3x Yomelist 3x Yarullan 2x43millon 3xyon Llo SXYONLOA 3× HOULUOF Sampler: Container Received by: Project #: Received by: 25 On Ice: ☐ Level 4 (Full Validation) Suite A Ksilmmersa ensolum com Chain-of-Custody Record Chain-of-Custody Recisions of Client: Ensolution LLC 0, Sample Name MW-3 NW-5 W - MM NW-7 MWIC NW-4 MW-2 3 □ Az Compliance Minking 87410 Relinquished by: Relinquished by: □ Other Matrix 3 3 3 3 3 3 2 14.30 4:4 QA/QC Package: 125/12/12/20 1/2/22 1/37 email or Fax#: 145 15/21/250 □ EDD (Type) 10:40 Time Accreditation: Time: Time: □ Standard □ NELAC Azte Phone #: 25/22 125/22 15/2 15/22 125/22 125/22 35/22 Date Date: Date:



Hall Environmental Analysis Laboratory 4901 Hawkins NE Albuquerque, NM 87109 TEL: 505-345-3975 FAX: 505-345-4107 Website: www.hallenvironmental.com

May 09, 2022

Kyle Summers

ENSOLUM

606 S. Rio Grande Suite A

Aztec, NM 87410

TEL: (903) 821-5603

FAX:

RE: Lateral 2C 15 Sump OrderNo.: 2205142

Dear Kyle Summers:

Hall Environmental Analysis Laboratory received 8 sample(s) on 5/4/2022 for the analyses presented in the following report.

These were analyzed according to EPA procedures or equivalent. To access our accredited tests please go to www.hallenvironmental.com or the state specific web sites. In order to properly interpret your results, it is imperative that you review this report in its entirety. See the sample checklist and/or the Chain of Custody for information regarding the sample receipt temperature and preservation. Data qualifiers or a narrative will be provided if the sample analysis or analytical quality control parameters require a flag. When necessary, data qualifiers are provided on both the sample analysis report and the QC summary report, both sections should be reviewed. All samples are reported, as received, unless otherwise indicated. Lab measurement of analytes considered field parameters that require analysis within 15 minutes of sampling such as pH and residual chlorine are qualified as being analyzed outside of the recommended holding time.

Please don't hesitate to contact HEAL for any additional information or clarifications.

ADHS Cert #AZ0682 -- NMED-DWB Cert #NM9425 -- NMED-Micro Cert #NM0901

Sincerely,

Andy Freeman

Laboratory Manager

andyl

4901 Hawkins NE

Albuquerque, NM 87109

Lab Order: 2205142 Date Reported: 5/9/2022

Hall Environmental Analysis Laboratory, Inc.

CLIENT: ENSOLUM Lab Order: 2205142

Project: Lateral 2C 15 Sump

Lab ID: 2205142-001 Collection Date: 5/3/2022 9:15:00 AM

Client Sample ID: MW-8 Matrix: AQUEOUS

RL Qual Units DF Date Analyzed **Analyses** Result **Batch ID EPA METHOD 8260: VOLATILES SHORT LIST** Analyst: CCM ND Benzene 1.0 µg/L 1 5/5/2022 2:58:00 AM SL8771 Toluene ND 5/5/2022 2:58:00 AM SL8771 1.0 µg/L Ethylbenzene ND 1.0 µg/L 1 5/5/2022 2:58:00 AM SL8771 Xylenes, Total ND 1.5 µg/L 1 5/5/2022 2:58:00 AM SL8771 Surr: 1,2-Dichloroethane-d4 101 70-130 %Rec 1 5/5/2022 2:58:00 AM SL8771 Surr: Dibromofluoromethane 101 70-130 %Rec 1 5/5/2022 2:58:00 AM SL8771 Surr: Toluene-d8 70-130 %Rec 99.2 5/5/2022 2:58:00 AM SL8771

Lab ID: 2205142-002 Collection Date: 5/3/2022 9:45:00 AM

Result

Client Sample ID: MW-7 Matrix: AQUEOUS

Analyses RL Qual Units DF Date Analyzed **EPA METHOD 8260: VOLATILES SHORT LIST** Analyst: CCM Benzene ND 5/5/2022 3:21:00 AM 1.0 µg/L 1 SL8771 Toluene ND 1.0 µg/L 1 5/5/2022 3:21:00 AM SL8771 Ethylbenzene ND 1.0 µg/L 1 5/5/2022 3:21:00 AM SL8771 Xylenes, Total ND 1.5 µg/L 1 5/5/2022 3:21:00 AM SL8771 Surr: 1,2-Dichloroethane-d4 %Rec 103 70-130 1 5/5/2022 3:21:00 AM SL8771 Surr: Dibromofluoromethane 106 70-130 %Rec 5/5/2022 3:21:00 AM SL8771 Surr: Toluene-d8 96.4 70-130 %Rec 5/5/2022 3:21:00 AM SL8771

Lab ID: 2205142-003 Collection Date: 5/3/2022 10:15:00 AM

Client Sample ID: MW-6 Matrix: AQUEOUS

Result **RL Qual Units DF** Date Analyzed **Batch ID Analyses EPA METHOD 8260: VOLATILES SHORT LIST** Analyst: CCM Benzene ND 1.0 5/5/2022 3:44:00 AM SL8771 μg/L 1 Toluene ND 1.0 µg/L 1 5/5/2022 3:44:00 AM SL8771 Ethylbenzene ND 1.0 µg/L 1 5/5/2022 3:44:00 AM SL8771 Xylenes, Total ND 1.5 μg/L 1 5/5/2022 3:44:00 AM SL8771 Surr: 1,2-Dichloroethane-d4 102 70-130 %Rec 1 5/5/2022 3:44:00 AM SL8771 Surr: Dibromofluoromethane 102 70-130 %Rec 1 5/5/2022 3:44:00 AM SL8771 Surr: Toluene-d8 102 70-130 %Rec 5/5/2022 3:44:00 AM SL8771

Refer to the QC Summary report and sample login checklist for flagged QC data and preservation information.

Qualifiers:

- Value exceeds Maximum Contaminant Level
- D Sample Diluted Due to Matrix
- Н Holding times for preparation or analysis exceeded
- Not Detected at the Reporting Limit ND
- % Recovery outside of range due to dilution or matrix interference
- Analyte detected in the associated Method Blank
- E Estimated value
- Analyte detected below quantitation limits
- Sample pH Not In Range
- RL Reporting Limit

Page 1 of 4

Batch ID

Lab Order: **2205142**Date Reported: **5/9/2022**

Hall Environmental Analysis Laboratory, Inc.

CLIENT: ENSOLUM Lab Order: 2205142

Project: Lateral 2C 15 Sump

Lab ID: 2205142-004 **Collection Date:** 5/3/2022 10:50:00 AM

Client Sample ID: MW-2 Matrix: AQUEOUS

RL Qual Units DF Date Analyzed **Analyses** Result **Batch ID EPA METHOD 8260: VOLATILES SHORT LIST** Analyst: CCM ND Benzene 1.0 µg/L 1 5/5/2022 4:07:00 AM SL8771 Toluene ND 5/5/2022 4:07:00 AM SL8771 1.0 µg/L Ethylbenzene ND 1.0 µg/L 1 5/5/2022 4:07:00 AM SL8771 Xylenes, Total ND 1.5 µg/L 1 5/5/2022 4:07:00 AM SL8771 Surr: 1,2-Dichloroethane-d4 70-130 93.8 %Rec 1 5/5/2022 4:07:00 AM SL8771 Surr: Dibromofluoromethane 96.9 70-130 %Rec 1 5/5/2022 4:07:00 AM SL8771 Surr: Toluene-d8 70-130 %Rec 97.8 5/5/2022 4:07:00 AM SL8771

Lab ID: 2205142-005 **Collection Date:** 5/3/2022 11:20:00 AM

Client Sample ID: MW-4 Matrix: AQUEOUS

DF Date Analyzed **Analyses** Result **RL Qual Units Batch ID EPA METHOD 8260: VOLATILES SHORT LIST** Analyst: CCM Benzene ND 5/5/2022 4:29:00 AM 1.0 µg/L 1 SL8771 Toluene ND 1.0 µg/L 1 5/5/2022 4:29:00 AM SL8771 Ethylbenzene ND 1.0 µg/L 1 5/5/2022 4:29:00 AM SL8771 Xylenes, Total ND 1.5 µg/L 1 5/5/2022 4:29:00 AM SL8771 Surr: 1,2-Dichloroethane-d4 %Rec 102 70-130 1 5/5/2022 4:29:00 AM SL8771 Surr: Dibromofluoromethane 100 70-130 %Rec 5/5/2022 4:29:00 AM SL8771 Surr: Toluene-d8 98.8 70-130 %Rec 5/5/2022 4:29:00 AM SL8771

Lab ID: 2205142-006 **Collection Date:** 5/3/2022 11:50:00 AM

Client Sample ID: MW-5 Matrix: AQUEOUS

Result **RL Qual Units DF** Date Analyzed **Batch ID Analyses EPA METHOD 8260: VOLATILES SHORT LIST** Analyst: CCM Benzene 32 2.0 2 5/5/2022 4:52:00 AM SL8771 μg/L Toluene ND 2.0 µg/L 2 5/5/2022 4:52:00 AM SL8771 Ethylbenzene 2.7 2.0 µg/L 2 5/5/2022 4:52:00 AM SL8771 Xylenes, Total 5.8 3.0 μg/L 2 5/5/2022 4:52:00 AM SL8771 2 Surr: 1,2-Dichloroethane-d4 98.6 70-130 %Rec 5/5/2022 4:52:00 AM SL8771 Surr: Dibromofluoromethane 99.2 70-130 %Rec 2 5/5/2022 4:52:00 AM SL8771 Surr: Toluene-d8 98.8 70-130 %Rec 5/5/2022 4:52:00 AM SL8771

Refer to the QC Summary report and sample login checklist for flagged QC data and preservation information.

Qualifiers:

- * Value exceeds Maximum Contaminant Level.
- D Sample Diluted Due to Matrix
- H Holding times for preparation or analysis exceeded
- ND Not Detected at the Reporting Limit
- PQL Practical Quanitative Limit
- S % Recovery outside of range due to dilution or matrix interference
- B Analyte detected in the associated Method Blank
- E Estimated value
- J Analyte detected below quantitation limits
- P Sample pH Not In Range
- RL Reporting Limit

Page 2 of 4

Lab Order: **2205142**Date Reported: **5/9/2022**

Hall Environmental Analysis Laboratory, Inc.

CLIENT: ENSOLUM Lab Order: 2205142

Project: Lateral 2C 15 Sump

Lab ID: 2205142-007 **Collection Date:** 5/3/2022 12:30:00 PM

Client Sample ID: MW-3 Matrix: AQUEOUS

Result RL Qual Units DF Date Analyzed **Analyses Batch ID EPA METHOD 8260: VOLATILES SHORT LIST** Analyst: CCM 72 Benzene 2.0 μg/L 2 5/5/2022 5:15:00 AM SL8771 Toluene ND 2.0 µg/L 5/5/2022 5:15:00 AM SL8771 Ethylbenzene 15 2.0 µg/L 5/5/2022 5:15:00 AM SL8771 Xylenes, Total ND 2 3.0 μg/L 5/5/2022 5:15:00 AM SL8771 102 Surr: 1,2-Dichloroethane-d4 70-130 %Rec 2 5/5/2022 5:15:00 AM SL8771 Surr: Dibromofluoromethane 70-130 102 %Rec 2 5/5/2022 5:15:00 AM SL8771 Surr: Toluene-d8 70-130 %Rec 97.6 5/5/2022 5:15:00 AM SL8771

Lab ID: 2205142-008 **Collection Date:** 5/3/2022 1:00:00 PM

Client Sample ID: MW-9 Matrix: AQUEOUS

Analyses	Result	RL Q	ual Units	DF Date Analyzed	Batch ID
EPA METHOD 8260: VOLATILES SHORT LIST				Ana	alyst: CCM
Benzene	1900	100	μg/L	100 5/5/2022 5:38:00 Al	M SL8771
Toluene	2400	100	μg/L	100 5/5/2022 5:38:00 A	M SL8771
Ethylbenzene	160	100	μg/L	100 5/5/2022 5:38:00 Al	M SL8771
Xylenes, Total	1200	150	μg/L	100 5/5/2022 5:38:00 Al	M SL8771
Surr: 1,2-Dichloroethane-d4	100	70-130	%Rec	100 5/5/2022 5:38:00 Al	M SL8771
Surr: Dibromofluoromethane	98.4	70-130	%Rec	100 5/5/2022 5:38:00 Al	M SL8771
Surr: Toluene-d8	97.8	70-130	%Rec	100 5/5/2022 5:38:00 Al	M SL8771

Refer to the QC Summary report and sample login checklist for flagged QC data and preservation information.

Qualifiers:

- Value exceeds Maximum Contaminant Level.
- D Sample Diluted Due to Matrix
- H Holding times for preparation or analysis exceeded
- ND Not Detected at the Reporting Limit
- PQL Practical Quanitative Limit
- S % Recovery outside of range due to dilution or matrix interference
- B Analyte detected in the associated Method Blank
- E Estimated value
- J Analyte detected below quantitation limits
- P Sample pH Not In Range
- RL Reporting Limit

Page 3 of 4

QC SUMMARY REPORT

Hall Environmental Analysis Laboratory, Inc.

WO#: **2205142**

09-May-22

Client: ENSOLUM

Project: Lateral 2C 15 Sump

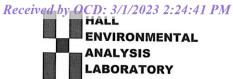
Sample ID: 100ng Ics 2	SampT	ype: LC	TestCode: EPA Method 8260: Volatiles Short List						st	
Client ID: LCSW	Batch	n ID: SL	37719	7719 RunNo: 87719						
Prep Date:	Analysis D	Date: 5/4	1/2022	SeqNo: 3108938 Units: μg/L						
Analyte	Result	PQL	SPK value	SPK Ref Val	%REC	LowLimit	HighLimit	%RPD	RPDLimit	Qual
Benzene	19	1.0	20.00	0	97.4	70	130			
Toluene	19	1.0	20.00	0	97.4	70	130			
Surr: 1,2-Dichloroethane-d4	10		10.00		102	70	130			
Surr: 4-Bromofluorobenzene	10		10.00		102	70	130			
Surr: Dibromofluoromethane	10		10.00		103	70	130			
Surr: Toluene-d8	9.7		10.00		96.8	70	130			

Sample ID: mb 2	SampT	ype: ME	BLK	TestCode: EPA Method 8260: Volatiles Short List						
Client ID: PBW	Batch	n ID: SL	87719	F	RunNo: 87	7719				
Prep Date:	Analysis D	ate: 5/4	4/2022	5	SeqNo: 31	108939	Units: µg/L			
Analyte	Result	PQL	SPK value	SPK Ref Val	%REC	LowLimit	HighLimit	%RPD	RPDLimit	Qual
Benzene	ND	1.0								
Toluene	ND	1.0								
Ethylbenzene	ND	1.0								
Xylenes, Total	ND	1.5								
Surr: 1,2-Dichloroethane-d4	11		10.00		105	70	130			
Surr: 4-Bromofluorobenzene	9.8		10.00		98.2	70	130			
Surr: Dibromofluoromethane	10		10.00		104	70	130			
Surr: Toluene-d8	9.6		10.00		95.8	70	130			

Qualifiers:

- Value exceeds Maximum Contaminant Level.
- D Sample Diluted Due to Matrix
- H Holding times for preparation or analysis exceeded
- ND Not Detected at the Reporting Limit
- PQL Practical Quanitative Limit
- S % Recovery outside of range due to dilution or matrix interference
- B Analyte detected in the associated Method Blank
- E Estimated value
- J Analyte detected below quantitation limits
- P Sample pH Not In Range
- RL Reporting Limit

Page 4 of 4



Hall Environmental Analysis Laboratory 4901 Hawkins NE Albuquerque, NM 87109

TEL: 505-345-3975 FAX: 505-345-4107 Website: www.hallenvironmental.com

Sample Log-In Check List

Client Name: El	NSOLUM	Work Order Number	: 220	5142		RcptNo	p: 1
Received By: T	racy Casarrubias	5/4/2022 7:05:00 AM					
Completed By: T	racy Casarrubias	5/4/2022 8:28:38 AM					
Reviewed By: S	a 5/4/22						
Chain of Custoo	<u>dy</u>						
1. Is Chain of Custo	ody complete?		Yes	~	No 🗌	Not Present	
2. How was the san	nple delivered?		Cou	ier			
Log In 3. Was an attempt of	made to cool the samples?		V		D	🗆	
o. vvas an attempt i	riade to cool the samples?		Yes	V	No 🗌	NA 🗌	
4. Were all samples	received at a temperature	of >0° C to 6.0°C	Yes	✓	No 🗆	NA 🗆	
5. Sample(s) in prop	per container(s)?		Yes	✓	No 🗌		
	volume for indicated test(s		Yes	✓	No 🗌		
	ept VOA and ONG) proper	ly preserved?	Yes	✓	No 🗌		
8. Was preservative	added to bottles?		Yes		No 🗸	NA 🗆	
9. Received at least	1 vial with headspace <1/4	" for AQ VOA?	Yes		No 🗌	NA 🗹	
10. Were any sample	containers received broke	en?	Yes		No 🔽	# of preserved	
11. Does paperwork n (Note discrepancie	natch bottle labels? es on chain of custody)		Yes	✓	No 🗆	bottles checked for pH:	r >12 unless noted)
	ectly identified on Chain of	Custody?	Yes	V	No 🗌	Adjusted?	Tallioo Hotou)
	alyses were requested?		Yes	✓	No 🗌		1.1
 Were all holding ti (If no, notify custor) 	mes able to be met? mer for authorization.)		Yes	✓	No 🗌	Checked by:	JN 174/22
Special Handling	(if applicable)				4		
	d of all discrepancies with	this order?	Yes		No 🗌	NA 🗹	
Person Noti	fied:	Date:					
By Whom:		Via:] eMa	il 🔲	Phone 🗌 Fax	In Person	
Regarding:							
Client Instru							
Additional remark	s:						
17. Cooler Informati	SPECIAL TO THE THE SET WAS A TO SELECT A SECURITY OF THE SECUR	HACEGODINATIONS COMPANIES					
Cooler No T			eal Da	te	Signed By	A. A	
3.7	Good Yes	j					

Received by OCD: 3/1/2023 2:.	4:41 PM				Page 84 of 153
HALL ENVIRONMENTAL ANALYSIS LABORATOR www.hallenvironmental.com 4901 Hawkins NE - Albuquerque, NM 87109 Tel. 505-345-3975 Fax 505-345-4107 Analysis Request	1PH:8015D(GRO \ DRO \ MRO) 3081 Pesticides/8082 PCB's 5DB (Method 504.1) 5CRA 8 Metals 5I, F, Br, NO ₃ , NO ₂ , PO ₄ , SO ₄ 520 (VOA) 5270 (Semi-VOA) 5043 Coliform (Present/Absent) 5043 Coliform (Present/Absent)	B			Date Time PM Tow Leng Date Time Non AFE# N43548 This serves as notice of this possibility. Any sub-contracted data will be clearly notated on the analytical report.
	3TEX / M TBE / TMB's (8021)		XXX	\ \ \ \ \ \ \ \ \ \ \ \ \ \ \ \ \ \ \	Ren his possi
Rush 22-15 Sunt	Summers Ounce of the transport of the t	2012 001	900 900	900 000 000 000	Date Time Sylvent Time Sylvent Time Sylvent Time
nd Time:	ager:	T			Via:
Turn-Around Ti	Project Manager: Sampler: On Ice: # of Coolers: Cooler Tempincluding cry: Container Type and # Type	zx Yonalo		9	Received by: Received by: mtracted to other a
1-0-1 1-0-1	email or Fax#:	5 w MW-8	10.15 W	11:50 E	Date: Time: Relinquished by: Sand Land Received by: Via: Received by: Via: Land Land



Hall Environmental Analysis Laboratory 4901 Hawkins NE Albuquerque, NM 87109 TEL: 505-345-3975 FAX: 505-345-4107 Website: www.hallenvironmental.com

July 29, 2022

Kyle Summers ENSOLUM 606 S. Rio Grande Suite A Aztec, NM 87410

TEL: (903) 821-5603

FAX:

RE: 2C 15 Sump OrderNo.: 2207B46

Dear Kyle Summers:

Hall Environmental Analysis Laboratory received 8 sample(s) on 7/22/2022 for the analyses presented in the following report.

These were analyzed according to EPA procedures or equivalent. To access our accredited tests please go to www.hallenvironmental.com or the state specific web sites. In order to properly interpret your results, it is imperative that you review this report in its entirety. See the sample checklist and/or the Chain of Custody for information regarding the sample receipt temperature and preservation. Data qualifiers or a narrative will be provided if the sample analysis or analytical quality control parameters require a flag. When necessary, data qualifiers are provided on both the sample analysis report and the QC summary report, both sections should be reviewed. All samples are reported, as received, unless otherwise indicated. Lab measurement of analytes considered field parameters that require analysis within 15 minutes of sampling such as pH and residual chlorine are qualified as being analyzed outside of the recommended holding time.

Please don't hesitate to contact HEAL for any additional information or clarifications.

ADHS Cert #AZ0682 -- NMED-DWB Cert #NM9425 -- NMED-Micro Cert #NM0901

Sincerely,

Andy Freeman

Laboratory Manager

Indes

4901 Hawkins NE

Albuquerque, NM 87109

Date Reported: 7/29/2022

Hall Environmental Analysis Laboratory, Inc.

CLIENT: ENSOLUM Client Sample ID: MW-8

 Project:
 2C 15 Sump
 Collection Date: 7/21/2022 8:55:00 AM

 Lab ID:
 2207B46-001
 Matrix: AQUEOUS
 Received Date: 7/22/2022 6:25:00 AM

Analyses	Result	RL Qual Units			DF Date Analyzed			
EPA METHOD 8260: VOLATILES SHORT LIST					Analyst	: JR		
Benzene	ND	1.0	μg/L	1	7/26/2022 5:51:55 PM	S89809		
Toluene	ND	1.0	μg/L	1	7/26/2022 5:51:55 PM	S89809		
Ethylbenzene	ND	1.0	μg/L	1	7/26/2022 5:51:55 PM	S89809		
Xylenes, Total	ND	1.5	μg/L	1	7/26/2022 5:51:55 PM	S89809		
Surr: 1,2-Dichloroethane-d4	117	70-130	%Rec	1	7/26/2022 5:51:55 PM	S89809		
Surr: 4-Bromofluorobenzene	95.7	70-130	%Rec	1	7/26/2022 5:51:55 PM	S89809		
Surr: Dibromofluoromethane	124	70-130	%Rec	1	7/26/2022 5:51:55 PM	S89809		
Surr: Toluene-d8	100	70-130	%Rec	1	7/26/2022 5:51:55 PM	S89809		

Refer to the QC Summary report and sample login checklist for flagged QC data and preservation information.

Qualifiers:

- * Value exceeds Maximum Contaminant Level.
- D Sample Diluted Due to Matrix
- H Holding times for preparation or analysis exceeded
- ND Not Detected at the Reporting Limit
- PQL Practical Quanitative Limit
- S % Recovery outside of range due to dilution or matrix interference
- B Analyte detected in the associated Method Blank
- E Estimated value
- J Analyte detected below quantitation limits
- P Sample pH Not In Range
- RL Reporting Limit

Page 1 of 10

Date Reported: 7/29/2022

Hall Environmental Analysis Laboratory, Inc.

CLIENT: ENSOLUM Client Sample ID: MW-7

 Project:
 2C 15 Sump
 Collection Date: 7/21/2022 9:40:00 AM

 Lab ID:
 2207B46-002
 Matrix: AQUEOUS
 Received Date: 7/22/2022 6:25:00 AM

Analyses	Result	RL Q	ual Units	DF	Date Analyzed	Batch
EPA METHOD 8260: VOLATILES SHORT LIST					Analyst	: JR
Benzene	ND	1.0	μg/L	1	7/26/2022 6:20:46 PM	S89809
Toluene	ND	1.0	μg/L	1	7/26/2022 6:20:46 PM	S89809
Ethylbenzene	ND	1.0	μg/L	1	7/26/2022 6:20:46 PM	S89809
Xylenes, Total	ND	1.5	μg/L	1	7/26/2022 6:20:46 PM	S89809
Surr: 1,2-Dichloroethane-d4	113	70-130	%Rec	1	7/26/2022 6:20:46 PM	S89809
Surr: 4-Bromofluorobenzene	105	70-130	%Rec	1	7/26/2022 6:20:46 PM	S89809
Surr: Dibromofluoromethane	123	70-130	%Rec	1	7/26/2022 6:20:46 PM	S89809
Surr: Toluene-d8	97.9	70-130	%Rec	1	7/26/2022 6:20:46 PM	S89809

Refer to the QC Summary report and sample login checklist for flagged QC data and preservation information.

Qualifiers:

- * Value exceeds Maximum Contaminant Level.
- D Sample Diluted Due to Matrix
- H Holding times for preparation or analysis exceeded
- ND Not Detected at the Reporting Limit
- PQL Practical Quanitative Limit
- S % Recovery outside of range due to dilution or matrix interference
- B Analyte detected in the associated Method Blank
- E Estimated value
- J Analyte detected below quantitation limits
- P Sample pH Not In Range
- RL Reporting Limit

Page 2 of 10

Date Reported: 7/29/2022

Hall Environmental Analysis Laboratory, Inc.

CLIENT: ENSOLUM Client Sample ID: MW-6

 Project:
 2C 15 Sump
 Collection Date: 7/21/2022 10:15:00 AM

 Lab ID:
 2207B46-003
 Matrix: AQUEOUS
 Received Date: 7/22/2022 6:25:00 AM

Analyses	Result	RL Qu	ual Units	DF	Date Analyzed	Batch
EPA METHOD 8260: VOLATILES SHORT LIST					Analyst	: JR
Benzene	ND	1.0	μg/L	1	7/26/2022 6:49:30 PM	S89809
Toluene	ND	1.0	μg/L	1	7/26/2022 6:49:30 PM	S89809
Ethylbenzene	ND	1.0	μg/L	1	7/26/2022 6:49:30 PM	S89809
Xylenes, Total	ND	1.5	μg/L	1	7/26/2022 6:49:30 PM	S89809
Surr: 1,2-Dichloroethane-d4	112	70-130	%Rec	1	7/26/2022 6:49:30 PM	S89809
Surr: 4-Bromofluorobenzene	111	70-130	%Rec	1	7/26/2022 6:49:30 PM	S89809
Surr: Dibromofluoromethane	122	70-130	%Rec	1	7/26/2022 6:49:30 PM	S89809
Surr: Toluene-d8	99.4	70-130	%Rec	1	7/26/2022 6:49:30 PM	S89809

Refer to the QC Summary report and sample login checklist for flagged QC data and preservation information.

Qualifiers:

- * Value exceeds Maximum Contaminant Level.
- D Sample Diluted Due to Matrix
- H Holding times for preparation or analysis exceeded
- ND Not Detected at the Reporting Limit
- PQL Practical Quanitative Limit
- S % Recovery outside of range due to dilution or matrix interference
- B Analyte detected in the associated Method Blank
- E Estimated value
- J Analyte detected below quantitation limits
- P Sample pH Not In Range
- RL Reporting Limit

Page 3 of 10

Date Reported: 7/29/2022

Hall Environmental Analysis Laboratory, Inc.

CLIENT: ENSOLUM Client Sample ID: MW-2

 Project:
 2C 15 Sump
 Collection Date: 7/21/2022 10:45:00 AM

 Lab ID:
 2207B46-004
 Matrix: AQUEOUS
 Received Date: 7/22/2022 6:25:00 AM

Analyses	Result	RL	Qual	Units	DF	Date Analyzed	Batch
EPA METHOD 8260: VOLATILES SHORT LIST						Analyst	: JR
Benzene	ND	1.0		μg/L	1	7/26/2022 7:18:15 PM	S89809
Toluene	ND	1.0		μg/L	1	7/26/2022 7:18:15 PM	S89809
Ethylbenzene	ND	1.0		μg/L	1	7/26/2022 7:18:15 PM	S89809
Xylenes, Total	ND	1.5		μg/L	1	7/26/2022 7:18:15 PM	S89809
Surr: 1,2-Dichloroethane-d4	110	70-130		%Rec	1	7/26/2022 7:18:15 PM	S89809
Surr: 4-Bromofluorobenzene	346	70-130	S	%Rec	1	7/26/2022 7:18:15 PM	S89809
Surr: Dibromofluoromethane	112	70-130		%Rec	1	7/26/2022 7:18:15 PM	S89809
Surr: Toluene-d8	98.9	70-130		%Rec	1	7/26/2022 7:18:15 PM	S89809

Refer to the QC Summary report and sample login checklist for flagged QC data and preservation information.

Qualifiers:

- * Value exceeds Maximum Contaminant Level.
- D Sample Diluted Due to Matrix
- H Holding times for preparation or analysis exceeded
- ND Not Detected at the Reporting Limit
- PQL Practical Quanitative Limit
- S % Recovery outside of range due to dilution or matrix interference
- B Analyte detected in the associated Method Blank
- E Estimated value
- J Analyte detected below quantitation limits
- P Sample pH Not In Range
- RL Reporting Limit

Page 4 of 10

Date Reported: 7/29/2022

Hall Environmental Analysis Laboratory, Inc.

CLIENT: ENSOLUM Client Sample ID: MW-4

 Project:
 2C 15 Sump
 Collection Date: 7/21/2022 11:25:00 AM

 Lab ID:
 2207B46-005
 Matrix: AQUEOUS
 Received Date: 7/22/2022 6:25:00 AM

Analyses	Result	RL	Qual	Units	DF	Date Analyzed	Batch
EPA METHOD 8260: VOLATILES SHORT LIST						Analyst	: JR
Benzene	ND	1.0		μg/L	1	7/26/2022 7:46:56 PM	S89809
Toluene	ND	1.0		μg/L	1	7/26/2022 7:46:56 PM	S89809
Ethylbenzene	ND	1.0		μg/L	1	7/26/2022 7:46:56 PM	S89809
Xylenes, Total	ND	1.5		μg/L	1	7/26/2022 7:46:56 PM	S89809
Surr: 1,2-Dichloroethane-d4	109	70-130		%Rec	1	7/26/2022 7:46:56 PM	S89809
Surr: 4-Bromofluorobenzene	156	70-130	S	%Rec	1	7/26/2022 7:46:56 PM	S89809
Surr: Dibromofluoromethane	111	70-130		%Rec	1	7/26/2022 7:46:56 PM	S89809
Surr: Toluene-d8	102	70-130		%Rec	1	7/26/2022 7:46:56 PM	S89809

Refer to the QC Summary report and sample login checklist for flagged QC data and preservation information.

Qualifiers:

- Value exceeds Maximum Contaminant Level.
- D Sample Diluted Due to Matrix
- H Holding times for preparation or analysis exceeded
- ND Not Detected at the Reporting Limit
- PQL Practical Quanitative Limit
- S % Recovery outside of range due to dilution or matrix interference
- B Analyte detected in the associated Method Blank
- E Estimated value
- J Analyte detected below quantitation limits
- P Sample pH Not In Range
- RL Reporting Limit

Page 5 of 10

Date Reported: 7/29/2022

Hall Environmental Analysis Laboratory, Inc.

CLIENT: ENSOLUM Client Sample ID: MW-5

 Project:
 2C 15 Sump
 Collection Date: 7/21/2022 12:00:00 PM

 Lab ID:
 2207B46-006
 Matrix: AQUEOUS
 Received Date: 7/22/2022 6:25:00 AM

Analyses	Result	RL Qual Units			DF	Batch	
EPA METHOD 8260: VOLATILES SHORT LIST						Analyst	: JR
Benzene	17	4.0	D	μg/L	10	7/26/2022 8:15:38 PM	S89809
Toluene	ND	4.0	D	μg/L	10	7/26/2022 8:15:38 PM	S89809
Ethylbenzene	6.9	4.0	D	μg/L	10	7/26/2022 8:15:38 PM	S89809
Xylenes, Total	14	8.0	D	μg/L	10	7/26/2022 8:15:38 PM	S89809
Surr: 1,2-Dichloroethane-d4	108	70-130	D	%Rec	10	7/26/2022 8:15:38 PM	S89809
Surr: 4-Bromofluorobenzene	131	70-130	SD	%Rec	10	7/26/2022 8:15:38 PM	S89809
Surr: Dibromofluoromethane	115	70-130	D	%Rec	10	7/26/2022 8:15:38 PM	S89809
Surr: Toluene-d8	106	70-130	D	%Rec	10	7/26/2022 8:15:38 PM	S89809

Refer to the QC Summary report and sample login checklist for flagged QC data and preservation information.

Qualifiers:

- * Value exceeds Maximum Contaminant Level.
- D Sample Diluted Due to Matrix
- H Holding times for preparation or analysis exceeded
- ND Not Detected at the Reporting Limit
- PQL Practical Quanitative Limit
- S % Recovery outside of range due to dilution or matrix interference
- B Analyte detected in the associated Method Blank
- E Estimated value
- J Analyte detected below quantitation limits
- P Sample pH Not In Range
- RL Reporting Limit

Page 6 of 10

Date Reported: 7/29/2022

Hall Environmental Analysis Laboratory, Inc.

CLIENT: ENSOLUM Client Sample ID: MW-3

 Project:
 2C 15 Sump
 Collection Date: 7/21/2022 12:45:00 PM

 Lab ID:
 2207B46-007
 Matrix: AQUEOUS
 Received Date: 7/22/2022 6:25:00 AM

Analyses	Result	RL	Qual	Units	DF	Date Analyzed	Batch
EPA METHOD 8260: VOLATILES SHORT LIST						Analyst	: JR
Benzene	47	4.0	D	μg/L	10	7/26/2022 8:44:22 PM	S89809
Toluene	ND	4.0	D	μg/L	10	7/26/2022 8:44:22 PM	S89809
Ethylbenzene	9.9	4.0	D	μg/L	10	7/26/2022 8:44:22 PM	S89809
Xylenes, Total	ND	8.0	D	μg/L	10	7/26/2022 8:44:22 PM	S89809
Surr: 1,2-Dichloroethane-d4	114	70-130	D	%Rec	10	7/26/2022 8:44:22 PM	S89809
Surr: 4-Bromofluorobenzene	194	70-130	SD	%Rec	10	7/26/2022 8:44:22 PM	S89809
Surr: Dibromofluoromethane	121	70-130	D	%Rec	10	7/26/2022 8:44:22 PM	S89809
Surr: Toluene-d8	103	70-130	D	%Rec	10	7/26/2022 8:44:22 PM	S89809

Refer to the QC Summary report and sample login checklist for flagged QC data and preservation information.

Qualifiers:

- * Value exceeds Maximum Contaminant Level.
- D Sample Diluted Due to Matrix
- H Holding times for preparation or analysis exceeded
- D Not Detected at the Reporting Limit
- PQL Practical Quanitative Limit
- S % Recovery outside of range due to dilution or matrix interference
- B Analyte detected in the associated Method Blank
- E Estimated value
- J Analyte detected below quantitation limits
- P Sample pH Not In Range
- RL Reporting Limit

Page 7 of 10

Date Reported: 7/29/2022

Hall Environmental Analysis Laboratory, Inc.

CLIENT: ENSOLUM Client Sample ID: MW-9

 Project:
 2C 15 Sump
 Collection Date: 7/21/2022 1:20:00 PM

 Lab ID:
 2207B46-008
 Matrix: AQUEOUS
 Received Date: 7/22/2022 6:25:00 AM

Analyses	Result	RL (Qual Units	DF	Date Analyzed	Batch
EPA METHOD 8260: VOLATILES SHORT LIST					Analyst	: JR
Benzene	2100	100	μg/L	100	7/27/2022 1:06:38 PM	SL89844
Toluene	2400	100	μg/L	100	7/27/2022 1:06:38 PM	SL89844
Ethylbenzene	150	4.0	μg/L	10	7/26/2022 9:13:05 PM	S89809
Xylenes, Total	1100	15	μg/L	10	7/26/2022 9:13:05 PM	S89809
Surr: 1,2-Dichloroethane-d4	100	70-130	%Rec	10	7/26/2022 9:13:05 PM	S89809
Surr: 4-Bromofluorobenzene	105	70-130	%Rec	10	7/26/2022 9:13:05 PM	S89809
Surr: Dibromofluoromethane	106	70-130	%Rec	10	7/26/2022 9:13:05 PM	S89809
Surr: Toluene-d8	103	70-130	%Rec	10	7/26/2022 9:13:05 PM	S89809

Refer to the QC Summary report and sample login checklist for flagged QC data and preservation information.

Qualifiers:

- * Value exceeds Maximum Contaminant Level.
- D Sample Diluted Due to Matrix
- H Holding times for preparation or analysis exceeded
- ND Not Detected at the Reporting Limit
- PQL Practical Quanitative Limit
- S % Recovery outside of range due to dilution or matrix interference
- B Analyte detected in the associated Method Blank
- E Estimated value
- J Analyte detected below quantitation limits
- P Sample pH Not In Range
- RL Reporting Limit

Page 8 of 10

QC SUMMARY REPORT

Hall Environmental Analysis Laboratory, Inc.

WO#: 2207B46

29-Jul-22

Client: ENSOLUM Project: 2C 15 Sump

Sample ID: 100ng lcs	SampT	SampType: LCS TestCode: EPA Method 8260: Volatiles Short List								
Client ID: LCSW	Batch	ID: S8	9809	RunNo: 89809						
Prep Date:	Analysis D	ate: 7/	26/2022	\$	SeqNo: 3	198040	Units: µg/L			
Analyte	Result	PQL	SPK value	SPK Ref Val	%REC	LowLimit	HighLimit	%RPD	RPDLimit	Qual
Benzene	21	1.0	20.00	0	105	70	130			
Toluene	20	1.0	20.00	0	98.3	70	130			
Surr: 1,2-Dichloroethane-d4	10		10.00		105	70	130			
Surr: 4-Bromofluorobenzene	11		10.00		107	70	130			
Surr: Dibromofluoromethane	12		10.00		117	70	130			
Surr: Toluene-d8	9.9		10.00		99.0	70	130			
Sample ID: mb	SampT	уре: МЕ	BLK	Tes	tCode: El	PA Method	8260: Volatil	es Short I	_ist	
Client ID: PBW	Batch	ID: S8	9809	F	RunNo: 8	9809				
Prep Date:	Analysis D	ate: 7/	26/2022	5	SeqNo: 3	198049	Units: µg/L			

Client ID: PBW	Batch	1D: S8	9809	F	RunNo: 8	9809				
Prep Date:	Analysis D	ate: 7/	26/2022	9	SeqNo: 3	198049	Units: µg/L			
Analyte	Result	PQL	SPK value	SPK Ref Val	%REC	LowLimit	HighLimit	%RPD	RPDLimit	Qual
Benzene	ND	1.0								
Toluene	ND	1.0								
Ethylbenzene	ND	1.0								
Xylenes, Total	ND	1.5								
Surr: 1,2-Dichloroethane-d4	11		10.00		111	70	130			
Surr: 4-Bromofluorobenzene	11		10.00		108	70	130			
Surr: Dibromofluoromethane	12		10.00		121	70	130			
Surr: Toluene-d8	10		10.00		102	70	130			

Sample ID: 100ng lcs4	SampT	ype: LC	S	Tes	tCode: El	PA Method	od 8260: Volatiles Short List				
Client ID: LCSW	Batch	n ID: SL	89844	F	RunNo: 8	9844					
Prep Date:	Analysis D	ate: 7/	27/2022	5	SeqNo: 3	199512	Units: µg/L				
Analyte	Result	PQL	SPK value	SPK Ref Val	%REC	LowLimit	HighLimit	%RPD	RPDLimit	Qual	
Benzene	21	1.0	20.00	0	105	70	130				
Toluene	19	1.0	20.00	0	95.3	70	130				
Surr: 1,2-Dichloroethane-d4	10		10.00		103	70	130				
Surr: 4-Bromofluorobenzene	10		10.00		99.9	70	130				
Surr: Dibromofluoromethane	12		10.00		116	70	130				
Surr: Toluene-d8	9.8		10.00		97.5	70	130				

Sample ID: mb	SampT	уре: МЕ	BLK	Tes	tCode: El	PA Method	lethod 8260: Volatiles Short List								
Client ID: PBW	Batch	ID: SL	89844	F	RunNo: 8	9844									
Prep Date:	Analysis D	ate: 7/	27/2022	S	SeqNo: 3	199514	Units: µg/L								
Analyte	Result	PQL	SPK value	SPK Ref Val	%REC	LowLimit	HighLimit	%RPD	RPDLimit	Qual					
Benzene	ND	1.0													
T .	ND	4.0													

Toluene ND 1.0

Qualifiers:

- Value exceeds Maximum Contaminant Level.
- D Sample Diluted Due to Matrix
- Н Holding times for preparation or analysis exceeded
- Not Detected at the Reporting Limit
- PQL Practical Quanitative Limit
- % Recovery outside of range due to dilution or matrix interference
- Analyte detected in the associated Method Blank
- Estimated value
- Analyte detected below quantitation limits
- Sample pH Not In Range
- RL Reporting Limit

Page 9 of 10

QC SUMMARY REPORT

Hall Environmental Analysis Laboratory, Inc.

WO#: **2207B46 29-Jul-22**

Client: ENSOLUM
Project: 2C 15 Sump

Sample ID: mb	SampType: MBLK			Tes	TestCode: EPA Method 8260: Volatiles Short List							
Client ID: PBW	Batch ID: SL89844			F	RunNo: 8	9844						
Prep Date:	Analysis D	ate: 7/	27/2022	8	SeqNo: 3	199514	Units: µg/L					
Analyte	Result	PQL	SPK value	SPK Ref Val	%REC	LowLimit	HighLimit	%RPD	RPDLimit	Qual		
Surr: 1,2-Dichloroethane-d4	11		10.00		107	70	130					
Surr: 4-Bromofluorobenzene	11		10.00		105	70	130					
Surr: Dibromofluoromethane	12		10.00		117	70	130					
Surr: Toluene-d8	10		10.00		103	70	130					

Qualifiers:

- Value exceeds Maximum Contaminant Level.
- D Sample Diluted Due to Matrix
- H Holding times for preparation or analysis exceeded
- ND Not Detected at the Reporting Limit
- PQL Practical Quanitative Limit
- B Analyte detected in the associated Method Blank
- E Estimated value
- J Analyte detected below quantitation limits
- P Sample pH Not In Range
- RL Reporting Limit

Page 10 of 10



Hall Environmental Analysis Laboratory 4901 Hawkins NE Albuquerque, NM 87109

TEL: 505-345-3975 FAX: 505-345-4107 Website: www.hallenvironmental.com

Sample Log-In Check List

Client Name: EN	ne: ENSOLUM Work Order			7B46			RcptNo	RcptNo: 1				
Received By: Ju	uan Rojas	7/22/2022 6:25:00 A	ΑM		Hear	rang)						
Completed By: S	ean Livingston	7/22/2022 10:36:18	AM		<	/	, crate					
Reviewed By:	17/22/22				رر	~	Not-					
Chain of Custoo	l y											
1. Is Chain of Custo	dy complete?		Yes	✓	No		Not Present					
2. How was the sam	ple delivered?		Cou	<u>rier</u>								
Log In												
Was an attempt n	nade to cool the samples?		Yes	✓	No		NA 🗌					
4. Were all samples	received at a temperature of	of >0° C to 6.0°C	Yes	✓	No		NA 🗆					
5. Sample(s) in prop	er container(s)?		Yes	✓	No							
6. Sufficient sample	volume for indicated test(s)	?	Yes	✓	No							
7. Are samples (exce	pt VOA and ONG) properly	preserved?	Yes	✓	No							
8. Was preservative	added to bottles?		Yes		No	✓	NA 🗌					
9. Received at least	1 vial with headspace <1/4"	for AQ VOA?	Yes	✓	No		NA 🗆					
10. Were any sample	containers received broker	?	Yes		No	V	# of preserved					
11.Does paperwork m (Note discrepancie	natch bottle labels? es on chain of custody)		Yes	✓	No		bottles checked for pH:	>12 unless noted)				
12. Are matrices corre	ctly identified on Chain of C	ustody?	Yes	✓	No		Adjusted?					
13. Is it clear what ana	lyses were requested?		Yes	✓	No							
 Were all holding tir (If no, notify custor) 	mes able to be met? mer for authorization.)		Yes	\checkmark	No		Checked by:	54 7/22te2				
Special Handling	(if applicable)											
	of all discrepancies with the	is order?	Yes		No		NA 🗹					
Person Notif	fied:	Date:	T									
By Whom:		Via:	eMa	ail 🗌 P	hone [] Fax	☐ In Person					
Regarding:												
Client Instru												
16. Additional remark	s:											
17. <u>Cooler Informati</u>	The state of the s											
		al Intact Seal No	Seal Da	ate	Signed	Ву	- Terestanding					
1 1.9	Good						Assessed					

Recei	HALL ENVIRONMENTAL PARAMETERS AND LANGE OF THE PARAMETERS OF THE P	_	37109		- Newstern et 2	24:	41 PM	<u> </u>																	,	19e 97 of	
	S S	3	www.hallenvironmental.com	Eag 505-345-4107	Analysis Request	(1	uəsq∀	//tu				loO lstoT													35/	7	
	IVI	Ŋ	onme	05 xe	is Re	_				∀ O/		OV) 0928 ⊝2) 0728				-		_							+		
		ה ה	lenvir Albi	щ	nalys	₽ ()S ԠO	Ч'	^z ON	,£C	_	CI, F, Br													nta	5	
	HALL		w.hal NF -	975	A							8 AADA	1												4		
	A I		W Kins	345-3			SWIS	S0.				yd sHA9													3 cool	3.	
		_	www.h 4901 Hawkins NF	Tel. 505-345-3975		_	8.00					EDB (We													80	01	
			4901	Tel.		(0						108:H9T 99 1808				٠.	-					_	_		ks:		
						_						BTEX / J	1	×	~	\ \	X	V	×	4		\dashv	+	\dashv	Remarks:		
			Sump				Ý	7	S		(°C) (°C)	HEAL NO.	_	200	003	500		80,	400	\$ 800				i	Date Time S47 R	Date Time	1000
Time:	⊓ Rush		5-5			iger:	3	Jan Ma	J. Mary 12	3 -	Cooler Temp(including CF): 1 . 9-	Preservative Type	Halls.	16C),	H.Cla	Mach	Hach	43012	11, C1,	1/5C/2	,				Via:	Via:	750
Turn-Around	Standard	Project Name:	7	Project #:		Project Manag	٧.	<u>;</u>	Sampler: L	# of Coolers:	Cooler Temp	Container Type and #	-	3x Yould BA	3x4an1 Mag	Sxlandbox	3240mlVDA	3x UDan LV Dr	3xymudo	3xlbmllox					Received by:	Received by:	1
Chain-of-Custody Record	Client: Ensolving LCC		Mailing Address: (-DC S. Protzers Sic) Hell	Aster, NW 87410	Phone #:	email or Fax#:	QA/QC Package:		creditation: Az Compliance NELAC Other	ype)		Date Time Matrix Sample Name	1245 W = 18:55 NW - 8	The west to MM-7	12/22 60 000 15 WW - 6	1/21/2 V < +10:45 MW - 2	21/2- WAII 25 NVW-9	1/2 W 812:00 W.W. 5	2012 WW-3	haps w 12:20 MW-9					/ Styl Styl	Date: Time: Relinquished-by:	



Hall Environmental Analysis Laboratory 4901 Hawkins NE Albuquerque, NM 87109 TEL: 505-345-3975 FAX: 505-345-4107 Website: www.hallenvironmental.com

September 15, 2022

Kyle Summers
ENSOLUM
606 S. Rio Grande Suite A
Aztec, NM 87410
TEL: (903) 821-5603

FAX:

RE: Lateral 2C 15 OrderNo.: 2209152

Dear Kyle Summers:

Hall Environmental Analysis Laboratory received 21 sample(s) on 9/3/2022 for the analyses presented in the following report.

These were analyzed according to EPA procedures or equivalent. To access our accredited tests please go to www.hallenvironmental.com or the state specific web sites. In order to properly interpret your results, it is imperative that you review this report in its entirety. See the sample checklist and/or the Chain of Custody for information regarding the sample receipt temperature and preservation. Data qualifiers or a narrative will be provided if the sample analysis or analytical quality control parameters require a flag. When necessary, data qualifiers are provided on both the sample analysis report and the QC summary report, both sections should be reviewed. All samples are reported, as received, unless otherwise indicated. Lab measurement of analytes considered field parameters that require analysis within 15 minutes of sampling such as pH and residual chlorine are qualified as being analyzed outside of the recommended holding time.

Please don't hesitate to contact HEAL for any additional information or clarifications.

ADHS Cert #AZ0682 -- NMED-DWB Cert #NM9425 -- NMED-Micro Cert #NM0901

Sincerely,

Andy Freeman

Laboratory Manager

andy

4901 Hawkins NE

Albuquerque, NM 87109

Lab Order **2209152**Date Reported: **9/15/2022**

Hall Environmental Analysis Laboratory, Inc.

CLIENT: ENSOLUM Client Sample ID: SB-10/MW-10@5'

 Project:
 Lateral 2C 15
 Collection Date: 8/25/2022 9:45:00 AM

 Lab ID:
 2209152-001
 Matrix: SOIL
 Received Date: 9/3/2022 9:00:00 AM

Analyses	Result	RL	Qual Units	DF	Date Analyzed	Batch
EPA METHOD 300.0: ANIONS					Analyst	:: JTT
Chloride	ND	60	mg/Kg	20	9/12/2022 4:03:35 PM	70100
EPA METHOD 8015M/D: DIESEL RANGE ORG	ANICS				Analyst	: DGH
Diesel Range Organics (DRO)	ND	14	mg/Kg	1	9/7/2022 5:39:27 PM	69987
Motor Oil Range Organics (MRO)	ND	47	mg/Kg	1	9/7/2022 5:39:27 PM	69987
Surr: DNOP	93.3	21-129	%Rec	1	9/7/2022 5:39:27 PM	69987
EPA METHOD 8015D: GASOLINE RANGE					Analyst	: NSB
Gasoline Range Organics (GRO)	ND	5.0	mg/Kg	1	9/7/2022 8:55:37 AM	69975
Surr: BFB	98.1	37.7-212	%Rec	1	9/7/2022 8:55:37 AM	69975
EPA METHOD 8021B: VOLATILES					Analyst	: NSB
Benzene	ND	0.025	mg/Kg	1	9/7/2022 8:55:37 AM	69975
Toluene	ND	0.050	mg/Kg	1	9/7/2022 8:55:37 AM	69975
Ethylbenzene	ND	0.050	mg/Kg	1	9/7/2022 8:55:37 AM	69975
Xylenes, Total	ND	0.099	mg/Kg	1	9/7/2022 8:55:37 AM	69975
Surr: 4-Bromofluorobenzene	92.7	70-130	%Rec	1	9/7/2022 8:55:37 AM	69975

Refer to the QC Summary report and sample login checklist for flagged QC data and preservation information.

Qualifiers:

- Value exceeds Maximum Contaminant Level.
- D Sample Diluted Due to Matrix
- H Holding times for preparation or analysis exceeded
- D Not Detected at the Reporting Limit
- PQL Practical Quanitative Limit
- S % Recovery outside of range due to dilution or matrix interference
- B Analyte detected in the associated Method Blank
- E Estimated value
- J Analyte detected below quantitation limits
- P Sample pH Not In Range
- RL Reporting Limit

Page 1 of 28

CLIENT: ENSOLUM

Lateral 2C 15

2209152-002

Project:

Lab ID:

Analytical Report

Lab Order **2209152**Date Reported: **9/15/2022**

Hall Environmental Analysis Laboratory, Inc.

Client Sample ID: SB-10/MW-10@15'-16'

Collection Date: 8/31/2022 10:50:00 AM **Received Date:** 9/3/2022 9:00:00 AM

Result **RL Oual Units DF** Date Analyzed **Batch Analyses EPA METHOD 300.0: ANIONS** Analyst: JTT Chloride ND 60 mg/Kg 20 9/12/2022 11:27:45 AM 70101 **EPA METHOD 8015D MOD: GASOLINE RANGE** Analyst: BRM Gasoline Range Organics (GRO) ND 4.9 mg/Kg 1 9/9/2022 2:50:04 PM 70015 Surr: BFB 96.1 70-130 %Rec 1 9/9/2022 2:50:04 PM 70015 **EPA METHOD 8015M/D: DIESEL RANGE ORGANICS** Analyst: DGH Diesel Range Organics (DRO) ND 14 mg/Kg 9/9/2022 7:12:58 AM 70021 Motor Oil Range Organics (MRO) ND 48 1 70021 mg/Kg 9/9/2022 7:12:58 AM Surr: DNOP 21-129 %Rec 9/9/2022 7:12:58 AM 70021 111 **EPA METHOD 8260B: VOLATILES SHORT LIST** Analyst: BRM ND 9/9/2022 2:50:04 PM 70015 Benzene 0.024 mg/Kg 1 Toluene ND 0.049 mg/Kg 9/9/2022 2:50:04 PM 70015 Ethylbenzene ND 0.049 mg/Kg 1 9/9/2022 2:50:04 PM 70015 Xylenes, Total ND 0.098 mg/Kg 9/9/2022 2:50:04 PM 70015 Surr: 1,2-Dichloroethane-d4 96.0 70-130 %Rec 9/9/2022 2:50:04 PM 70015 Surr: 4-Bromofluorobenzene 97.2 70-130 %Rec 1 9/9/2022 2:50:04 PM 70015 Surr: Dibromofluoromethane 101 70-130 %Rec 1 9/9/2022 2:50:04 PM 70015 Surr: Toluene-d8 105 70-130 %Rec 9/9/2022 2:50:04 PM 70015

Matrix: SOIL

Refer to the QC Summary report and sample login checklist for flagged QC data and preservation information.

Qualifiers:

- * Value exceeds Maximum Contaminant Level.
- D Sample Diluted Due to Matrix
- H Holding times for preparation or analysis exceeded
- ND Not Detected at the Reporting Limit
- PQL Practical Quanitative Limit
- S % Recovery outside of range due to dilution or matrix interference
- B Analyte detected in the associated Method Blank
- E Estimated value
- J Analyte detected below quantitation limits
- P Sample pH Not In Range
- RL Reporting Limit

Page 2 of 28

Lab Order **2209152**

Hall Environmental Analysis Laboratory, Inc.

Date Reported: 9/15/2022

CLIENT: ENSOLUM Client Sample ID: SB-10/MW-10@22'-23'

 Project:
 Lateral 2C 15
 Collection Date: 8/31/2022 10:55:00 AM

 Lab ID:
 2209152-003
 Matrix: SOIL
 Received Date: 9/3/2022 9:00:00 AM

Analyses	Result	RL	Qual Units	DF	Date Analyzed	Batch
EPA METHOD 300.0: ANIONS					Analyst	: JTT
Chloride	ND	60	mg/Kg	20	9/12/2022 11:40:09 AM	70101
EPA METHOD 8015D MOD: GASOLINE RANGE	į				Analyst	BRM
Gasoline Range Organics (GRO)	ND	4.7	mg/Kg	1	9/9/2022 3:17:11 PM	70015
Surr: BFB	101	70-130	%Rec	1	9/9/2022 3:17:11 PM	70015
EPA METHOD 8015M/D: DIESEL RANGE ORGA	ANICS				Analyst	: DGH
Diesel Range Organics (DRO)	ND	13	mg/Kg	1	9/9/2022 7:23:45 AM	70021
Motor Oil Range Organics (MRO)	ND	42	mg/Kg	1	9/9/2022 7:23:45 AM	70021
Surr: DNOP	98.7	21-129	%Rec	1	9/9/2022 7:23:45 AM	70021
EPA METHOD 8260B: VOLATILES SHORT LIST	Γ				Analyst	BRM
Benzene	ND	0.024	mg/Kg	1	9/9/2022 3:17:11 PM	70015
Toluene	ND	0.047	mg/Kg	1	9/9/2022 3:17:11 PM	70015
Ethylbenzene	ND	0.047	mg/Kg	1	9/9/2022 3:17:11 PM	70015
Xylenes, Total	ND	0.095	mg/Kg	1	9/9/2022 3:17:11 PM	70015
Surr: 1,2-Dichloroethane-d4	100	70-130	%Rec	1	9/9/2022 3:17:11 PM	70015
Surr: 4-Bromofluorobenzene	101	70-130	%Rec	1	9/9/2022 3:17:11 PM	70015
Surr: Dibromofluoromethane	104	70-130	%Rec	1	9/9/2022 3:17:11 PM	70015
Surr: Toluene-d8	103	70-130	%Rec	1	9/9/2022 3:17:11 PM	70015

Refer to the QC Summary report and sample login checklist for flagged QC data and preservation information.

Qualifiers:

- * Value exceeds Maximum Contaminant Level.
- D Sample Diluted Due to Matrix
- H Holding times for preparation or analysis exceeded
- D Not Detected at the Reporting Limit
- PQL Practical Quanitative Limit
- S % Recovery outside of range due to dilution or matrix interference
- B Analyte detected in the associated Method Blank
- E Estimated value
- J Analyte detected below quantitation limits
- P Sample pH Not In Range
- RL Reporting Limit

Page 3 of 28

CLIENT: ENSOLUM

Analytical Report

Lab Order **2209152**Date Reported: **9/15/2022**

Hall Environmental Analysis Laboratory, Inc.

Client Sample ID: SB-11/MW-11@5'

 Project:
 Lateral 2C 15
 Collection Date: 8/25/2022 10:40:00 AM

 Lab ID:
 2209152-004
 Matrix: SOIL
 Received Date: 9/3/2022 9:00:00 AM

Analyses	Result	RL	Qual Units	DF	Date Analyzed	Batch
EPA METHOD 300.0: ANIONS					Analyst	: JTT
Chloride	ND	60	mg/Kg	20	9/12/2022 11:52:34 AM	70101
EPA METHOD 8015M/D: DIESEL RANGE ORG	SANICS				Analyst	DGH
Diesel Range Organics (DRO)	ND	14	mg/Kg	1	9/7/2022 5:50:07 PM	69987
Motor Oil Range Organics (MRO)	ND	47	mg/Kg	1	9/7/2022 5:50:07 PM	69987
Surr: DNOP	91.9	21-129	%Rec	1	9/7/2022 5:50:07 PM	69987
EPA METHOD 8015D: GASOLINE RANGE					Analyst	NSB
Gasoline Range Organics (GRO)	ND	4.7	mg/Kg	1	9/7/2022 10:06:09 AM	69975
Surr: BFB	98.7	37.7-212	%Rec	1	9/7/2022 10:06:09 AM	69975
EPA METHOD 8021B: VOLATILES					Analyst	NSB
Benzene	ND	0.024	mg/Kg	1	9/7/2022 10:06:09 AM	69975
Toluene	ND	0.047	mg/Kg	1	9/7/2022 10:06:09 AM	69975
Ethylbenzene	ND	0.047	mg/Kg	1	9/7/2022 10:06:09 AM	69975
Xylenes, Total	ND	0.094	mg/Kg	1	9/7/2022 10:06:09 AM	69975
Surr: 4-Bromofluorobenzene	94.5	70-130	%Rec	1	9/7/2022 10:06:09 AM	69975

Refer to the QC Summary report and sample login checklist for flagged QC data and preservation information.

Qualifiers:

- Value exceeds Maximum Contaminant Level.
- D Sample Diluted Due to Matrix
- H Holding times for preparation or analysis exceeded
- D Not Detected at the Reporting Limit
- PQL Practical Quanitative Limit
- S % Recovery outside of range due to dilution or matrix interference
- B Analyte detected in the associated Method Blank
- E Estimated value
- J Analyte detected below quantitation limits
- P Sample pH Not In Range
- RL Reporting Limit

Page 4 of 28

Analytical Report Lab Order 2209152

Date Reported: 9/15/2022

Hall Environmental Analysis Laboratory, Inc.

CLIENT: ENSOLUM **Project:** Lateral 2C 15

2209152-005

Lab ID:

Client Sample ID: SB-11/MW-11@20'-22'
Collection Date: 8/31/2022 1:25:00 PM
Received Date: 9/3/2022 9:00:00 AM

Analyses	Result	RL	Qual Units	DF	Date Analyzed	Batch
EPA METHOD 300.0: ANIONS					Analyst	JTT
Chloride	ND	60	mg/Kg	20	9/12/2022 12:04:59 PM	70101
EPA METHOD 8015D MOD: GASOLINE RANGE					Analyst	BRM
Gasoline Range Organics (GRO)	ND	4.9	mg/Kg	1	9/9/2022 3:44:16 PM	70015
Surr: BFB	98.1	70-130	%Rec	1	9/9/2022 3:44:16 PM	70015
EPA METHOD 8015M/D: DIESEL RANGE ORGA	NICS				Analyst	DGH
Diesel Range Organics (DRO)	ND	15	mg/Kg	1	9/9/2022 7:34:32 AM	70021
Motor Oil Range Organics (MRO)	ND	49	mg/Kg	1	9/9/2022 7:34:32 AM	70021
Surr: DNOP	95.7	21-129	%Rec	1	9/9/2022 7:34:32 AM	70021
EPA METHOD 8260B: VOLATILES SHORT LIST					Analyst	BRM
Benzene	ND	0.024	mg/Kg	1	9/9/2022 3:44:16 PM	70015
Toluene	ND	0.049	mg/Kg	1	9/9/2022 3:44:16 PM	70015
Ethylbenzene	ND	0.049	mg/Kg	1	9/9/2022 3:44:16 PM	70015
Xylenes, Total	ND	0.098	mg/Kg	1	9/9/2022 3:44:16 PM	70015
Surr: 1,2-Dichloroethane-d4	97.1	70-130	%Rec	1	9/9/2022 3:44:16 PM	70015
Surr: 4-Bromofluorobenzene	97.2	70-130	%Rec	1	9/9/2022 3:44:16 PM	70015
Surr: Dibromofluoromethane	96.3	70-130	%Rec	1	9/9/2022 3:44:16 PM	70015
Surr: Toluene-d8	101	70-130	%Rec	1	9/9/2022 3:44:16 PM	70015

Matrix: SOIL

Refer to the QC Summary report and sample login checklist for flagged QC data and preservation information.

Qualifiers:

- Value exceeds Maximum Contaminant Level.
- D Sample Diluted Due to Matrix
- H Holding times for preparation or analysis exceeded
- ND Not Detected at the Reporting Limit
- PQL Practical Quanitative Limit
- S % Recovery outside of range due to dilution or matrix interference
- B Analyte detected in the associated Method Blank
- E Estimated value
- J Analyte detected below quantitation limits
- P Sample pH Not In Range
- RL Reporting Limit

Page 5 of 28

CLIENT: ENSOLUM

Analytical Report

Lab Order **2209152**Date Reported: **9/15/2022**

Hall Environmental Analysis Laboratory, Inc.

Client Sample ID: SB-11/MW-11@24'-25'

 Project:
 Lateral 2C 15
 Collection Date: 8/31/2022 1:30:00 PM

 Lab ID:
 2209152-006
 Matrix: SOIL
 Received Date: 9/3/2022 9:00:00 AM

Analyses	Result	RL	Qual Units	DF	Date Analyzed	Batch
EPA METHOD 300.0: ANIONS					Analyst	JTT
Chloride	ND	60	mg/Kg	20	9/12/2022 12:17:23 PM	70101
EPA METHOD 8015D MOD: GASOLINE RANGE					Analyst	BRM
Gasoline Range Organics (GRO)	ND	4.7	mg/Kg	1	9/9/2022 4:11:18 PM	70015
Surr: BFB	98.9	70-130	%Rec	1	9/9/2022 4:11:18 PM	70015
EPA METHOD 8015M/D: DIESEL RANGE ORGAI	NICS				Analyst	DGH
Diesel Range Organics (DRO)	ND	14	mg/Kg	1	9/9/2022 7:55:53 AM	70021
Motor Oil Range Organics (MRO)	ND	48	mg/Kg	1	9/9/2022 7:55:53 AM	70021
Surr: DNOP	97.2	21-129	%Rec	1	9/9/2022 7:55:53 AM	70021
EPA METHOD 8260B: VOLATILES SHORT LIST					Analyst	BRM
Benzene	ND	0.023	mg/Kg	1	9/9/2022 4:11:18 PM	70015
Toluene	ND	0.047	mg/Kg	1	9/9/2022 4:11:18 PM	70015
Ethylbenzene	ND	0.047	mg/Kg	1	9/9/2022 4:11:18 PM	70015
Xylenes, Total	ND	0.094	mg/Kg	1	9/9/2022 4:11:18 PM	70015
Surr: 1,2-Dichloroethane-d4	96.6	70-130	%Rec	1	9/9/2022 4:11:18 PM	70015
Surr: 4-Bromofluorobenzene	98.1	70-130	%Rec	1	9/9/2022 4:11:18 PM	70015
Surr: Dibromofluoromethane	98.5	70-130	%Rec	1	9/9/2022 4:11:18 PM	70015
Surr: Toluene-d8	103	70-130	%Rec	1	9/9/2022 4:11:18 PM	70015

Refer to the QC Summary report and sample login checklist for flagged QC data and preservation information.

Qualifiers:

- * Value exceeds Maximum Contaminant Level.
- D Sample Diluted Due to Matrix
- H Holding times for preparation or analysis exceeded
- ND Not Detected at the Reporting Limit
- PQL Practical Quanitative Limit
- S % Recovery outside of range due to dilution or matrix interference
- B Analyte detected in the associated Method Blank
- E Estimated value
- J Analyte detected below quantitation limits
- P Sample pH Not In Range
- RL Reporting Limit

Page 6 of 28

Project: Lateral 2C 15

Analytical Report

Collection Date: 8/25/2022 1:00:00 PM

Lab Order **2209152**Date Reported: **9/15/2022**

Hall Environmental Analysis Laboratory, Inc.

CLIENT: ENSOLUM Client Sample ID: SB-12/MW-12@5'

Lab ID: 2209152-007 **Matrix:** SOIL **Received Date:** 9/3/2022 9:00:00 AM

Analyses	Result	RL	Qual Units	DF	Date Analyzed	Batch
EPA METHOD 300.0: ANIONS					Analyst	: JTT
Chloride	76	60	mg/Kg	20	9/12/2022 12:54:36 PM	70101
EPA METHOD 8015M/D: DIESEL RANGE ORG	SANICS				Analyst	DGH
Diesel Range Organics (DRO)	ND	15	mg/Kg	1	9/7/2022 6:00:50 PM	69987
Motor Oil Range Organics (MRO)	ND	49	mg/Kg	1	9/7/2022 6:00:50 PM	69987
Surr: DNOP	102	21-129	%Rec	1	9/7/2022 6:00:50 PM	69987
EPA METHOD 8015D: GASOLINE RANGE					Analyst	NSB
Gasoline Range Organics (GRO)	ND	5.0	mg/Kg	1	9/7/2022 11:16:25 AM	69975
Surr: BFB	96.3	37.7-212	%Rec	1	9/7/2022 11:16:25 AM	69975
EPA METHOD 8021B: VOLATILES					Analyst	NSB
Benzene	ND	0.025	mg/Kg	1	9/7/2022 11:16:25 AM	69975
Toluene	ND	0.050	mg/Kg	1	9/7/2022 11:16:25 AM	69975
Ethylbenzene	ND	0.050	mg/Kg	1	9/7/2022 11:16:25 AM	69975
Xylenes, Total	ND	0.099	mg/Kg	1	9/7/2022 11:16:25 AM	69975
Surr: 4-Bromofluorobenzene	94.4	70-130	%Rec	1	9/7/2022 11:16:25 AM	69975

Refer to the QC Summary report and sample login checklist for flagged QC data and preservation information.

Qualifiers:

- * Value exceeds Maximum Contaminant Level.
- D Sample Diluted Due to Matrix
- H Holding times for preparation or analysis exceeded
- ND Not Detected at the Reporting Limit
- PQL Practical Quanitative Limit
- S % Recovery outside of range due to dilution or matrix interference
- B Analyte detected in the associated Method Blank
- E Estimated value
- J Analyte detected below quantitation limits
- P Sample pH Not In Range
- RL Reporting Limit

Page 7 of 28

Lab Order **2209152**Date Reported: **9/15/2022**

Hall Environmental Analysis Laboratory, Inc.

CLIENT: ENSOLUM Client Sample ID: SB-12/MW-12@23'-25'

 Project:
 Lateral 2C 15
 Collection Date: 8/31/2022 3:45:00 PM

 Lab ID:
 2209152-008
 Matrix: SOIL
 Received Date: 9/3/2022 9:00:00 AM

Analyses	Result	RL	Qual Units	DF	Date Analyzed	Batch
EPA METHOD 300.0: ANIONS					Analyst	: JTT
Chloride	ND	60	mg/Kg	20	9/12/2022 1:31:50 PM	70101
EPA METHOD 8015D MOD: GASOLINE RANGE					Analyst	BRM
Gasoline Range Organics (GRO)	ND	4.8	mg/Kg	1	9/9/2022 4:38:20 PM	70015
Surr: BFB	101	70-130	%Rec	1	9/9/2022 4:38:20 PM	70015
EPA METHOD 8015M/D: DIESEL RANGE ORGA	NICS				Analyst	DGH
Diesel Range Organics (DRO)	ND	14	mg/Kg	1	9/9/2022 8:06:38 AM	70021
Motor Oil Range Organics (MRO)	ND	48	mg/Kg	1	9/9/2022 8:06:38 AM	70021
Surr: DNOP	95.4	21-129	%Rec	1	9/9/2022 8:06:38 AM	70021
EPA METHOD 8260B: VOLATILES SHORT LIST					Analyst	BRM
Benzene	ND	0.024	mg/Kg	1	9/9/2022 4:38:20 PM	70015
Toluene	ND	0.048	mg/Kg	1	9/9/2022 4:38:20 PM	70015
Ethylbenzene	ND	0.048	mg/Kg	1	9/9/2022 4:38:20 PM	70015
Xylenes, Total	ND	0.097	mg/Kg	1	9/9/2022 4:38:20 PM	70015
Surr: 1,2-Dichloroethane-d4	98.8	70-130	%Rec	1	9/9/2022 4:38:20 PM	70015
Surr: 4-Bromofluorobenzene	99.5	70-130	%Rec	1	9/9/2022 4:38:20 PM	70015
Surr: Dibromofluoromethane	99.5	70-130	%Rec	1	9/9/2022 4:38:20 PM	70015
Surr: Toluene-d8	110	70-130	%Rec	1	9/9/2022 4:38:20 PM	70015

Refer to the QC Summary report and sample login checklist for flagged QC data and preservation information.

Qualifiers:

- * Value exceeds Maximum Contaminant Level.
- D Sample Diluted Due to Matrix
- H Holding times for preparation or analysis exceeded
- ND Not Detected at the Reporting Limit
- PQL Practical Quanitative Limit
- S % Recovery outside of range due to dilution or matrix interference
- B Analyte detected in the associated Method Blank
- E Estimated value
- J Analyte detected below quantitation limits
- P Sample pH Not In Range
- RL Reporting Limit

Page 8 of 28

Analytical Report Lab Order 2209152

Date Reported: 9/15/2022

Hall Environmental Analysis Laboratory, Inc.

CLIENT: ENSOLUM

Client Sample ID: SB-12/MW-12@25'-27'

Project: Lateral 2C 15

Collection Date: 8/31/2022 3:50:00 PM

Lab ID: 2209152-009 **Matrix:** SOIL **Received Date:** 9/3/2022 9:00:00 AM

Analyses	Result	RL	Qual Units	DF	Date Analyzed	Batch
EPA METHOD 300.0: ANIONS					Analyst	: JTT
Chloride	ND	60	mg/Kg	20	9/12/2022 1:44:14 PM	70101
EPA METHOD 8015D MOD: GASOLINE RANGE	<u> </u>				Analyst	BRM
Gasoline Range Organics (GRO)	ND	4.9	mg/Kg	1	9/9/2022 5:05:23 PM	70015
Surr: BFB	97.1	70-130	%Rec	1	9/9/2022 5:05:23 PM	70015
EPA METHOD 8015M/D: DIESEL RANGE ORGA	ANICS				Analyst	DGH
Diesel Range Organics (DRO)	ND	14	mg/Kg	1	9/9/2022 8:17:20 AM	70021
Motor Oil Range Organics (MRO)	ND	46	mg/Kg	1	9/9/2022 8:17:20 AM	70021
Surr: DNOP	97.2	21-129	%Rec	1	9/9/2022 8:17:20 AM	70021
EPA METHOD 8260B: VOLATILES SHORT LIST	Г				Analyst	BRM
Benzene	ND	0.024	mg/Kg	1	9/9/2022 5:05:23 PM	70015
Toluene	ND	0.049	mg/Kg	1	9/9/2022 5:05:23 PM	70015
Ethylbenzene	ND	0.049	mg/Kg	1	9/9/2022 5:05:23 PM	70015
Xylenes, Total	ND	0.097	mg/Kg	1	9/9/2022 5:05:23 PM	70015
Surr: 1,2-Dichloroethane-d4	99.9	70-130	%Rec	1	9/9/2022 5:05:23 PM	70015
Surr: 4-Bromofluorobenzene	96.3	70-130	%Rec	1	9/9/2022 5:05:23 PM	70015
Surr: Dibromofluoromethane	103	70-130	%Rec	1	9/9/2022 5:05:23 PM	70015
Surr: Toluene-d8	102	70-130	%Rec	1	9/9/2022 5:05:23 PM	70015

Refer to the QC Summary report and sample login checklist for flagged QC data and preservation information.

Qualifiers:

- Value exceeds Maximum Contaminant Level.
- D Sample Diluted Due to Matrix
- H Holding times for preparation or analysis exceeded
- ND Not Detected at the Reporting Limit
- PQL Practical Quanitative Limit
- S % Recovery outside of range due to dilution or matrix interference
- B Analyte detected in the associated Method Blank
- E Estimated value
- J Analyte detected below quantitation limits
- P Sample pH Not In Range
- RL Reporting Limit

Page 9 of 28

Lab Order **2209152**Date Reported: **9/15/2022**

Hall Environmental Analysis Laboratory, Inc.

CLIENT: ENSOLUM Client Sample ID: SB-12/MW-12@29'-30'

 Project:
 Lateral 2C 15
 Collection Date: 8/31/2022 3:55:00 PM

 Lab ID:
 2209152-010
 Matrix: SOIL
 Received Date: 9/3/2022 9:00:00 AM

Analyses	Result	RL	Qual Units	DF	Date Analyzed	Batch
EPA METHOD 300.0: ANIONS Analyst					: JTT	
Chloride	ND	60	mg/Kg	20	9/12/2022 1:56:38 PM	70101
EPA METHOD 8015D MOD: GASOLINE RANG				Analyst	BRM	
Gasoline Range Organics (GRO)	ND	4.9	mg/Kg	1	9/9/2022 5:32:25 PM	70015
Surr: BFB	99.5	70-130	%Rec	1	9/9/2022 5:32:25 PM	70015
EPA METHOD 8015M/D: DIESEL RANGE ORGANICS					Analyst	DGH
Diesel Range Organics (DRO)	ND	13	mg/Kg	1	9/9/2022 8:28:04 AM	70021
Motor Oil Range Organics (MRO)	ND	44	mg/Kg	1	9/9/2022 8:28:04 AM	70021
Surr: DNOP	98.6	21-129	%Rec	1	9/9/2022 8:28:04 AM	70021
EPA METHOD 8260B: VOLATILES SHORT LIST					Analyst	BRM
Benzene	ND	0.025	mg/Kg	1	9/9/2022 5:32:25 PM	70015
Toluene	ND	0.049	mg/Kg	1	9/9/2022 5:32:25 PM	70015
Ethylbenzene	ND	0.049	mg/Kg	1	9/9/2022 5:32:25 PM	70015
Xylenes, Total	ND	0.098	mg/Kg	1	9/9/2022 5:32:25 PM	70015
Surr: 1,2-Dichloroethane-d4	98.7	70-130	%Rec	1	9/9/2022 5:32:25 PM	70015
Surr: 4-Bromofluorobenzene	96.3	70-130	%Rec	1	9/9/2022 5:32:25 PM	70015
Surr: Dibromofluoromethane	97.0	70-130	%Rec	1	9/9/2022 5:32:25 PM	70015
Surr: Toluene-d8	105	70-130	%Rec	1	9/9/2022 5:32:25 PM	70015

Refer to the QC Summary report and sample login checklist for flagged QC data and preservation information.

Qualifiers:

- Value exceeds Maximum Contaminant Level.
- D Sample Diluted Due to Matrix
- H Holding times for preparation or analysis exceeded
- ND Not Detected at the Reporting Limit
- PQL Practical Quantitative Limit
- S % Recovery outside of range due to dilution or matrix interference
- B Analyte detected in the associated Method Blank
- E Estimated value
- J Analyte detected below quantitation limits
- P Sample pH Not In Range
- RL Reporting Limit

Page 10 of 28

Date Reported: 9/15/2022

Hall Environmental Analysis Laboratory, Inc.

CLIENT: ENSOLUM

Client Sample ID: SB-13/MW-13@5'

Project: Lateral 2C 15

Collection Date: 8/25/2022 2:05:00 PM

Lab ID: 2209152-011 **Matrix:** SOIL **Received Date:** 9/3/2022 9:00:00 AM

Analyses	Result	RL	Qual Units	DF	Date Analyzed	Batch
EPA METHOD 300.0: ANIONS					Analyst	: JTT
Chloride	61	60	mg/Kg	20	9/12/2022 2:09:03 PM	70101
EPA METHOD 8015M/D: DIESEL RANGE ORG	ANICS				Analyst	DGH
Diesel Range Organics (DRO)	ND	14	mg/Kg	1	9/7/2022 6:12:21 PM	69987
Motor Oil Range Organics (MRO)	ND	48	mg/Kg	1	9/7/2022 6:12:21 PM	69987
Surr: DNOP	95.1	21-129	%Rec	1	9/7/2022 6:12:21 PM	69987
EPA METHOD 8015D: GASOLINE RANGE					Analyst	: NSB
Gasoline Range Organics (GRO)	ND	4.9	mg/Kg	1	9/7/2022 11:39:53 AM	69975
Surr: BFB	99.7	37.7-212	%Rec	1	9/7/2022 11:39:53 AM	69975
EPA METHOD 8021B: VOLATILES					Analyst	: NSB
Benzene	ND	0.025	mg/Kg	1	9/7/2022 11:39:53 AM	69975
Toluene	ND	0.049	mg/Kg	1	9/7/2022 11:39:53 AM	69975
Ethylbenzene	ND	0.049	mg/Kg	1	9/7/2022 11:39:53 AM	69975
Xylenes, Total	ND	0.098	mg/Kg	1	9/7/2022 11:39:53 AM	69975
Surr: 4-Bromofluorobenzene	93.8	70-130	%Rec	1	9/7/2022 11:39:53 AM	69975

Refer to the QC Summary report and sample login checklist for flagged QC data and preservation information.

Qualifiers:

- * Value exceeds Maximum Contaminant Level.
- D Sample Diluted Due to Matrix
- H Holding times for preparation or analysis exceeded
- ND Not Detected at the Reporting Limit
- PQL Practical Quanitative Limit
- S % Recovery outside of range due to dilution or matrix interference
- B Analyte detected in the associated Method Blank
- E Estimated value
- J Analyte detected below quantitation limits
- P Sample pH Not In Range
- RL Reporting Limit

Page 11 of 28

Analytical Report

Collection Date: 9/1/2022 10:30:00 AM

Lab Order 2209152

Hall Environmental Analysis Laboratory, Inc.

Date Reported: 9/15/2022

CLIENT: ENSOLUM Client Sample ID: SB-13/MW-13@22'-23'

Project: Lateral 2C 15 2209152-012 Received Date: 9/3/2022 9:00:00 AM Lab ID: Matrix: SOIL

Analyses	Result	RL	Qual Units	DF	Date Analyzed	Batch
EPA METHOD 300.0: ANIONS					Analyst	: JTT
Chloride	ND	60	mg/Kg	20	9/12/2022 2:21:28 PM	70101
EPA METHOD 8015D MOD: GASOLINE RANGI					Analyst	BRM
Gasoline Range Organics (GRO)	ND	4.7	mg/Kg	1	9/9/2022 5:59:27 PM	70015
Surr: BFB	99.7	70-130	%Rec	1	9/9/2022 5:59:27 PM	70015
EPA METHOD 8015M/D: DIESEL RANGE ORG	ANICS				Analyst	: DGH
Diesel Range Organics (DRO)	ND	14	mg/Kg	1	9/9/2022 8:38:44 AM	70021
Motor Oil Range Organics (MRO)	ND	47	mg/Kg	1	9/9/2022 8:38:44 AM	70021
Surr: DNOP	95.7	21-129	%Rec	1	9/9/2022 8:38:44 AM	70021
EPA METHOD 8260B: VOLATILES SHORT LIS	Т				Analyst	: BRM
Benzene	ND	0.023	mg/Kg	1	9/9/2022 5:59:27 PM	70015
Toluene	ND	0.047	mg/Kg	1	9/9/2022 5:59:27 PM	70015
Ethylbenzene	ND	0.047	mg/Kg	1	9/9/2022 5:59:27 PM	70015
Xylenes, Total	ND	0.094	mg/Kg	1	9/9/2022 5:59:27 PM	70015
Surr: 1,2-Dichloroethane-d4	101	70-130	%Rec	1	9/9/2022 5:59:27 PM	70015
Surr: 4-Bromofluorobenzene	97.3	70-130	%Rec	1	9/9/2022 5:59:27 PM	70015
Surr: Dibromofluoromethane	98.4	70-130	%Rec	1	9/9/2022 5:59:27 PM	70015
Surr: Toluene-d8	107	70-130	%Rec	1	9/9/2022 5:59:27 PM	70015

Refer to the QC Summary report and sample login checklist for flagged QC data and preservation information.

Qualifiers:

- Value exceeds Maximum Contaminant Level.
- D Sample Diluted Due to Matrix
- Н Holding times for preparation or analysis exceeded
- ND Not Detected at the Reporting Limit
- PQL Practical Quanitative Limit
- % Recovery outside of range due to dilution or matrix interference
- Analyte detected in the associated Method Blank
- Е Estimated value
- Analyte detected below quantitation limits
- Sample pH Not In Range
- Reporting Limit

Page 12 of 28

Date Reported: 9/15/2022

Hall Environmental Analysis Laboratory, Inc.

CLIENT: ENSOLUM
Client Sample ID: SB-13/MW-13@25'-27'
Project: Lateral 2C 15
Collection Date: 9/1/2022 10:35:00 AM

Lab ID: 2209152-013 **Matrix:** SOIL **Received Date:** 9/3/2022 9:00:00 AM

Analyses	Result	RL	Qual Units	DF	Date Analyzed	Batch
EPA METHOD 300.0: ANIONS					Analyst	: JTT
Chloride	ND	60	mg/Kg	20	9/12/2022 2:33:52 PM	70101
EPA METHOD 8015D MOD: GASOLINE RANGE	E				Analyst	BRM
Gasoline Range Organics (GRO)	540	24	mg/Kg	5	9/9/2022 6:26:28 PM	70015
Surr: BFB	102	70-130	%Rec	5	9/9/2022 6:26:28 PM	70015
EPA METHOD 8015M/D: DIESEL RANGE ORGA	ANICS				Analyst	: DGH
Diesel Range Organics (DRO)	ND	13	mg/Kg	1	9/9/2022 8:49:26 AM	70021
Motor Oil Range Organics (MRO)	ND	44	mg/Kg	1	9/9/2022 8:49:26 AM	70021
Surr: DNOP	99.2	21-129	%Rec	1	9/9/2022 8:49:26 AM	70021
EPA METHOD 8260B: VOLATILES SHORT LIS	Т				Analyst	: BRM
Benzene	ND	0.12	mg/Kg	5	9/9/2022 6:26:28 PM	70015
Toluene	0.37	0.24	mg/Kg	5	9/9/2022 6:26:28 PM	70015
Ethylbenzene	0.76	0.24	mg/Kg	5	9/9/2022 6:26:28 PM	70015
Xylenes, Total	9.7	0.47	mg/Kg	5	9/9/2022 6:26:28 PM	70015
Surr: 1,2-Dichloroethane-d4	102	70-130	%Rec	5	9/9/2022 6:26:28 PM	70015
Surr: 4-Bromofluorobenzene	113	70-130	%Rec	5	9/9/2022 6:26:28 PM	70015
Surr: Dibromofluoromethane	97.3	70-130	%Rec	5	9/9/2022 6:26:28 PM	70015
Surr: Toluene-d8	104	70-130	%Rec	5	9/9/2022 6:26:28 PM	70015

Refer to the QC Summary report and sample login checklist for flagged QC data and preservation information.

Qualifiers:

- Value exceeds Maximum Contaminant Level.
- D Sample Diluted Due to Matrix
- H Holding times for preparation or analysis exceeded
- ND Not Detected at the Reporting Limit
- PQL Practical Quanitative Limit
- S % Recovery outside of range due to dilution or matrix interference
- B Analyte detected in the associated Method Blank
- E Estimated value
- J Analyte detected below quantitation limits
- P Sample pH Not In Range
- RL Reporting Limit

Page 13 of 28

Date Reported: 9/15/2022

Hall Environmental Analysis Laboratory, Inc.

CLIENT: ENSOLUM
Client Sample ID: SB-13/MW-13@27'-28'
Project: Lateral 2C 15
Collection Date: 9/1/2022 10:40:00 AM

Lab ID: 2209152-014 **Matrix:** SOIL **Received Date:** 9/3/2022 9:00:00 AM

Analyses	Result	RL	Qual Units	DF	Date Analyzed	Batch
EPA METHOD 300.0: ANIONS					Analyst	: JTT
Chloride	ND	61	mg/Kg	20	9/12/2022 2:46:16 PM	70101
EPA METHOD 8015D MOD: GASOLINE RANGE	Ξ				Analyst	BRM
Gasoline Range Organics (GRO)	29	4.8	mg/Kg	1	9/9/2022 6:53:30 PM	70015
Surr: BFB	99.2	70-130	%Rec	1	9/9/2022 6:53:30 PM	70015
EPA METHOD 8015M/D: DIESEL RANGE ORGA	ANICS				Analyst	: DGH
Diesel Range Organics (DRO)	ND	14	mg/Kg	1	9/9/2022 9:00:06 AM	70021
Motor Oil Range Organics (MRO)	ND	48	mg/Kg	1	9/9/2022 9:00:06 AM	70021
Surr: DNOP	99.9	21-129	%Rec	1	9/9/2022 9:00:06 AM	70021
EPA METHOD 8260B: VOLATILES SHORT LIS	Т				Analyst	: BRM
Benzene	ND	0.024	mg/Kg	1	9/9/2022 6:53:30 PM	70015
Toluene	ND	0.048	mg/Kg	1	9/9/2022 6:53:30 PM	70015
Ethylbenzene	ND	0.048	mg/Kg	1	9/9/2022 6:53:30 PM	70015
Xylenes, Total	0.42	0.095	mg/Kg	1	9/9/2022 6:53:30 PM	70015
Surr: 1,2-Dichloroethane-d4	98.1	70-130	%Rec	1	9/9/2022 6:53:30 PM	70015
Surr: 4-Bromofluorobenzene	97.0	70-130	%Rec	1	9/9/2022 6:53:30 PM	70015
Surr: Dibromofluoromethane	98.8	70-130	%Rec	1	9/9/2022 6:53:30 PM	70015
Surr: Toluene-d8	102	70-130	%Rec	1	9/9/2022 6:53:30 PM	70015

Refer to the QC Summary report and sample login checklist for flagged QC data and preservation information.

Qualifiers:

- Value exceeds Maximum Contaminant Level.
- D Sample Diluted Due to Matrix
- H Holding times for preparation or analysis exceeded
- ND Not Detected at the Reporting Limit
- PQL Practical Quanitative Limit
- S % Recovery outside of range due to dilution or matrix interference
- B Analyte detected in the associated Method Blank
- E Estimated value
- J Analyte detected below quantitation limits
- P Sample pH Not In Range
- RL Reporting Limit

Page 14 of 28

Date Reported: 9/15/2022

Hall Environmental Analysis Laboratory, Inc.

CLIENT: ENSOLUM Client Sample ID: SB-14/MW-14@5'

 Project:
 Lateral 2C 15
 Collection Date: 8/25/2022 2:55:00 PM

 Lab ID:
 2209152-015
 Matrix: SOIL
 Received Date: 9/3/2022 9:00:00 AM

Analyses	Result	RL	Qual Units	DF	Date Analyzed	Batch
EPA METHOD 300.0: ANIONS					Analyst	: JTT
Chloride	100	60	mg/Kg	20	9/12/2022 2:58:41 PM	70101
EPA METHOD 8015M/D: DIESEL RANGE ORG	SANICS				Analyst	: DGH
Diesel Range Organics (DRO)	ND	15	mg/Kg	1	9/7/2022 6:23:14 PM	69987
Motor Oil Range Organics (MRO)	ND	50	mg/Kg	1	9/7/2022 6:23:14 PM	69987
Surr: DNOP	93.7	21-129	%Rec	1	9/7/2022 6:23:14 PM	69987
EPA METHOD 8015D: GASOLINE RANGE					Analyst	: NSB
Gasoline Range Organics (GRO)	ND	4.8	mg/Kg	1	9/7/2022 12:03:20 PM	69975
Surr: BFB	99.2	37.7-212	%Rec	1	9/7/2022 12:03:20 PM	69975
EPA METHOD 8021B: VOLATILES					Analyst	: NSB
Benzene	ND	0.024	mg/Kg	1	9/7/2022 12:03:20 PM	69975
Toluene	ND	0.048	mg/Kg	1	9/7/2022 12:03:20 PM	69975
Ethylbenzene	ND	0.048	mg/Kg	1	9/7/2022 12:03:20 PM	69975
Xylenes, Total	ND	0.097	mg/Kg	1	9/7/2022 12:03:20 PM	69975
Surr: 4-Bromofluorobenzene	94.2	70-130	%Rec	1	9/7/2022 12:03:20 PM	69975

Refer to the QC Summary report and sample login checklist for flagged QC data and preservation information.

Qualifiers:

- Value exceeds Maximum Contaminant Level.
- D Sample Diluted Due to Matrix
- H Holding times for preparation or analysis exceeded
- ND Not Detected at the Reporting Limit
- PQL Practical Quanitative Limit
- S % Recovery outside of range due to dilution or matrix interference
- B Analyte detected in the associated Method Blank
- E Estimated value
- J Analyte detected below quantitation limits
- P Sample pH Not In Range
- RL Reporting Limit

Page 15 of 28

Date Reported: 9/15/2022

Hall Environmental Analysis Laboratory, Inc.

CLIENT:ENSOLUMClient Sample ID: SB-14/MW-14@24'-25'Project:Lateral 2C 15Collection Date: 9/1/2022 1:45:00 PM

Lab ID: 2209152-016 **Matrix:** SOIL **Received Date:** 9/3/2022 9:00:00 AM

Analyses	Result	RL	Qual Units	DF	Date Analyzed	Batch
EPA METHOD 300.0: ANIONS					Analyst	: JTT
Chloride	ND	60	mg/Kg	20	9/12/2022 3:11:06 PM	70101
EPA METHOD 8015D MOD: GASOLINE RANG	E				Analyst	BRM
Gasoline Range Organics (GRO)	ND	4.9	mg/Kg	1	9/9/2022 7:20:31 PM	70015
Surr: BFB	99.5	70-130	%Rec	1	9/9/2022 7:20:31 PM	70015
EPA METHOD 8015M/D: DIESEL RANGE ORG	ANICS				Analyst	: DGH
Diesel Range Organics (DRO)	ND	13	mg/Kg	1	9/9/2022 9:10:47 AM	70021
Motor Oil Range Organics (MRO)	ND	45	mg/Kg	1	9/9/2022 9:10:47 AM	70021
Surr: DNOP	91.3	21-129	%Rec	1	9/9/2022 9:10:47 AM	70021
EPA METHOD 8260B: VOLATILES SHORT LIS	ST .				Analyst	BRM
Benzene	ND	0.025	mg/Kg	1	9/9/2022 7:20:31 PM	70015
Toluene	ND	0.049	mg/Kg	1	9/9/2022 7:20:31 PM	70015
Ethylbenzene	ND	0.049	mg/Kg	1	9/9/2022 7:20:31 PM	70015
Xylenes, Total	ND	0.098	mg/Kg	1	9/9/2022 7:20:31 PM	70015
Surr: 1,2-Dichloroethane-d4	103	70-130	%Rec	1	9/9/2022 7:20:31 PM	70015
Surr: 4-Bromofluorobenzene	97.0	70-130	%Rec	1	9/9/2022 7:20:31 PM	70015
Surr: Dibromofluoromethane	103	70-130	%Rec	1	9/9/2022 7:20:31 PM	70015
Surr: Toluene-d8	105	70-130	%Rec	1	9/9/2022 7:20:31 PM	70015

Refer to the QC Summary report and sample login checklist for flagged QC data and preservation information.

Qualifiers:

- Value exceeds Maximum Contaminant Level.
- D Sample Diluted Due to Matrix
- H Holding times for preparation or analysis exceeded
- ND Not Detected at the Reporting Limit
- PQL Practical Quanitative Limit
- S % Recovery outside of range due to dilution or matrix interference
- B Analyte detected in the associated Method Blank
- E Estimated value
- J Analyte detected below quantitation limits
- P Sample pH Not In Range
- RL Reporting Limit

Page 16 of 28

2209152-017

Lab ID:

Analytical Report Lab Order 2209152

Received Date: 9/3/2022 9:00:00 AM

Date Reported: 9/15/2022

Hall Environmental Analysis Laboratory, Inc.

CLIENT:ENSOLUMClient Sample ID: SB-14/MW-14@25'-27'Project:Lateral 2C 15Collection Date: 9/1/2022 1:50:00 PM

Matrix: SOIL

Result **RL Oual Units DF** Date Analyzed **Batch Analyses EPA METHOD 300.0: ANIONS** Analyst: JTT Chloride ND 60 mg/Kg 20 9/12/2022 3:23:30 PM 70101 **EPA METHOD 8015D MOD: GASOLINE RANGE** Analyst: BRM Gasoline Range Organics (GRO) ND 4.8 mg/Kg 1 9/9/2022 7:47:29 PM 70015 Surr: BFB 70-130 98.0 %Rec 1 9/9/2022 7:47:29 PM 70015 **EPA METHOD 8015M/D: DIESEL RANGE ORGANICS** Analyst: DGH Diesel Range Organics (DRO) ND 14 mg/Kg 9/9/2022 9:21:25 AM 70021 Motor Oil Range Organics (MRO) ND 46 1 9/9/2022 9:21:25 AM 70021 mg/Kg Surr: DNOP 89.3 21-129 %Rec 9/9/2022 9:21:25 AM 70021 **EPA METHOD 8260B: VOLATILES SHORT LIST** Analyst: BRM ND 0.024 9/9/2022 7:47:29 PM 70015 Benzene mg/Kg 1 Toluene ND 0.048 mg/Kg 9/9/2022 7:47:29 PM 70015 Ethylbenzene ND 0.048 mg/Kg 1 9/9/2022 7:47:29 PM 70015 Xylenes, Total ND 0.097 mg/Kg 9/9/2022 7:47:29 PM 70015 Surr: 1,2-Dichloroethane-d4 95.3 70-130 %Rec 9/9/2022 7:47:29 PM 70015 Surr: 4-Bromofluorobenzene 100 70-130 %Rec 1 9/9/2022 7:47:29 PM 70015 Surr: Dibromofluoromethane 98.8 70-130 %Rec 1 9/9/2022 7:47:29 PM 70015 Surr: Toluene-d8 103 70-130 %Rec 9/9/2022 7:47:29 PM 70015

Refer to the QC Summary report and sample login checklist for flagged QC data and preservation information.

Qualifiers:

- Value exceeds Maximum Contaminant Level.
- D Sample Diluted Due to Matrix
- H Holding times for preparation or analysis exceeded
- ND Not Detected at the Reporting Limit
- PQL Practical Quanitative Limit
- S % Recovery outside of range due to dilution or matrix interference
- B Analyte detected in the associated Method Blank
- E Estimated value
- J Analyte detected below quantitation limits
- P Sample pH Not In Range
- RL Reporting Limit

Page 17 of 28

Date Reported: 9/15/2022

Hall Environmental Analysis Laboratory, Inc.

CLIENT: ENSOLUM Client Sample ID: SB-15@5'

 Project:
 Lateral 2C 15
 Collection Date: 8/25/2022 1:45:00 PM

 Lab ID:
 2209152-018
 Matrix: SOIL
 Received Date: 9/3/2022 9:00:00 AM

Analyses	Result	RL	Qual Units	DF	Date Analyzed	Batch
EPA METHOD 300.0: ANIONS					Analyst	: JTT
Chloride	160	60	mg/Kg	20	9/12/2022 4:25:33 PM	70101
EPA METHOD 8015M/D: DIESEL RANGE ORG	SANICS				Analyst	DGH
Diesel Range Organics (DRO)	ND	14	mg/Kg	1	9/7/2022 6:34:07 PM	69987
Motor Oil Range Organics (MRO)	ND	46	mg/Kg	1	9/7/2022 6:34:07 PM	69987
Surr: DNOP	94.1	21-129	%Rec	1	9/7/2022 6:34:07 PM	69987
EPA METHOD 8015D: GASOLINE RANGE					Analyst	: NSB
Gasoline Range Organics (GRO)	ND	4.9	mg/Kg	1	9/7/2022 12:26:51 PM	69975
Surr: BFB	102	37.7-212	%Rec	1	9/7/2022 12:26:51 PM	69975
EPA METHOD 8021B: VOLATILES					Analyst	: NSB
Benzene	ND	0.024	mg/Kg	1	9/7/2022 12:26:51 PM	69975
Toluene	ND	0.049	mg/Kg	1	9/7/2022 12:26:51 PM	69975
Ethylbenzene	ND	0.049	mg/Kg	1	9/7/2022 12:26:51 PM	69975
Xylenes, Total	ND	0.098	mg/Kg	1	9/7/2022 12:26:51 PM	69975
Surr: 4-Bromofluorobenzene	94.6	70-130	%Rec	1	9/7/2022 12:26:51 PM	69975

Refer to the QC Summary report and sample login checklist for flagged QC data and preservation information.

Qualifiers:

- Value exceeds Maximum Contaminant Level.
- D Sample Diluted Due to Matrix
- H Holding times for preparation or analysis exceeded
- ND Not Detected at the Reporting Limit
- PQL Practical Quanitative Limit
- S % Recovery outside of range due to dilution or matrix interference
- B Analyte detected in the associated Method Blank
- E Estimated value
- J Analyte detected below quantitation limits
- P Sample pH Not In Range
- RL Reporting Limit

Page 18 of 28

Date Reported: 9/15/2022

Hall Environmental Analysis Laboratory, Inc.

CLIENT: ENSOLUM Client Sample ID: SB-15@22'-24'

 Project:
 Lateral 2C 15
 Collection Date: 9/1/2022 4:00:00 PM

 Lab ID:
 2209152-019
 Matrix: SOIL
 Received Date: 9/3/2022 9:00:00 AM

Analyses	Result	RL	Qual Units	DF	Date Analyzed	Batch
EPA METHOD 300.0: ANIONS					Analyst	: JTT
Chloride	ND	60	mg/Kg	20	9/12/2022 4:37:57 PM	70101
EPA METHOD 8015D MOD: GASOLINE RANGE					Analyst	BRM
Gasoline Range Organics (GRO)	ND	24	mg/Kg	5	9/9/2022 8:14:27 PM	70015
Surr: BFB	94.3	70-130	%Rec	5	9/9/2022 8:14:27 PM	70015
EPA METHOD 8015M/D: DIESEL RANGE ORGA	NICS				Analyst	DGH
Diesel Range Organics (DRO)	ND	14	mg/Kg	1	9/9/2022 9:32:07 AM	70021
Motor Oil Range Organics (MRO)	ND	48	mg/Kg	1	9/9/2022 9:32:07 AM	70021
Surr: DNOP	88.8	21-129	%Rec	1	9/9/2022 9:32:07 AM	70021
EPA METHOD 8260B: VOLATILES SHORT LIST					Analyst	BRM
Benzene	ND	0.12	mg/Kg	5	9/9/2022 8:14:27 PM	70015
Toluene	ND	0.24	mg/Kg	5	9/9/2022 8:14:27 PM	70015
Ethylbenzene	ND	0.24	mg/Kg	5	9/9/2022 8:14:27 PM	70015
Xylenes, Total	ND	0.48	mg/Kg	5	9/9/2022 8:14:27 PM	70015
Surr: 1,2-Dichloroethane-d4	101	70-130	%Rec	5	9/9/2022 8:14:27 PM	70015
Surr: 4-Bromofluorobenzene	102	70-130	%Rec	5	9/9/2022 8:14:27 PM	70015
Surr: Dibromofluoromethane	99.7	70-130	%Rec	5	9/9/2022 8:14:27 PM	70015
Surr: Toluene-d8	99.7	70-130	%Rec	5	9/9/2022 8:14:27 PM	70015

Refer to the QC Summary report and sample login checklist for flagged QC data and preservation information.

Qualifiers:

- Value exceeds Maximum Contaminant Level.
- D Sample Diluted Due to Matrix
- H Holding times for preparation or analysis exceeded
- ND Not Detected at the Reporting Limit
- PQL Practical Quanitative Limit
- S % Recovery outside of range due to dilution or matrix interference
- B Analyte detected in the associated Method Blank
- E Estimated value
- J Analyte detected below quantitation limits
- P Sample pH Not In Range
- RL Reporting Limit

Page 19 of 28

Date Reported: 9/15/2022

Hall Environmental Analysis Laboratory, Inc.

CLIENT: ENSOLUM Client Sample ID: SB-15@25'-27'

 Project:
 Lateral 2C 15
 Collection Date: 9/1/2022 4:05:00 PM

 Lab ID:
 2209152-020
 Matrix: SOIL
 Received Date: 9/3/2022 9:00:00 AM

Analyses	Result	RL	Qual Units	DF	Date Analyzed	Batch
EPA METHOD 300.0: ANIONS					Analyst	: JTT
Chloride	ND	60	mg/Kg	20	9/12/2022 4:50:21 PM	70101
EPA METHOD 8015D MOD: GASOLINE RANGE					Analyst	BRM
Gasoline Range Organics (GRO)	6100	230	mg/Kg	50	9/11/2022 6:54:03 PM	70015
Surr: BFB	100	70-130	%Rec	50	9/11/2022 6:54:03 PM	70015
EPA METHOD 8015M/D: DIESEL RANGE ORGA	NICS				Analyst	DGH
Diesel Range Organics (DRO)	250	13	mg/Kg	1	9/9/2022 9:42:45 AM	70021
Motor Oil Range Organics (MRO)	ND	44	mg/Kg	1	9/9/2022 9:42:45 AM	70021
Surr: DNOP	88.2	21-129	%Rec	1	9/9/2022 9:42:45 AM	70021
EPA METHOD 8260B: VOLATILES SHORT LIST					Analyst	BRM
Benzene	ND	1.2	mg/Kg	50	9/11/2022 6:54:03 PM	70015
Toluene	35	2.3	mg/Kg	50	9/11/2022 6:54:03 PM	70015
Ethylbenzene	8.8	2.3	mg/Kg	50	9/11/2022 6:54:03 PM	70015
Xylenes, Total	140	4.7	mg/Kg	50	9/11/2022 6:54:03 PM	70015
Surr: 1,2-Dichloroethane-d4	101	70-130	%Rec	50	9/11/2022 6:54:03 PM	70015
Surr: 4-Bromofluorobenzene	103	70-130	%Rec	50	9/11/2022 6:54:03 PM	70015
Surr: Dibromofluoromethane	102	70-130	%Rec	50	9/11/2022 6:54:03 PM	70015
Surr: Toluene-d8	107	70-130	%Rec	50	9/11/2022 6:54:03 PM	70015

Refer to the QC Summary report and sample login checklist for flagged QC data and preservation information.

Qualifiers:

- Value exceeds Maximum Contaminant Level.
- D Sample Diluted Due to Matrix
- H Holding times for preparation or analysis exceeded
- ND Not Detected at the Reporting Limit
- PQL Practical Quanitative Limit
- S % Recovery outside of range due to dilution or matrix interference
- B Analyte detected in the associated Method Blank
- E Estimated value
- J Analyte detected below quantitation limits
- P Sample pH Not In Range
- RL Reporting Limit

Page 20 of 28

Analytical Report

Lab Order 2209152

Date Reported: 9/15/2022

Hall Environmental Analysis Laboratory, Inc.

CLIENT: ENSOLUM Client Sample ID: SB-16@5'

 Project:
 Lateral 2C 15
 Collection Date: 8/25/2022 11:25:00 AM

 Lab ID:
 2209152-021
 Matrix: SOIL
 Received Date: 9/3/2022 9:00:00 AM

Analyses	Result	RL	Qual Units	DF	Date Analyzed	Batch
EPA METHOD 300.0: ANIONS					Analyst	: JTT
Chloride	52	30	mg/Kg	20	9/12/2022 5:02:46 PM	70101
EPA METHOD 8015M/D: DIESEL RANGE ORG	SANICS				Analyst	DGH
Diesel Range Organics (DRO)	ND	15	mg/Kg	1	9/7/2022 6:45:05 PM	69987
Motor Oil Range Organics (MRO)	ND	49	mg/Kg	1	9/7/2022 6:45:05 PM	69987
Surr: DNOP	92.4	21-129	%Rec	1	9/7/2022 6:45:05 PM	69987
EPA METHOD 8015D: GASOLINE RANGE					Analyst	: NSB
Gasoline Range Organics (GRO)	ND	4.9	mg/Kg	1	9/7/2022 12:50:25 PM	69975
Surr: BFB	98.5	37.7-212	%Rec	1	9/7/2022 12:50:25 PM	69975
EPA METHOD 8021B: VOLATILES					Analyst	: NSB
Benzene	ND	0.024	mg/Kg	1	9/7/2022 12:50:25 PM	69975
Toluene	ND	0.049	mg/Kg	1	9/7/2022 12:50:25 PM	69975
Ethylbenzene	ND	0.049	mg/Kg	1	9/7/2022 12:50:25 PM	69975
Xylenes, Total	ND	0.098	mg/Kg	1	9/7/2022 12:50:25 PM	69975
Surr: 4-Bromofluorobenzene	94.4	70-130	%Rec	1	9/7/2022 12:50:25 PM	69975

Refer to the QC Summary report and sample login checklist for flagged QC data and preservation information.

Qualifiers:

- Value exceeds Maximum Contaminant Level.
- D Sample Diluted Due to Matrix
- H Holding times for preparation or analysis exceeded
- ND Not Detected at the Reporting Limit
- PQL Practical Quanitative Limit
- S % Recovery outside of range due to dilution or matrix interference
- B Analyte detected in the associated Method Blank
- E Estimated value
- J Analyte detected below quantitation limits
- P Sample pH Not In Range
- RL Reporting Limit

Page 21 of 28

Hall Environmental Analysis Laboratory, Inc.

O#: 2209152 15-Sep-22

WO#:

Client: ENSOLUM
Project: Lateral 2C 15

Sample ID: MB-70100 SampType: MBLK TestCode: EPA Method 300.0: Anions

Client ID: PBS Batch ID: 70100 RunNo: 90958

Prep Date: 9/12/2022 Analysis Date: 9/12/2022 SeqNo: 3253203 Units: mg/Kg

Analyte Result PQL SPK value SPK Ref Val %REC LowLimit HighLimit %RPD RPDLimit Qual

Chloride ND 1.5

Sample ID: LCS-70100 SampType: LCS TestCode: EPA Method 300.0: Anions

Client ID: LCSS Batch ID: 70100 RunNo: 90958

Prep Date: 9/12/2022 Analysis Date: 9/12/2022 SeqNo: 3253204 Units: mg/Kg

Analyte Result PQL SPK value SPK Ref Val %REC LowLimit HighLimit %RPD RPDLimit Qual

Chloride 14 1.5 15.00 0 94.4 90 110

Sample ID: MB-70101 SampType: MBLK TestCode: EPA Method 300.0: Anions

Client ID: PBS Batch ID: 70101 RunNo: 90969

Prep Date: 9/12/2022 Analysis Date: 9/12/2022 SeqNo: 3253319 Units: mg/Kg

Analyte Result PQL SPK value SPK Ref Val %REC LowLimit HighLimit %RPD RPDLimit Qual

Chloride ND 1.5

Sample ID: LCS-70101 SampType: LCS TestCode: EPA Method 300.0: Anions

Client ID: LCSS Batch ID: 70101 RunNo: 90969

Prep Date: 9/12/2022 Analysis Date: 9/12/2022 SeqNo: 3253320 Units: mg/Kg

Analyte Result PQL SPK value SPK Ref Val %REC LowLimit HighLimit %RPD RPDLimit Qual

Chloride 14 1.5 15.00 0 94.4 90 110

Qualifiers:

- Value exceeds Maximum Contaminant Level
- D Sample Diluted Due to Matrix
- H Holding times for preparation or analysis exceeded
- ND Not Detected at the Reporting Limit
- PQL Practical Quantitative Limit
- S % Recovery outside of range due to dilution or matrix interference
- B Analyte detected in the associated Method Blank
- E Estimated value
- J Analyte detected below quantitation limits
- P Sample pH Not In Range
- RL Reporting Limit

Page 22 of 28

Hall Environmental Analysis Laboratory, Inc.

WO#: **2209152**

15-Sep-22

Client: ENSOLUM
Project: Lateral 2C 15

Sample ID: LCS-69987	SampType: LCS	TestCode: EPA Method	8015M/D: Diesel Range Organics
Client ID: LCSS	Batch ID: 69987	RunNo: 90851	
Prep Date: 9/6/2022	Analysis Date: 9/7/2022	SeqNo: 3247890	Units: mg/Kg
Analyte	Result PQL SPK value	SPK Ref Val %REC LowLimit	HighLimit %RPD RPDLimit Qual
Diesel Range Organics (DRO)	38 15 50.00	0 75.8 64.4	127
Surr: DNOP	4.5 5.000	90.1 21	129
Sample ID: MB-69987	SampType: MBLK	TestCode: EPA Method	8015M/D: Diesel Range Organics
Client ID: PBS	Batch ID: 69987	RunNo: 90851	
Prep Date: 9/6/2022	Analysis Date: 9/7/2022	SeqNo: 3247892	Units: mg/Kg
Analyte	Result PQL SPK value	SPK Ref Val %REC LowLimit	HighLimit %RPD RPDLimit Qual
Diesel Range Organics (DRO)	ND 15		
Motor Oil Range Organics (MRO)	ND 50		
Surr: DNOP	9.2 10.00	92.1 21	129
Sample ID: LCS-69992	SampType: LCS	TestCode: EPA Method	8015M/D: Diesel Range Organics
Client ID: LCSS	Batch ID: 69992	RunNo: 90851	
Prep Date: 9/6/2022	Analysis Date: 9/8/2022	SeqNo: 3248817	Units: %Rec
Analyte	Result PQL SPK value	SPK Ref Val %REC LowLimit	HighLimit %RPD RPDLimit Qual
Surr: DNOP	4.2 5.000	83.0 21	129
Sample ID: MB-69992	SampType: MBLK	TestCode: EPA Method	8015M/D: Diesel Range Organics
Client ID: PBS	Batch ID: 69992	RunNo: 90851	
Prep Date: 9/6/2022	Analysis Date: 9/8/2022	SeqNo: 3248818	Units: %Rec
Analyte	Result PQL SPK value	SPK Ref Val %REC LowLimit	HighLimit %RPD RPDLimit Qual
Surr: DNOP	13 10.00	131 21	129 S
Sample ID: LCS-70021	SampType: LCS	TestCode: EPA Method	8015M/D: Diesel Range Organics
Client ID: LCSS	Batch ID: 70021	RunNo: 90851	
Prep Date: 9/7/2022	Analysis Date: 9/9/2022	SeqNo: 3250672	Units: mg/Kg

Sample ID: MB-70021	SampType: MBLK	TestCode: EPA Method 8015M/D: Diesel Range Organics
Client ID: PBS	Batch ID: 70021	RunNo: 90851
Prep Date: 9/7/2022	Analysis Date: 9/9/2022	SeqNo: 3250681 Units: mg/Kg
Analyte	Result PQL SPK va	lue SPK Ref Val %REC LowLimit HighLimit %RPD RPDLimit Qual
Diesel Range Organics (DRO)	ND 15	

SPK value SPK Ref Val %REC

50.00

5.000

liesel Range Organics (DRO) ND 15

Result

36

3.7

15

Qualifiers:

Analyte

Surr: DNOP

Diesel Range Organics (DRO)

- Value exceeds Maximum Contaminant Level.
- D Sample Diluted Due to Matrix
- H Holding times for preparation or analysis exceeded
- ND Not Detected at the Reporting Limit
- PQL Practical Quanitative Limit
- S % Recovery outside of range due to dilution or matrix interference
- B Analyte detected in the associated Method Blank

72.2

73.4

LowLimit

64.4

21

HighLimit

127

129

- E Estimated value
- J Analyte detected below quantitation limits
- P Sample pH Not In Range
- RL Reporting Limit

Page 23 of 28

%RPD

RPDLimit

Qual

Hall Environmental Analysis Laboratory, Inc.

WO#: **2209152**

15-Sep-22

Client: ENSOLUM
Project: Lateral 2C 15

Sample ID: MB-70021 SampType: MBLK TestCode: EPA Method 8015M/D: Diesel Range Organics

Client ID: PBS Batch ID: 70021 RunNo: 90851

Prep Date: 9/7/2022 Analysis Date: 9/9/2022 SeqNo: 3250681 Units: mg/Kg

Analyte Result PQL SPK value SPK Ref Val %REC LowLimit HighLimit %RPD RPDLimit Qual

Motor Oil Range Organics (MRO) ND 50

Surr: DNOP 9.9 10.00 98.6 21 129

Qualifiers:

- Value exceeds Maximum Contaminant Level.
- D Sample Diluted Due to Matrix
- H Holding times for preparation or analysis exceeded
- ND Not Detected at the Reporting Limit
- PQL Practical Quanitative Limit
- S % Recovery outside of range due to dilution or matrix interference
- B Analyte detected in the associated Method Blank
- E Estimated value
- J Analyte detected below quantitation limits
- P Sample pH Not In Range
- RL Reporting Limit

Page 24 of 28

Hall Environmental Analysis Laboratory, Inc.

15-Sep-22

2209152

WO#:

Client: ENSOLUM Project: Lateral 2C 15

Sample ID: mb-69975 SampType: MBLK TestCode: EPA Method 8015D: Gasoline Range

Client ID: PBS Batch ID: 69975 RunNo: 90862

Prep Date: 9/6/2022 Analysis Date: 9/7/2022 SeqNo: 3248078 Units: mq/Kq

PQL SPK value SPK Ref Val %REC %RPD **RPDLimit** Analyte Result LowLimit HighLimit Qual

Gasoline Range Organics (GRO) ND 5.0

Surr: BFB 950 1000 94.7 37.7 212

Sample ID: Ics-69975 SampType: LCS TestCode: EPA Method 8015D: Gasoline Range

Client ID: LCSS Batch ID: 69975 RunNo: 90862

Prep Date: 9/6/2022 Analysis Date: 9/7/2022 SeqNo: 3248079 Units: mg/Kg

Analyte Result PQL SPK value SPK Ref Val %REC LowLimit HighLimit %RPD **RPDLimit** Qual Gasoline Range Organics (GRO) 5.0 25.00 O 93.0 72.3 137 Surr: BFB 2000

197

37.7

212

Sample ID: 2209152-001ams SampType: MS TestCode: EPA Method 8015D: Gasoline Range

1000

Client ID: SB-10/MW-10@5' Batch ID: 69975 RunNo: 90862

Prep Date: 9/6/2022 Analysis Date: 9/7/2022 SeqNo: 3248081 Units: mg/Kg

Result SPK value SPK Ref Val %REC %RPD **RPDLimit** Analyte PQL LowLimit HighLimit Qual Gasoline Range Organics (GRO) 21 4.8 24.22 0 86.2 70 130 Surr: BFB 1800 969.0 185 37.7 212

Sample ID: 2209152-001amsd SampType: MSD TestCode: EPA Method 8015D: Gasoline Range

Client ID: SB-10/MW-10@5' Batch ID: 69975 RunNo: 90862

Prep Date: 9/6/2022 Analysis Date: 9/7/2022 SeqNo: 3248082 Units: mg/Kg

SPK value SPK Ref Val %REC HighLimit %RPD **RPDLimit** Result PQL LowLimit Qual Gasoline Range Organics (GRO) 26 4.9 104 70 130 R 24.73 21.1 20 Surr: BFB 2000 989.1 202 37.7 212 0 0

Qualifiers:

Value exceeds Maximum Contaminant Level

D Sample Diluted Due to Matrix

Holding times for preparation or analysis exceeded Н

Not Detected at the Reporting Limit

PQL Practical Quanitative Limit

% Recovery outside of range due to dilution or matrix interference

Analyte detected in the associated Method Blank

Estimated value

Analyte detected below quantitation limits

Sample pH Not In Range

RL Reporting Limit Page 25 of 28

Hall Environmental Analysis Laboratory, Inc.

WO#: 2209152

15-Sep-22

Client: ENSOLUM Project: Lateral 2C 15

Sample ID: mb-69975 SampType: MBLK TestCode: EPA Method 8021B: Volatiles Client ID: PBS Batch ID: 69975 RunNo: 90862 Prep Date: 9/6/2022 Analysis Date: 9/7/2022 SeqNo: 3248142 Units: mq/Kq SPK value SPK Ref Val %REC %RPD **RPDLimit** Analyte PQL LowLimit HighLimit Qual Benzene ND 0.025 Toluene ND 0.050 0.050 ND

70

130

Ethylbenzene Xylenes, Total ND 0.10 Surr: 4-Bromofluorobenzene 0.92 1.000 91.8

0.94

Sample ID: LCS-69975 SampType: LCS TestCode: EPA Method 8021B: Volatiles Client ID: LCSS Batch ID: 69975 RunNo: 90862 Analysis Date: 9/7/2022 SeqNo: 3248143 Prep Date: 9/6/2022 Units: mg/Kg Analyte PQL SPK value SPK Ref Val %REC LowLimit HighLimit %RPD **RPDLimit** Qual 1.000 0.88 0.025 n 88.3 80 120 Benzene Toluene 0.92 0.050 1.000 0 91.7 80 120 0 92.2 80 0.92 0.050 1.000 120 Ethylbenzene 0 90.6 Xylenes, Total 2.7 0.10 3.000 80 120 Surr: 4-Bromofluorobenzene 0.93 1.000 92.8 70 130

Sample ID: 2209152-004ams SampType: MS TestCode: EPA Method 8021B: Volatiles Client ID: SB-11/MW-11@5' Batch ID: 69975 RunNo: 90862 Prep Date: 9/6/2022 Analysis Date: 9/7/2022 SeqNo: 3248146 Units: mg/Kg Analyte Result PQL SPK value SPK Ref Val %REC LowLimit HighLimit %RPD **RPDLimit** Qual 85.1 0.82 0.024 0.9690 68.8 120 Benzene O Toluene 0.86 0.9690 0 89.1 73.6 124 0.048 0 90.8 72.7 129 Ethylbenzene 0.88 0.048 0.9690 Xylenes, Total 2.6 0.097 2.907 0.01811 89.2 75.7 126

0.9690

TestCode: EPA Method 8021B: Volatiles Sample ID: 2209152-004amsd SampType: MSD Client ID: SB-11/MW-11@5' Batch ID: 69975 RunNo: 90862 Prep Date: 9/6/2022 Analysis Date: 9/7/2022 SeqNo: 3248147 Units: mg/Kg SPK value SPK Ref Val %REC **RPDLimit** Analyte Result PQL LowLimit HighLimit %RPD Qual 0.80 0.025 0.9843 0 81.2 68.8 120 3.11 20 Benzene Toluene 0.84 0.049 0.9843 0 85.5 73.6 124 2.48 20 Ethylbenzene 0.85 0.049 0.9843 0 86.0 72 7 129 3.82 20 Xylenes, Total 2.5 0.098 2.953 0.01811 85.0 75.7 3.29 20 126 Surr: 4-Bromofluorobenzene 0.96 0.9843 97 1 70 130 0 0

Qualifiers:

- Value exceeds Maximum Contaminant Level
- D Sample Diluted Due to Matrix

Surr: 4-Bromofluorobenzene

- Holding times for preparation or analysis exceeded Н
- Not Detected at the Reporting Limit
- PQL Practical Quanitative Limit
- % Recovery outside of range due to dilution or matrix interference
- Analyte detected in the associated Method Blank

96.8

70

130

- Estimated value
- Analyte detected below quantitation limits
- Sample pH Not In Range
- RL Reporting Limit

Page 26 of 28

Hall Environmental Analysis Laboratory, Inc.

WO#: **2209152**

15-Sep-22

Client: ENSOLUM
Project: Lateral 2C 15

Sample ID: Ics-70015	SampT	ype: LC	S4	Tes	tCode: El	PA Method	8260B: Volat	iles Short	List	
Client ID: BatchQC	Batch	n ID: 70 0	015	F	RunNo: 90	0934				
Prep Date: 9/7/2022	Analysis D	ate: 9/ 9	9/2022	S	SeqNo: 3	251564	Units: mg/K	(g		
Analyte	Result	PQL	SPK value	SPK Ref Val	%REC	LowLimit	HighLimit	%RPD	RPDLimit	Qual
Benzene	0.91	0.025	1.000	0	90.8	80	120			
Toluene	1.0	0.050	1.000	0	102	80	120			
Ethylbenzene	1.0	0.050	1.000	0	102	80	120			
Xylenes, Total	3.0	0.10	3.000	0	100	80	120			
Surr: 1,2-Dichloroethane-d4	0.51		0.5000		102	70	130			
Surr: 4-Bromofluorobenzene	0.49		0.5000		98.0	70	130			
Surr: Dibromofluoromethane	0.51		0.5000		103	70	130			
Surr: Toluene-d8	0.52		0.5000		104	70	130			

Sample ID: mb-70015	Samp	Гуре: МЕ	BLK	Tes	tCode: El	PA Method	8260B: Volat	iles Short	List	
Client ID: PBS	Batc	h ID: 70	015	F	RunNo: 9	0934				
Prep Date: 9/7/2022	Analysis [Date: 9/	9/2022	5	SeqNo: 3	251566	Units: mg/K	(g		
Analyte	Result	PQL	SPK value	SPK Ref Val	%REC	LowLimit	HighLimit	%RPD	RPDLimit	Qual
Benzene	ND	0.025								
Toluene	ND	0.050								
Ethylbenzene	ND	0.050								
Xylenes, Total	ND	0.10								
Surr: 1,2-Dichloroethane-d4	0.50		0.5000		100	70	130			
Surr: 4-Bromofluorobenzene	0.50		0.5000		101	70	130			
Surr: Dibromofluoromethane	0.51		0.5000		102	70	130			
Surr: Toluene-d8	0.53		0.5000		106	70	130			

Qualifiers:

- Value exceeds Maximum Contaminant Level.
- D Sample Diluted Due to Matrix
- H Holding times for preparation or analysis exceeded
- ND Not Detected at the Reporting Limit
- PQL Practical Quanitative Limit
- B Analyte detected in the associated Method Blank
- E Estimated value
- J Analyte detected below quantitation limits
- P Sample pH Not In Range
- RL Reporting Limit

Page 27 of 28

Hall Environmental Analysis Laboratory, Inc.

WO#: **2209152**

15-Sep-22

Client: ENSOLUM
Project: Lateral 2C 15

Sample ID: Ics-70015	SampT	ype: LC	S	Tes	tCode: El	PA Method	8015D Mod:	Gasoline l	Range	
Client ID: LCSS	Batch	ID: 70 0	015	R	tunNo: 90	0934				
Prep Date: 9/7/2022	Analysis D	ate: 9/	9/2022	S	eqNo: 3	251516	Units: mg/k	(g		
Analyte	Result	PQL	SPK value	SPK Ref Val	%REC	LowLimit	HighLimit	%RPD	RPDLimit	Qual
Gasoline Range Organics (GRO)	26	5.0	25.00	0	105	70	130			
Surr: BFB	510		500.0		103	70	130			

Sample ID: mb-70015	SampT	ype: ME	BLK	Test	tCode: El	PA Method	8015D Mod:	Gasoline l	Range	
Client ID: PBS	Batch	ID: 70	015	R	tunNo: 90	0934				
Prep Date: 9/7/2022	Analysis D	ate: 9/	9/2022	S	SeqNo: 3	251518	Units: mg/K	g		
Analyte	Result	PQL	SPK value	SPK Ref Val	%REC	LowLimit	HighLimit	%RPD	RPDLimit	Qual
Gasoline Range Organics (GRO)	ND	5.0								
Surr: BFB	510		500.0		102	70	130			

Qualifiers:

- Value exceeds Maximum Contaminant Level.
- D Sample Diluted Due to Matrix
- H Holding times for preparation or analysis exceeded
- ND Not Detected at the Reporting Limit
- PQL Practical Quanitative Limit
- B Analyte detected in the associated Method Blank
- E Estimated value
- J Analyte detected below quantitation limits
- P Sample pH Not In Range
- RL Reporting Limit

Page 28 of 28



Hall Environmental Analysis Laboratory 4901 Hawkins NE Albuquerque, NM 87109

TEL: 505-345-3975 FAX: 505-345-4107 Website: www.hallenvironmental.com

Sample Log-In Check List

Client Name: **ENSOLUM** Work Order Number: 2209152 RcptNo: 1 Received By: Tracy Casarrubias 9/3/2022 9:00:00 AM Completed By: Tracy Casarrubias 9/3/2022 2:52:23 PM Reviewed By: 9.06.27 Chain of Custody 1. Is Chain of Custody complete? No 🗆 Yes 🔽 Not Present 2. How was the sample delivered? Courier Log In 3. Was an attempt made to cool the samples? Yes 🔽 No 🗌 NA 🗌 No 🗌 4. Were all samples received at a temperature of >0° C to 6.0°C Yes 🗸 NA 🗀 No 🗆 5. Sample(s) in proper container(s)? Yes 🔽 6. Sufficient sample volume for indicated test(s)? Yes 🗸 No 🗌 7. Are samples (except VOA and ONG) properly preserved? Yes 🗹 No 🗌 8. Was preservative added to bottles? Yes 🔲 No 🗹 NA 🔲 9. Received at least 1 vial with headspace <1/4" for AQ VOA? NA 🗹 No 🗌 Yes Yes 🗀 10. Were any sample containers received broken? No 🗹 # of preserved bottles checked 11. Does paperwork match bottle labels? Yes 🗸 No \square for pH: (Note discrepancies on chain of custody) (<2 or >12 unless noted) Adjusted? 12. Are matrices correctly identified on Chain of Custody? Yes 🗸 No 🗌 13. Is it clear what analyses were requested? Yes 🔽 No 🗌 14. Were all holding times able to be met? Yes 🗹 No 🗔 (If no, notify customer for authorization.) Special Handling (if applicable) 15. Was client notified of all discrepancies with this order? Yes 🗌 No NA 🔽 Person Notified: Date: By Whom: Via: eMail Phone Fax In Person Regarding: Client Instructions: 16. Additional remarks: 17. Cooler Information Cooler No Temp °C Seal Intact Condition Seal No Seal Date Signed By 4.4 Good Yes

ပ	hain-	Ŏ-ŢĢ	Chain-of-Custody Record	Turn-Around Time:	Time:				1	1	ĺ			!		Receiv
Client:	-nsal	Client: Fosylum, 116)/	- Standard	□ Rush			N. C.	Ī		Ë Ş				HALL ENVIRONMENTAL Analysts Labodatody	
				Project Name:						ָּ ֖֭֡֞֞֞֓֓֓֓֓֞))	5			
Mailing,	Address	3 9(3)	Mailing Address: (A) S, Rio (erando Suite A	Lateral	25-12		•	www.na 1901 Hawkins NE	w awkin	www.nallenvironmental.com ns NE - Albuquerque, NM	llenvii Albi	Janbr	ental.4 que. I	environmental.com Albuquerque, NM 87109	109	' D: 3/1
Azt	Aztec, NIM	\ \ \ \ \ \ \	87410	Project #: See nates	eenates			Tel. 505-345-3975	5-345	-3975	ഥ	Fax 50	5-34	505-345-4107		1/202
Phone #:	ا										Analysis	sis R	Request	st		3 2:
email or	Fax# K	Sumr	email or Fax#: KSummerse ensolum.com Project Manager: KSummers	Project Mana	ger: KSumr	nes					⁷ O5		(ţu:	/2		24:4
QA/QC Package:	ackage:								OF 1	CIAII	S '⊅C		əsq			11 P
□ Standard	dard		☐ Level 4 (Full Validation)							150	Эd '					И
Accreditation:	tation: \C	☐ Az Col☐ Other	□ Az Compliance □ Other	Sampler: ROLE	Seachilly Yes	No.					on '					
	EDD (Type)_			15	er s						4O3		_			
				Cooler Temp(including cr.).	including CF): 4	(0,) h:h=2.0-0					3r, 1					
Date .	Time	Matrix	Sample Name	Container Type and #	Preservative Type	HEAL NO. 7.20 915 2	STEX A)8:H9T 9 1808	EDB (V	PAHs I	Cl, F, 1	() 0928	3) 0728 O letoT	<u> ८५१</u>		
slastas	Shb	8	SB-10/MW-10 @S)	- 1		(50)	$\langle \cdot \rangle$			-				X		
8/31/22	1050	S	SP-10/1MW-10 @ 15-16)	(1) Yez Jar	1002	002	. <u>/</u>		•					X		
8/33/1923 1055	1055	W	513-10/17NN-106 22-23 (1) 402 Jan		Cool	003	X							X		
8/25/22	0101	S	SB-11/MM-11@5)		לועט	004	\times							X		
8/31/33	1325	S	SB-11/MW-11@ao'-aa'	(1) 402 Jac	(oo)	GOS	X							X		
8/31/22 1330	1330	>	53-11 MW-11 @ 24-25'	(1) Yoz 5ar	(ooj	900	$\stackrel{\times}{\times}$							X		
elsels	1300	~	58-12/MW-12@5)	1) Yoz Jar	C40)	007	$\overrightarrow{\lambda}$					_	_	X		
इति प्रयादम्	245	S	SR-12 MIN-12 @ 25-25'	11)402500	cuoì	ಯಾ	$\stackrel{\sim}{\supset}$	<u>.</u>						\times		
8/31/24 1550)550	₹	58-12 MW-12 @ 25-37 (1) 425W	- 7	Cosl	acis	$\stackrel{\times}{\times}$							×		
8/31/22 1555	1555	S	SB-12/MW-12@ 29-30 (1) 4250	_	(00)	Olo	X							X		
Son 1 ce/se/s	1405	S	SB-13/MW-13@ 5)	_	Cool	011	$\stackrel{X}{\sim}$			_				X		
9)1/22	1630	S	58-13 imm-13 @ 22-23 (1) 402 Jan		COOI		X							X		
Date:	Time:	Relinquished by:	shed by:	Received by:	All camps	Date Time	Remarks	ks:		LA D	Dra-Tr	کی	pnal mar-mg	_ ~	(Boson)	P
1/0/1/2 140 UT	-					413122	Ì			_	A TA	1 4	8 5	K (50) (20)	3	age
		Sein dais	or Day.	+ C paragraphy	-	_								2		128 of
 * -	necessary,	samples sul	If necessary, samples submitted to Hall Environmental may be subcontracted to other accredited laboratories.	ocontracted to other ac	credited laboratorie	s. This serves as notice of this possibility. Any sub-contracted data will be clearly notated on the analytical report	possibilit	/. Any su	b-contra	sted data	will be	slearly n	otated o	on the ar	alytical report.	153

O	hain-	of-C	Chain-of-Custody Record	Turn-Around Time:	ime:		_											Receiv
Client:	Client: Freshum, 11C	1 m.	2	XStandard	□ Rush			美学派技	<u> </u>	HALL	_ / _ _		בול על			HALL ENVIRONMENTAL	¥ §	
		1		Project Name:					•		_	ן ר	ת ח] {		<u> </u>		
Mailing	Address	909	Mailing Address: 600 S, Rio Granck Suite A	Latera	x(5C-15	1		4901	www.ns 4901 Hawkins NE	www. ins N	. 8	nviroi Albuq	new	e. S } }	environmental.com Albuquerque, NM 87109	စ္က		D: 3/1
Azko	Aztecinim 87410	187		Project #: See notes	e notes			Tel.	Tel. 505-345-3975	45-39		Fax	505	Fax 505-345-4107	4107			1/202
Phone #	#:				\						An	Analysis Request	Red	uest				3 2 :.
email or	r Fax#: K	Sumn	email or Fax#: KSummerse ensolum, com	Project Manager: Ksummars	er: Ksurm	nars						[†] OS	:	(ţue				24:4
QA/QC Packa	QA/QC Package:		Conjection / Full Velidation							SWIS		: ԠO.		esdA				1 PM
Ola	Idalo		4 (rull validation)								_	2، ٦		que				_
Accreditation:	itation: AC	☐ Az Co ☐ Other	mpliance	Sampler: R.D. On Ice:	RDeechilly IV	No.		_				ON '	(A(Prese	_			
☐ EDD (Type)	(Type)_			# of Coolers:										Lm (7			•
	-			Cooler Temp _{(in}	J. H. (40 Giljin)	Cooler Tempination CF); 4-6-0.2-4.4 (°C)								olilo	ر ا			
Date	Time	Matrix	Sample Name	Container F	Preservative Type	HEALING.	BTEX /	08:H9T 9 1808	EDB (V	I sHA9	RCRA	Cl, F, 1	3) 0728	O istoT	Cul			
1/1/22		«	58-13/mw-13@ 25-27 (l il	(00)	013		1	\vdash			<u> </u>	<u> </u>		1			
9 1 32		S		1) 402]EC	Cool	OH	X	~							×			
Slaspa	1455	S		ί.	Cool	مرکام	×							,	×			
9/1/22	1345	S	34-95	1) Yoz Jer	(00)	016	X	\							×			
1/1/22	1350	S			(00)	017	\times	×							×			
र्घ इस	1345	S	SB-15@ 51		(00)	018	X	×							X			
21132	1600	~	22-24	(1) You Ju	Caul	<u></u>	×	×							X			
9/1122	1465	S		1) Yoz Sc	COD	020	×	\ \							×			
8/35/33	1128	Λ	SB-16@ 51	(1) Yoz-Jer	(00)	120	\overrightarrow{A}	X							$\overline{\mathbf{x}}$			
							+	+			-	-						
1/2/32	Time: 1709	Relinquished by	T C	Received by:	Hia: Campe	al3/22	Remarks:	ırks:			علي:	PM-TOM LONG PAYKY-RBAIS	P 3	m L RB	m Long ((APPROS)	(থ্যস্ত	Pag
Date:	Time:	Relinquished by:		Received by:	Via:	Date Time						ATE	<u>~</u> - <u>1</u>	2	N43548	<i>∞</i>		e 129 of
	f necessary,	samples su	if necessary, samples submitted to Hall Environmental may be subcontracted to other accredited laboratories.	intracted to other acc	redited laboratories	. This serves as notice of this possibility. Any sub-contracted data will be clearly notated on the analytical report.	lidissod	ity. Any	sub-con	tracted	data wil	l be cle	ndy nota	ted on t	he anal	fical report	ندا	153



Hall Environmental Analysis Laboratory 4901 Hawkins NE Albuquerque, NM 87109 TEL: 505-345-3975 FAX: 505-345-4107 Website: www.hallenvironmental.com

November 04, 2022

Kyle Summers ENSOLUM 606 S. Rio Grande Suite A Aztec, NM 87410

TEL: (903) 821-5603

FAX:

RE: Lateral 2C 15 Sump OrderNo.: 2210B10

Dear Kyle Summers:

Hall Environmental Analysis Laboratory received 6 sample(s) on 10/21/2022 for the analyses presented in the following report.

These were analyzed according to EPA procedures or equivalent. To access our accredited tests please go to www.hallenvironmental.com or the state specific web sites. In order to properly interpret your results, it is imperative that you review this report in its entirety. See the sample checklist and/or the Chain of Custody for information regarding the sample receipt temperature and preservation. Data qualifiers or a narrative will be provided if the sample analysis or analytical quality control parameters require a flag. When necessary, data qualifiers are provided on both the sample analysis report and the QC summary report, both sections should be reviewed. All samples are reported, as received, unless otherwise indicated. Lab measurement of analytes considered field parameters that require analysis within 15 minutes of sampling such as pH and residual chlorine are qualified as being analyzed outside of the recommended holding time.

Please don't hesitate to contact HEAL for any additional information or clarifications.

ADHS Cert #AZ0682 -- NMED-DWB Cert #NM9425 -- NMED-Micro Cert #NM0901

Sincerely,

Andy Freeman

Laboratory Manager

Indes

4901 Hawkins NE

Albuquerque, NM 87109

Date Reported: 11/4/2022

Hall Environmental Analysis Laboratory, Inc.

CLIENT: ENSOLUM Client Sample ID: MW-8

 Project:
 Lateral 2C 15 Sump
 Collection Date: 10/20/2022 10:50:00 AM

 Lab ID:
 2210B10-001
 Matrix: AQUEOUS
 Received Date: 10/21/2022 6:40:00 AM

Analyses	Result	RL	Qual Units	DF	Date Analyzed	Batch
EPA METHOD 8260: VOLATILES SHORT LIST					Analyst	: JR
Benzene	ND	1.0	μg/L	1	10/31/2022 7:33:53 PM	R92220
Toluene	ND	1.0	μg/L	1	10/31/2022 7:33:53 PM	R92220
Ethylbenzene	ND	1.0	μg/L	1	10/31/2022 7:33:53 PM	R92220
Xylenes, Total	ND	1.5	μg/L	1	10/31/2022 7:33:53 PM	R92220
Surr: Dibromofluoromethane	120	70-130	%Rec	1	10/31/2022 7:33:53 PM	R92220
Surr: Toluene-d8	96.4	70-130	%Rec	1	10/31/2022 7:33:53 PM	R92220

Refer to the QC Summary report and sample login checklist for flagged QC data and preservation information.

Qualifiers:

- * Value exceeds Maximum Contaminant Level.
- D Sample Diluted Due to Matrix
- H Holding times for preparation or analysis exceeded
- ND Not Detected at the Reporting Limit
- PQL Practical Quanitative Limit
- S % Recovery outside of standard limits. If undiluted results may be estimated.
- B Analyte detected in the associated Method Blank
- E Above Quantitation Range/Estimated Value
- J Analyte detected below quantitation limits
- P Sample pH Not In Range RL Reporting Limit
 - pple pH Not In Range
 outing Limit Page 1 of 7

CLIENT: ENSOLUM

Analytical Report

Lab Order **2210B10**Date Reported: **11/4/2022**

Hall Environmental Analysis Laboratory, Inc.

Client Sample ID: MW-7

 Project:
 Lateral 2C 15 Sump
 Collection Date: 10/20/2022 11:20:00 AM

 Lab ID:
 2210B10-002
 Matrix: AQUEOUS
 Received Date: 10/21/2022 6:40:00 AM

Analyses Result **RL Oual Units DF** Date Analyzed **Batch EPA METHOD 8260: VOLATILES SHORT LIST** Analyst: JR Benzene ND 1.0 μg/L 10/31/2022 8:02:22 PM R92220 Toluene ND 1.0 μg/L 10/31/2022 8:02:22 PM R92220 1 Ethylbenzene ND 1.0 μg/L 10/31/2022 8:02:22 PM R92220 Xylenes, Total ND 1.5 μg/L 1 10/31/2022 8:02:22 PM R92220 Surr: Dibromofluoromethane 131 70-130 %Rec 10/31/2022 8:02:22 PM R92220 Surr: Toluene-d8 94.9 70-130 %Rec 1 10/31/2022 8:02:22 PM R92220

Refer to the QC Summary report and sample login checklist for flagged QC data and preservation information.

Qualifiers:

- * Value exceeds Maximum Contaminant Level.
- D Sample Diluted Due to Matrix
- H Holding times for preparation or analysis exceeded
- ND Not Detected at the Reporting Limit
- PQL Practical Quanitative Limit
- S % Recovery outside of standard limits. If undiluted results may be estimated.
- B Analyte detected in the associated Method Blank
- E Above Quantitation Range/Estimated Value
 J Analyte detected below quantitation limits
- P Sample pH Not In Range
- RL Reporting Limit

Page 2 of 7

Date Reported: 11/4/2022

Hall Environmental Analysis Laboratory, Inc.

CLIENT: ENSOLUM Client Sample ID: MW-6

 Project:
 Lateral 2C 15 Sump
 Collection Date: 10/20/2022 11:50:00 AM

 Lab ID:
 2210B10-003
 Matrix: AQUEOUS
 Received Date: 10/21/2022 6:40:00 AM

Analyses	Result	RL	Qual Units	DF	Date Analyzed	Batch
EPA METHOD 8260: VOLATILES SHORT LIST					Analyst	: JR
Benzene	ND	1.0	μg/L	1	10/31/2022 8:30:57 PM	R92220
Toluene	ND	1.0	μg/L	1	10/31/2022 8:30:57 PM	R92220
Ethylbenzene	ND	1.0	μg/L	1	10/31/2022 8:30:57 PM	R92220
Xylenes, Total	ND	1.5	μg/L	1	10/31/2022 8:30:57 PM	R92220
Surr: Dibromofluoromethane	128	70-130	%Rec	1	10/31/2022 8:30:57 PM	R92220
Surr: Toluene-d8	97.9	70-130	%Rec	1	10/31/2022 8:30:57 PM	R92220

Refer to the QC Summary report and sample login checklist for flagged QC data and preservation information.

Qualifiers:

- * Value exceeds Maximum Contaminant Level.
- D Sample Diluted Due to Matrix
- H Holding times for preparation or analysis exceeded
- ND Not Detected at the Reporting Limit
- PQL Practical Quanitative Limit
- S % Recovery outside of standard limits. If undiluted results may be estimated.
- B Analyte detected in the associated Method Blank
- E Above Quantitation Range/Estimated Value
- J Analyte detected below quantitation limits
- P Sample pH Not In Range
- RL Reporting Limit

Page 3 of 7

Date Reported: 11/4/2022

Hall Environmental Analysis Laboratory, Inc.

CLIENT: ENSOLUM Client Sample ID: MW-10

 Project:
 Lateral 2C 15 Sump
 Collection Date: 10/20/2022 12:20:00 PM

 Lab ID:
 2210B10-004
 Matrix: AQUEOUS
 Received Date: 10/21/2022 6:40:00 AM

Analyses	Result	RL (Qual Units	DF	Date Analyzed	Batch
EPA METHOD 8260: VOLATILES SHORT LIST					Analyst	: JR
Benzene	ND	1.0	μg/L	1	10/31/2022 8:59:41 PM	R92220
Toluene	ND	1.0	μg/L	1	10/31/2022 8:59:41 PM	R92220
Ethylbenzene	ND	1.0	μg/L	1	10/31/2022 8:59:41 PM	R92220
Xylenes, Total	ND	1.5	μg/L	1	10/31/2022 8:59:41 PM	R92220
Surr: Dibromofluoromethane	128	70-130	%Rec	1	10/31/2022 8:59:41 PM	R92220
Surr: Toluene-d8	97.0	70-130	%Rec	1	10/31/2022 8:59:41 PM	R92220

Refer to the QC Summary report and sample login checklist for flagged QC data and preservation information.

Qualifiers:

- * Value exceeds Maximum Contaminant Level.
- D Sample Diluted Due to Matrix
- H Holding times for preparation or analysis exceeded
- ND Not Detected at the Reporting Limit
- PQL Practical Quanitative Limit
- S % Recovery outside of standard limits. If undiluted results may be estimated.
- B Analyte detected in the associated Method Blank
- E Above Quantitation Range/Estimated Value
- J Analyte detected below quantitation limits
- P Sample pH Not In Range
- RL Reporting Limit

Page 4 of 7

Date Reported: 11/4/2022

Hall Environmental Analysis Laboratory, Inc.

CLIENT: ENSOLUM Client Sample ID: MW-2

 Project:
 Lateral 2C 15 Sump
 Collection Date: 10/20/2022 12:50:00 PM

 Lab ID:
 2210B10-005
 Matrix: AQUEOUS
 Received Date: 10/21/2022 6:40:00 AM

Analyses	Result	RL	Qual Units	DF	Date Analyzed	Batch
EPA METHOD 8260: VOLATILES SHORT LIST					Analyst	: JR
Benzene	1.2	1.0	μg/L	1	10/31/2022 9:28:22 PM	R92220
Toluene	ND	1.0	μg/L	1	10/31/2022 9:28:22 PM	R92220
Ethylbenzene	ND	1.0	μg/L	1	10/31/2022 9:28:22 PM	R92220
Xylenes, Total	ND	1.5	μg/L	1	10/31/2022 9:28:22 PM	R92220
Surr: Dibromofluoromethane	115	70-130	%Rec	1	10/31/2022 9:28:22 PM	R92220
Surr: Toluene-d8	97.5	70-130	%Rec	1	10/31/2022 9:28:22 PM	R92220

Refer to the QC Summary report and sample login checklist for flagged QC data and preservation information.

Qualifiers:

- * Value exceeds Maximum Contaminant Level.
- D Sample Diluted Due to Matrix
- H Holding times for preparation or analysis exceeded
- ND Not Detected at the Reporting Limit
- PQL Practical Quanitative Limit
- S % Recovery outside of standard limits. If undiluted results may be estimated.
- B Analyte detected in the associated Method Blank
- E Above Quantitation Range/Estimated Value
 J Analyte detected below quantitation limits
- P Sample pH Not In Range
- RL Reporting Limit

ole pH Not In Range rting Limit Page 5 of 7

Date Reported: 11/4/2022

Hall Environmental Analysis Laboratory, Inc.

CLIENT: ENSOLUM Client Sample ID: MW-4

 Project:
 Lateral 2C 15 Sump
 Collection Date: 10/20/2022 1:20:00 PM

 Lab ID:
 2210B10-006
 Matrix: AQUEOUS
 Received Date: 10/21/2022 6:40:00 AM

Analyses	Result	RL Q	Qual Units	DF	Date Analyzed	Batch
EPA METHOD 8260: VOLATILES SHORT LIST					Analyst	: JR
Benzene	ND	1.0	μg/L	1	10/31/2022 9:56:56 PM	R92220
Toluene	ND	1.0	μg/L	1	10/31/2022 9:56:56 PM	R92220
Ethylbenzene	ND	1.0	μg/L	1	10/31/2022 9:56:56 PM	R92220
Xylenes, Total	ND	1.5	μg/L	1	10/31/2022 9:56:56 PM	R92220
Surr: Dibromofluoromethane	119	70-130	%Rec	1	10/31/2022 9:56:56 PM	R92220
Surr: Toluene-d8	96.7	70-130	%Rec	1	10/31/2022 9:56:56 PM	R92220

Refer to the QC Summary report and sample login checklist for flagged QC data and preservation information.

Qualifiers:

- * Value exceeds Maximum Contaminant Level.
- D Sample Diluted Due to Matrix
- H Holding times for preparation or analysis exceeded
- ND Not Detected at the Reporting Limit
- PQL Practical Quanitative Limit
- S % Recovery outside of standard limits. If undiluted results may be estimated.
- B Analyte detected in the associated Method Blank
- E Above Quantitation Range/Estimated Value
- J Analyte detected below quantitation limits
- RL Reporting Limit

Sample pH Not In Range
Reporting Limit Page 6 of 7

Hall Environmental Analysis Laboratory, Inc.

WO#: **2210B10 04-Nov-22**

Client: ENSOLUM

Project: Lateral 2C 15 Sump

Sample ID: 100ng lcs4	SampT	ype: LC	S4	Tes	tCode: EF	PA Method	8260: Volatile	s Short Li	st	
Client ID: BatchQC	Batch	n ID: R9 2	2220	F	RunNo: 92	2220				
Prep Date:	Analysis D	Date: 10	/31/2022	5	SeqNo: 33	312740	Units: µg/L			
Analyte	Result	PQL	SPK value	SPK Ref Val	%REC	LowLimit	HighLimit	%RPD	RPDLimit	Qual
Benzene	24	1.0	20.00	0	118	80	120			
Toluene	22	1.0	20.00	0	110	80	120			
Ethylbenzene	22	1.0	20.00	0	110	80	120			
Xylenes, Total	68	1.5	60.00	0	114	80	120			
Surr: 4-Bromofluorobenzene	10		10.00		100	70	130			
Surr: Dibromofluoromethane	12		10.00		122	70	130			
Surr: Toluene-d8	9.7		10.00		97.4	70	130			

Sample ID: mb	SampT	уре: МЕ	BLK	Tes	stCode: EF	PA Method	8260: Volatile	s Short Li	st	
Client ID: PBW	Batcl	n ID: R9 :	2220	F	RunNo: 92	2220				
Prep Date:	Analysis D	Date: 10	/31/2022	5	SeqNo: 3;	312796	Units: µg/L			
Analyte	Result	PQL	SPK value	SPK Ref Val	%REC	LowLimit	HighLimit	%RPD	RPDLimit	Qual
Benzene	ND	1.0								
Toluene	ND	1.0								
Ethylbenzene	ND	1.0								
Xylenes, Total	ND	1.5								
Surr: 4-Bromofluorobenzene	10		10.00		101	70	130			
Surr: Dibromofluoromethane	12		10.00		120	70	130			
Surr: Toluene-d8	9.7		10.00		97.4	70	130			

Qualifiers:

- Value exceeds Maximum Contaminant Level.
- D Sample Diluted Due to Matrix
- H Holding times for preparation or analysis exceeded
- ND Not Detected at the Reporting Limit
- PQL Practical Quanitative Limit
- B Analyte detected in the associated Method Blank
- E Above Quantitation Range/Estimated Value
- J Analyte detected below quantitation limits
- P Sample pH Not In Range
- RL Reporting Limit

Page 7 of 7



Hall Environmental Analysis Laboratory 4901 Hawkins NE Albuquerque, NM 87109

TEL: 505-345-3975 FAX: 505-345-4107 Website: www.hallenvironmental.com

Sample Log-In Check List

Client Name: ENSOLUM	Work Order Nun	nber: 2210B10		RcptNo:	1
Received By: Juan Rojas	10/21/2022 6:40:0	0 AM	Grandy.		
Completed By: Tracy Casarrubias	10/21/2022 9:19:4	7 AM			
Reviewed By: & colube					
Chain of Custody					
1. Is Chain of Custody complete?		Yes 🗸	No 🗌	Not Present	
2. How was the sample delivered?		Courier			
Log In 3. Was an attempt made to cool the samples	2	Yes 🗸	No 🗆	NA 🗆	
was an attempt made to cool the samples	r	Yes 💌	NO 🗀	NA 🗌	
4. Were all samples received at a temperature	e of >0° C to 6.0°C	Yes 🗸	No 🗌	NA 🗆	
5. Sample(s) in proper container(s)?		Yes 🗸	No 🗆		
S. Sufficient sample volume for indicated test(s)?	Yes 🗹	No 🗆		
7. Are samples (except VOA and ONG) prope	rly preserved?	Yes 🗸	No 🗌		
B. Was preservative added to bottles?		Yes	No 🗹	NA 🗆	
Received at least 1 vial with headspace <1/	4" for AQ VOA?	Yes 🗸	No 🗌	NA 🗆	
0. Were any sample containers received brok	en?	Yes	No 🗸	# of preserved	/
Does paperwork match bottle labels? (Note discrepancies on chain of custody)		Yes 🗹	No 🗆	bottles checked for pH: (<2 or ≥	12 unless noted)
2. Are matrices correctly identified on Chain of	Custody?	Yes 🗸	No 🗌	Adjusted?	•
Is it clear what analyses were requested?		Yes 🗸	No 🗆		
4. Were all holding times able to be met? (If no, notify customer for authorization.)		Yes 🗹	No 🗆	Checked by: K	Pa 10.21
pecial Handling (if applicable)					
5. Was client notified of all discrepancies with	this order?	Yes	No 🗌	NA 🗹	
Person Notified:	Date		*		
By Whom:	Via:	eMail F	hone Fax	In Person	
Regarding: Client Instructions:					
6. Additional remarks:					
7. Cooler Information Cooler No Temp °C Condition S	eal Intact Seal No	Seal Date	Signed Dy		
1 1.6 Good Ye		Seal Date	Signed By		



Hall Environmental Analysis Laboratory 4901 Hawkins NE Albuquerque, NM 87109 TEL: 505-345-3975 FAX: 505-345-4107 Website: www.hallenvironmental.com

November 08, 2022

Kyle Summers ENSOLUM 606 S. Rio Grande Suite A Aztec, NM 87410

TEL: (903) 821-5603

FAX:

RE: Lateral 2C 15 Sump OrderNo.: 2210B63

Dear Kyle Summers:

Hall Environmental Analysis Laboratory received 7 sample(s) on 10/22/2022 for the analyses presented in the following report.

These were analyzed according to EPA procedures or equivalent. To access our accredited tests please go to www.hallenvironmental.com or the state specific web sites. In order to properly interpret your results, it is imperative that you review this report in its entirety. See the sample checklist and/or the Chain of Custody for information regarding the sample receipt temperature and preservation. Data qualifiers or a narrative will be provided if the sample analysis or analytical quality control parameters require a flag. When necessary, data qualifiers are provided on both the sample analysis report and the QC summary report, both sections should be reviewed. All samples are reported, as received, unless otherwise indicated. Lab measurement of analytes considered field parameters that require analysis within 15 minutes of sampling such as pH and residual chlorine are qualified as being analyzed outside of the recommended holding time.

Please don't hesitate to contact HEAL for any additional information or clarifications.

ADHS Cert #AZ0682 -- NMED-DWB Cert #NM9425 -- NMED-Micro Cert #NM0901

Sincerely,

Andy Freeman

Laboratory Manager

Indes

4901 Hawkins NE

Albuquerque, NM 87109

Date Reported: 11/8/2022

Hall Environmental Analysis Laboratory, Inc.

CLIENT: ENSOLUM Client Sample ID: MW-11

 Project:
 Lateral 2C 15 Sump
 Collection Date: 10/21/2022 9:25:00 AM

 Lab ID:
 2210B63-001
 Matrix: AQUEOUS
 Received Date: 10/22/2022 7:45:00 AM

Analyses Result **RL Qual Units DF** Date Analyzed **Batch EPA METHOD 8260: VOLATILES SHORT LIST** Analyst: JR Benzene ND 2.0 μg/L 10/31/2022 10:25:31 PM R92220 Toluene ND 2.0 μg/L 2 10/31/2022 10:25:31 PM R92220 Ethylbenzene ND 2.0 μg/L 10/31/2022 10:25:31 PM R92220 Xylenes, Total ND 3.0 μg/L 2 10/31/2022 10:25:31 PM R92220 Surr: Dibromofluoromethane 133 70-130 %Rec 2 10/31/2022 10:25:31 PM R92220 Surr: Toluene-d8 93.7 70-130 %Rec 10/31/2022 10:25:31 PM R92220

Refer to the QC Summary report and sample login checklist for flagged QC data and preservation information.

Qualifiers:

- Value exceeds Maximum Contaminant Level.
- D Sample Diluted Due to Matrix
- H Holding times for preparation or analysis exceeded
- ND Not Detected at the Reporting Limit
- PQL Practical Quanitative Limit
- S % Recovery outside of standard limits. If undiluted results may be estimated.
- B Analyte detected in the associated Method Blank
- E Above Quantitation Range/Estimated Value
- J Analyte detected below quantitation limits
- P Sample pH Not In Range
- RL Reporting Limit

Page 1 of 10

Date Reported: 11/8/2022

Hall Environmental Analysis Laboratory, Inc.

CLIENT: ENSOLUM Client Sample ID: MW-14

 Project:
 Lateral 2C 15 Sump
 Collection Date: 10/21/2022 9:55:00 AM

 Lab ID:
 2210B63-002
 Matrix: AQUEOUS
 Received Date: 10/22/2022 7:45:00 AM

Analyses Result **RL Oual Units DF** Date Analyzed **Batch EPA METHOD 8260: VOLATILES SHORT LIST** Analyst: JR Benzene ND 2.0 μg/L 11/1/2022 12:48:24 AM B92220 Toluene ND 2.0 μg/L 11/1/2022 12:48:24 AM B92220 Ethylbenzene ND 2.0 μg/L 11/1/2022 12:48:24 AM B92220 Xylenes, Total ND 3.0 μg/L 2 11/1/2022 12:48:24 AM B92220 Surr: Dibromofluoromethane 128 70-130 %Rec 2 11/1/2022 12:48:24 AM B92220 Surr: Toluene-d8 93.8 70-130 %Rec 11/1/2022 12:48:24 AM B92220

Refer to the QC Summary report and sample login checklist for flagged QC data and preservation information.

Qualifiers:

* Value exceeds Maximum Contaminant Level.

D Sample Diluted Due to Matrix

H Holding times for preparation or analysis exceeded

ND Not Detected at the Reporting Limit

PQL Practical Quanitative Limit

S % Recovery outside of standard limits. If undiluted results may be estimated.

B Analyte detected in the associated Method Blank

E Above Quantitation Range/Estimated Value
 J Analyte detected below quantitation limits

P Sample pH Not In Range

RL Reporting Limit

pie pri Not in Range
Page 2 of 10

Date Reported: 11/8/2022

Hall Environmental Analysis Laboratory, Inc.

CLIENT: ENSOLUM Client Sample ID: MW-13

 Project:
 Lateral 2C 15 Sump
 Collection Date: 10/21/2022 10:25:00 AM

 Lab ID:
 2210B63-003
 Matrix: AQUEOUS
 Received Date: 10/22/2022 7:45:00 AM

Analyses	Result	RL	Qual Units	DF	Date Analyzed	Batch
EPA METHOD 8260: VOLATILES SHORT LIST					Analyst	: JR
Benzene	ND	10	μg/L	10	11/1/2022 11:35:35 AM	R92244
Toluene	490	10	μg/L	10	11/1/2022 11:35:35 AM	R92244
Ethylbenzene	300	10	μg/L	10	11/1/2022 11:35:35 AM	R92244
Xylenes, Total	2800	150	μg/L	100	11/3/2022 4:20:00 PM	SL92308
Surr: Dibromofluoromethane	96.9	70-130	%Rec	10	11/1/2022 11:35:35 AM	R92244
Surr: Toluene-d8	92.7	70-130	%Rec	10	11/1/2022 11:35:35 AM	R92244

Refer to the QC Summary report and sample login checklist for flagged QC data and preservation information.

Qualifiers:

- * Value exceeds Maximum Contaminant Level.
- D Sample Diluted Due to Matrix
- H Holding times for preparation or analysis exceeded
- ND Not Detected at the Reporting Limit
- PQL Practical Quanitative Limit
- S % Recovery outside of standard limits. If undiluted results may be estimated.
- B Analyte detected in the associated Method Blank
- E Above Quantitation Range/Estimated Value
- J Analyte detected below quantitation limits
- P Sample pH Not In Range
- RL Reporting Limit

Page 3 of 10

Date Reported: 11/8/2022

Hall Environmental Analysis Laboratory, Inc.

CLIENT: ENSOLUM Client Sample ID: MW-5

Project: Lateral 2C 15 Sump **Collection Date:** 10/21/2022 10:55:00 AM Lab ID: 2210B63-004 Matrix: AQUEOUS Received Date: 10/22/2022 7:45:00 AM

Analyses	Result	RL	Qual Units	DF	Date Analyzed	Batch
EPA METHOD 8260: VOLATILES SHORT LIST					Analyst	:: JR
Benzene	6.0	1.0	μg/L	1	11/1/2022 2:42:49 AM	B92220
Toluene	ND	1.0	μg/L	1	11/1/2022 2:42:49 AM	B92220
Ethylbenzene	2.3	1.0	μg/L	1	11/1/2022 2:42:49 AM	B92220
Xylenes, Total	6.2	1.5	μg/L	1	11/1/2022 2:42:49 AM	B92220
Surr: Dibromofluoromethane	114	70-130	%Rec	1	11/1/2022 2:42:49 AM	B92220
Surr: Toluene-d8	97.6	70-130	%Rec	1	11/1/2022 2:42:49 AM	B92220

Refer to the QC Summary report and sample login checklist for flagged QC data and preservation information.

Qualifiers:

- Value exceeds Maximum Contaminant Level.
- D Sample Diluted Due to Matrix
- H Holding times for preparation or analysis exceeded
- ND Not Detected at the Reporting Limit
- PQL Practical Quanitative Limit
- % Recovery outside of standard limits. If undiluted results may be estimated.
- Analyte detected in the associated Method Blank
- Е Above Quantitation Range/Estimated Value
- Analyte detected below quantitation limits Sample pH Not In Range
- RL Reporting Limit

Page 4 of 10

Date Reported: 11/8/2022

Hall Environmental Analysis Laboratory, Inc.

CLIENT: ENSOLUM Client Sample ID: MW-3

 Project:
 Lateral 2C 15 Sump
 Collection Date: 10/21/2022 11:25:00 AM

 Lab ID:
 2210B63-005
 Matrix: AQUEOUS
 Received Date: 10/22/2022 7:45:00 AM

Analyses	Result	RL (Qual Units	DF	Date Analyzed	Batch
EPA METHOD 8260: VOLATILES SHORT LIST					Analyst	:: JR
Benzene	58	1.0	μg/L	1	11/1/2022 3:11:28 AM	B92220
Toluene	ND	1.0	μg/L	1	11/1/2022 3:11:28 AM	B92220
Ethylbenzene	12	1.0	μg/L	1	11/1/2022 3:11:28 AM	B92220
Xylenes, Total	2.5	1.5	μg/L	1	11/1/2022 3:11:28 AM	B92220
Surr: Dibromofluoromethane	121	70-130	%Rec	1	11/1/2022 3:11:28 AM	B92220
Surr: Toluene-d8	99.5	70-130	%Rec	1	11/1/2022 3:11:28 AM	B92220

Refer to the QC Summary report and sample login checklist for flagged QC data and preservation information.

Qualifiers:

- * Value exceeds Maximum Contaminant Level.
- D Sample Diluted Due to Matrix
- H Holding times for preparation or analysis exceeded
- ND Not Detected at the Reporting Limit
- PQL Practical Quanitative Limit
- S % Recovery outside of standard limits. If undiluted results may be estimated.
- B Analyte detected in the associated Method Blank
- E Above Quantitation Range/Estimated Value
 J Analyte detected below quantitation limits
- P Sample pH Not In Range
- RL Reporting Limit

Page 5 of 10

Date Reported: 11/8/2022

Hall Environmental Analysis Laboratory, Inc.

CLIENT: ENSOLUM Client Sample ID: MW-9

Project: Lateral 2C 15 Sump **Collection Date:** 10/21/2022 11:55:00 AM Lab ID: 2210B63-006 Matrix: AQUEOUS Received Date: 10/22/2022 7:45:00 AM

Analyses	Result	RL Q	ual Units	DF	Date Analyzed	Batch
EPA METHOD 8260: VOLATILES SHORT LIST					Analyst	: JR
Benzene	49	1.0	μg/L	1	11/1/2022 3:40:09 AM	B92220
Toluene	57	1.0	μg/L	1	11/1/2022 3:40:09 AM	B92220
Ethylbenzene	3.9	1.0	μg/L	1	11/1/2022 3:40:09 AM	B92220
Xylenes, Total	30	1.5	μg/L	1	11/1/2022 3:40:09 AM	B92220
Surr: Dibromofluoromethane	118	70-130	%Rec	1	11/1/2022 3:40:09 AM	B92220
Surr: Toluene-d8	92.6	70-130	%Rec	1	11/1/2022 3:40:09 AM	B92220

Refer to the QC Summary report and sample login checklist for flagged QC data and preservation information.

Qualifiers:

- Value exceeds Maximum Contaminant Level.
- D Sample Diluted Due to Matrix
- H Holding times for preparation or analysis exceeded
- ND Not Detected at the Reporting Limit
- PQL Practical Quanitative Limit
- % Recovery outside of standard limits. If undiluted results may be estimated.
- Analyte detected in the associated Method Blank
- Е Above Quantitation Range/Estimated Value
- Analyte detected below quantitation limits Sample pH Not In Range
- RL Reporting Limit

Page 6 of 10

Date Reported: 11/8/2022

Hall Environmental Analysis Laboratory, Inc.

CLIENT: ENSOLUM Client Sample ID: MW-12

 Project:
 Lateral 2C 15 Sump
 Collection Date: 10/21/2022 12:35:00 PM

 Lab ID:
 2210B63-007
 Matrix: AQUEOUS
 Received Date: 10/22/2022 7:45:00 AM

Analyses	Result	RL	Qual Units	DF	Date Analyzed	Batch
EPA METHOD 8260: VOLATILES SHORT LIST					Analyst	t: JR
Benzene	ND	1.0	μg/L	1	11/1/2022 4:08:45 AM	B92220
Toluene	ND	1.0	μg/L	1	11/1/2022 4:08:45 AM	B92220
Ethylbenzene	ND	1.0	μg/L	1	11/1/2022 4:08:45 AM	B92220
Xylenes, Total	ND	1.5	μg/L	1	11/1/2022 4:08:45 AM	B92220
Surr: Dibromofluoromethane	127	70-130	%Rec	1	11/1/2022 4:08:45 AM	B92220
Surr: Toluene-d8	94.4	70-130	%Rec	1	11/1/2022 4:08:45 AM	B92220

Refer to the QC Summary report and sample login checklist for flagged QC data and preservation information.

Qualifiers:

- * Value exceeds Maximum Contaminant Level.
- D Sample Diluted Due to Matrix
- H Holding times for preparation or analysis exceeded
- ND Not Detected at the Reporting Limit
- PQL Practical Quanitative Limit
- S % Recovery outside of standard limits. If undiluted results may be estimated.
- B Analyte detected in the associated Method Blank
- E Above Quantitation Range/Estimated Value
 J Analyte detected below quantitation limits
- P Sample pH Not In Range
- RL Reporting Limit

Page 7 of 10

Hall Environmental Analysis Laboratory, Inc.

WO#: **2210B63** *08-Nov-22*

Client: ENSOLUM

Project: Lateral 2C 15 Sump

Sample ID: 100ng lcs4	SampT	SampType: LCS4 TestCode: EPA Method 8260: Volatiles Short List								
Client ID: BatchQC	Batcl	Batch ID: R92220 RunNo: 92220								
Prep Date:	Analysis D	Date: 10	/31/2022	9	SeqNo: 33	312740	Units: µg/L			
Analyte	Result	PQL	SPK value	SPK Ref Val	%REC	LowLimit	HighLimit	%RPD	RPDLimit	Qual
Benzene	24	1.0	20.00	0	118	80	120			
Toluene	22	1.0	20.00	0	110	80	120			
Ethylbenzene	22	1.0	20.00	0	110	80	120			
Xylenes, Total	68	1.5	60.00	0	114	80	120			
Surr: 4-Bromofluorobenzene	10		10.00		100	70	130			
Surr: Dibromofluoromethane	12		10.00		122	70	130			
Surr: Toluene-d8	9.7		10.00		97.4	70	130			

Sample ID: 100ng lcs4 2	SampT	ype: LC	S4	Tes	tCode: EF	PA Method	8260: Volatile	s Short Li	st	
Client ID: BatchQC	Batcl	n ID: B9	2220	F	RunNo: 92	2220				
Prep Date:	Analysis D	Date: 10	/31/2022	;	SeqNo: 33	312741	Units: µg/L			
Analyte	Result	PQL	SPK value	SPK Ref Val	%REC	LowLimit	HighLimit	%RPD	RPDLimit	Qual
Benzene	25	1.0	20.00	0	127	80	120			S
Toluene	22	1.0	20.00	0	111	80	120			
Ethylbenzene	22	1.0	20.00	0	111	80	120			
Xylenes, Total	67	1.5	60.00	0	112	80	120			
Surr: 4-Bromofluorobenzene	9.3		10.00		92.7	70	130			
Surr: Dibromofluoromethane	13		10.00		129	70	130			
Surr: Toluene-d8	9.4		10.00		94.0	70	130			

Sample ID: 2210b63-002ams	Samp1	SampType: MS TestCode: EPA Method 8260: Volatiles Short List								
Client ID: MW-14	Batcl	n ID: B9	2220	F	RunNo: 92220					
Prep Date:	Analysis [Date: 11	/1/2022	9	SeqNo: 33	312786	Units: µg/L			
Analyte	Result	PQL	SPK value	SPK Ref Val	%REC	LowLimit	HighLimit	%RPD	RPDLimit	Qual
Benzene	52	2.0	40.00	0	130	70	130			S
Toluene	46	2.0	40.00	0	114	70	130			
Surr: 4-Bromofluorobenzene	19		20.00		96.6	70	130			
Surr: Dibromofluoromethane	26		20.00		130	70	130			S
Surr: Toluene-d8	19		20.00		96.5	70	130			

Sample ID: 2210b63-002amsd	SampT	ype: MS	D	Tes	tCode: EF	PA Method	8260: Volatile	s Short Li	st	
Client ID: MW-14	Batch	n ID: B9 2	2220	F	RunNo: 92	2220				
Prep Date:	Analysis D	ate: 11	/1/2022	9	SeqNo: 33	312787	Units: µg/L			
Analyte	Result	PQL	SPK value	SPK Ref Val	%REC	LowLimit	HighLimit	%RPD	RPDLimit	Qual
Benzene	50	2.0	40.00	0	125	70	130	4.26	20	
DONEONO	00	2.0	+0.00	U	123	70	130	4.20	20	
Toluene	43	2.0	40.00	0	109	70	130	4.71	20	

Qualifiers:

- Value exceeds Maximum Contaminant Level.
- D Sample Diluted Due to Matrix
- H Holding times for preparation or analysis exceeded
- ND Not Detected at the Reporting Limit
- PQL Practical Quanitative Limit
- S % Recovery outside of standard limits. If undiluted results may be estimated.
- B Analyte detected in the associated Method Blank
- E Above Quantitation Range/Estimated Value
- J Analyte detected below quantitation limits
- P Sample pH Not In Range
- RL Reporting Limit

Page 8 of 10

Hall Environmental Analysis Laboratory, Inc.

SampType: MBLK

WO#: **2210B63**

08-Nov-22

Client: ENSOLUM

Sample ID: mb

Project: Lateral 2C 15 Sump

Sample ID: 2210b63-002amsd	SampT	уре: МS	SD	Tes	tCode: EF	PA Method	8260: Volatile	s Short Li	st	
Client ID: MW-14	Batch	n ID: B9	2220	F	RunNo: 92	2220				
Prep Date:	Analysis D)ate: 11	/1/2022	9	SeqNo: 33	312787	Units: µg/L			
Analyte	Result	PQL	SPK value	SPK Ref Val	%REC	LowLimit	HighLimit	%RPD	RPDLimit	Qual
Surr: Dibromofluoromethane	26		20.00		131	70	130	0	0	S
Surr: Toluene-d8	19		20.00		95.9	70	130	0	0	

TestCode: EPA Method 8260: Volatiles Short List

Campioner mile	C ap.	,,,,,,,,,,,,,,,,,,,,,,,,,,,,,,,,,,,,,,,		. 00		,ouou	0200: 10:ati:10	O OO. t =.		
Client ID: PBW	Batcl	h ID: R9	2220	F	RunNo: 92	2220				
Prep Date:	Analysis [Date: 10	/31/2022		SeqNo: 3	312796	Units: µg/L			
Analyte	Result	PQL	SPK value	SPK Ref Val	%REC	LowLimit	HighLimit	%RPD	RPDLimit	Qual
Benzene	ND	1.0								
Toluene	ND	1.0								
Ethylbenzene	ND	1.0								
Xylenes, Total	ND	1.5								
Surr: 4-Bromofluorobenzene	10		10.00		101	70	130			
Surr: Dibromofluoromethane	12		10.00		120	70	130			
Surr: Toluene-d8	9.7		10.00		97.4	70	130			

Sample ID: mb2	Sampl	ype: ME	BLK	I es	stCode: EF	PA Method	8260: Volatile	s Short Li	st	
Client ID: PBW	Batcl	h ID: B9	2220	F	RunNo: 92	2220				
Prep Date:	Analysis [Date: 11	/1/2022	5	SeqNo: 33	312798	Units: µg/L			
Analyte	Result	PQL	SPK value	SPK Ref Val	%REC	LowLimit	HighLimit	%RPD	RPDLimit	Qual
Benzene	ND	1.0								
Toluene	ND	1.0								
Ethylbenzene	ND	1.0								
Xylenes, Total	ND	1.5								
Surr: 4-Bromofluorobenzene	9.1		10.00		91.4	70	130			
Surr: Dibromofluoromethane	13		10.00		125	70	130			
Surr: Toluene-d8	9.4		10.00		94.0	70	130			

Sample ID: 100ng Ics4	SampT	ype: LC	S	Tes	tCode: EF	PA Method	8260: Volatile	s Short Li	st	
Client ID: LCSW	Batcl	n ID: R9 2	2244	F	RunNo: 92	2244				
Prep Date:	Analysis [Date: 11	/1/2022	5	SeqNo: 33	313193	Units: µg/L			
Analyte	Result	PQL	SPK value	SPK Ref Val	%REC	LowLimit	HighLimit	%RPD	RPDLimit	Qual
Benzene	25	1.0	20.00	0	123	70	130			
Toluene	23	1.0	20.00	0	113	70	130			
1,2-Dichloroethane-d4	13	0	10.00	0	130	70	130			
Surr: 4-Bromofluorobenzene	9.5		10.00		95.1	70	130			
Surr: Dibromofluoromethane	12		10.00		125	70	130			
Surr: Toluene-d8	9.6		10.00		95.9	70	130			

Qualifiers:

- Value exceeds Maximum Contaminant Level.
- D Sample Diluted Due to Matrix
- H Holding times for preparation or analysis exceeded
- ND Not Detected at the Reporting Limit
- PQL Practical Quanitative Limit
- S % Recovery outside of standard limits. If undiluted results may be estimated.
- B Analyte detected in the associated Method Blank
- E Above Quantitation Range/Estimated Value
- J Analyte detected below quantitation limits
- P Sample pH Not In Range
- RL Reporting Limit

Page 9 of 10

Hall Environmental Analysis Laboratory, Inc.

WO#:

2210B63 08-Nov-22

Client: ENSOLUM

Project: Lateral 2C 15 Sump

Sample ID: mb	SampT	уре: МЕ	BLK	Tes	tCode: EF	A Method	8260: Volatile	s Short Li	st	
Client ID: PBW	Batcl	n ID: R9	2244	F	RunNo: 92	2244				
Prep Date:	Analysis D)ate: 11	/1/2022	5	SeqNo: 33	313230	Units: µg/L			
Analyte	Result	PQL	SPK value	SPK Ref Val	%REC	LowLimit	HighLimit	%RPD	RPDLimit	Qual
Benzene	ND	1.0								
Toluene	ND	1.0								
Ethylbenzene	ND	1.0								
Surr: 4-Bromofluorobenzene	9.3		10.00		92.8	70	130			
Surr: Dibromofluoromethane	13		10.00		128	70	130			
Surr: Toluene-d8	9.4		10.00		94.1	70	130			

Sample ID: 100ng Ics	SampT	ype: LC	S	Tes	tCode: EF	PA Method	8260: Volatile	s Short Li	st	
Client ID: LCSW	Batch	ID: SL	92308	F	RunNo: 92	2308				
Prep Date:	Analysis D	ate: 11	/3/2022	5	SeqNo: 33	316977	Units: %Rec			
Analyte	Result	PQL	SPK value	SPK Ref Val	%REC	LowLimit	HighLimit	%RPD	RPDLimit	Qual
Surr: 1,2-Dichloroethane-d4	9.7		10.00		97.2	70	130			
Surr: 4-Bromofluorobenzene	9.7		10.00		97.1	70	130			
Surr: Dibromofluoromethane	9.1		10.00		91.1	70	130			
Surr: Toluene-d8	9.2		10.00		92.5	70	130			

Sample ID: mb	SampT	уре: МЕ	BLK	Tes	tCode: El	PA Method	8260: Volatile	s Short Li	st	
Client ID: PBW	Batch	n ID: SL	92308	F	RunNo: 9	2308				
Prep Date:	Analysis D)ate: 11	/3/2022	9	SeqNo: 3316978					
Analyte	Result	PQL	SPK value	SPK Ref Val	%REC	LowLimit	HighLimit	%RPD	RPDLimit	Qual
Xylenes, Total	ND	1.5								
Surr: 1,2-Dichloroethane-d4	9.8		10.00		97.6	70	130			
Surr: 4-Bromofluorobenzene	9.5		10.00		94.8	70	130			
Surr: Dibromofluoromethane	9.4		10.00		94.0	70	130			
Surr: Toluene-d8	9.4		10.00		94.2	70	130			

Qualifiers:

Value exceeds Maximum Contaminant Level.

D Sample Diluted Due to Matrix

Н Holding times for preparation or analysis exceeded

Not Detected at the Reporting Limit

PQL Practical Quanitative Limit

% Recovery outside of standard limits. If undiluted results may be estimated.

Analyte detected in the associated Method Blank

Above Quantitation Range/Estimated Value

Analyte detected below quantitation limits

Sample pH Not In Range

Reporting Limit

Page 10 of 10



Hall Environmental Analysis Laboratory 4901 Hawkins NE Albuquerque, NM 87109

Sample Log-In Check List

TEL: 505-345-3975 FAX: 505-345-4107 Website: www.hallenvironmental.com Client Name: **ENSOLUM** Work Order Number: 2210B63 RcptNo: 1 Received By: Juan Rojas 10/22/2022 7:45:00 AM Completed By: **Desiree Dominguez** 10/24/2022 9:42:22 AM Reviewed By: NVC 10.24.27 Chain of Custody 1. Is Chain of Custody complete? Yes 🗸 No 🗌 Not Present 2. How was the sample delivered? Courier Log In 3. Was an attempt made to cool the samples? Yes 🗸 No 🗌 NA 🗌 4. Were all samples received at a temperature of >0° C to 6.0°C No 🗌 Yes 🗸 NA 🗌 5. Sample(s) in proper container(s)? Yes 🗸 No 🗌 6. Sufficient sample volume for indicated test(s)? No 🔲 7. Are samples (except VOA and ONG) properly preserved? Yes 🗸 8. Was preservative added to bottles? Yes No 🗸 NA 🗌 9. Received at least 1 vial with headspace <1/4" for AQ VOA? Yes 🗸 No 🗌 NA 🗌 10. Were any sample containers received broken? Yes 🗌 No 🗸 # of preserved bottles checked 11. Does paperwork match bottle labels? for pH: Yes 🗸 No 🗌 (Note discrepancies on chain of custody) (<2 or >12 unless noted) 12. Are matrices correctly identified on Chain of Custody? Adjusted? No 🗌 13. Is it clear what analyses were requested? Yes 🗸 No 🗌 Ju 10/124/22 14. Were all holding times able to be met? Checked by: Yes 🗸 No 🗌 (If no, notify customer for authorization.)

Special Handling (if applicable)

15. Was client notified of all discrepancie	with this order?	Yes	No □	NA 🗹
Person Notified: By Whom:	Date Via:	e: eMail	Dhana D Fair	
Regarding:	VId.	ewaii	Phone Fax	∐ In Person
Client Instructions:				

16. Additional remarks:

17. Cooler Information

Cooler No	Temp °C	Condition	Seal Intact	Seal No	Seal Date	Signed By
1	1.3	Good	Yes			<u> </u>

Tain-of-C		T A soure											
× v	dy Record	ı urn-Around	Time:										
- V :		X Standard	□ Rush				Ī			VIR.	HALL ENVIRONMENTA		AL
V :		Project Name	l				3			ע ב	AMALISIS LABOKATOR	\$	
	A classical and a second	7	7/1/2	ا ا			\$	ww.hal	enviro	nment	www.hallenvironmental.com		
方で、ファールに	an co	Project #:	7	- 1		4901 Hawkins NE	awkins	NE -	Albuq	nerqu	Albuquerque, NM 87109	601	
		& SAIDCCIOS	20105			1 el. 30	000-040-08/0	39/5	Analysis	505-345-	505-345-4107 Regulast		
email or Fax#: Csummers	unrues@ensolan.com	Project Manager:	ger:		65	10	-		70		(1		_
ige:							SIN	-)S Ԡ		uəsc		
□ Standard □ Lev	□ Level 4 (Full Validation)	Ý	SUND	500			VIS(ОЬ		1 ∀ /1		
Accreditation: Az Compliance		الہ	Davie 1						1051		uəsə		
		\ I	-Yes	ON 🗆					1 '8	(AC	1日)		
□ EUU (Type)		# of Coolers:									ı w		
		Cooler Temp(including CF):	ncluding CF);	3-0-1.3 (°C)							olifor		
Time Matrix Samp	Sample Name	Container Type and #	Preservative Tvne	HEAL No.	.\ X3T8 .08:H9	9 180	M) BD:	S ARO	:I, F, B	S) 07S	otal Co		
3		1	1001	100-							1	+	
9555 F. 1 1 MA	ו		1		2	L	-		-			‡	+
3				- 00%	X	1	+		-				
10:23 LV MVV	1			-003	×								
N 355 W	MV-5			- 00H	×								
ILYS W WIN	1	-		-00S	X								
11:55 W M	MW-9	1		-006	×								
1235 W N	MW-12		\rightarrow	-007	X								
	1												
							-						
	1												
							_				+	+	
i.	3			П									
1536		Received by:	via;	Date Time 10/2, 1/536	Remarks	.s:							
ate: Time: Relinquished by:	\$	Received by:	Via:	Date Time	1		Bill to	+		175	Ensolum	7	
If necessary, samples submitted to Hall Environmental may be submontacted to other accordance. This common of many is a submitted to Hall Environmental may be submontacted to other accordance.	all Environmental may be subcon	tracted to otheracci	/ CCA LV	This series of this	1000								

District I
1625 N. French Dr., Hobbs, NM 88240
Phone: (575) 393-6161 Fax: (575) 393-0720

District II 811 S. First St., Artesia, NM 88210 Phone:(575) 748-1283 Fax:(575) 748-9720

District III 1000 Rio Brazos Rd., Aztec, NM 87410

Phone:(505) 334-6178 Fax:(505) 334-6170

1220 S. St Francis Dr., Santa Fe, NM 87505 Phone:(505) 476-3470 Fax:(505) 476-3462

State of New Mexico Energy, Minerals and Natural Resources Oil Conservation Division 1220 S. St Francis Dr. **Santa Fe, NM 87505**

CONDITIONS

Action 192117

CONDITIONS

Operator:	OGRID:
Enterprise Field Services, LLC	241602
PO Box 4324	Action Number:
Houston, TX 77210	192117
	Action Type:
	[UF-GWA] Ground Water Abatement (GROUND WATER ABATEMENT)

CONDITIONS

Created By	Condition	Condition Date
nvelez	Accepted for the record. Incident on tribal land.	5/19/2023