

Pima Environmental Services 5614 N. Lovington Highway Hobbs, NM 88240 575-964-7740

August 4<sup>th</sup>, 2023

NMOCD District 2 811 S. First St Artesia, NM, 88210

**RE:** Liner Inspection and Closure Report

Boot Hill 25 #001H API No. 30-015-38552

GPS: Latitude 32.63127 Longitude -104.43616 UL- O, Section 25, Township 19S, Range 25E NMOCD Reference No. NAPP2318835968

Spur Energy Partners (Spur) has contracted Pima Environmental Services, LLC (Pima) to perform a liner inspection and prepare this closure report for the release of crude oil and produced water that happened at the Boot Hill 25 #001H (Boot Hill). An initial C-141 was submitted on July 7, 2023, and can be found in Appendix B. This incident was assigned Incident ID nAPP2318835968, by the New Mexico Oil Conservation Division (NMOCD).

#### **Site Information and Site Characterization**

Boot Hill is located approximately fourteen (14.33) miles Southwest of Artesia, NM. This spill site is in Unit O, Section 25, Township 19S, Range 25E, Latitude 32.63127 Longitude -104.43616, Eddy County, NM. A Location Map can be found in Figure 1.

Based upon New Mexico Office of the State Engineer well water data, depth to the nearest groundwater in this area is 40 feet below grade surface (BGS). According to the United States Geological Survey well water data, depth to the nearest groundwater in this area is greater than 79.24 feet BGS. See Appendix A for referenced water surveys. Boot Hill is in a medium karst area (Figure 3). A Topographic Map can be found in Figure 2.

#### **Release Information**

**NAPP2318835968:** On July 4, 2023, a steel pipe pin hole released oil and produced water into lined containment. Approximately 5 barrels (bbls) of produced water and 5 barrels of crude oil were released. A vacuum truck was dispatched and recovered all standing fluid from the lined SPCC containment ring. Once fluids were removed, the liner was visually inspected by Spur field staff for any pinholes or punctures, and none were found. Based on this inspection there is no evidence that the spilled fluids left containment.

A Site Map can be found in Figure 4.

#### **Site Assessment and Liner Inspection**

On August 3, 2023, after sending the 48-hour notification via email, Pima Environmental conducted a liner inspection at this location. We concluded that this liner and containment maintained its integrity and was able to retain the fluids. The liner inspection form and photographic documentation can be found in Appendix C.

#### **Closure Request**

After careful review, Pima requests that this incident NAPP2318835968 be closed. Spur has complied with the applicable closure requirements.

Should you have any questions or need additional information, please feel free to contact Sebastian Orozco at 619-721-4813 or sebastian@pimaoil.com.

Respectfully,

Sebastian Orozco

Sebastian Orozco Project Manager

Pima Environmental Services, LLC

#### **Attachments**

#### Figures:

- 1- Location Map
- 2- Topographic Map
- 3- Karst Map
- 4- Site Map

#### Appendices:

Appendix A- Referenced Water Surveys

Appendix B- C-141 Form & 48 Hour Notification

Appendix C- Liner Inspection Form & Photographic Documentation



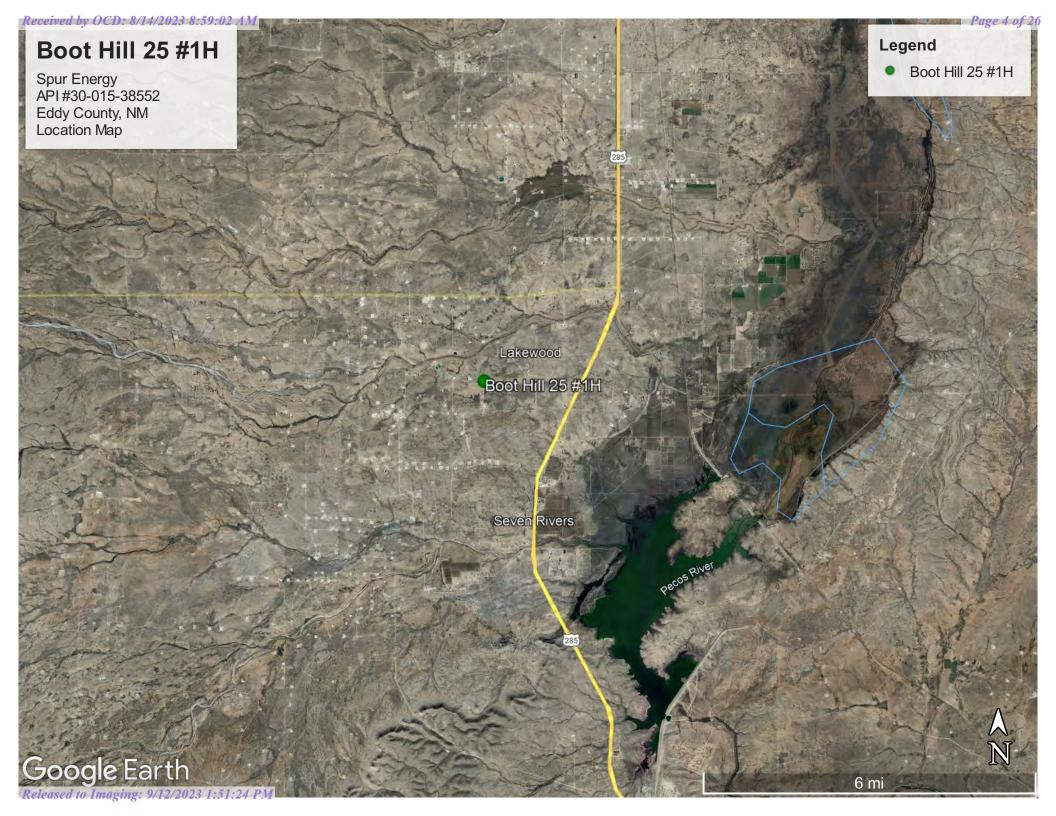
## Figures:

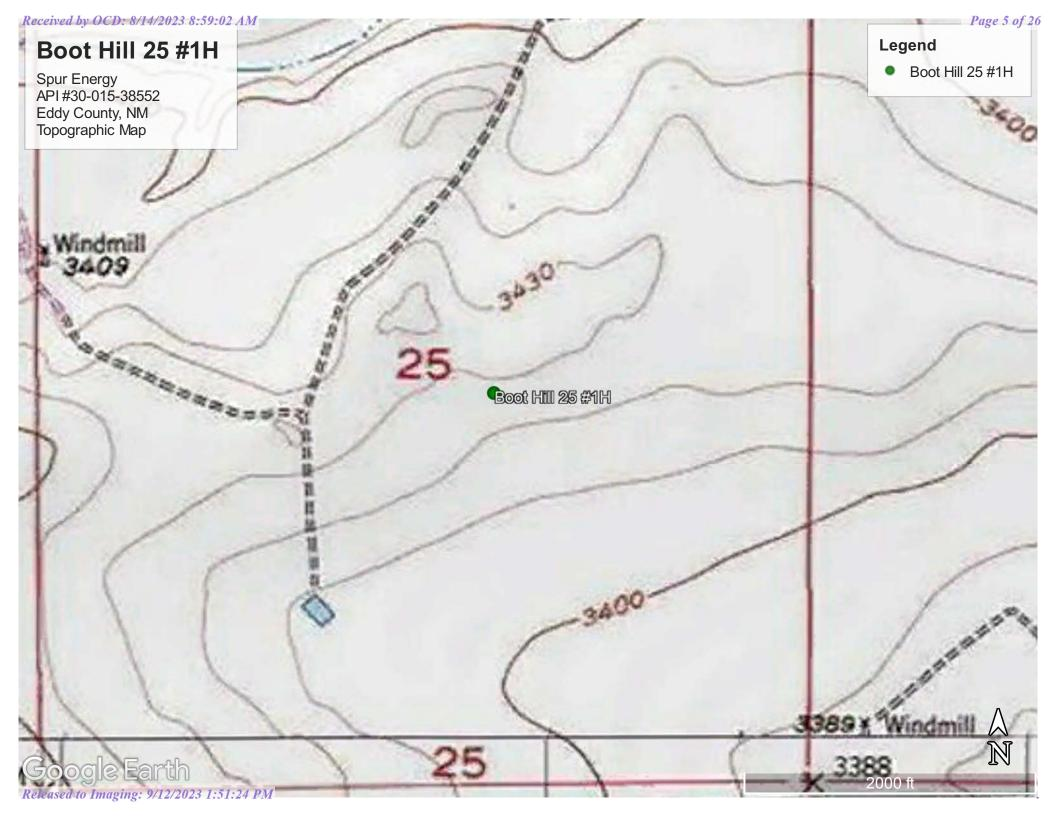
1-Location Map

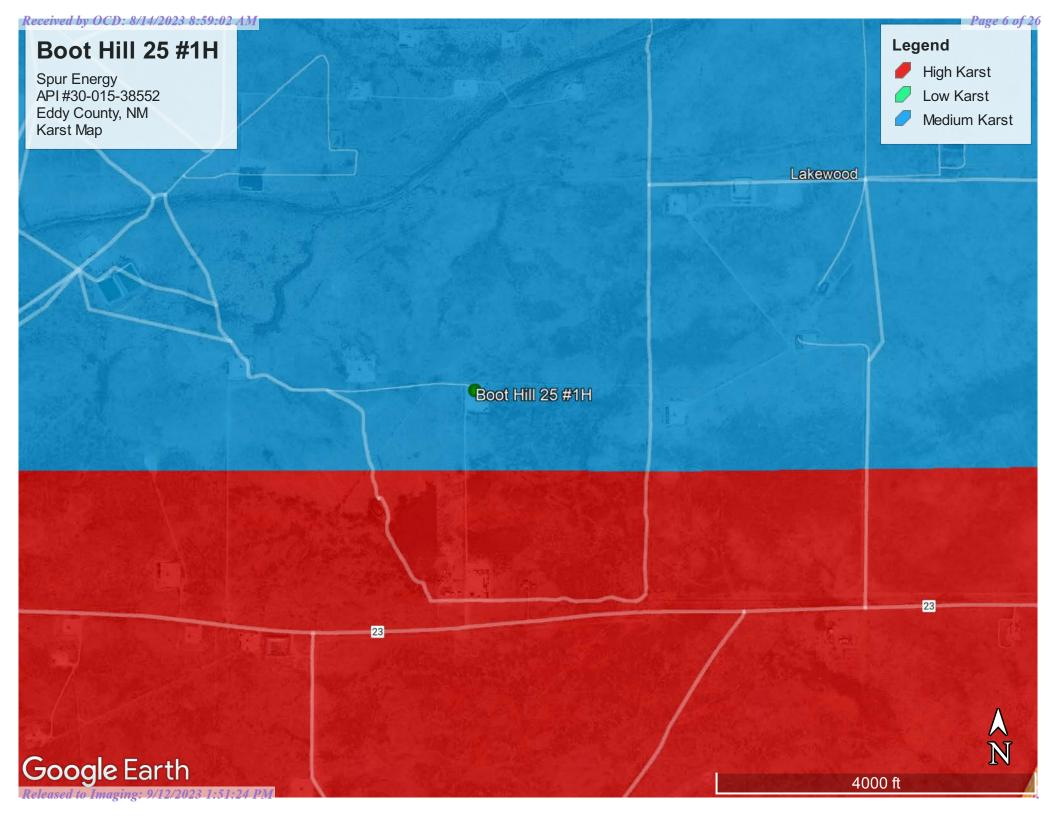
2-Topographic Map

3-Karst Map

4-Site Map











## Appendix A

Water Surveys:

OSE

**USGS** 

Surface Water Map

Wetlands Map



## New Mexico Office of the State Engineer

## Water Column/Average Depth to Water

(A CLW##### in the POD suffix indicates the POD has been replaced & no longer serves a water right file.)

(R=POD has been replaced, O=orphaned, C=the file is

closed)

(quarters are 1=NW 2=NE 3=SW 4=SE)

(quarters are smallest to largest) (NAD83 UTM in meters) (In feet)

		POD													
		Sub-		Q	Q	Q									Water
POD Number	Code	basin	County	64	16	4	Sec	Tws	Rng	X	Y	DistanceDep	thWellDep	thWater (	Column
<u>RA 10496</u>		RA	ED	3	3	4	25	19S	25E	552801	3609865*	705	110	40	70
<u>RA 10155</u>		RA	ED	4	3	4	25	19S	25E	553001	3609865*	723	225	60	165
<u>RA 07026</u>		RA	ED		3	3	30	19S	26E	553699	3609975*	1046	135	105	30
<u>RA 10002</u>		RA	ED	2	2	1	31	19S	26E	554208	3609675*	1636	200	95	105
RA 13210 POD1		RA	ED	3	2	4	23	19S	25E	551644	3611983	1849	101	82	19
<u>RA 09988</u>		RA	ED	2	4	1	19	19S	26E	554190	3612507*	2362	100	65	35
<u>RA 08611</u>		RA	ED	1	1	1	19	19S	26E	553583	3612909*	2454	235	90	145
RA 09295		RA	ED	4	3	4	13	19S	25E	552979	3613115*	2549	250	85	165
RA 09293		RA	ED	3	4	4	13	19S	25E	553180	3613114*	2566	250	60	190
<u>RA 09294</u>		RA	ED	3	4	4	13	19S	25E	553180	3613114*	2566	194	76	118
<u>RA 08612</u>		RA	ED	1	2	1	19	19S	26E	553989	3612912*	2609	221	80	141
<u>RA 07817</u>		RA	ED	2	1	2	19	19S	26E	554592	3612915*	2928	224	145	79
RA 07817 CLW		RA	ED	2	1	2	19	19S	26E	554592	3612915*	2928	275	130	145
RA 09077		RA	ED	2	1	2	19	19S	26E	554592	3612915*	2928	200		

Average Depth to Water:

85 feet 40 feet

Minimum Depth:

Maximum Depth:

145 feet

Record Count: 14

UTMNAD83 Radius Search (in meters):

**Easting (X):** 552837.9 **Northing (Y):** 3610569.9 Radius: 3000

The data is furnished by the NMOSE/ISC and is accepted by the recipient with the expressed understanding that the OSE/ISC make no warranties, expressed or implied, concerning the accuracy, completeness, reliability, usability, or suitability for any particular purpose of the data.

7/10/23 11:47 AM

WATER COLUMN/ AVERAGE DEPTH TO WATER

<sup>\*</sup>UTM location was derived from PLSS - see Help



USGS Home Contact USGS Search USGS

#### **National Water Information System: Web Interface**

**USGS Water Resources** 

Data Category:	Geographic Area:		
Groundwater ~	United States	~	GO

#### Click to hideNews Bulletins

- Explore the NEW <u>USGS National Water Dashboard</u> interactive map to access realtime water <u>data</u> from over 13,500 stations nationwide.
- Full News

Groundwater levels for the Nation

Important: <u>Next Generation Monitoring Location Page</u>

#### Search Results -- 1 sites found

site\_no list =

• 323738104253801

#### Minimum number of levels = 1

Save file of selected sites to local disk for future upload

#### USGS 323738104253801 19S.26E.30.33323

Available data for this site Groundwater: Field measurements GO Eddy County, New Mexico

Hydrologic Unit Code 13060011

Latitude 32°37'38", Longitude 104°25'38" NAD27

Land-surface elevation 3,393 feet above NAVD88

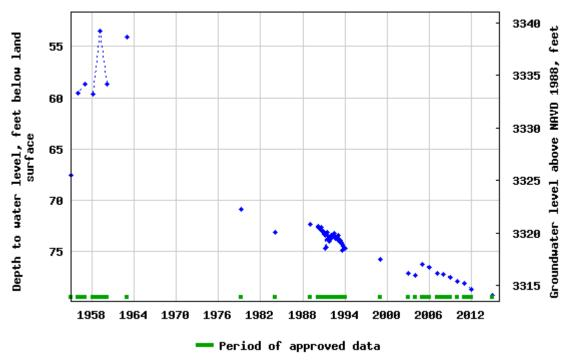
This well is completed in the Roswell Basin aquifer system (S400RSWLBS) national aquifer.

This well is completed in the Alluvium, Bolson Deposits and Other Surface Deposits (110AVMB) local aquifer.

**Output formats** 

Table of data	
Tab-separated data	
Graph of data	
Reselect period	

#### USGS 323738104253801 195,26E,30,33323



Breaks in the plot represent a gap of at least one year between field measurements. <u>Download a presentation-quality graph</u>

Questions or Comments
Automated retrievals
Help
Data Tips
Explanation of terms
Subscribe for system changes
News

Accessibility

FOIA

Privacy

Policies and Notices

<u>U.S. Department of the Interior</u> | <u>U.S. Geological Survey</u>

**Title: Groundwater for USA: Water Levels** 

URL: https://nwis.waterdata.usgs.gov/nwis/gwlevels?

Page Contact Information: <u>USGS Water Data Support Team</u>

Page Last Modified: 2023-07-10 13:52:16 EDT

0.63 0.53 nadww02







## Wetlands Map



July 10, 2023

#### Wetlands

Estuarine and Marine Deepwater

Estuarine and Marine Wetland

Freshwater Emergent Wetland

Lake

Freshwater Forested/Shrub Wetland



Other

Freshwater Pond



Riverine

This map is for general reference only. The US Fish and Wildlife Service is not responsible for the accuracy or currentness of the base data shown on this map. All wetlands related data should be used in accordance with the layer metadata found on the Wetlands Mapper web site.



## Appendix B

C-141 Form

48-Hour Notification

<u>District I</u> 1625 N. French Dr., Hobbs, NM 88240 District II 811 S. First St., Artesia, NM 88210 District III 1000 Rio Brazos Road, Aztec, NM 87410 1220 S. St. Francis Dr., Santa Fe, NM 87505

State of New Mexico Energy Minerals and Natural Resources Department

Oil Conservation Division 1220 South St. Francis Dr. Santa Fe, NM 87505

Form C-141 Revised August 24, 2018 Submit to appropriate OCD District office

Incident ID	
District RP	
Facility ID	
Application ID	

## **Release Notification**

### **Responsible Party**

Responsible Party				OGRID	OGRID			
Contact Name				Contact T	Contact Telephone			
Contact email				Incident #	Incident # (assigned by OCD)			
Contact mail	ing address			<b>'</b>				
			Location	of Release S	Source			
Latitude				Longitude				
			(NAD 83 in dec	cimal degrees to 5 deci	rees to 5 decimal places)			
Site Name				Site Type				
Date Release	Discovered			API# (if ap	pplicable)			
Unit Letter	Section	Township	Range	Cou	nty			
Surface Owner		☐ Federal ☐ Tr	ribal Driveta (	Vama		,		
Surface Owner	. State		ibai 🔲 Fiivate (i	vame.		)		
			Nature and	d Volume of	Release			
	Materia	(s) Released (Select al	I that annly and attach	calculations or specifi	c justification for th	ne volumes provided below)		
Crude Oil		Volume Release		carculations of specifi		overed (bbls)		
Produced	Water	Volume Release	d (bbls)		Volume Recovered (bbls)			
		Is the concentrat	ion of dissolved c	hloride in the	Yes 1	No		
	4	produced water			V.1. P. 1411)			
Condensa		Volume Release			Volume Recovered (bbls)			
Natural G		Volume Release				overed (Mcf)		
Other (describe) Volume/Weight Released (provide unit			e units)	Volume/Wei	ight Recovered (provide units)			
G. C. CD I								
Cause of Release								

Received by OCD: 8/14/2023 8:59:02 AM State of New Mexico
Page 2 Oil Conservation Division

	rage 10 of
Incident ID	
District RP	
Facility ID	
Application ID	

Was this a major release as defined by	If YES, for what reason(s) does the respon	nsible party consider this a major release?
19.15.29.7(A) NMAC?		
☐ Yes ☐ No		
If YES, was immediate no	tice given to the OCD? By whom? To when	nom? When and by what means (phone, email, etc)?
	Initial R	esponse
The responsible p	party must undertake the following actions immediated	y unless they could create a safety hazard that would result in injury
☐ The source of the rele	ease has been stopped.	
☐ The impacted area ha	s been secured to protect human health and	the environment.
Released materials ha	ive been contained via the use of berms or o	likes, absorbent pads, or other containment devices.
☐ All free liquids and re	ecoverable materials have been removed an	d managed appropriately.
If all the actions described	d above have <u>not</u> been undertaken, explain	why:
has begun, please attach	a narrative of actions to date. If remedial	emediation immediately after discovery of a release. If remediation efforts have been successfully completed or if the release occurred blease attach all information needed for closure evaluation.
regulations all operators are public health or the environment failed to adequately investigation	required to report and/or file certain release notinent. The acceptance of a C-141 report by the Cate and remediate contamination that pose a three	best of my knowledge and understand that pursuant to OCD rules and fications and perform corrective actions for releases which may endanger OCD does not relieve the operator of liability should their operations have at to groundwater, surface water, human health or the environment. In responsibility for compliance with any other federal, state, or local laws
Printed Name:		Title:
Signature: <u>Katherin</u>	s Purvis	Date:
email:		Telephone:
OCD Only		
Received by: Shelly We	lls	Date: 9/12/2023

te of New Mexico

Incident ID	nAPP2318835968
District RP	
Facility ID	
Application ID	

## **Site Assessment/Characterization**

This information must be provided to the appropriate district office no later than 90 days after the release discovery date.

What is the shallowest depth to groundwater beneath the area affected by the release?	<50(ft bgs)			
Did this release impact groundwater or surface water?	Yes X No			
Are the lateral extents of the release within 300 feet of a continuously flowing watercourse or any other significant watercourse?	Yes X No			
Are the lateral extents of the release within 200 feet of any lakebed, sinkhole, or playa lake (measured from the ordinary high-water mark)?	Yes No			
Are the lateral extents of the release within 300 feet of an occupied permanent residence, school, hospital, institution, or church?	Yes No			
Are the lateral extents of the release within 500 horizontal feet of a spring or a private domestic fresh water well used by less than five households for domestic or stock watering purposes?	☐ Yes ☑ No			
Are the lateral extents of the release within 1000 feet of any other fresh water well or spring?	Yes No			
Are the lateral extents of the release within incorporated municipal boundaries or within a defined municipal fresh water well field?	☐ Yes k☐ No			
Are the lateral extents of the release within 300 feet of a wetland?				
Are the lateral extents of the release overlying a subsurface mine?				
Are the lateral extents of the release overlying an unstable area such as karst geology?				
Are the lateral extents of the release within a 100-year floodplain?	Yes No			
Did the release impact areas <b>not</b> on an exploration, development, production, or storage site?	Yes No			
Attach a comprehensive report (electronic submittals in .pdf format are preferred) demonstrating the lateral and vertical extents of soil contamination associated with the release have been determined. Refer to 19.15.29.11 NMAC for specifics.				
Characterization Report Checklist: Each of the following items must be included in the report.				
<ul> <li>X Scaled site map showing impacted area, surface features, subsurface features, delineation points, and monitoring wells.</li> <li>X Field data</li> <li>Data table of soil contaminant concentration data</li> <li>X Depth to water determination</li> <li>X Determination of water sources and significant watercourses within ½-mile of the lateral extents of the release</li> <li>Boring or excavation logs</li> <li>X Photographs including date and GIS information</li> <li>X Topographic/Aerial maps</li> <li>Laboratory data including chain of custody</li> </ul>				

If the site characterization report does not include completed efforts at remediation of the release, the report must include a proposed remediation plan. That plan must include the estimated volume of material to be remediated, the proposed remediation technique, proposed sampling plan and methods, anticipated timelines for beginning and completing the remediation. The closure criteria for a release are contained in Table 1 of 19.15.29.12 NMAC, however, use of the table is modified by site- and release-specific parameters.

Received by OCD: 8/14/2023 8:59:02 AM
State of New Mexico
Page 4
Oil Conservation Division

	Page 18 of 2
Incident ID	nAPP2318835968
District RP	
Facility ID	
Application ID	

I hereby certify that the information given above is true and complete to the best of my knowledge and understand that pursuant to OCD rules and regulations all operators are required to report and/or file certain release notifications and perform corrective actions for releases which may endanger public health or the environment. The acceptance of a C-141 report by the OCD does not relieve the operator of liability should their operations have failed to adequately investigate and remediate contamination that pose a threat to groundwater, surface water, human health or the environment. In addition, OCD acceptance of a C-141 report does not relieve the operator of responsibility for compliance with any other federal, state, or local laws and/or regulations. Katherine Purvis Title: EHS Coordinator Printed Name: \_\_\_\_\_ Date: 8/14/23 Signature: Katherine Purvis katherine.purvis@spurenergy.com Telephone: <u>575-441-8619</u> email: **OCD Only** Received by: Shelly Wells Date: 8/14/2023

Page 19 of 26

Incident ID	nAPP2318835968
District RP	
Facility ID	
Application ID	

## Closure

The responsible party must attach information demonstrating they have complied with all applicable closure requirements and any conditions or directives of the OCD. This demonstration should be in the form of a comprehensive report (electronic submittals in .pdf format are preferred) including a scaled site map, sampling diagrams, relevant field notes, photographs of any excavation prior to backfilling, laboratory data including chain of custody documents of final sampling, and a narrative of the remedial activities. Refer to 19.15.29.12 NMAC.

Closure Report Attachment Checklist: Each of the following items must	t be included in the closure report.			
X A scaled site and sampling diagram as described in 19.15.29.11 NMAC				
x Photographs of the remediated site prior to backfill or photos of the line must be notified 2 days prior to liner inspection)	er integrity if applicable (Note: appropriate OCD District office			
Laboratory analyses of final sampling (Note: appropriate ODC District of	office must be notified 2 days prior to final sampling)			
Description of remediation activities				
I hereby certify that the information given above is true and complete to the band regulations all operators are required to report and/or file certain release ray endanger public health or the environment. The acceptance of a C-141 reshould their operations have failed to adequately investigate and remediate conhuman health or the environment. In addition, OCD acceptance of a C-141 recompliance with any other federal, state, or local laws and/or regulations. The restore, reclaim, and re-vegetate the impacted surface area to the conditions the accordance with 19.15.29.13 NMAC including notification to the OCD when Printed Name:    Katherine Purvis	notifications and perform corrective actions for releases which report by the OCD does not relieve the operator of liability ontamination that pose a threat to groundwater, surface water, report does not relieve the operator of responsibility for e responsible party acknowledges they must substantially nat existed prior to the release or their final land use in reclamation and re-vegetation are complete.			
OCD Only				
	Date:8/14/2023			
Closure approval by the OCD does not relieve the responsible party of liability should their operations have failed to adequately investigate and remediate contamination that poses a threat to groundwater, surface water, human health, or the environment nor does not relieve the responsible party of compliance with any other federal, state, or local laws and/or regulations.				
Closure Approved by: Shelly Wells	Date: 9/12/2023			
Printed Name: Shelly Wells	Title: Environmental Specialist-Advanced			

From: sebastian@pimaoil.com
To: ocdonline@state.nm.us

Cc: <u>tom@pimaoil.com</u>; <u>Polly@pimaoil.com</u>

Subject: Boot Hill 25 #001H (NAPP2318835968) - Liner Inspection 48 Hour Notification

**Date:** Tuesday, August 1, 2023 10:00:54 AM

Attachments:

#### Good morning,

Pima Environmental will be conducting a liner inspection at the Boot Hill 25 #001H (NAPP2318835968), on Thursday August 3<sup>rd</sup>, 2023. Pima personnel will be on location roughly at 10:00 am. Thank you.

Respectfully, Sebastian Orozco Project Manager 5614 N Lovington Hwy, Hobbs, NM 88240 Sebastian@pimaoil.com 619-721-4813 cell





## Appendix C

**Liner Inspection Form** 

Photographic Documentation




## **Liner Inspection Form**

Company Name:	Spur En	ergy_			
Site:	Boot H	ill 25 #0	001H <sub>_</sub>		
Lat/Long:	32.6	3127, -	104.43616		
NMOCD Incident ID & Incident Date:	<u>NA</u>	.PP2318	8835968	7/4/2023	
2-Day Notification Sent:	via E	mail by	Sebastian (	Orozco_8/1/2023	
Inspection Date:	8/3/2	2023			
Liner Type:	Earth Co	ontainm	ient	Earthen no liner	Polystar
	Steel w/	poly lin	ier	Steel w/spray epoxy	No Liner
Other:					
Visualization	Yes	No		Comments	
Is there a tear in the liner?		X			
Are there holes in the liner?	2	X			
Is the liner retaining any fluids?		X			
Does the liner have integrity to contain a leak?	X				




# SITE PHOTOGRAPHS SPUR ENERGY PARTNERS BOOT HILL 25 #1H


**Liner Inspection** 














District I
1625 N. French Dr., Hobbs, NM 88240
Phone: (575) 393-6161 Fax: (575) 393-0720

District II 811 S. First St., Artesia, NM 88210 Phone:(575) 748-1283 Fax:(575) 748-9720

District III 1000 Rio Brazos Rd., Aztec, NM 87410 Phone:(505) 334-6178 Fax:(505) 334-6170

1220 S. St Francis Dr., Santa Fe, NM 87505 Phone:(505) 476-3470 Fax:(505) 476-3462

**State of New Mexico Energy, Minerals and Natural Resources Oil Conservation Division** 1220 S. St Francis Dr. **Santa Fe, NM 87505** 

CONDITIONS

Action 251620

#### **CONDITIONS**

Operator:	OGRID:
Spur Energy Partners LLC	328947
9655 Katy Freeway	Action Number:
Houston, TX 77024	251620
	Action Type:
	[C-141] Release Corrective Action (C-141)

#### CONDITIONS

Created By		Condition Date
scwells	None	9/12/2023