

November 15, 2023

New Mexico Oil Conservation Division

New Mexico Energy, Minerals, and Natural Resources Department 1220 South St. Francis Drive Santa Fe, New Mexico 87505

Re: Revised Deferral Request
Ogden Dump Valve Release
Incident Number nAPP2216725109
Eddy County, New Mexico

To Whom It May Concern:

Ensolum, LLC (Ensolum), on behalf of BTA Oil Producers, LLC (BTA), has prepared this *Revised Deferral Request* to document the considerable amount of active production equipment within the lined containment berm at the Ogden Dump Valve Release (Site), in response to the New Mexico Oil Conservation Division (NMOCD) denial of the original *Deferral Request*, submitted on September 15, 2022.

On December 13, 2022, the NMOCD denied the original *Deferral Request* for the following reason:

Request for deferral is denied. Only sample points that require a major facility deconstruction will be deferred. In the photographs provided it appears that the area where the release breached the liner is free of equipment and would allow further delineation of the impacts of the release. Please resubmit a closure report with all the required documentation and completed C-141 forms within 90 days or by 03/13/2023.

Based on follow-up correspondence with NMOCD regarding the denial and additional photographs documenting the active production equipment in the deferral area, BTA is submitting this *Revised Deferral Request*, requesting deferral of final remediation for Incident Number nAPP2216725109 until the Site is reconstructed, and/or the well pad is abandoned. The NMOCD correspondence is included in Appendix A and an updated photographic log is included in Appendix B.

Details regarding the release, Site characterization, and delineation activities can be referenced in the original September 15, 2022, *Deferral Request*, which is included as Appendix C.

ADDITIONAL SITE DOCUMENTATION

On October 6, 2023, Ensolum personnel returned to the Site to collect additional photographic documentation of the active production equipment with lined containment. The photographs show the considerable amount of active production and pipelines within the deferral request area and provide additional documentation that remediation within the lined containment would require a major facility deconstruction.

Ensolum, LLC | Environmental, Engineering & Hydrogeologic Consultants 3122 National Parks Highway | Carlsbad, NM 88220 | ensolum.com

DEFERRAL REQUEST

BTA is requesting deferral of final remediation due to the presence of active production equipment and surface pipelines within the lined containment. The impacted soil is limited to the area immediately beneath the lined containment and active production equipment, where remediation would require a major facility deconstruction.

The impacted soil remaining in place beneath the liner is delineated vertically by delineation soil samples BH01A and BH01B collected at 3 feet and 4 feet bgs and laterally by delineation soil samples SS01 through SS04. A maximum of 1,250 cubic yards of TPH and chloride impacted soil remains in place beneath the liner assuming a maximum 3-foot depth based on the delineation soil samples listed above, that were compliant with the Closure Criteria.

BTA does not believe deferment will result in imminent risk to human health, the environment, or groundwater. Depth to groundwater was determined to be between 51 feet bgs and 100 feet bgs, the release was contained laterally by the lined containment, and the impacted soil remaining in place is limited to the area immediately beneath the liner. The liner has been repaired by BTA which will restrict future vertical migration of residual impacts.

Based on the presence of active production equipment within the release area and the complete lateral and vertical delineation of impacted soil remaining in place, BTA requests deferral of final remediation for Incident Number NAPP2216725109 until final reclamation of the well pad or major construction, whichever comes first.

If you have any questions or comments, please contact Ms. Tacoma Morrissey at (337) 257-8307 or tmorrissey@ensolum.com.

Sincerely, Ensolum, LLC

Hadlie Green

Project Geologist

Aimee Cole

Senior Managing Scientist

née Cale

cc: Kelton Beaird, BTA

New Mexico State Land Office

Appendices:

Appendix A NMOCD Correspondence

Appendix B Photographic Log

Appendix C Deferral Request, September 15, 2022

Appendix D Form C-141



APPENDIX A

NMOCD Correspondence

From: <u>Harimon, Jocelyn, EMNRD</u>

To: Tacoma Morrissey: Enviro, OCD, EMNRD
Cc: Kelton Beaird; Nathan Sirgo: Hadlie Green

Subject: RE: [EXTERNAL] RE: BTA- Ogden Dump Valve Release- Incident Number NAPP2216725109

Date: Wednesday, July 19, 2023 4:13:36 PM

Attachments: <u>image002.png</u>

image003.png image004.png image005.png image006.png image007.png

[**EXTERNAL EMAIL**]

Good afternoon Tacoma,

Please submit this revised deferral request through the OCD permitting portal for review.

Jocelyn Harimon

Jocelyn Harimon • Environmental Specialist

Environmental Bureau
EMNRD - Oil Conservation Division
1220 South St. Francis Drive | Santa Fe, NM 87505
(505)469-2821 | Jocelyn.Harimon@emnrd.nm.gov

http://www.emnrd.nm.gov



From: Tacoma Morrissey <tmorrissey@ensolum.com>

Sent: Wednesday, July 19, 2023 3:06 PM

To: Harimon, Jocelyn, EMNRD <Jocelyn.Harimon@emnrd.nm.gov>; Enviro, OCD, EMNRD <OCD.Enviro@emnrd.nm.gov>

Cc: Kelton Beaird <KBeaird@btaoil.com>; Nathan Sirgo <nsirgo@btaoil.com>; Hadlie Green <hgreen@ensolum.com>

Subject: [EXTERNAL] RE: BTA- Ogden Dump Valve Release- Incident Number NAPP2216725109

CAUTION: This email originated outside of our organization. Exercise caution prior to clicking on links or opening attachments.

Hi Jocelyn,

Please see the response below, per our discussion.

Thanks,



From: Tacoma Morrissey

Sent: Friday, May 26, 2023 9:30 AM

To: Harimon, Jocelyn, EMNRD < <u>Jocelyn.Harimon@emnrd.nm.gov</u>>; ocd.enviro

(ocd.enviro@emnrd.nm.gov) <ocd.enviro@emnrd.nm.gov>

Cc: Kelton Beaird < KBeaird@btaoil.com >; Nathan Sirgo < nsirgo@btaoil.com >; Hadlie Green


<hgreen@ensolum.com>

Subject: BTA- Ogden Dump Valve Release- Incident Number NAPP2216725109

Dear Ms. Harimon,

We appreciate your review and response to the subject Deferral Request. Following a review of the comments listed on the OCD Portal we would like to provide the following clarifications and request that you reconsider approval of the deferral request.

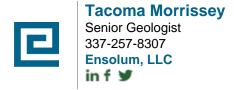
- Request for deferral is denied. Only sample points that require a major facility deconstruction will be deferred.
 - BTA recognizes deferral can only be granted for samples located near active production equipment. While it appears there is space within the lined containment there is not room to safely complete excavation of impacted soil without shutting down active equipment or possibly removing equipment, lines, or containment walls, and destroying the liner.
- In the photographs provided it appears that the area where the release breached the liner is free of equipment and would allow for further delineation of the impacts of the release.
 - The area is not free of equipment, please see the photo, included in the photolog in the report, below marked with the active equipment and noting the proximity of the steel containment wall. In addition, a second photo below shows equipment just outside this location, which would have to be shut down and possibly removed in order to reach the location of the impacted soil. Note that the second photo was taken just prior to completing the delineation, the black x marks the approximate location of BH01.
 - Further delineation is not required, the sample analytical results provide vertical delineation to the Closure Criteria and horizontal delineation samples collected around the tank containment confirm the release did not exit the containment sides. The liner, now repaired, will prevent migration of impacts to deeper soils and the impacted soil will be removed during any major facility reconstruction or pad abandonment.
- Please resubmit a closure report with all the required documentation and completed C-141 forms.
 - Based on the clarifications provided above and the additional photos provided below, BTA request reconsideration of approval for the deferral request, submitted as is.





On behalf of BTA, we appreciate your time and respectfully requests you reconsider and grant approval of the Deferral Request.

Thanks,



From: <u>Tacoma Morrissey</u>
To: <u>Enviro, OCD, EMNRD</u>

Cc: Bob Hall

Subject: BTA - 48 Hour Liner Inspection- OGDEN DUMP VALVE RELEASE / NAPP2216725109

Date: Tuesday, June 21, 2022 9:08:00 AM

Attachments: <u>image001.png</u>

image002.png image003.png image004.png

Good afternoon,

This is sent as a 48-hour notification, BTA is scheduled to inspect the lined containment at Ogden Dump Valve Release (Incident Number NAPP2216725109) on Thursday, June 23, 2022, at 9 am MST for a release that occurred at the facility (Facility ID fAB1904636949) on Wednesday, June 15, 2022. A 24-hour release notification was sent Thursday, June 16, 2022 because the release was greater than 25 barrels in volume. Please call us with any questions or concerns.

GPS Coordinates: (32.26208,-104.117478)

Thank you,





APPENDIX B

Photographic Log



Photographic Log

BTA Oil Producers, LLC Ogden Dump Valve Release Incident Number NAPP2212458439





Photograph 1 Date: October 6, 2023 Description: Patched liner at BH01 location, facing southwest

Photograph 2 Date: October 6, 2023 Description: Patched liner at BH01 location, facing west





Date: October 30, 2023

Date: October 6, 2023 Photograph 4 Photograph 3 Description: Patched liner at BH01 location, facing

southeast

Description: Active equipment inside of lined containment, facing northwest



APPENDIX C

Deferral Request, September 15, 2022



August 18, 2022

District II New Mexico Oil Conservation Division 811 South First Street Artesia. New Mexico 88210

Re: Deferral Request

Ogden Dump Valve Release Incident Number NAPP2216725109 Eddy County, New Mexico

To Whom It May Concern:

Ensolum, LLC (Ensolum), on behalf of BTA Oil Producers, LLC (BTA), has prepared this Deferral Request to document site assessment and soil sampling activities at the Ogden Dump Valve Release (Site). The purpose of the site assessment and soil sampling activities was to assess for the presence or absence of impacts to soil following a release of produced water and crude oil within lined containment at the Site. Based on field observations, field screening activities, and soil sample laboratory analytical results, BTA is submitting this Deferral Request, describing site assessment and delineation activities that have occurred and requesting deferral of final remediation for Incident Number NAPP2216725109 until the Site is reconstructed, and/or the well pad is abandoned.

SITE DESCRIPTION AND RELEASE SUMMARY

The Site is located in Unit E, Section 32, Township 23 South, Range 28 East, in Eddy County, New Mexico (32.261866° N, 104.117304°W) and is associated with oil and gas exploration and production operations on New Mexico State Land.

On June 15, 2022, a dump valve malfunctioned, resulting in the release of approximately 72 barrels (bbls) of produced water and 6 bbls of crude oil into the lined tank battery containment. A vacuum truck was immediately dispatched to the Site to recover free-standing fluids; 70 bbls of released produced water and 5 bbls of crude oil were recovered from within the lined containment. BTA reported the release to the New Mexico Oil Conservation Division (NMOCD) via email on June 16, 2022 and submitted a Release Notification Form C-141 (Form C-141) on June 16, 2022. The release was assigned Incident Number NAPP2216725109.

SITE CHARACTERIZATION AND CLOSURE CRITERIA

The Site was characterized according to Table 1, Closure Criteria for Soils Impacted by a Release, of Title 19, Chapter 15, Part 29, Section 12 (19.15.29.12) of the New Mexico Administrative Code (NMAC). Results from the characterization desktop review are presented on page 3 of the Form C-141, Site Assessment/Characterization. Potential site receptors are identified on Figure 1.

Ensolum, LLC | Environmental, Engineering & Hydrogeologic Consultants 601 North Marienfield, Suite 400 | Midland, TX 78209 | ensolum.com



Depth to groundwater at the Site is between 50 feet to 100 feet below ground surface (bgs) based on the nearest groundwater well data. The closest permitted groundwater well with depth to groundwater data is United States Geological Survey (USGS) well 321552104071601, located approximately 0.3 miles northwest of the Site. The groundwater well has a reported depth to groundwater of 57 feet bgs and a total depth of 93 feet bgs. Ground surface elevation at the groundwater well location is 3,138 feet above mean sea level (amsl), which is approximately 25 feet higher in elevation than the Site. All wells used for depth to groundwater determination are presented on Figure 1. The referenced well records are included in Appendix A.

The closest continuously flowing or significant watercourse to the Site is a dry wash, located approximately 2,240 feet southeast of the Site. The Site is greater than 200 feet from a lakebed, sinkhole, or playa lake and greater than 300 feet from an occupied residence, school, hospital, institution, church, or wetland. The Site is greater than 1,000 feet to a freshwater well or spring and is not within a 100-year floodplain or overlying a subsurface mine. The Site is underlain by unstable geology (high potential karst designation area). Site receptors are identified on Figure 1.

Based on the results of the Site Characterization, the following NMOCD Table 1 Closure Criteria (Closure Criteria) apply:

- Benzene: 10 milligrams per kilogram (mg/kg)
- Benzene, toluene, ethylbenzene, and total xylenes (BTEX): 50 mg/kg
- Total petroleum hydrocarbons (TPH): 100 mg/kg
- Chloride: 600 mg/kg

SITE ASSESSMENT ACTIVITIES

A 48-hour advance notice of liner inspection was provided via email on June 21, 2022, to the NMOCD District II office. A liner integrity inspection was conducted by Ensolum personnel on June 23, 2022. Upon inspection, the liner was determined to be insufficient. On June 24, 2022 and July 19, 2022, Ensolum personnel visited the Site to evaluate the release extent and conduct site assessment activities. One borehole (BH01) was advanced via hand auger near the location of the tear in the liner to assess the vertical extent of impacted soil. Three discrete delineation soil samples were collected from the borehole (BH01/BH01A/BH01B) at depths ranging from 0.5 feet to 4 feet bgs. Additionally, four delineation soil samples SS01 through SS04 were collected around the lined containment at 0.5 feet bgs to confirm the lateral extent of the release. Soil from the borehole and lateral delineation soil samples was field screened for volatile organic compounds (VOCs) utilizing a calibrated photoionization detector (PID) and chloride using Hach® chloride QuanTab® test strips. Field screening results and observations from the borehole were documented on a lithologic/soil sampling log, which is included as Appendix B. The borehole was backfilled with the soil removed and BTA repaired the tear in the liner. The delineation soil sample locations are depicted on Figure 2. Photographic documentation was conducted at the Site. A photographic log is included in Appendix C.

The soil samples were placed directly into pre-cleaned glass jars, labeled with the location, date, time, sampler name, method of analysis, and immediately placed on ice. The soil samples were transported at or below 4 degrees Celsius (°C) under strict chain-of-custody (COC) procedures to Cardinal Laboratories (Cardinal) in Hobbs, New Mexico, for analysis of BTEX following United States Environmental Protection Agency (EPA) Method 8021B; TPH-gasoline range organics (GRO), TPH-diesel range organics (DRO), and TPH-oil range organics (ORO) following EPA Method 8015M/D; and chloride following EPA Method SM4500.



LABORATORY ANALYTICAL RESULTS

Laboratory analytical results for delineation soil sample BH01, collected at 0.5 feet bgs directly below the tear in the liner, indicated TPH and chloride concentrations exceeded the Closure Criteria. Subsequent delineation samples BH01A and BH01B, collected at 3 feet and 4 feet bgs, indicated benzene, BTEX, TPH, and chloride concentrations were compliant with the Closure Criteria.

Laboratory analytical results for the delineation soil samples SS01 through SS04, collected around the lined containment, indicated benzene, BTEX, TPH, and chloride concentrations were compliant with the Closure Criteria and successfully define the lateral extent of the release. Laboratory analytical results are summarized in Table 1 and the complete laboratory analytical reports are included as Appendix D.

DEFFERAL REQUEST

BTA is requesting deferral of final remediation due to the presence of active production equipment and surface pipelines within the lined containment. The impacted soil is limited to the area immediately beneath the lined containment and active production equipment, where remediation would require a major facility deconstruction.

The impacted soil remaining in place beneath the liner is delineated vertically by delineation soil samples BH01A and BH01B collected at 3 feet and 4 feet bgs and laterally by delineation soil samples SS01 through SS04. A maximum of 1,250 cubic yards of TPH and chloride impacted soil remains in place beneath the liner assuming a maximum 3-foot depth based on the delineation soil samples listed above, that were compliant with the Closure Criteria.

BTA does not believe deferment will result in imminent risk to human health, the environment, or groundwater. Depth to groundwater was determined to be between 50 feet bgs and 100 feet bgs, the release was contained laterally by the lined containment, and the impacted soil remaining in place is limited to the area immediately beneath the liner. The liner has been repaired by BTA which will restrict future vertical migration of residual impacts.

Based on the presence of active production equipment within the release area and the complete lateral and vertical delineation of impacted soil remaining in place, BTA requests deferral of final remediation for Incident Number NAPP2216725109 until final reclamation of the well pad or major construction, whichever comes first.

If you have any questions or comments, please contact Ms. Tacoma Morrissey at (337) 257-8307 or tmorrissey@ensolum.com.

Sincerely,

Ensolum, LLC

Hadlie Green Staff Scientist Tacoma Morrissey Senior Geologist

Mouissey

cc: Bob Hall, BTA

New Mexico State Land Office



Appendices:

Figure 1 Site Receptor Map

Figure 2 Delineation Soil Sample Locations
Table 1 Soil Sample Analytical Results
Appendix A Referenced Well Records
Lithologic / Soil Sampling Logs

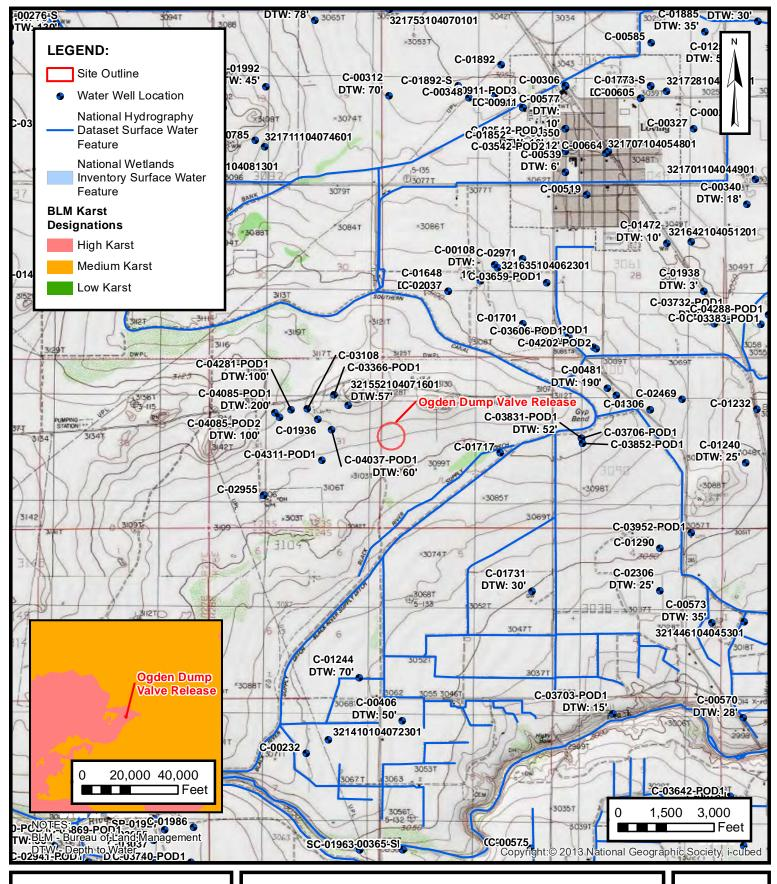
Appendix C Photographic Log

Appendix D Laboratory Analytical Reports & Chain-of-Custody Documentation

Appendix E NMOCD Notifications



FIGURES






SITE RECEPTOR MAP

BTA OIL PRODUCERS, LLC OGDEN DUMP VALVE RELEASE NAPP2212458439 Sec 32 T23S R28E Eddy County, New Mexico **FIGURE**

1





DELINEATION SOIL SAMPLE LOCATIONS

BTA OIL PRODUCERS, LLC OGDEN DUMP VALVE RELEASE

Incident Number NAPP2216725109 Unit E Sec 32 T23S R28E Eddy County, New Mexico FIGURE

2



TABLES

Page 20 of 53



TABLE 1 SOIL SAMPLE ANALYTICAL RESULTS

Ogden Dump Valve Release BTA Oil Producers, LLC Incident Number NAPP2216725109 Lea County, New Mexico

Sample I.D.	Sample Date	Sample Depth (feet bgs)	Benzene (mg/kg)	Total BTEX (mg/kg)	TPH GRO (mg/kg)	TPH DRO (mg/kg)	TPH ORO (mg/kg)	GRO+DRO (mg/kg)	Total TPH (mg/kg)	Chloride (mg/kg)
NMOCD Table 1 Cl	losure Criteria (NMAC 19.15.29)	NE	NE	NE	NE	NE	NE	100	600
				Del	ineation Soil San	ples				
BH01	6/24/2022	0.5	< 0.0500	<0.300	<10.0	408	76.9	408	485	2,200
BH01A	6/24/2022	3	< 0.0500	<0.300	<10.0	<10.0	<10.0	<10.0	<10.0	160
BH01B	6/24/2022	4	< 0.0500	<0.300	<10.0	<10.0	<10.0	<10.0	<10.0	400
SS01	7/19/2022	0.5	<0.0500	<0.300	<10.0	<10.0	<10.0	<10.0	<10.0	80.0
SS02	7/19/2022	0.5	<0.0500	<0.300	<10.0	<10.0	<10.0	<10.0	<10.0	64.0
SS03	7/19/2022	0.5	<0.0500	<0.300	<10.0	<10.0	<10.0	<10.0	<10.0	224
SS04	7/19/2022	0.5	<0.0500	<0.300	<10.0	<10.0	<10.0	<10.0	<10.0	32.0

Notes:

bgs: below ground surface mg/kg: milligrams per kilogram NMOCD: New Mexico Oil Conservation Division

BTEX: Benzene, Toluene, Ethylbenzene, and Xylenes

Concentrations in bold exceed the NMOCD Table 1 Closure Criteria or reclamation standard where applicable.

GRO: Gasoline Range Organics DRO: Diesel Range Organics ORO: Oil Range Organics

TPH: Total Petroleum Hydrocarbon

Ensolum 1 of 1



APPENDIX A

Referenced Well Records



USGS Home Contact USGS Search USGS

National Water Information System: Web Interface

USGS Water Resources	Data Category:	Geographic Area:		
5565 Water Resources	Groundwater ~	United States	~	GO

Click to hideNews Bulletins

- Explore the NEW <u>USGS National Water Dashboard</u> interactive map to access real-time water data from over 13,500 stations nationwide.
- Full News

Groundwater levels for the Nation

Important: <u>Next Generation Monitoring Location Page</u>

Search Results -- 1 sites found

Agency code = usgs **site_no list =** • 321552104071601

Minimum number of levels = 1

Save file of selected sites to local disk for future upload

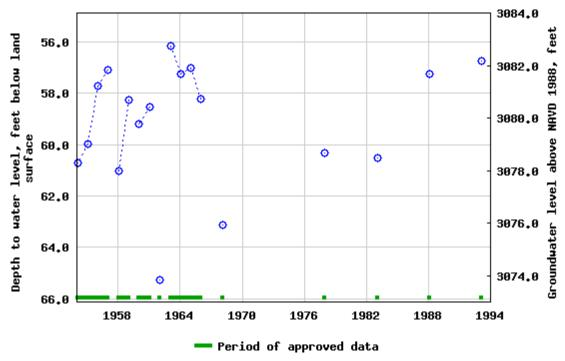
USGS 321552104071601 23S.28E.31.23142

Available data for this site	Groundwater:	Fleid measurements	▼ GO		
Eddy County, New Mexico					
Hydrologic Unit Code 1306	0011				
Latitude 32°15'52", Longit	tude 104°0	7'16" NAD27			
Land-surface elevation 3,1	39 feet abo	ve NAVD88			
The depth of the well is 93	feet below	land surface.			
This well is completed in th	ne Other aq	uifers (N9999OTI	HER) natioi	nal aquifer.	
This well is completed in th	ne Alluvium	, Bolson Deposits	and Other	Surface Deposi	its
(110AVMB) local aquifer.					

Output formats

Table of data	
Tab-separated data	
Graph of data	
Reselect period	





Breaks in the plot represent a gap of at least one year between field measurements. <u>Download a presentation-quality graph</u>

Questions about sites/data?
Feedback on this web site
Automated retrievals
Help
Data Tips
Explanation of terms
Subscribe for system changes
News

Accessibility

FOIA

Privacy

Policies and Notices

U.S. Department of the Interior | U.S. Geological Survey

Title: Groundwater for USA: Water Levels

URL: https://nwis.waterdata.usgs.gov/nwis/gwlevels?

Page Contact Information: <u>USGS Water Data Support Team</u>

Page Last Modified: 2022-06-23 17:05:23 EDT

0.59 0.5 nadww02





New Mexico Office of the State Engineer

Point of Diversion Summary

(quarters are 1=NW 2=NE 3=SW 4=SE)

(quarters are smallest to largest)

(NAD83 UTM in meters)

Well Tag **POD Number** Q64 Q16 Q4 Sec Tws Rng

 \mathbf{X}

C 04037 POD1

3 2 31 23S 28E 582576 3569872

Driller License: 1348 **Driller Company:**

TAYLOR WATER WELL SERVICE

Driller Name:

TAYLOR, CLINTON E.

07/18/2017

Plug Date:

Drill Start Date: Log File Date:

07/17/2017 08/28/2017

Drill Finish Date: PCW Rcv Date:

Source:

Shallow

Pump Type:

Pipe Discharge Size:

Estimated Yield:

8 GPM

Casing Size:

4.50

Depth Well:

99 feet

Depth Water:

60 feet

Water Bearing Stratifications:

Top Bottom Description

60 Shale/Mudstone/Siltstone 82 Shale/Mudstone/Siltstone

Casing Perforations:

Top **Bottom**

59 99

The data is furnished by the NMOSE/ISC and is accepted by the recipient with the expressed understanding that the OSE/ISC make no warranties, expressed or implied, concerning the accuracy, completeness, reliability, usability, or suitability for any particular purpose of the data.

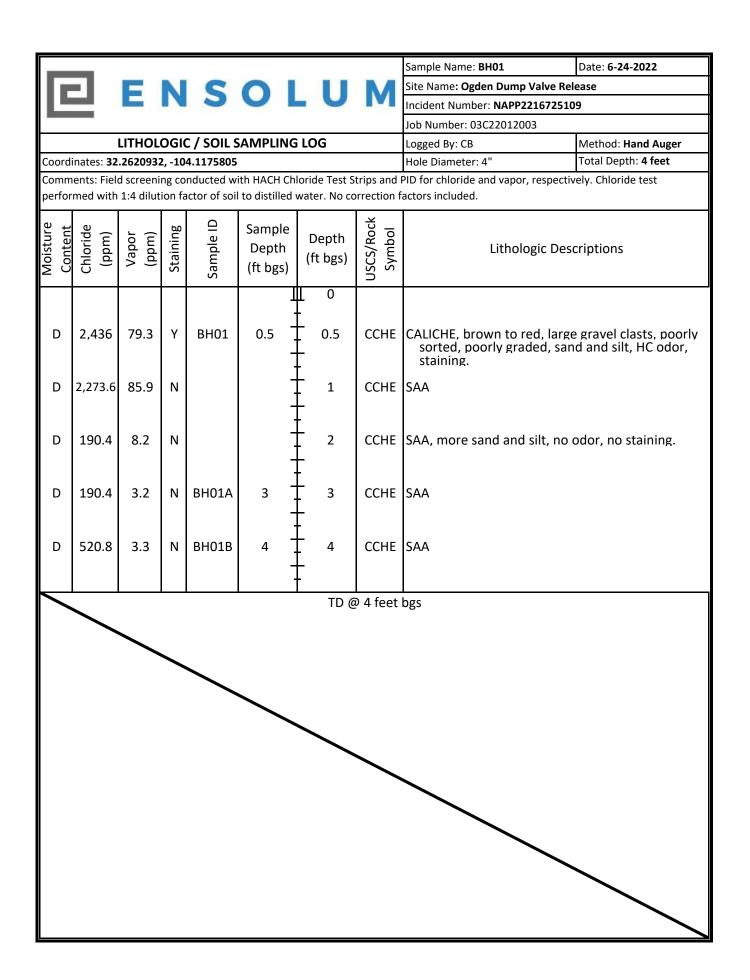
6/23/22 3:00 PM

POINT OF DIVERSION SUMMARY



APPENDIX B

Lithologic Soil Sampling Logs





APPENDIX C

Photographic Log



Photographic Log

BTA Oil Producers, LLC Ogden Dump Valve Release Incident Number NAPP2216725109





Photograph 1 Date: June 23, 2022
Description: Photo of release extent taken during Liner
Inspection activities, facing southwest.

Photograph 2 Date: June 23,2022 Description: Photo of release extent confined in secondary containment, facing southeast.



Photograph 3 Date: June 23, 2022 Description: Photo of release extent confined in secondary containment, facing east.



Photograph 4 Date: June 24, 2022
Description: Photo of BH01 location taken during delineation activities, facing south.



APPENDIX D

Laboratory Analytical Reports & Chain of Custody Documentation



June 29, 2022

TACOMA MORRISSEY
ENSOLUM
3122 NATIONAL PARKS HWY
CARLSBAD, NM 88220

RE: OGDEN 5H / 6H

Enclosed are the results of analyses for samples received by the laboratory on 06/27/22 11:19.

Cardinal Laboratories is accredited through Texas NELAP under certificate number T104704398-21-14. Accreditation applies to drinking water, non-potable water and solid and chemical materials. All accredited analytes are denoted by an asterisk (*). For a complete list of accredited analytes and matrices visit the TCEQ website at www.tceq.texas.gov/field/ga/lab accred certif.html.

Cardinal Laboratories is accreditated through the State of Colorado Department of Public Health and Environment for:

Method EPA 552.2 Haloacetic Acids (HAA-5)
Method EPA 524.2 Total Trihalomethanes (TTHM)
Method EPA 524.4 Regulated VOCs (V1, V2, V3)

Celey D. Keene

Accreditation applies to public drinking water matrices.

This report meets NELAP requirements and is made up of a cover page, analytical results, and a copy of the original chain-of-custody. If you have any questions concerning this report, please feel free to contact me.

Sincerely,

Celey D. Keene

Lab Director/Quality Manager



06/24/2022

Analytical Results For:

ENSOLUM TACOMA MORRISSEY 3122 NATIONAL PARKS HWY CARLSBAD NM, 88220 Fax To:

Received: 06/27/2022 Sampling Date:

Reported: 06/29/2022 Sampling Type: Soil

Project Name: OGDEN 5H / 6H Sampling Condition: Cool & Intact
Project Number: 03C21012003 - 32.261866-104.177304 Sample Received By: Tamara Oldaker

Project Location: BTA - EDDY CO NM

Sample ID: OGDEN SS .5' (H222729-01)

BTEX 8021B	mg/	kg	Analyze	d By: JH					
Analyte	Result	Reporting Limit	Analyzed	Method Blank	BS	% Recovery	True Value QC	RPD	Qualifier
Benzene*	<0.050	0.050	06/28/2022	ND	2.20	110	2.00	1.46	
Toluene*	<0.050	0.050	06/28/2022	ND	2.19	110	2.00	1.85	
Ethylbenzene*	<0.050	0.050	06/28/2022	ND	2.19	110	2.00	1.32	
Total Xylenes*	0.245	0.150	06/28/2022	ND	6.67	111	6.00	0.865	
Total BTEX	<0.300	0.300	06/28/2022	ND					
Surrogate: 4-Bromofluorobenzene (PID	116 9	69.9-14	0						
Chloride, SM4500Cl-B	mg/	kg	Analyze	d By: AC					
Analyte	Result	Reporting Limit	Analyzed	Method Blank	BS	% Recovery	True Value QC	RPD	Qualifier
Chloride	2200	16.0	06/28/2022	ND	432	108	400	0.00	
TPH 8015M	mg/	'kg	Analyze	d By: MS					
Analyte	Result	Reporting Limit	Analyzed	Method Blank	BS	% Recovery	True Value QC	RPD	Qualifier
GRO C6-C10*	<10.0	10.0	06/28/2022	ND	179	89.3	200	2.09	
DRO >C10-C28*	408	10.0	06/28/2022	ND	169	84.7	200	3.06	
EXT DRO >C28-C36	76.9	10.0	06/28/2022	ND					
Surrogate: 1-Chlorooctane	72.4	% 43-149							
Surrogate: 1-Chlorooctadecane	105	% 42.5-16	1						

Cardinal Laboratories *=Accredited Analyte

PLEASE NOTE: Liability and Damages. Cardinal's liability and client's exclusive remedy for any claim arising, whether based in contract or tort, shall be limited to the amount paid by client for analyses. All claims, including those for negligence and any other cause whistoever shall be deemed waived unless made in writing and received by Cardinal within thirty (30) days after completion of the applicable service. In no event shall Cardinal be liable for incidental or consequential damages, including, without limitation, business interruptions, loss of use, or loss of profits incurred by client, its subsidiaries, affiliates or successors arising out of or related to the performance of the services hereunder by Cardinal, regardless of whether such claim is based upon any of the above stated reasons or otherwise. Results related only to the samples identified above. This report shall not be reproduced except in full with written approval of Cardinal Laboratories.

Celeg D. Freene



Analytical Results For:

ENSOLUM TACOMA MORRISSEY 3122 NATIONAL PARKS HWY CARLSBAD NM, 88220 Fax To:

Received: 06/27/2022 Sampling Date: 06/24/2022

Reported: 06/29/2022 Sampling Type: Soil

Project Name: OGDEN 5H / 6H Sampling Condition: Cool & Intact
Project Number: 03C21012003 - 32.261866-104.177304 Sample Received By: Tamara Oldaker

Applyzod By: 14

Project Location: BTA - EDDY CO NM

Sample ID: OGDEN SS 3.0' (H222729-02)

RTFY 8021R

BIEX 8021B	mg	/ kg	Anaiyze	a By: JH					
Analyte	Result	Reporting Limit	Analyzed	Method Blank	BS	% Recovery	True Value QC	RPD	Qualifier
Benzene*	<0.050	0.050	06/28/2022	ND	2.20	110	2.00	1.46	
Toluene*	<0.050	0.050	06/28/2022	ND	2.19	110	2.00	1.85	
Ethylbenzene*	<0.050	0.050	06/28/2022	ND	2.19	110	2.00	1.32	
Total Xylenes*	<0.150	0.150	06/28/2022	ND	6.67	111	6.00	0.865	
Total BTEX	<0.300	0.300	06/28/2022	ND					
Surrogate: 4-Bromofluorobenzene (PID	111	% 69.9-14	0						
Chloride, SM4500Cl-B	mg	/kg	Analyze	d By: AC					
Analyte	Result	Reporting Limit	Analyzed	Method Blank	BS	% Recovery	True Value QC	RPD	Qualifier
Chloride	160	16.0	06/28/2022	ND	432	108	400	0.00	
TPH 8015M	mg	/kg	Analyze	d By: MS					
Analyte	Result	Reporting Limit	Analyzed	Method Blank	BS	% Recovery	True Value QC	RPD	Qualifier
GRO C6-C10*	<10.0	10.0	06/28/2022	ND	179	89.3	200	2.09	
DRO >C10-C28*	<10.0	10.0	06/28/2022	ND	169	84.7	200	3.06	
EXT DRO >C28-C36	<10.0	10.0	06/28/2022	ND					
Surrogate: 1-Chlorooctane	70.0	% 43-149	1						
Surrogate: 1-Chlorooctadecane	73.5	% 42.5-16	1						

Cardinal Laboratories *=Accredited Analyte

PLEASE NOTE: Liability and Damages. Cardinal's liability and client's exclusive remedy for any claim arising, whether based in contract or tort, shall be limited to the amount paid by client for analyses. All claims, including those for negligence and any other cause whistoever shall be deemed waived unless made in writing and received by Cardinal within thirty (30) days after completion of the applicable service. In no event shall Cardinal be liable for incidental or consequential damages, including, without limitation, business interruptions, loss of use, or loss of profits incurred by client, its subsidiaries, affiliates or successors arising out of or related to the performance of the services hereunder by Cardinal, regardless of whether such claim is based upon any of the above stated reasons or otherwise. Results relate only to the samples identified above. This report shall not be reproduced except in full with written approval of Cardinal Laboratories.

Celey D. Keene



Analytical Results For:

ENSOLUM TACOMA MORRISSEY 3122 NATIONAL PARKS HWY CARLSBAD NM, 88220 Fax To:

Received: 06/27/2022 Sampling Date: 06/24/2022

Reported: 06/29/2022 Sampling Type: Soil

Project Name: OGDEN 5H / 6H Sampling Condition: Cool & Intact
Project Number: 03C21012003 - 32.261866-104.177304 Sample Received By: Tamara Oldaker

Project Location: BTA - EDDY CO NM

Sample ID: OGDEN SS 4.0' (H222729-03)

BTEX 8021B	mg	/kg	Analyze	d By: JH					
Analyte	Result	Reporting Limit	Analyzed	Method Blank	BS	% Recovery	True Value QC	RPD	Qualifier
Benzene*	<0.050	0.050	06/28/2022	ND	2.20	110	2.00	1.46	
Toluene*	<0.050	0.050	06/28/2022	ND	2.19	110	2.00	1.85	
Ethylbenzene*	<0.050	0.050	06/28/2022	ND	2.19	110	2.00	1.32	
Total Xylenes*	<0.150	0.150	06/28/2022	ND	6.67	111	6.00	0.865	
Total BTEX	<0.300	0.300	06/28/2022	ND					
Surrogate: 4-Bromofluorobenzene (PID	112	% 69.9-14	0						
Chloride, SM4500CI-B	mg,	/kg	Analyze	d By: AC					
Analyte	Result	Reporting Limit	Analyzed	Method Blank	BS	% Recovery	True Value QC	RPD	Qualifier
Chloride	400	16.0	06/28/2022	ND	432	108	400	0.00	
TPH 8015M	mg,	/kg	Analyze	d By: MS					
Analyte	Result	Reporting Limit	Analyzed	Method Blank	BS	% Recovery	True Value QC	RPD	Qualifier
GRO C6-C10*	<10.0	10.0	06/28/2022	ND	179	89.3	200	2.09	
DRO >C10-C28*	<10.0	10.0	06/28/2022	ND	169	84.7	200	3.06	
EXT DRO >C28-C36	<10.0	10.0	06/28/2022	ND					
Surrogate: 1-Chlorooctane	75.8	% 43-149)						
Surrogate: 1-Chlorooctadecane	81.1	% 42.5-16	1						

Cardinal Laboratories *=Accredited Analyte

PLEASE NOTE: Liability and Damages. Cardinal's liability and client's exclusive remedy for any claim arising, whether based in contract or tort, shall be limited to the amount paid by client for analyses. All claims, including those for negligence and any other cause whistoever shall be deemed waived unless made in writing and received by Cardinal within thirty (30) days after completion of the applicable service. In no event shall Cardinal be liable for incidental or consequential damages, including, without limitation, business interruptions, loss of use, or loss of profits incurred by client, its subsidiaries, affiliates or successors arising out of or related to the performance of the services hereunder by Cardinal, regardless of whether such claim is based upon any of the above stated reasons or otherwise. Results related only to the samples identified above. This report shall not be reproduced except in full with written approval of Cardinal Laboratories.

Celey D. Keine



Notes and Definitions

ND Analyte NOT DETECTED at or above the reporting limit

RPD Relative Percent Difference

** Samples not received at proper temperature of 6°C or below.

*** Insufficient time to reach temperature.

- Chloride by SM4500Cl-B does not require samples be received at or below 6°C

Samples reported on an as received basis (wet) unless otherwise noted on report

Cardinal Laboratories *=Accredited Analyte

PLEASE NOTE: Liability and Damages. Cardinal's liability and client's exclusive remedy for any claim arising, whether based in contract or tort, shall be limited to the amount paid by client for analyses. All claims, including those for negligence and any other cause whistoever shall be deemed waived unless made in writing and received by Cardinal within thirty (30) days after completion of the applicable service. In no event shall Cardinal be liable for incidental or consequential damages, including, without limitation, business interruptions, loss of use, or loss of profits incurred by client, its subsidiaries, affiliates or successors arising out of or related to the performance of the services hereunder by Cardinal, regardless of whether such claim is based upon any of the above stated reasons or otherwise. Results related only to the samples identified above. This report shall not be reproduced except in full with written approval of Cardinal Laboratories.

Celey D. Keine

CHAIN-OF-CUSTODY AND ANALYSIS REQUEST



101 East Marland, Hobbs, NM 88240 (575) 393-2326 FAX (575) 393-2476

Company Name: Englus		BILL TO		ANALYSIS REOLIEST
Project Manager: Tacone Mon3527		P.O. #:		
22 1	will Huy	Company: 13TA (7/2	
i	1 Zip: 88220	Attn: Bob Hall	12	
Phone #: 8 57-257-8307 Fax #:		Address: 104 5 %	ecos St	
Project #: 0302 1012003 Project Owner:	917	City: Midbad	7-)	
Project Name: Odden 5H/6H		State: Tx Zip: 79	1)	
Project Location: 32 26 866 - 104 11730	4	7.	08	
Sampler Name: Chr. 3 Rown		Fax#:	30	
FOR LAB USE ONLY		SERV.	SAMPLING	
Lab I.D. Sample I.D.	(G)RAB OR (C)OM # CONTAINERS GROUNDWATER WASTEWATER SOIL OIL SLUDGE	OTHER: ACID/BASE: ICE / COOL OTHER:	Chloride TPH (EX BTEX (E	
205der 53 5.0"		C-1472	X X X X X X X X X X X X X X X X X X X	
3 Ogden SS 4.0"		G-24-12	1350 + × ×	
PLEASE NOTE: Liability and Damages. Cardinal's liability and client's exclusive remedy for any claim arising whether based in contract or tort, shall be limited to the amount paid by the client for the analyses. All claims including those for negligence and any other cause whatboever shall be deemed waived unless made in witting and received by Cardinal within 30 days after completion of the applicable service. In no event shall Cardinal be label for incidental or consequential damages, including without limitation, business interruptions, loss of use, or loss of profits incurred by client, its subsidiaries.	ent's exclusive remedy for any claim artisting whether based in contract or tox, shall be limited to the amount paid by the client for the cause whatosever shall be deemed varied unless made in witting and received by Cardinal within 30 days after competition of the a system of temperature of the second of th	or tort, shall be limited to the amount paid received by Cerdinal within 30 days after so of use, or loss of profits incurred by cl	by the client for the completion of the applicable tent, its subsidiaries.	
Reinquished By: Dates 1/2	Received By:	7	Verbal Result: ☐ Yes ☐ No	Add'l Phone #:
MOW	Manara ,		emailed. Pl	ease provide Email address:
Time:	Received By:		REMARKS:	
Delivered By: (Circle One) Observed Tamp. *C	0	CHECKED BY:	Turnaround Time: Standard	03
Sampler - UPS - Bus - Other: Corrected Temp. *C	No No No	A (initials)	Thermometer ID #113 Corression Feator -0.5°C	_



July 28, 2022

TACOMA MORRISSEY

ENSOLUM

3122 NATIONAL PARKS HWY

CARLSBAD, NM 88220

RE: OGDEN DUMP VALVE RELEASE

Enclosed are the results of analyses for samples received by the laboratory on 07/25/22 11:21.

Cardinal Laboratories is accredited through Texas NELAP under certificate number T104704398-22-15. Accreditation applies to drinking water, non-potable water and solid and chemical materials. All accredited analytes are denoted by an asterisk (*). For a complete list of accredited analytes and matrices visit the TCEQ website at www.tceq.texas.gov/field/ga/lab accred certif.html.

Cardinal Laboratories is accreditated through the State of Colorado Department of Public Health and Environment for:

Method EPA 552.2 Total Haloacetic Acids (HAA-5)
Method EPA 524.2 Total Trihalomethanes (TTHM)
Method EPA 524.4 Regulated VOCs (V1, V2, V3)

Cardinal Laboratories is accredited through the State of New Mexico Environment Department for:

Method SM 9223-B Total Coliform and E. coli (Colilert MMO-MUG)
Method EPA 524.2 Regulated VOCs and Total Trihalomethanes (TTHM)

Method EPA 552.2 Total Haloacetic Acids (HAA-5)

Celey D. Keene

Accreditation applies to public drinking water matrices for State of Colorado and New Mexico.

This report meets NELAP requirements and is made up of a cover page, analytical results, and a copy of the original chain-of-custody. If you have any questions concerning this report, please feel free to contact me.

Sincerely,

Celey D. Keene

Lab Director/Quality Manager



Analytical Results For:

ENSOLUM Project: OGDEN DUMP VALVE RELEASE 3122 NATIONAL PARKS HWY Project Number: 03C2012003

CARLSBAD NM, 88220 Project Manager: TACOMA MORRISSEY

Fax To:

Reported: 28-Jul-22 16:29

Sample ID	Laboratory ID	Matrix	Date Sampled	Date Received
SS01 SS02 SS03 SS04	H223248-01 H223248-02 H223248-03 H223248-04	Soil Soil Soil	19-Jul-22 08:45 19-Jul-22 08:50 19-Jul-22 08:55 19-Jul-22 09:00	25-Jul-22 11:21 25-Jul-22 11:21 25-Jul-22 11:21 25-Jul-22 11:21

07/28/22 - Client changed the sample IDs (see COC). This is the revised report and will replace the one sent earlier 07/28/22.

Cardinal Laboratories *=Accredited Analyte

PLEASE NOTE: Liability and Damages. Cardinal's liability and client's exclusive remedy for any claim arising, whether based in contract or tort, shall be limited to the amount paid by client for analyses. All claims, including those for negligence ar any other cause whistoever shall be deemed waived unless made in writing and received by Cardinal within thirty (30) days after completion of the applicable service. In no event shall Cardinal be liable for incidental or consequential damage including, without limitation, business interruptions, loss of use, or loss of profits incurred by client, its subsidiaries, affiliates or successors arising out of or related to the performance of the services hereunder by Cardinal, regardless of whether such claims is based upon any of the above stated reasons or otherwise. Results relate only to the samples identified above. This report shall not be reproduced except in full with written approval of Cardinal Laboratories.

Celey D. Keene



Analytical Results For:

ENSOLUM 3122 NATIONAL PARKS HWY CARLSBAD NM, 88220 Project: OGDEN DUMP VALVE RELEASE

Project Number: 03C2012003

Project Manager: TACOMA MORRISSEY

Fax To:

Reported: 28-Jul-22 16:29

SS01 H223248-01 (Soil)

Analyte	Result	MDL	Reporting Limit	Units	Dilution	Batch	Analyst	Analyzed	Method	Notes
			Cardina	ıl Laborat	ories					
Inorganic Compounds										
Chloride	80.0		16.0	mg/kg	4	2072802	GM	28-Jul-22	4500-Cl-B	
Volatile Organic Compounds I	by EPA Method	8021								
Benzene*	< 0.050		0.050	mg/kg	50	2072602	JН	26-Jul-22	8021B	
Toluene*	< 0.050		0.050	mg/kg	50	2072602	JH	26-Jul-22	8021B	
Ethylbenzene*	< 0.050		0.050	mg/kg	50	2072602	JH	26-Jul-22	8021B	
Total Xylenes*	< 0.150		0.150	mg/kg	50	2072602	JH	26-Jul-22	8021B	
Total BTEX	< 0.300		0.300	mg/kg	50	2072602	JH	26-Jul-22	8021B	
Surrogate: 4-Bromofluorobenzene (PID))		120 %	69.9	-140	2072602	JH	26-Jul-22	8021B	
Petroleum Hydrocarbons by C	GC FID									
GRO C6-C10*	<10.0		10.0	mg/kg	1	2072616	MS	26-Jul-22	8015B	
DRO >C10-C28*	<10.0		10.0	mg/kg	1	2072616	MS	26-Jul-22	8015B	
EXT DRO >C28-C36	<10.0		10.0	mg/kg	1	2072616	MS	26-Jul-22	8015B	
Surrogate: 1-Chlorooctane			66.8 %	43-	149	2072616	MS	26-Jul-22	8015B	
Surrogate: 1-Chlorooctadecane			77.6 %	42.5	-161	2072616	MS	26-Jul-22	8015B	

Cardinal Laboratories *=Accredited Analyte

PLEASE NOTE: Liability and Damages. Cardinal's liability and client's exclusive remedy for any claim arising, whether based in contract or tort, shall be limited to the amount paid by client for analyses. All claims, including those for negligence aring any other cause whistoever shall be deemed waived unless made in writing and received by Cardinal within thirty (30) days after completion of the applicable service. In no event shall Cardinal be liable for incidental or consequential damage including, without limitation, business interruptions, loss of use, or loss of profits incurred by client, its subsidiaries, affiliates or successors arising out of or related to the performance of the services hereunder by Cardinal, regardless of whether sur claim is based upon any of the above stated reasons or otherwise. Results relate only to the samples identified above. This report shall not be reproduced except in full with written approval of Cardinal Laboratories.

Celey D. Keene



Analytical Results For:

ENSOLUM 3122 NATIONAL PARKS HWY CARLSBAD NM, 88220 Project: OGDEN DUMP VALVE RELEASE

Project Number: 03C2012003

Project Manager: TACOMA MORRISSEY

Fax To:

Reported: 28-Jul-22 16:29

SS02 H223248-02 (Soil)

Analyte	Result	MDL	Reporting Limit	Units	Dilution	Batch	Analyst	Analyzed	Method	Notes
			Cardin	al Laborat	tories					
Inorganic Compounds										
Chloride	64.0		16.0	mg/kg	4	2072802	GM	28-Jul-22	4500-Cl-B	
Volatile Organic Compound	s by EPA Method	8021								
Benzene*	< 0.050		0.050	mg/kg	50	2072602	JH	27-Jul-22	8021B	
Toluene*	< 0.050		0.050	mg/kg	50	2072602	JH	27-Jul-22	8021B	
Ethylbenzene*	< 0.050		0.050	mg/kg	50	2072602	JH	27-Jul-22	8021B	
Total Xylenes*	< 0.150		0.150	mg/kg	50	2072602	JH	27-Jul-22	8021B	
Total BTEX	< 0.300		0.300	mg/kg	50	2072602	JH	27-Jul-22	8021B	
Surrogate: 4-Bromofluorobenzene (P	ID)		119 %	69.9	-140	2072602	ЈН	27-Jul-22	8021B	
Petroleum Hydrocarbons by	GC FID									
GRO C6-C10*	<10.0		10.0	mg/kg	1	2072616	MS	26-Jul-22	8015B	
DRO >C10-C28*	<10.0		10.0	mg/kg	1	2072616	MS	26-Jul-22	8015B	
EXT DRO >C28-C36	<10.0		10.0	mg/kg	1	2072616	MS	26-Jul-22	8015B	
Surrogate: 1-Chlorooctane			71.3 %	43-	149	2072616	MS	26-Jul-22	8015B	
Surrogate: 1-Chlorooctadecane			79.8 %	42.5	-161	2072616	MS	26-Jul-22	8015B	

Cardinal Laboratories *=Accredited Analyte

PLEASE NOTE: Liability and Damages. Cardinal's liability and client's exclusive remedy for any claim arising, whether based in contract or tort, shall be limited to the amount paid by client for analyses. All claims, including those for negligence aring any other cause whistoever shall be deemed waived unless made in writing and received by Cardinal within thirty (30) days after completion of the applicable service. In no event shall Cardinal be liable for incidental or consequential damage including, without limitation, business interruptions, loss of use, or loss of profits incurred by client, its subsidiaries, affiliates or successors arising out of or related to the performance of the services hereunder by Cardinal, regardless of whether sur claim is based upon any of the above stated reasons or otherwise. Results relate only to the samples identified above. This report shall not be reproduced except in full with written approval of Cardinal Laboratories.

Celey D. Keene



Analytical Results For:

ENSOLUM 3122 NATIONAL PARKS HWY CARLSBAD NM, 88220 Project: OGDEN DUMP VALVE RELEASE

Project Number: 03C2012003

Project Manager: TACOMA MORRISSEY

Fax To:

Reported: 28-Jul-22 16:29

SS03 H223248-03 (Soil)

Analyte	Result	MDL	Reporting Limit	Units	Dilution	Batch	Analyst	Analyzed	Method	Notes
			Cardina	ıl Laborat	ories					
Inorganic Compounds										
Chloride	224		16.0	mg/kg	4	2072802	GM	28-Jul-22	4500-Cl-B	
Volatile Organic Compounds by	EPA Method	8021								
Benzene*	< 0.050		0.050	mg/kg	50	2072602	JН	27-Jul-22	8021B	
Toluene*	< 0.050		0.050	mg/kg	50	2072602	JH	27-Jul-22	8021B	
Ethylbenzene*	< 0.050		0.050	mg/kg	50	2072602	JH	27-Jul-22	8021B	
Total Xylenes*	< 0.150		0.150	mg/kg	50	2072602	JH	27-Jul-22	8021B	
Total BTEX	< 0.300		0.300	mg/kg	50	2072602	JH	27-Jul-22	8021B	
Surrogate: 4-Bromofluorobenzene (PID)			118 %	69.9	-140	2072602	JH	27-Jul-22	8021B	
Petroleum Hydrocarbons by GO	C FID									
GRO C6-C10*	<10.0		10.0	mg/kg	1	2072616	MS	26-Jul-22	8015B	
DRO >C10-C28*	<10.0		10.0	mg/kg	1	2072616	MS	26-Jul-22	8015B	
EXT DRO >C28-C36	<10.0		10.0	mg/kg	1	2072616	MS	26-Jul-22	8015B	
Surrogate: 1-Chlorooctane			75.9 %	43-	149	2072616	MS	26-Jul-22	8015B	
Surrogate: 1-Chlorooctadecane			87.5 %	42.5	-161	2072616	MS	26-Jul-22	8015B	

Cardinal Laboratories *=Accredited Analyte

PLEASE NOTE: Liability and Damages. Cardinal's liability and client's exclusive remedy for any claim arising, whether based in contract or tort, shall be limited to the amount paid by client for analyses. All claims, including those for negligence aring any other cause whistoever shall be deemed waived unless made in writing and received by Cardinal within thirty (30) days after completion of the applicable service. In no event shall Cardinal be liable for incidental or consequential damage including, without limitation, business interruptions, loss of use, or loss of profits incurred by client, its subsidiaries, affiliates or successors arising out of or related to the performance of the services hereunder by Cardinal, regardless of whether sur claim is based upon any of the above stated reasons or otherwise. Results relate only to the samples identified above. This report shall not be reproduced except in full with written approval of Cardinal Laboratories.

Celey D. Keine



Analytical Results For:

ENSOLUM 3122 NATIONAL PARKS HWY CARLSBAD NM, 88220 Project: OGDEN DUMP VALVE RELEASE

Project Number: 03C2012003

Project Manager: TACOMA MORRISSEY

Fax To:

Reported: 28-Jul-22 16:29

SS04 H223248-04 (Soil)

Analyte	Result	MDL	Reporting Limit	Units	Dilution	Batch	Analyst	Analyzed	Method	Notes
			Cardina	al Laborat	ories					
Inorganic Compounds										
Chloride	32.0		16.0	mg/kg	4	2072802	GM	28-Jul-22	4500-Cl-B	
Volatile Organic Compounds	by EPA Method	8021								
Benzene*	< 0.050		0.050	mg/kg	50	2072602	JH	27-Jul-22	8021B	
Toluene*	< 0.050		0.050	mg/kg	50	2072602	JH	27-Jul-22	8021B	
Ethylbenzene*	< 0.050		0.050	mg/kg	50	2072602	JH	27-Jul-22	8021B	
Total Xylenes*	< 0.150		0.150	mg/kg	50	2072602	JH	27-Jul-22	8021B	
Total BTEX	< 0.300		0.300	mg/kg	50	2072602	JH	27-Jul-22	8021B	
Surrogate: 4-Bromofluorobenzene (PIL))		119 %	69.9	-140	2072602	ЈН	27-Jul-22	8021B	
Petroleum Hydrocarbons by	GC FID									
GRO C6-C10*	<10.0		10.0	mg/kg	1	2072616	MS	26-Jul-22	8015B	
DRO >C10-C28*	<10.0		10.0	mg/kg	1	2072616	MS	26-Jul-22	8015B	
EXT DRO >C28-C36	<10.0		10.0	mg/kg	1	2072616	MS	26-Jul-22	8015B	
Surrogate: 1-Chlorooctane			63.8 %	43-	149	2072616	MS	26-Jul-22	8015B	
Surrogate: 1-Chlorooctadecane			72.1 %	42.5	-161	2072616	MS	26-Jul-22	8015B	

Cardinal Laboratories *=Accredited Analyte

PLEASE NOTE: Liability and Damages. Cardinal's liability and client's exclusive remedy for any claim arising, whether based in contract or tort, shall be limited to the amount paid by client for analyses. All claims, including those for negligence aring any other cause whistoever shall be deemed waived unless made in writing and received by Cardinal within thirty (30) days after completion of the applicable service. In no event shall Cardinal be liable for incidental or consequential damage including, without limitation, business interruptions, loss of use, or loss of profits incurred by client, its subsidiaries, affiliates or successors arising out of or related to the performance of the services hereunder by Cardinal, regardless of whether sur claim is based upon any of the above stated reasons or otherwise. Results relate only to the samples identified above. This report shall not be reproduced except in full with written approval of Cardinal Laboratories.

Celey D. Keene



Analytical Results For:

ENSOLUM 3122 NATIONAL PARKS HWY CARLSBAD NM, 88220 Project: OGDEN DUMP VALVE RELEASE

Project Number: 03C2012003

Project Manager: TACOMA MORRISSEY

Fax To:

Reported: 28-Jul-22 16:29

Inorganic Compounds - Quality Control

Cardinal Laboratories

		Reporting		Spike	Source		%REC		RPD	
Analyte	Result	Limit	Units	Level	Result	%REC	Limits	RPD	Limit	Notes
Batch 2072802 - 1:4 DI Water										
Blank (2072802-BLK1)				Prepared &	Analyzed:	28-Jul-22				
Chloride	ND	16.0	mg/kg							
LCS (2072802-BS1)				Prepared &	Analyzed:	28-Jul-22				
Chloride	416	16.0	mg/kg	400		104	80-120			
LCS Dup (2072802-BSD1)				Prepared &	: Analyzed:	28-Jul-22				
Chloride	416	16.0	mg/kg	400		104	80-120	0.00	20	

Cardinal Laboratories *=Accredited Analyte

PLEASE NOTE: Liability and Damages. Cardinal's liability and client's exclusive remedy for any claim arising, whether based in contract or tort, shall be limited to the amount paid by client for analyses. All claims, including those for negligence aring any other cause whistoever shall be deemed waived unless made in writing and received by Cardinal within thirty (30) days after completion of the applicable service. In no event shall Cardinal be liable for incidental or consequential damage including, without limitation, business interruptions, loss of use, or loss of profits incurred by client, its subsidiaries, affiliates or successors arising out of or related to the performance of the services hereunder by Cardinal, regardless of whether sur claim is based upon any of the above stated reasons or otherwise. Results relate only to the samples identified above. This report shall not be reproduced except in full with written approval of Cardinal Laboratories.

Celey D. Keine



%REC

Limits

89 9-126

84.3-123

89.1-124

RPD

Analytical Results For:

ENSOLUM 3122 NATIONAL PARKS HWY CARLSBAD NM, 88220

Analyte

m,p-Xylene

Total Xylenes

o-Xylene

Project: OGDEN DUMP VALVE RELEASE

Reported: 28-Jul-22 16:29

RPD

Limit

Notes

Project Number: 03C2012003

Reporting

Limit

0.100

0.050

0.150

Result

4 52

2.18

6.70

Project Manager: TACOMA MORRISSEY

Spike

Level

4.00

2.00

6.00

Source

Result

%REC

113

109

112

Fax To:

Volatile Organic Compounds by EPA Method 8021 - Quality Control

Cardinal Laboratories

Units

Batch 2072602 - Volatiles							
Blank (2072602-BLK1)				Prepared & Anal	yzed: 26-Jul-22		
Benzene	ND	0.050	mg/kg				
Toluene	ND	0.050	mg/kg				
Ethylbenzene	ND	0.050	mg/kg				
Total Xylenes	ND	0.150	mg/kg				
Total BTEX	ND	0.300	mg/kg				
Surrogate: 4-Bromofluorobenzene (PID)	0.0588		mg/kg	0.0500	118	69.9-140	
LCS (2072602-BS1)				Prepared & Anal	yzed: 26-Jul-22		
Benzene	2.05	0.050	mg/kg	2.00	103	83.4-122	
Toluene	2.13	0.050	mg/kg	2.00	107	84.2-126	
Ethylbenzene	2.19	0.050	mg/kg	2.00	109	84.2-121	

Surrogate: 4-Bromofluorobenzene (PID)	0.0571		mg/kg	0.0500	114	69.9-140			
LCS Dup (2072602-BSD1)				Prepared & Ana	lyzed: 26-Jul-22				
Benzene	2.03	0.050	mg/kg	2.00	102	83.4-122	1.00	12.6	
Toluene	2.12	0.050	mg/kg	2.00	106	84.2-126	0.572	13.3	
Ethylbenzene	2.16	0.050	mg/kg	2.00	108	84.2-121	1.15	13.9	
m,p-Xylene	4.46	0.100	mg/kg	4.00	111	89.9-126	1.49	13.6	
o-Xylene	2.12	0.050	mg/kg	2.00	106	84.3-123	2.63	14.1	
Total Xylenes	6.58	0.150	mg/kg	6.00	110	89.1-124	1.86	13.4	
Surrogate: 4-Bromofluorobenzene (PID)	0.0569		mg/kg	0.0500	114	69.9-140			

mg/kg

mg/kg

mg/kg

Cardinal Laboratories *=Accredited Analyte

PLEASE NOTE: Liability and Damages. Cardinal's liability and client's exclusive remedy for any claim arising, whether based in contract or tort, shall be limited to the amount paid by client for analyses. All claims, including those for negligence are any other cause whistoever shall be deemed waived unless made in writing and received by Cardinal within thirty (30) days after completion of the applicable service. In no event shall Cardinal be liable for incidental or consequential damage including, without limitation, business interruptions, loss of use, or loss of profits incurred by client, its subsidiaries, affiliates or successors arising out of or related to the performance of the services hereunder by Cardinal, regardless of whether succession are claim is based upon any of the above stated reasons or otherwise. Results relate only to the samples identified above. This report shall not be reproduced except in full with written approval of Cardinal Laboratories.

Celey D. Keine



%REC

Analytical Results For:

ENSOLUM 3122 NATIONAL PARKS HWY CARLSBAD NM, 88220

Surrogate: 1-Chlorooctadecane

Project: OGDEN DUMP VALVE RELEASE

Project Number: 03C2012003

Spike

50.0

Source

116

42.5-161

Project Manager: TACOMA MORRISSEY

Fax To:

Reporting

58.2

Reported: 28-Jul-22 16:29

RPD

Petroleum Hydrocarbons by GC FID - Quality Control

Cardinal Laboratories

Analyte	Result	Limit	Units	Level	Result	%REC	Limits	RPD	Limit	Notes
Batch 2072616 - General Prep - Organics										
Blank (2072616-BLK1)				Prepared &	દે Analyzed:	26-Jul-22				
GRO C6-C10	ND	10.0	mg/kg							
DRO >C10-C28	ND	10.0	mg/kg							
EXT DRO >C28-C36	ND	10.0	mg/kg							
Surrogate: 1-Chlorooctane	43.5		mg/kg	50.0		87.1	43-149			
Surrogate: 1-Chlorooctadecane	50.7		mg/kg	50.0		101	42.5-161			
LCS (2072616-BS1)				Prepared &	દે Analyzed:	26-Jul-22				
GRO C6-C10	190	10.0	mg/kg	200		94.9	78.5-128			
DRO >C10-C28	206	10.0	mg/kg	200		103	75.8-135			
Total TPH C6-C28	396	10.0	mg/kg	400		99.0	81.5-127			
Surrogate: 1-Chlorooctane	48.8		mg/kg	50.0		97.7	43-149			
Surrogate: 1-Chlorooctadecane	57.6		mg/kg	50.0		115	42.5-161			
LCS Dup (2072616-BSD1)				Prepared &	k Analyzed:	26-Jul-22				
GRO C6-C10	198	10.0	mg/kg	200		99.2	78.5-128	4.49	21.4	
DRO >C10-C28	205	10.0	mg/kg	200		103	75.8-135	0.347	17.9	
Total TPH C6-C28	404	10.0	mg/kg	400		101	81.5-127	2.00	17.6	
Surrogate: 1-Chlorooctane	50.8		mg/kg	50.0		102	43-149			

mg/kg

Cardinal Laboratories *=Accredited Analyte

PLEASE NOTE: Liability and Damages. Cardinal's liability and client's exclusive remedy for any claim arising, whether based in contract or tort, shall be limited to the amount paid by client for analyses. All claims, including those for negligence are any other cause whatsoever shall be deemed waived unless made in writing and received by Cardinal within thirty (30) days after completion of the applicable service. including, without limitation, business interruptions, loss of use, or loss of profits incurred by client, its subsidiaries, affiliates or successors arising out of or related to the performance of the services hereunder by Cardinal, regardless of whether su claim is based upon any of the above stated reasons or otherwise. Results relate only to the samples identified above. This report shall not be reproduced except in full with written approval of Cardinal Laboratories.

Celey D. Keene



Notes and Definitions

ND Analyte NOT DETECTED at or above the reporting limit

RPD Relative Percent Difference

** Samples not received at proper temperature of 6°C or below.

*** Insufficient time to reach temperature.

- Chloride by SM4500Cl-B does not require samples be received at or below 6°C

Samples reported on an as received basis (wet) unless otherwise noted on report

Cardinal Laboratories *=Accredited Analyte

PLEASE NOTE: Liability and Damages. Cardinal's liability and client's exclusive remedy for any claim arising, whether based in contract or tort, shall be limited to the amount paid by client for analyses. All claims, including those for negligence ar any other cause whistoever shall be deemed waived unless made in writing and received by Cardinal within thirty (30) days after completion of the applicable service. In no event shall Cardinal be liable for incidental or consequential damage including, without limitation, business interruptions, loss of use, or loss of profits incurred by client, its subsidiaries, affiliates or successors arising out of or related to the performance of the services hereunder by Cardinal, regardless of whether sur claim is based upon any of the above stated reasons or otherwise. Results relate only to the samples identified above. This report shall not be reproduced except in full with written approval of Cardinal Laboratories.

Celey D. Keine

Celey D. Keene, Lab Director/Quality Manager

Page 10 of 11

CHAIN-OF-CUSTODY AND ANALYSIS REQUEST



(575) 393-2326 FAX (575) 393-2476

Company Name:	1			Take I	01117				HEET	
Broiget Manager	.0	2		0	BILL IO			MINAL I SIS REC	KEROESI	1
Address: 3/2	1 acoma	The state of the		2 :	Commany RTA	9.				
city: Carls ba	7	İ	Zip: 88220		Attn: Pob Hall	111				
Phone #:		Fax#:			ss: 10451	ecos 57				
Project #: 03C 2012003	2012003	Project Owner:	ה	C	Land					
Project Name: C	Index Du	y Volve R	Release	St	State: X Zip: 7	76/				
Project Location: &	642, 6	my		P	Phone #:					_
Sampler Name:	Chas B	Rown		Fa	Fax #:		_			_
FOR LAB USE DNLY			, 	MATRIX	PRESERV. SAI	SAMPLING		_		
		*	ERS ATER	IER		,	X +			
Lab I.D.	Samp	Sample I.D.	(G)RAB OR # CONTAINI GROUNDW	WASTEWAT SOIL OIL SLUDGE OTHER:	ACID/BASE: ICE / COOL OTHER :	TIME	BTE			
77	1888	25 25	~~	//	1	250	//			
CM	\$ 3	5503	-	\	1 7-19	00055	7			
4	554	4055	5		7-19	0400 /	\			
N.EASE NOTE: Liability and Damages, Cardinal's lit nailyses. All claims including those for negligence at earlyce, his no event shall Cardinal be liable for incide earlyce. In no event shall Cardinal be liable for incide earlyce.	Damages. Cardinafs liability those for negligence and a dinaf be liable for incidental aut of or related to the performance of the performance.	PLEASE NOTE: Liability and Damages. Cardinal's liability and client's exclusive remedy for any claim arising whether based in contract or ton, shall be limited to the emount paid by the client for the numbers. All claims including those for nepfigence and any other cause whatspeers shall be determed winded unless made in writing and neceword by Cardinal within 30 days after competition of the applicable service. In no event what Cardinal be liable for incidental or consequental demagnes, including without limitation, business interruptions, loss of use, or loss of profits incrunity and profits and the control of the profits and the control of	any claim arising wheth deemed waived unless g without limitation, bus Cardinal, regardless of	er based in contract or to s made in writing and reco siness interruptions, loss o whether such claim is ba	a exclusive remedy for any claim srising whether based in controld or for, shall be limited to the amount paid by the client for the whatsoever shall be deemed waived unless made in writing and received by Cardinal within 30 days after completion of the retail damages, including without limitation, business interruptions, is so flues of posts incurred by client, its subsidiaries and characteristics of whether such claim is based upon any of the above stated reasons or otherwise services hereunder by Cardinal, regardless of whether such claim is based upon any of the above stated reasons or otherwise services in the subsidiaries.	aid by the client for the fler completion of the applicat y client, its subsidiaries, reasons or otherwise.	ole			
Relinquished By:		Date: 75-72	Received By:	Seria	V 0 V C	Verbal Result:		□ No Add'I Phone #: Please provide Email address:		
Relinquished By:		Date 35/32 Time: 12/	Received By	y:	9	REMARKS:	REMARKS: * Sample IDS changed co	msed espen	Tacoma de	Printer S.
Delivered By: (Circle One) Sampler - UPS - Bus - Other:	rcle One) Bus - Other:	Corrected Temp. "C 0. 12		Sample Condition Cool Intact Yes Yes	CHECKED BY:	Turnaround Time: Thermometer ID #113	ಪೆ	Bacteria (only Cool Intact ☐ Yes ☐ Yes) Sample Obse	
our or o	-	Control Control		No.		Correction Factor	まっしつこっ	N N	Corrected Temp °C	_

† Cardinal cannot accept verbal changes. Please email changes to celey.keene@cardinallabsnm.com

Page 11 of 11



APPENDIX D

Form C-141

District I
1625 N. French Dr., Hobbs, NM 88240
District II
811 S. First St., Artesia, NM 88210
District III
1000 Rio Brazos Road, Aztec, NM 87410
District IV
1220 S. St. Francis Dr., Santa Fe, NM 87505

State of New Mexico Energy Minerals and Natural Resources Department

Oil Conservation Division 1220 South St. Francis Dr. Santa Fe, NM 87505 Form C-141
Revised August 24, 2018
Submit to appropriate OCD District office

Incident ID	nAPP2216725109
District RP	
Facility ID	fAB1904636949
Application ID	

Release Notification

Responsible Party

		itesp.	UNIDER	,				
Responsible Party BT	A OIL PRODUCE	ERS, LLC		OGRID	260297			
Contact Name Bob I	Hall			Contact Tele	ephone 432-682-3753			
Contact email bhall@	btaoil.com			Incident # (a.	ssigned by OCD) nAPP2216725109			
Contact mailing address	104 S Pecos Mid	lland, TX 79701						
		Location	of R	elease Soi	urce			
Latitude 32.261866				Longitude	104.117304			
		(NAD 83 in dec	imal deg	rees to 5 decimal	places)			
Site Name Ogden Dun	np Valve Release			Site Type	Battery			
Date Release Discovered	1 06-15-2022			API# (if applied	cable)			
Unit Letter Section	Township	Range		County				
E 32	23 S	28 E		Eddy				
Surface Owner: X State	Federal T	ribal Private (A	ume of R	elease Instification for the volumes provided below)				
X Crude Oil	Volume Release		Carcaraci	tons of specific in	Volume Recovered (bbls) 5			
X Produced Water	Volume Release	ed (bbls) 72			Volume Recovered (bbls) 70			
	Is the concentra	tion of dissolved cl >10,000 mg/l?	hloride	in the	☐ Yes ☐ No			
Condensate	Volume Release				Volume Recovered (bbls)			
☐ Natural Gas	Volume Release	ed (Mcf)			Volume Recovered (Mcf)			
Other (describe)	Volume/Weight	Released (provide	e units)		Volume/Weight Recovered (provide units)			
Cause of Release Dump valve cut out an	d released produce	d fluids into lined s	seconda	ary containme	ent.			

Received by OCD: 11/15/2023 12:48:55 PM Form C-141 State of New Mexico

Page 49 of 53

Page 2

Oil Conservation Division

	I uge +7 oj .
ncident ID	nAPP2216725109
District RP	
Facility ID	fAB1904636949
Application ID	

Was this a major	If YES, for what reason(s) does the responsi	ble party consider this a major release?
release as defined by 19.15.29.7(A) NMAC?	Release greater than 25 bbls	
X Yes No		
	notice given to the OCD? By whom? To whom 16/2022 at 7 AM to the NMOCD via the NOI	m? When and by what means (phone, email, etc)? R.
	Initial Res	ponse
The responsible	party must undertake the following actions immediately u	nless they could create a safety hazard that would result in injury
The source of the rele	ease has been stopped.	
X The impacted area ha	as been secured to protect human health and th	e environment.
X Released materials ha	ave been contained via the use of berms or dik	es, absorbent pads, or other containment devices.
X All free liquids and re	ecoverable materials have been removed and a	managed appropriately.
If all the actions describe	d above have <u>not</u> been undertaken, explain wh	ny:
has begun, please attach	a narrative of actions to date. If remedial ef	nediation immediately after discovery of a release. If remediation forts have been successfully completed or if the release occurred ase attach all information needed for closure evaluation.
I hereby certify that the info	ormation given above is true and complete to the be	st of my knowledge and understand that pursuant to OCD rules and
public health or the environ	ment. The acceptance of a C-141 report by the OC	ations and perform corrective actions for releases which may endanger D does not relieve the operator of liability should their operations have
failed to adequately investig	gate and remediate contamination that pose a threat	to groundwater, surface water, human health or the environment. In sponsibility for compliance with any other federal, state, or local laws
and/or regulations.	of a C-141 report does not reneve the operator of re-	sponsibility for compitance with any other rederal, state, or rocal laws
Printed Name: _ Bob Hal	11	Title: Environmental Manager
Signature: Boli	4 7 4	Date: 9/15/2022
email: bhall@btaoil.co		Telephone: 432-682-3753
OCD Only		
Received by:Joc	elyn Harimon	Date: 09/16/2022

Received by OCD: 11/15/2023 12:48:55 PM

Page 50 of 53

Form C-141 Page 3

State of New Mexico Oil Conservation Division

	Tuge 30 of .
ncident ID	nAPP2216725109
District RP	
Facility ID	fAB1904636949
Application ID	

Site Assessment/Characterization

This information must be provided to the appropriate district office no taler than 50 days after the release discovery date.		
What is the shallowest depth to groundwater beneath the area affected by the release?	50-100 (ft bgs)	
Did this release impact groundwater or surface water?	Yes X No	
Are the lateral extents of the release within 300 feet of a continuously flowing watercourse or any other significant watercourse?	Yes X No	
Are the lateral extents of the release within 200 feet of any lakebed, sinkhole, or playa lake (measured from the ordinary high-water mark)?	Yes X No	
Are the lateral extents of the release within 300 feet of an occupied permanent residence, school, hospital, institution, or church?	Yes X No	
Are the lateral extents of the release within 500 horizontal feet of a spring or a private domestic fresh water well used by less than five households for domestic or stock watering purposes?	Yes X No	
Are the lateral extents of the release within 1000 feet of any other fresh water well or spring?	Yes X No	
Are the lateral extents of the release within incorporated municipal boundaries or within a defined municipal fresh water well field?	Yes X No	
Are the lateral extents of the release within 300 feet of a wetland?	☐ Yes ☒ No	
Are the lateral extents of the release overlying a subsurface mine?	Yes X No	
Are the lateral extents of the release overlying an unstable area such as karst geology?	X Yes No	
Are the lateral extents of the release within a 100-year floodplain?	Yes X No	
Did the release impact areas not on an exploration, development, production, or storage site?	Yes X No	
Attach a comprehensive report (electronic submittals in .pdf format are preferred) demonstrating the lateral and vertical extents of soil contamination associated with the release have been determined. Refer to 19.15.29.11 NMAC for specifics.		
Characterization Report Checklist: Each of the following items must be included in the report.		
Scaled site map showing impacted area, surface features, subsurface features, delineation points, and monitoring wells. Field data		

- X Data table of soil contaminant concentration data
- Depth to water determination
- X Determination of water sources and significant watercourses within ½-mile of the lateral extents of the release
- Boring or excavation logs
- Photographs including date and GIS information
- Topographic/Aerial maps
- X Laboratory data including chain of custody

If the site characterization report does not include completed efforts at remediation of the release, the report must include a proposed remediation plan. That plan must include the estimated volume of material to be remediated, the proposed remediation technique, proposed sampling plan and methods, anticipated timelines for beginning and completing the remediation. The closure criteria for a release are contained in Table 1 of 19.15.29.12 NMAC, however, use of the table is modified by site- and release-specific parameters.

Received by OCD: 11/15/2023 12:48:55 PM Form C-141 State of New Mexico

Page 51 of 53

Page 4

Oil Conservation Division

	I uge 31 of 3
Incident ID	nAPP2216725109
District RP	
Facility ID	fAB1904636949
Application ID	

I hereby certify that the information given above is true and complete to the regulations all operators are required to report and/or file certain release not public health or the environment. The acceptance of a C-141 report by the failed to adequately investigate and remediate contamination that pose a thr addition, OCD acceptance of a C-141 report does not relieve the operator of and/or regulations.	ifications and perform corrective actions for releases which may endanger OCD does not relieve the operator of liability should their operations have eat to groundwater, surface water, human health or the environment. In
Printed Name: Bob Hall	Title: Environmental Manager
Signature: Bol Hall	Date: 9/15/2022
email: bhall@btaoil.com	Telephone: 432-682-3753
OCD Only	
Received by:Jocelyn Harimon	Date:09/16/2022

ved by OCD: 11/15/2023 12:48:55 PM Page 52 of 53

	- "8" - " " " " " " " " " " " " " " " "
Incident ID	nAPP2216725109
District RP	
Facility ID	fAB1904636949
Application ID	

Remediation Plan

Remediation Plan Checklist: Each of the following items must be	e included in the plan.	
 □ Detailed description of proposed remediation technique □ Scaled sitemap with GPS coordinates showing delineation point □ Estimated volume of material to be remediated □ Closure criteria is to Table 1 specifications subject to 19.15.29. □ Proposed schedule for remediation (note if remediation plan times) 	2(C)(4) NMAC	
<u>Deferral Requests Only</u> : Each of the following items must be con	firmed as part of any request for deferral of remediation.	
Contamination must be in areas immediately under or around predeconstruction.	roduction equipment where remediation could cause a major facility	
Contamination does not cause an imminent risk to human health	n, the environment, or groundwater.	
I hereby certify that the information given above is true and complete to the best of my knowledge and understand that pursuant to OCD rules and regulations all operators are required to report and/or file certain release notifications and perform corrective actions for releases which may endanger public health or the environment. The acceptance of a C-141 report by the OCD does not relieve the operator of liability should their operations have failed to adequately investigate and remediate contamination that pose a threat to groundwater, surface water, human health or the environment. In addition, OCD acceptance of a C-141 report does not relieve the operator of responsibility for compliance with any other federal, state, or local laws and/or regulations.		
Printed Name:Kelton Beaird	Title:Environmental Manager	
Signature:	Date:11/15/2023	
email:kbeaird@btaoil.com	Telephone:432-312-2203	
OCD Only		
· · · · · · · · · · · · · · · · · · ·	Data: 11/15/2022	
Received by: Shelly Wells	Date: <u>11/15/2023</u>	
Approved Approved with Attached Conditions of	Approval	
Signature:	Date:	

District I
1625 N. French Dr., Hobbs, NM 88240
Phone: (575) 393-6161 Fax: (575) 393-0720 District II

811 S. First St., Artesia, NM 88210 Phone: (575) 748-1283 Fax: (575) 748-9720 District III

1000 Rio Brazos Rd., Aztec, NM 87410 Phone:(505) 334-6178 Fax:(505) 334-6170

1220 S. St Francis Dr., Santa Fe, NM 87505 Phone:(505) 476-3470 Fax:(505) 476-3462

State of New Mexico Energy, Minerals and Natural Resources Oil Conservation Division 1220 S. St Francis Dr. **Santa Fe, NM 87505**

CONDITIONS

Action 286052

CONDITIONS

Operator:	OGRID:
BTA OIL PRODUCERS, LLC	260297
104 S Pecos	Action Number:
Midland, TX 79701	286052
	Action Type:
	[C-141] Release Corrective Action (C-141)

CONDITIONS

Created By	Condition	Condition Date
scott.rodgers	Deferral approved. Deferral of sample point BH01 is approved until plugging and abandonment or a major facility deconstruction, whichever comes first. A complete and accurate remediation report and/or reclamation report will need to be submitted at that time.	2/22/2024