

Well Name	Well Number	US Well Number	Lease Number	Case Number	Operator
Simon Camamile	204H	3001554366	NMNM142221	NMNM142221	MATADOR
SIMON	203H	3001554303	NMNM0142221	NMNM0142221	MATADOR

Notice of Intent

Sundry ID: 2802298

Type of Submission: Notice of Intent

Type of Action: APD Change

Date Sundry Submitted: 07/23/2024 Time Sundry Submitted: 05:38

Date proposed operation will begin: 07/23/2024

Procedure Description: LANGUAGE FOR 203 and 204: Matador is filing this sundry to correct the spacing unit size for this well, as reflected on the attached C102. There are no other changes to the well. This nonstandard spacing unit has been approved pursuant to NMOCD Order No. 22654.

NOI Attachments

Procedure Description

C_SIMON_CAMAMILE_0206_FC_204H_S_HSU_Correction_20240723053737.pdf

C_SIMON_CAMAMILE_0206_FC_203H_S_HSU_correction_20240723053708.pdf

Operator

I certify that the foregoing is true and correct. Title 18 U.S.C. Section 1001 and Title 43 U.S.C. Section 1212, make it a crime for any person knowingly and willfully to make to any department or agency of the United States any false, fictitious or fraudulent statements or representations as to any matter within its jurisdiction. Electronic submission of Sundry Notices through this system satisfies regulations requiring a

Operator Electronic Signature: NICKY FITZGERALD Signed on: JUL 23, 2024 05:36 AM

Name: MATADOR PRODUCTION COMPANY

Title: Regulatory Consultant

Street Address: 5400 LBJ FREEWAY STE 1500

City: DALLAS State: TX

Phone: (972) 371-5448

Email address: nicky.fitzgerald@matadorresources.com

Field

Representative Name:

Street Address:

City: State: Zip

Phone:

Email address:

BLM Point of Contact

BLM POC Name: CHRISTOPHER WALLS

BLM POC Title: Petroleum Engineer

BLM POC Phone: 5752342234 BLM POC Email Address: cwalls@blm.gov

Disposition: Approved **Disposition Date:** 10/04/2024

Signature: Chris Walls

Form 3160-5 (June 2019)

UNITED STATES DEPARTMENT OF THE INTERIOR

FORM APPROVED
OMB No. 1004-0137
Expires: October 31, 202

BURI	EAU OF LAND MAN	5. Lease Serial No.6. If Indian, Allottee or Tribe Name				
Do not use this t	IOTICES AND REPC form for proposals t Use Form 3160-3 (A					
SUBMIT IN T	TRIPLICATE - Other instru	7. If Unit of CA/Agreement, Name and/or No.				
1. Type of Well Oil Well Gas W	Vell Other			8. Well Name and No.		
2. Name of Operator				9. API Well No.		
3a. Address		3b. Phone No. (inclu	de area code)	10. Field and Pool or Explor	atory Area	1
4. Location of Well (Footage, Sec., T.,R	R.,M., or Survey Description)			11. Country or Parish, State		
12. CHE	CK THE APPROPRIATE BO	OX(ES) TO INDICAT	ΓΕ NATURE	OF NOTICE, REPORT OR O	THER DA	ΓΑ
TYPE OF SUBMISSION			TYP	E OF ACTION		
Notice of Intent	Acidize Alter Casing	Deepen Hydraulic 1	Fracturing	Production (Start/Resume		Water Shut-Off Well Integrity
Subsequent Report	Casing Repair	New Const	_	Recomplete	_	Other
Subsequent Report	Change Plans	Plug and A	bandon	Temporarily Abandon		
Final Abandonment Notice	Convert to Injection	Plug Back		Water Disposal		
is ready for final inspection.)	true and someth News (D.)	utod/Timed)				
14. I hereby certify that the foregoing is	true and correct. Name (Pri	nted/Typed) Title				
		Title				
Signature		Date	:			
	THE SPACE	FOR FEDERA	L OR STA	ATE OFICE USE		
Approved by						
			Title		Date	
Conditions of approval, if any, are attack certify that the applicant holds legal or ewhich would entitle the applicant to con	equitable title to those rights i		Office		'	
Title 18 U.S.C Section 1001 and Title 43	3 U.S.C Section 1212, make	it a crime for any pers	son knowingl	y and willfully to make to any	departmen	t or agency of the United States

any false, fictitious or fraudulent statements or representations as to any matter within its jurisdiction.

(Instructions on page 2)

GENERAL INSTRUCTIONS

This form is designed for submitting proposals to perform certain well operations and reports of such operations when completed as indicated on Federal and Indian lands pursuant to applicable Federal law and regulations. Any necessary special instructions concerning the use of this form and the number of copies to be submitted, particularly with regard to local area or regional procedures and practices, are either shown below, will be issued by or may be obtained from the local Federal office.

SPECIFIC INSTRUCTIONS

Item 4 - Locations on Federal or Indian land should be described in accordance with Federal requirements. Consult the local Federal office for specific instructions.

Item 13: Proposals to abandon a well and subsequent reports of abandonment should include such special information as is required by the local Federal office. In addition, such proposals and reports should include reasons for the abandonment; data on any former or present productive zones or other zones with present significant fluid contents not sealed off by cement or otherwise; depths (top and bottom) and method of placement of cement plugs; mud or other material placed below, between and above plugs; amount, size, method of parting of any casing, liner or tubing pulled and the depth to the top of any tubing left in the hole; method of closing top of well and date well site conditioned for final inspection looking for approval of the abandonment. If the proposal will involve **hydraulic fracturing operations**, you must comply with 43 CFR 3162.3-3, including providing information about the protection of usable water. Operators should provide the best available information about all formations containing water and their depths. This information could include data and interpretation of resistivity logs run on nearby wells. Information may also be obtained from state or tribal regulatory agencies and from local BLM offices.

NOTICES

The privacy Act of 1974 and the regulation in 43 CFR 2.48(d) provide that you be furnished the following information in connection with information required by this application.

AUTHORITY: 30 U.S.C. 181 et seq., 351 et seq., 25 U.S.C. 396; 43 CFR 3160.

PRINCIPAL PURPOSE: The information is used to: (1) Evaluate, when appropriate, approve applications, and report completion of subsequent well operations, on a Federal or Indian lease; and (2) document for administrative use, information for the management, disposal and use of National Resource lands and resources, such as: (a) evaluating the equipment and procedures to be used during a proposed subsequent well operation and reviewing the completed well operations for compliance with the approved plan; (b) requesting and granting approval to perform those actions covered by 43 CFR 3162.3-2, 3162.3-3, and 3162.3-4; (c) reporting the beginning or resumption of production, as required by 43 CFR 3162.4-1(c)and (d) analyzing future applications to drill or modify operations in light of data obtained and methods used.

ROUTINE USES: Information from the record and/or the record will be transferred to appropriate Federal, State, local or foreign agencies, when relevant to civil, criminal or regulatory investigations or prosecutions in connection with congressional inquiries or to consumer reporting agencies to facilitate collection of debts owed the Government.

EFFECT OF NOT PROVIDING THE INFORMATION: Filing of this notice and report and disclosure of the information is mandatory for those subsequent well operations specified in 43 CFR 3162.3-2, 3162.3-3, 3162.3-4.

The Paperwork Reduction Act of 1995 requires us to inform you that:

The BLM collects this information to evaluate proposed and/or completed subsequent well operations on Federal or Indian oil and gas leases.

Response to this request is mandatory.

The BLM would like you to know that you do not have to respond to this or any other Federal agency-sponsored information collection unless it displays a currently valid OMB control number.

BURDEN HOURS STATEMENT: Public reporting burden for this form is estimated to average 8 hours per response, including the time for reviewing instructions, gathering and maintaining data, and completing and reviewing the form. Direct comments regarding the burden estimate or any other aspect of this form to U.S. Department of the Interior, Bureau of Land Management (1004-0137), Bureau Information Collection Clearance Officer (WO-630), 1849 C St., N.W., Mail Stop 401 LS, Washington, D.C. 20240

Additional Information

Batch Well Data

SIMON CAMAMILE 0206 FED COM 203H, US Well Number: 3001554303, Case Number: NMNM0142221, Lease Number: NMNM0142221, Operator: MATADOR PRODUCTION COMPANY

Simon Camamile 0206 Fed Com 204H, US Well Number: 3001554366, Case Number: NMNM142221, Lease Number: NMNM142221, Operator:MATADOR PRODUCTION COMPANY

Section Township

Range

Lot Idn

District I
1625 N. French Dr., Hobbs, NM 88240
Phone: (575) 393-6161 Fax: (575) 393-0720
District II
811 S. First St., Artesia, NM 88210
Phone: (575) 748-1283 Fax: (575) 748-9720
District III
1000 Rio Brazos Road, Aztec, NM 87410
Phone: (505) 334-6178 Fax: (505) 334-6170
District IV
1220 S. St. Francis Dr., Santa Fe, NM 87505
Phone: (505) 476-3460 Fax: (505) 476-3462

State of New Mexico
Energy, Minerals & Natural Resources
Department
OIL CONSERVATION DIVISION
1220 South St. Francis Dr.
Santa Fe, NM 87505

FORM C-102
Revised August 1, 2011
Submit one copy to appropriate
District Office

AMENDED REPORT

WELL LOCATION AND ACREAGE DEDICATION PLAT

¹ API Number		² Pool Code	³ Pool Name			
30-015-54366		98315	WC BURTON FLAT UPPER	WOLFCAMP EAST		
⁴ Property Code	⁴ Property Code ⁵ Property Name					
333938		204H				
⁷ OGRID No.		⁸ O _l	perator Name	⁹ Elevation		
228937	228937 MATADOR PRODUCTION COMPANY					
¹⁰ Surface Location						

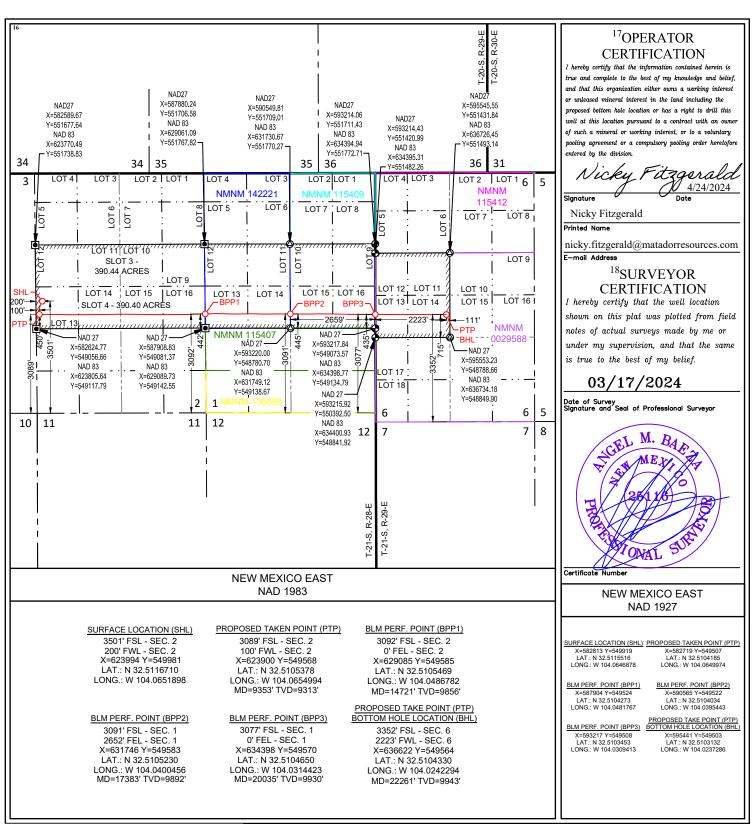
Feet from the North/South line

13	2	21-S	28-E	•	3501'	SOUTH	200'	WEST	EDDY
•	¹¹ Bottom Hole Location If Different From Surface								
UL or lot no.	Section	Township	Range	Lot Idn	Feet from the	North/South line	Feet from the	East/West line	County
14	6	21-S	29-E	_	3352'	SOUTH	2223'	WEST	EDDY
12Dedicated Acr	es ¹³ Joint or	Infill 14Co	onsolidation Co	de ¹⁵ Ord	er No.				
780.84	ļ								

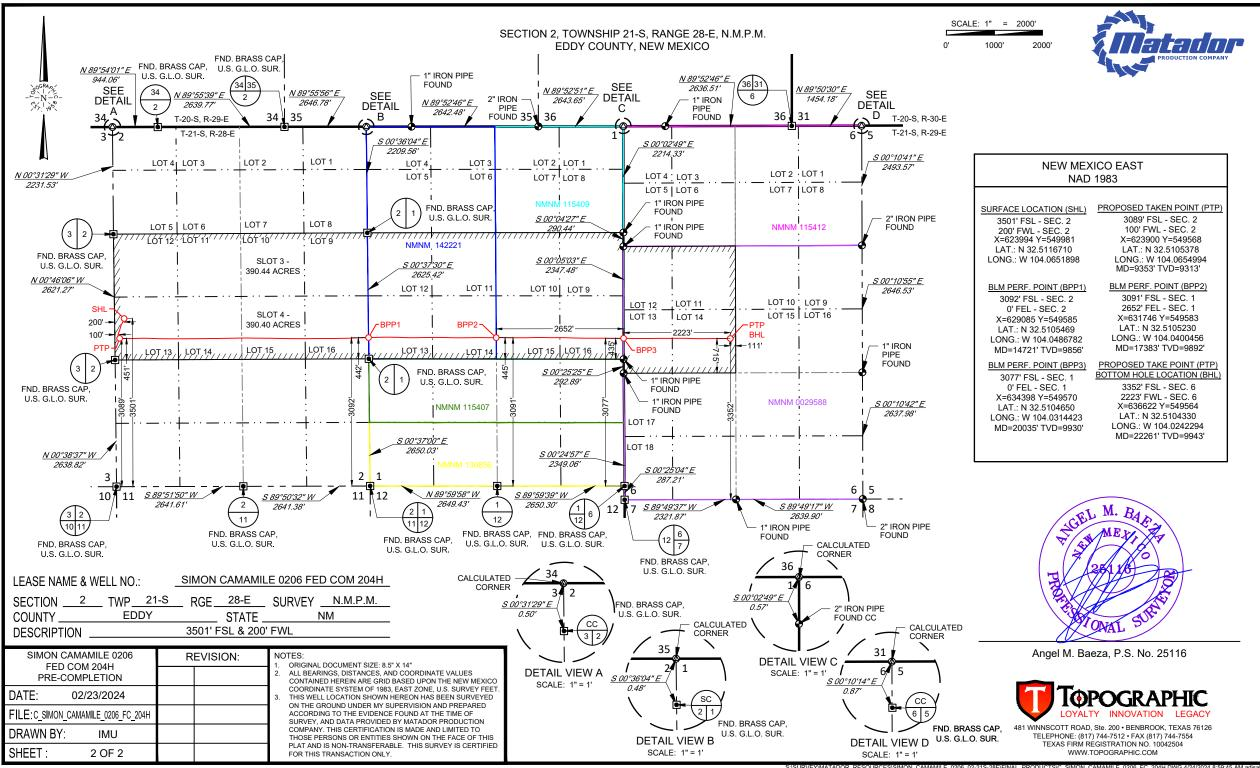
Feet from the

East/West line

No allowable will be assigned to this completion until all interests have been consolidated or a non-standard unit has been approved by the division.







<u>District I</u> 1625 N. French Dr., Hobbs, NM 88240 Phone: (575) 393-6161 Fax: (575) 393-0720 District II 811 S. First St., Artesia, NM 88210 Phone: (575) 748-1283 Fax: (575) 748-9720 Prione: (5/5) /48-1283 Fax: (5/5) /48-9/20 District III 1000 Rio Brazos Road, Aztec, NM 87410 Phone: (505) 334-6178 Fax: (505) 334-6170 District IV 1220 S. St. Francis Dr., Santa Fe, NM 87505 Phone: (505) 476-3460 Fax: (505) 476-3462

UL or lot no.

State of New Mexico Energy, Minerals & Natural Resources Department OIL CONSERVATION DIVISION 1220 South St. Francis Dr. Santa Fe, NM 87505

FORM C-102 Revised August 1, 2011 Submit one copy to appropriate **District Office**

East/West line

AMENDED REPORT

WELL LOCATION AND ACREAGE DEDICATION PLAT

¹ API Number		² Pool Code	³ Pool Name				
30-015-54303		98315	98315 WC BURTON FLAT UPPER WOLFO				
⁴ Property Code		operty Name	⁶ Well Number				
333938		SIMON CAMAMILE 0206 FED COM					
⁷ OGRID No.		⁸ Operator Name					
228937	MATADOR PRODUCTION COMPANY 3311						
¹⁰ Surface Location							

North/South line

Feet from the

Feet from the

13	2	21-S	28-E	-	3531'	SOUTH	170'	WEST	EDDY
11Bottom Hole Location If Different From Surface									
UL or lot no.	Section	Township	Range	Lot Idn	Feet from the	North/South line	Feet from the	East/West line	County
11	6	21-S	29-E	_	3104'	NORTH	2084'	WEST	EDDY

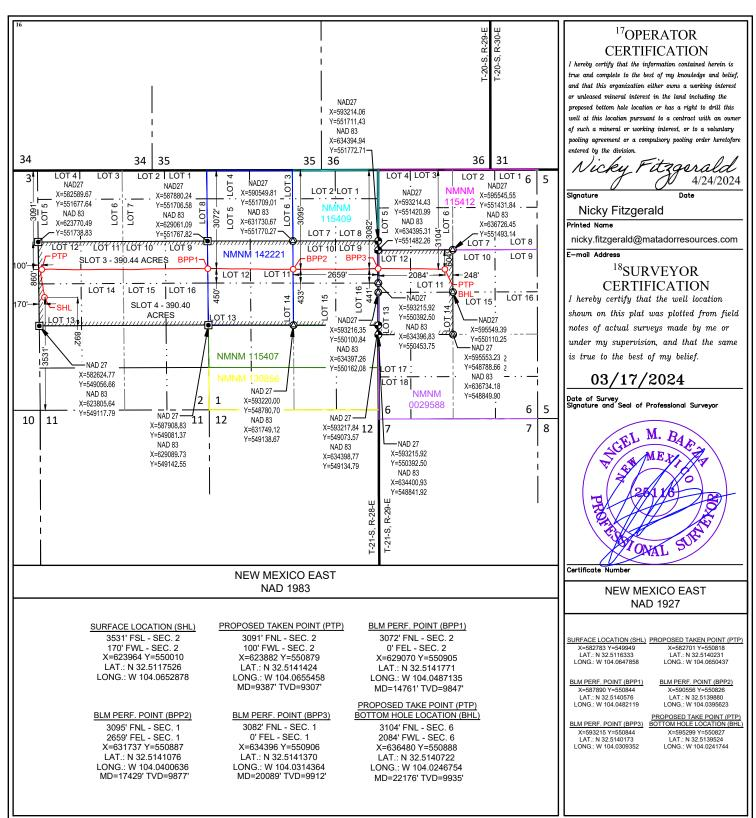
14Consolidation Code Dedicated Acres ³Joint or Infill Order No. 780.84

Range

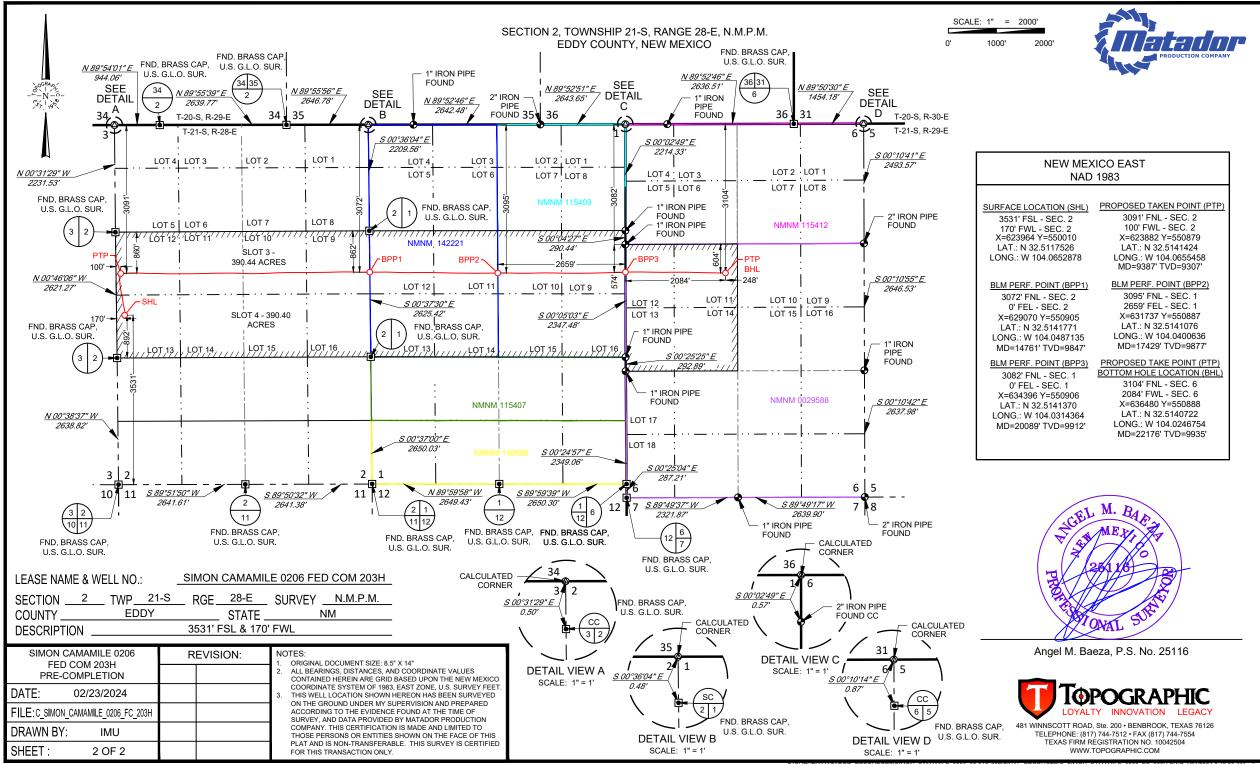
Lot Idn

Section Township

No allowable will be assigned to this completion until all interests have been consolidated or a non-standard unit has been approved by the division.







Sante Fe Main Office Phone: (505) 476-3441

General Information Phone: (505) 629-6116

Online Phone Directory https://www.emnrd.nm.gov/ocd/contact-us

State of New Mexico Energy, Minerals and Natural Resources Oil Conservation Division 1220 S. St Francis Dr. Santa Fe, NM 87505

CONDITIONS

Action 389968

CONDITIONS

Operator:	OGRID:
MATADOR PRODUCTION COMPANY	228937
One Lincoln Centre	Action Number:
Dallas, TX 75240	389968
	Action Type:
	[C-103] NOI Change of Plans (C-103A)

CONDITIONS

Created By	Condition	Condition Date
ward.rikala	Any previous COA's not addressed within the updated COA's still apply.	1/28/2025