DOYLE HARTMAN

Oil and Natural Gas Overator **500 NORTH MAIN** P.O. BOX 10426 MIDLAND, TEXAS 79702

(432) 684-4011

N Pate In - 10/29/03
tor Suspence - 11/18/03

Engineer - Stagner
hagged In - ms
Type: NSS

Appl. No. pMESO-330733786

(432) 682-7616 FAX

October 29, 2003

Via FedEx

Michael E. Stogner, Chief Hearing Officer New Mexico Oil Conservation Division 1220 S. Saint Francis Drive Santa Fe. New Mexico 87505

RECEIVED

OCT 29 2003

Oil Conservation Division

Ä

Re: Administrative Application for:

- 1. Amend NSP-194-A from 120 acres back to 160 acres
- 2. Simultaneous Dedication

Hansen State No. 4 1980' FNL and 990' FEL (H) Section 16, T-20-S, R-37-E Lea County, New Mexico

30-025-06127

[NSP-194 and NSP-194-A/160-acre Eumont P.U.]

Gentlemen.

Reference is made to the herein enclosed NMOCD Administrative Orders NSP-194 (dated 10/22/1955) and NSP-194-A (dated 05/27/1998). Administrative Order NSP-194 approved the non-standard, 160-acre Hansen State Eumont proration unit consisting of the NE/4 Section 16, T-20-S, R-37-E, Lea County, New Mexico. After an eight-year shut-in period, Doyle Hartman returned the Hansen State No. 4 to active producing status in April, 1998. When it was returned to production, the Hansen State No. 4 was a Eumont Oil well. This situation made it necessary to dedicate 40 acres from the non-standard, 160-acre Hansen State Eumont proration unit to the Hansen State No. 4 Eumont Oil well, hence Administrative Order NSP-194-A was approved. Administrative Order NSP-194-A approved the non-standard, 120-acre Hansen State Eumont proration unit consisting of the N/2 NE/4 and SW/4 NE/4 Section 16, T-20-S, R-37-E, Lea County, New Mexico. In May, 2001, the Hansen State No. 4 was recompleted as a Eumont Gas well.

By copy of this letter, Doyle Hartman hereby makes application for the amendment of Administrative Order NSP-194-A from 120 acres back to the original 160 acres. Application is also made for the simultaneous dedication of the Hansen State No. 4 Eumont Gas well to the non-standard, 160-acre Hansen State Eumont proration unit.

Notice of this administrative application, and our request for written waiver (as enclosed herewith), has been sent by certified mail to the adjacent and diagonal Eumont operators, which operators are listed below.

New Mexico Oil Conservation Division October 29, 2003 Page 2

Very truly yours,

DOYLE HARTMAN, Oil Operator

Steve Hartman Engineer

Enclosures

New Mexico Oil Conservation Division

New Mexico Energy, Minerals and Natural Resources Department

Attn: Donna Mull 1625 French Dr. Hobbs, NM 88240

Adjacent and Offset Eumont Operators

ChevronTexaco 15 Smith Road Midland, TX 79705

Attn: Mr. Greg Hild,

NM Area Manager

ConocoPhillips 4001 Penbrook Street Odessa, TX 79762

Attn:

Mr. Bill Patterson,

Manager

Amerada Hess Corporation Box 840 Seminole, TX 79360 100 NW 7th Seminole, TX 79360

Attn:

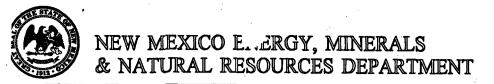
Ms. Becky Tupman,

Production & Engineering Manager

New Mexico Oil Conservation Division October 29, 2003 Page 3

> John D. Hendrix Corporation Box 3040 Midland, TX 79702 110 N. Marienfeld, Suite 400 Midland, TX 79701 Attn: Mr. John H. Hendrix, President

Doyle Hartman, Oil Operator-Midland



OIL CONSERVATION DIVISION 2040 South Pacheco Street Santa Fe, New Mexico 87505 (505) 827-7131

May 27, 1998

Doyle Hartman, Oil Operator P. O. Box 10426 Midland, Texas 79702 Attention: Don Mashburn

Administrative Order NSP-194-A

Dear Mr. Mashburn:

Reference is made to your application dated May 4, 1998, for a 120-acre non-standard gas spacing and proration unit consisting of the following acreage in the Eumont Gas Pool:

LEA COUNTY, NEW MEXICO TOWNSHIP 20 SOUTH, RANGE 37 EAST, NMPM Section 16: N/2 NE/4 and SW/4 NE/4

It is my understanding that this unit is to be dedicated to the existing Hansen State Well No. 7 (API No. 30-025-30849), located at a standard gas well location 900 feet from the North line and 1980 feet from the East line (Unit B) of Section 16.

By the authority granted me under the provisions of Rule 2(d) of the "General Rules for the Prorated Gas Pools of New Mexico/Special Rules and Regulations for the Eumont Gas Pool," as promulgated by Division Order No. R-8170, as amended, Doyle Hartman, Oil Operator is hereby authorized to operate the above-described non-standard 120-acre gas spacing and proration unit, with allowable assigned thereto in accordance with Rule 5 of said special pool rules based upon the unit size of 120 acres.

Sincerely,

Joji Wrotenbery

Director

LW/MES/kv

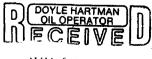
cc:

New Mexico Oil Conservation Division - Hobbs

File: NSP-194

REMARKS:

The previously approved Division Administrative Order NSP-194, dated October 22, 1955, which order authorized a 160-acre non-standard Eumont gas spacing and proration unit comprising the NE/4 of Section 16 and dedicated to the Hanson State Well No. 4 (API No. 30-045-06127), located at a standard gas well location 1980 feet from the North line and 990 feet from the East line (Unit H) of Section 16, is hereby placed in abeyance until further notice.



JUN 05 1998

GOVERNOR JOHN F. SIMMS

New Mexico OIL CONSERVATION COMMISSION

LAND COMMISSIONER E. S. WALKER

STATE GEOLOGIST W. B. MACEY SECRETARY DIRECTOR



SANTA FE. NEW MEXICO.

October 22, 1955

The Ohio Oil Company P. O. Box 552 Midland, Texas

Attention: Mr. C. S. Mills

Administrative Order NSP-194

Gentlemen:

Reference is made to your application for approval of a 160-acre non-standard gas proration unit in the Europe Gas Pool consisting of the following acreage:

Township 20 South, Range 37 East, NMPM NE/4 of Section 16

It is understood that this unit is to be ascribed to your State-Hansen Well No. 4, located 1980 feet from the north line and 990 feet from the east line and in the SE/4 NE/4 of Section 16, Township 20 South, Range 37 East, NMPM, Lea County, New Mexico.

By authority granted me under provisions of Rule 7 (5), Section 6 of the Special Rules and Regulations for the Eument Gas Pool, as set forth in Order R-520, you are hereby authorized to operate the above described acreage as a non-standard gas proration unit, with allowable to be assigned thereto in accordance with pool rules, based upon the unit size of 160 acres.

Very truly yours

W. B. Macey

Secretary-Director

WBM:jh

gc: Oil Conservation Commission, Hobbs

N. M. Oil & Gas Engr., Comm., Hobbs

N. M. State Land Office, Santa Fe

District I PO Box 1980, Hobbs, NM 88241-1980

District II 811 South First, Artesia, NM 88210

District III 1000 Rio Brazos Rd., Aztec, NM 87410

District IV 2040 South Pacheco, Santa Fe, NM 87505

State of New Mexico

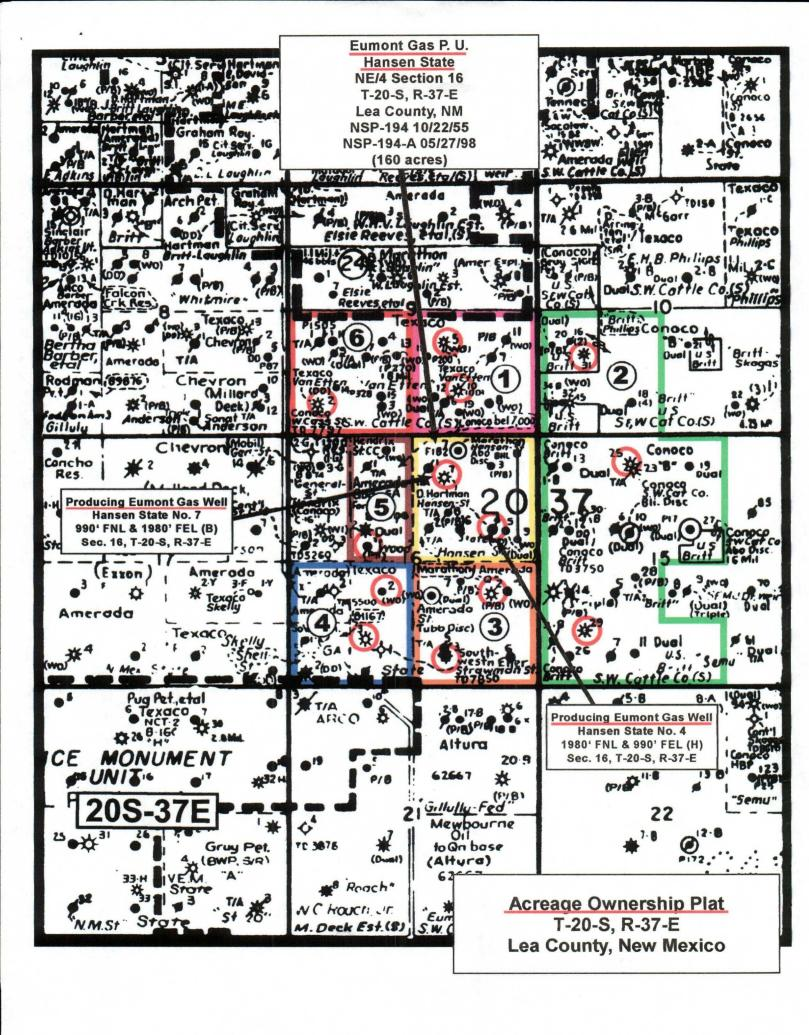
Energy, Minerals & Natural Resources Department

Form C-102
Revised October 18, 1994
Instructions on back
Submit to Appropriate District Office
State Lease - 4 Copies
Fee Lease - 3 Copies

OIL CONSERVATION DIVISION 2040 South Pacheco Santa Fe, NM 87505

AMENDED REPORT

WELL LOCATION AND ACREAGE DEDICATION PLAT API Number Pool Code 30-025-06127 76480 Eumont (Yates-Seven Rivers-Queen) Gas «Well Number **Property Code** sProperty Name 5047 Hansen State 70GRID No. **e**Elevation Operator Name 6473 **Dovle Hartman** 3555' DF **Surface Location** UL or lot no. Section Township Range Lot Idn Feet from the North/South line Feet from the East/West Line County 16 North Н **20S** 37F 1980 990' East Lea "Bottom Hole Location If Different From Surface UL or lot no. Section Township Feet from the North/South line Feet from the East/West Line County 22Dedicated Acres sJoint or Infill 14Consolidation Code sOrder No. NSP-194 (10/22/1955) & NSP-194-A (05/27/98) NO ALLOWABLE WILL BE ASSIGNED TO THIS COMPLETION UNTIL ALL INTERESTS HAVE BEEN CONSOLIDATED <u>OR A NON-STANDARD UNIT HAS BEEN APPROVED BY THE DIVISION</u> OPERATOR CERTIFICATION Eumont Gas Well Hansen State #7 900' FNL & 1980' FEL (B) I hereby certify that the information contained herein is true and complete to the best of my knowledge and belief Sec. 16, T-20-S, R-37-E Steve Hartman Printed Name Engineer 10/28/2003 Hansen State Eumont P.U. NE/4 Section 16 T-20-S, R-37-E "SURVEYOR CERTIFICATION (160 acres) I hereby certify that the well location shown on this plat was plotted from field notes of actual surveys made by me or under my supervision, and that the same is true and correct to the best of my belief. Eumont Gas Well Hansen State #4 1980' FNL & 990' FEL (H) Sec. 16, T-20-S, R-37-E Date of Survey Signature and Seal of Professional Surveyer: Certificate Number



Adjacent and Diagonal Eumont Operators

Doyle Hartman-operated

Hansen State Eumont P.U.

NE/4 Section 16, T-20-S, R-37-E

Lea County, New Mexico

(160 acres, NSP-194, 10/22/1955 & NSP-194-A, 05/27/1998)

,	Ø	4	ω	. N	_	Tract
Red	Brown	Blue	Orange	Green	Pink	Color
ChevronTexaco	John H Hendrix Corp.	ChevronTexaco	Amerada Hess Corp.	ConocoPhillips	ChevronTexaco	Operator
SW/4 Section 9 T-20-S, R-37-E (160 acres)	E/2 NW/4 Section 16 T-20-S, R-37-E (80 acres)	SW/4 Section 16 T-20-S, R-37-E (160 acres)	SE/4 Section 16 T-20-S, R-37-E (160 acres)	SW/4 Section 10 & W/2 NE/4, SW/4 SE/4 & W/2 Section 15 T-20-S, R-37E (600 acres)	SE/4 Section 9 T-20-S, R-37-E (160 acres)	Eumont P.U. Description
L Van Etten	Wood State "A"	State "I" Com	State "Q"	Britt "B"	L Van Etten	Lease Name
ъ	ω	ωΝ	ωN	31 25 29	10	Well No.
M-9-20S-37E	F-16-20S-37E	K-16-20S-37E N-16-20S-37E	I-16-20S-37E O-16-20S-37E	L-10-20S-37E C-15-20S-37E M-15-20S-37E	J-9-20S-37E O-9-20S-37E	Jalmat Well Location(s)

DOYLE HARTMAN

Oil Operator 500 NORTH MAIN P.O. BOX 10426 MIDLAND, TEXAS 79702

> (432) 684-4011 (432) 682-7616 FAX

October 29, 2003

CERTIFIED MAIL, RETURN RECEIPT REQUESTED

ADJACENT AND DIAGONAL EUMONT OPERATORS Hansen State Non-Standard Eumont P.U. NE/4 Section 16, T-20-S, R-37-E Lea County, New Mexico (160 acres)

Re: Notice and Waiver Request for

Simultaneous Dedication Hansen State No. 4

Gentlemen:

This letter shall serve as (1) our written notice and (2) request for written waiver, pertaining to our herein enclosed administrative application to the New Mexico Oil Conservation Division, for approval to simultaneously dedicate our Hansen State No. 4 Eumont gas well to our Hansen State 160-acre, non-standard Eumont proration unit, consisting of NE/4 Section 16, T-20-S, R-37-E, Lea County, New Mexico.

If you are agreeable to granting a written waiver for our herein proposed administrative application, we respectfully request that you execute this letter (at your earliest convenience), in the space provided below, and promptly return one executed copy in the self-addressed stamped envelope enclosed herewith. The second copy of this letter, as well as the enclosed copy of our administrative application to the NMOCD, shall be retained for your files.

Yours very truly,

DOYLE HARTMAN, Oil Operator

Steve Hartman, Engineer

\\Landoffice\disk_c\DHOO_Wrk\Correspondence\Waiver Hansen State

Adjacent and Diagonal Eumont Operators
Notice and Waiver Request for Simultaneous Dedication
Hansen State No. 4
October 29, 2003
Page 2
enclosure (1)

APPROVAL IS HEREBY GRANTED

Signature Company Name

Date

Adjacent and Diagonal Eumont Operators Notice and Waiver Request for Simultaneous Dedication Hansen State No. 4 October 29, 2003 Page 3

ADJACENT AND DIAGONAL EUMONT OPERATORS

Notice and Waiver Request
Simultaneous Dedication
Hansen State Non-Standard Eumont P.U.
NE/4 Section 16, T-20-S, R-37-E
Lea County, New Mexico
(160 acres)

ChevronTexaco
 Smith Road
 Midland, TX 79705
 Attn: Mr. Greg Hild,
 NM Area Manager

2) ConocoPhillips4001 PenbrookOdessa, Texas 79762Attn: Charles Rule, Land Advisor

Amerada Hess Corporation
 Box 840
 Seminole, TX 79360
 100 NW 7th
 Seminole, TX 79360
 Attn: Ms. Becky Tupman,
 Production & Engineering Manager

John D. Hendrix Corporation
 Box 3040
 Midland, TX 79702
 110 N. Marienfeld, Suite 400
 Midland, TX 79701
 Attn: Mr. John H. Hendrix, President

DOYLE HARTMAN

Oil Operator 500 NORTH MAIN P.O. BOX 10426 MIDLAND, TEXAS 79702

RECEIVED

(432) 684-4011 (432) 682-7616 FAX

NOV 1 0 2003

OIL CONSERVATION DIVISION

November 5, 2003

VIA FED EX

Michael E. Stogner, Chief Hearing Officer New Mexico Oil Conservation Division 1220 So. St. Francis Drive Santa Fe, NM 87505

Re: Administrative Application for

Simultaneous Dedication Hansen State No. 4
Hansen State Non-Standard Eumont P.U.
NE/4 Section 16, T-20-S, R-37-E
Lea County, New Mexico
(160 acres)

Gentlemen:

Reference is made to our October 29, 2003, administrative application to the New Mexico Oil Conservation Division, for approval of our simultaneous-dedication application, corresponding to our Hansen State No. 4 Eumont gas well to our Hansen State 160-acre, non-standard Eumont proration unit, consisting of NE/4 Section 16, T-20-S, R-37-E, Lea County, New Mexico. Reference is also made to our *Notice and Waiver Reuest for Simultaneous Dedication*, dated October 29, 2003, sent by certified mail, to the adjacent and diagonal Eumont operators.

Therefore, in this regard, we are hereby forwarding, to you, for your file, a copy of John H. Hendrix Corporation's (offset operator) written waiver approval, received by us on October 31, 2003, corresponding to our proposed administrative application.

Very truly yours,

Doyle Hartman, Oil Operator

Steve Hartman,

Engineer

New Mexico Oil Conservation Division Administrative Application for Simultaneous Dedication Hansen State No. 4 November 5, 2003 Page 2

enclosure (1)

C:\DHOO_Wrk\Correspondence\Waiver Hansen NMOCD ltr

DOYLE HARTMAN

Oil Operator 500 NORTH MAIN P.O. BOX 10426 MIDLAND, TEXAS 79702

> (432) 684-4011 (432) 682-7616 FAX

October 29, 2003

CERTIFIED MAIL, RETURN RECEIPT REQUESTED

ADJACENT AND DIAGONAL EUMONT OPERATORS Hansen State Non-Standard Eumont P.U. NE/4 Section 16, T-20-S, R-37-E Lea County, New Mexico (160 acres)

Re: Notice and Waiver Request for

Simultaneous Dedication Hansen State No. 4

Gentlemen:

This letter shall serve as (1) our written notice and (2) request for written waiver, pertaining to our herein enclosed administrative application to the New Mexico Oil Conservation Division, for approval to simultaneously dedicate our Hansen State No. 4 Eumont gas well to our Hansen State 160-acre, non-standard Eumont proration unit, consisting of NE/4 Section 16, T-20-S, R-37-E, Lea County, New Mexico.

If you are agreeable to granting a written waiver for our herein proposed administrative application, we respectfully request that you execute this letter (at your earliest convenience), in the space provided below, and promptly return one executed copy in the self-addressed stamped envelope enclosed herewith. The second copy of this letter, as well as the enclosed copy of our administrative application to the NMOCD, shall be retained for your files.

Yours very truly,

DOYLE HARTMAN, Oil Operator

Sec Vartaren

Steve Hartman, Engineer

\\Landoffice\disk_c\DHOO_Wrk\Correspondence\Waiver Hansen State



Adjacent and Diagonal Eumont Operators Notice and Waiver Request for Simultaneous Dedication Hansen State No. 4 October 29, 2003 Page 2

enclosure (1)

APPROVAL IS HEREBY GRANTED

on H. Hendrix Corporation

Date



NEW MEXICO ENERGY, MINERALS and NATURAL RESOURCES DEPARTMENT

BILL RICHARDSON

RECEIVED

Lori Wrotenbery Director Oil Conservation Division

Governor Joanna Prukop

Cabinet Secretary	WATER A TOTAL
	NOV 0 5 2003
Oil Conservation Division 1220 S. Francis Drive Santa Fe, NM 87505	QIL CONSERVATION DIVISION
RE: Proposed: MC DHC NSL NSP SWD WFX PMX	₹ D
Gentlemen:	
I have examined the application of the Hartman Operator	Hansen State 4.4, 16-205-37e Lease & Well No. Unit S-T-R API # 30-025-0612
and my recommendations are	as tollows:
OK.	
Yours very truly,	· · · · · · · · · · · · · · · · · · ·
Chris Williams Supervisor, District 1	



State of New Mexico Oil Conservation Commission

From

MICHAEL E. STOGNER

Memo

To

March 10, 2004

- Received a call from Shore

Shortman asking about the three

planting administrative applications

and lase 13050,

and try to abbrese there

matter west week.

P.O. BOX 2088

LAND OFFICE BUILDING

SANTA FE, NEW MEXICO 87501

505-827-5811



NEW MEXICO ENERGY, MINERALS and NATURAL RESOURCES DEPARTMENT

BILL RICHARDSON

Governor Joanna Prukop Cabinet Secretary

RECEIVED

Lori Wrotenbery Director Oil Conservation Division

OCT 0 2 2003

OIL CONSERVATION

MEMO									
DATE:	9/30/03 Mike Stogner								
TO:	Mike Stogner								
FROM:	\sim \sim \sim \sim								
	For Your Files		Prepare a Reply for My Signature						
	For Your Review and Return		For Your Information						
	For Your Handling		For Your Approval						
	As Per Your Request		For Your Signature						
	Please Advise		For Your Attention						



NEW MEXICO ENERGY, MINERALS and NATURAL RESOURCES DEPARTMENT

BILL RICHARDSON

Governor

Joanna Prukop

Cabinet Secretary

Lori Wrotenbery

Director

Oil Conservation Division

29-Sep-03

DOYLE HARTMAN

PO BOX 10426

500 N MAIN

MIDLAND, TX 79702-0000

NOTICE OF VIOLATION Delinquent Regulatory Filings

Dear Operator:

A review of our records indicate that filing of sufficient or correct regulatory reports are delinquent with respect to the following well(s) as described in the detail section below. This is a violation of Oil Conservation Division Rule 19.15.1.16. To comply with standards imposed by Division Rules and Regulations, corrective action must be taken by the "Corrective Action Due By:" date indicated below and the well(s) brought into compliance. The detail section below indicates preliminary findings and/or the probable nature of the violation.

NON-COMPLIANT WELL DETAIL SECTION

HANSEN STATE No.004

Location: 16-20S-37E

30-025-06127-00-00

Original Well Type: Oil (Producing)

Well Status: Active

Determination or Violation Date: 9/29/2000

Delinquent Report or Filing(s): - Other Monitoring and Reporting

Violation

Comments: Requesting C102 for the #4 & #7 sharing 160 acres in the Eumont Gas Pool. Also sending to OCD Santa Fe, ATT: Mike Stogner amendment to NSP-194-A from 120 acres back to 160 acres. Contact Donna Mull (505) 393-6161 ex.115.

CORRECTIVE ACTION ON THIS WELL DUE BY: 10/29/2000

In the event that a satisfactory response is not received to this letter of direction by the "Corrective Action Due By:" date shown above, further enforcement will occur. Such enforcement may include this office applying to the Division for an order summoning you to a hearing before a Division Examiner in Santa Fe to show cause why you should not be ordered to permanently plug and abandon this well. Such a hearing may result in imposition of CIVIL PENALTIES for your violation of OCD rules.

Thank you for your prompt attention to this matter and your efforts in helping to protect our environment and the infrastructure of the oil and gas industry.

Sincerely,

Hobbs OCD District Office

cc: Santa Fe OCD -- Mike Stogner

Donna Mull



NEW MEXICO ENERGY, MINERALS NATURAL RESOURCES DEPARTMENT

BILL RICHARDSON

Governor

Joanna Prukop Cabinet Secretary

Lori Wrotenbery Director Oil Conservation Division

28-Aug-03

DOYLE HARTMAN

PO BOX 10426

500 N MAIN

MIDLAND, TX 79702-0000

NOTICE OF VIOLATION **Delinquent Regulatory Filings**

Dear Operator:

A review of our records indicate that filing of sufficient or correct regulatory reports are delinquent with respect to the following well(s) as described in the detail section below. This is a violation of Oil Conservation Division Rule 19.15.1.16. To comply with standards imposed by Division Rules and Regulations, corrective action must be taken by the "Corrective Action Due By:" date indicated below and the well(s) brought into compliance. The detail section below indicates preliminary findings and/or the probable nature of the violation.

NON-COMPLIANT WELL DETAIL SECTION

HANSEN STATE No.004

Location: 16-20S-37E

30-025-06127-00-00

Original Well Type: Oil (Producing)

Well Status: Active

Determination or Violation Date: 8/27/2003

Delinquent Report or Filing(s): - Other Monitoring and Reporting

Violation

Comments: Requesting C102 & C104. Well now producing from Euront Gas. Should share with #7. Contact Donna

Mull (505) 393-6161 ex.115. -

onna Mull

CORRECTIVE ACTION ON THIS WELL DUE BY: 9/26/2003

In the event that a satisfactory response is not received to this letter of direction by the "Corrective Action Due By:" date shown above, further enforcement will occur. Such enforcement may include this office applying to the Division for an order summoning you to a hearing before a Division Examiner in Santa Fe to show cause why you should not be ordered to permanently plug and abandon this well. Such a hearing may result in imposition of CIVIL PENALTIES for your violation of OCD rules.

Thank you for your prompt attention to this matter and your efforts in helping to protect our environment and the infrastructure of the oil and gas industry.

Sincerely,

Hobbs OCD District Office



NEW MEXICO ENERGY, MINERALS and NATURAL RESOURCES DEPARTMENT

BILL RICHARDSON

Governor Joanna Prukop Cabinet Secretary Lori Wrotenbery
Director
Oil Conservation Division

June 19,2003

Doyle Hartman ATT:Laretta 500 W Main Street Midland, TX 79701

NOTICE OF VIOLATION

RE: Pr	operty/Well _	Hansen State #4-H, 16-20s-37e, API # 30-025-06127
the forms.	ALL DATA	being returned to your company due to lack of sufficient or correct data required to properly process CIRCLED IN RED should be supplied or amended. Revised forms should be resubmitted. FORM to the address below <u>ATT: Donna Mull within fifteen (15) days.</u>
C-101		Plugging bond is not in place for OGRID reflected on form. Contact Dorothy Phillips in OCD Santa Fe Office (505) 476-3461. OGRID number does not exist for Operator as designated Proposed Bottom hole location omitted. Ground Level Elevation omitted Proposed casing record incomplete or unacceptable. BOP Schematic not included or attached Other
C-102 <u>X</u>	<u>x</u> x	Form is not properly signed and dated Directional Drill: Project area, producing interval, kickoff point, surface location, and bottom Hole location should be designated Acreage to be dedicated to well should be outlined. Non Standard location. Approved order from Santa Fe not on file. Non Standard proration. Approved order from Santa Fe not on file. Other This form required for all wells producing from Eumont Gas Pool #4, #7
C-103		API Number omitted Proper well identification omitted Location Data incorrect or insufficient Date(s) work performed omitted Tubing size and depth and /or packer setting omitted Other

	Operator OGRID omitted Effective date should be included in Item 3 Reason for filing Code Bottom Hole location omitted Transporter name/OGRID omitted or incorrect Location for new POD requested omitted Well Completion Data incomplete Well Test Data Form is not properly signed and dated Other This information required to reclassify #4 well Lighology omitted Tubing record omitted Well location incomplete Casing record incomplete or omitted Production data incomplete
	Production data incomplete Other
Deviation Survey	Omitted
Direction Survey	Omitted; required with correct calculated Bottom Hole Location
LOGS	Required on all wells: State, Federal and Private
OTHERS	
	See Attached form See Attached form See Attached form

PLEASE NOTE: DELAY IN PROCESSING OF REGULATORY FORMS MAY RESULT IN OPERATOR RECEIVING PRODUCTION AND DEIPOSITIONS ERROR MESSAGES GENERATED BY C-115 REPORTING.

District I PO Box 1980, Hobbs, NM 88241-1980 District II 811 South First, Artesia, NM 88210 District III 1000 Rio Brazos Rd., Aztec, NM 87410

State of New Mexico Energy, Minerals & Natural Resources Department

Form C-104 Revised October 18, 1994 Instructions on back Submit to Appropriate District Office 5 Copies

OIL CONSERVATION DIVISION 2040 South Pacheco Santa Fe, NM 87505

		us Operator Sign				Printed	Name				itle	Date	
	08/03 ange of o	perator fill in the		432-684-40 or and name of th		operator		<u>-</u>				<u></u>	
Title: Engin			Phone:			Approval	Date:						
Printed name:		Mashburn				Title:							
Signature:	1)	nd	Ma	Sow)	Approved	by:						
complied wi	th and th	at the information	on given above i	s true and comp	lete		01	L CO	NSERVAT	ION DI	VISIC) N	
⁴⁷ I hereby cer	tify that ti	he rules of the C	Oil Conservation	Division have be	een					- 			
41 Choke Size 42 Oil 2"			⁴³ Water 16 bbl		44 Gas 399		45 AO	=	25 46 Test Method P				
		Delivery Date 5/02/01	³⁷ Test D 06/03		38	Test Length 24	1	39 Tbg. Pre	ssure	sure 40 Csg			
VI. Well	Test	Data										· · · · · · · · · · · · · · · · · · ·	
Liner		<u> </u>	5"			3231' to 3844'			w/325 sx				
· · · · · · · · · · · · · · · · · · ·	Liner			5 1/2"		Surface to 3231'			231'	Cemented liner			
	8 3/4			7"		220 3701'			200 800				
	³¹ Hole S 12 1/2		32 C	asing & Tubing S 10 3/4"	Size			epth Se	1			cs Cement	
²⁵ Spud 01/2:		2	⁶ Ready Date		27 TD 3855'		²⁸ PBTD 3777'		²⁹ Perforations 3370' to 3537'		30 DHC, DC, MC		
		letion Data											
23 P	υD	B-16	-20S-37E			POD UL	STR Location	n and De	escription				
IV. Produ		Vater				24 000 111	erp !		anarint'				
	7										`		
]	• •	9 V	0	
				· ·						V 2.	99	· 6	
									J		2	2	
_			<u> </u>									.e.	
		Ft. Worth, Tx	76102										
020809		Sid Richardso 201 Main St.	on					G	H-16-20S-37	Έ			
¹⁸ Transport OGRID			¹⁹ Transporter N and Address	am e		20 PO	D 2	21 O/G	ļ		TR Loc scription	ation 1	
		s Transpo				20.5		21.070		2000 111 5	TD : -	-4:	
- rae Cone	1001	P		06/02/01		-120 FEIM			O-120 Ellective	Late	<i></i> 0-	123 Expiration Date	
¹² Lse Code	13 P co 4	ucing Method C	ode 14 Gaa	Connection Date	15.0	-129 Perm	it Number		6 C-129 Effective	Date	17.0	129 Expiration Date	
UI or lot no.	Section	n Hole Lo	Cation Bange	Lot Idn	Feet from	the	North/Sout	th Line	Feet from the	East/We	st line	County	
H	16	208	37E		1	980	FNL		990	FE	L	Lea	
Ul or lot no.	Section Section		Range	Lot Idn	Feet from		North/Sout	th Line	Feet from the	East/We		County	
II 10.6	5047	-	Hansen Sta	te								4	
	operty Co	de			8 P r	operty Nam	e		⁹ Well Number				
30 - 0 25-0	PI Numbe 06127	er	Eumont Gas	 S		Pool Name	•		° Pool Code 76480				
									RC-	Effective			
500 N. Main St. Midland, Tx 79701							³ Reason for Filling Code						
¹ Operator name and Address Doyle Hartman							² OGRID Number 6473						
l		REQUES	T FOR A			DAUT	HORIZA	ATIO	N TO TRA				
District IV 2040 South Pa	checo. S	anta Fe, NM 87	505	J	ania re	, 14101 07	000			لــا	AME	NDED REPOR	