

NEW MEXICO ENERGY, MINERALS and NATURAL RESOURCES DEPARTMENT

BILL RICHARDSON

Governor
Joanna Prukop
Cabinet Secretary

Lori Wrotenbery Director Oil Conservation Division

Oil Conservation Division 1220 S. Francis Drive Santa Fe, NM 87505	RECEIVED JUN 2 8 2004
RE: Proposed: MC DHC NSL NSP SWD WFX PMX	OIL CONSERVATION DIVISION
Gentlemen: I have examined the application for the: Melrose Derating Co Derator Lease & Well No.	Jalmat Yates Sand Unit #1990F, 13-22s-35e Cone Jalmat Yates Pool Unit #204-L, 13-22s-35e Cone Jalmat Yates Pool Unit #200-M-13-22s-35e Unit S-T-R
and my recommendations are as follows:	
OK,	
Yours very truly, Chris Williams Supervisor, District 1	

BEFORE THE OIL CONSERVATION COMMISSION OF THE STATE OF NEW MEXICO

IN THE MATTER OF THE HEARING CALLED BY THE OIL CONSERVATION COMMISSION OF NEW MEXICO FOR THE PURPOSE OF CONSIDERING:

> CASE No. 2802 Order No. R-2494

APPLICATION OF J. R. CONE FOR APPROVAL OF THE CONE JALMAT YATES POOL UNIT AGREEMENT, LEA COUNTY, NEW MEXICO.

ORDER OF THE COMMISSION

BY THE COMMISSION:

This cause came on for hearing at 9 o'clock a.m. on May 15, 1963, at Roswell, New Mexico, before the Oil Conservation Commission of New Mexico, hereinafter referred to as the "Commission."

NOW, on this <u>llth</u> day of June, 1963, the Commission, a quorum being present, having considered the testimony presented and the exhibits received at said hearing, and being fully advised in the premises,

FINDS:

- (1) That due public notice having been given as required by law, the Commission has jurisdiction of this cause and the subject matter thereof.
- (2) That the applicant, J. R. Cone, seeks approval of the Cone Jalmat Yates Pool Unit Agreement covering 1,760 acres, more or less, of State land in Township 22 South, Range 35 East, NMPM, Lea County, New Mexico.
- (3) That approval of the proposed Cone Jalmat Yates Pool Unit Agreement will in principle tend to promote the conservation of oil and gas and the prevention of waste.

IT IS THEREFORE ORDERED:

- (1) That the Cone Jalmat Yates Pool Unit Agreement is hereby approved.
- (2) That the plan under which the unit area shall be operated shall be embraced in the form of a unit agreement for the development and operation of the Cone Jalmat Yates Pool Unit Area, and such plan shall be known as the Cone Jalmat Yates Pool Unit Agreement Plan.

- (3) That the Cone Jalmat Yates Pool Unit Agreement Plan is hereby approved in principle as a proper conservation measure; provided, however, that notwithstanding any of the provisions contained in said unit agreement, this approval shall not be considered as waiving or relinquishing, in any manner, any right, duty, or obligation which is now, or may hereafter be, vested in the Oil Conservation Commission of New Mexico by law relative to the supervision and control of operations for the exploration and development of any lands committed to the Cone Jalmat Yates Pool Unit, or relative to the production of oil or gas therefrom.
 - (4) (a) That the unit area shall be:

NEW MEXICO PRINCIPAL MERIDIAN

LEA COUNTY, NEW MEXICO TOWNSHIP 22 SOUTH, RANGE 35 EAST

Section 13: S/2

Section 23: E/2 SE/4

Section 24: All

Section 25: N/2, SE/4, and

E/2 SW/4

Section 36: NE/4

containing 1,760 acres, more or less.

- (b) That the unit area may be enlarged or contracted as provided in said plan; provided, however, that administrative approval for expansion or contraction of the unit area must also be obtained from the Secretary-Director of the Commission.
- (5) That the unit operator shall file with the Commission an executed original or executed counterpart of the Cone Jalmat Yates Pool Unit Agreement within 30 days after the effective date thereof. In the event of subsequent joinder by any party or expansion or contraction of the unit area, the unit operator shall file with the Commission within 30 days thereafter counterparts of the unit agreement reflecting the subscription of those interests having joined or ratified.
- (6) That this order shall become effective upon the approval of said unit agreement by the Commissioner of Public Lands for the State of New Mexico, and shall terminate <u>ipso facto</u> upon the termination of said unit agreement. The last unit operator shall notify the Commission immediately in writing of such termination.
- (7) That jurisdiction of this cause is retained for the entry of such further orders as the Commission may deem necessary.

-3-CASE No. 2802 Order No. R-2494

DONE at Santa Fe, New Mexico, on the day and year hereinabove designated.

STATE OF NEW MEXICO
OIL CONSERVATION COMMISSION

JACK M. CAMPBELL, Chairman

E. S. WALKER, Member

A. L. PORTER, Jr., Member & Secretary

SEAL

BEFORE THE OIL CONSERVATION COMMISSION OF THE STATE OF NEW MEXICO

IN THE MATTER OF THE HEARING CALLED BY THE OIL CONSERVATION COMMISSION OF NEW MEXICO FOR THE PURPOSE OF CONSIDERING:

> CASE No. 2803 Order No. R-2495

APPLICATION OF J. R. CONE FOR A WATERFLOOD PROJECT, LEA COUNTY, NEW MEXICO.

ORDER OF THE COMMISSION

BY THE COMMISSION:

This cause came on for hearing at 9 o'clock a.m. on May 15, 1963, at Roswell, New Mexico, before the Oil Conservation Commission of New Mexico, hereinafter referred to as the "Commission."

NOW, on this <u>llth</u> day of June, 1963, the Commission, a quorum being present, having considered the testimony presented and the exhibits received at said hearing, and being fully advised in the premises,

FINDS:

- (1) That due public notice having been given as required by law, the Commission has jurisdiction of this cause and the subject matter thereof.
- (2) That the Cone Jalmat Yates Pool Unit Agreement has been approved by the Commission by Order No. R-2494; that the Cone Jalmat Yates Pool Unit Area comprises 1,760 acres, more or less, of State land in Township 22 South, Range 35 East, NMPM, Lea County, New Mexico, as more fully described in said order.
- (3) That the applicant, J. R. Cone, seeks permission to institute a waterflood project in the Jalmat Pool in the Cone Jalmat Yates Pool Unit Area by the injection of water into the Yates formation through four wells located within said unit area.
- (4) That the wells in the project area are in an advanced state of depletion and should properly be classified as "stripper" wells.
- (5) That the proposed waterflood project is in the interest of conservation and should result in recovery of otherwise unrecoverable oil, thereby preventing waste.

- (6) That the subject application should be approved and the project should be governed by the provisions of Rule 701 of the Commission Rules and Regulations.
- (7) That all water injection should be through tubing under a packer; provided however, that selective water injection into more than one sand in wells which are equipped with less than 5 1/2-inch pipe may be through one string of tubing under a packer and through the casing-tubing annulus if the casing is perforated and squeeze-cemented from total depth to the surface casing shoe.

IT IS THEREFORE ORDERED:

- (1) That the applicant, J. R. Cone, is hereby authorized to institute a waterflood project in the Jalmat Pool in the Cone Jalmat Yates Pool Unit Area by the injection of water into the Yates formation through the following-described four wells in Township 22 South, Range 35 East, NMPM, Lea County, New Mexico:
 - J. R. Cone Nix State Well No. 4, Unit J, Section 13
 - J. R. Cone Nix State Well No. 5, Unit L, Section 13
 - J. R. Cone Nix State Well No. 9, Unit N, Section 13
 - J. R. Cone Nix State Well No. 7, Unit D, Section 24
- (2) That all water injection shall be through tubing under a packer; provided however, that selective water injection into more than one sand in wells which are equipped with less than 5 1/2-inch pipe may be through one string of tubing under a packer and through the casing-tubing annulus if the casing is perforated and squeeze-cemented from total depth to the surface casing shoe.
- (3) That the subject waterflood project shall be governed by the provisions of Rule 701 of the Commission Rules and Regulations, including the allowable provisions thereof, and including the provisions with respect to expansion of the waterflood project.
- (4) That monthly progress reports of the waterflood project herein authorized shall be submitted to the Commission in accordance with Rules 704 and 1119 of the Commission Rules and Regulations.
- (5) That jurisdiction of this cause is retained for the entry of such further orders as the Commission may deem necessary.

-3-CASE No. 2803 Order No. R-2495

DONE at Santa Fe, New Mexico, on the day and year hereinabove designated.

STATE OF NEW MEXICO OIL CONSERVATION COMMISSION

JACK M. CAMPBELL, Chairman

E. S. WALKER, Member

A. L. PORTER, Jr., Member & Secretary

SEAL

CONE JALMAT YATES POOL

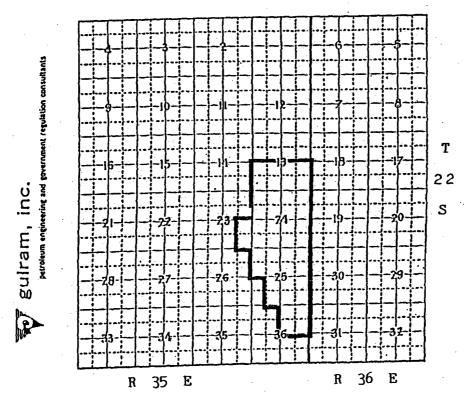
APPROVED: June 28, 1963 EFFECTIVE: July 1, 1963

WATERFLOOD

Yates Sand Formation

Lea County, New Mexico

J. R. Cone, Operator



Unit Land 1,760.00 acres State

BEFORE THE OIL CONSERVATION COMMISSION OF THE STATE OF NEW MEXICO

IN THE MATTER OF THE HEARING CALLED BY THE OIL CONSERVATION COMMISSION OF NEW MEXICO FOR THE PURPOSE OF CONSIDERING:

> CASE No. 2545 Order No. R-2235

APPLICATION OF THE BRITISH AMERICAN OIL PRODUCING COMPANY FOR APPROVAL OF THE JALMAT FIELD-YATES SAND UNIT AGREEMENT, LEA COUNTY, NEW MEXICO.

ORDER OF THE COMMISSION

BY THE COMMISSION:

This cause came on for hearing at 9 o'clock a.m. on April 25, 1962, at Santa Fe, New Mexico, before Elvis A. Utz, Examiner duly appointed by the Oil Conservation Commission of New Mexico, hereinafter referred to as the "Commission," in accordance with Rule 1214 of the Commission Rules and Regulations.

NOW, on this 3rd day of May, 1962, the Commission, a quorum being present, having considered the application, the evidence adduced, and the recommendations of the Examiner, Elvis A. Utz, and being fully advised in the premises,

FINDS:

- (1) That due public notice having been given as required by law, the Commission has jurisdiction of this cause and the subject matter thereof.
- (2) That the applicant, The British American Oil Producing Company, seeks approval of the Jalmat Field-Yates Sand Unit Agreement, embracing 2,680 acres, more or less, of State and fee lands in Township 22 South, Range 35 East, NMPM, Lea County, New Mexico.
- (3) That the proposed unit plan will in principle tend to promote the conservation of oil and gas and the prevention of waste.

IT IS THEREFORE ORDERED:

(1) That the Jalmat Field-Yates Sand Unit Agreement is hereby approved.

<u>PROVIDED HOWEVER</u>, That notwithstanding any of the provisions contained in said unit agreement, this approval shall not be considered as waiving or relinquishing, in any manner, any right, duty, or obligation which is now, or may hereafter be, vested in the New Mexico Oil Conservation Commission by law relative to the supervision and control of operations for exploration and development of any lands committed to said Jalmat Field-Yates Sand Unit

Agreement, or relative to the production of oil and gas therefrom.

(2) That the unit area shall be:

SOUTH, RANGE 35 EAST, NMPM
COUNTY, NEW MEXICO
S/2 S/2
SE/4 SE/4
N/2 $NE/4$ and $SE/4$
All
W/2
N/2
All
N/2

containing 2,680 acres, more or less.

- (3) That the unit operator shall file with the Commission an executed original or executed counterpart of the unit agreement within 30 days after the effective date thereof. In the event of subsequent joinder by any party, the unit operator shall file with the Commission within 30 days after such action counterparts of the unit agreement reflecting the subscription of those interests having joined or ratified.
- (4) That this order shall become effective upon the approval of said unit agreement by the Commissioner of Public Lands for the State of New Mexico, and shall terminate <u>ipso facto</u> upon the termination of said unit agreement. The last unit operator shall notify the Commission in writing of such termination.
- (5) That jurisdiction of this cause is retained for the entry of such further orders as the Commission may deem necessary.

DONE at Santa Fe, New Mexico, on the day and year hereinabove designated.

STATE OF NEW MEXICO
OIL CONSERVATION COMMISSION

EDWIN L. MECHEM, Chairman

SEAL

E. S. WALKER, Member

BEFORE THE OIL CONSERVATION COMMISSION OF THE STATE OF NEW MEXICO

IN THE MATTER OF THE HEARING CALLED BY THE OIL CONSERVATION COMMISSION OF NEW MEXICO FOR THE PURPOSE OF CONSIDERING:

> CASE No. 2546 Order No. R-2243

APPLICATION OF THE BRITISH AMERICAN OIL PRODUCING COMPANY FOR A WATER-FLOOD PROJECT, LEA COUNTY, NEW MEXICO.

ORDER OF THE COMMISSION

BY THE COMMISSION:

This cause came on for hearing at 9 o'clock a.m. on April 25, 1962, at Santa Fe, New Mexico, before Elvis A. Utz, Examiner duly appointed by the Oil Conservation Commission of New Mexico, hereinafter referred to as the "Commission," in accordance with Rule 1214 of the Commission Rules and Regulations.

NOW, on this 28th day of May, 1962, the Commission, a quorum being present, having considered the application, the evidence adduced, and the recommendations of the Examiner, Elvis A. Utz, and being fully advised in the premises,

FINDS:

- (1) That due public notice having been given as required by law, the Commission has jurisdiction of this cause and the subject matter thereof.
- (2) That the Jalmat Field-Yates Sand Unit has heretofore been approved by the Commission by Order No. R-2235; that the Jalmat Field-Yates Sand Unit Area comprises 2,680 acres in Township 22 South, Range 35 East, NMPM, Lea County, New Mexico, as more fully described in said order.
- (3) That the applicant, The British American Oil Producing Company, seeks permission to institute a waterflood project in the Jalmat Field-Yates Sand Unit Area by the injection of water into the Yates formation of the Jalmat Pool initially through 16 wells located within said unit area.
- (4) That the wells in the subject waterflood project are properly classified as "stripper" wells.
- (5) That the subject application should be approved and should be made subject to the provisions of Rule 701.
- (6) That restrictions should be imposed upon the method used to inject water in order to protect fresh water-bearing formations in the area.

IT IS THEREFORE ORDERED:

(1) That The British American Oil Producing Company is hereby authorized to institute a waterflood project in the Jalmat Field-Yates Sand Unit Area, located in Township 22 South, Range 35 East, NMPM, Lea County, New Mexico, by the injection of water initially through the following-described wells:

```
Amerada-State WE-J Well No. 2, Unit D, Section 11;
Aztec-State J-10 Well No. 1, Unit P, Section 10;
British American-Hull State "F" Well No. 1, Unit P,
     Section 11;
British American-Hull State "F" Well No. 4, Unit H,
     Section 11;
British American-Hull State "F" Well No. 5, Unit O,
     Section 11;
British American-Hull State "F" Well No. 7, Unit J,
     Section 11;
British American-Hull State "F" Well No. 10, Unit F,
     Section 11;
British American-Hull State "F" Well No. 13, Unit B,
     Section 11;
British American-New Mexico "B" Well No. 8, Unit B,
     Section 14;
Carper Drilling Company-Randel "A" Well No. 5, Unit N,
     Section 2;
Carper Drilling Company-Randel "C" Well No. 3, Unit N,
     Section 12;
Carper Drilling Company-Randel "C" Well No. 4, Unit L,
     Section 12;
Gulf-Janda "K" Well No. 2, Unit F, Section 14;
Gulf-Janda "K" Well No. 3, Unit N, Section 14;
Gulf-Janda "K" Well No. 5, Unit D, Section 14; and
Gulf-Janda "K" Well No. 6, Unit L, Section 14.
```

- (2) That the subject waterflood project shall be governed by the provisions of Rule 701.
- (3) That water injection shall be accomplished either by injecting into all sands through one string of tubing under a packer or by injecting selectively through two strings of tubing under a packer; provided, however, that in the case of selective injection wells which are equipped with less than 5 1/2-inch pipe, selective injections may be made through one string of tubing under a packer and through the casing-tubing annulus in which case the casing must have been perforated and squeeze-cemented from total depth to the shoe of the surface string of casing.
- (4) That jurisdiction of this cause is retained for the entry of such further orders as the Commission may deem necessary.

-3-CASE No. 2546 Order No. R-2243

DONE at Santa Fe, New Mexico, on the day and year herein-above designated.

STATE OF NEW MEXICO OIL CONSERVATION COMMISSION

EDWIN L. MECHEM, Chairman

E. S. WALKER, Member

A. L. PORTER, Jr., Member & Secretary

SEAL

JALMAT FIELD YATES SAND

APPROVED: May 31, 1962

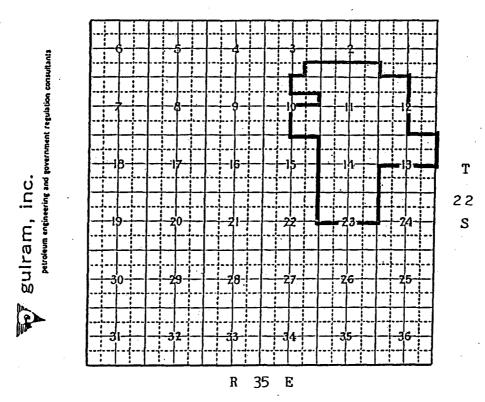
EFFECTIVE: June 1, 1962

WATERFLOOD

Yates Sand Formation

Lea County, New Mexico

Chevron USA, Inc., Operator



Unit Land

State

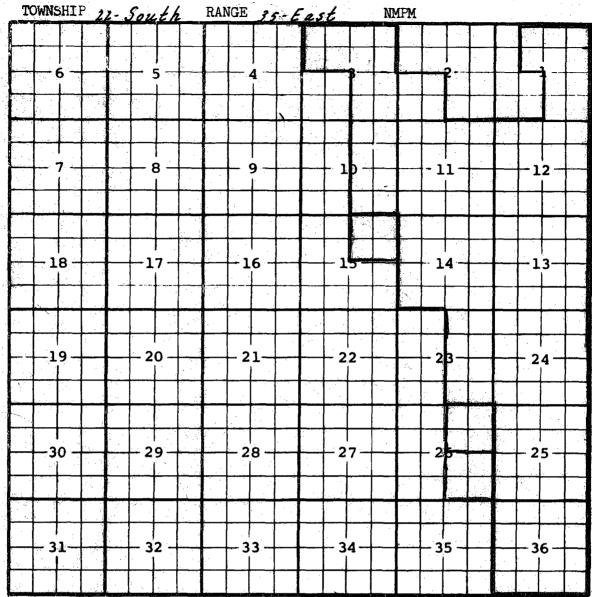
2,640.00 acres

Fee

40.00 acres

Total

2,680.00 acres



Description: \$\frac{7}{2} Sec. 13, (R-520, 8-12-54). = \frac{N^2}{4} Sec. 24, (R-623, 4-20-55). - All Sec. 12; \frac{N}{2} Sec. 13; \frac{N}{2} \left\{ \frac{1}{2} Sec. 24, (R-667, 7-27-55). - All Sec. 25; \frac{1}{2} \left\{ \frac{1}{2} \left\{

Ext: 5 E/4 Sep. 26 (R-7193, 1-26-83)

140.31Ac 1 et, etal . 97 .62		Pet,etal 2000 759 19	<u>a</u>	Pet.ptal 2000 870 25	42.21 58	irper-Azrec.	Sonta Fe		Cactus State TD 4180 D/A 177-54	.229			2142 M k / 1 Skelly Skelly Style 194836 196436 196436 196436 196436 196436 196436 196436
10.52.4c440.32.4c.3140.32.4c.740.32.4d	3.3 State	5 outhwest Ener. 11 · 1 · 2000 v · 4760 v · 119 00	Arroy Love Suphwas Malador March Love Suphwas Malador March Love Suphwas Malador PS (March Love Suphwas Malador (March Love Suphwas March Love Suphwas March March Store March Love Suphwas March March March Store March Love Suphwas March Mar	Prestone Expl. Continental 7.1.2006 V.6224 V.6224 TD 4414	H.E.Yates Co. 3 - 1 - 2005 9 - 5749 159 <u>38</u> State		H.E. Yartes Co. 3 - 1 - 2005 (Amoco, le) V - 5748 (10 14 229)	0	-2 " " " " " " " " " " " " " " " " " " "	Hudson, + + + + + + + + + + + + + + + + + + +	Sonto fe Ener E. Neorberg 5 · 1 · 2003 v · 5310 1/09 38	San Simon-St. Shilliand 3 to 18 to 1	Cartus Open Sometic (Eggon) Ca
4034 Ac 440.39 Ac 740.43 21 40.46 7 Energen Energen Maj Heryey Ac 91.2007 hai Res (2) 905.49	3.4 H.B.P. E-1651 State	Union	MEL	Yates Pet, etcl 1	Yates Pet, etal 3:1-39 VAIVES State	- 22	OXY BTA HBP LG-356 E-268 26 50	Pock Lake	Yates Pet., EDG Res BTA etal 11-1-2001 E 89 1-1-297 E 89 1-3-359 1-24 Hostroge 1-4977 Hostroge	At the Gendaripe, E-6079 (F.Eupl) E-6079 (F.Eupl) E-6079 (F.Eupl) E-6079 (F.Eupl) Segin	Apache 103 Smitht Maror N. B.P W. O. (N. Ship) 104 C. Ship 105 C.	Selford Street S	ALLE ALLES (A.R.CO)
4046 140.39 14031 140.24 1	35 I.AKH Yeks Rit Kangaras-si	Devon 5F5 91, 99 VAI270 (Metross) 45 31 (1966)	State G	Guir 18 3 Liberce 18 3 Liberce 18 3 Liberce 18 3 Liberce 3 Strain JALMATI Strain	ARCO Metrose (8322 Tr 4	23	(Brit Americas 147	2013 9 - 40	Chevron (A) AL MAT YA Chevron (A) AL MAT YA B-22 () All (15 17 18 18 18 18 18 18 18	Colling 6 175 0176 0177 OFF 18 25 18 107	A See No Loke A See No Loke You all the Magnetex You all the Ma	Authority Authority Charles
A 140.05 / 1	Constant	Chevron) Be 2297 Welrose Oper. Not T-L: TD385	25 - 3 3 4 1 1 1 1 1 1 1 1 1 1 1 1 1 1 1 1 1	ARCO Bob Cobe rt. Tr. 8 Story Broad Broa	Neiros I gataling of the control of	Tr. 1330 Metrose oper.	Mairose Oper Mairose Oper	Main 3 Open 6 B-11223 Tr. 1	155 (169) Toxoco) 130 (Chevron 151 B158 0159 187 0 188 0 189 0 189 130 130 130 150	MELROSE H.B.P. (OPER) 1377 (OPER) 1387 (OPER) 1389 (OPER) 1387 (OPER) 1389 (OP	OXY V.CIPER B. 1533 V.CIPER B. 1533 October and Competent Cities October and Competent Cities October and Competent Compe	(British Amer.) (Joing I Brund) (Joing I Brund	A ALESTA DIA SAL ALIA
s esse alabase planae zlangsa n s yagos (Culf) ene En Compbell eta Simpliad C. Christmae Mi	Millard Deck(5) 61900 / Millard Deck(6) 61900	13126 Meyer	7. 20 U.S. 23	Ener •30	1 JAMI SO. EUNICE *** Cosson BRECK OP COSSON Tom Closson *** Crt. Serv USBRECK 38	Ener.	C.+ Serv	18 18 18 18 18 18 18 18 18 18 18 18 18 1	Metrose S & Cities Opera S Service A A A A A A A A A A A A A A A A A A A	THE CASE OF THE CA	3 Creft / Raptor Res. 3 Creft / 6 A 983 5 157 - B - (Sync) - 4 A 6 - 2 " 56.18 4 1 9 9 4 11	Bruton STS SO (WO) TO DEFET T Classon To To Too	Southwest Roy Contract Services Contract Contrac
rlaissa haissacafaissacalaissacalaisin ac mphell eiai (Rodman Per) red (A.5" 1451, 1473, Mi	32 *3 *5 *5 *5 *5 *5 *5 *5 *5 *5	Conoco Conoco De Seco	Sentie 29	Conoco (Conoco eta) Breck Meyer (William 1986) 1986 1986 1986 Emmun Jack Haff 1988 1988 1988 1988 1988 1988 1988 19	WAIT COMM INTOGERY OF THE PROPERTY OF THE PROP	S) E/2	20 7	(2) (2) (2) (3) (4) (4) (4) (4) (4) (4) (4) (4) (4) (4	** ***	\$58 \$10 TA	Raptor Res. ***Ma.983*** "A.AC.2" "A.AC.2" 0.76 ***(P'0) 160 3	\$\\\\\\\\\\\\\\\\\\\\\\\\\\\\\\\\\\\\\	
oses de la plantina de la contra del la contra de la contra de la contra de la contra del la contra de la contra de la contra del la contra de la contra del	Conley Esmond.m	(Burlington) (S)	Tet Amount During long and the control of the contr	Brock Op. stall Brock Op. stall Graph of the stall of the stall open open of the stall open open open open open open open open	OBO, Inc. Cipercop priser OBO, Inc. Cipercop priser of thirting Associated for the priser of the priser of the priser of the	And Lengley 13 And Lengley 13 Dev C	Boren Green 2	\$1,000 \$1	Jüfiniel Marathan 45 Seell St Marwell 48 Seell St Marwell 48 Seell St Marwell 48 Seell St Marwell 48 B 1936 The Barbard 46 B 1936 T	132 32 100) 38 12 51-047 32 32 32 100) 38 12 51-047 32 32 32 100) 38 12 51-047 31 101 101 101 101 101 101 101 101 101 1	Rapto (9/8) A (6/8) 66 63 (6/8) 66 63 (6/8) 66 63	• *	Chefron House Dual Frage Sun Bazza S
93 66 14.7 44.7 100) 44	AFRO 60 AFRO 600 AFRO	PERMIAN RESINC, (OPE)	M.E. Cosey 27 North Person Nor	Anadarko Ana	- N	6, Assoc.	K. Butler & Assoc &	38 ARCC	N	PASCO COT.COASS	A.R.Co.	"Leonard" Store Wish	H.Leonard (P/I