

Getty Oil Company

MID-CONTINENT EXPLORATION AND PRODUCTION DIVISION

P. O. Box 249 Hobbs, New Mexico 88240

August 19, 1975

New Mexico Oil Conservation Commission P. O. Box 2088 Santa Fe, New Mexico 87501

Attn: Mr. Joe Ramey

Re: Application for Downhole Commingling GETTY OIL COMPANY /A. B. COATES "C" WELL NO. 23 / JUSTIS BLINEBRY AND JUSTIS TUBB-DRINKARD POOLS LEA COUNTY, NEW MEXICO

Gentlemen:

Getty Oil Company respectfully requests Administrative Approval for downhole commingling in it's A. B. Coates "C" Well No. 23, located in Lea County, New Mexico. At present the Justis Tubb-Drinkard side is NIO. The Justis Blinebry in No. 23 is being produced along with No. 19 Blinebry on the same proration unit, since their total production is less than an equivalent top allowable well.

This well qualifies for Administrative Approval in accordance with statewide Rule 303, Paragraph C; and in support thereof, the following facts are submitted:

- The attached plat shows the A. B. Coates "C" Lease outlined in Red. Well No. 23 is located 330' FSL and 330' FEL of Section 24, T-25-S, R-37-E, Lea County, New Mexico and is circled in Red on the plat.
- 2. The well was dually completed in the Justis Blinebry and Justis Tubb-Drinkard Pools and approved by Commission Order No. DC-1016 on December 4, 1960.
  - 3. The latest tests are as follows:

JUSTIS BLINEBRY: On August 13, 1975, the well tested 6 BOPD, 3 BWPD, and 44 MCFGPD. Perforations 5192-5480'.

JUSTIS TUBB-DRINKARD: Presently NIO. Awaiting possible downhole commingling. Last test, 1-6-71, showed the well to be making 1 bbl./D oil, o bbl./D water, and a GOR 6,000 to 1. Perforations 5700-5924'.

The NMOCC C-116 for the Blinebry is attached. These producing rates do not exceed the limits set out in Paragraph C, (b), i.e. 30 BOPD.

- 4. Neither zone produces more water than the combined oil limit as determined in Rule 303, Paragraph C (d).
- 5. Getty Oil Company has commingled the fluids @ the surface for many years and has encountered no incompatibility problems; therefore, no reservoir damage

Application for Downhole Commingling - A.B. COATES "C" WELL NO. 23 Mr. Joe Ramey - NMOCC - Santa Fe, N.M. August 19, 1975

PAGE NO. 2

damage will result from downhole commingling.

- 6. The surface commingling resulted in no reduction of oil value; therefore, downhole commingling will not reduce oil value.
- 7. The ownership of the zones to be commingled is common.
- 8. Attached are production decline curves showing monthly production of oil and water for the two zones of interest.
- 9. The production from both zones was by artificial lift. Bottom hole pressures are estimated at 500 and 300 psi for the Blinebry and Tubb-Drinkard Zones respectfully.
- 10. Commingling in the well bore will not jeopordize the efficiency of future secondary operations in either zone.
- 11. Permission to commingle the Justis Tubb-Drinkard and the Justis Blinebry on the same proration unit in No. 19 was granted by the NMOCC August 22, 1974 by Administrative Order DHC-148. Total oil production from each zone will be marginal.
- 12. Copies of this Application have been furnished to offset operators and to the USGS.
- 13. Recommended oil and gas allotment would be as follows:

	JUSTIS BLINEBRY	JUSTIS TUBB-DRINKARD			
0 <b>i</b> 1	85%	15%			
Gas	85%	15%			

Respectfully yours, GETTY OIL COMPANY

C. S. Wall

C. L. Wade Area Superintendent

HAO-EJM/bh Copies:

NMOCC P.O. Box 1980 Hobbs, N.M. 88240

Atlantic Richfield P.O. Box 1610 Midland, Texas 79701

W. K. Byrom P.O. Box 147 Hobbs, N.M. 88240

FILE - Hobbs

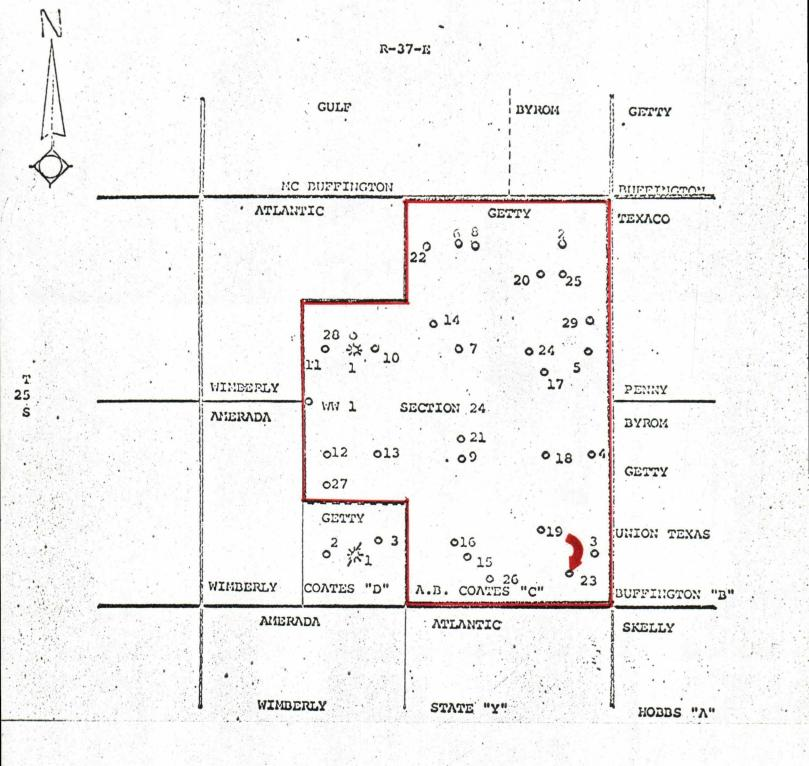
USGS P.O. Box 1157 Hobbs, N.M. 88240

Gulf Oil Corp. P.O. Box 670 Hobbs, N.M. 88240

Texaco, Inc. P.O. Box 728 Hobbs, N.M. 88240 Amerada Hess P.O. Box 314 Midland, Texas 79701

Union Texas Petroleum 1300 Wilco Building Midland, Texas 79701

Getty Oil Company P.O. Box 1231 Midland, Texas 79701



A. B. COATES "C" WELL NO. 23 JUSTIS BLINEBRY & JUSTIS TUBB-DRINKARD POOLS LEA COUNTY, NEW MEXICO

14. 1

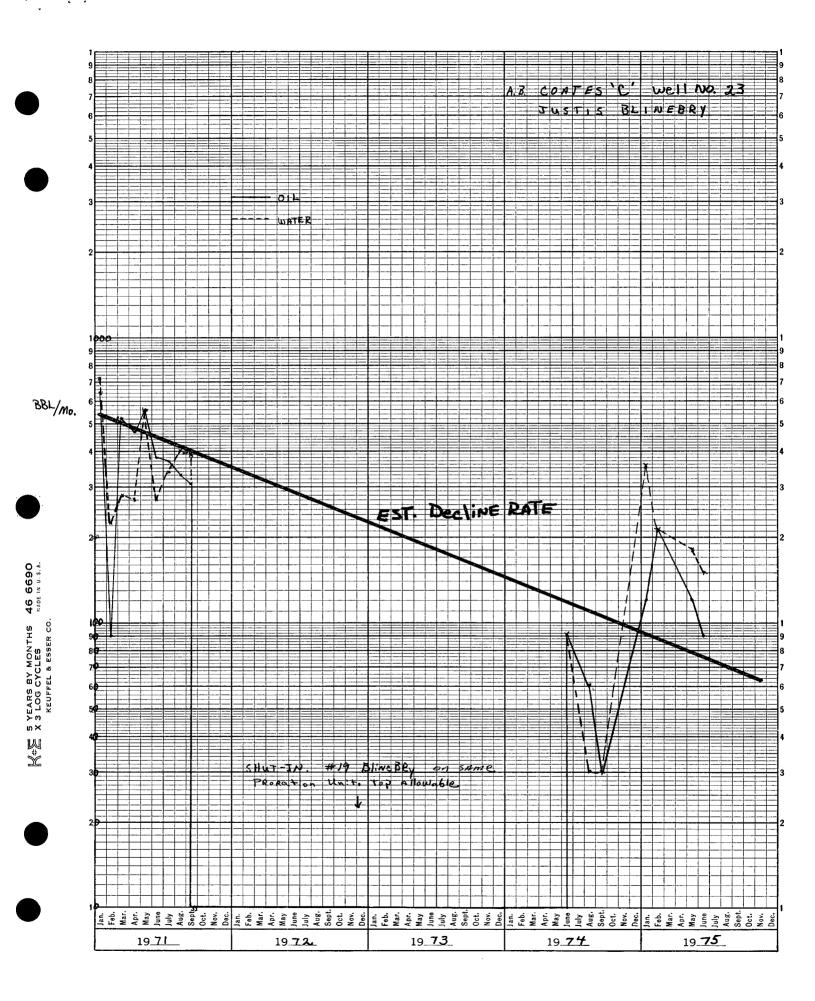
NEW TODAY WITH AND

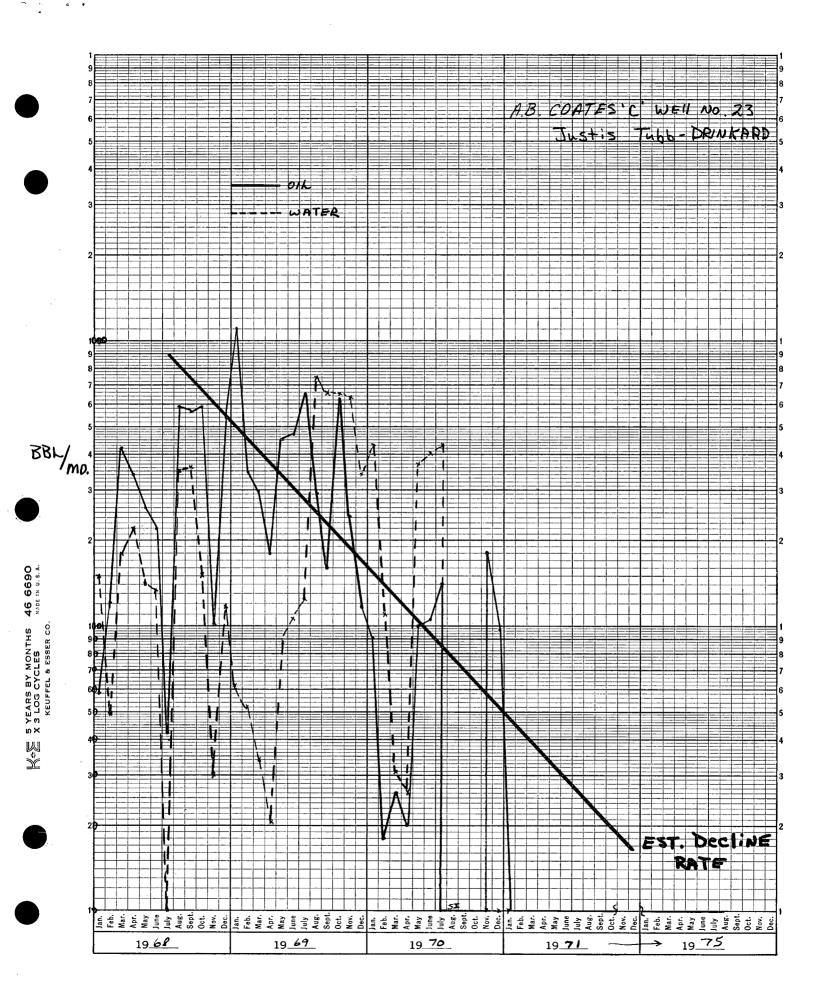
C-116 Revised 1-1-65

HAO/bh		Report casing pressure in lieu of tubing pressure for any well producing through casing. Mall original and one copy of this report to the district office of the New Mexico Oil Conservation Commiss. Rule 301 and appropriate pool rules.	No well will be assigned an allowable greater than the amount of oil produced on the official test. During gas-oil ratio test, each well shall be produced at a rate not exceeding the top unit allowable for the pool in which well is located by more than 25 percent. Operator is encouraged to take advantage of this 25 percent tolerance in order that well can be assigned increased allowables when authorized by the Commission. Gas volumes must be reported in MCF measured at a pressure base of 15.025 psia and a temperature of 60° F. Specific gravity base will be 0.60.			· · · · · · · · · · · · · · · · · · ·		A. B. COATES "C"	LEASE NAME	Address P.O. BOX 249, HOBBS, 1	Operator GETTY OIL COMPANY
	,	tubing pres is report to	vable greate well shall t tor is encot the Commis MCF meas				· · · · · · · · · · · · · · · · · · ·	23-	WELL NO.	NEW MEXICO	
		sure in the	er tha De pro urageo urageo urageo					ъ,	c .	ICO	
		for any w district	n the am oduced a d to take at a pres	 	 	<u> </u>		24	s Loc	88240	Po
		vell produ office of	ount of o it a rate advants ssure bas					25-S	LOCATION	0	Pool
		the Nev	il produc not exce age of th age of 15.0	 <del>.</del>	 ···•		· · · · · · · · · · · · · · · · · · ·	37-E			น
		ugh casing. v Mexico Oil Con	ed on the officia seding the top un is 25 percent tol 25 psia and a te				······································	8-13-75	DATE OF TEST		JUSTIS BLINEBRY
		serva	l test uit all eranc		 			<del>יט</del>	STATUS	TEST	EBR
		tion Com	owable fc e in order ature of 6					L N	CHOK E	TYPE OF TEST - (X)	
			r the pool r that well 0° F. Spee	<u> </u>	 AL LU		•••	75	TBG. PRESS	Sol	
		lon in accordance with	pool in which well is well can be assigned Specific gravity base	×	WELTTCHITON D		<u> </u>	26	DAILY ALLOW- ABLE	Scheduled	Cou
=			ned, se d,	 		2		24	LENGTH OF TEST HOURS		County
	AREA SI August	C.L.	I he is true ledge					ω	WATER BBLS.	Comp	LEA
	SUPER	Wade :	I hereby certify is true and compl ledge and belief.		 		· · · · · · · · · · · · · · · · · · ·	37.1	GRAV.	Completion	-
2	AREA SUPERINTENDENT August 13, 1975	1.7	rtify tha mplete ief.		CONTINUE			o	R GRAV. OIL OIL BBLS.		
(Date)	in the second se	1. A. Wade	it the above to the best	 	18	5		44	TEST GAS M.C.F.	Spec	
			I hereby certify that the above information is true and complete to the best of my know- ledge and belief.					7,333	GAS - OIL RATIO CU.FT/BBL	Special XX	

,

(Date)





## OIL CONSERVATION COMMISSION Hobbs DISTRICT

OIL CONSERVATION COMMISSION	DATE	August 21, 1975
BOX 2088 SANTA FE, NEW MEXICO	RE:	Proposed MC
COMM.		Proposed DHC X Proposed NSL
COMM-		Proposed SWD Proposed WFX
CONSTRUCTION CON		Proposed PMX

## Gentlemen:

I have examined the application dated					
for the <u>Getty Oil Co. A. B.</u>	Coates "C" #23-P	24-25-37			
Operator	Lease and Well No.	Unit, S-T-R			
and my recommendations are as	follows:				
0.KJ.W.R.					
**************************************					
· · · · · · · · · · · · · · · · · · ·					
	Yours ve	ry truly,			

John w. Rungan