MES

NEW MEXICO OIL CONSERVATION DIVISION - Engineering Bureau -

1220 South St. Francis Drive, Santa Fe, NM 87505

ABOVE THIS LINE FOR DIVISION USE ONLY

	AU	MINISINA	IAE W	PLICA	IION C	MECKLISI	
	THIS CHECKLIS			IVE APPLICATION		IONS TO DIVISION RULES AND REGUL	ATIONS
Appli	cation Acronyma		NEQUINE PROC	LOOMO AT THE L	NVIOION CEVEL	IN OANTATE	
	[NSL-Non-Standa	ard Location] [NSP	Non-Standar	d Proration U	Init] [SD-Sir	nultaneous Dedication]	
	-	ownhole Comming				PLC-Pool/Lease Commingling	1]
	[PC	C-Pool Commingling		ff-Lease Stor		I-Off-Lease Measurement]	
		[WFX-Waterfloo	-			enance Expansion] sure Increase]	
	[EOR-	JSVID-Sait Qualified Enhanced				ositive Production Response]	
				,		T	
[1]		LICATION - Chec				PECEIVE	المسلاب
	[A]	Location - Spacing		taneous Dedi	cation _		
		(NSL) NSP	SD			DEC 27 2004	
	Ob and o	Out for ID1 and	[0]			DEC 2 / 2001	
	Cneck C	One Only for [B] or Commingling - Sto	[C] maga Magau	mam ant		Divis	sion
	[B]	DHC CTB		C OLS	OLM	Oil Conservation Divis 1220 S. St. Francis Dr	ive
		DIIC CIB	TEC I	C OLS	OLM	1220 S. St. Francis 2 Santa Fe, NM 8750	5
	[C]	Injection - Disposa	- Pressure I	ncrease - Enh	anced Oil R	ecovery	
	[~]	WFX PMX		IPI EOR	PPR	XTO's	
						Davidson G	as Com G 2
	[D]	Other: Specify			·		
[2]	NOTIFICATIO	M DECHIDED T	O. Chaola T	Thoso Which	مد تعاسم	Dogo Nat Ample	
[2]		ON REQUIRED TO Working, Royalty					
		Working, Royalty	of Overridi	ing Royalty III	ilcicsi Own	43	
	(B)	Offset Operators,	Leaseholder	s or Surface	Owner		
		•					
	[C]_	Application is On	e Which Red	quires Publish	ed Legal No	otice	
		NY .: 00 .: 1/			D114 0		
	(D)	Notification and/o U.S. Bureau of Land Mana	or Concurren	It Approval by ner of Public Lands. S	y BLM or S State Land Office	LO	
	(IE)	For all of the abo	ve, Proof of	Notification of	or Publication	n is Attached, and/or,	
	[F]	Waivers are Attac	ched				
	[<u>,</u>]	a.r old ale i ita					

- [3] SUBMIT ACCURATE AND COMPLETE INFORMATION REQUIRED TO PROCESS THE TYPE OF APPLICATION INDICATED ABOVE.
- [4] **CERTIFICATION:** I hereby certify that the information submitted with this application for administrative approval is accurate and complete to the best of my knowledge. I also understand that no action will be taken on this application until the required information and notifications are submitted to the Division.

Note: Statement must be completed by an individual with managerial and/or supervisory capacity.

Print or Type Name

BRIAN WOOD (505) 466-8120 FAX 466-9682 Signature

Title

Date

CONSULTANT

12-23-04

e-mail Address

brian@permitswest.com

ner 97 2004

Of Comparation Division

REQUEST FOR ADMINISTRATIVE APPROVAL FOR NONSTANDARD LOCATION FOR XTO ENERGY INC.

DAVIDSON GAS COM G 2

1775' FSL & 340' FEL SEC. 21, T. 28 N., R. 10 W., SAN JUAN COUNTY, NM

- I. The well is on BLM surface and on BLM oil and gas lease (NMSF-077383A). The proposed location is nonstandard for the Otero Chacra and Basin Dakota due to topography. A standard location must be at least 660' from the quarter line. This well is staked 320' further east than is standard. (Closest standard location would be 1775' FSL and 660' FEL.) The APD is attached as EXHIBIT A.
- II. A C-102 showing the well location and pro ration unit (SE4 for the Otero Chacra and E2 for the Basin Dakota) is attached (EXHIBIT B). Relevant parts of the lease (1,280 acres) are shown as solid lines on the attached (EXHIBIT C) copy of the Bloomfield USGS topo map.

The well encroaches on the SW4 Section 22, but no Chacra acreage has been dedicated to date in the SW4 Section 22. Chacra acreage dedications (quarter sections) are shown on Exhibit D.

The well encroaches on the S2 Section 22 Basin Dakota gas spacing unit which is dedicated to Questar's existing Kutz Canyon #1 well (790' FSL & 790' FWL 22-28n-10w) which is 1,499' southeast. Basin Dakota acreage dedications (half sections) are shown on EXHIBIT E.

West quarter corner of Section 22 is 929' north-northeast. Thus, well does not encroach on NW4 Section 22.

III. According to NM Oil Conservation Division records reviewed on December 19, 2004; the closest existing or planned Chacra well is XTO's Davidson Gas Com H 1 E well which is 3,291' northeast at 790' FNL & 1520' FWL 22-28n-10w. EXHIBIT F shows the proposed well site, Chacra gas dedicated spacing units, and the one Chacra well (circled on map) within those dedications.

According to NM Oil Conservation Division records reviewed on December 19, 2004; the closest existing or planned Dakota well is Questar's existing Kutz Canyon #1 well (790' FSL & 790' FWL 22-28n-10w) which is 1,499' southeast. EXHIBIT G shows the proposed well, Dakota gas dedicated spacing units, and Dakota wells (circled on map) in those dedications.

Registered letters were sent on December 21, 2004 to all of the offset interest owners. Copies of the postal receipts and letters are attached.

- IV. A copy of the USGS map is attached (EXHIBIT H). The proposed well site is marked. Pro ration unit (dashed outline) for the Otero Chacra gas is the 160.00 acre southeast quarter of Section 21, Township 28 North, Range 10 West, San Juan County, NM. Pro ration unit (solid outline) for the Basin Dakota gas is the 320.00 acre east half of Section 21, Township 28 North, Range 10 West, San Juan County, NM.
- V. The nonstandard location is due to topography. The undrained portion of the drilling window is in a badland area which is also habitat for two BLM species of concern Brack's cactus and Aztec gilia. The well is staked (see EXHIBIT I) southeast of the badlands and beside a road and pipeline.
- VI. No archaeology sites were found.

1

- VII. See item V. above and attached map for a description of the surface conditions.
- VIII. Directional drilling is not feasible because it is not cost effective.
- IX. I hereby certify notice (see attached EXHIBIT J) has been sent to the following lessees, lessors, operators of existing spacing units, or owners of undrilled leases which adjoin the applicant's spacing unit on one or more of the two sides or the single closest corner to the proposed well and that the information is current and correct.

Ashdla LLC
Robert L. Bayless Producer LLC
BBL Ltd.
BLM
BP America Production Co.
Breck Operating Corp.
Burlington Resources Oil and Gas Company
ConocoPhillips Co.
Cordillera Energy Inc.
Arthur Duff Trust



Leach Duff Family Trust T E Duff Trust Energen Resources Corp. Greystone Energy Inc. Koch Exploration Co. LLC NM State Land Office Orion Production LLC Ovation Energy LP Peak Production Co. Pioneer Natural Resource Inc. Questar Expl. & Prod. Co. Redwolf Production Inc. Rio Arriba Investment LLC Co. Thelma Simmons Estate Thompson Engr. & Prod. Corp. Vector Energy Co.

Brian Wood, Consultant

STATE OF NEW MEXICO)

) SS: COUNTY OF SANTA FE)

The foregoing instrument was acknowledged before me this 23rd day of December, 2004 by Brian Wood. Witness my hand and official seal.

KATHRYN K. WOOD

Notary (Fublic


My Commission Expires: 1-10-07

Business Address: 37 VERANO LOOP, SANTA FE, NM 8750

cc: Aztec OCD, Patton

12-23-04





in 3160-3 eust 1999)

PORM APPROVED OMB No. 1004-0136

Expires November 30, 2000 **UNITED STATES** 5. Lease Serial No. DEPARTMENT OF THE INTERIOR NMSF-0 077383 **BUREAU OF LAND MANAGEMENT** 6. If Indian, Allottee or Tribe Name APPLICATION FOR PERMIT TO DRILL OR REENTER N/A 7. If Unit or CA Agreement, Name and No. ORILL Type of Work: ☐ REENTER N/A 8. Lease Name and Well No. Gas Well Other Oil Well Multiple Zone Type of Well: Single Zone Davidson Gas Com G 2 9. API Well No. 32538 Name of Operator XTO Energy Inc. 3a. Address 2700 Farmington Ave., Bldg K-1 3b. Phone No. (include area code) 10. Field and Pool, or Exploratory Farmington, NM 87401 (505) 324-1090 Otero Chacra & Basin Dakota 11. Sec., T., R., M., or Blk. and Survey or Arca Location of Well (Report location clearly and in accordance with any State requirements.*) 1775' FSL & 340' FEL At surface 21-28n-10w NMPM At proposed prod. zone Same 13. State 12. County or Parish 14. Distance in miles and direction from nearest town or post office* San Juan NM 8 air miles SE of Bloomfield Distance from proposed* 17. Spacing Unit dedicated to this well 16. No. of Acres in lease location to nearest Chacra = SE4 (160 acres) property or lease line, ft. (Also to nearest drig, unit line, if any) 340' 1.280 Dakota = E2 (320 acres) 19. Proposed Depth 20. BLM/BIA Bond No. on file 18. Distance from proposed location* to nearest well, drilling, completed, 1.527'* applied for, on this lease, ft. 6.950 BLM nation wide: 57 91 73 22. Approximate date work will start* 23. Estimated duration Elevations (Show whether DF, KDB, RT, GL, etc.) 6 weeks 6,111' ungraded Upon Approval 24. Attachments The following, completed in accordance with the requirements of Onshore Oil and Gas Order No.1, shall be attached to this form: Bond to cover the operations unless covered by an existing bond on file (see 1. Well plat certified by a registered surveyor. Item 20 above). 2. A Drilling Plan. Operator certification. A Surface Use Plan (if the location is on National Forest System Lands, the Such other site specific information and/or plans as may be required by the SUPO shall be filed with the appropriate Forest Service Office). authorized officer. Comments *to Burlington's Kutz Deep Test 1, a Fruitland coal gas well APD/ROW (Williams)


EXHIBIT A

	\sim			cc: BLM	(& OCD), Patt
25. Signature	15/1/22		Name (Printed/Typed)	Brian Wood	Date 8-9-04
Title	Consultant	Phone: 505 466	6-8120	FAX: 505 466-9682	
Approved by (Si	gnature)	THE MENT OF THE PARTY OF THE PA	Name (Printed/Typed)		Date
Title			Office		

Application approval does not warrant or certify the the applicant holds legal or equitable title to those rights in the subject lease which would entitle the applicant to conduct operations thereon.

Conditions of approval, if any, are attached

Title 18 U.S.C. Section 1001 and Title 43 U.S.C. Section 1212, make it a crime for any person knowingly and willfully to make to any department or agency of the United States any false, fictitious or fraudulent statements or representations as to any matter within its jurisdiction.



DISTRICT I 1625 N. French Dr., Hobbs, N.M. 88240

DISTRICT II 1301 W. Grand Ave., Artesia, N.M. 88210

1000 Rio Brazos Rd., Aztec, N.M. 87410

State of New Mexico Energy, Minerals & Natural Resources Department

OIL CONSERVATION DIVISION 1220 South St. Francis Dr. Santa Fe, NM 87505 Form C-102 Revised June 10, 2003

Submit to Appropriate District Office


State Lease — 4 Copies Fee Lease — 3 Copies


☐ AMENDED REPORT

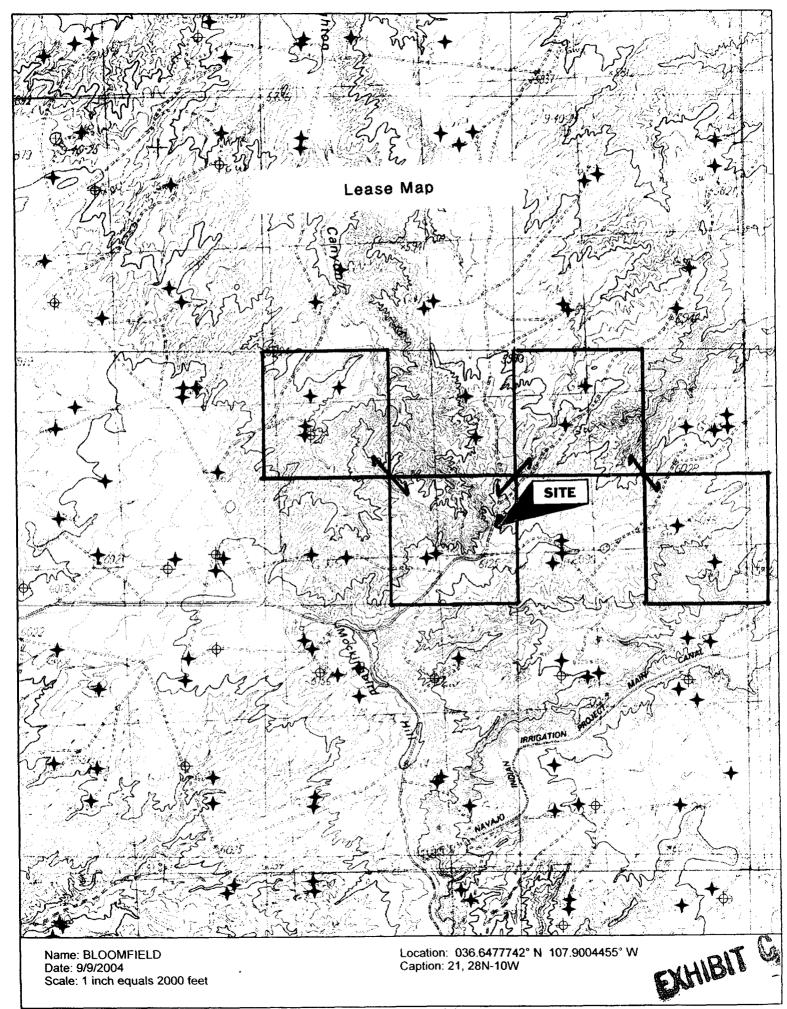
DISTINCT IV 1220 South St. Francis Dr., Santa Fe, NM 87505


IL or lot no.	Section	Township	Range	Lot Idn	Feet from the	North/South line	Feet from the	East/West line	County	
			"Bott	om Hole	Location	lf Different Fr	om Surface			
1	21	28-N	10~₩		1775	* SOUTH	340	*EAST *	SAN JUAN	
L or lot no.	Section	Township	Range	Lot Idn	Feet from the	North/South line	Feet from the	East/West line	County	
					¹⁰ Surface	Location				
		XTO ENERGY INC.							6111	
167067		*Operator Name							[®] Elevation	
		DAVIDSON GAS COM G						1	2	
⁴ Property Code			^e Property Name						Well Number	
¹ API Number			8232	82329 T1599 OTERO CHACRA BAS				ASIN DAKO	SIN DAKOTA	

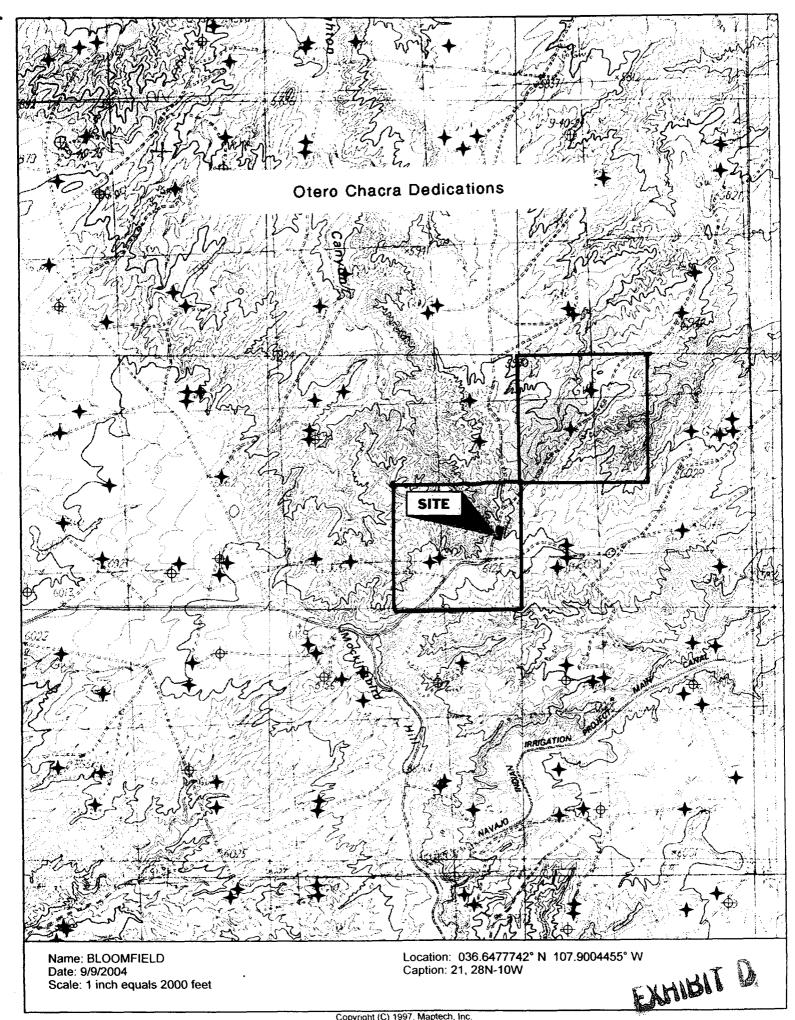
NO ALLOWABLE WILL BE ASSIGNED TO THIS COMPLETION UNTIL ALL INTERESTS HAVE BEEN CONSOLIDATED




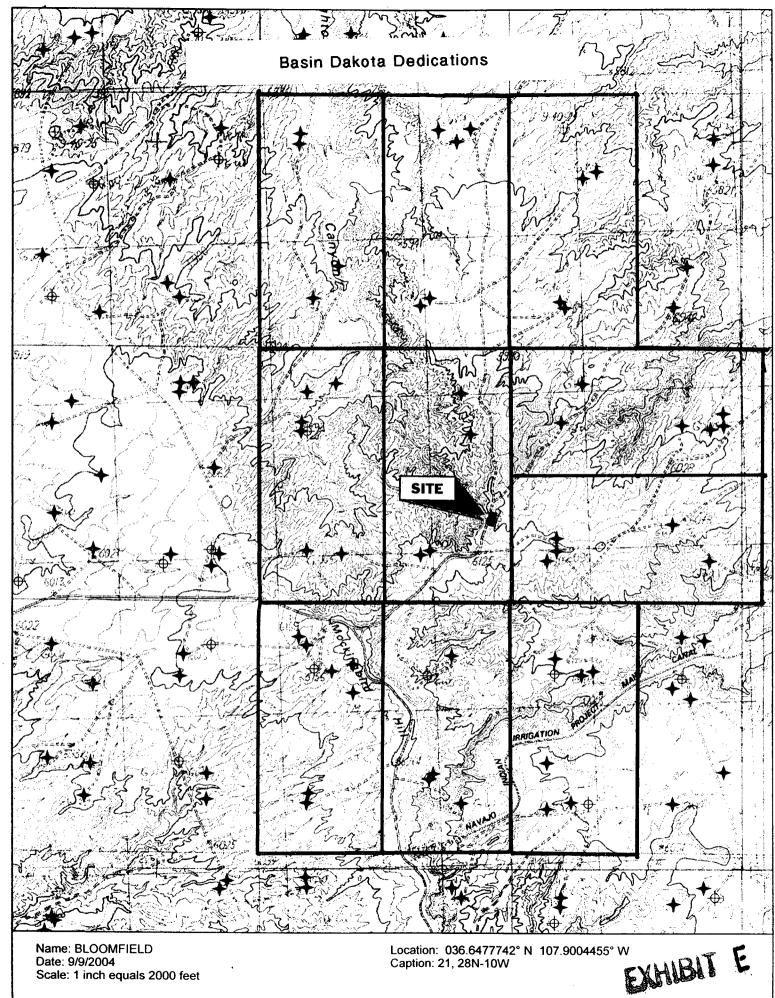









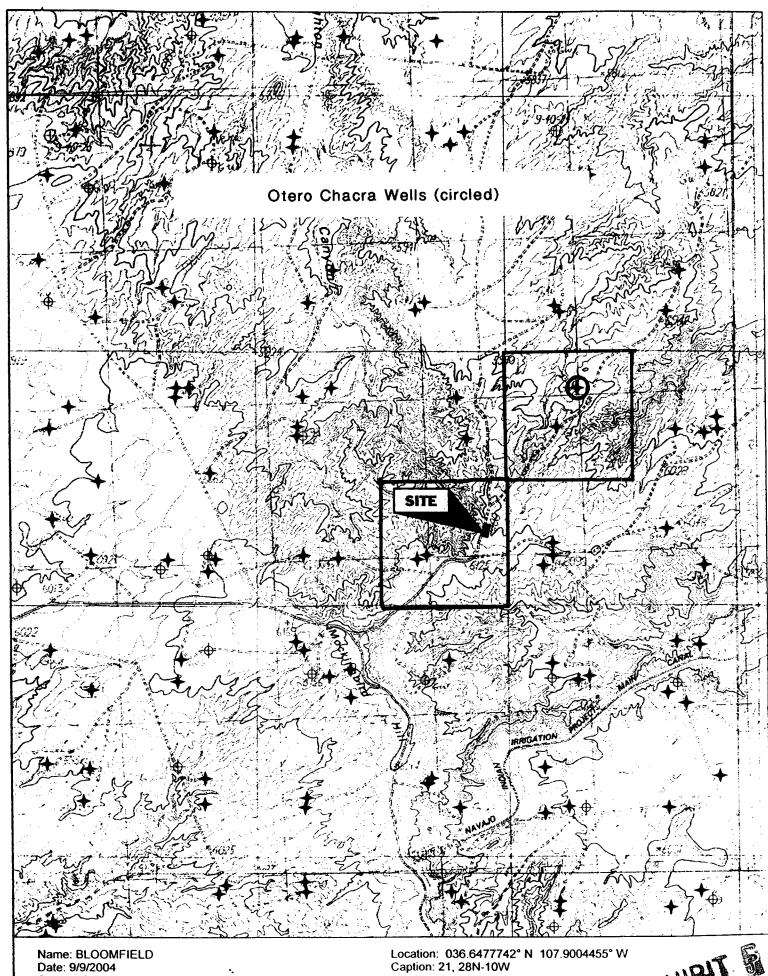





Scale: 1 inch equals 2000 feet

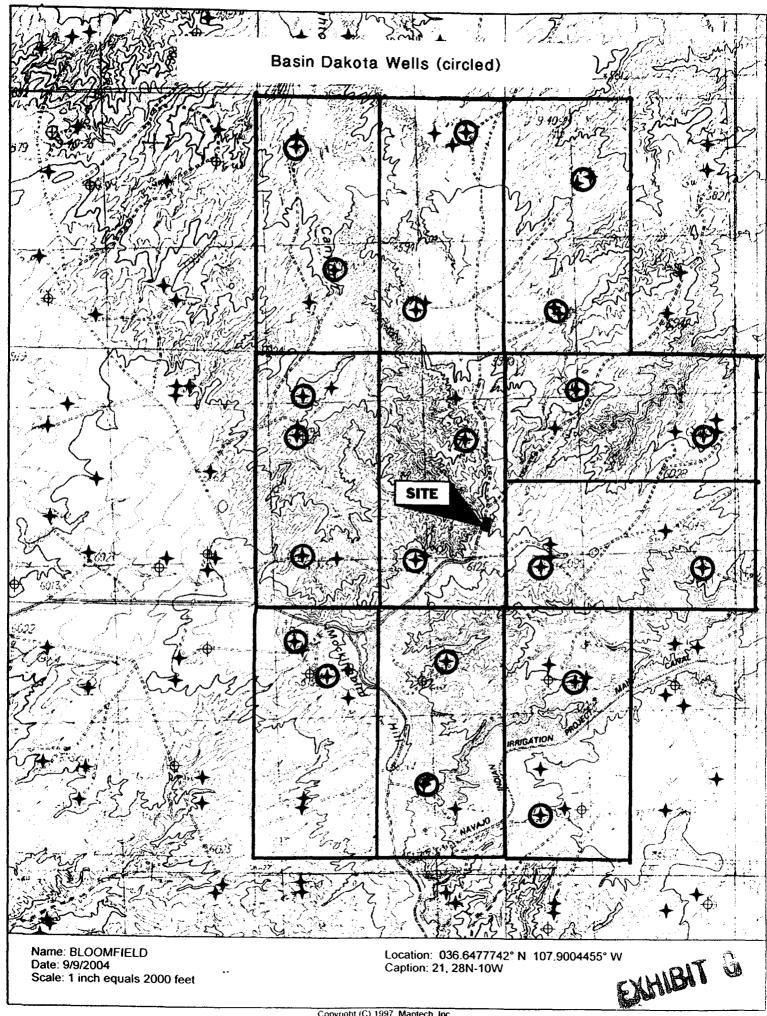
Copyright (C) 1997, Maptech, Inc.






Scale: 1 inch equals 2000 feet

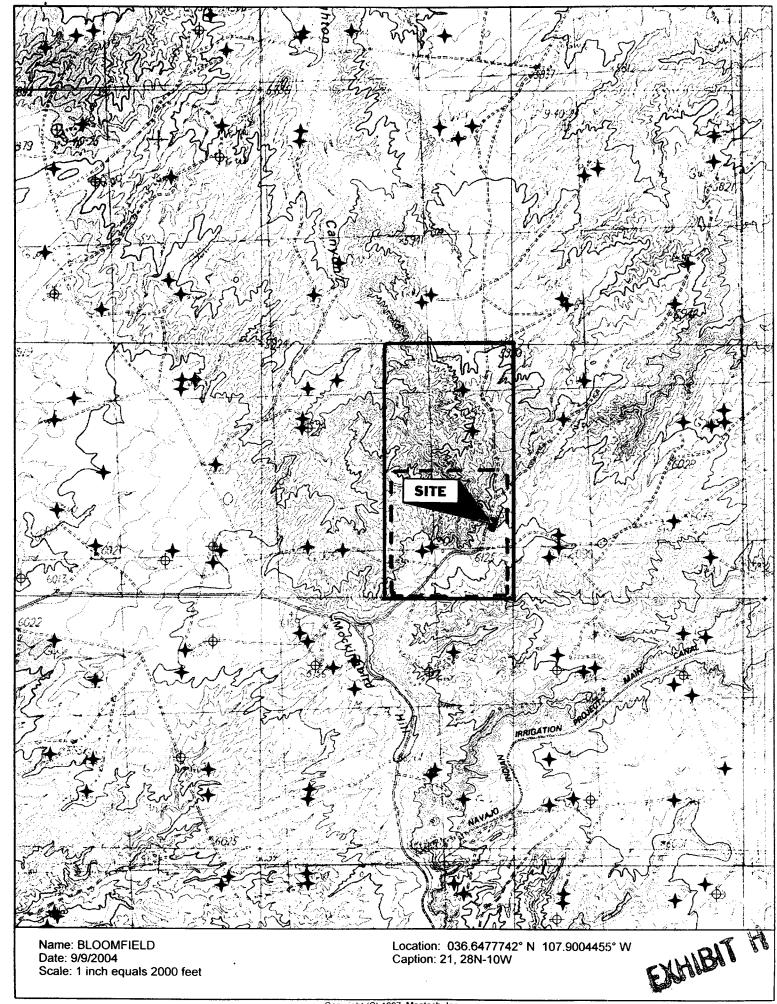




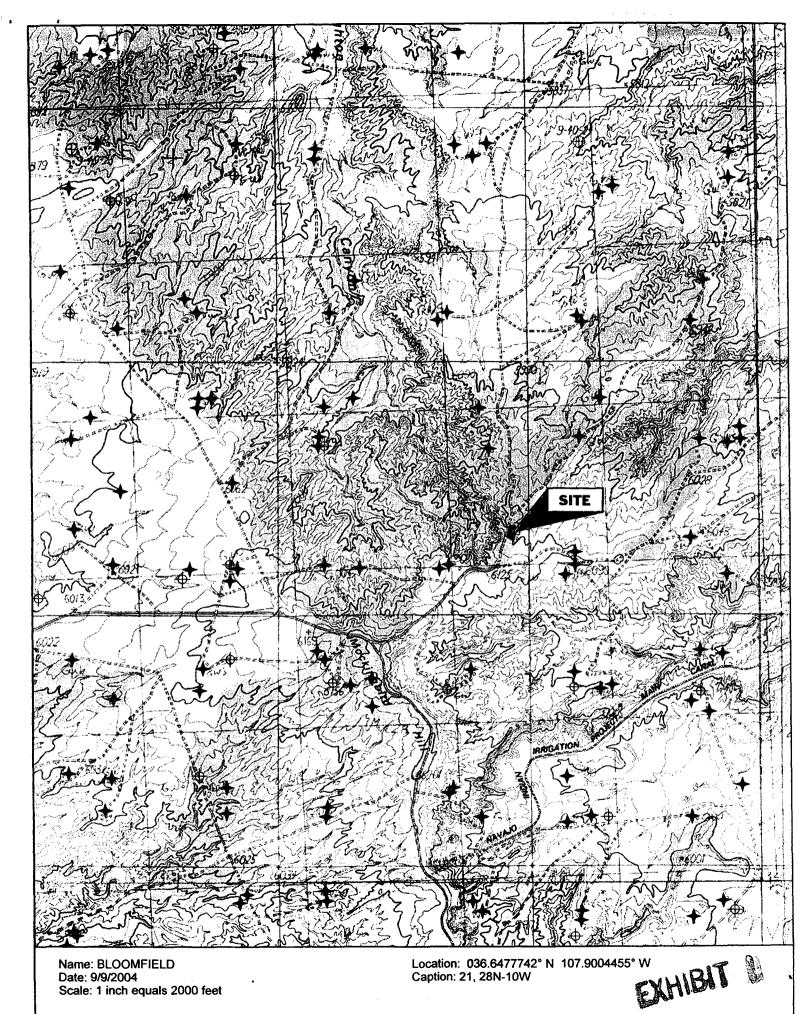
Scale: 1 inch equals 2000 feet

Location: 036.6477742° N 107.9004455° W Caption: 21, 28N-10W





f WANTE THAT



Copyright (C) 1997, Maptech, Inc.

LANT WAY .

Ashdla LLC 245 Park Ave., 2nd Floor New York, NY 10167

As required by New Mexico Oil Conservation Division Rules, I am notifying you of the following nonstandard location (NSL) for a well. This letter is a notice only. No action is needed unless you have questions or objections.

XTO Energy Inc. is applying to drill its Davidson Gas Com G 2 gas well. The minimum state distance for such a gas well is 660' from a quarter section line. The proposed well is 320' further east than is standard. Thus, it is a nonstandard location. The NSL is due to topography. It is 340' from the closest lease boundary.

Well Name: Davidson Gas Com G 2 <u>Total Depth</u>: 6,950' Proposed NSL Producing Zones: Otero Chacra & Basin Dakota

NSL Acreage Dedication: 160 ac. (SE4 to Chacra) & 320 ac. (E2 to Dakota)

Location: 1775' FSL & 340' FEL Sec. 21, T. 28 N., R. 10 W.,

San Juan County, NM on Federal lease NMSF-077383A

Approximate Location: ≈8 air miles southeast of Bloomfield, NM

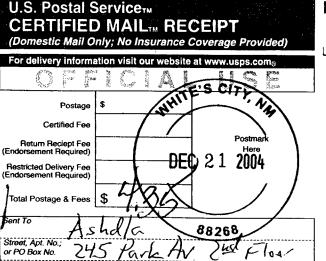
Applicant Name: XTO Energy Inc. (505) 324-1090

Applicant's Address: 2700 Farmington Blvd, Bldg. K-1, Farmington, NM 87401

<u>Submittal Information:</u> Application for a nonstandard location will be filed with the NM Oil Conservation Division. If they determine the application complies with the applicable regulations, then it will be approved. The New Mexico Oil Conservation Division address is 1220 South St. Francis Dr. Santa

ber is (505) 476-3440.

uestions.



Sincerely,

Brian Wood

EXHIBIT J



Robert L. Bayless Producer LLC P. O. Box 168 Farmington, NM 87499

As required by New Mexico Oil Conservation Division Rules, I am notifying you of the following nonstandard location (NSL) for a well. This letter is a notice only. No action is needed unless you have questions or objections.

XTO Energy Inc. is applying to drill its Davidson Gas Com G 2 gas well. The minimum state distance for such a gas well is 660' from a quarter section line. The proposed well is 320' further east than is standard. Thus, it is a nonstandard location. The NSL is due to topography. It is 340' from the closest lease boundary.

Well Name: Davidson Gas Com G 2 <u>Total Depth</u>: 6,950' <u>Proposed NSL Producing Zones:</u> Otero Chacra & Basin Dakota

NSL Acreage Dedication: 160 ac. (SE4 to Chacra) & 320 ac. (E2 to Dakota)

Location: 1775' FSL & 340' FEL Sec. 21, T. 28 N., R. 10 W.,

San Juan County, NM on Federal lease NMSF-077383A

<u>Approximate Location:</u> ≈8 air miles southeast of Bloomfield, NM

Applicant Name: XTO Energy Inc. (505) 324-1090

Applicant's Address: 2700 Farmington Blvd, Bldg. K-1, Farmington, NM 87401

Submittal Information: Application for a nonstandard location will be filed with the NM Oil Conservation Division. If they determine the application complies with the applicable regulations, then it will be approved. The New Mexico Oil Conservation Division address is 1220 South St. Francis Dr. Santa

per is (505) 476-3440.

CERTIFIED MAIL™ RECEIPT
(Domestic Mail Only; No Insurance Coverage Provided)

iestions.

Postage
Certified Fee
Return Reciept Fee
(Endorsement Required)
Restricted Delivery Fee
(Endorsement Required)
Total Postage & Fees

Sent To
Sireet, Apt. No.;
or PO Box No.
City, State, ZIP+4

Family 5

In Insurance Coverage Provided)
Postage Provided
Postage P

U.S. Postal ServiceTM

Sincerely,

Brian Wood

EXHIBIT J

P505 45PE 5000 0000 E005



BBL Ltd. & Breck Operating Corp. P. O. Box 911 Breckenridge, TX 76424-0911

As required by New Mexico Oil Conservation Division Rules, I am notifying you of the following nonstandard location (NSL) for a well. This letter is a notice only. No action is needed unless you have questions or objections.

XTO Energy Inc. is applying to drill its Davidson Gas Com G 2 gas well. The minimum state distance for such a gas well is 660' from a quarter section line. The proposed well is 320' further east than is standard. Thus, it is a nonstandard location. The NSL is due to topography. It is 340' from the closest lease boundary.

Well Name: Davidson Gas Com G 2 Total Depth: 6,950'
Proposed NSL Producing Zones: Otero Chacra & Basin Dakota

NSL Acreage Dedication: 160 ac. (SE4 to Chacra) & 320 ac. (E2 to Dakota)

Location: 1775' FSL & 340' FEL Sec. 21, T. 28 N., R. 10 W.,

San Juan County, NM on Federal lease NMSF-077383A

Approximate Location: ≈8 air miles southeast of Bloomfield, NM

Applicant Name: XTO Energy Inc. (505) 324-1090

Applicant's Address: 2700 Farmington Blvd, Bldg. K-1, Farmington, NM 87401

<u>Submittal Information:</u> Application for a nonstandard location will be filed with the NM Oil Conservation Division. If they determine the application complies with the applicable regulations, then it will be approved. The New <u>Mexico Oil Conservation Division address is 1220 South St. Francis Dr. Santa</u>

er is (505) 476-3440.

estions.

U.S. Postal Service CERTIFIED MAIL, RECEIPT (Domestic Mail Only; No Insurance Coverage Provided) 9974 Postage TE'S CIT 5000 Certified Fee Return Reciept Fee (Endorsement Required) 0200 Restricted Delivery Fee (Endorsement Required) DEC 21 2004 m Street, Apt. No. 88268 OF PO Box No

Sincerely,

Brian Wood

EXHIBIT !



BLM 1235 LaPlata Highway Farmington, NM 87401

As required by New Mexico Oil Conservation Division Rules, I am notifying you of the following nonstandard location (NSL) for a well. This letter is a notice only. No action is needed unless you have questions or objections.

XTO Energy Inc. is applying to drill its Davidson Gas Com G 2 gas well. The minimum state distance for such a gas well is 660' from a quarter section line. The proposed well is 320' further east than is standard. Thus, it is a nonstandard location. The NSL is due to topography. It is 340' from the closest lease boundary.

Well Name: Davidson Gas Com G 2 Total Depth: 6,950'
Proposed NSL Producing Zones: Otero Chacra & Basin Dakota

NSL Acreage Dedication: 160 ac. (SE4 to Chacra) & 320 ac. (E2 to Dakota)

Location: 1775' FSL & 340' FEL Sec. 21, T. 28 N., R. 10 W.,

San Juan County, NM on Federal lease NMSF-077383A

Approximate Location: ≈8 air miles southeast of Bloomfield, NM

Applicant Name: XTO Energy Inc. (505) 324-1090

Applicant's Address: 2700 Farmington Blvd, Bldg. K-1, Farmington, NM 87401

<u>Submittal Information:</u> Application for a nonstandard location will be filed with the NM Oil Conservation Division. If they determine the application complies with the applicable regulations, then it will be approved. The New Mexico Oil Conservation Division address is 1220 South St. Francis Dr. Santa Fe, NM 87505. Their phone number is (505) 476-3440.



uestions.

Sincerely,

Brian Wood

CAMIBIT SE



05) 466-8120

December 20, 2004

BP America Production Co. P. O. Box 3092 Houston, TX 77253-3092

As required by New Mexico Oil Conservation Division Rules, I am notifying you of the following nonstandard location (NSL) for a well. This letter is a notice only. No action is needed unless you have questions or objections.

XTO Energy Inc. is applying to drill its Davidson Gas Com G 2 gas well. The minimum state distance for such a gas well is 660' from a quarter section line. The proposed well is 320' further east than is standard. Thus, it is a nonstandard location. The NSL is due to topography. It is 340' from the closest lease boundary.

Well Name: Davidson Gas Com G 2 Total Depth: 6,950'
Proposed NSL Producing Zones: Otero Chacra & Basin Dakota

NSL Acreage Dedication: 160 ac. (SE4 to Chacra) & 320 ac. (E2 to Dakota)

Location: 1775' FSL & 340' FEL Sec. 21, T. 28 N., R. 10 W.,

San Juan County, NM on Federal lease NMSF-077383A

Approximate Location: ≈8 air miles southeast of Bloomfield, NM


Applicant Name: XTO Energy Inc. (505) 324-1090

Applicant's Address: 2700 Farmington Blvd, Bldg. K-1, Farmington, NM 87401

<u>Submittal Information:</u> Application for a nonstandard location will be filed with the NM Oil Conservation Division. If they determine the application complies with the applicable regulations, then it will be approved. The New Mexico Oil Conservation Division address is 1220 South St. Francis Dr. Santa

ber is (505) 476-3440.

jestions.



9974

0005

500

700

Blitel

Brian Wood

Sincerely,



Burlington Resources Oil and Gas Company P. O. Box 4289 Farmington, NM 87499

As required by New Mexico Oil Conservation Division Rules, I am notifying you of the following nonstandard location (NSL) for a well. This letter is a notice only. No action is needed unless you have questions or objections.

XTO Energy Inc. is applying to drill its Davidson Gas Com G 2 gas well. The minimum state distance for such a gas well is 660' from a quarter section line. The proposed well is 320' further east than is standard. Thus, it is a nonstandard location. The NSL is due to topography. It is 340' from the closest lease boundary.

Total Depth: 6.950' Well Name: Davidson Gas Com G 2

Proposed NSL Producing Zones: Otero Chacra & Basin Dakota

NSL Acreage Dedication: 160 ac. (SE4 to Chacra) & 320 ac. (E2 to Dakota)

Location: 1775' FSL & 340' FEL Sec. 21, T. 28 N., R. 10 W.,


San Juan County, NM on Federal lease NMSF-077383A

Approximate Location: ≈8 air miles southeast of Bloomfield, NM

Applicant Name: XTO Energy Inc. (505) 324-1090

Applicant's Address: 2700 Farmington Blvd, Bldg. K-1, Farmington, NM 87401

Submittal Information: Application for a nonstandard location will be filed with the NM Oil Conservation Division. If they determine the application complies with the applicable regulations, then it will be approved. The New Mexico Oil Conservation Division address is 1220 South St. Francis Dr. Santa Fe, NM 87505. Their phone number is (505) 476-3440.



58

1

ഗ 397

0002

0200

m 200 iestions.

Sincerely,

Brian Wood



ConocoPhillips Co. P. O. Box 7500 Bartlesville, OK 74005

As required by New Mexico Oil Conservation Division Rules, I am notifying you of the following nonstandard location (NSL) for a well. This letter is a notice only. No action is needed unless you have questions or objections.

XTO Energy Inc. is applying to drill its Davidson Gas Com G 2 gas well. The minimum state distance for such a gas well is 660' from a quarter section line. The proposed well is 320' further east than is standard. Thus, it is a nonstandard location. The NSL is due to topography. It is 340' from the closest lease boundary.

Well Name: Davidson Gas Com G 2 Total Depth: 6,950'
Proposed NSL Producing Zones: Otero Chacra & Basin Dakota

NSL Acreage Dedication: 160 ac. (SE4 to Chacra) & 320 ac. (E2 to Dakota)

Location: 1775' FSL & 340' FEL Sec. 21, T. 28 N., R. 10 W.,

San Juan County, NM on Federal lease NMSF-077383A

<u>Approximate Location:</u> ≈8 air miles southeast of Bloomfield, NM

Applicant Name: XTO Energy Inc. (505) 324-1090

Applicant's Address: 2700 Farmington Blvd, Bldg. K-1, Farmington, NM 87401

Submittal Information: Application for a nonstandard location will be filed with the NM Oil Conservation Division. If they determine the application complies with the applicable regulations, then it will be approved. The New Mexico Oil Conservation Picinia anddress is 1220 South St. Francis Dr. Santa

ber is (505) 476-3440.

U.S. Postal Service TM
CERTIFIED MAIL MRECEIPT
(Domestic Mail Only; No Insurance Coverage Provided)

Postage \$

Certified Fee

Return Reciept Fee (Endorsement Required)

Restricted Delivery Fee (Endorsement Required)

Total Postage & Fees

Sent To

lestions.

Sincerely,

Brian Wood

CHIEN J

Street, Apt. No.; or PO Box No.



Arthur Duff Trust
P. O. Box 3369
Albuquerque, NM 87110

As required by New Mexico Oil Conservation Division Rules, I am notifying you of the following nonstandard location (NSL) for a well. This letter is a notice only. No action is needed unless you have questions or objections.

XTO Energy Inc. is applying to drill its Davidson Gas Com G 2 gas well. The minimum state distance for such a gas well is 660' from a quarter section line. The proposed well is 320' further east than is standard. Thus, it is a nonstandard location. The NSL is due to topography. It is 340' from the closest lease boundary.

Well Name: Davidson Gas Com G 2 Total Depth: 6,950'
Proposed NSL Producing Zones: Otero Chacra & Basin Dakota

NSL Acreage Dedication: 160 ac. (SE4 to Chacra) & 320 ac. (E2 to Dakota)

Location: 1775' FSL & 340' FEL Sec. 21, T. 28 N., R. 10 W.,

San Juan County, NM on Federal lease NMSF-077383A

Approximate Location: ≈8 air miles southeast of Bloomfield, NM

Applicant Name: XTO Energy Inc. (505) 324-1090

Applicant's Address: 2700 Farmington Blvd, Bldg. K-1, Farmington, NM 87401

<u>Submittal Information:</u> Application for a nonstandard location will be filed with the NM Oil Conservation Division. If they determine the application complies with the applicable regulations, then it will be approved. The New Mexico Oil Conservation Division address is 1220 South St. Francis Dr. Santa

ber is (505) 476-3440.

uestions.

U.S. Postal Service TM
CERTIFIED MAIL TM RECEIPT
(Domestic Mail Only; No Insurance Coverage Provided)

For delivery information visit our website at www.usps.coms

Postage
Certified Fee
(Endorsement Required)
Riestricted Delivery Fee
(Indorsement Required)
Total Postage & Fees

Sent To
Sireet, Apt. No.; 120-22-23-46

Sireet, Apt. No.; 120-22-23-46

Sincerely,

Brian Wood

EXHIBIT &

,003 0500 0002 3975 641.0

or PO Box No. City, State, ZIP



Leach Duff Family Trust 4025 Altamonte NE Albuquerque, NM 87110

As required by New Mexico Oil Conservation Division Rules, I am notifying you of the following nonstandard location (NSL) for a well. This letter is a notice only. No action is needed unless you have questions or objections.

XTO Energy Inc. is applying to drill its Davidson Gas Com G 2 gas well. The minimum state distance for such a gas well is 660' from a quarter section line. The proposed well is 320' further east than is standard. Thus, it is a nonstandard location. The NSL is due to topography. It is 340' from the closest lease boundary.

Well Name: Davidson Gas Com G 2 Total Depth: 6,950' Proposed NSL Producing Zones: Otero Chacra & Basin Dakota

NSL Acreage Dedication: 160 ac. (SE4 to Chacra) & 320 ac. (E2 to Dakota)

Location: 1775' FSL & 340' FEL Sec. 21, T. 28 N., R. 10 W.,

San Juan County, NM on Federal lease NMSF-077383A

Approximate Location: ≈8 air miles southeast of Bloomfield, NM

Applicant Name: XTO Energy Inc. (505) 324-1090

Applicant's Address: 2700 Farmington Blvd, Bldg. K-1, Farmington, NM 87401

Submittal Information: Application for a nonstandard location will be filed with the NM Oil Conservation Division. If they determine the application complies with the applicable regulations, then it will be approved. The New Mexico Oil Conservation Division address is 1220 South St. Francis Dr. Santa per is (505) 476-3440.

U.S. Postal Service m CERTIFIED MAIL, RECEIPT 637 (Domestic Mail Only; No Insurance Coverage Provided) For delivery information visit our website at ww Ŋ Postage Certified Fee Return Reciept Fee (Endorsement Required) Postmark DEC_21 2004 Restricted Delivery Fee (Endorsement Required) or PO Box No

397

0.500

M

jestions.

Sincerely,

Brian Wood



December 20, 2004

T E Duff Trust 3901 Douglas Midland, TX 79703

As required by New Mexico Oil Conservation Division Rules, I am notifying you of the following nonstandard location (NSL) for a well. This letter is a notice only. No action is needed unless you have questions or objections.

XTO Energy Inc. is applying to drill its Davidson Gas Com G 2 gas well. The minimum state distance for such a gas well is 660' from a guarter section line. The proposed well is 320' further east than is standard. Thus, it is a nonstandard location. The NSL is due to topography. It is 340' from the closest lease boundary.

Well Name: Davidson Gas Com G 2

Total Depth: 6,950'

Proposed NSL Producing Zones: Otero Chacra & Basin Dakota

NSL Acreage Dedication: 160 ac. (SE4 to Chacra) & 320 ac. (E2 to Dakota)

Location: 1775' FSL & 340' FEL Sec. 21, T. 28 N., R. 10 W.,

San Juan County, NM on Federal lease NMSF-077383A

Approximate Location: ≈8 air miles southeast of Bloomfield, NM

Applicant Name: XTO Energy Inc. (505) 324-1090

DEC 21 2004

See Reverse for Instructions

Applicant's Address: 2700 Farmington Blvd, Bldg, K-1, Farmington, NM 87401

Submittal Information: Application for a nonstandard location will be filed with the NM Oil Conservation Division. If they determine the application complies with the applicable regulations, then it will be approved. The New

U.S. Postal Service convation Division address is 1220 South St. Francis Dr. Santa CERTIFIED MAIL, RECEIPT er is (505) 476-3440. estic Mail Only; No Insurance Coverage Provided)

estions.

Sincerely.

Brian Wood

EXHIBIT J

380 ப 397 0005 0.500 Restricted Delivery Fee (Endorsement Required) m 700

Postage

Certified Fee

Return Reciept Fee (Endorsement Required)



December 20, 2004

Energen Resources Corp. 605 Rich. Arrington Blvd. Birmingham, AL 35203-2707

As required by New Mexico Oil Conservation Division Rules, I am notifying you of the following nonstandard location (NSL) for a well. This letter is a notice only. No action is needed unless you have questions or objections.

XTO Energy Inc. is applying to drill its Davidson Gas Com G 2 gas well. The minimum state distance for such a gas well is 660' from a quarter section line. The proposed well is 320' further east than is standard. Thus, it is a nonstandard location. The NSL is due to topography. It is 340' from the closest lease boundary.

Well Name: Davidson Gas Com G 2 Total Depth: 6,950' Proposed NSL Producing Zones: Otero Chacra & Basin Dakota

NSL Acreage Dedication: 160 ac. (SE4 to Chacra) & 320 ac. (E2 to Dakota)

Location: 1775' FSL & 340' FEL Sec. 21, T. 28 N., R. 10 W.,

San Juan County, NM on Federal lease NMSF-077383A

Approximate Location: ≈8 air miles southeast of Bloomfield, NM

Applicant Name: XTO Energy Inc. (505) 324-1090

See Reverse for Instructions

Applicant's Address: 2700 Farmington Blvd, Bldg, K-1, Farmington, NM 87401

Submittal Information: Application for a nonstandard location will be filed with the NM Oil Conservation Division. If they determine the application complies with the applicable regulations, then it will be approved. The New Mexico Oil Conservation Division address is 1220 South St. Francis Dr. Santa

per is (505) 476-3440.

estions.

U.S. Postal ServiceTM CERTIFIED MAIL RECEIPT (Domestic Mail Only; No Insurance Coverage Provided) Postage Certified Fee Return Reciept Fee (Endorsement Required) DEC 21 77704 Restricted Delivery Fee 88268 Street Ant No

39.

397

8

0.50

m

Sincerely,

Brian Wood



December 20, 2004

Greystone Energy Inc. 9155 E. Nichols Ave., #350 Englewood, CO 80112

As required by New Mexico Oil Conservation Division Rules, I am notifying you of the following nonstandard location (NSL) for a well. This letter is a notice only. No action is needed unless you have guestions or objections.

XTO Energy Inc. is applying to drill its Davidson Gas Com G 2 gas well. The minimum state distance for such a gas well is 660' from a quarter section line. The proposed well is 320' further east than is standard. Thus, it is a nonstandard location. The NSL is due to topography. It is 340' from the closest lease boundary.

Well Name: Davidson Gas Com G 2

Total Depth: 6,950'

Proposed NSL Producing Zones: Otero Chacra & Basin Dakota

NSL Acreage Dedication: 160 ac. (SE4 to Chacra) & 320 ac. (E2 to Dakota)

Location: 1775' FSL & 340' FEL Sec. 21, T. 28 N., R. 10 W.,

San Juan County, NM on Federal lease NMSF-077383A

Approximate Location: ≈8 air miles southeast of Bloomfield, NM

Applicant_Name: XTO Energy Inc.

(505) 324-1090

Applicant's Address: 2700 Farmington Blvd, Bldg. K-1, Farmington, NM 87401

Submittal Information: Application for a nonstandard location will be filed with the NM Oil Conservation Division. If they determine the application complies with the applicable regulations, then it will be approved. The New Mexico Oil Conservation Division address is 1220 South St. Francis Dr. Santa

er is (505) 476-3440.

estions.

U.S. Postal Service CERTIFIED MAIL, RECEIPT nestic Mail Only; No Insurance Coverage Provided) Postage Certified Fee Postmark Return Reciept Fee forsement Required) Restricted Delivery Fee (Endorsement Required) DEC 21 2004 Street, Apt. No.: or PO Box No. ndewood

Sincerely,

Brian Wood

EXHIBIT J



December 20, 2004

Koch Exploration Co. LLC 20 East Greenway Plaza Houston, TX 77046-2002

As required by New Mexico Oil Conservation Division Rules, I am notifying you of the following nonstandard location (NSL) for a well. This letter is a notice only. No action is needed unless you have questions or objections.

XTO Energy Inc. is applying to drill its Davidson Gas Com G 2 gas well. The minimum state distance for such a gas well is 660' from a quarter section line. The proposed well is 320' further east than is standard. Thus, it is a nonstandard location. The NSL is due to topography. It is 340' from the closest lease boundary.

Well Name: Davidson Gas Com G 2 Total Depth: 6,950' Proposed NSL Producing Zones: Otero Chacra & Basin Dakota

NSL Acreage Dedication: 160 ac. (SE4 to Chacra) & 320 ac. (E2 to Dakota)

Location: 1775' FSL & 340' FEL Sec. 21, T. 28 N., R. 10 W.,

San Juan County, NM on Federal lease NMSF-077383A

Approximate Location: ≈8 air miles southeast of Bloomfield, NM

Applicant Name: XTO Energy Inc. (505) 324-1090

Applicant's Address: 2700 Farmington Blvd, Bldg. K-1, Farmington, NM 87401

Submittal Information: Application for a nonstandard location will be filed with the NM Oil Conservation Division. If they determine the application complies with the applicable regulations, then it will be approved. The New Mexico Oil Conservation Division address is 1220 South St. Francis Dr. Santa

ber is (505) 476-3440.

U.S. Postal Service™ CERTIFIED MAIL. RECEIPT (Domestic Mail Only; No Insurance Coverage Provided)

6447

S

397

0000

0200

700

jestions.

Postage Certified Fee DEC 2 InegU04 Return Reciept Fee lorsement Required) Restricted Delivery Fee (Endorsement Required) or PO Box

Sincerely,

Brian Wood



NM State Land Office P. O. Box 1148 Santa Fe, NM 87504-1148

As required by New Mexico Oil Conservation Division Rules, I am notifying you of the following nonstandard location (NSL) for a well. This letter is a notice only. No action is needed unless you have questions or objections.

XTO Energy Inc. is applying to drill its Davidson Gas Com G 2 gas well. The minimum state distance for such a gas well is 660' from a quarter section line. The proposed well is 320' further east than is standard. Thus, it is a nonstandard location. The NSL is due to topography. It is 340' from the closest lease boundary.

Well Name: Davidson Gas Com G 2 Total Depth: 6,950'
Proposed NSL Producing Zones: Otero Chacra & Basin Dakota

NSL Acreage Dedication: 160 ac. (SE4 to Chacra) & 320 ac. (E2 to Dakota)

Location: 1775' FSL & 340' FEL Sec. 21, T. 28 N., R. 10 W.,

San Juan County, NM on Federal lease NMSF-077383A

Approximate Location: ≈8 air miles southeast of Bloomfield, NM

Applicant Name: XTO Energy Inc. (505) 324-1090

Applicant's Address: 2700 Farmington Blvd, Bldg. K-1, Farmington, NM 87401

<u>Submittal Information:</u> Application for a nonstandard location will be filed with the NM Oil Conservation Division. If they determine the application complies with the applicable regulations, then it will be approved. The New Mexico Oil Conservation Division address is 1220 South St. Francis Dr. Santa

er is (505) 476-3440.

U.S. Postal Service Mail Control Mail Contro

S

397

0002

500

estions.

Sincerely,

Brian Wood

EXHIBIT &



37 Verano Loop, Santa Fe, New Mexico 87508

December 20, 2004

Orion Production LLC 2603 Augusta, #1050 Houston, TX 77057

As required by New Mexico Oil Conservation Division Rules, I am notifying you of the following nonstandard location (NSL) for a well. This letter is a notice only. No action is needed unless you have questions or objections.

XTO Energy Inc. is applying to drill its Davidson Gas Com G 2 gas well. The minimum state distance for such a gas well is 660' from a quarter section line. The proposed well is 320' further east than is standard. Thus, it is a nonstandard location. The NSL is due to topography. It is 340' from the closest lease boundary.

Well Name: Davidson Gas Com G 2 Total Depth: 6,950' Proposed NSL Producing Zones: Otero Chacra & Basin Dakota

NSL Acreage Dedication: 160 ac. (SE4 to Chacra) & 320 ac. (E2 to Dakota)

Location: 1775' FSL & 340' FEL Sec. 21, T. 28 N., R. 10 W.,

San Juan County, NM on Federal lease NMSF-077383A

Approximate Location: ≈8 air miles southeast of Bloomfield, NM


Applicant Name: XTO Energy Inc. (505) 324-1090

Applicant's Address: 2700 Farmington Blvd, Bldg. K-1, Farmington, NM 87401

Submittal Information: Application for a nonstandard location will be filed with the NM Oil Conservation Division. If they determine the application complies with the applicable regulations, then it will be approved. The New Mexico Oil Conservation Division address is 1220 South St. Francis Dr. Santa

er is (505) 476-3440.

estions.



S

000

0200

Sincerely.

Brian Wood

EXHIBAY J



Ovation Energy LP 8713 Airport Freeway, #125 N. Richard Hills, TX 76180

As required by New Mexico Oil Conservation Division Rules, I am notifying you of the following nonstandard location (NSL) for a well. This letter is a notice only. No action is needed unless you have questions or objections.

XTO Energy Inc. is applying to drill its Davidson Gas Com G 2 gas well. The minimum state distance for such a gas well is 660' from a quarter section line. The proposed well is 320' further east than is standard. Thus, it is a nonstandard location. The NSL is due to topography. It is 340' from the closest lease boundary.

Well Name: Davidson Gas Com G 2 Total Depth: 6,950'
Proposed NSL Producing Zones: Otero Chacra & Basin Dakota

NSL Acreage Dedication: 160 ac. (SE4 to Chacra) & 320 ac. (E2 to Dakota)

Location: 1775' FSL & 340' FEL Sec. 21, T. 28 N., R. 10 W.,

San Juan County, NM on Federal lease NMSF-077383A

Approximate Location: ≈8 air miles southeast of Bloomfield, NM

Applicant Name: XTO Energy Inc. (505) 324-1090

Applicant's Address: 2700 Farmington Blvd, Bldg. K-1, Farmington, NM 87401

<u>Submittal Information:</u> Application for a nonstandard location will be filed with the NM Oil Conservation Division. If they determine the application complies with the applicable regulations, then it will be approved. The New Mexico Oil Conservation Division address is 1220 South St. Francis Dr. Santa

er is (505) 476-3440.

estions.

U.S. Postal ServiceTM
CERTIFIED MAILTM RECEIPT
(Domestic Mall Only; No Insurance Coverage Provided)

For delivery Information visit our website at www.usps.coms

Postage
Certified Fee
(Endorsement Required)
Restricted Delivery Fee
(Endorsement Required)
Total Postage & Fees

Sent To
Street, Apt. No.;
or PO Box No.

On. Setter 7/D.4.

Sincerely,

Brian Wood

EXHIBIT J

00<u>3 050</u>0 0002 3975 6342



Peak Production Co.
Thompson Engr. & Production Corp.
7415 East Main
Farmington, NM 87402

As required by New Mexico Oil Conservation Division Rules, I am notifying you of the following nonstandard location (NSL) for a well. This letter is a notice only. No action is needed unless you have questions or objections.

XTO Energy Inc. is applying to drill its Davidson Gas Com G 2 gas well. The minimum state distance for such a gas well is 660' from a quarter section line. The proposed well is 320' further east than is standard. Thus, it is a nonstandard location. The NSL is due to topography. It is 340' from the closest lease boundary.

Well Name: Davidson Gas Com G 2 <u>Total Depth</u>: 6,950' <u>Proposed NSL Producing Zones:</u> Otero Chacra & Basin Dakota

NSL Acreage Dedication: 160 ac. (SE4 to Chacra) & 320 ac. (E2 to Dakota)

Location: 1775' FSL & 340' FEL Sec. 21, T. 28 N., R. 10 W.,

San Juan County, NM on Federal lease NMSF-077383A

Approximate Location: ≈8 air miles southeast of Bloomfield, NM

Applicant Name: XTO Energy Inc. (505) 324-1090

Applicant's Address: 2700 Farmington Blvd, Bldg. K-1, Farmington, NM 87401

<u>Submittal Information:</u> Application for a nonstandard location will be filed with the NM Oil Conservation Division. If they determine the application complies with the applicable regulations, then it will be approved. The New

address is 1220 South St. Francis Dr. Santa

per is (505) 476-3440.

estions.

U.S. Postal Service TM
CERTIFIED MAILTM RECEIPT
(Domestic Mail Only; No Insurance Coverage Provided)
For delivery Information visit our website at www.usps.coms

Postage
Postage
Return Reciept Fee (Endorsement Required)
Restricted Delivery Fee (Endorsement Required)
Total Postage & Fees

Sent To

Sireet, Apt. No.; or PO Box No.
City, State, 2IP+4

See Bayers for Instructions

Sincerely,

Brian Wood

EXHIBIT J



Pioneer Natural Resources Inc. P. O. Box 3178 Midland, TX 79702-3178

As required by New Mexico Oil Conservation Division Rules, I am notifying you of the following nonstandard location (NSL) for a well. This letter is a notice only. No action is needed unless you have questions or objections.

XTO Energy Inc. is applying to drill its Davidson Gas Com G 2 gas well. The minimum state distance for such a gas well is 660' from a quarter section line. The proposed well is 320' further east than is standard. Thus, it is a nonstandard location. The NSL is due to topography. It is 340' from the closest lease boundary.

Well Name: Davidson Gas Com G 2 Total Depth: 6,950'
Proposed NSL Producing Zones: Otero Chacra & Basin Dakota

NSL Acreage Dedication: 160 ac. (SE4 to Chacra) & 320 ac. (E2 to Dakota)

Location: 1775' FSL & 340' FEL Sec. 21, T. 28 N., R. 10 W.,

San Juan County, NM on Federal lease NMSF-077383A

Approximate Location: ≈8 air miles southeast of Bloomfield, NM

Applicant Name: XTO Energy Inc. (505) 324-1090

Applicant's Address: 2700 Farmington Blvd, Bldg. K-1, Farmington, NM 87401

<u>Submittal Information:</u> Application for a nonstandard location will be filed with the NM Oil Conservation Division. If they determine the application complies with the applicable regulations, then it will be approved. The New <u>Mexico Oil Conservation Division address</u> is 1220 South St. Francis Dr. Santa

per is (505) 476-3440.

iestions.

U.S. Postal Service™ CERTIFIED MAIL, RECEIPT (Domestic Mail Only; No Insurance Coverage Provided) П 8721 Postage 7000 Certified Fee Return Reciept Fee (Endorsement Required) DEC 21 2004 Restricted Delivery Fee (Endorsement Required) Total Postage & Fees n 48/2687 Street, Apt. No.; or PO Box No. City, State, ZIP+4

Sincerely,

Brian Wood

EXTINIT J



37 Verano Loop, Santa Le, New Mexico 87508

December 20, 2004

Ouestar Expl. & Prod. Co. 1050 17th St., #500 Denver, CO 80265

As required by New Mexico Oil Conservation Division Rules, I am notifying you of the following nonstandard location (NSL) for a well. This letter is a notice only. No action is needed unless you have questions or objections.

XTO Energy Inc. is applying to drill its Davidson Gas Com G 2 gas well. The minimum state distance for such a gas well is 660' from a quarter section line. The proposed well is 320' further east than is standard. Thus, it is a nonstandard location. The NSL is due to topography. It is 340' from the closest lease boundary.

Well Name: Davidson Gas Com G 2

Total Depth: 6,950'

Proposed NSL Producing Zones: Otero Chacra & Basin Dakota

NSL Acreage Dedication: 160 ac. (SE4 to Chacra) & 320 ac. (E2 to Dakota)

Location: 1775' FSL & 340' FEL Sec. 21, T. 28 N., R. 10 W.,

San Juan County, NM on Federal lease NMSF-077383A

Approximate Location: ≈8 air miles southeast of Bloomfield, NM

Applicant Name: XTO Energy Inc. (505) 324-1090

Applicant's Address: 2700 Farmington Blvd, Bldg. K-1, Farmington, NM 87401

Submittal Information: Application for a nonstandard location will be filed with the NM Oil Conservation Division. If they determine the application complies with the applicable regulations, then it will be approved. The New Mexico Oil Conservation Division address is 1220 South St. Francis Dr. Santa

ber is (505) 476-3440.

U.S. Postal Service™ HED MAIL RECEIPT Mail Only; No Insurance Coverage Provided)

m

jestions.

8721 Postage 2000 Certified Fee Return Reciept Fee (Endorsement Required) ဌ Restricted Delivery Fee (Endorsement Required) DEC-21 2004 <u>т</u> ru Street, Apt. No.;

Sincerely,

Brian Wood





Redwolf Production Inc. P. O. Box 5382 Farmington, NM 87499-5382

As required by New Mexico Oil Conservation Division Rules, I am notifying you of the following nonstandard location (NSL) for a well. This letter is a notice only. No action is needed unless you have questions or objections.

XTO Energy Inc. is applying to drill its Davidson Gas Com G 2 gas well. The minimum state distance for such a gas well is 660' from a quarter section line. The proposed well is 320' further east than is standard. Thus, it is a nonstandard location. The NSL is due to topography. It is 340' from the closest lease boundary.

Well Name: Davidson Gas Com G 2 <u>Total Depth</u>: 6,950' <u>Proposed NSL Producing Zones:</u> Otero Chacra & Basin Dakota

NSL Acreage Dedication: 160 ac. (SE4 to Chacra) & 320 ac. (E2 to Dakota)

Location: 1775' FSL & 340' FEL Sec. 21, T. 28 N., R. 10 W.,

San Juan County, NM on Federal lease NMSF-077383A

Approximate Location: ≈8 air miles southeast of Bloomfield, NM

Applicant Name: XTO Energy Inc. (505) 324-1090

Applicant's Address: 2700 Farmington Blvd, Bldg. K-1, Farmington, NM 87401

<u>Submittal Information:</u> Application for a nonstandard location will be filed with the NM Oil Conservation Division. If they determine the application complies with the applicable regulations, then it will be approved. The New <u>Mexico Oil Conservation Division address</u> is 1220 South St. Francis Dr. Santa

er is (505) 476-3440.

U.S. Postal Service TM
CERTIFIED MAIL TM RECEIPT
(Domestic Mail Only; No Insurance Coverage Provided)

stions.

For delivery information visit our website at www.usps.coms

Postage \$ Postage \$ Postmark

Certified Fee (Endorsement Required)

Restricted Delivery Fee (Endorsement Required)

Total Postage & Fees \$ Postmark

Sent To RedW: 14 Postage & Fees

Sincerely,

Brian Wood

Exhipi 1



Rio Arriba Investment LLC Co. 82 East Devonshire St. Boston, MA 02109

As required by New Mexico Oil Conservation Division Rules, I am notifying you of the following nonstandard location (NSL) for a well. This letter is a notice only. No action is needed unless you have questions or objections.

XTO Energy Inc. is applying to drill its Davidson Gas Com G 2 gas well. The minimum state distance for such a gas well is 660' from a quarter section line. The proposed well is 320' further east than is standard. Thus, it is a nonstandard location. The NSL is due to topography. It is 340' from the closest lease boundary.

<u>Well Name:</u> Davidson Gas Com G 2 <u>Total Depth</u>: 6,950' Proposed NSL Producing Zones: Otero Chacra & Basin Dakota

NSL Acreage Dedication: 160 ac. (SE4 to Chacra) & 320 ac. (E2 to Dakota)

Location: 1775' FSL & 340' FEL Sec. 21, T. 28 N., R. 10 W.,

San Juan County, NM on Federal lease NMSF-077383A

Approximate Location: ≈8 air miles southeast of Bloomfield, NM

Applicant Name: XTO Energy Inc. (505) 324-1090

Applicant's Address: 2700 Farmington Blvd, Bldg. K-1, Farmington, NM 87401

<u>Submittal Information:</u> Application for a nonstandard location will be filed with the NM Oil Conservation Division. If they determine the application complies with the applicable regulations, then it will be approved. The New Mexico Oil Conservation Division address is 1220 South St. Francis Dr. Santa

er is (505) 476-3440.

er is (505) 476-344

estions.

U.S. Postal Service Mail Control Receipt

(CERTIFIED MAIL Mail Receipt
(Domestic Mail Only; No Insurance Coverage Provided)

For delivery Information visit our website at www.usps.com

Postage

Return Recipt Fee (Endorsement Required)

Restricted Delivery Fee (Endorsement Required)

Total Postage & Fees

Sent To

Sireel, Apt. No.; or PO Box No.

City, State, 2iP+4

Devous Line

Postmark

DEC 2 1 2004

Restricted Delivery Fee (Endorsement Required)

Total Postage & Fees

Streel, Apt. No.; or PO Box No.

City, State, 2iP+4

Devous Line

Postmark

DEC 2 1 2004

See Reverse for Instructions.

Sincerely,

Brian Wood





Thelma Simmons Estate P. O. Box 1469 Farmington, NM 87499

As required by New Mexico Oil Conservation Division Rules, I am notifying you of the following nonstandard location (NSL) for a well. This letter is a notice only. No action is needed unless you have questions or objections.

XTO Energy Inc. is applying to drill its Davidson Gas Com G 2 gas well. The minimum state distance for such a gas well is 660' from a quarter section line. The proposed well is 320' further east than is standard. Thus, it is a nonstandard location. The NSL is due to topography. It is 340' from the closest lease boundary.

<u>Well Name:</u> Davidson Gas Com G 2 <u>Total Depth</u>: 6,950' <u>Proposed NSL Producing Zones:</u> Otero Chacra & Basin Dakota

NSL Acreage Dedication: 160 ac. (SE4 to Chacra) & 320 ac. (E2 to Dakota)

Location: 1775' FSL & 340' FEL Sec. 21, T. 28 N., R. 10 W.,

San Juan County, NM on Federal lease NMSF-077383A

Approximate Location: ≈8 air miles southeast of Bloomfield, NM

Applicant Name: XTO Energy Inc. (505) 324-1090

Applicant's Address: 2700 Farmington Blvd, Bldg. K-1, Farmington, NM 87401

<u>Submittal Information:</u> Application for a nonstandard location will be filed with the NM Oil Conservation Division. If they determine the application complies with the applicable regulations, then it will be approved. The New Mexico Oil Conservation Division address is 1220 South St. Francis Dr. Santa

per is (505) 476-3440.

U.S. Postal Service_{TM}

CERTIFIED MAIL_{TM} RECEIPT

(Domestic Mail Only; No Insurance Coverage Provided)

For delivery information visit our website at www.usns.com-

iestions.

Comestic Mail Only; No Insurance Coverage Provided)

For delivery information visit our website at www.usps.coms

Postage \$

Certified Fee Return Reciept Fee (Endorsement Required)

Restricted Delivery Fee (Endorsement Required)

Total Postage & Fees \$

Sent To

Street, Apr. No.; or PO Box No.
City, State, 2IP-4

City, State, 2IP-4

Postmark

Postmark

Postmark

Here

Postmark

Postmark

Here

Street, Apr. No.; or PO Box No.
City, State, 2IP-4

City, State, 2IP-4

See Reverse for Instructions

Sincerely,

Brian Wood





Vector Energy Co. 500 North Main, #608 Roswell, NM 88201

As required by New Mexico Oil Conservation Division Rules, I am notifying you of the following nonstandard location (NSL) for a well. This letter is a notice only. No action is needed unless you have questions or objections.

XTO Energy Inc. is applying to drill its Davidson Gas Com G 2 gas well. The minimum state distance for such a gas well is 660' from a quarter section line. The proposed well is 320' further east than is standard. Thus, it is a nonstandard location. The NSL is due to topography. It is 340' from the closest lease boundary.

Well Name: Davidson Gas Com G 2 Total Depth: 6,950'
Proposed NSL Producing Zones: Otero Chacra & Basin Dakota

NSL Acreage Dedication: 160 ac. (SE4 to Chacra) & 320 ac. (E2 to Dakota)

Location: 1775' FSL & 340' FEL Sec. 21, T. 28 N., R. 10 W.,

San Juan County, NM on Federal lease NMSF-077383A

Approximate Location: ≈8 air miles southeast of Bloomfield, NM

Applicant Name: XTO Energy Inc. (505) 324-1090

Applicant's Address: 2700 Farmington Blvd, Bldg. K-1, Farmington, NM 87401

<u>Submittal Information:</u> Application for a nonstandard location will be filed with the NM Oil Conservation Division. If they determine the application complies with the applicable regulations, then it will be approved. The New Mexico Oil Conservation Division address is 1220 South St. Francis Dr. Santa stal Service.



estions.

Sincerely,

Brian Wood

EXHIBIT J

