	Revised March 23, 2017				
	NSL PLEL 1718457695				
NEW MEXICO OIL CONS - Geological & Engine 1220 South St. Francis Drive, S	ering Bureau –				
ADMINISTRATIVE APPLIC					
THIS CHECKLIST IS MANDATORY FOR ALL ADMINISTRATIVE A REGULATIONS WHICH REQUIRE PROCESSING					
Applicant: COG Operating LLC	OGRID Number: 229137				
Well Name: Branex-COG Federal Com #17H Pool: Maljamar; Yeso, West	API: <u>30-025-43743</u> Pool Code: <u>44500</u>				
SUBMIT ACCURATE AND COMPLETE INFORMATION R	EQUIRED TO PROCESS THE TYPE OF APPLICATION				
 1) TYPE OF APPLICATION: Check those which apply f A. Location – Spacing Unit – Simultaneous Dedic NSL NSP(PROJECT AREA) B. Check one only for [1] or [1] [1] Commingling – Storage – Measurement DHC CTB PLC PC [1] Injection – Disposal – Pressure Increase – WFX PMX SWD IPI 	OLS OLM				
 2) NOTIFICATION REQUIRED TO: Check those which a A. Offset operators or lease holders B. Royalty, overriding royalty owners, revenu C. Application requires published notice D. Notification and/or concurrent approval b E. Notification and/or concurrent approval b F. Surface owner G. For all of the above, proof of notification of H. No notice required 	FOR OCD ONLY apply. Notice Complete e owners Application by SLO Content by BLM Complete				
 CERTIFICATION: I hereby certify that the informatic administrative approval is accurate and complete understand that no action will be taken on this ap notifications are submitted to the Division. 	e to the best of my knowledge. I also				

Note: Statement must be completed by an individual with managerial and/or supervisory capacity.

Robyn	Russell

Print or Type Name



06/28/2017 Date

(432) 685-4385

Phone Number

Rrussell@concho.com e-mail Address



June 28, 2017

New Mexico Oil Conservation Division 1220 S. St. Francis Drive Santa Fe, NM 87505

RE: Branex-COG Federal Com #17H NSL

To Whom It May Concern,

COG Operating LLC respectfully requests approval of a non-standard project area for the following wells:

Branex-COG Federal Com #17H – API #3002543743 SHL: 990 FSL 25 FEL, UL P, Sec 8, T17S, R32E BHL: 989 FSL 989 FWL, UL M, Sec 10, T17S, R32E TVD: 5750'

The granting of this NSL will optimize the completed lateral length of this wellbore, reducing waste while protecting correlative rights, and improving well economics and increasing revenue to the State of New Mexico and the Federal Government.

COG Operating LLC is the Operator in Sections 9 & 10, T17S, R32E. Legacy Reserves Operating LP, as a non-operating working interest owner of the leasehold in Section 10, has been sent notification via certified mail. Copies of said mail have been attached to this application.

Ρ

F

Please contact me should you have any questions.

Sincerely,

Robyn Russell Regulatory Analyst COG Operating, LLC (432) 685-4385 Rrussell@concho.com District I 1625 N. French Dr., Hobbs, NM 88240 Phone: (575) 393-6161 Fax: (575) 393-0720 District II 811 S. First St., Artesia, NM 88210 Phone: (575) 748-1283 Fax: (575) 748-9720 District III 1000 Rio Brazos Road, Aztec, NM 87410 Phone: (505) 334-6178 Fax: (505) 334-6170 District IV 1220 S. St. Francis Dr., Santa Fe, NM 87505 Phone: (505) 476-3460 Fax: (505) 476-3462

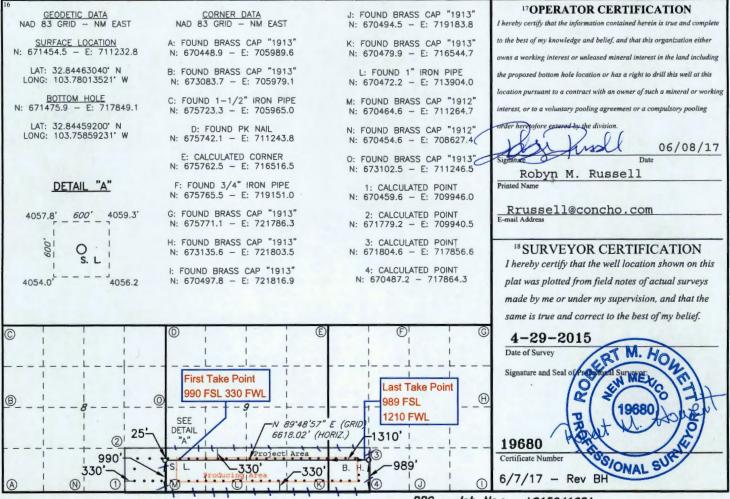
State of New Mexico Energy, Minerals & Natural Resources Department OIL CONSERVATION DIVISION 1220 South St. Francis Dr. Santa Fe, NM 87505

Form C-102 Revised August 1, 2011 Submit one copy to appropriate District Office

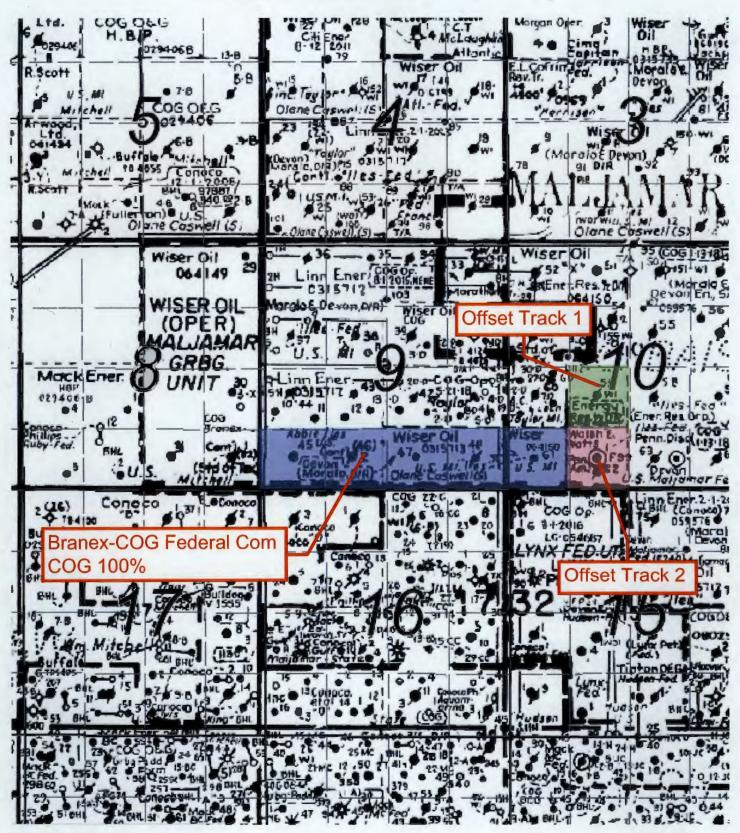
AMENDED REPORT

¹ API Number		2 Pool Code		³ Pool Name						
30-025-43743		44500		Maljamar; Yeso, West						
⁴ Property Co 39744	de			BRAN	⁵ Property Name IEX-COG FEDERAL COM				⁶ Well Number 17H	
70GRID 1 22913		⁸ Operator Name COG OPERATING, LLC						⁹ Elevation 4055		
		1.			¹⁰ Surface I	Location				
UL or lot no.	Section	Township	Range	Lot Idn	Feet from the	North/South line	Feet From the	East/West	line Co	ounty
Р	8	175	32E		990	SOUTH	25	EAST	r Li	EA
			11 H	Bottom H	ole Location	If Different Fro	om Surface			
UL or lot no.	Section	Township	Range	Lot Idn	Feet from the	North/South line	Feet from the	East/West	line Co	ounty
М	10	175	32E		989	SOUTH	1310	WEST	r Li	EA
² Dedicated Acre 200	3 13 Joint	or Infill 14	Consolidation	Code 15 C	Order No.					

No allowable will be assigned to this completion until all interest have been consolidated or a non-standard unit has been approved by the division.



RRC - Job No .: LS1504168A



Branex-COG Federal Com #17H Lease Map



Memorandum

- To: Leonard Lowe Engineering Bureau New Mexico Oil Conservation Division
- From: Bryan Montgomery Reservoir Engineering Supervisor, NM Shelf Team COG Operating LLC

Date: June 8, 2017

Subject: Branex-COG Federal Com #17H NSL Engineer Statement

COG Operating LLC (COG) is requesting a non-standard location exception (NSL) for this horizontal well to be able to access and drain Yeso reserves that would otherwise be left in the reservoir, thereby preventing waste of an economic resource. The Yeso is a very low permeability reservoir that does not sufficiently drain a great distance from wellbores and their hydraulic fractures. In addition, it would not be economical to try to access these reserves with a vertical well.

Branex-COG Federal Com #17H Application for Non-Standard Location Notification List

TractDate SentNotification Sent to:Receipt No.Tract 1Legacy Reserves Operating L.P., 303 W. Wall St., Ste. 1400, Midland, TX 7970191-7199-9991-7035-3278-4843Tract 2Occidental Permian Limited Partnership, 5 East Greenway Plaza, Suite 110, Houston,
TX 7704691-7199-9991-7035-3278-4850



Sent Certified Mail Receipt #: 91-7199-9991-7035-3278-4843

F

Ρ

June 8, 2017

Legacy Reserves Operating L.P. 303 W. Wall St., Ste. 1400 Midland, TX 79701

RE: Designation of a Non-Standard Location by COG Operating LLC Lea County, New Mexico

To Whom It May Concern.

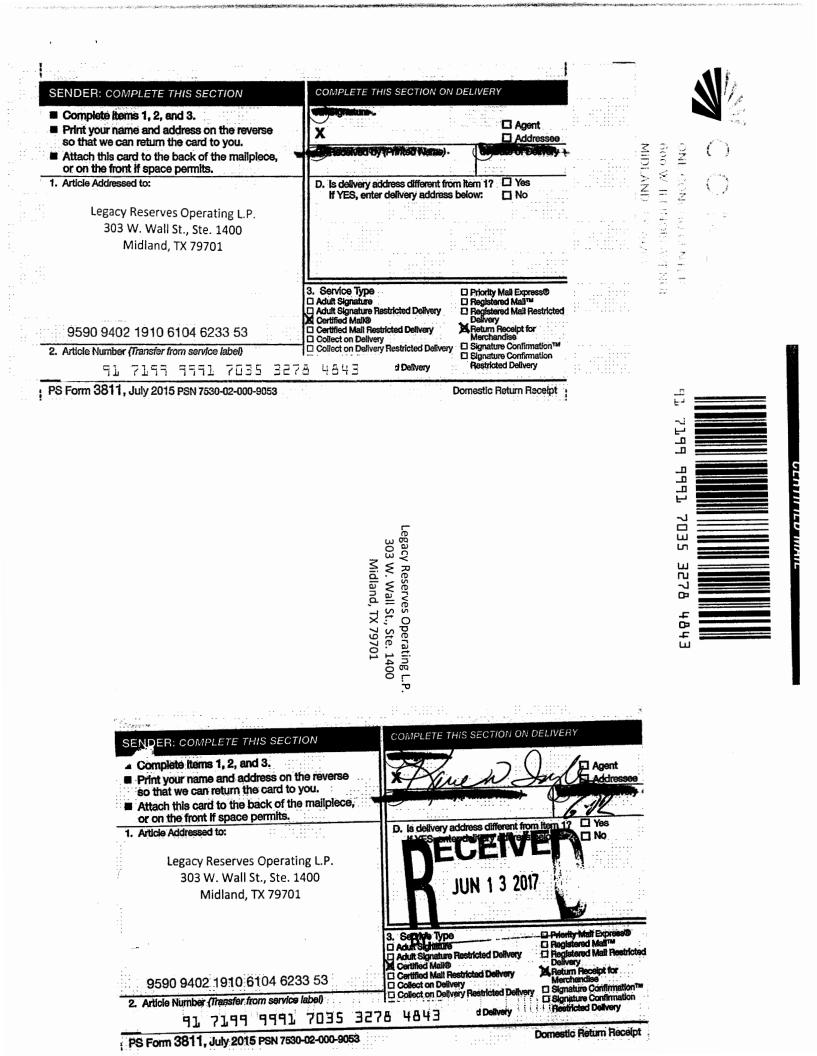
This letter is to advise you that COG Operating LLC has filed the enclosed Well Dedication and Acreage Plat (C-102) with the New Mexico Oil Conservation Division seeking to designate a non-standard location in Section 9, T17S, R32E, Lea County, New Mexico.

Should your company have any objection, it must be filed in writing within twenty (20) days from the date of this notice. Non response within the 20 day notice shall constitute an approval/waiver of protest to COG's non-standard location.

Please contact me should you have any questions.

Sincerely,

Robyn Russell Regulatory Analyst COG Operating, LLC (432) 685-4385 Rrussell@concho.com





Sent Certified Mail Receipt #: 91-7199-9991-7035-3278-4850

June 8, 2017

Occidental Permian Limited Partnership 5 East Greenway Plaza, Suite 110 Houston, TX 77046

RE: Designation of a Non-Standard Location by COG Operating LLC Lea County, New Mexico

To Whom It May Concern,

This letter is to advise you that COG Operating LLC has filed the enclosed Well Dedication and Acreage Plat (C-102) with the New Mexico Oil Conservation Division seeking to designate a non-standard location in Section 9, T17S, R32E, Lea County, New Mexico.

Should your company have any objection, it must be filed in writing within twenty (20) days from the date of this notice. Non response within the 20 day notice shall constitute an approval/waiver of protest to COG's non-standard location.

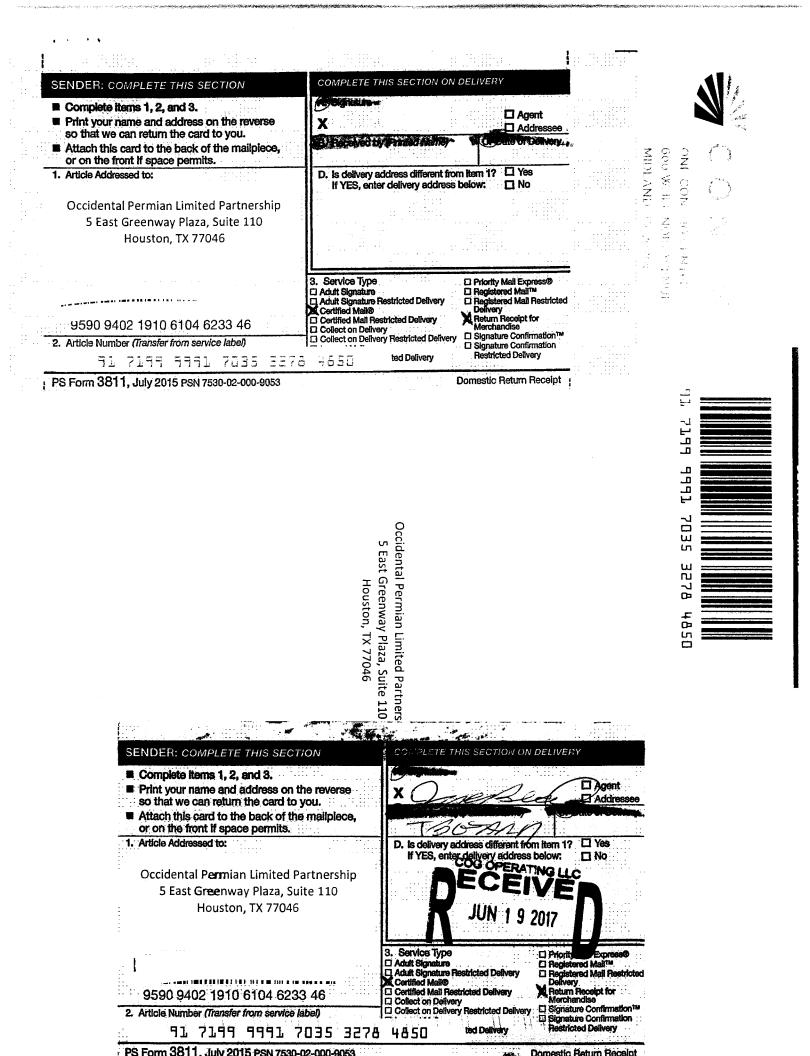
Please contact me should you have any questions.

Sincerely,

Robyn Russell Regulatory Analyst COG Operating, LLC (432) 685-4385 Rrussell@concho.com

P

F



Lowe, Leonard, EMNRD

From:	Robyn Russell <rrussell@concho.com></rrussell@concho.com>
Sent:	Thursday, July 20, 2017 3:56 PM
То:	Lowe, Leonard, EMNRD
Subject:	RE: NSL for Branix-COG Federal Com No17H

Hey Leonard,

I don't know Legacy's interest in the whole of Section 10, but COG is the Operator of the entire West half of Section 10.

K & N are both in lease NMLC-064150 and COG is the Operator of this lease.

Thank you,

Robyn Russell Regulatory Analyst (432) 685-4385

From: Lowe, Leonard, EMNRD [mailto:Leonard.Lowe@state.nm.us] Sent: Thursday, July 20, 2017 4:34 PM To: Robyn Russell Subject: [External] NSL for Branix-COG Federal Com No17H

**** External email. Use caution. **** Robyn Russell,

For the Well Indicated above.

Does Legacy Reserves Operating, LP state itself as a Non-Operating working interest in the entire Section 10?

Are there any Lesee's in units K & N of Section 10?

Further processing of this NSL application is dependent on your reply.

Leonard Lowe

Engineering Bureau Oil Conservation Division Energy Minerals and Natural Resources Department 1220 South St. Frances Santa Fe, New Mexico 87004 Office: 505-476-3492 Cell: 505-930-6717 Fax: 505-476-3462 E-mail: <u>leonard.lowe@state.nm.us</u> Website: <u>http://www.emnrd.state.nm.us/ocd/</u>