RECEIVED: REVIEWER: APP NO: TYPE: LRL 02/28/18 pLEL1806038807 **NSL**

ABOVE THIS TABLE FOR OCD DIVISION USE ONLY



NEW MEXICO OIL CON	ISERVATION DIVISION						
- Geological & Engin							
1220 South St. Francis Drive	, Santa Fe, NM 87505						
ADMINISTRATIVE APPI	LICATION CHECKLIST						
THIS CHECKLIST IS MANDATORY FOR ALL ADMINISTRATIVE	E APPLICATIONS FOR EXCEPTIONS TO DIVISION RULES AND						
REGULATIONS WHICH REQUIRE PROCESSIN	JG AT THE DIVISION LEVEL IN SANTA FE						
Applicant: COG Operating LLC	OGRID Number: 229137						
Well Name: Fascinator Federal Com #602H	API:						
Pool: WC-025 G-09 S243532N; Wolfbone	Pool Code: 98098						
SUBMIT ACCURATE AND COMPLETE INFORMATION REQUIRED TO PROCESS THE TYPE OF APPLICATION INDICATED BELOW							
1) TYPE OF APPLICATION: Check those which apply	NSL - <u>7675</u>						
A. Location – Spacing Unit – Simultaneous Dec	dication						
170L LA FROJECT AREA)	LITASI [PROKATION UNIT]						
B. Check one only for [1] or [1] [1] Commingling – Storage – Measurement DHC DHC DTB PLC PC [11] Injection – Disposal – Pressure Increase WFX PMX SWD DIPI 2) NOTIFICATION REQUIRED TO: Check those which A. Offset operators or lease holders B. Royalty, overriding royalty owners, revered. Application requires published notice D. Notification and/or concurrent approvale. Notification and/or concurrent approvale. Surface owner G. For all of the above, proof of notification H. No notice required	OLS OLM - Enhanced Oil Recovery						
administrative approval is accurate and comple understand that no action will be taken on this contifications are submitted to the Division.	9.099						
Note: Statement must be completed by an indivi	idual with managerial and/or supervisory capacity.						
	2/27/8 Date						
Debora L. Wilbourn	Date						
Print or Type Name	575-748-6958						
	Phone Number						
1. 1.111	THORE HORIDS						
Nebous S. Welleum	dwilboum@concho.com						
Signature	e-mail Address						



January 27, 2018

Oil Conservation Division Attention: Mr. Leonard Lowe 1220 South Saint Francis Drive Santa Fe, New Mexico 87505

Re:

Application for Unorthodox Well Locations

Fascinator Federal Com #602H

SHL: 210' FNL 1480' FWL (Unit C), Sec. 30-T24S-R35E

Proposed FTP: 330' FNL 1450' FWL, Sec. 30-T24S-R35E

BHL: 200' FSL 1450' FWL (Unit N), Sec. 31-T24S-R35E

Proposed LTP: 330' FSL 1450' FWL, Sec. 31-T24S-R35E

Fascinator Federal Com #703H

SHL: 210' FNL 1510' FWL (Unit C), Sec. 30-T24S-R35E

Proposed FTP: 330' FNL 1510' FWL, Sec. 30-T24S-R35E

BHL: 200' FSL 1510' FWL (Unit N), Sec. 31-T24S-R35E

Proposed LTP: 330' FSL 1510' FWL, Sec. 31-T24S-R35E

Fascinator Federal Com #704H

SHL: 210' FNL 980' FWL (Unit D), Sec. 30-T24S-R35E

Proposed FTP: 330' FNL 1130' FWL, Sec. 30-T24S-R35E

BHL: 200' FSL 1130' FWL (Unit M), Sec. 31-T24S-R35E

Proposed LTP: 330' FSL 1130' FWL, Sec. 31-T24S-R35E

Lea County, NM

Dear Mr. Lowe:

Pursuant to Division Rule 19.15.15.13, COG Operating LLC (COG) respectfully requests administrative approval of non-standard wellbore locations for its Fascinator Federal Com #602H, 703H and 704H wells. The producing interval of these wells does not meet the requirement of the producing area being 330' from the outer boundary. Attached are three Form C-102s showing the project/producing area of these wells.

COG is seeking approval of the unorthodox location in order to maximize recovery of reserves. The New Mexico Oil Conservation Division's approval of the unorthodox completed interval for the Fascinator Federal Com #602H, 703H and 704H wells will allow for efficient recovery of reserves, thereby preventing waste and improving well performance. (Please see attached Engineering Statement for more detailed information.)

The affected offset tracts are as follows:

Tract 1 (SE/4SW/4 of Sec. 19): Oxy USA, Inc. & Advance Energy Partners, LLC are operators – undivided interest in Federal lease

Tract 2 (SW/4SW/4 of Sec. 19): Oxy USA, Inc. & Advance Energy Partners, LLC, are operators – undivided interest in Federal lease

Tract 3 (W/2 of Sec. 30 & 31): COG Operating LLC is operator

Tract 4 (NW/4NW/4 of Sec. 6-T25S-R35E): COG Operating LLC is operator

Tract 5 (NE/4NW/4 of Sec. 6-T25S-R35E): COG Operating LLC is operator

Oil Conservation Division January 26, 2018

Page 2

The operators of the offsetting acreage and the working interest owners under COG's acreage have been notified by Certified Mail of the proposed non-standard locations.

The notice letter advises said operators and working interest owners that in the event they have an objection to COG's application, they must file a written letter with the Division within twenty (20) days from the date the Division receives this application. In addition to the notification letters, a Public Notice has been published in the Hobbs News-Sun newspaper.

Thank you for your consideration of this application. Should you have questions or require further information, please contact me at 575-748-6958 or by email at dwilbourn@concho.com.

Sincerely,

Debora L. Wilbourn Regulatory Analyst

Debaia L. Elelbaurn

Enclosure

cc: OCD Hobbs

DISTRICT I
1625 N. French Br., Bobbe, NM 68240
Phane (875) 363-6181 Fam (875) 263-6720
DISTRICT II
811 S. First St., Artesia, NM 68210
Phane (876) 748-1233 Fam (678) 748-9720
DISTRICT III
1000 Rio Braxos Rd., Aztec, NM 87410
Phane (806) 334-8178 Fam (806) 334-8170

1826 S. St. Francis Dr., Santa Fe, NM 67505 Phone (505) 476-8460 Fax: (506) 476-8462

DISTRICT IV

State of New Mexico Energy, Minerals and Natural Resources Department

Form C-102 Revised August 1, 2011

Submit one copy to appropriate
District Office

OIL CONSERVATION DIVISION

1226 South St. Francis Dr. Santa Fe, New Mexico 87505

☐ AMENDED REPORT

WELL LOCATION AND ACREAGE DEDICATION PLAT

API Number	Pool Code	Pool Name		
	98098 WC-025 G-09 S243532N; Wolfbone			
Property Code	Pro	Well Number		
	FASCINATOR FED COM 60			
OGRID No.	Operator Name Elevation			
- 229137	COG OPI	3359'		

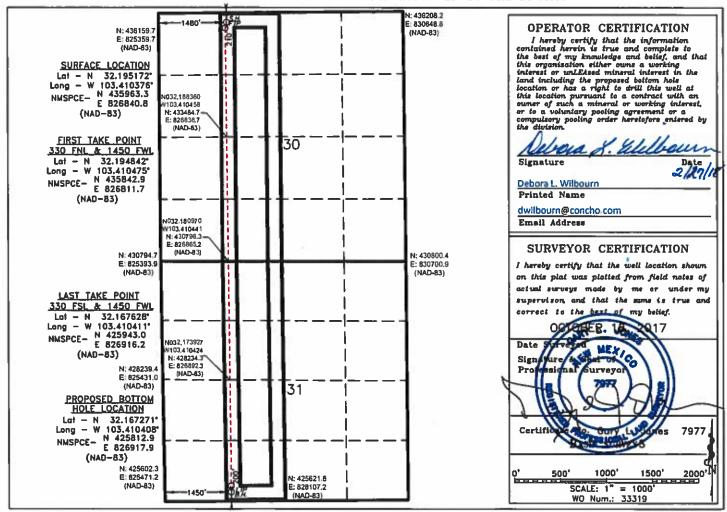
Surface Location

UL or lot No.	Section	Township	Range	Lot Idn	Feet from the	North/South line	Feet from the	East/West line	County
С	30	24 S	35 E		210	NORTH	1480	WEST	LEA

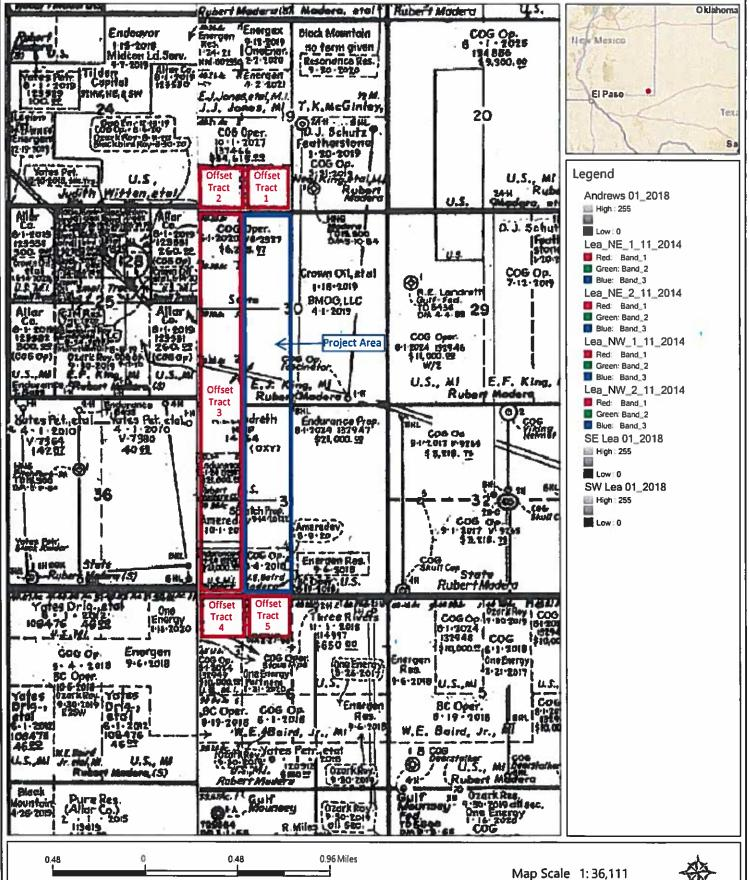
Bottom Hole Location If Different From Surface

UL or lot No.	Section	Township	Range	Lot Idn	Feet from the	North/South line	Feet from the	East/West line	County
N	31	24 S	35 E		200	SOUTH	1450	WEST	LEA
Dedicated Acres Joint or Infill Consolidation Code		Code Or	der No.		Ť.				
240			27						

NO ALLOWABLE WILL BE ASSIGNED TO THIS COMPLETION UNTIL ALL INTERESTS HAVE BEEN CONSOLIDATED OR A NON-STANDARD UNIT HAS BEEN APPROVED BY THE DIVISION



WGS_1984_Web_Mercator_Auxiliary_Sphere



Fascinator Wells

Existing SHL
Existing BHL
Proposed WC SHt
Proposed WC BHL
Proposed TBSG SHL
Proposed TBSG SHL

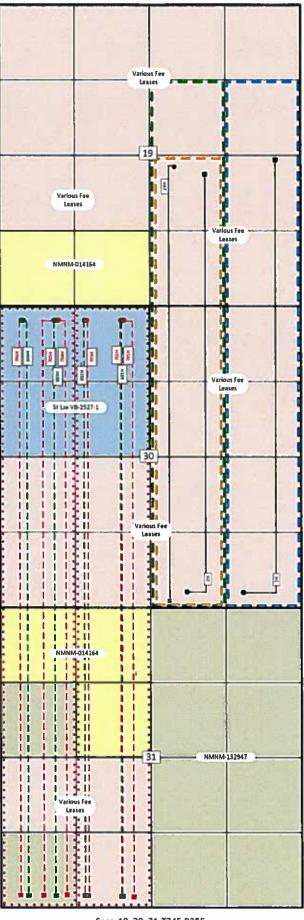
Proposed TBSG BH.

Wolfbone Pooling – 1H

Wolfbone Pooling – 2H

Wolfbone Pooling/CA – 24H

Proposed Wolfbone Pooling/CAs



Secs. 19, 30, 31-T245-R35E Lea County, NM

Fascinator Federal Com #602H, 703H & 704H – NSL Application Engineering Statement

The Fascinator Federal Com #602H, 703H and 704H wells are part of a development project in which COG Operating LLC (COG) will test reduced spacing in the Wolfbone interval. There are a total of 10 wells in the W/2 of Sec. 30 and W/2 of Sec. 31 that will be testing this reduced spacing.

Approval of NSLs for the Fascinator Federal Com wells will provide adequate spacing for the planned spacing test and will allow economic recovery along with the co-development of the other wells in the section. By testing the viability of simultaneous development on reduced spacing within a single interval, COG is attempting to maximize recoverable resources from the interval and minimize waste created should we not simultaneously develop these targets.

Legal Notice

Please publish this notice. Bill to Accounts Payable, Concho Resources LLC, 2208 W. Main St., Artesia, NM 88210.

COG Operating LLC (COG), 2208 West Main, Artesia, New Mexico, 88210, has filed an application seeking administrative approval for Non-standard Locations with the New Mexico Oil Conservation Division for the lateral portion of the wellbore of the Fascinator Federal Com #602H, Fascinator Federal Com #703H and Fascinator Federal Com #704H wells. The surface hole locations of the proposed wells are located in Units C and D of Section 30, Township 24 South, Range 35 East, and the proposed bottom hole locations are located in Units O and P of Section 31, Township 24 South, Range 35 East, Lea County, New Mexico. COG is seeking approval of the non-standard locations in order to maximize recovery of reserves, thereby preventing waste and improving well performance. Any interested party who has an objection to this must give notice in writing to the Oil Conservation Division, 1220 South Saint Francis Street, Santa Fe, New Mexico, 87505, within ten (10) days of this notice. Any interested party with questions or comments may contact Matt Solomon, Staff Landman, at (432) 685-4685 msolomon@concho.com or Sean Johnson at (432) 818-2230 sjohnson@concho.com at COG Operating LLC, 600 West Illinois, Midland, Texas 79701.

2 45 115 115 115 115 115 115 115 115 115	Published in the He	obbs News-Sun,	Hobbs, New Mex	tico , 2018
--	---------------------	----------------	----------------	-------------

Tracts	Operators/Mineral Owners	Certified Receipt No.	Received
1, 2, 3-WI	Advance Energy Partners, LLC 11490 Westheimer Road, Suite 950 Houston, TX 77077	7017 3040 0000 2540 3105	
3-WI, 5	Burlington Resources Oil & Gas Company LP 600 N. Dairy Ashford Rd. Houston, TX 77079	7017 3040 0000 2540 3112	
3 - WI	Chevron U.S.A., Inc. P. O. Box 730436 Dallas, TX 75373-0436	7017 3040 0000 2540 3129	
3-WI, 5	Chisos Minerals, LLC 1111 Bagby St., Suite 2150 Houston, TX 77002	7017 3040 0000 2540 3136	
3, 4	COG Operating LLC 1 Concho Center 600 W. Illinois Midland, TX 79701	no notifications required	2
3 - WI	Crown Oil Partners V, LP P.O. Box 50820 Midland, TX 79710	7017 3040 0000 2540 3143	
3 - WI	Crump Energy Partners II, LLC P.O. Box 50820 Midland, TX 79710	7017 3040 0000 2540 3150	
3-WI, S	Energen Resources Corporation 3300 N "A" Street Building 4, Suite 100 Midland, TX 79705	7017 3040 0000 2540 3167	
3-WI	Energex, LLC P. O. Box 1973 Las Cruces, NM 88011	7017 3040 0000 2540 3174	0.000
3-WI, 5	Flatland Mineral Fund, LP 4925 Greenville Ave, Suite 1100 Dallas, TX 75200	7017 3040 0000 2540 3181	
3-WI, 5	Flatland Sidecar, LLC 8235 Douglas Avenue, Suite 815 Dallas, Texas 75225	7017 3040 0000 2540 3198	
3-WI, 5	GMM Exploration, Inc. Attn: Will Rogers PO Box 123610 Ft. Worth, TX 76121	7017 3040 0000 2540 3204	
3-WI	Jetstream Oil and Gas Partners, LP P.O. Box 471396 Ft. Worth, TX 76147	7017 3040 0000 2540 3211	
3-WI	Marathon Oil Permian, LLC 5555 San Felipe Street Houston, TX 77056	7017 3040 0000 2540 3228	
3-WI, 5	One Energy Partners Operating, LLC 2929 Allen Parkway, Suite 200 Houston, TX 77019	7017 3040 0000 2540 3235	
1, 2, 3-WI	Oxy USA Inc. 5 Greenway Plaza, Suite 110 Houston, TX 77046	7017 3040 0000 2540 3242	
3-WI	Scratch Properties LLC P.O. Box 1287 Artesia, NM 88211	7017 3040 0000 2540 3259	
3-WI, 5	TD Minerals LLC Attn: Walt Nixon 8111 Westchester, Suite 900 Dallas, TX 75225	7017 3040 0000 2540 3266	
3-WI, 5	Tilden Capital, LLC Attn: William Malloy PO Box 470857 Ft. Worth, TX 76147	7017 3040 0000 2540 3273	

Tracts	Operators/Mineral Owners	Certified Receipt No.	Received
	Barney L. Alsobrook		
3-WI, 5	1405 E. 17th	7017 3040 0000 2540 3280	
	Odessa, Texas 79761		
3-WI	Richard Neal Archie	7017 2040 0000 2540 2207	
	3913 Westcliff Rd. South	7017 3040 0000 2540 3297	
	Ft. Worth, TX 76109 Estate of Margaret Lain Baird		
3-WI	305 E 18th Street	7017 3040 0000 2540 3303	
3 ***	Littlefield, TX 79339	7017 3040 0000 2340 3303	
	Stephanie Page Baird		
3-WI	736 Mulberry Lane	7017 3040 0000 2540 3310	
	DeSoto, TX 75115		
	Jerry Billington		
3-WI	P.O. Box 1994	7017 3040 0000 2540 3327	
	Amarillo, TX 79105		
	Allen Clay Davis		
3-WI	P.O. Box 962	7017 3040 0000 2540 3334	
	Ardmore, OK 73402		
	James M. Davis		
3-WI	P.O. Box 4251	7017 3040 0000 2540 3341	
	Midland, TX 79704		
	Michael Freck		
3-WI	P.O. Box 5121	7017 3040 0000 2540 3358	
	Sam Rayburn, TX 75951		
2 14"	Robert L. Freck	7017 2040 0000 2540 2265	
3-WI	8213 Antero Place	7017 3040 0000 2540 3365	
	El Paso, TX 79904 Shawn J. Freck		
3-WI	40578 N. High Meadows Dr.	7017 3040 0000 2540 3372	
2-141	San Tan Valley, AZ 85140	7017 3040 0000 2340 3372	
	Charlotte Suzanne E. Garza		
3-WI	657 Heneretta Drive	7017 3040 0000 2540 3389	
	Hurst, TX 76054		
	Georgia Davis Griffin		
3-WI	3302 Trailing Heart Road	7017 3040 0000 2540 3396	
	Roswell, NM 88201		
	Donna Davis Hammack		
3-WI	2911 Sable Crossing	7017 3040 0000 2540 3402	
	San Antonio, TX 78232		
	William K. Hollis		
3-WI	1610 Heritage Lane	7017 3040 0000 2540 3419	
	Mission, TX 78572		
3-WI	Terry Davis Holt 122 Vintage Drive	7017 3040 0000 2540 3426	
3-441	Corinth, TX 76210	7017 3040 0000 2340 3420	
	Charlie Hosford		
3-WI	P.O. Box 624	7017 3040 0000 2540 3433	*
	Ganado, TX 77962	702. 50 10 0000 2540 5455	
versus est	L.W. Kirby		
3-WI, 5	4928 Winthrop West	7017 3040 0000 2540 3440	
	Fort Worth, Texas 76106		
	Michael Hall Medlin		
3-WI	P.O. Box 506	7017 3040 0000 2540 3457	
	Boerne, TX 78006		
01.500=757010 r	Karen Freck Rognerud		
3-WI	30104 Cibolo Oaks	7017 3040 0000 2540 3464	
	Fair Oaks Ranch, TX 78015		
	Vickie Gail Archie Taylor	The drawn and property as a second of the property of the	
3-WI	4400 Ridgehaven Ct.	7017 3040 0000 2540 3471	
	Ft. Worth, TX 76116-7302		

Tracts	Operators/Mineral Owners	Certified Receipt No.	Received
3-WI	G. Dan Thompson 12107 Lueders Lane Dallas, TX 75230	7017 3040 0000 2540 3488	
3-WI	Lisa Loving Thompson 1659 Creekside Drive Southlake, TX 76092	7017 3040 0000 2540 3495	
3-WI	Paula Katheryn Warren 3447 E. Harvard Ave. Gilbert, AZ 85234	7017 3040 0000 2540 3501	

 From:
 Debora Wilbourn

 To:
 Lowe, Leonard, EMNRD

 Cc:
 Jones, William V, EMNRD

Subject:Fascinator Federal Com NSL ApplicationsDate:Wednesday, February 28, 2018 7:52:45 AMAttachments:Fascinator Fed Com 602H NSL application.pdf

Fascinator Federal Com 703H NSL Application.pdf Fascinator Federal Com 704H NSL Application.pdf

Importance: High

Mr. Lowe,

I have rescanned these with the signed documents. Please discard the ones I sent you yesterday.

I do have one question. Is it permissible to do a combined cover letter like I did here and then scan it with the individual well's Admin Checklist, Plat & offset map? The reason I am asking is that we have some huge projects coming up that I am going to have to apply for a number of NSLs within the project. Only having to do one cover letter that would apply to all of them will be a huge time saver for me.

Debora Wilbourn

Regulatory Analyst II North Delaware Basin Asset Team dwilbourn@concho.com 575.748.6958

Concho West I 2208 W Main St I Artesia, NM I 88210-3720 I 575.748.6940



NOTICE: The information in this email may be confidential and/or privileged. If you are not the intended recipient or an authorized representative of the intended recipient, you are hereby notified that any review, dissemination or copying of this email and its attachments, if any, or the information contained herein, is prohibited. If you have received this email in error, please immediately notify the sender by return email and delete this email from your system. Further, any contract terms proposed or purportedly accepted in this email are not binding and are subject to management's final approval as memorialized in a separate written instrument, excluding electronic correspondence, executed by an authorized representative of COG Operating LLC or its affiliates.

From: Lowe, Leonard, EMNRD

To: Debora Wilbourn

Cc: Lisa Lemon : Brown, Maxey G, EMNRD; Kautz, Paul, EMNRD; "jglover@blm.gov"; Martin, Ed; Holm, Anchor E.;

Jones, William V, EMNRD; Goetze, Phillip, EMNRD; McMillan, Michael, EMNRD; Dawson, Scott, EMNRD

Subject: NSL-7675_COG OPERATING, LLC_Fascinator Federal Com Well No. 602H_SEC 30.31 24S 35E

Date: Friday, April 13, 2018 12:10:00 PM

Importance: High

Ms. Debora Wilborn

The following administrative order has been issued and will soon be available on the Division's web site.

http://ocdimage.emnrd.state.nm.us/Imaging/Default.aspx

Applicant: COG OPERATING, LLC [229137]

NSL-7675, WELL: Fascinator Federal Com Well No. 602H, [API #: 30-025-PENDING]

Leonard Lowe

Engineering Bureau
Oil Conservation Division
Energy Minerals and Natural Resources Department
1220 South St. Frances
Santa Fe, New Mexico 87004
Office: 505-476-3492

Cell: 505-930-6717 Fax: 505-476-3462

E-mail: leonard.lowe@state.nm.us

Website: http://www.emnrd.state.nm.us/ocd/