Revised March 23, 2017

RECEIVED: REVIEWER:		APP NO: pm/1m18/155852-5		
- Geological & E		760		
1220 South St. Francis E				
ADMINISTRATIVE THIS CHECKLIST IS MANDATORY FOR ALL ADMINIS				
REGULATIONS WHICH REQUIRE PRO				
Applicant: Devon Energy Production Company, L.P.		OGRID Number: 6137		
Vell Name: Mean Green 23-35 Fed Com 4H		API: 30-025-44598		
OOI: WC-025 G-08 S263412K; BONE SPRING		Pool Code: 96672		
SUBMIT ACCURATE AND COMPLETE INFORMA		TO PROCESS THE TYPE OF APPLICATION		
INDI	CATED BELOW	NSL-7702		
1) TYPE OF APPLICATION: Check those which of	apply for [A]	105- 1 10-		
A. Location – Spacing Unit – Simultaneou				
B. Check one only for [1] or [1]				
[1] Commingling – Storage – Measure	ment			
]PC DOLS			
[II] Injection – Disposal – Pressure Incre	ease – Enhance	d Oil Recovery		
WFX PMX SWD		PPR		
		FOR OCD ONLY		
2) NOTIFICATION REQUIRED TO: Check those v	vhich apply.	Notice Complete		
A. Offset operators or lease holders		_		
B. Royalty, overriding royalty owners, r		1 Application		
C. Application requires published notic D. Notification and/or concurrent app		Content		
 D. Notification and/or concurrent app E. Notification and/or concurrent app 		Complete		
F. \Box Surface owner	DIOVAL DY DEIVI			
G. For all of the above, proof of notific	ation or publica	ation is attached, and/or.		
H. No notice required				
3) CERTIFICATION: I hereby certify that the info	ormation submitt	ted with this application for		
administrative approval is accurate and co				
understand that no action will be taken on				
notifications are submitted to the Division.				
Note: Statement must be completed by an	individual with mana	aerial and/or supervisory capacity.		
		4/24/2018		
Jeff Ramsdell	D	pate		
	_			
Print or Type Name	4	105-552-8099		
	-	Phone Number		
	I			
the 1 CL		Jeff.Ramsdell@dvn.com		
Signature		e-mail Address		
	0			



405 235 3611 Phone www.devonenergy.com

April 24, 2018

VIA FED EX OVERNIGHT MAIL

New Mexico Oil Conservation Division Attn: Mr. Leonard Lowe 1220 South St. Francis Drive Santa Fe, NM 87505

Re: Application for a Non-Standard Location Mean Green 23-35 Fed Com 4H E/2SE/4 Section 23; E/2E/2 Section 26; Lot 1 & NE/4 Section 35 T26S-R34E Lea County, New Mexico

Dear Mr. Lowe,

Devon Energy Production Company, L.P. ("Devon") respectfully requests administrative approval of an unorthodox well location for the Mean Green 23-35 Fed Com 4H to be completed in the WC-025 G-08 S263412K; BONE SPRING Pool (96672), API Number 30-025-44598. As shown on the enclosed C-102, the permitted surface location is 2,449' FSL and 920' FEL of Section 23-T26S-R34E, with a permitted bottom hole location 200' FSL and 1,133' FEL of Section 35-T26S-R34E. The projected FTP (first take point) is expected to be approximately 2,310' FSL and 1,133' FEL of Section 23-T26S-R34E, and projected LTP (last take point) is expected to be approximately 330' FSL and 1,133' FEL of Section 35-T26S-R34E. The completed interval for this well will be unorthodox because it is closer than 330 feet to the northwestern, western and southwestern boundaries of the project area. The reason for permitting this well at an unorthodox location is to maximize recovery by using Devon's preferred well spacing for horizontal wells.

Please be advised the parties named on "list of affected parties" own 100% of the leasehold in Sections 23, 26 and 35-26S-34E; therefore, notice is not required. All parties listed have been sent a courtesy copy of this application. In addition, notification is not required to the offsetting operator/leaseholder to the southwest (Tract 4) due to the acreage being located in Texas.

Enclosed for your review are the following:

- Form C-102 for the Mean Green 23-35 Fed Com 4H
- Land plat showing the project area for the Mean Green 23-35 Fed Com 4H lateral
- List of affected parties
- Administrative Application Checklist

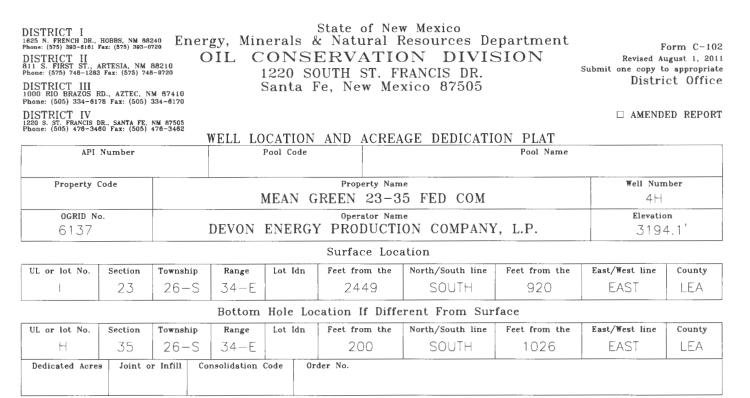
If you have any questions concerning this application, please do not hesitate to contact me at (405) 228-8756 or email me at Melissa.Miller@dvn.com.

Very truly yours,

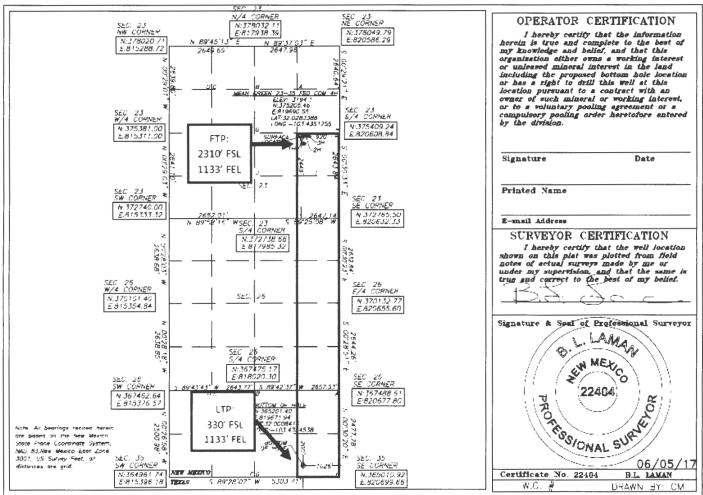
Devon Energy Production Company, L.P.

Millish Miller

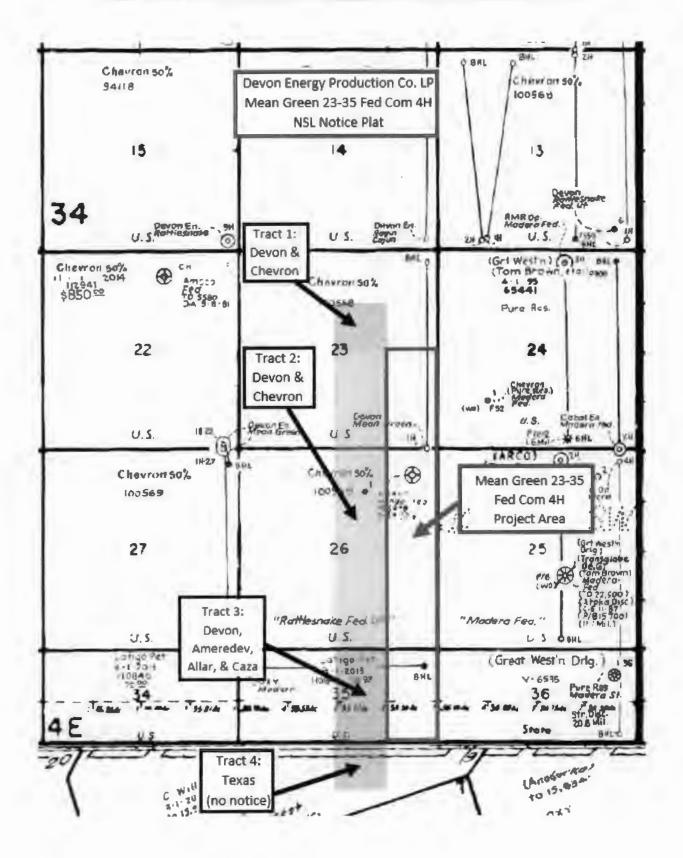
Melissa Miller Senior Landman



NO ALLOWABLE WILL BE ASSIGNED TO THIS COMPLETION UNTIL ALL INTERESTS HAVE BEEN CONSOLIDATED OR A NON-STANDARD UNIT HAS BEEN APPROVED BY THE DIVISION



MEAN GREEN 23-35 FED COM 4H UNORTHODOX LOCATION NOTICE TRACT PLAT





405 228 8756 Phone www.devonenergy.com

April 24, 2018

VIA FED EX OVERNIGHT MAIL

New Mexico Oil Conservation Division 1220 South St. Francis Drive Santa Fe, NM 87505 Attn: Mr. Leonard Lowe

 Re: Application for a Non-Standard Location Mean Green 23-35 Fed Com 4H
 E/2SE/4 Section 23; E/2E/2 Section 26; Lot 1 & NE/4 Section 35 T26S-R34E
 Lea County, New Mexico

Mr. Lowe:

Devon Energy Production Company, L.P. ("Devon") respectfully requests administrative approval of an unorthodox well location for the Mean Green 23-35 Fed Com 4H well to be completed in the WC-025 G-08 S263412K; BONE SPRING Pool (96672).

Devon desires to develop Sections 23, 26, and 35-T26S-R34E in a manner which will protect correlative rights and prevent waste. Devon's objective is to prudently produce reserves in such a manner that may not otherwise be recovered. The non-standard location allows Devon to optimize well spacing for horizontal development thereby minimizing the risk of leaving reserves behind.

If anything further is needed contact me at (405) 228-4413 or Chris.Cope@dvn.com.

Sincerely,

DEVON ENERGY PRODUCTION COMPANY, L.P.

Clutysh Cg

Chris Cope Reservoir Engineer

List of Affected Parties MEAN GREEN 23-35 FED COM 4H

Affected Offset Operators	Certified Mail Tracking #	Date Sent
Tract 1 and 2 Operator: Devon		
cc: Chevron U.S.A. Inc. Attn: Kristen Hunter 1400 Smith Street Houston, TX 77002	9414 8149 0152 7181 4616 11	4/24/2018
Tract 3 Operator: Devon		
cc: The Allar Company Attn: Jack Graham P.O. Box 1567 Graham, TX 76450	9414 8149 0152 7181 4616 28	4/24/2018
Ameredev New Mexico, LLC Attn: Brandon Forteza 5707 Southwest Parkway Building 1, Suite 275 Austin, TX 78735	9414 8149 0152 7181 4616 73	4/24/2018
Caza Petroleum, LLC Attn: Jay Brown 16945 Northchase Drive Suite 1430 Houston, Texas 77060	9414 8149 0152 7181 4617 03	4/24/2018

Tract 4: Section 25, Blk C24, A-701, Texas (notice not required)



405 235 3611 Phone www.devonenergy.com

April 24, 2018

The Allar Company Attn: Jack Graham P.O. Box 1567 Graham, TX 76450

RE: Non-Standard Location Application Lea County, NM

Dear Mr. Graham:

As a courtesy, Devon Energy Production Company, L.P. ("Devon") is providing notification of our submittal of an unorthodox well location application for the following two wells:

Mean Green 23-35 Fed Com 1H E/2SE/4 Section 23; E/2E/2 Section 26; Lot 1 & NE/4 Section 35 T26S-R34E Lea County, New Mexico

Mean Green 23-35 Fed Com 4H E/2SE/4 Section 23; E/2E/2 Section 26; Lot 1 & NE/4 Section 35 T26S-R34E Lea County, New Mexico

Enclosed is a copy of Devon's application packet to the New Mexico Oil Conservation Division. Should you have any questions, please contact me at (405) 228-8756 or email me at Melissa.Miller@dvn.com.

Sincerely,

Devon Energy Production Company, L.P.

Milleser Mally



405 235 3611 Phone www.devonenergy.com

April 24, 2018

Ameredev New Mexico, LLC Attn: Brandon Forteza 5707 Southwest Parkway Building 1, Suite 275 Austin, TX 78735

RE: Non-Standard Location Application Lea County, NM

Dear Mr. Forteza:

As a courtesy, Devon Energy Production Company, L.P. ("Devon") is providing notification of our submittal of an unorthodox well location application for the following two wells:

Mean Green 23-35 Fed Com 1H E/2SE/4 Section 23; E/2E/2 Section 26; Lot 1 & NE/4 Section 35 T26S-R34E Lea County, New Mexico

Mean Green 23-35 Fed Com 4H E/2SE/4 Section 23; E/2E/2 Section 26; Lot 1 & NE/4 Section 35 T26S-R34E Lea County, New Mexico

Enclosed is a copy of Devon's application packet to the New Mexico Oil Conservation Division. Should you have any questions, please contact me at (405) 228-8756 or email me at Melissa.Miller@dvn.com.

Sincerely,

Devon Energy Production Company, L.P.

Milles Miller



405 235 3611 Phone www.devonenergy.com

April 24, 2018

Caza Petroleum, LLC Attn: Jay Brown 16945 Northchase Drive Suite 1430 Houston, Texas 77060

RE: Non-Standard Location Application Lea County, NM

Dear Mr. Brown:

As a courtesy, Devon Energy Production Company, L.P. ("Devon") is providing notification of our submittal of an unorthodox well location application for the following two wells:

Mean Green 23-35 Fed Com 1H E/2SE/4 Section 23; E/2E/2 Section 26; Lot 1 & NE/4 Section 35 T26S-R34E Lea County, New Mexico

Mean Green 23-35 Fed Com 4H E/2SE/4 Section 23; E/2E/2 Section 26; Lot 1 & NE/4 Section 35 T26S-R34E Lea County, New Mexico

Enclosed is a copy of Devon's application packet to the New Mexico Oil Conservation Division. Should you have any questions, please contact me at (405) 228-8756 or email me at Melissa.Miller@dvn.com.

Sincerely,

Devon Energy Production Company, L.P.

Mullson Milla



405 235 3611 Phone www.devonenergy.com

April 24, 2018

Emailed: kristen.hunter@chevron.com

Chevron U.S.A. Inc. Attn: Kristen Hunter 1400 Smith Street Houston, Texas 77002

RE: Non-Standard Location Application Lea County, NM

Dear Ms. Hunter:

As a courtesy, Devon Energy Production Company, L.P. ("Devon") is providing notification of our submittal of an unorthodox well location application for the following two wells:

> Mean Green 23-35 Fed Com 1H E/2SE/4 Section 23; E/2E/2 Section 26; Lot 1 & NE/4 Section 35 T26S-R34E Lea County, New Mexico

> Mean Green 23-35 Fed Com 4H E/2SE/4 Section 23; E/2E/2 Section 26; Lot 1 & NE/4 Section 35 T26S-R34E Lea County, New Mexico

Enclosed is a copy of Devon's application packet to the New Mexico Oil Conservation Division. Should you have any questions, please contact me at (405) 228-8756 or email me at Melissa.Miller@dvn.com.

Sincerely,

Devon Energy Production Company, L.P.

Mulby Melle

McMillan, Michael, EMNRD

From:	Miller, Melissa <melissa.miller@dvn.com></melissa.miller@dvn.com>
Sent:	Tuesday, May 1, 2018 6:23 AM
То:	McMillan, Michael, EMNRD
Subject:	RE: [EXTERNAL] Mean Green 23 35 Fed Com Well No. 1H

Good Morning,

Ownership in the 4H project area is identical to ownership in the offsetting affected tracts.

Thank you!

From: McMillan, Michael, EMNRD [mailto:Michael.McMillan@state.nm.us]
Sent: Monday, April 30, 2018 4:41 PM
To: Miller, Melissa <Melissa.Miller@dvn.com>
Subject: RE: [EXTERNAL] Mean Green 23 35 Fed Com Well No. 1H

How about the NSL application for the 4H? Mike

From: Miller, Melissa <<u>Melissa.Miller@dvn.com</u>> Sent: Monday, April 30, 2018 7:29 AM To: McMillan, Michael, EMNRD <<u>Michael.McMillan@state.nm.us</u>> Subject: RE: [EXTERNAL] Mean Green 23 35 Fed Com Well No. 1H

Good Morning Mike,

Ownership in the project area is identical to ownership in the offsetting affected tracts. I apologize for not including that information in the cover letter.

Please let me know if you need any additional information!

Thanks!

From: McMillan, Michael, EMNRD [mailto:Michael.McMillan@state.nm.us]
Sent: Friday, April 27, 2018 4:37 PM
To: Miller, Melissa <<u>Melissa.Miller@dvn.com</u>>
Subject: [EXTERNAL] Mean Green 23 35 Fed Com Well No. 1H

Melissa:

I am working on the NSL application for the Mean Green 23 35 Fed Com Well No. 1H in Lea County. I need clarification on your letter-you state that all of the affected parties have working interest in the three sections of the project area; however, you did not state that ownership is identical in the project area and affected tracts. If the ownership is not identical, then Devon will have to wait 20 days before approval.

Thank You

POOL: W	rild cort; F	3.9.[96	072	S.L. : 2449 FSL & 92	O'FEL "I"	525 2
D (D) Federal ¹ Federal ²	C (C) Federal ¹ Federal ²	B (B) Federal ¹ Federal ²	A (A) Federal ¹ Federal ²	P: 2310' FSL & 113 P2: 330' FSL & 113 B.L: 200' FSL & 113	3' FEL	986 25 986 35 986 35
(25) 40	(25) 40	(25) 40	(25) 40	B.L. 100 11		
E (E) Federal ¹ Federal ² (25) 40	F (F) Federal ¹ Federal ² (25) 40	G (G) Federal ¹ Federal ² (25) 40	H (H) Federal ¹ Federal ² (25) 40			
L (L) Federal ¹ Federal ² (25) 40	K (K) Federal ¹ Federal ² (25) 40	J (J) Federal ¹ Federal ² (25) 40	1 (i) Federal ¹ Federal ² (25) 40			
M (M) Federal ¹ Federal ² (25) 40	N (N) Federal ¹ Federal ² (25) 40	O (O) Federal ¹ Federal ² (25) 40	P (P) Federal ¹ Federal ² (25) 40	Section : 23-26S-34E		
D (D) Federal ¹ Federal ² (25) 40	C (C) Federal ¹ Federal ² (25) 40	B (B) Federal ¹ Federal ² (25) 40	A (A) Federal ¹ Federal ² (25) 40			
E (E) Federal ¹ Federal ² (25) 40	F (F) Federal ¹ Federal ² (25) 40	G (G) Federal ¹ Federal ² (25) 40	H (H) Federal ¹ Federal ² (25) 40			
L (L) Federal ¹ Federal ² (25) 40	K (K) Federal ¹ Federal ² (25) 40	J (J) Federal ¹ Federal ² (25) 40	1 (I) Federal ¹ Federal ² (25) 40			
M (M) Federal ¹ Federal ² (25) 40	N (N) Federal ¹ Federal ² (25) 40	O (O) Federal ¹ Federal ² (25) 40	P (P) Federal ¹ Federal ² (25) 40	Section : 26-26S-34E		
D (D) Federal ¹ Federal ² (25) 40	C (C) Federal ¹ Federal ² (25) 40	B (B) Federal ¹ Federal ² (25) 40	A (A) Federal ¹ Federal ² (25) 40			
E (4) Federal ¹ Federal ² (25) 35.7	F (3) Federal ¹ Federal ² (25) 35.53	G (2) Federal ¹ Federal ² (25) 35.37	H (1) Federal ¹ Federal ² (25) 35.2	Section : 35-26S-34E		