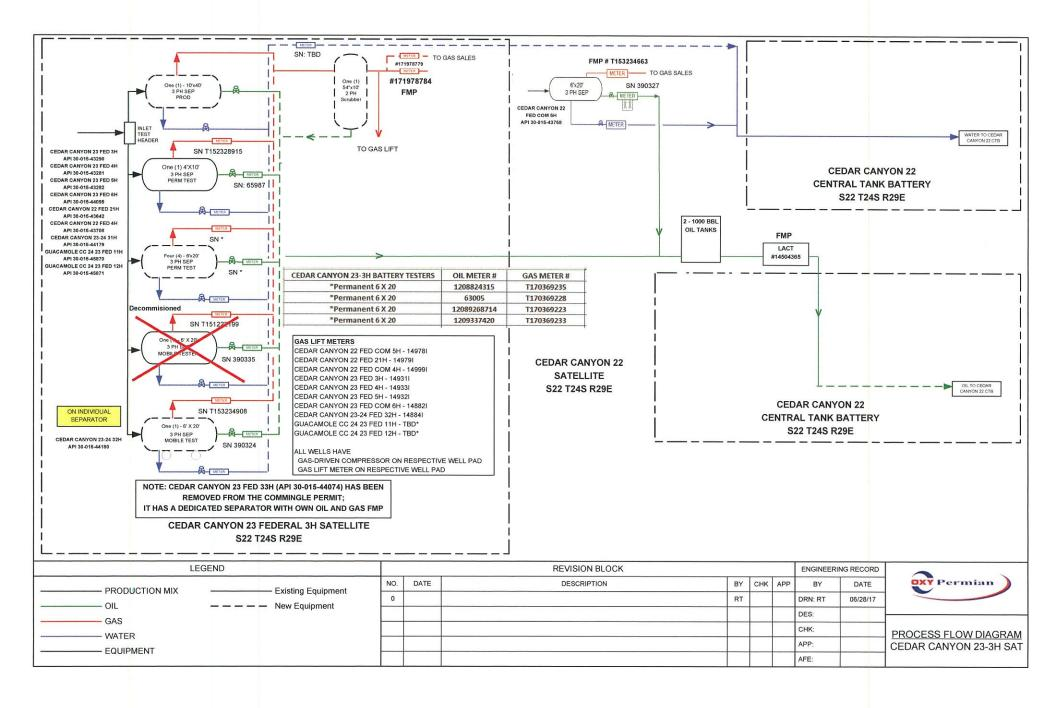
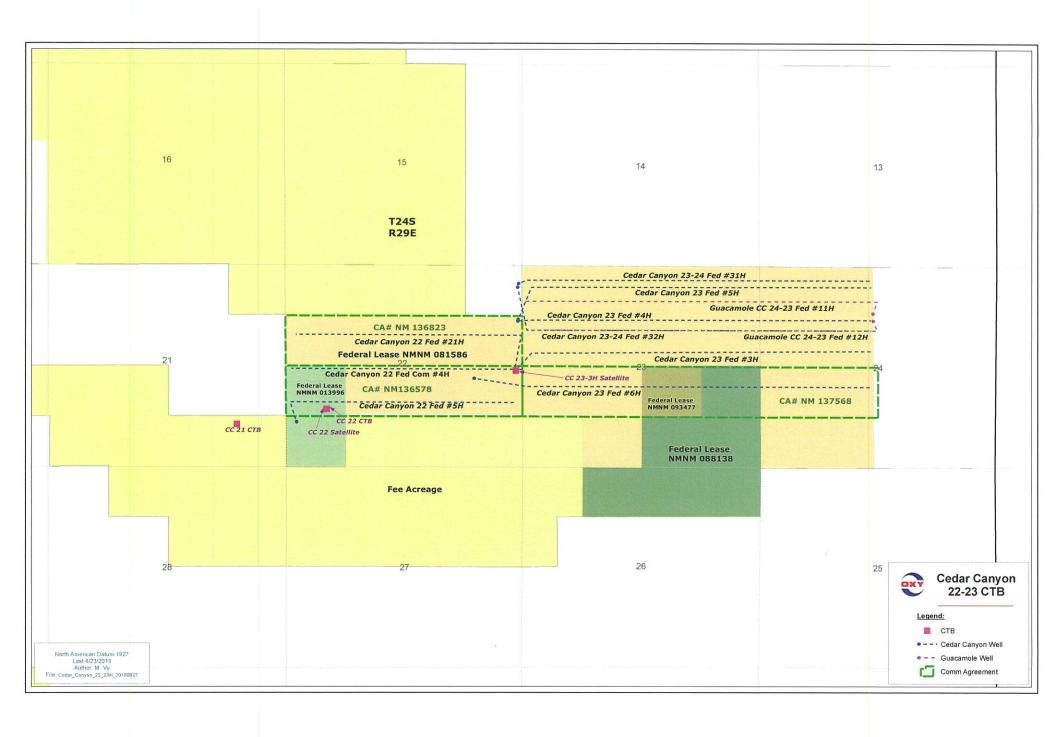
Submit 1 Copy To Appropriate District Office <u>District I</u> – (575) 393-6161 1625 N. French Dr., Hobbs, NM 88240 <u>District II</u> – (575) 748-1283 811 S. First St., Artesia, NM 88210 <u>District III</u> – (505) 334-6178 1000 Rio Brazos Rd., Aztec, NM 87410	State of New M Energy, Minerals and Nat OIL CONSERVATION 1220 South St. Fra Santa Fe, NM 8	tural Resources N DIVISION ancis Dr.	Form C-103 Revised July 18, 2013 WELL API NO. 30-015-45871 5. Indicate Type of Lease STATE FEE FEE			
District IV – (505) 476-3460 1220 S. St. Francis Dr., Santa Fe, NM 87505 SUNDRY NOT (DO NOT USE THIS FORM FOR PROPE	State Oil & Gas Leas Lease Name or Unit GUACAMOLE CC 24 2	Agreement Name				
DIFFERENT RESERVOIR. USE "APPL PROPOSALS.)	8. Well Number 12H					
Type of Well: Oil Well Name of Operator	Gas Well Other	***************************************	9. OGRID Number			
OXY USA INC 3. Address of Operator			16696 10. Pool name or Wildcat			
PO BOX 4294 HOUSTON, TX 7	7210		PIERCE CROSSING; BONE SPRING			
4. Well Location Unit Letter F	:1395_feet from theNOR	TH line and	2400 feet from the	WESTline		
Section 24	1395_leet from theNON Township 24S	Range 29E	NMPM	County EDDY		
	11. Elevation (Show whether Di	R, RKB, RT, GR, etc.) Single			
	500					
12. Check	Appropriate Box to Indicate I	Nature of Notice,	Report or Other Data			
NOTICE OF II PERFORM REMEDIAL WORK TEMPORARILY ABANDON PULL OR ALTER CASING DOWNHOLE COMMINGLE CLOSED-LOOP SYSTEM OTHER: Amend Pool/Lease Surfa	CHANGE PLANS MULTIPLE COMPL	SUB REMEDIAL WOR COMMENCE DRI CASING/CEMENT	LLING OPNS. P ANI	RING CASING		
13. Describe proposed or com	pleted operations. (Clearly state all ork). SEE RULE 19.15.7.14 NMA	pertinent details, and				
OXY USA INC requests approval to commingle permit. These wells are wells to this application that are with	in the previously approved pool an	d sections. OXY US.				
Spud Date:	Rig Release D	Date:				
I hereby certify that the information	above is true and complete to the	best of my knowledg	e and belief.			
SIGNATURE Hath	My TITLE PRE	gulating Ex	igiheer DATE	4/30/19		
Type or print name Kath less For State Use Only	Moven E-mail addre	ss: <u>Kathlein</u> m	uwey@cky com PHONE:	713-366-5169		
APPROVED BY Multiple (If any):	Millen TITLE E	rgmeony B	Wear DATE	1-30-2019		





NM OIL CONSERVATION

ARTESIA DISTRICT

FB 27 2019 State of New Mexico

Form C-102 Energy, Minerals & Natural Resources DepartmenECEIVED Revised August 1, 2011

OIL CONSERVATION DIVISION 1220 South St. Francis Dr. Santa Fe, NM 87505

Submit one copy to appropriate District Office

☐ AMENDED REPORT

<u>District I</u>
1633 N. French Dr., Hobbs, NM 82340
Phone: (373) 393-6161 Fax: (575) 393-0720
<u>District II</u>
831 S. Fren St., Artesia, NM 82210
Phone: (575) 748-1283 Fax: (575) 748-9720
Phones III Faces: (213) Provided Amer. NA 87410
1000 Rio Brune Rood, Amer. NA 87410
1000 Rio Brune Rood, Face: (503) 334-4170
1000 Rio Brune Rood, Santa Fa. (503) 334-4170
1000 S. St. French Dr., Santa Fa. (503) 476-3462
1000 Face: (503) 476-3460 Fac: (503) 476-3462

UL or lot on. Section

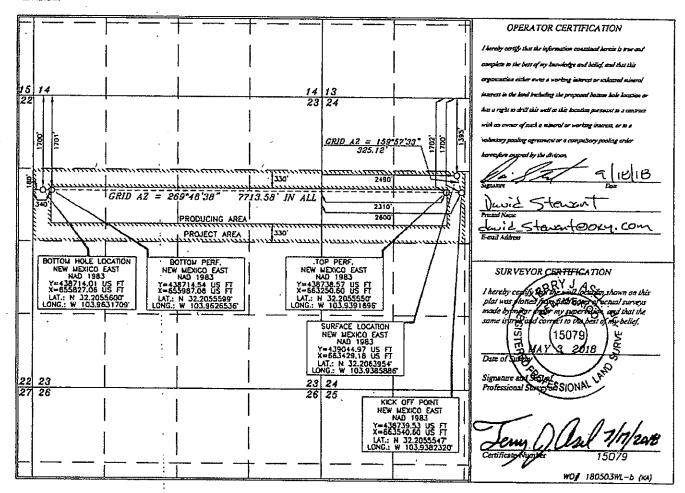
Township

WELL LOCATION AND ACREAGE DEDICATION DEAT

API Number 30-015 - 45	87/	Pool Code 96473	Pierce Crossing Bone	Spring East
25,381	•		perty Name "24_23" FEDERAL	Well Number 12H
OGRID No.		Оро	rator Name	Elevation
16696		OXY	USA INC.	3094.6'
		Surface	Location	

UL or lat aa.	Section	Township	Range		Lot Ida	Feet from the	North/South line	Feet from the	East/West line	Сошту
F	24	24 SOUTH	29 EAST, N.	М.Р.М.		1395'	NORTH	2490'	WEST	EDDY
		:	Bottom Ho	le Location	on If I	Different I	rom Surfac	e		
UL ar lot no.	Section	Township	Range	٠,	Lot Ida	Feet from the	North/South line	Feet from the	East/West line	County
E	23	24 SOUTH	29 EAST, N.	М.Р.М.		1700'	NORTH	180'	WEST	EDDY
Dedicated	Acres	Joint or Infill	Consolidation Code	Order No.						
240	2	4								

No allowable will be assigned to this completion until all interests have been consolidated or a non-standard unit has been approved by the division.



RIP4-16-19