NSL

Initial

Application

Received: 06/27/19

This application is placed in file for record. It MAY or MAY NOT have been reviewed to be determined Administratively Complete

Revised March 23, 2017

pLEL1917854495 RECEIVED: REVIEWER: TYPE: 06/27/19 JUN 27 2019 PH02:09 **LRL**

ABOVE THIS TABLE FOR OCD DIVISION USE ONLY

NEW MEXICO OIL CONSERVATION DIVISION



- Geological & Enginee	/7 at the
1220 South St. Francis Drive, S	
ADMINISTRATIVE APPLIC	CATION CHECKLIST
THIS CHECKLIST IS MANDATORY FOR ALL ADMINISTRATIVE A REGULATIONS WHICH REQUIRE PROCESSING	
Applicant: Devon Energy Production, L.P.	OGRID Number: 6137
Well Name: Alley Cat 17-20 Fed Com #525H	API: Pending
Pool: Sand Dunes; Bone Spring	Pool Code: 53805
SUBMIT ACCURATE AND COMPLETE INFORMATION RE INDICATED	
1) TYPE OF APPLICATION: Check those which apply for A. Location – Spacing Unit – Simultaneous Dedice INSL NSP (PROJECT AREA)	
B. Check one only for [1] or [11] [1] Commingling – Storage – Measurement DHC CTB PLC PC [11] Injection – Disposal – Pressure Increase – 1 WFX PMX SWD IPI	OLS OLM Enhanced Oil Recovery EOR PPR FOR OCD ONLY
A. Offset operators or lease holders B. Royalty, overriding royalty owners, revenue C. Application requires published notice D. Notification and/or concurrent approval be E. Notification and/or concurrent approval be F. Surface owner G. For all of the above, proof of notification of the notice required	pply. Notice Complete Application Content Complete
3) CERTIFICATION: I hereby certify that the information administrative approval is accurate and complete understand that no action will be taken on this approvalifications are submitted to the Division.	to the best of my knowledge. I also
Note: Statement must be completed by an individua	Il with managerial and/or supervisory capacity.
	06/27/19
Kaitlyn A. Luck	Date
· · · · · · · · · · · · · · · · · · ·	
Print or Type Name	505-954-7286
Hackfill	Phone Number
Stoll I was a second	kaluck@hollandhart.com
Signature Signature	e-mail Address



Kaitlyn A. Luck Associate Phone (505) 954-7286 KALuck@hollandhart.com

June 27, 2019

JTIN 27 2019 PHO2:09

VIA HAND DELIVERY

Adrienne Sandoval, Director Oil Conservation Division New Mexico Department of Energy, Minerals and Natural Resources 1220 South Saint Francis Drive Santa Fe, New Mexico 87505

Re: Application of Devon Energy Production, LP, for administrative approval of an unorthodox well location for its Alley Cat 17-20 Fed Com #525H Well in the E/2 E/2 of Sections 17 and 20, Township 23 South, Range 32 East, N.M.P.M., Lea County, New Mexico.

Dear Ms. Sandoval:

Devon Energy Production, LP ("Devon") (OGRID No. 6137) seeks administrative approval of an unorthodox well location for its Alley Cat 17-20 Fed Com #525H Well (API No. 30-025-pending) to be completed within the Sand Dunes; Bone Spring Pool (53805) underlying the E/2 E/2 of Sections 17 and 20, Township 23 South, Range 32 East, N.M.P.M., Lea County, New Mexico. This well will be drilled from a surface location 302 feet from the south line and 1,236 feet from the east line (Unit P) of Section 8 to a bottom hole location 20 feet from the south line and 1,280 feet from the east line (Unit P) of Section 20. The first take point will be located 100 feet from the north line and 1,280 feet from the east line (Unit A) of Section 17 and the last take point will be 100 feet from the south line and 1,280 feet from the east line (Unit P) of Section 20. Since this acreage is governed by the Division's statewide rules, the completed interval for the Alley Cat 17-20 Fed Com #525H Well will be unorthodox because it is closer than the standard offsets to the western boundary of the spacing unit. Approval of the unorthodox completed interval will allow Devon to use their preferred well spacing plan for horizontal wells in this area and thereby prevent waste.

Exhibit A is a Well Location and Acreage Dedication Plat (Form C-102), which shows that the completed interval of the proposed **Alley Cat 17-20 Fed Com #525H Well** encroaches on the drilling and spacing units to the west.

Exhibit B is a land plat that shows the proposed **Alley Cat 17-20 Fed Com #525H Well** in relation to the adjoining spacing units to the west in Sections 17 and 20.

Exhibit C is a list of the parties affected by the encroachment to the west. Ownership is diverse between the subject spacing unit and the tracts to the west. The affected parties in the

spacing units in W/2 E/2 of Sections 17 and 20, include the Bureau of Land Management. A copy of this application with all attachments has been sent by certified mail to each affected party, including the BLM, advising them that if they have an objection it must be filed in writing with the Division within 20 days from the date the Division receives the application.

Exhibit D is a statement from Devon's petroleum engineer confirming that Devon's requested unorthodox location is necessary to optimize well spacing, thereby preventing waste.

Your attention to this matter is appreciated.

Sincerely,

Kaitlyn A. Luck

ATTORNEY FOR DEVON ENERGY PRODUCTION

COMPANY, L.P.

District 1
1625 N. French Dr., Hobbs, NM 88240
Phone: (375) 393-6161 Fax: (575) 393-0720
District II
311 S. First St., Artesia, NM 88210
Phone: (375) 748-1283 Fax: (575) 748-9720
District III
1000 Rio Brazos Road, Aztec, NM 87410
Phone: (505) 334-6178 Fax: (505) 334-6170
District IV
1220 S. St. Francis Dr. Santa Fe, NM 87405

Phone: (505) 476-3460 Fax: (505) 476-3462

State of New Mexico Energy, Minerals & Natural Resources Department OIL CONSERVATION DIVISION 1220 South St. Francis Dr. Santa Fe, NM 87505

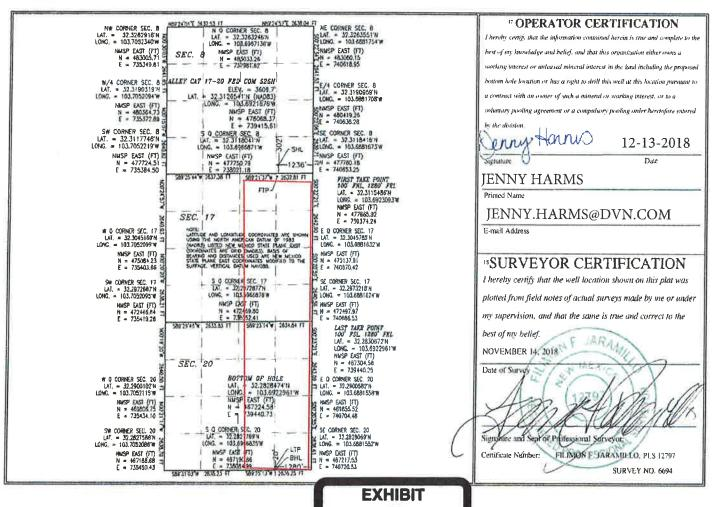
Form C-102 Revised August 1, 2011 Submit one copy to appropriate District Office

☐ AMENDED REPORT

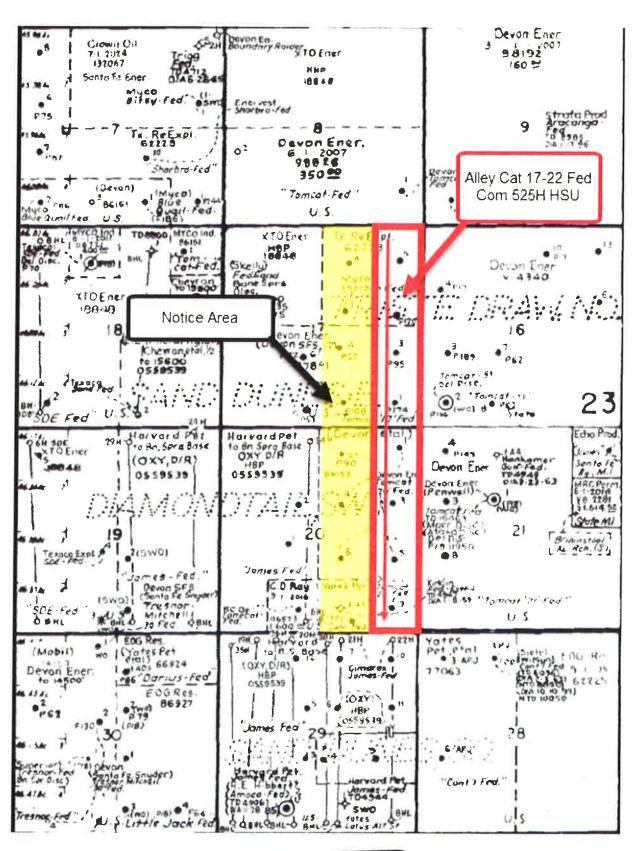
WELL LOCATION AND ACREAGE DEDICATION PLAT

	API Numbe	·r	53	¹ Pool Cod 3805		SAND DUNES	³ Pool Na S; BONESPR		
⁴ Property	Code			AL	Property LEY CAT 17-	Name 20 FED COM			6 Well Number 525H
'OGRID 6137			DEV		¹ Operator		NY, L.P.		* Elevation 3609.7
					Surface Surface	e Location			
UL or lot no.	Section 8	Township 23 S	Range 32 E	Lot Idn	Feet from the 302	North/South line SOUTH	Feet from the 1236	East/West line EAST	County
			" B	ottom H	ole Location	If Different Fr	om Surface		
UL or lot no.	Section	Township	Range	Lot ldn	Feet from the	North/South line	Feet from the	East/West line	County
P	20	23 S	32 E		20	SOUTH	1280	EAST	LEA
Dedicated Acre	s ¹³ Joint	or Infill 14	Consolidation	Code	<u></u>		¹³ Order No.		

No allowable will be assigned to this completion until all interests have been consolidated or a non-standard unit has been approved by the division.



Intent X As Drilled								
API#								
Operator Name:		Property Na	me:	5				Well Number
DEVON ENERGY PRODUCTION CO., L	L.P.	ALLE	Y CAT	17-20 FE	D CO	M		525H
Kick Off Point (KOP)								
UL Section Township Range Lot P 8 23S 32E	Feet	From N/		eet 1280	From		County	
P 8 23S 32E Latitude	252 Longitud			1200	FE	<u>-</u>	LEA NAD	
32.31251700	_	3.6923110	0				83	
First Take Point (FTP) UL Section Township Range Lot	Feet	From N/	ر ا د	et	From I	- AA, I	County	
	100	NORT	1 1	280	EAST	-/*	LEA	
Latitude 32.3115486	Longitud	103.69 2 3	93				NAD 83	
Last Take Point (LTP)								
	Feet 100		Feet 1280	From E EAST		County LEA	1	
12.2830672	Longitude	103.6922	961			NAD	83	
s this well the defining well for the Horizon s this well an infill well?	ntal Spaci	ing Unit?	Y	-				
f infill is yes please provide API if availab	le, Oper	ator Name	and we	II numbe	r for	Defin	ing well fo	or Horizontal
API#								
Operator Name:	F	Property Nar	ne:					Well Number





DEVON / 2019-06-27 NSL - Alley Cat 17-20 Fed Com #525H

addr1	addr2	addr3	addr4	addr5
BY ROYALTY LTD CO	327 W MAIN	ARTESIA	NM	88210
CHISOS MINERALS LLC	1111 BAGBY ST STE 2150	HOUSTON	TX	77002
CORNERSTONE FAMILY TRUST	PO BOX 558	PEYTON	CO	80831
CROWNROCK MINERALS LP	PO BOX 51933	MIDLAND	TX	79710
EOG RESOURCES ASSETS LLC	104 S 4TH ST	ARTESIA	NM	88210
GEORGE G VAUGHT JR	PO BOX 13557	DENVER	co	80201-3557
JAREED PARTNERS LTD	PO BOX 51451	MIDLAND	TX	79710-1451
KIMBELL ROYALTY HOLDINGS LLC	PO BOX 671099	DALLAS	TX	75367
KINGDOM INVESTMENTS LIMITED	2101 CEDAR SPRINGS RD STE 600	DALLAS	TX	75201
ONRR	PO BOX 25627	DENVER	CO	80225-0627
PAUL R BARWIS	PO BOX 230	MIDLAND	TX	79702
RAVE ENERGY INC	PO BOX 3087	HOUSTON	TX	77253-3087
SHARBRO ENERGY LLC	PO BOX 840	ARTESIA	NM	88210
TAURUS ROYALTY LLC	PO BOX 1477	LITTLE ELM	TX	75068-1477
VENDETTA ROYALTY PARTNERS LTD	PO BOX 141638	AUSTIN	TX	78714
New Mexico Bureau of Land Management	310 Dionosaur Trail	Santa Fe	NM	87508





Shipment Confirmation Acceptance Notice

Note to Mailer: The labels and volume associated to this form online, must match the labeled packages being presented to the USPS® employee with this form.

2019-06-27 NSL - Alley Cat 17-20 Fed Com #525H Devon CM# 41132.0002

Shipment Date:	06/27/2019
Shipped From:	
Name:	HOLLAND & HART LLP
Address:	110 N GUADALUPE ST # 1
City:	SANTA FE
State:	NM ZIP+4® 87501

Type of Mail	Volume
Priority Mail Express®*	
Priority Mail®	0
First-Class Package Service®	
Returns	
International*	
Other	16
Total	16

^{*}Start time for products with service guarantees will begin when mail arrives at the local Post Office™ and items receive individual processing and acceptance scans.

B. USPS Action

Note to RSS Clerk:

- 1. Home screen > Mailing/Shipping > More
 2. Select Shipment Confirm
 3. Scan or enter the barcode/lebel and the screen of the sc
- Scan or enter the barcode/label number from PS Form 5630
- Confirm the volume count message by selecting Yes or No
 Select Pay and End Visit to complete transaction

USPS EMPLOYEE: Please scan upon pickup or receipt of mail. Leave form with customer or in customer's mail receptacle.

USPS SCAN AT ACCEPTANCE

9275 0901 1935 6200 0015 3606 62



Name and Address of Cond					Firm	Firm Mailing Book For Accountable Mail	g Boo	k Fo	rAcc	ounta	ble f	ie I
value and Audiess of Serider	Check type of mail or service											
Holland & Hart LLP	☐ Adult Signature Required ☐ Priority Mail Express											
110 N Guadalupe St # 1	☐ Adult Signature Restricted Delivery ☐ Registered Mail	Affix C	the Horse									
Santa Fe NM 87501	[O XIIIX	Allix Starrip Here	1000								
	☐ Certified Mail Restricted Delivery Merchandise	certifical	certificate of mailing or for	audiai or for								
		addition	additional copies of this receipt). Postmark with Date of Bosoint	nis receipt).								
	☐ Insured Mail ☐ Signature Confirmation ☐ Priority Mail ☐ Restricted Delivery			or neceipt.								
USPS Tracking/Article Number	Addressee (Name, Street, City, State, & ZIP Code TM)	Postage (E)	(Extra Handling Service) Charge	Actual Value if Registered	Insured Di	Due ASR Sender if Fee	ASRD	P. P	R Fee	SC SC Fee F	SCRD	SH
1. 9214 8901 9403 8385 4559 85	BY ROYALTY LTD CO 327 W MAIN ARTESIA NM 88210	0.50	ree		5	2				_		
	01 200 MA LATOR TABLE TO THE TOTAL TABLE	0.50							1.60			
			ŧΠ									
2. 9214 8901 9403 8385 4559 92	CHISOS MINERALS LLC 1111 BAGBY ST STE 2150 HOUSTON TX 77002	0.50 3.50	-						1.60		+	
			U\$							-		
1			000			_					197	
3. 9214 8901 9403 8385 4560 05	CORNERSTONE FAMILY TRUST PO BOX 658 PEYTON CO 80631	0,50 3,50	-				Aie		1.60	1300	Vitar	
			\$ 40			pə	\! ə(U.	na r	
4 00214 8000 0000 0000 4500 40			A.(A COLUMN		A				
	CROWNROCK MINERALS LP PO BOX 61833 MIDLAND TX 78710	0.50 3.50				be		ΛEi	9€Q1		_	Bu:
			e p			- A 9.1		llad	ece			mar
5. 9214 89n1 94n3 8385 456n 20		+	+			(13)	\dashv	ř	A	_		20
	EOG RESOURCES ASSETS LLC 104 S 4TH ST ARTESIA NM 86210	0.50 3.50				isng	-	letei	₫7U:	ire C		l isic
			Reg			IS 1		4156	rea			and
6. 9214 8901 9403 8385 4560 36	GEORGE G VAUCHT JR PO BOX 13557 DENVER CO 80201-3557	0.50 3.50	0 see a see			lubA	ı bis 1	H	1.60	-	100 s	
			!LĜ€				inp			4114	(n)	
7. 9214 8901 9403 8385 4560 43	JAREED PARTNERS LTD PO BOX 51451 MIDLAND TX 79710-1451	0.50 3.50					¥		1.60	C 1476 5	Plifite	
			juilb								`	
8. 9214 8901 9403 8385 4560 50	XIMBELL ROYALTY HOLDINGS, LLC PO BOX 671099 DALLAS TX 75367	0.50 3.50							1.60			T
Total Number of Pieces Listed by Sender Received at Post Office	Postmaster, Per (Name of receiving employee)										-	
PS Form 3877 , April 2015 (Page 1 of 2)	Complete in Ink	cy Notice:	For more in	Privacy Notice: For more information on USPS privacy policies, visit usps.com/privacypolicy.	n USPS pri	vacy po	icies, 1	isit u	sps.co	m/priva	зсуро	icy.

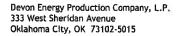
UNITED STATES	POSTAL SERVICE®

Name and Address of Otto						证	Firm Mailing Book For Accountable Mail	iling	Book	F	Δυυ	4	1014	Mo.
radica and Address of Sender	Check type of mail or service													
Holland & Hart LLP	☐ Adult Signature Required ☐ Priority Mail Express													
110 N Guadalupe St # 1	☐ Adult Signature Restricted Delivery ☐ Registered Mail	Affi	Affix Stamp Here) Here										
Salita re NIVI 87 50 I	A Certified Mail Restricted Delivery Merchandise	(if iss certii	sued as a ficate of n	(if issued as an international certificate of mailing or for	ional for									
	Collect on Delivery (COD)		ional cop Imark wii	additional copies of this receipt). Postmark with Date of Receip	additional copies of this receipt). Postmark with Date of Receipt.									
USPS Tracking/Article Number	☐ Priority Mail Restricted Delivery													
	Addressee (Name, Street, City, State, & ZIP Code™)	Postage	(Extra Service)	Handling Charge	Actual Value Ir	Insured Salue S	Due Sender if	ASR /	ASRD F	RD Fee	RR Fee	SC S	SCRD	SH
9. 9214 8901 9403 8385 4560 67	KINGDOM INVESTMENTS LIMITED 2101 CEDAR SPRINGS RD STE 600 DALLAS	0.50	3.50				000		1	+	\dashv			
	TX 75201	3	00.5							-	1.60			
				T,							_			
10 0000 1000 1000 1000 1000				ani										
10. 9214 6901 9403 8385 4560 74	ONRR PO BOX 25627 DENVER CO 80225-0627	0.50	3.50	εV					T	-	1.60	1	+	
				Uį (Λ.	
1				00							_		16.	
11. 9214 8901 9403 8385 4560 81	PAUL R BARWIS PO BOX 230 MIDLAND TX 79702	0.50	3.50	q′o.			T	T	A.ie	+	1.60	1	AJI E	I
				93					ĐΛ		3	- Tenant		
				10.				pə.	(90		-	_	Da	
12. 9214 8901 9403 8385 4560 98	DALIT FURNANTIA			٨				115		Á	~ :	_	-	
	KAVE ENERGY INC PO BOX 3087 HOUSTON TX 77253-3087	0.50	3.50	a,				b	_	-	-	-	-	6ı
				UE.		-		⊕ -		A I I I	_	_	-	1110
				pe				- -	-		36	ju		Lie
13. 9214 8901 9403 8385 4561 04	SHARBRO ENERGY LLC PO BOX 840 ARTESIA NM 88210	0.50	3.50	i (a)				ng e	-	7 -	+	-		
				15!				už	_	_	_			181
				Se:) is			119	nge		 0e(
14. 9214 8901 9403 8385 4561 11	TAIRIS POVAITVILE DO DOV 4473) 기		+		Party State	\dashv		-			de
	TO DO NOT THE TO DO NOT THE ELM IX (SUBB-1477)	09:0	3.50	4 m				npi		_	1.60	-	20	
				ə£								_	911	
4F 0001 0001				i de					ip'	_		7.9	שנים	
15. 9214 8901 9403 8385 4561 28	VENDETTA ROYALTY PARTNERS LTD PO BOX 141638 AUSTIN TX 78714	0.50	3.50	ЧЭ				\vdash	1	1.60	 g		3,16	
				6u!								: 🔾	10	
16 0214 8004 0402 0205 2704 27				ip						_		_	_	
ro. 9214 8901 9403 8385 4561 35	New Mexico Bureau of Land Management 310 Dionosaur Trail Santa	0.50	3.50	ue						1.60		+		
	Fe NM 87508			H										
Listed by Sender Received at Post Office	Postmaster, Per (Name of receiving employee)									+	-	-	-	7

Privacy Notice: For more information on USPS privacy policies, visit usps.com/privacypolicy.

PS Form **3877**, April 2015 (Page 2 of 2) PSN 7530-02-000-9088

Complete in Ink





June 19, 2019

Mr. Leonard Lowe New Mexico Oil Conservation Division 1220 South Francis Drive Santa Fe, New Mexico 87505

RE:

Application for Nonstandard Location

Engineering Statement

Devon Energy Production Company, L.P.

Alley Cat 17-20 Fed Com 525H Lea County, New Mexico

Dear Mr. Lowe:

Devon Energy Production Company, L.P. respectfully requests administrative approval of a non-standard location for the Alley Cat 17-20 Fed Com 525H well referenced above to allow the completed interval to be less than 330 feet from the western boundary of the existing 320-acre horizontal spacing unit. The wells are located in the Sand Dunes; Bone Spring Pool (Pool Code 53805). It is Devon's responsibility as a prudent operator to maximize ultimate recovery and to minimize reserves left in the ground. This non-standard location will allow Devon Energy to optimize the development of the Leonard formation in the east half of sections 17 and 20 thereby increasing ultimate recovery of reserves and preventing waste of natural resources.

Sincerely,

Tyler Conner Reservoir Engineer





Kaitlyn A. Luck Associate Phone (505) 954-7286 KALuck@hollandhart.com

June 27, 2019

<u>VIA CERTIFIED MAIL</u> RETURN RECEIPT REQUESTED

TO AFFECTED PARTIES:

Re: Application of Devon Energy Production Company, L.P. for administrative approval of an unorthodox well location for its Alley Cat 17-20 Fed Com #525H Well in the E/2 E/2 of Sections 17 and 20, Township 23 South, Range 32 East, N.M.P.M., Lea County, New Mexico.

Ladies and Gentlemen:

Enclosed is a copy of the above-referenced application which was filed with the New Mexico Oil Conservation Division on this date. Any objection to this application must be filed in writing within twenty days from this date with the applicant and the New Mexico Oil Conservation Division, 1220 South St. Francis Drive, Santa Fe, New Mexico, 87505. If no objection is received within this twenty-day period, this application may be approved administratively by the Division.

If you have any questions about this application, please contact the following:

Katie Dean Devon Energy (405) 552-6659 Katie.Dean@dvn.com

Sincerely,

Kaitlyn A. Luck

ATTORNEY FOR DEVON ENERGY PRODUCTION

COMPANY, L.P.

Lowe, Leonard, EMNRD

From: Kaitlyn A. Luck <KALuck@hollandhart.com>

Sent: Thursday, June 27, 2019 3:03 PM

To: Lowe, Leonard, EMNRD
Cc: McMillan, Michael, EMNRD

Subject: [EXT] RE: NSL-XXXX-Devon Energy Production Co. LP_Alley Cat 17 20 Fed Com Well No. No. 525H **Attachments:** NSL-XXXX-Devon Energy Production Co. LP_Alley Cat 17 20 Fed Com Well No. No. 525H.PDF

Hi Leonard,

Sorry for the delay on our end, I was just waiting for the scanned copy to come back to me!

Thanks,

Kaitlyn

From: Lowe, Leonard, EMNRD < Leonard.Lowe@state.nm.us>

Sent: Thursday, June 27, 2019 2:26 PM

To: Kaitlyn A. Luck <KALuck@hollandhart.com>

Cc: McMillan, Michael, EMNRD <Michael.McMillan@state.nm.us> **Subject:** NSL Application Alley Cat 17 20 Fed Com Well No. No. 525H

Importance: High

Ms. Kaitlyn A. Luck,

Good afternoon.

I received a hardcopy of the NSL application for the subject well above.

Can you send me a PDF copy to me.

Thank you.

Leonard Lowe

Engineering Bureau

Oil Conservation Division

Energy Minerals and Natural Resources Department

1220 South St. Francis

Santa Fe, New Mexico 87505

Office: 505-476-3492 Cell: 505-930-6717 Fax: 505-476-3462

E-mail: <u>leonard.lowe@state.nm.us</u>

Website: http://www.emnrd.state.nm.us/ocd/