Additional

Information

Modified Location





January 24, 2020

NEW MEXICO OIL CONSERVATION DIVISION

Engineering Bureau – UIC Program

Gentlemen:

Trove Energy and Water, LLC, Hobbs, New Mexico, wishes to amend the location in a previously submitted C-108 application to the New Mexico Oil Conservation Division to drill and complete for salt water disposal the WLC South Federal SWD Well No.3. The C-108 was submitted to the OCD in April 2019, presented at hearing on September 5, 2019 and remains under review. The well will remain in Section 26, Township 26 South, Range 33 East in Lea County, New Mexico.

AS A RESULT OF A RECENT ONSITE BLM INSPECTION, TROVE WILL RELOCATE THIS WELLSPOT APPROXIMATELY 400 FEET TO THE NORTH AND WEST OF THE ORIGINAL SPOT.

Old Spot: 1420' FSL x 15' FEL

NEW SPOT: 1768' FSL x 240' FEL

No other material changes are proposed for the subject application or well.

All affected parties were re-notice by letter via U.S. certified mail and a legal notice will be published on 1/25/2020 in the Hobbs News Sun in Hobbs, New Mexico.

We hereby request that the location be amended as supported by the documents included herein. Please don't hesitate to contact us if you have any questions.

Thank you for your attention in this matter.

Best regards,

Ben Stone, SOS Consulting, LLC

Agent for Trove Energy and Water, LLC

Cc: Application File

WLC South Federal SWD Well No.3

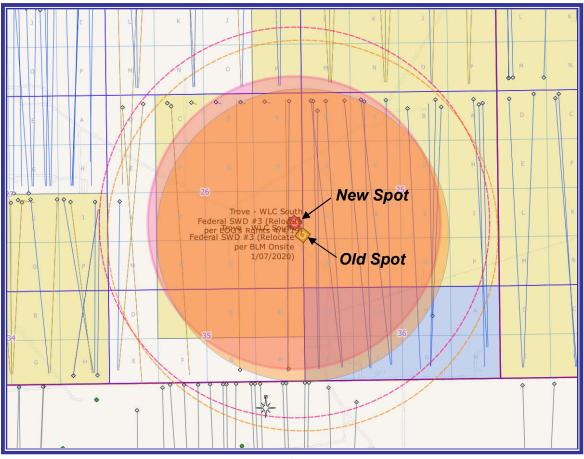
C-108 - LOCATION AMENDMENT

On January 7, 2020 Trove Energy and Water accompanied BLM personnel from the Carlsbad Field Office to conduct an onsite inspection pursuant to Notice of Staking (NOS) requirements. On the ground, it was discovered that;

There is a pipeline right-of-way that was narrowly overlapped by the proposed location.

This factor forced the move of Trove's proposed SWD well spot to the north and west to accommodate the right-of-way. A site was selected based on onsite conversations with BLM personnel.

Therefore, Trove proposes moving the location <u>from</u> 1420' FSL x 15' FEL <u>to</u> **1768' FSL x 240' FEL**. *This is move does not change the AOR significantly nor does it affect any additional persons, parties or interests.* New survey stakes were placed.





WLC South Federal SWD Well No.3 – Affected Parties Plat _____

(Attachment to NMOCD Form C-108, Application for Authority to Inject.)

SENW (F)	SWNE (G)	SENE (H)	SWAWY (E)	SENW (F)	SAME (G)	契NE (H)	SWWW (E)	SENW (F)	SWNE (G)	SEME (H)	L2	SENW (F)	SWNE (G)
30-025-42H NE SW (K)	NWSE (J)	NESE (1)	W/SW (L)	NESW (K) 30-015-	T.2	HESE (I)	(F) [3 ^{NESW}	NWSE (J)	SESE (1)	L3	30-025-33973 (R)	30-025-085 (5) 9 14992
SESW (N)	30-02528209	SESE (P)	SWSW (M) 30-025-4410 025-44114	30-025-08424 (Ñ) 30-025-440 30-025-44097	50/5E (O) 98 39.05 440	SESE (P) 17530-025-44074 025-44073 30	SWSW 30-025-44753 025-44755	SESW (N) 30-025-447	SAVSE (O) 5 30-025-4483	SESE (P) 330-025-64832	L4	SESW (N)	SWSE (O)
NEWW (C)	NWITE (B)	NENE O	5 30-625 NVMOV (D)	30-025-43569 43568 (C)	30-025-43579 30-025-43571 NWME (B)	10-025-41572 (IENE (A.)	MANAY (D)	10-025-01425 (E)	30-025-39743 160-02 (B)	NENE (A)	LI	NENW 3402 (C)	(n NAME NAME gald(B)
SENW (F) (5494 9	30-025-34166 (0) 5-4312830-025-420 10-025-42044 3	30-025-4339 SENC (H) 4530-025-43815 3 0-025-4114-30-02	(A)	F.3	SWIEL (G)	SENE (H)	9.000W \$6-02.5-410 &	IEAU SENW NO (F)	T.2	(A) EVE	L2	SENW (F)	
NESW (K)	NWSE (J)	30-025-08428	MASSW (L)	NESW (K)	30-025-25005 (5)	MESE (I)	IMSW (L)	NESW (K)	(1) NWISE	NESE (1)	L3	NESW (K)	I (J)
SESW (N)	30-025-29302 (&)	T.1	SWSW (M)	SESW (N)	30-023-0843 (0)	1,3000	SAYSAY (M)	SESW (N)	30-923-23932 (8)	SESE (P)	L4	SESW (N)	SWSE (O)
NEMV (C)	NOWNE (B)	NENE (A)	NAMAY (D)	NENW	NAME (B)	NENE (A)	tN/tN/y ED-1	(88)W (16)	Missie (B.)	1606	61	NEWV (C)	NWNE (B.)
L 3 5-44169 \$30-025-4426	L2 30-025-443 230-025-44391 30	L 1 90 30-025-4439 0-025-44393	30-025 4018 30-025 42983	L3 30-025-4021	L2 30	L 1 -025-4357339-025	4101450-025-429 10-025-43015	84 30-025-432 83 0-02 5 802 30-02 5	27, 30-025-43701 43-925	30-125-410 0-025-47019 20-025-3974 43-442 30-02	20 L 2 30-025-44762 5-44767 30-1	L 3 30-025-44769 025-44768 30	L 4 30-025-4 -025-44763
	1	30	025-40215		T.	5	Tex	xas			3373 8		
						} }							



– LEGEND ——

T.1 – NMNM-121490 – EOG Resources, Inc. T.4 – VC-0025-0001 – EOG Resources, Inc.

T.2 – NMNM-122622 – EOG Resources, Inc. T.5 – Texas – Texas Railroad Commission

T.3 – NMNM-0002965A – ConocoPhillips Company T.6 – NMNM-125653 – Battle Axe Ranch, LLC

DISTRICT I 1625 N. French Dr., Hobbs, NM 88240 Phone (575) 393-8161 Fax: (575) 393-0720 DISTRICT II 811 S. First St., Artesia, NM 88210 Phone (575) 748-1283 Fax: (575) 748-9720 DISTRICT III

State of New Mexico Energy, Minerals and Natural Resources Department

Form C-102 Revised August 1, 2011

Submit one copy to appropriate District Office

OIL CONSERVATION DIVISION 1220 South St. Francis Dr. Santa Fe, New Mexico 87505

1000 Rio Brazos Rd., Aztec, NM 87410 Phone (606) 334-6178 Fax: (605) 334-6170 DISTRICT IV 1220 S. St. Francis Dr., Santa Fe, NM 87505 Phone (505) 478-3460 Fax: (505) 478-3482

Dedicated Acres

Joint or Infill

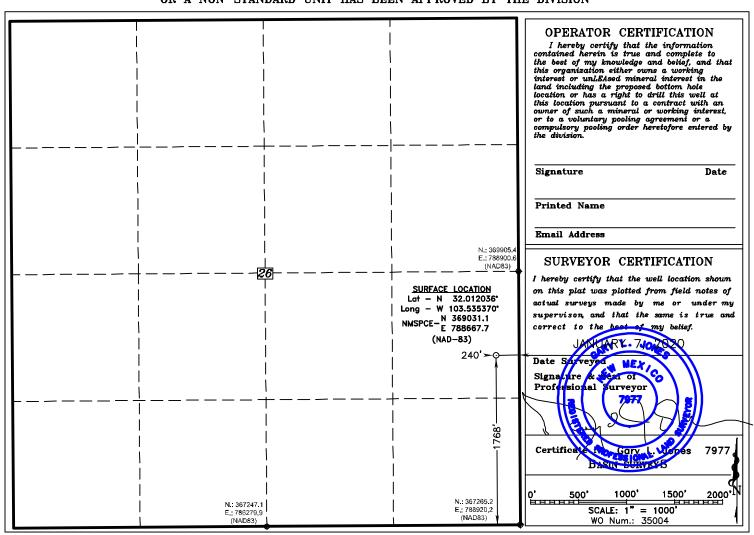
Consolidation Code

□ AMENDED REPORT

			WELL LO	CATION	AND A	CREAG	E DEDICATION	ON PLAT		1121 0111
API Number				Pool Code		Pool Name				
Property Code				Well Number						
				3						
OGRID No.			7	Elevation 3328'						
					Surfac	e Locat	ion			
UL or lot No.	Section	Township	Range	Lot Idn	Feet from	m the	North/South line	Feet from the	East/West line	County
l	26	26 S	33 E		17	68	SOUTH	240	EAST	LEA
Bottom Hole Location If Different From Surface										
UL or lot No.	Section	Township	Range	Lot Idn	Feet from	m the	North/South line	Feet from the	East/West line	County
			-							

NO ALLOWABLE WILL BE ASSIGNED TO THIS COMPLETION UNTIL ALL INTERESTS HAVE BEEN CONSOLIDATED OR A NON-STANDARD UNIT HAS BEEN APPROVED BY THE DIVISION

Order No.





Years of Quality Service

January 23, 2020

NOTIFICATION TO INTERESTED PARTIES via U.S. Certified Mail – Return Receipt Requested

To Whom It May Concern:

Trove Energy and Water, LLC, Hobbs, New Mexico, is amending the location in a previously submitted C-108 application to the New Mexico Oil Conservation Division to drill and complete for salt water disposal the WLC South Federal SWD Well No.3. <u>The C-108 was submitted to the OCD in April 2019</u>, presented at hearing on September 5, 2019 and remains under review. The well will remain in Section 26, Township 26 South, Range 33 East in Lea County, New Mexico.

AS A RESULT OF A RECENT ONSITE BLM INSPECTION, TROVE WILL RELOCATE THIS WELLSPOT APPROXIMATELY 400 FEET TO THE NORTH AND WEST OF THE ORIGINAL SPOT.

Old Spot: 1420' FSL x 15' FEL

NEW SPOT: 1768' FSL x 240' FEL

The New Mexico OCD requires this adjustment to be fully re-noticed including legal publication. The legal notice was published in the Hobbs News-Sun, Hobbs, New Mexico on or about January 24, 2018.

No other material changes are proposed for the subject application or well.

Please don't hesitate to contact us if you have any questions.

Thank you for your attention in this matter.

Best regards,

Ben Stone, SOS Consulting, LLC

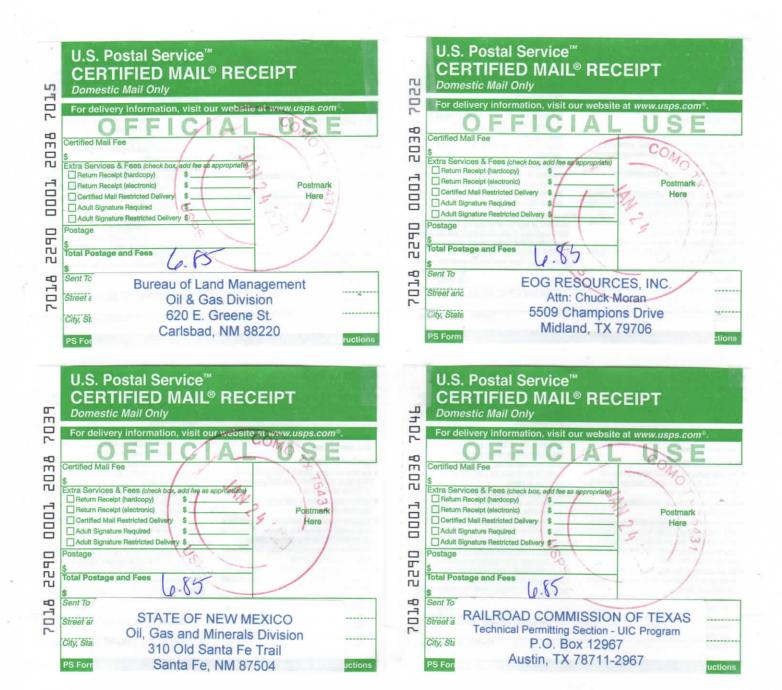
Agent for Trove Energy and Water, LLC

Cc: Application File

C-108 - Item XIV

Proof of Notice - Certified Mail Receipts

WLC South Fed SWD #3 - Amendment Only 1/24/2020



LEGAL NOTICE JANUARY 25, 2020

Trove Energy and Water, LLC, 1919 North Turner, Hobbs, NM 88240, is filing an AMENDMENT to its previously filed Form C-108 (Application for Authority to Inject) with the New Mexico Oil Conservation Division seeking administrative approval for a salt water disposal well. After onsite surveys, the proposed well, the WLC South Federal SWD Well No.3 is being relocated approximately 400 feet from 1420' FSL x 15' FEL to 1768' FSL x 240 FEL, Section 26, Township 26 South, Range 33 East, Lea County, New Mexico; approximately 21.2 miles west/ southwest of Jal, NM. There are no other material changes to the application and the area of review is identical.

Produced water from area production will be commercially disposed into the Devonian, Silurian and Fusselman formations at a maximum interval depth of 17,750' to 19,015' at a maximum surface pressure of 3550 psi and a rate limited only by such pressure. Mudlogging and e-logs will confirm final interval depths.

Interested parties wishing to object to the proposed application must file with the New Mexico Oil Conservation Division, 1220 St. Francis Dr., Santa Fe, NM 87505, (505)476-3460 within 15 days of the date of this notice. Additional information may be obtained from the applicant's agent, SOS Consulting, LLC, (903)488-9850 or, email info@sosconsulting.us.

#35117

Advertising Invoice

Hobbs Daily News-Sun

201 N Thorp P. O. Box 850 Hobbs, NM 88241

Phone: 575-393-2123 Fax: 575-397-0610

URL: www.hobbsnews.com

BEN STONE SOS CONSULTING, LLC. P.O. BOX 300 COMO, TX 75431 Customer #: 67104417

Phone: (903)488-9850

Date: 01/24/2020

Ad #: 00238670

Salesperson: Ad Taker: Kayla

Class: 672

Sort Line: 35117 SECTION 15

Ad Notes:

Description	Amount
AFF2 Affidavits (Legals)	6.25
BOLD bold	1.00
	4.45
07 07 Daily News-Sun 2020-01-25	58.08

Ad Text:

LEGAL NOTICE JANUARY 25, 2020

Trove Energy and Water, LLC, 1919 North Turner, Hobbs, NM 88240, is filing an AMENDMENT to its previously filed Form C-108 (Application for Authority to Inject) with the New Mexico Oil Conservation Division seeking administrative approval for a salt water disposal well. After onsite surveys, the proposed well, the WLC South Federal SWD Well No.3 is being relocated approximately 400 feet from 1420' FSL x 15' FEL to 1768' FSL x 240 FEL, Section 26, Township 26 South, Range 33 East, Lea County, New Mexico; approximately 21.2 miles west/ southwest of Jal, NM. There are no

Payment Reference:

null

Total Due	69.78
Prepaid:	null
Net:	69.78
Tax:	4.45
Total:	65.33