# NSL

## Initial

# Application

Received: 02/28/2020

KKUSM-200228-NSL000

Revised March 23, 2017

			1							
RECEIVED: 02/28/2020	WIEWER: KMS	TYPE: NSL-8015	APP NO:	pKS2006330131						
1220	NEW MEXICO OI - Geological & ) South St. Francis	BOVETHIS TABLE FOR OCD DIVISION USED L CONSERVATION Engineering Bure Drive, Santa Fe, 1	au – NM 87505							
ADMINISTRATIVE APPLICATION CHECKLIST THIS CHECKLIST IS MANDATORY FOR ALL ADMINISTRATIVE APPLICATIONS FOR EXCEPTIONS TO DIVISION RULES AND										
		ROCESSING AT THE DIVISION								
Applicant: Marathon Oil Permian I	LC		OGR	D Number: <u>372098</u>						
Well Name: Honey Mustard 22 W	XY Fed Com 6H		API:_3	0-0XX-PENDING						
Pool: Purple Sage; Wolfcamp (Gas)			Pool (	Code: <u>98220</u>						
	INC	DICATED BELOW	) PROCESS	THE TYPE OF APPLICATION						
	g Unit – Simultaneo NSP <sub>(PROJECT AR</sub> or [1] or [11] – Storage – Measur CTB □PLC	ous Dedication (FA) DNSP(PRORAT								
2) NOTIFICATION REQUIRE A. Offset operator B. Royalty, overric C. Application red D. Notification an E. Notification an F. Surface owner	s or lease holders ling royalty owners quires published no d/or concurrent ap d/or concurrent ap pove, proof of notif	which apply. , revenue owners tice pproval by SLO	PPR	FOR OCD ONLY Notice Complete Application Content Complete						
3) <b>CERTIFICATION:</b> I hereb administrative approve understand that <b>no act</b> notifications are submit	l is <b>accurate</b> and <b>c</b> <b>Ion</b> will be taken o	omplete to the bes n this application u	st of my kno	wledge. I also						
Note: Stateme	nt must be completed by	an individual with manage	erial and/or sup	ervisory capacity.						

Deana M. Bennett

Print or Type Name

mit

Signature

February 28, 2020

Date

505-848-1800

Phone Number

deana.bennett@modrall.com

e-mail Address





February 28, 2020

Deana M. Bennett 505.848.1834 dmb@modrall.com

Adrienne Sandoval, Director Oil Conservation Division New Mexico Department of Energy, Minerals and Natural Resources 1220 South Saint Francis Drive Santa Fe, New Mexico 87505

Re: Application of Marathon Oil Permian LLC for administrative approval of unorthodox well location Honey Mustard 22 WXY Fed Com 6H well located in the W/2 of Section 22, Township 24 South, Range 28 East, NMPM, Eddy County, New Mexico.

Dear Director Sandoval:

Marathon Oil Permian LLC ("Marathon"), OGRID Number 372098, is seeking administrative approval of an unorthodox well location ("NSL") for the **Honey Mustard 22 WXY Fed Com 6H well** (the "Well") to be completed within the Purple Sage Wolfcamp Gas Pool (Pool ID: 98220) underlying the W/2 of Section 22, Township 24 South, Range 28 East, NMPM, Eddy County, New Mexico. A C-102 for the Well is attached as Exhibit A, along with additional maps showing the vicinity and the affected tracts. This is a horizontal well that will be drilled as follows:

- <u>Surface Hole Location</u>: 479' from the South line and 1019' from the West line of Section 22;
- <u>First Take Point</u>: 100' from the South line and 2178' from the West line of Section 22;
- <u>Last Take Point and Bottom Hole Location</u>: 100' from the North line and 2178' from the West line of Section 22.

Marathon has included as Exhibit B a letter explaining why this application is needed. Marathon also provides a midland map of this area, attached as Exhibit C.

This well will produce from the Purple Sage Wolfcamp Gas Pool (Pool ID: 98220). The special pool rules establish 330' foot setback requirements. The completed interval for the proposed well is closer than 330' from the boundary

Modrall Sperling Roehl Harris & Sisk P.A.

500 Fourth Street NW Suite 1000 Albuquerque, New Mexico 87102

PO Box 2168 Albuquerque, New Mexico 87103-2168

Tel: 505.848.1800 www.modrall.com of the spacing unit. The unorthodox location will encroach towards the SW/4 of Section 15 and the NW/4 of Section 27 of Township 24 South, Range 28 East.

Marathon is providing notice to the working interest owners in the SW/4 of Section 15, Township 24 South, Range 28 East and the NW/4 of Section 27 of Township 24 South, Range 28 East. Marathon has confirmed that the tracts adjoining the spacing unit by a corner are more the 330' away from the unorthodox locations requested. Marathon is also providing notice to the Bureau of Land Management and State Land Office as owners of the minerals in the NW/4 of Section 27. Proof of mailing, along with a copy of the notice letter sent to affected parties, is attached hereto as Exhibit D.

Your attention to this matter is appreciated.

Sincerely,

Dean M. BmAA

Deana M. Bennett Attorney for Marathon Oil Permian LLC

District I 1625 N. French Dr., Hobbs, NM 88240 Phone: (575) 393-6161 Fax: (575) 393-0720 <u>District II</u> 811 S. First St., Artesia, NM 88210 Phone: (575) 748-1283 Fax: (575) 748-9720 <u>District III</u> 1000 Rio Brazos Road, Aztec, NM 87410 Phone: (505) 334-6178 Fax: (505) 334-6170 <u>District IV</u> 1220 S. St. Francis Dr., Santa Fe, NM 87505 Phone: (505) 476-3460 Fax: (505) 476-3462 State of New Mexico Energy, Minerals & Natural Resources Department OIL CONSERVATION DIVISION 1220 South St. Francis Dr. Santa Fe, NM 87505 Form C-102 Revised August 1, 2011 Submit one copy to appropriate District Office

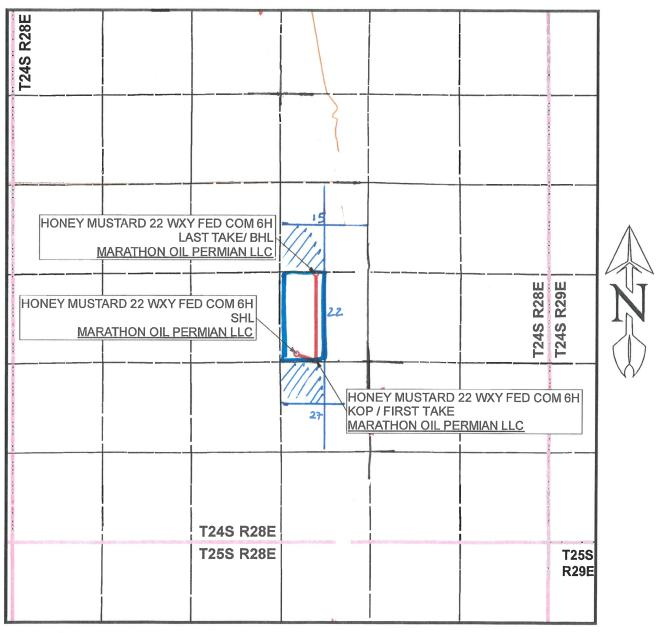
AMENDED REPORT

WELL LOCATION AND ACREAGE DEDICATION PLAT												
<sup>1</sup> API Number <sup>2</sup> Po					2							
				98220		PURPLE SAGE; WOLFCAMP (GAS)						
<sup>4</sup> Property C	Code			<sup>5</sup> Property Name					<sup>6</sup> Well Number			
			H	ONEY N	<b>AUSTARD</b> 2	2 WXY FED	COM		6H			
<sup>7</sup> OGRID N	√o.				<sup>8</sup> Operator	Name			<sup>9</sup> Elevation			
37209	8			MARA	THON OIL	PERMIAN LL	,C		2998'			
<sup>10</sup> Surface Location												
UL or lot no.	Section	Township	Range	Lot Idn	Feet from the	North/South line	Feet from the	Eas	t/West line Coun			
M	22	24S	28E		479	SOUTH	1019	WE	ST	EDDY		
	" Bottom Hole Location If Different From Surface											
UL or lot no.	Section	Township	Range	Lot Idn	Feet from the	North/South line	Feet from the	Eas	ast/West line County			
C	22	24S	28E	100 NORTH 2178 WEST					EDDY			
<sup>12</sup> Dedicated Acres	13 Joint o	r Infill <sup>14</sup> C	onsolidation	nsolidation Code <sup>15</sup> Order No.								
320.0												

No allowable will be assigned to this completion until all interests have been consolidated or a non-standard unit has been approved by the division.

SI NOLLDARS SI NOLLDARS SI NOLLDARS LAST TAKE/ BHL B C C C C C C C C C C C C C	I hereby certify that the information contained herein is true and complete to the best of my knowledge and belief, and that this organization either owns a working interest or unleased mineral interest in the land including the proposed bottom hole location or has a right to drill this well at this location pursuant to a contract with an owner of such a mineral or working interest, or to a voluntary pooling agreement or a compulsory pooling order heretofore entered by the division.
2178'         465'         A - X: 618435.00' / Y: 435137.87           B - X: 618435.00' / Y: 4455137.87         B - X: 618435.00' / Y: 4455137.87           SECTION 21         C - X: 621044.41' / Y: 440522.49           SECTION 21         C - X: 621044.41' / Y: 440514.29           SECTION 21         C - X: 621044.41' / Y: 440514.29           SECTION 21         C - X: 621044.41' / Y: 440514.29           SECTION 21         SECTION 21           SECTION 22         SECTION 22           SECTION 22         SECTION 22           SECTION 22         SECTION 22 </td <td>Signature     Date       Printed Name    </td>	Signature     Date       Printed Name
Image: Sharpharman state         Image:	<sup>18</sup> SURVEYOR CERTIFICATION I hereby certify that the well location shown on this plat was plotted from field notes of actual surveys made by me or under my supervision, and that the
2178'         KOP / FIRST TAKE POINT           A         D           A         D           KOP / FIRST TAKE POINT           100' FSL 2178' FWL, SECTION 22           NAD 83, SPCS NM EAST           X:620611.80' / Y:435243.06'           LAT:32.19630077N / LON:104.07705279W           NAD 27, SPCS NM EAST           X:578428.17' / Y:435184.62'           LAT:32.19617890N / LON:104.07656119W           X:578428.17' / Y:435184.62'           LAT:32.19617890N / LON:104.07656119W           X:578428.17' / Y:435184.62'           LAT:32.19617890N / LON:104.07656119W           X:619447.75' / Y:435619.28'           LAT:32.19647.75' / Y:435619.28'           LAT:32.19734254N / LON:104.08081309W           NAD 27, SPCS NM EAST           X:578264.15' / Y:435560.85'           LAT:32.19722074N / LON:104.08032130W	Same is true and correct to the best of my belief. Date of Survey Signature little Sent of Professional Surveyor: Certificate Number

## VICINITY MAP



SEC. 22 TWP. 24-S RGE. 28-E SURVEY: N.M.P.M. COUNTY: EDDY OPERATOR: MARATHON OIL PERMIAN LLC DESCRIPTION: 479' FSL & 1019' FWL ELEVATION: 2998' LEASE: HONEY MUSTARD 22 FED COM U.S.G.S. TOPOGRAPHIC MAP: MALAGA, NM.

m = Affected tracts



1 " = 1 MILE



SHEET 3 OF 3

PREPARED BY: R-SQUARED GLOBAL, LLC 1309 LOUISVILLE AVENUE, MONROE, LA 71201 318-323-6900 OFFICE JOB No. R3935\_003



Billy Moore Reservoir Engineer

Marathon Oil Permian LLC 5555 San Felipe Street Houston, TX 77056 713.296.1883 bsmoore@marathonoil.com

Adrienne Sandoval Director - NMOCD 1220 South Saint Francis Drive Santa Fe, NM 87505

Re: Non-Standard Location Application Honey Mustard 22 WXY Fed Com 6H Eddy County, New Mexico

Dear Ms. Sandoval,

Marathon Oil Permian LLC respectfully requests administrative approval of the non-standard location for the Honey Mustard 22 WXY Fed Com 6H well, to be drilled in Purple Sage; Wolfcamp (Gas) pool (98220). Marathon plans for this well to have a first take point at 100' FSL and 2,178' FWL of Section 22, and last take point at 100' FNL and 2,178' FWL of Section 22, which is closer to the unit line than allowed under the subject field rules. Marathon requests this non-standard location because the placement conforms to the first and last take points of the other wells in the section. This spacing best fits into the spacing for the other wells in the development plan of the entire section and we believe that it will result in the greatest recovery of reserves.


Thank you for your consideration. Should you have any questions please contact me at (713) 296-1883.

Sincerely,

Billy S. Moth

Billy Moore Reservoir Engineer Permian Asset









February 28, 2020

VIA CERTIFIED MAIL

**RETURN RECEIPT REQUESTED** 

### **TO AFFECTED PARTIES**

Re: Application of Marathon Oil Permian LLC for administrative approval of unorthodox well location Honey Mustard 22 WA Fed Com 2H well located in the W/2 of Section 22, Township 24 South, Range 28 East, NMPM, Eddy County, New Mexico.

Re: Application of Marathon Oil Permian LLC for administrative approval of unorthodox well location Honey Mustard 22 WXY Fed Com 6H well located in the W/2 of Section 22, Township 24 South, Range 28 East, NMPM, Eddy County, New Mexico.


Re: Application of Marathon Oil Permian LLC for administrative approval of unorthodox well location Honey Mustard 22 WXY Fed Com 8H well located in the W/2 of Section 22, Township 24 South, Range 28 East, NMPM, Eddy County, New Mexico.

Ladies and Gentlemen:

Enclosed in the notice are copies of the above referenced applications filed with the New Mexico Conservation Division on this date. Any objections that you have to this application must be filed in writing with the New Mexico Oil Conservation Division, 1220 South St. Francis Drive, Santa Fe, New Mexico 87505, within twenty (20) days from the date the Division receives the above referenced application may be administratively approved by the Division.

If you have any questions concerning this application, please contact:

Jeffrey Broussard Land Professional Marathon Oil Permian LLC 713.296.3159 (Office) jbroussard1@marathonoil.com



Deana M. Bennett 505.848.1834 dmb@modrall.com

Modrall Sperling Roehl Harris & Sisk P.A.

500 Fourth Street NW Suite 1000 Albuquerque, New Mexico 87102

PO Box 2168 Albuquerque, New Mexico 87103-2168

Tel: 505.848.1800 www.modrall.com

.

If you have no objection to this application, please sign the waiver as indicated below and return the original. Your assistance and cooperation in this matter are appreciated.

Sincerely,

Deana M. Bennett

Attorney for Marathon Oil Permian LLC

## WAIVER

hereby waives objection to the above referenced Application for an Unorthodox Location for the **Honey Mustard 22 WA Fed Com 2H well** located in the W/2 of Section 22, Township 24 South, Range 28 East, NMPM, Eddy County, New Mexico.

Dated: \_\_\_\_\_

Signature

hereby waives objection to the above referenced Application for an Unorthodox Location for the **Honey Mustard 22 WXY Fed Com 6H well** located in the W/2 of Section 22, Township 24 South, Range 28 East, NMPM, Eddy County, New Mexico.

Dated: \_\_\_\_\_

hereby waives objection to the above referenced Application for an Unorthodox Location for the **Honey Mustard 22 WXY Fed Com 8H well** located in the W/2 of Section 22, Township 24 South, Range 28 East, NMPM, Eddy County, New Mexico.

Dated: \_\_\_\_\_

Signature

00
3
u.
<b>H</b>
_
<b>T</b>
5
2

Karlene Schuman Modrall Sperling Roehl Harris & Sisk P.A. 500 Fourth Street, Suite 1000 Albuquerque NM 87102

•

Type of Mailing: CERTIFIED MAIL 02/28/2020

Firm Mailing Book ID: 185588

Reference Contents	81363.191 HM Notice	81363.191 HM Notice	81363.191 HM Notice	81363.191 HM Notice	81363.191 HM Notice	81363.191 HM Notice	81363.191 HM Notice	81363.191 HM Notice	81363.191 HM Notice	81363.191 HM Notice	81363.191 HM Notice	81363.191 HM Notice	81363.191 HM Notice	81363.191 HM Notice
C <sub>0</sub> Re	81 Nc	81 Nc	81 Nc	81 NG	81 Nc	81 N	81 N	81 N 81	81 No	81 N	81 N	81 N	81 No	81 N
Rest.Del.Fee	\$0.00	\$0.00	\$0.00	\$0.00	\$0.00	\$0.00	\$0.00	\$0.00	\$0.00	\$0.00	\$0.00	\$0.00	\$0.00	\$0.00
RR Fee	\$1.70	\$1.70	\$1.70	\$1.70	\$1.70	\$1.70	\$1.70	\$1.70	\$1.70	\$1.70	\$1.70	\$1.70	\$1.70	\$1.70
Service Fee	\$3.55	\$3.55	\$3.55	\$3.55	\$3.55	\$3.55	\$3.55	\$3.55	\$3.55	\$3.55	\$3.55	\$3.55	\$3.55	\$3.55
Postage	\$1.80	\$1.80	\$1.80	\$1.80	\$1.80	\$1.80	\$1.80	\$1.80	\$1.80	\$1.80	\$1.80	\$1.80	\$1.80	\$1.80
Name, Street, City, State, Zip	OXY USA Inc. 5 Greenway Plaza, Suite 110 Houston TX 77046	Mewbourne Development Corporation PO Box 7698 Tyler TX 75711	Mid-Continent Energy Inc. 3400 Mid-Continent Tower 401 South Boston Tulsa OK 74103	CWM 2000-B, Ltd. PO Box 7698 Tyler TX 75711	3MG Corporation PO Box 7698 Tyler TX 75711	Mewbourne Oil Company PO Box 7698 Tyler TX 75711	Bureau of Land Management 301 Dinosaur Trail Santa Fe NM 87508	State of New Mexico Land Office 310 Old Santa Fe Trail Santa Fe NM 87501	KEITH B MASTERS D/B/A MASTERS ENERGY LLC 7500 RIALTO BLVD BLDG 2 #280 AUSTIN TX 78735	DINERO OPERATING COMPANY PO DRAWER 10505 MIDLAND TX 79702	AGS OIL AND GAS HOLDINGS 10 INVERNESS DRIVE E STE 155 ENGLEWOOD CO 80112	S K WARREN RESOURCES L L C PO BOX 470372 OK 74147 TULSA OK 74147	KAISER-FRANCIS OIL COMPANY 6733 S YALE PO BOX 21468 TULSA OK 74121	J & L RESOURCES INC 3126 SOUTH BOULEVARD SUITE 345 EDMOND OK 73013
USPS Article Number	9314 8699 0430 0069 3465 25	9314 8699 0430 0069 3465 32	9314 8699 0430 0069 3465 49	9314 8699 0430 0069 3465 56	9314 8699 0430 0069 3465 63	9314 8699 0430 0069 3465 70	9314 8699 0430 0069 3465 87	9314 8699 0430 0069 3465 94	9314 8699 0430 0069 3466 00	9314 8699 0430 0069 3466 17	9314 8699 0430 0069 3466 24	9314 8699 0430 0069 3466 31	9314 8699 0430 0069 3466 48	9314 8699 0430 0069 3466 55
Line	1	2	ξ	4	Ŷ	9	Г	×	6	10	11	12	13	14

Page 1 2020 Walz CertifiedPro.net

•

Karlene Schuman
Modrall Sperling Roehl Harris & Sisk P.A.
500 Fourth Street, Suite 1000
Albuquerque NM 87102

PS Form 3877

Type of Mailing: CERTIFIED MAIL 02/28/2020

Firm Mailing Book ID: 185588

<b>Reference</b> <b>Contents</b>	81363.191 HM Notice	81363.191 HM Notice			
CR	∞Z	∞Z			
Rest.Del.Fee	\$0.00	\$0.00	\$0.00	\$112.80	
RR Fee	\$1.70	\$1.70	\$27.20	Total:	
Service Fee RR Fee	\$3.55	\$3.55	\$56.80	Grand Total:	
Postage	\$1.80	\$1.80	\$28.80		
			Totals:		
					Dated:
Name, Street, City, State, Zip	SIEB RESOURCES INC PO BOX 1107 RICHMOND TX 77406	9314 8699 0430 0069 3466 79 S.K. Warren Resources LLC P.O. Box 470372 Tulsa OK 74147			es Postmaster: ce Name of receiving employee
USPS Article Number N	9314 8699 0430 0069 3466 62 SIEB RESOURCES INC PO BOX 1107 RICHMOND	99 0430 0069 3466 79 5 1 1			Total Number of Pieces Received at Post Office
<b>USPS A</b>	9314 86	9314 86			r of Pieces nder
Line	15	16			List Number of Pieces Listed by Sender

16

•