# Additional

# Information

1st extension request 7/27/2021



Years of Quality Service

July 26, 2021

New Mexico Oil Conservation Division 1220 South St. Francis Drive Santa Fe, New Mexico 87505

## **VIA EMAIL**

Attn: OCD Engineering Bureau

Re: Request to Extend Expiration Date for NMOCD Permit SWD-1879 for Probity SWD, LLC's McDonald South No.1, (API No.30-015-45672) located in Section 7, T26S-R29E, NMPM, Eddy County, New Mexico.

Dear Sirs or Madam,

Probity SWD, LLC maintains its intent to drill and complete the subject salt water disposal well.

The Covid-19 pandemic delayed much of Probity's planned operations for more than a year.

I have reviewed the subject Area of Review and there appears to be no changes to the area of review.

Probity is currently moving forward on its plans and as thing continue to recover, intends to complete this and other SWDs as business demands. We therefore request an appropriate <u>extension of one year</u> for the subject permit SWD-1879.

Please note that the APD expired recently and as instructed by OCD engineering staff, a C-101 is being submitted to reactive the existing API number.

If the staff has any questions, please do not hesitate to call or email me.

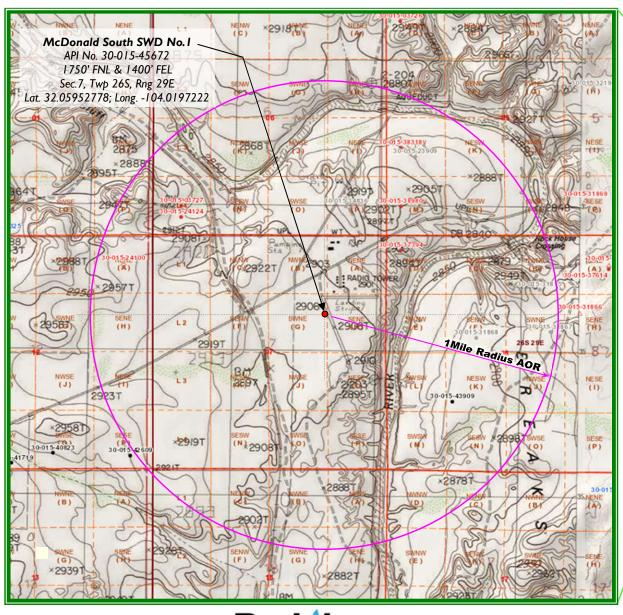
Best regards,

Ben Stone, SOS Consulting, LLC Agent for Probity SWD, LLC

Attachments: AOR Map, Well info, Original AOR Map; SWD-1879; Cc: Project file

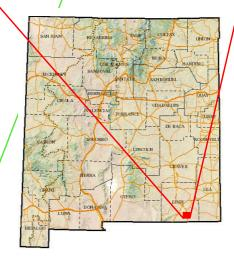
## McDonald South SWD Well No.1 - One Mile Area of Review / Overview Map

(Attachment to NMOCD Form C-108, Application for Authority to Inject.)



11.7 miles S/SE of Malaga, NM





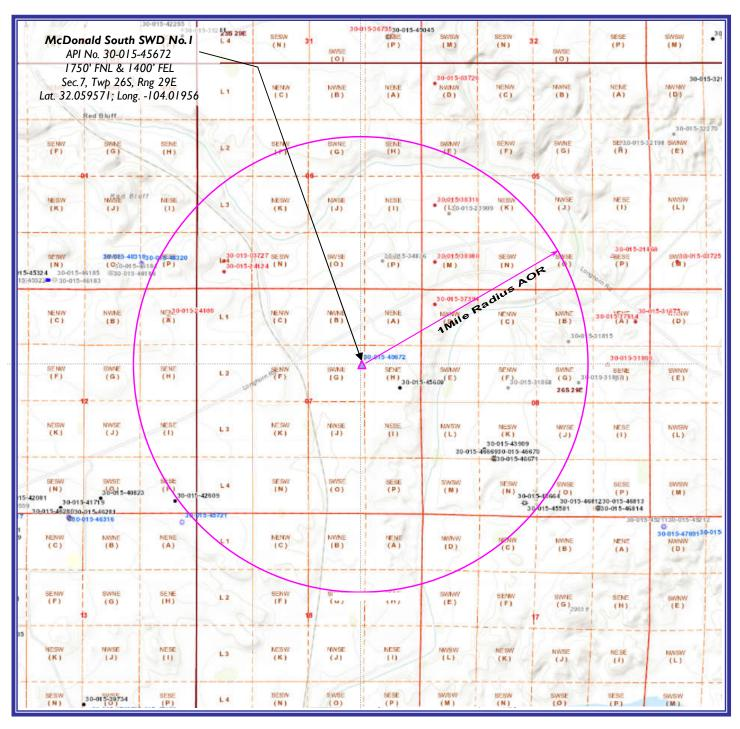
Eddy County, New Mexico



## McDonald South SWD Well No.1

## One Mile Area of Review Map

July 2021



Request of Extension of Expiration Date for Probity's SWD-1879

A review of the AOR indicates there are no substantial changes in wells or ownership and no material changes are proposed for the well.



## State of New Mexico Energy, Minerals and Natural Resources Department

Michelle Lujan Grisham Governor

Sarah Cottrell Propst Cabinet Secretary

**Todd E. Leahy, JD, PhD** Deputy Secretary

Adrienne Sandoval, Director Oil Conservation Division



Administrative Order SWD-1879 August 13, 2020

## ADMINISTRATIVE ORDER OF THE OIL CONSERVATION DIVISION

Pursuant to the provisions of Division Rule 19.15.26.8(B) NMAC, Probity SWD, LLC. ("the operator") seeks an administrative order for its McDonald South SWD No.1 ("the well") with a location of 1750 feet from the North line and 1400 feet from the East line, Unit letter G of Section 7, Township 26 South, Range 29 East, NMPM, Eddy County, New Mexico, for the purpose of commercial disposal of produced water.

## THE DIVISION DIRECTOR FINDS THAT:

The application has been duly filed under the provisions of Division Rule 19.15.26.8(B) NMAC and satisfactory information has been provided that affected parties have been notified and no objections have been received within the prescribed waiting period. The applicant has presented satisfactory evidence that all requirements prescribed in Division Rule 19.15.26.8 NMAC have been met and the operator is in compliance with Division Rule 19.15.5.9 NMAC.

<u>Application for Disposal in Devonian and Silurian Formations:</u> Due to the potential for the projected injection volume of the proposed well to impact an area greater than the one-half mile radius applied in Division Form C-108 and Division rule, the applicant has provided the following supplementary information:

- 1. Notification following Division Rule 19.15.26.8(B) NMAC for a radius of one mile from the surface location of the proposed well;
- 2. An expanded Area of Review for wells penetrating the disposal interval for a radius of one mile from the surface location of the proposed well; and
- 3. A statement by a qualified person assessing the potential of induced-seismic events associated with the disposal activities for the predicted service life of the proposed well.

## IT IS THEREFORE ORDERED THAT:

The applicant, Probity SWD, LLC. (OGRID 296278), is hereby authorized to utilize its McDonald South SWD No.1 (API 30-015-Pending) with a location of 1750 feet from the North line and 1400 feet from the East line, Unit letter G of Section 7, Township 26 South, Range 29 East, NMPM, Eddy County, for disposal of oil field produced water (UIC Class II only) through open-hole completion into an interval consisting of the Devonian and Silurian formations from

approximately 15,100 feet to approximately 15,700 feet. Injection will occur through internally-coated,  $5\frac{1}{2}$ -inch or smaller tubing within the  $9\frac{5}{8}$ -inch production casing and 5 inch or smaller tubing within the  $7\frac{5}{8}$ -inch liner with a packer set within 100 feet of the top of the disposal interval. This permit does not allow disposal into:

- 1. The Woodford Shale and formations above the lower contact of the Woodford Shale:
- 2. Formations below the Silurian formations including the Montoya formation and the Ellenburger formation (lower Ordovician); and
- 3. Any lost circulation intervals directly on top and obviously connected to these formations.

Prior to commencing disposal, the operator shall submit mudlog and geophysical logs information, to the Division's District geologist and Santa Fe Engineering Bureau, showing evidence agreeable that only the permitted formation is open for disposal including a summary of depths (picks) for contacts of the formations which the Division shall use to amend this order for a final description of the depth for the injection interval. If significant hydrocarbon shows occur while drilling, the operator shall notify the Division's District office and the operator shall be required to receive written permission prior to commencing disposal.

The operator shall <u>set surface casing 25 feet below the top of the Rustler anhydrite in order</u> to seal off protectable water.

The operator shall circulate to surface the cement for the 9\%-inch production casing.

If cement does not circulate on any casing string, the operator shall run a cement bond log ("CBL") or other log to determine top of cement and shall notify the Artesia District with the top of cement on the emergency phone number prior to continuing with any further cement activity with the proposed well. If cement did not tie back into the next higher casing shoe, the operator shall perform remedial cement job to bring cement, at a minimum, 200 feet above the next higher casing shoe.

The operator shall run a CBL (or equivalent) for the 7%-inch liner to demonstrate the placement of cement and the cement bond with the tie-in with 9%-inch production casing string. The operator shall provide a copy of the CBL to the Division's District office prior to commencing disposal.

Prior to commencing disposal, the operator shall obtain a bottom-hole pressure measurement representative of the open-hole completion. This information shall be provided with the written notice of the date of commencement of disposal.

## IT IS FURTHER ORDERED THAT:

The operator shall take all steps necessary to ensure that the disposed water enters only the approved disposal interval and is not permitted to escape to other formations or onto the surface. This includes the completion and construction of the well as described in the application and, if necessary, as modified by the District Supervisor.

After installing tubing, the casing-tubing annulus shall be loaded with an inert fluid and equipped with a pressure gauge or an approved leak detection device in order to determine leakage in the casing, tubing, or packer. The casing shall be pressure tested from the surface to the packer setting depth to assure casing integrity.

The well shall pass an initial mechanical integrity test ("MIT") prior to initially commencing disposal and prior to resuming disposal each time the disposal packer is unseated. All MIT procedures and schedules shall follow the requirements in Division Rule 19.15.26.11(A) NMAC. The Division Director retains the right to require at any time wireline verification of completion and packer setting depths in this well.

Without limitation on the duties of the operator as provided in Division Rules 19.15.29 and 19.15.30 NMAC, or otherwise, the operator shall immediately notify the Division's District II office of any failure of the tubing, casing or packer in the well, or of any leakage or release of water, oil or gas from around any produced or plugged and abandoned well in the area, and shall take such measures as may be timely and necessary to correct such failure or leakage.

If the disposal well fails a MIT or if there is evidence that the mechanical integrity of said well is impacting correlative rights, the public health, any underground sources of fresh water, or the environment, the Division Director shall require the well to be shut-in within 24 hours of discovery and the operator shall redirect all disposal waters to another facility. The operator shall take the necessary actions to address the impacts resulting from the mechanical integrity issues in accordance with Division Rule 19.15.26.10 NMAC, and the well shall be tested pursuant to Rule 19.15.26.11 NMAC prior to returning to injection.

The wellhead injection pressure on the well shall be limited to **no more than 3,020 psi.** In addition, the disposal well or system shall be equipped with a pressure limiting device in workable condition which shall, at all times, limit surface tubing pressure to the maximum allowable pressure for this well.

The Director of the Division may authorize an increase in tubing pressure upon a proper showing by the operator of said well that such higher pressure will not result in migration of the disposed fluid from the target formations. Such proper showing shall be demonstrated by sufficient evidence including but not limited to an acceptable step-rate test.

The operator shall notify the supervisor of the Division's District II office of the date and time of the installation of disposal equipment and of any MIT so that the same may be inspected and witnessed. The operator shall provide written notice of the date of commencement of disposal to the Division's District II office. The operator shall submit monthly reports of the disposal operations that includes number of days of operation, injection volume, and injection pressure on Division Form C-115, in accordance with Division Rules 19.15.26.13 and 19.15.7.24 NMAC.

The injection authority granted under this order is not transferable except upon Division approval. The Division may require the operator to demonstrate mechanical integrity of any injection well that will be transferred prior to approving transfer of authority to inject.

The Division may revoke this injection order after notice and hearing if the operator is in violation of Rule 19.15.5.9 NMAC.

The disposal authority granted herein shall terminate one (1) year after the effective date of this Order if the operator has not commenced injection operations into the subject well. One year after the last date of reported disposal into this well, the Division shall consider the well abandoned, and the authority to dispose will terminate *ipso facto*. The Division, upon written request mailed by the operator prior to the termination date, may grant an extension thereof for good cause.

Compliance with this Order does not relieve the operator of the obligation to comply with other applicable federal, state or local laws or rules, or to exercise due care for the protection of fresh water, public health and safety and the environment.

Jurisdiction is retained by the Division for the entry of such further orders as may be necessary for the prevention of waste and/or protection of correlative rights or upon failure of the operator to conduct operations (1) to protect fresh or protectable waters or (2) consistent with the requirements in this order, whereupon the Division may, after notice and hearing, terminate the disposal authority granted herein.

ADRIENNE SANDOVAL Director

AS/bl

cc: Oil Conservation Division – Artesia District Office

Attachment: C-108 well completion diagram



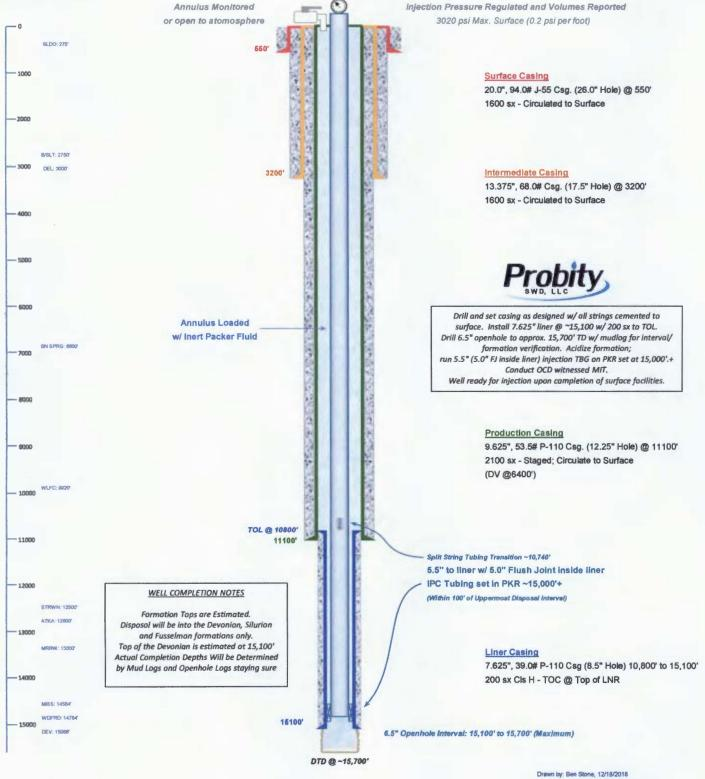
## WELL SCHEMATIC - PROPOSED McDonald South SWD Well No.1

#### API 30-015-xxxxx

1750' FNL & 1400' FEL, SEC. 7-T26S-R29E EDDY COUNTY, NEW MEXICO

### Proposed: SWD; Devonian-Silurian-Fusselman

Spud Date: 4/01/2019 SWD Config Dt: 5/15/2019



trawn by: Ben Stone, 12/18/2018



ELLBG: 16900\*