Protested SWD Application

By COG 8/20/21

Lamkin, Baylen, EMNRD

From: Engineer, OCD, EMNRD

Sent: Friday, August 20, 2021 4:01 PM

To: Lamkin, Baylen, EMNRD
Cc: Goetze, Phillip, EMNRD

Subject: FW: COG Operating LLC Objection to Anthem Water Solutions, LLC SWD

Attachments: 2021-08-19 COG Objection Caracara 232534 Fed SWD Well 1.pdf

Dean McClure
Petroleum Engineer, Oil Conservation Division
New Mexico Energy, Minerals and Natural Resources Department
(505) 469-8211

From: Ortiz, Lisa (LDZX) <Lisa.Ortiz@conocophillips.com>

Sent: Friday, August 20, 2021 3:44 PM

To: Engineer, OCD, EMNRD <OCD.Engineer@state.nm.us>; mtippen@anthemwsllc.com **Cc:** Munds-Dry, Ocean (LDZX) <Ocean.Munds-Dry@conocophillips.com>; Ryan, Beth (LDZX) <Beth.Ryan@conocophillips.com>; Ortiz, Lisa (LDZX) <Lisa.Ortiz@conocophillips.com>

Subject: COG Operating LLC Objection to Anthem Water Solutions, LLC SWD

Good afternoon,

Yesterday I mailed a copy of COG Operating LLC's Objection to Anthem Water Solutions, LLC SWD application for the Caracara 232534 Federal SWD1 Well. I just received instructions from Marlene that this objection does not get filed on the new online system and to serve a copy to the OCD.engineer@state.nm.us email address. Please let me know if you have any problems with the attachment.

Thank you,

Lisamarie Ortiz | Administrative Assistant | ConocoPhillips

O: 505-780-8000 | C: 505-927-3583 | 1048 Paseo de Peralta, Santa Fe, New Mexico 87501



Ocean Munds-Dry



Managing Counsel, L48 Regulatory 1048 Paseo de Peralta Santa Fe, New Mexico 87501 (505) 780-8000 ocean.munds-dry@conocophillips.com

August 19, 2021

Adrienne Sandoval, Director Oil Conservation Division New Mexico Department of Energy, Mineral and Natural Resources 1220 South Saint Francis Drive Santa Fe, New Mexico 87505

Re: Application of Anthem Water Solutions, LLC to inject in the Caracara 232534 Federal SWD Well No. 1

Dear Ms. Sandoval:

Anthem notified ConocoPhillips of its Application for Authorization to Inject in the Caracara 232534 Federal SWD Well No. 1 located in Section 23, Township 25 South, Range 34 East, Lea County, New Mexico. A copy of the notice is attached.

As a lessess, ConocoPhillips objects to this application. ConocoPhillips requests this application be set for hearing.

Sincerely,

/s/ Ocean Munds-Dry

Ocean Munds-Dry Managing Counsel

Cc: Marshall Tippen
Anthem Water Solutions, LLC
5914 W. Courtyard Dr. Suite 320
Austin, TX 78730

RECEIVED:	REVIEWER:	TYPE:	APP NO:

ABOVE THIS TABLE FOR OCD DIVISION USE ONLY

NEW MEXICO OIL CONSERVATION DIVISION



- Geological & Enginee	
1220 South St. Francis Drive, Sc	
ADMINISTRATIVE APPLIC	ATION CHECKLIST
THIS CHECKLIST IS MANDATORY FOR ALL ADMINISTRATIVE API REGULATIONS WHICH REQUIRE PROCESSING A	PLICATIONS FOR EXCEPTIONS TO DIVISION RULES AND
Applicant: Anthem Water Solutions, LLC	OGRID Number: 330069
Well Name: <u>Caracara 232534 Federal SWD 1</u>	API: 30-025-XXXXX
Pool: SWD; Devonian-Silurian	Pool Code: <u>97869</u>
SUBMIT ACCURATE AND COMPLETE INFORMATION REC	QUIRED TO PROCESS THE TYPE OF APPLICATION
INDICATED B	
1) TYPE OF APPLICATION: Check those which apply fo A. Location – Spacing Unit – Simultaneous Dedica NSL NSP _(PROJECT AREA)	ation
[II] Injection – Disposal – Pressure Increase – E	□EOR □PPR ´
2) NOTIFICATION REQUIRED TO: Check those which ap A. X Offset operators or lease holders B. Royalty, overriding royalty owners, revenue C. X Application requires published notice D. X Notification and/or concurrent approval by E. X Notification and/or concurrent approval by F. X Surface owner G. X For all of the above, proof of notification or H. No notice required	owners y SLO y BLM Notice Complete Application Content Complete
3) CERTIFICATION: I hereby certify that the information administrative approval is accurate and complete understand that no action will be taken on this approval notifications are submitted to the Division.	to the best of my knowledge. I also
Note: Statement must be completed by an individual	with managerial and/or supervisory capacity.
	8/4/2021
Marshall Tippen	Date
Print or Type Name	(070) 705 4001
	(972) 795-4201
Marwellon	Phone Number
/ Mondan	mtippen@anthemwsllc.com
Signature	e-mail Address



8/4/2021

New Mexico Oil Conservation Division 1220 South St. Francis Drive Santa Fe, New Mexico, 87505

Re: Application of Anthem Water Solutions, LLC to drill and permit the saltwater disposal well Caracara 232534 Federal SWD 1 located in Unit O, Section 23, Township 25 South, Range 34 East, NMPM, Lea County, New Mexico.

To Whom it May Concern:

Please find the enclosed C-108 Application for Authority to Inject, supporting the above-referenced request for saltwater disposal. The well will be operated as a commercial endeavor offering operations in the area additional options for produced water disposal. Please find the enclosed C-108 Application for Authority to Inject along with supporting documents.

I would like to point out that this application for a proposed Devonian-Silurian SWD interval includes the following: Published legal notice ran 7/8/2021 in The Lovington Leader and all offset operators and other interested parties have been notified individually. The legal notice affidavit is included herein. This application also all information required for a completed Form C-108, as well as a wellbore schematic, area of review maps, affected party plat and other required and pertinent information. This well is located on Federal land and Federal minerals; a copy of the application has been sent to the appropriate regulatory bodies.

I respectfully request that the approval of this saltwater disposal well proceed swiftly and if your staff requires additional information or has any questions, please do not hesitate to call or email me.

Sincerely,

Marshall Tippen

Anthem Water Solutions

mtippen@anthemwsllc.com | (972) 795-4201

STATE OF NEW MEXICO ENERGY, MINERALS AND NATURAL RESOURCES DEPARTMENT

Oil Conservation Division 1220 South St. Francis Dr. Santa Fe, New Mexico 87505

FORM C-108 Revised June 10, 2003

APPLICATION FOR AUTHORIZATION TO INJECT

I.	PURPOSE: Secondary Recovery Pressure Maintenance X Disposal Storage Application qualifies for administrative approval? Yes No
II.	OPERATOR: Anthem Water Solutions, LLC
	ADDRESS: 5914 W. Courtyard Drive, Suite 320, Austin TX 78730
	CONTACT PARTY: Marshall Tippen PHONE: (979) 795-4201
III.	WELL DATA: Complete the data required on the reverse side of this form for each well proposed for injection. Additional sheets may be attached if necessary.
IV.	Is this an expansion of an existing project? Yes Yo
V.	Attach a map that identifies all wells and leases within two miles of any proposed injection well with a one-half mile radius circle drawn around each proposed injection well. This circle identifies the well's area of review.
VI.	Attach a tabulation of data on all wells of public record within the area of review which penetrate the proposed injection zone. Such data shall include a description of each well's type, construction, date drilled, location, depth, record of completion, and a schematic of any plugged well illustrating all plugging detail.
VII.	Attach data on the proposed operation, including:
	 Proposed average and maximum daily rate and volume of fluids to be injected; Whether the system is open or closed; Proposed average and maximum injection pressure; Sources and an appropriate analysis of injection fluid and compatibility with the receiving formation if other than reinjected produced water; and, If injection is for disposal purposes into a zone not productive of oil or gas at or within one mile of the proposed well, attach a chemical analysis of the disposal zone formation water (may be measured or inferred from existing literature, studies, nearby wells, etc.).
*VIII.	Attach appropriate geologic data on the injection zone including appropriate lithologic detail, geologic name, thickness, and depth. Give the geologic name, and depth to bottom of all underground sources of drinking water (aquifers containing waters with total dissolved solids concentrations of 10,000 mg/l or less) overlying the proposed injection zone as well as any such sources known to be immediately underlying the injection interval.
IX.	Describe the proposed stimulation program, if any.
*X.	Attach appropriate logging and test data on the well. (If well logs have been filed with the Division, they need not be resubmitted)
*XI.	Attach a chemical analysis of fresh water from two or more fresh water wells (if available and producing) within one mile of any injection or disposal well showing location of wells and dates samples were taken.
XII.	Applicants for disposal wells must make an affirmative statement that they have examined available geologic and engineering data and find no evidence of open faults or any other hydrologic connection between the disposal zone and any underground sources of drinking water.
XIII.	Applicants must complete the "Proof of Notice" section on the reverse side of this form.
XIV.	Certification: I hereby certify that the information submitted with this application is true and correct to the best of my knowledge and belief.
	NAME: Marshall Tippen TITLE: Director of Engineering
	NAME: Marshall Tippen TITLE: Director of Engineering SIGNATURE: DATE: 8/4/2021
*	E-MAIL ADDRESS:mtippen@anthemwsllc.com If the information required under Sections VI, VIII, X, and XI above has been previously submitted, it need not be resubmitted. Please show the date and circumstances of the earlier submittal:

III. WELL DATA

- A. The following well data must be submitted for each injection well covered by this application. The data must be both in tabular and schematic form and shall include:
 - (1) Lease name; Well No.; Location by Section, Township and Range; and footage location within the section.
 - (2) Each casing string used with its size, setting depth, sacks of cement used, hole size, top of cement, and how such top was determined.
 - (3) A description of the tubing to be used including its size, lining material, and setting depth.
 - (4) The name, model, and setting depth of the packer used or a description of any other seal system or assembly used.

Division District Offices have supplies of Well Data Sheets which may be used or which may be used as models for this purpose. Applicants for several identical wells may submit a "typical data sheet" rather than submitting the data for each well.

- B. The following must be submitted for each injection well covered by this application. All items must be addressed for the initial well. Responses for additional wells need be shown only when different. Information shown on schematics need not be repeated.
 - (1) The name of the injection formation and, if applicable, the field or pool name.
 - (2) The injection interval and whether it is perforated or open-hole.
 - (3) State if the well was drilled for injection or, if not, the original purpose of the well.
 - (4) Give the depths of any other perforated intervals and detail on the sacks of cement or bridge plugs used to seal off such perforations.
 - (5) Give the depth to and the name of the next higher and next lower oil or gas zone in the area of the well, if any.

XIV. PROOF OF NOTICE

All applicants must furnish proof that a copy of the application has been furnished, by certified or registered mail, to the owner of the surface of the land on which the well is to be located and to each leasehold operator within one-half mile of the well location.

Where an application is subject to administrative approval, a proof of publication must be submitted. Such proof shall consist of a copy of the legal advertisement which was published in the county in which the well is located. The contents of such advertisement must include:

- (1) The name, address, phone number, and contact party for the applicant;
- (2) The intended purpose of the injection well; with the exact location of single wells or the Section, Township, and Range location of multiple wells;
- (3) The formation name and depth with expected maximum injection rates and pressures; and,
- (4) A notation that interested parties must file objections or requests for hearing with the Oil Conservation Division, 1220 South St. Francis Dr., Santa Fe, New Mexico 87505, within 15 days.

NO ACTION WILL BE TAKEN ON THE APPLICATION UNTIL PROPER PROOF OF NOTICE HAS BEEN SUBMITTED.

NOTICE: Surface owners or offset operators must file any objections or requests for hearing of administrative applications within 15 days from the date this application was mailed to them.

Item III - Subject Well Data (Attachment 1)

A. Well Data

1) General Well Data

Operator: Anthem Water Solutions, LLC

Lease Name and Well Number: Caracara 232534 Federal SWD 1

<u>Location Footage Calls:</u> 49' from FSL, 2489' from FEL

Legal Location: Unit O, Section 23, Township 25 South, Range 34 East, NMPM

Ground Elevation: 3355 feet

Proposed Injection Interval: 17245 - 18298 (open hole)

County: Lea

2) - 3) Casing, Tubing & Cement Information

		Casi	ng Informatio	n		
Туре	Conductor (1)	Surface (2)	Intermediate (3)	Production (4)	Liner (5)	Open Hole (6)
OD	30"	16"	13 3/8"	9 5/8"	7 5/8"	N/A
Weight	N/A	84 lb / ft	68 lb / ft	53.5 lb / ft	39 lb / ft	N/A
Grade	N/A	J-55 BTC	L-80 EZ-GO FJ3	HCP-110 BTC	HCP-110 EZ- GO FJ3	N/A
Hole Size	N/A		14 3/4"	12 1/4"	8 1/2"	6 1/2"
Depth Set Top	-	-	-	-	13,658	17,245
Depth Set Bottom	120	922	5,454	13,858	17,245	18,298
тос	Surf	Surf	Surf	Surface	-	-
TOC Method	Circ	Circ	Circ	Circ	CBL	-
Volume (Sacks)	250	463	972	4,084	595	N/A
DV Tool 1	N/A	N/A	N/A	5,504	N/A	N/A
DV Tool 2	N/A	N/A	N/A	11,042	N/A	N/A

Tub	Tubing Information											
Туре	Upper String (7)	Lower String (8)										
OD	5 1/2"	4 1/2"										
Weight	20 lb / ft	18 lb / ft										
Grade	HCL-80 BTC	HCL-80 LTC										
Hole Size	N/A	N/A										
Depth Set Top	-	13,558										
Depth Set Bottom	13,558	17,195										

^{*}Wellbore Diagram Attached

4) Packer Information:

Arrowset AS1-X or equivalent packer set at approximately 17195 feet *Packer Schematic Attached

B. Completion Information

1) Injection Formation Name: Devonian-Silurian

Pool Name: SWD; Devonian-Silurian

Pool Code: 97869

2) **Injection Interval:** 17245 - 18298 (open hole)

3) **Drilling Purpose:** Drilled for injection

4) **Overlying Oil and Gas Zones:** Below are approximate tops for known oil and gas producing zones in the area.

Delaware: 5404'
Bone Spring: 10394'
Wolfcamp: 12464'
Strawn: 14150'
Atoka: 14335'

Morrow: 15352'

5) **Underlying Oil and Gas Zones:** No underlying oil and gas zones exist.

Item V – Well and Lease Maps (Attachment 2)

- 1) 2-mile oil & Gas Well Map
- 2) 1-mile Well Detail List
- 3) 2-Mile Lease Map
- 4) 2-Mile Mineral Ownership Map
- 5) 2-Mile Surface Ownership map
- 6) 1.5-Mile Deep SWD Map (Devonian-Silurian)
- 7) Potash Lease Map

Item VI - AOR Well List (Attachment 2)

There have been 1 wells drilled within the 1-mile AOR. None of these wells nor any new or permitted wells penetrate the injection zone.

Item VII – Proposed Operation (Attachment 3)

- 1) Proposed Maximum Injection Rate: 30,000 bwpd Proposed Average Injection Rate: 15,000 bwpd
- 2) A closed system will be used.
- 3) **Proposed Maximum Injection Pressure:** 3,449 psi (surface)
- 4) **Proposed Average Injection Pressure:** 2,069 psi (surface)
- 5) **Source Water Analysis:** It is expected that the injected fluid will consist of water produced from the Wolfcamp and Bone Springs formations. Water samples from these formations are included in Attachment 3.
- 6) **Injection Formation Water Analysis:** The proposed SWD will be injecting water into the Devonian-Silurian formation which is a non-productive zone known to be compatible with formation water from the Wolfcamp and Bone Springs formations. Water analyses from the Devonian-Silurian formation in the area are included in attachment 3.

Item VIII - Geologic Description

The proposed injection interval includes the Devonian–Silurian formation from 17245 feet to 18298 feet. This formation consists of interbedded carbonate rocks consisting of dolomites and limestones with some interbedded siltstones and shales. Several thick sections of porous and permeable intervals capable of taking water are present within the subject formations in the area.

The base of the lowermost Underground Source of Drinking Water (USDW) is at a depth of approximately 872 feet. The USDW is covered by 16-inch casing set at 922 feet and cemented to surface, additionally the USDW is covered by intermediate casing set at 5454 feet and cemented to surface. Geophysical log assessment was conducted to accurately determine the top of the Rustler formation, as well as the top and base of the Salado formation in the area.

Item IX – Proposed Stimulation

A small cleanup acid job may be used to remove mud and drill cutting from the formation. However, no other formation stimulation is currently planned.

Item X – Logging and Test Data

Log data will be submitted to the OCD upon completion of this well.

Item XI – Fresh Groundwater Samples (Attachment 4)

Based on a review of the data from the New Mexico Office of State Engineer there are no fresh water wells within a 1-mile radius of the proposed location. As a result, no groundwater samples were obtained.

XII - No Hydrologic Connection Statement (Attachment 5)

Anthem has examined available geologic and engineering data, and has found no evidence of faulting present in the area that would provide a hydrologic connection between the injection interval and overlying USDWs. Additionally, the casing and cementing progam has been designed to further insure there will be no hydrologic connection between the injection interval and overlying USDWs. A letter from a knowledgeable and qualified expert stating that there is a low risk of seismic activity from the proposed injection activities is included in Attachment 5.

XIII - Proof of Notice (Attachment 6)

A Public Notice was filed with The Lovington Leader and an affidavit is included in Attachment 6.

A copy of the application was mailed to the OCD District Office, landowners, appropriate regulatory bodies, and leasehold operators within a 1-mile radius of the proposed SWD location. A list of recipients, as well as delivery confirmations, is included in Attachment 6.

Attachments Table of Content:

Attachment 1:

C-102

Proposed Wellbore Diagram

Packer Schematic

Attachment 2:

2-mile Oil & Gas Well Map

1-mile Well Detail List

2-Mile Lease Map

2-Mile Mineral Ownership Map

2-Mile Surface Ownership map

1.5-Mile Deep SWD Map (Devonian-Silurian)

Potash Lease Map

Attachment 3:

Source Water Analysis

Formation Water Analysis

Attachment 4:

1-Mile Fresh Ground Water Map

Fresh Ground Water Samples

Attachment 5:

Letter of Seimic Activity

Attachment 6:

Public Notice Affidavit

List of Notification Applicants & Delivery Confirmations

Attachment 1: Form C-102

<u>District I</u> 1625 N. French Dr., Hobbs, NM 88240 Phone: (575) 393-6161 Fax: (575) 393-0720

<u>District II</u> 811 S. First St., Artesia, NM 88210 Phone: (575) 748-1283 Fax: (575) 748-9720

<u>District III</u> 1000 Rio Brazos Road, Aztec, NM 87410 Phone: (505) 334-6178 Fax: (505) 334-6170

District IV

1220 S. St. Francis Dr., Santa Fe, NM 87505 Phone: (505) 476-3460 Fax: (505) 476-3462

State of New Mexico Energy, Minerals & Natural Resources Department OIL CONSERVATION DIVISION 1220 South St. Francis Dr. Santa Fe, NM 87505

Form C-102 Revised August 1, 2011 Submit one copy to appropriate District Office

☐ AMENDED REPORT

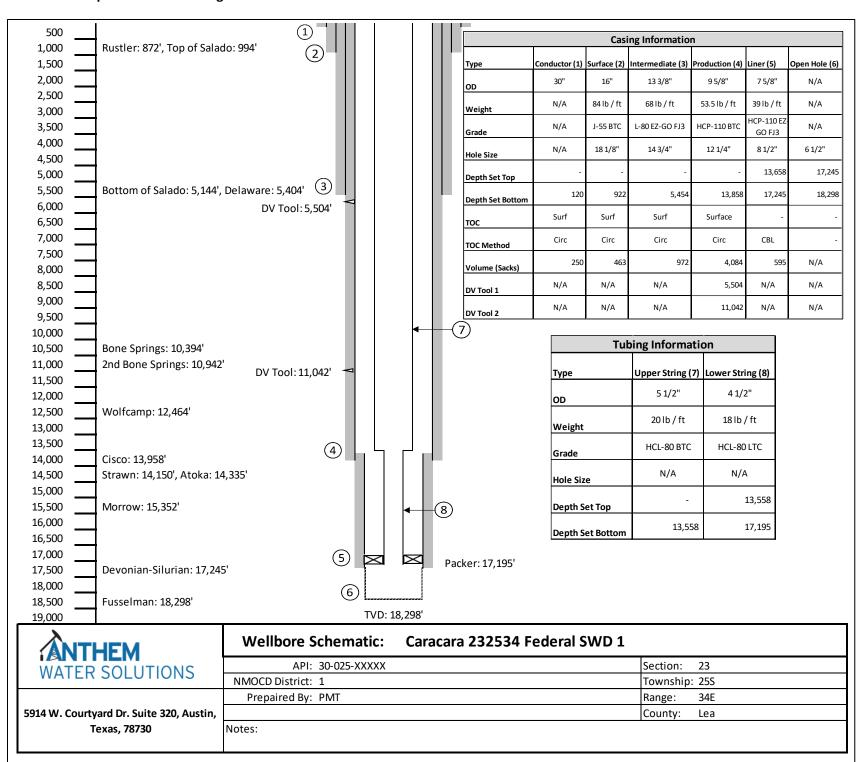
		4 TT C 3 T	4 3 TT	1 000 1 00	DEDIC	A DET CONT. DE	
λ/ Η ΙΙ	$\mathbf{L}(\mathbf{C}^{*})$	$\Delta'\Gamma'\Gamma()N$	ΔNII	ACREAGE	DEDICA	ATION PL	ΔΊ

1 A	API Number	r		² Pool Code	e	³ Pool Name						
30-02	25-XXXX	X		97869		SWD; Devonian-Silurian						
⁴ Property C	ode				⁵ Property N	Name			6 V	Vell Number		
		Cara	cara 232534		1							
⁷ OGRID N	Vo.				⁸ Operator N	Name			9	⁹ Elevation		
330069		Anth	Anthem Water Solutions, LLC 3355									
¹⁰ Surface Location												
UL or lot no.	Section	Township	Range	Lot Idn	Feet from the	North/South line	Feet from the	East	East/West line		County	
O	23	25S	34E		49	South	2489	Ea	ast	Lea		
			п Во	ttom Hol	le Location If	Different Fron	n Surface					
UL or lot no.	Section	Township	Range	Lot Idn	Feet from the	North/South line	Feet from the	East	t/West line		County	
12 Dedicated Acres	13 Joint or	r Infill	4 Consolidation	Code 15 Or	rder No.			,				

No allowable will be assigned to this completion until all interests have been consolidated or a non-standard unit has been approved by the division.

D D	С	В	2 A	17 OPERATOR CERTIFICATION I hereby certify that the information contained herein is true and complete to the best of my knowledge and belief, and that this organization either owns a working interest or unleased mineral interest in the land including the proposed bottom hole location or has a right to drill this well at this location pursuant to a contract with an owner of such a mineral or working interest, or to a voluntary pooling agreement or a compulsory pooling order heretofore entered by the division.
E	F <u>geodet</u> i nad 83 grid		Н	Signature Date Printed Name E-mail Address
L	<u>Caracara 2325:</u> LAT = 32.10 LONG = -103.4		l	Instruction I hereby certify that the well location shown on this plat was plotted from field notes of actual surveys made by me or under my supervision, and that the same is true and correct to the best of my belief.
M ④	N 49'	O 2489′ ○ ◀─··─·	P 3	Date of Survey Signature and Seal of Professional Surveyor: PRELIMINARY Certified survey to be conducted and submitted upon C-108 approval Certificate Number

Attachment 1: Proposed Wellbore Diagram



AS1-X MECHANICAL PACKER



The ACT AS1-X Packer is the most versatile of the mechanically set retrievable packers and may be used in any production application. Treating, testing, injecting, pumping wells, flowing wells, deep or shallow, the AS1-X is suited for all. The packer can be left in tension or compression, depending on well conditions and the required application. A large internal by-pass reduces swabbing when running and retrieving. The by-pass closes when the packer is set and opens prior to releasing the upper slips when retrieving to allow pressure equalization.

The J-slot design allows easy setting and releasing; 1/4 turn right-hand set, right-hand release. A patented upper-slip releasing system reduces the force required to release the packer. A non directional slip is released first, making it easier to release the other slips. The AS1-X packer can withstand 7,000 psi (48 MPa) of differential pressure above or below.

FEATURES, ADVANTAGES AND BENEFITS:

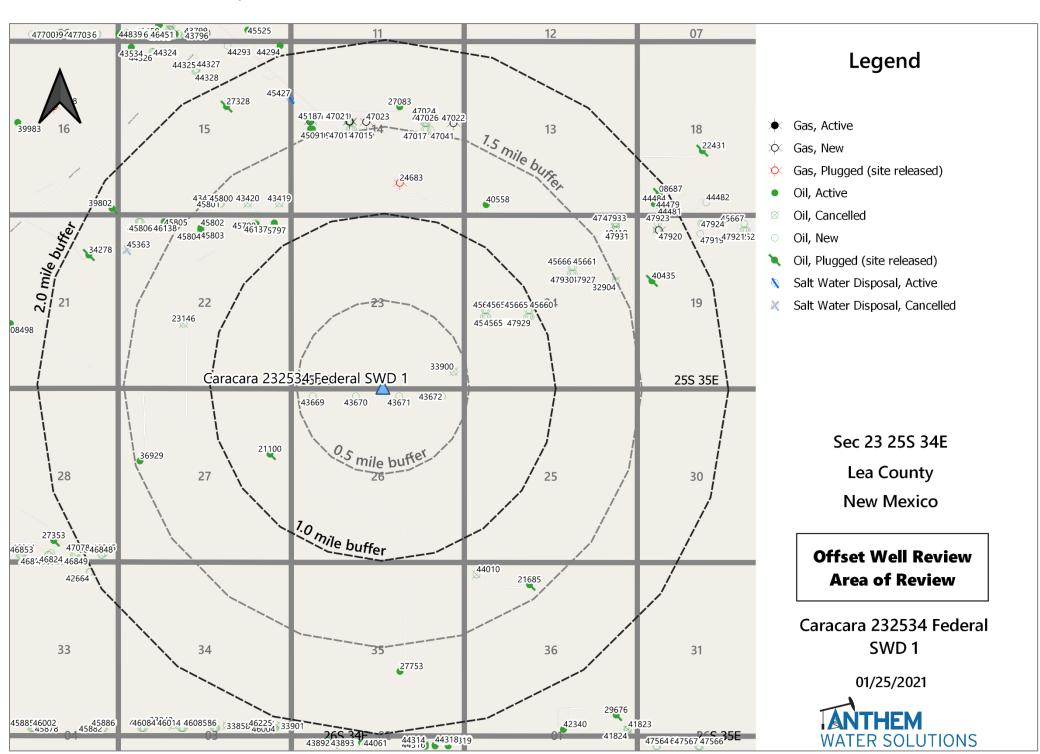
- The design holds high differential pressure from above or below, enabling the packer to meet most production, stimulation, and injection needs
- The packer can be set with compression, tension, or wire line, enabling deployment in shallow and deep applications
- . The packer can be set and released with only a one-quarter turn of the tubing
- The bypass valve is below the upper slips so that debris are washed from the slips when the valve is opened, reducing the times for circulation and total retrieval

- The full opening enables unrestricted flow and the passage of wire line tools and other packer systems
- The packer can be run with the T-2 on-off tool, which enables the tubing to be disconnected and retrieved without retrieving the
 packer

OPTIONS:

- Elastomer options are available for hostile environments
- · Optional safety releases are available

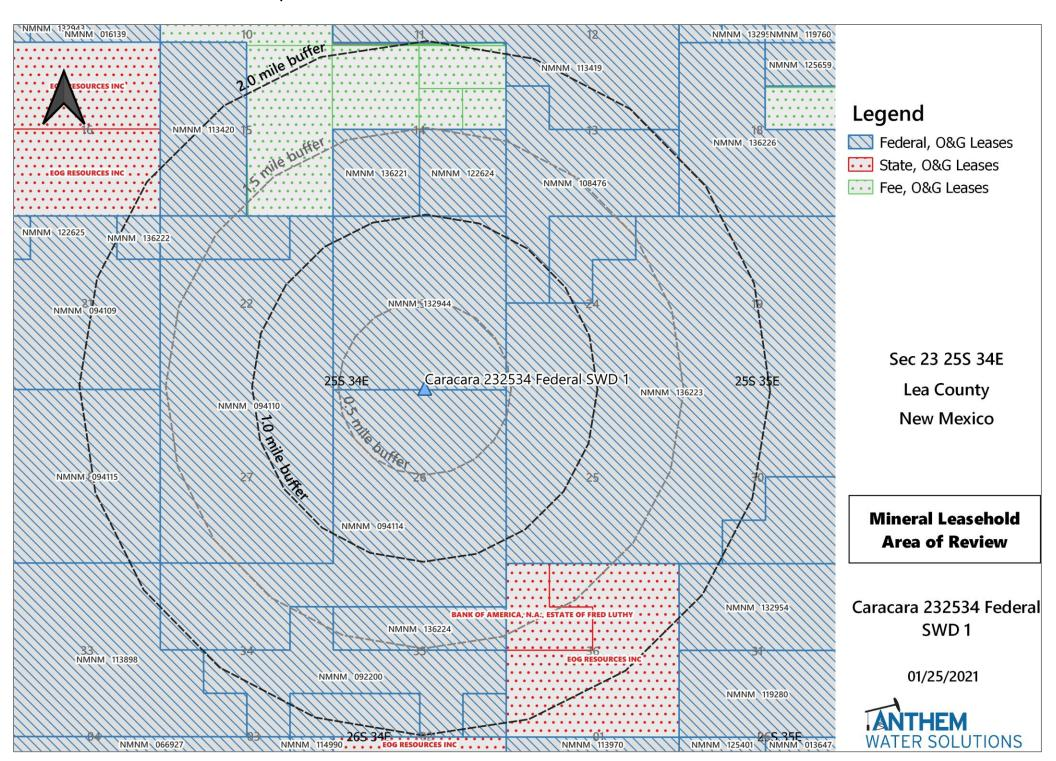
Attachment 2: 2-Mile Oil & Gas Map



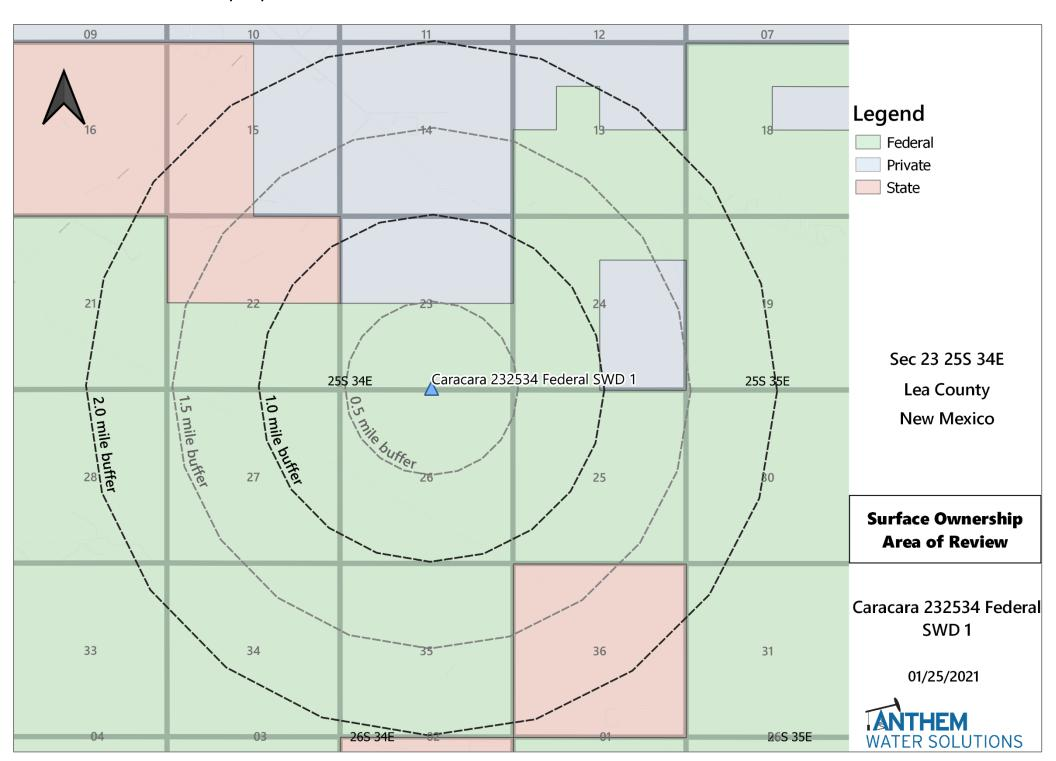
Attachment 2: 1-mile Well Detail List

AOR Tabulation for Caracara 232534 Federal SWD 1 (Top of Injection Interval: 17,245')											
Well Name	API#	Well Type	Well Status	Operator	Spud Date	Location (Sec, Tn, Rg)	TVD	Penetrate Inj Zone			
PRE-ONGARD WELL #001	30-025-21100	lΩil	Plugged (site released)	PRE-ONGARD WELL OPERATOR	9/28/1964	H-27-25S-34E	5,555	no			
DOGIE DRAW 23 FEDERAL #001H	30-025-43669	Oil	New	MARATHON OIL PERMIAN LLC	N/A	D-26-25S-34E	-	no			
DOGIE DRAW 23 FEDERAL #002H	30-025-43670	Oil	New	MARATHON OIL PERMIAN LLC	N/A	C-26-25S-34E	-	no			
DOGIE DRAW 23 FEDERAL #003H	30-025-43671	Oil	New	MARATHON OIL PERMIAN LLC	N/A	B-26-25S-34E	-	no			
PITCHBLENDE 24 25 FEDERAL #601H	30-025-45664	Oil	New	COG OPERATING LLC	N/A	L-24-25S-34E	-	no			
DOGIE DRAW 23 FEDERAL #004H	30-025-43672	Oil	New	MARATHON OIL PERMIAN LLC	N/A	A-26-25S-34E	-	no			
PITCHBLENDE 24 25 FEDERAL #201H	30-025-45655	Oil	New	COG OPERATING LLC	N/A	L-24-25S-34E	-	no			
PITCHBLENDE 24 25 FEDERAL #451H	30-025-45659	Oil	New	COG OPERATING LLC	N/A	L-24-25S-34E	-	no			
PITCHBLENDE 24 25 FEDERAL #351H	30-025-45657	Oil	New	COG OPERATING LLC	N/A	L-24-25S-34E	-	no			
PITCHBLENDE 24 25 FEDERAL #602H	30-025-45665	Oil	New	COG OPERATING LLC	N/A	K-24-25S-34E	-	no			
PITCHBLENDE 24 25 FEDERAL #452H	30-025-45660	Oil	New	COG OPERATING LLC	N/A	K-24-25S-34E	-	no			
PITCHBLENDE 24 25 FEDERAL #031H	30-025-45654	Oil	New	COG OPERATING LLC	N/A	L-24-25S-34E	-	no			
PITCHBLENDE 24 25 FEDERAL #032H	30-025-45650	Oil	New	COG OPERATING LLC	N/A	K-24-25S-34E	-	no			
PITCHBLENDE 24 25 FEDERAL #202H	30-025-47926	Oil	New	COG OPERATING LLC	N/A	K-24-25S-34E	-	no			
PITCHBLENDE 24 25 FEDERAL #352H	30-025-47929	Oil	New	COG OPERATING LLC	N/A	K-24-25S-34E	-	no			
Notes: No Wells within a 1-mile radius pen	etrated the injec	ction interva	al.								

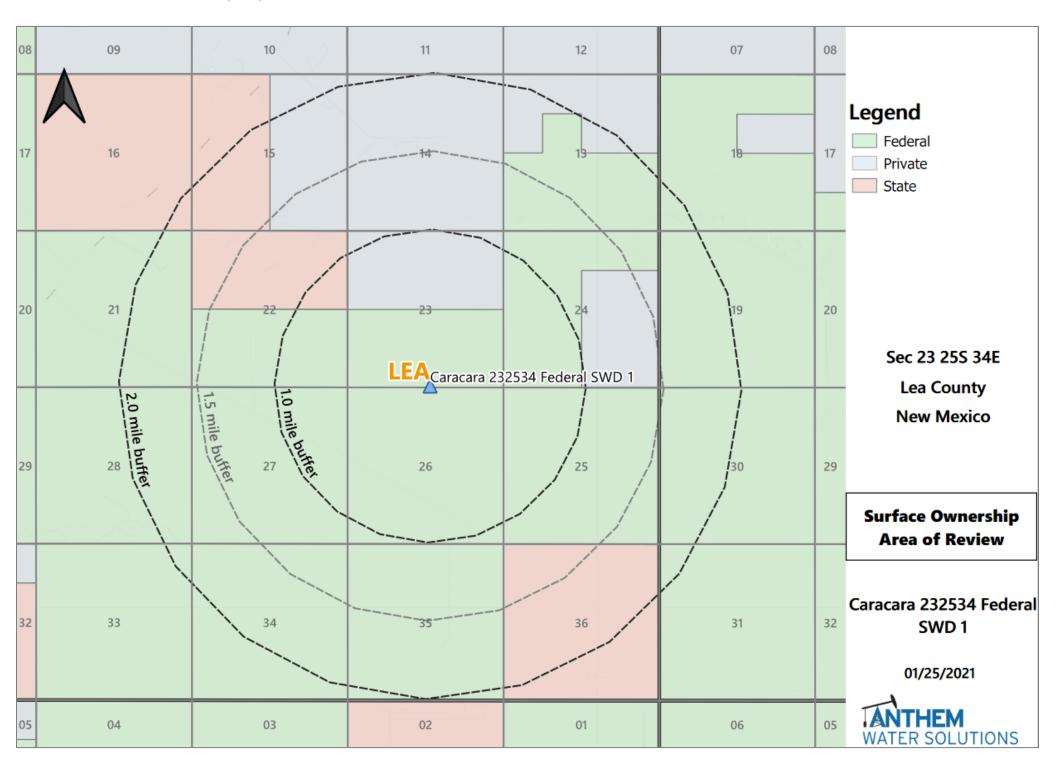
Attachment 2: 2-Mile Oil & Gas Lease Map




Attachment 2: Mineral Ownership Map



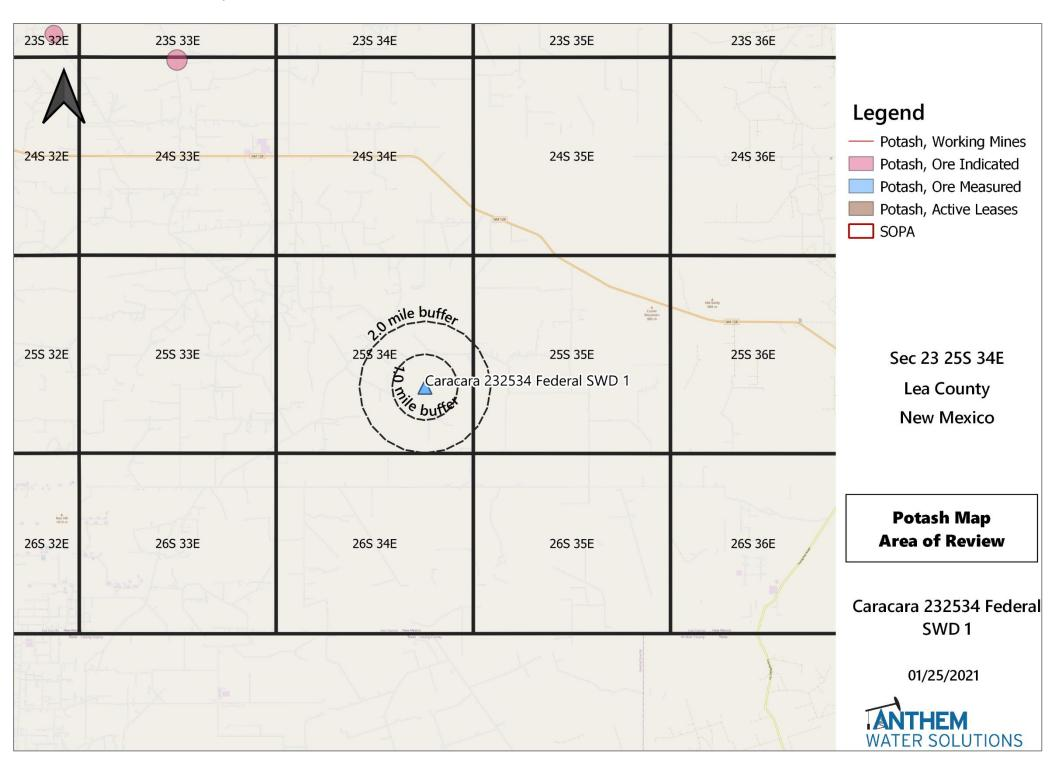
Attachment 2: Surface Ownership Map



Attachment 2: 1.5 Mile Deep SWD Map



Attachment 2: Potash Lease Map



Attachment 3: Formation & Source Water Analysis

				Inject	tion For	matio	n Wate	r Analys	sis				
Anthem Water Solutions, LLC													
Well Name	API	Latitude	Longitude	Section	Township	Range	County	State	Field	Formation	TDS (Mg/L)	Bicarbonate (MG/L)	Sulfate (Mg/L)
RIO BLANCO 33 FEDERAL #002	30-025-36360	32.3499985	-103.4771576	33	22S	34E	Lea	NM	BELL LAKE	DEVONIAN	69,797	456	1,074
RIO BLANCO 9 STATE #001	30-025-36302	32.3246078	-103.4733582	9	23S	34E	Lea	NM	BELL LAKE	DEVONIAN	192,154	122	943
RIO BLANCO 33 FEDERAL #001	30-025-36359	32.3436928	-103.4783325	33	22S	34E	Lea	NM	BELL LAKE	DEVONIAN	77,881	366	1,941
MAD DOG 15 FEDERAL COM #001	30-025-36778	32.2992020	-103.4514999	15	235	34E	Lea	NM	ANTELOPE RIDGE	DEVONIAN	72,188	332	1,198
ANTELOPE RIDGE UNIT #003	30-025-21082	32.2593155	-103.4610748	34	235	34E	Lea	NM	APACHE RIDGE	DEVONIAN	80,187	476	900
LEA UNIT #009	30-025-02432	32.5785980	-103.5121155	13	20S	34E	Lea	NM	LEA	DEVONIAN	45,778	1,145	729
LEA UNIT #008	30-025-02431	32.5927162	-103.5116730	12	20S	34E	Lea	NM	SWD	DEVONIAN	35,094	1,272	1,096
KING SWD #001	30-015-20257	32.5933838	-104.4920578	9	20S	25E	Lea	NM	SWD	DEVONIAN	7,989	808	1,748
BELL LAKE UNIT #006	30-025-08483	32.3282585	-103.5071030	6	235	34E	Lea	NM	BELL LAKE	DEVONIAN	71,078	500	1,000
STATE B COM #001	30-025-09716	32.1794052	-103.2212524	36	24S	36E	Lea	NM	CUSTER	DEVONIAN	176,234	128	1,004
WEST DOLLARHIDE DEVONIAN UN	30-025-12297	32.1720123	-103.0761032	32	24S	38E	Lea	NM	DOLLARHIDE	DEVONIAN	50,858	183	980
E C HILL B FEDERAL #001	30-025-10945	32.2658463	-103.1443634	34	23S	37E	Lea	NM	TEAGUE	DEVONIAN	112,959	288	2,765
E C HILL D FEDERAL #004	30-025-10950	32.2653503	-103.1443634	34	235	37E	Lea	NM	TEAGUE	DEVONIAN	236,252	129	781
STATE NJ A #001	30-025-11398	32.1647491	-103.1273346	2	25S	37E	Lea	NM	JUSTIS	DEVONIAN	105,350	660	4,950
PRE-ONGARD WELL #001	30-025-10717	32.3025551	-103.1358261	14	23S	37E	Lea	NM	CLINE	DEVONIAN	118,979	462	2,593
PRE-ONGARD WELL #001	30-025-11818	32.0994835	-103.1656723	28	25S	37E	Lea	NM	CROSBY	DEVONIAN	27,506	1,089	1,079
PRE-ONGARD WELL #006	30-025-11950	32.0777245	-103.1624680	4	26S	37E	Lea	NM	CROSBY	DEVONIAN	31,931	302	591

Source Water Analysis													
Anthem Water Solutions, LLC													
Well Name	API	Latitude	Longitude	Section	Township	Range	County	State	Field	Formation	TDS (Mg/L)	Bicarbonate (MG/L)	Sulfate (Mg/L)
THISTLE UNIT #004	30-025-34456	32.2557449	-103.562294	34	23S	33E	Lea	NM	JOHNSON RANCH	WOLFCAM	21,758	163	150
THISTLE UNIT #005	30-025-34580	32.2630043	-103.562302	34	23S	33E	Lea	NM	JOHNSON RANCH	WOLFCAM	74,186	386	269
FLAGLER FEDERAL #001	30-025-30599	32.1505394	-103.596481	8	25S	33E	Lea	NM	JOHNSON RANCH	WOLFCAM	40,770	122	6
THYME APY FEDERAL #002	30-025-33529	32.3364449	-103.625145	1	23S	32E	Lea	NM	RED TANK	BONE SPRI	172,896	781	1,150
DIAMONDTAIL 24 FEDERAL #001	30-025-33344	32.288414	-103.634743	24	235	32E	Lea	NM	DIAMONDTAIL	BONE SPRI	172,490	199	2
MESA VERDE 6 FEDERAL #014	30-025-32753	32.252753	-103.717583	6	24S	32E	Lea	NM	MESA VERDE	BONE SPRI	254,344	83	1,128
TRESNOR MITCHELL 30 FEDERAL #6	30-025-32754	32.2763062	-103.715485	30	235	32E	Lea	NM	SAND DUNES SOU	BONE SPRI	274,347	83	1,202
MESA VERDE 6 FEDERAL #006	30-025-32397	32.244917	-103.71629	6	24S	32E	Lea	NM	MESA VERDE	BONE SPRI	147,698	933	3,804
MESA VERDE 6 FEDERAL #005	30-025-32504	32.2482376	-103.711617	6	245	32E	Lea	NM	MESA VERDE	BONE SPRI	263,977	104	567
RED BULL 31 STATE #001	30-025-36798	32.2574569	-103.405709	31	235	35E	Lea	NM	ANTELOPE RIDGE	BONE SPRI	280,094	87	385
THISTLE UNIT #056H	30-025-41340	32.2693145	-103.558234	22	235	33E	Lea	NM	TRIPLE X	BONE SPRI	135,196	500	765
APPLESEED FEDERAL COM #001	30-025-20377	32.5750008	-103.473038	17	20S	35E	Lea	NM	LYNCH	BONE SPRI	173,141	5,174	7,916
BERRY APN STATE #001	30-025-27250	32.5060349	-103.498344	5	215	34E	Lea	NM	BERRY	BONE SPRI	128,117	567	1,723
HUNT APO STATE #001	30-025-27135	32.5070038	-103.481232	4	215	34E	Lea	NM	GRAMA RIDGE	BONE SPRI	294,627	74	403
LEA UNIT #005	30-025-02429	32.5858536	-103.51165	12	20S	34E	Lea	NM	LEA	BONE SPRI	202,606	5,196	992
MAHAFFEY ARC FEDERAL #001	30-025-01735	32.5785904	-103.636131	14	20S	33E	Lea	NM	TEAS	BONE SPRI	28,079	791	1,885
LEA UNIT #004H	30-025-02424	32.5772604	-103.524571	11	20S	34E	Lea	NM	LEA	BONE SPRI	29,436	634	1,142
LEA UNIT #008	30-025-02431	32.5927162	-103.511673	12	20S	34E	Lea	NM	SWD	BONE SPRI	35,094	1,272	1,096
PRE-ONGARD WELL #009	30-025-20261	32.3028488	-103.511078	18	23S	34E	Lea	NM	BELL LAKE	BONE SPRI	204,652	512	260
LEA UNIT #001	30-025-02427	32.5858536	-103.520256	12	20S	34E	Lea	NM	LEA	BONE SPRI	15,429	1,016	670

Attachment 4: 1-mile Fresh Water Map and Tabular List



Water Well Sampling Rational									
	Caracara 232534 Federal SWD 1								
Water Wells	Owner	Available Contact Information	Use	Sampling Required	Notes				
There are no v	There are no water wells within a 1-mile radius								



NM Oil Conservation Division 1220 S. St. Francis Dr. Santa Fe, NM 87505

Re: Geology Statement
Anthem Water Solutions, LLC
Caracara 232534 Federal SWD No. 1
Section 23, T. 25S, R. 34E
Lea County, New Mexico

To whom it may concern:

Publicly available geologic and engineering data related to the proposed well have been thoroughly reviewed, and no evidence for open faults or any other hydrologic connection between the proposed Devonian-Silurian injection zone and any underground sources of drinking water has been found. Please see the attached seismic risk assessment for additional information.

Sincerely,

Cory Walk Geologist

Seismic Risk Assessment

Anthem Water Solutions, LLC

Caracara 232534 Federal SWD No. 1

Section 23, Township 25 South, Range 34 East

Lea County, New Mexico

Cory Walk, M.S.

Cory Walk

Geologist

Permits West Inc.

July 2, 2021

GENERAL INFORMATION

Caracara 232534 Federal SWD No. 1 is located in the SE 1/4, section 23, T25S, R34E, about 14 miles west of Jal, NM in the Permian Basin. Anthem Water Solutions proposes the injection zone to be within the Devonian-Silurian formation through an open hole from 17,245'-18,298' below ground surface. This report assesses concerns relating to induced seismicity along deep penetrating Precambrian faults or the connection between the injection zone and known underground potable water sources.

SEISMIC RISK ASSESSMENT

Historical Seismicity

Searching the USGS earthquake catalog resulted in no (0) earthquakes above a magnitude 2.5 within 6 miles (9.7 km) of the proposed deep disposal site since 1970 (Fig. 1). The nearest earthquake occurred on October 21, 2019 about 11 miles (~17.7 km) north of the proposed SWD site and had a magnitude of 2.7.

Basement Faults and Subsurface Conditions

A structure contour map (Fig. 1) of the Precambrian basement shows the Caracara 232534 Federal SWD #1 is approximately 3.9 miles from the nearest basement-penetrating fault inferred by Ewing et al (1990). **Information about nearby faults is listed in Table 1**.

Snee and Zoback (2018) state, "In the western part of Eddy County, New Mexico, S_{Hmax} is ~north-south (consistent with the state of stress in the Rio Grande Rift; Zoback and Zoback, 1980) but rotates to ~east-northeast-west-southwest in southern Lea County, New Mexico and the northernmost parts of Culberson and Reeves counties, Texas." Around the Caracara 232534 Federal SWD site, Snee and Zoback indicate a S_{Hmax} direction of N075°E and an A_{ϕ} of 0.60, indicating an extensional (normal) stress regime.

Induced seismicity is a growing concern of deep SWD wells. Software developed by the Stanford Center for Induced and Triggered Seismicity allows for the probabilistic screening of deeply penetrating faults near the proposed injection zone (Walsh et al., 2016; Walsh et al., 2017). This software uses parameters such as stress orientations, fault strike/dip, injection rates, fault friction coefficients, etc. to estimate the potential for fault slip. Using this software, Snee and Zoback (2018) indicate that the nearest fault (4 miles to the northwest) has a 0% probability of fault slip (Fig. 2). Other nearby faults inferred by Todd Reynolds (NMOCD case numbers 20141 and 21090) have similar strikes to those inferred by Ewing et al (1990) and therefore are expected to have similar low Fault Slip Potential (FSP) probabilities.

GROUNDWATER SOURCES

Three principal aquifers are used for potable groundwater in Lea County; these geologic units include the Triassic Santa Rosa formation, Tertiary Ogallala formation, and Quaternary alluvium. Nicholson and Clebsch (1961) state, "Potable ground water is not available below the Permian and Triassic unconformity but, because this boundary is not easily defined, the top of the Rustler anhydrite formation is regarded as the effective lower limit of 'potable' ground water." Around the Caracara 232534 Federal SWD #1, the top of the Rustler Formation lies at a depth of approximately 872' bgs.

VERTICAL MIGRATION OF FLUIDS

Permeability barriers exist above (Woodford shale; 250 ft thick) and below (Simpson Group; 960 ft thick) the targeted Devonian-Silurian injection zone (Plate 2, Comer et al., 1991; Fig. 8, Frenzel et al., 1988). Precambrian structure contours (Ruppel, 2009) show the basement to be at a depth of approximately 21,770' in this area. Therefore, the injection zone lies approximately 3,475' above the Precambrian basement and approximately 16,375' below the previously stated lower limit of potable water at the top of the Rustler anhydrite formation. The stratigraphy suggests that the Woodford Shale and Simpson Group are adequate confining barriers that would prevent the vertical migration of injected fluids.

CONCLUSION

After examination of publicly available geologic and engineering data, there is no evidence of open faults or any other hydrologic connection between the disposal zone and any underground sources of drinking water.

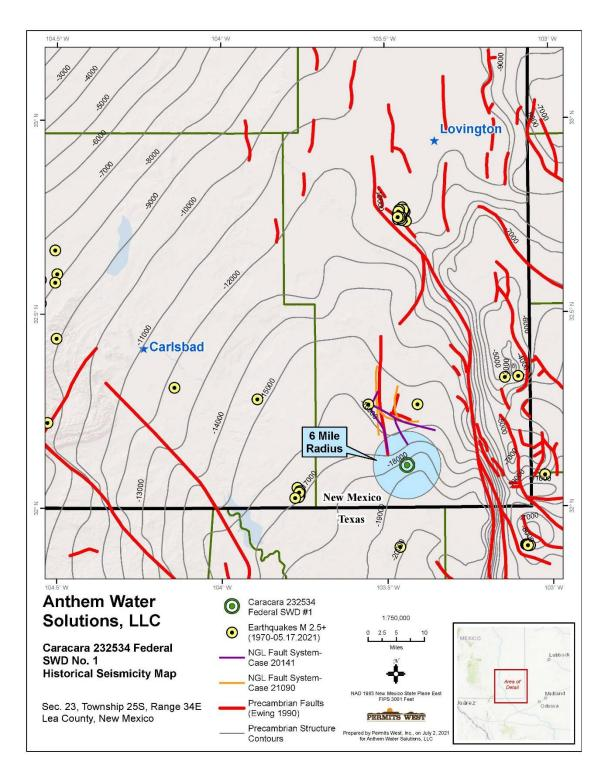


Figure 1. Structural contour map of the Precambrian basement in feet below sea level. Red lines represent the locations of Precambrian basement-penetrating faults (Ewing et al., 1990). Purple and orange lines represent the locations of basement-penetrating faults inferred by Todd Reynolds representing NGL in NMOCD Case Nos. 20141 and 21090. The Caracara 232534 Federal SWD #1 well lies ~3.9 miles southeast of the closest deeply penetrating fault and ~11 miles south of the closest historic earthquake.

Table 1: Nearby Fault Information

Fault Number (Fig. 2)	Distance to proposed SWD (mi)	Strike (°)	Dip (°)	FSP (%)
1	3.9	348	50-90	0

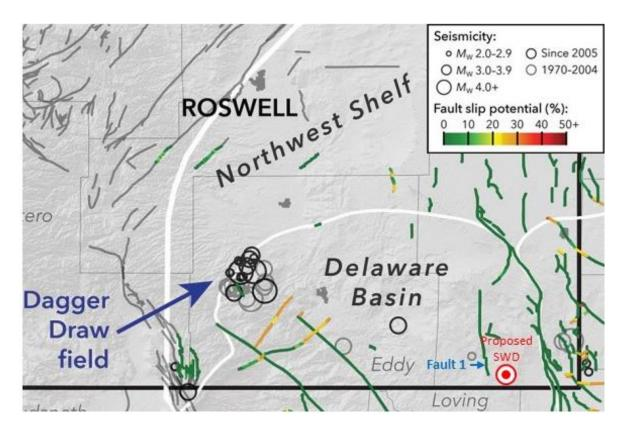


Figure 2. Modified Figure 3 from Snee and Zoback (2018). Map showing proposed location of Caracara 232534 Federal SWD #1 in relation to Snee and Zoback's results of their FSP analysis.

References Cited

- Comer, J. B., 1991, Stratigraphic Analysis of the Upper Devonian Woodford Formation, Permian Basin, West Texas and Southeastern New Mexico: The University of Texas at Austin, Bureau of Economic Geology, Report of Investigations No. 201, 63 p.
- Ewing, T. E., 1990, The tectonic map of Texas: Austin, Bureau of Economic Geology, The University of Texas at Austin.
- Frenzel, H. N., Bloomer, R. R., Cline, R. B., Cys, J. M., Galley, J. E., Gibson, W. R., Hills, J. M., King, W. E., Seager, W. R., Kottlowski, F. E., Thompson, S., III, Luff, G. C., Pearson, B. T., and Van Siclen, D. C., 1988, The Permian Basin region, in Sloss, L. L., ed., Sedimentary cover—North American Craton, U.S.: Boulder, Colorado, Geological Society of America, The Geology of North America, v. D-2, p. 261–306.
- Hendrickson, G. E., and Jones, R. S., 1952, Geology and Ground-Water Resources of Eddy County, New Mexico: New Mexico Bureau of Mines and Mineral Resources, Ground-Water Report 3, 179 pp., 6 plates.
- Hurd, O; Zoback, MD, 2012, Intraplate earthquakes, regional stress and fault mechanics in the Central and Eastern U.S. and Southeastern Canada. Tectonophysics, 581:182-92.
- Nicholson, A., Jr., and Clebsch, A., Jr., 1961, Geology and ground-water conditions in southern Lea County, New Mexico: New Mexico Bureau of Mines and Mineral Resources, Ground-Water Report 6, 123 pp., 2 plates.
- Ruppel, S.C., 2009, Integrated synthesis of the Permian basin: data and models for recovering existing and undiscovered oil resources from the largest oil-bearing basin: U.S. Oil & Natural Gas Technology, Bureau Economic Geology, The University of Texas at Austin, p. 1-959.
- Snee, J.-E.L., Zoback, M.D., 2018, State of stress in the Permian Basin, Texas and New Mexico: Implications for induced seismicity: Leading Edge, v. 37, p. 127–134.
- Walsh, F. R., and Zoback, M. D., (2016) Probabilistic assessment of potential fault slip related to injection induced earthquakes: Application to north central Oklahoma, USA, Geology, Data Repository item 2016334, doi:10.1130/G38275.1
- Walsh, F. R., Zoback, M. D., Pais, D., Weingarten, M., and Tyrrell, T. (2017) FSP 1.0: A Program for Probabilistic Estimation of Fault Slip Potential Resulting From Fluid Injection, User Guide from the Stanford Center for Induced and Triggered Seismicity, available at SCITS.Stanford.edu/software
- Zoback, M. L., and M. D. Zoback, 1980, State of stress in the conterminous United States: Journal of Geophysical Research, 85, no. B11, 6113–6156, https://doi.org/10.1029/JB085iB11p06113.

Attachment 6: Public Notice Affidavit

Affidavit of Publication

STATE OF NEW MEXICO)) ss.
COUNTY OF LEA)

John Graham being first duly sworn on oath deposes and says that he is Publisher of THE LOVINGTON LEADER, a once a week newspaper of general paid circulation published in the English language at Lovington, Lea County, New Mexico; that said newspaper has been so published in such county continuously and uninterruptedly for a period in excess of Twenty-six (26) consecutive weeks next prior to the first publication of the notice hereto attached as hereinafter shown; and that said newspaper is in all things duly qualified to publish legal notices within the meaning of Chapter 167 of the 1937 Session Laws of the State of New Mexico.

That the notice which is hereto attached, entitled Legal Notice was published in a regular and entire issue of THE LOVINGTON LEADER and not in any supplement thereof, for one (1) day(s), beginning with the issue of July 8, 2021 and ending with the issue of July 8, 2021.

And that the cost of publishing said notice is the sum of \$ 49.59 which sum has been (Paid) as Court Costs.

John Graham, Publisher

Luna tod

Subscribed and sworn to before me this 2nd day of August, 2021.

Gina Fort

Notary Public, Lea County, New Mexico My Commission Expires June 30, 2022

Official Scal
GINA FORT
Notary Public
State of New Mexico
Ty Comm Expires 136 /22

APPLICATION FOR AUTHORITY TO INJECT

To Whom it May Concern,

NOTICE IS HEREBY GIVEN; That Anthem Water Solutions, LLC, 5914 W. Courtyard Dr., Suite 320, Austin Texas, 78730, is requesting that the New Mexico Oil Conservation Division administratively approve the APPLICATION FOR AUTHORITY TO INJECT as follow:

PURPOSE: The intended purpose of the injection well is to dispose of salt water produced from permitted oil and cas wells

oil and gas wells.

WELL NAME AND
LOCATION: Caracara
232534 Federal SWD
1 Located 14 miles
west of Jal. In the
SW1/4 of the SE1/4 of
Section 23, Township
25S, Range 34E, 49'
from South Line &
2489' from East Line,
Lea County, New Mex-

NAME AND DEPTH OF DISPOSAL ZONE: Devonian-Silurian (17245' – 18298') EXPECTED MAXI-

EXPECTED MAXI-MUM INJECTION RATE: 30,000 barrels/day

EXPECTED MAXI-MUM INJECTION PRESSURE: 3449 psi (surface)

Objections or requests for hearing must be filed with the New Mexico Oil Conservation Division within fifteen (15) days. Any objections or requests for hearing should be mailed to the Oil Conservation Division, 1220 South St. Francis Dr., Santa Fe, New Mexico 87505.

Additional information may be obtained by contacting Marshall Tippen (972) 795-4201.

Published in the Lovington Leader July 8, 2021

Attachment 6: List of Notification Applicants & Delivery Confirmations

Caracara 232534 Federal SWD 1 - Notice of Application Receipts										
Entity	Address	City	State	Zip Code						
Landowner and Mineral Owner										
New Mexico BLM	620 E Greene St.	Carlsbad	NM	88220						
	OCD District									
NMOCD District 1	1625 N. French Drive	Hobbs	NM	88240						
	Leasehold Operators (1-mile)									
MARATHON OIL PERMIAN LLC	5555 SAN FELIPE ST	HOUSTON	TX	77056						
EOG RESOURCES INC	5509 Champions Dr	Midland	TX	79706						
ConocoPhillips	600 W ILLINOIS AVE	MIDLAND	TX	79701						

Notes: The table above shows the Entities who were idenfified as parties of interest requiring notification on either the 1-mile well detail list (Attachment 2) or on the 2-mile Mineral Lease Map (Attachment 2).



New Mexico BLM 620 E Greene St. Carlsbad, NM 88220

APPLICATION FOR AUTHORITY TO INJECT

To Whom it May Concern,

NOTICE IS HEREBY GIVEN; That Anthem Water Solutions, LLC, 5914 W. Courtyard Dr., Suite 320, Austin Texas, 78730, is requesting that the New Mexico Oil Conservation Division administratively approve the APPLICATION FOR AUTHORITY TO INJECT as follow:

PURPOSE: The intended purpose of the injection well is to dispose of salt water produced from permitted oil and gas wells.

WELL NAME AND LOCATION: Caracara 232534 Federal SWD 1 Located 14 miles west of Jal. SWSE Section 23, Township 25S, Range 34E, 49' from South Line & 2489' from East Line, Lea County, New Mexico.

NAME AND DEPTH OF DISPOSAL ZONE: Devonian-Silurian (17245' – 18298')

EXPECTED MAXIMUM INJECTION RATE: 30,000 barrels/day

EXPECTED MAXIMUM INJECTION PRESSURE: 3449 psi (surface)

Objections or requests for hearing must be filed with the New Mexico Oil Conservation Division within fifteen (15) days. Any objections or requests for hearing should be mailed to the Oil Conservation Division, 1220 South St. Francis Dr., Santa Fe, New Mexico 87505.

Additional information may be obtained by contacting Marshall Tippen (972) 795-4201.

Regards,

Marshall Tippen



NMOCD District 1 1625 N. French Drive Hobbs, NM 88240

APPLICATION FOR AUTHORITY TO INJECT

To Whom it May Concern,

NOTICE IS HEREBY GIVEN; That Anthem Water Solutions, LLC, 5914 W. Courtyard Dr., Suite 320, Austin Texas, 78730, is requesting that the New Mexico Oil Conservation Division administratively approve the APPLICATION FOR AUTHORITY TO INJECT as follow:

PURPOSE: The intended purpose of the injection well is to dispose of salt water produced from permitted oil and gas wells.

WELL NAME AND LOCATION: Caracara 232534 Federal SWD 1 Located 14 miles west of Jal. SWSE Section 23, Township 25S, Range 34E, 49' from South Line & 2489' from East Line, Lea County, New Mexico.

NAME AND DEPTH OF DISPOSAL ZONE: Devonian-Silurian (17245' – 18298')

EXPECTED MAXIMUM INJECTION RATE: 30,000 barrels/day

EXPECTED MAXIMUM INJECTION PRESSURE: 3449 psi (surface)

Objections or requests for hearing must be filed with the New Mexico Oil Conservation Division within fifteen (15) days. Any objections or requests for hearing should be mailed to the Oil Conservation Division, 1220 South St. Francis Dr., Santa Fe, New Mexico 87505.

Additional information may be obtained by contacting Marshall Tippen (972) 795-4201.

Regards,

Marshall Tippen

Marunden



MARATHON OIL PERMIAN LLC 5555 SAN FELIPE ST HOUSTON, TX 77056

APPLICATION FOR AUTHORITY TO INJECT

To Whom it May Concern,

NOTICE IS HEREBY GIVEN; That Anthem Water Solutions, LLC, 5914 W. Courtyard Dr., Suite 320, Austin Texas, 78730, is requesting that the New Mexico Oil Conservation Division administratively approve the APPLICATION FOR AUTHORITY TO INJECT as follow:

PURPOSE: The intended purpose of the injection well is to dispose of salt water produced from permitted oil and gas wells.

WELL NAME AND LOCATION: Caracara 232534 Federal SWD 1 Located 14 miles west of Jal. SWSE Section 23, Township 25S, Range 34E, 49' from South Line & 2489' from East Line, Lea County, New Mexico.

NAME AND DEPTH OF DISPOSAL ZONE: Devonian-Silurian (17245' – 18298')

EXPECTED MAXIMUM INJECTION RATE: 30,000 barrels/day

EXPECTED MAXIMUM INJECTION PRESSURE: 3449 psi (surface)

Objections or requests for hearing must be filed with the New Mexico Oil Conservation Division within fifteen (15) days. Any objections or requests for hearing should be mailed to the Oil Conservation Division, 1220 South St. Francis Dr., Santa Fe, New Mexico 87505.

Additional information may be obtained by contacting Marshall Tippen (972) 795-4201.

Regards,

Marshall Tippen



EOG RESOURCES INC 5509 Champions Dr Midland, TX 79706

APPLICATION FOR AUTHORITY TO INJECT

To Whom it May Concern,

NOTICE IS HEREBY GIVEN; That Anthem Water Solutions, LLC, 5914 W. Courtyard Dr., Suite 320, Austin Texas, 78730, is requesting that the New Mexico Oil Conservation Division administratively approve the APPLICATION FOR AUTHORITY TO INJECT as follow:

PURPOSE: The intended purpose of the injection well is to dispose of salt water produced from permitted oil and gas wells.

WELL NAME AND LOCATION: Caracara 232534 Federal SWD 1 Located 14 miles west of Jal. SWSE Section 23, Township 25S, Range 34E, 49' from South Line & 2489' from East Line, Lea County, New Mexico.

NAME AND DEPTH OF DISPOSAL ZONE: Devonian-Silurian (17245' – 18298')

EXPECTED MAXIMUM INJECTION RATE: 30,000 barrels/day

EXPECTED MAXIMUM INJECTION PRESSURE: 3449 psi (surface)

Objections or requests for hearing must be filed with the New Mexico Oil Conservation Division within fifteen (15) days. Any objections or requests for hearing should be mailed to the Oil Conservation Division, 1220 South St. Francis Dr., Santa Fe, New Mexico 87505.

Additional information may be obtained by contacting Marshall Tippen (972) 795-4201.

Regards,

Marshall Tippen



ConocoPhillips 600 W ILLINOIS AVE MIDLAND, TX 79701

APPLICATION FOR AUTHORITY TO INJECT

To Whom it May Concern,

NOTICE IS HEREBY GIVEN; That Anthem Water Solutions, LLC, 5914 W. Courtyard Dr., Suite 320, Austin Texas, 78730, is requesting that the New Mexico Oil Conservation Division administratively approve the APPLICATION FOR AUTHORITY TO INJECT as follow:

PURPOSE: The intended purpose of the injection well is to dispose of salt water produced from permitted oil and gas wells.

WELL NAME AND LOCATION: Caracara 232534 Federal SWD 1 Located 14 miles west of Jal. SWSE Section 23, Township 25S, Range 34E, 49' from South Line & 2489' from East Line, Lea County, New Mexico.

NAME AND DEPTH OF DISPOSAL ZONE: Devonian-Silurian (17245' – 18298')

EXPECTED MAXIMUM INJECTION RATE: 30,000 barrels/day

EXPECTED MAXIMUM INJECTION PRESSURE: 3449 psi (surface)

Objections or requests for hearing must be filed with the New Mexico Oil Conservation Division within fifteen (15) days. Any objections or requests for hearing should be mailed to the Oil Conservation Division, 1220 South St. Francis Dr., Santa Fe, New Mexico 87505.

Additional information may be obtained by contacting Marshall Tippen (972) 795-4201.

Regards,

Marshall Tippen

Certified Mail® Labels

Jack Ball Anthem Water Solutions 5914 W. Courtyard Dr., Ste 320 Austin TX 78730-4924

Place label at top of the center of the envelope and fold at dotted line.

\$4.110 US POSTAGE FIRST-CLASS FROM 78730 08/03/2021 stamps endicia



Top of the page

Jack Ball Anthem Water Solutions 5914 W. Courtyard Dr., Ste 320 Austin TX 78730-4924

Place label at top of the center of the envelope and fold at dotted line.

\$4.110 US POSTAGE FIRST-CLASS FROM 78730 08/03/2021 stamps endicia

Print postage using Stamps.com Template SDC-3610

CERTIFIED MAIL® CERTIFIED MAIL®



EOG Resources Inc 5509 Champions Dr Midland TX 79706-2843

Anthem Water Solutions 5914 W. Courtyard Dr., Ste 320

CERTIFIED MAIL® CERTIFIED MAIL®



ConocoPhillips 600 W ILLINOIS AVE MIDLAND TX 79701-4882

Jack Ball Anthem Water Solutions 5914 W. Courtyard Dr., Ste 320 Austin TX 78730-4924

Place label at top of the center of the envelope and fold at dotted line.

\$4.110 US POSTAGE FIRST-CLASS FROM 78730 08/03/2021

stamps endicia

Place label at top of the center of the envelope and fold at dotted line.


Austin TX 78730-4924

Jack Ball

US POSTAGE FIRST-CLASS FROM 78730 08/03/2021 stamps endicia



CERTIFIED MAIL® CERTIFIED MAIL®



MARATHON OIL PERMIAN LLC 5555 SAN FELIPE ST. HOUSTON TX 77056-2701

CEBTIFIED MAIL® CERTIFIED MAIL®



New Mexico BLM 620 E Greene St. Carlsbad NM 88220

Certified Mail® Labels

Jack Ball Anthem Water Solutions 5914 W. Courtyard Dr., Ste 320 Austin TX 78730-4924

S4.110
US POSTAGE
FIRST-CLASS
FROM 78730
08/03/2021
stamps
endicia

Top of the page

Place label at top of the center of the envelope and fold at dotted line.

CERTIFIED MAIL® **CERTIFIED MAIL®**



NMOCD District 1 1625 N. French Drive Hobbs NM 88240-9273

Place label at top of the center of the envelope and fold at dotted line.

> **CERTIFIED MAIL® CERTIFIED MAIL®**

Place label at top of the center of the

envelope and fold at dotted line.

CERTIFIED MAIL® CERTIFIED MAIL®

Print postage using Stamps.com Template SDC-3610

CERTIFIED MAIL®

CERTIFIED MAIL®

Place label at top of the center of the envelope and fold at dotted line.