
NSL 11/15/99

SDX RESOURCES, INC.

P.O. BOX 5061 MIDLAND, TEXAS 79704 (915) 685-1761

Oct. 22, 1999



NMOCD 2040 South Pacheco Street Santa Fe, NM 87505

Attention: Mr. Mike Stogner

RE: N W State # 9

Sec. 31 T17S R28E 2310 FSL, 270 FEL

Eddy County, New Mexico

Dear Mr. Stogner,

SDX Resources, Inc. is the operator of the NW State lease covering 560 acres of State Lease # 647, located in the NE/4 & SW/4 of Sec. 32, SE/4 SE/4 of sec. 29, E/2 E/2 of sec. 31 T17S R28E, and the NE/4 NE/4 of Sec. 6 T18S R28E. The NW St. # 9 well has been staked at a non-standard location of 270' FEL and 2310' FSL of Sec. 31 T17S R28E. The location was moved to avoid existing power lines and a county road. This will only encroach on an internal proration unit line within the lease. Offset operators have been notified. SDX request that this letter serve as an application for administrative approval of the NW State # 9 location. A survey plat, a topographic map, and a lease map accompany this application. As shown on the lease map, the # 9 location chosen is necessary to maintain a consistent primary development pattern that will allow the possibility of future infill drilling (shown on lease map) to set up a secondary recovery project. Your assistance in this matter is greatly appreciated.

Sincerely,

Chuck Morgan

Chuck Maga

Enclosures

Dietrict.1 1825 N. French Dr., Hobbs, NM 88240

State of New Mexico Energy, Minerals & Natural Resources

Artes

Form C-102 Revised March 17, 1999

Plateful II \$11 South Pirst, Arrests, NM \$6210 Dietrics III

1008 2in Brazes Rd., Autoc, HM 87416

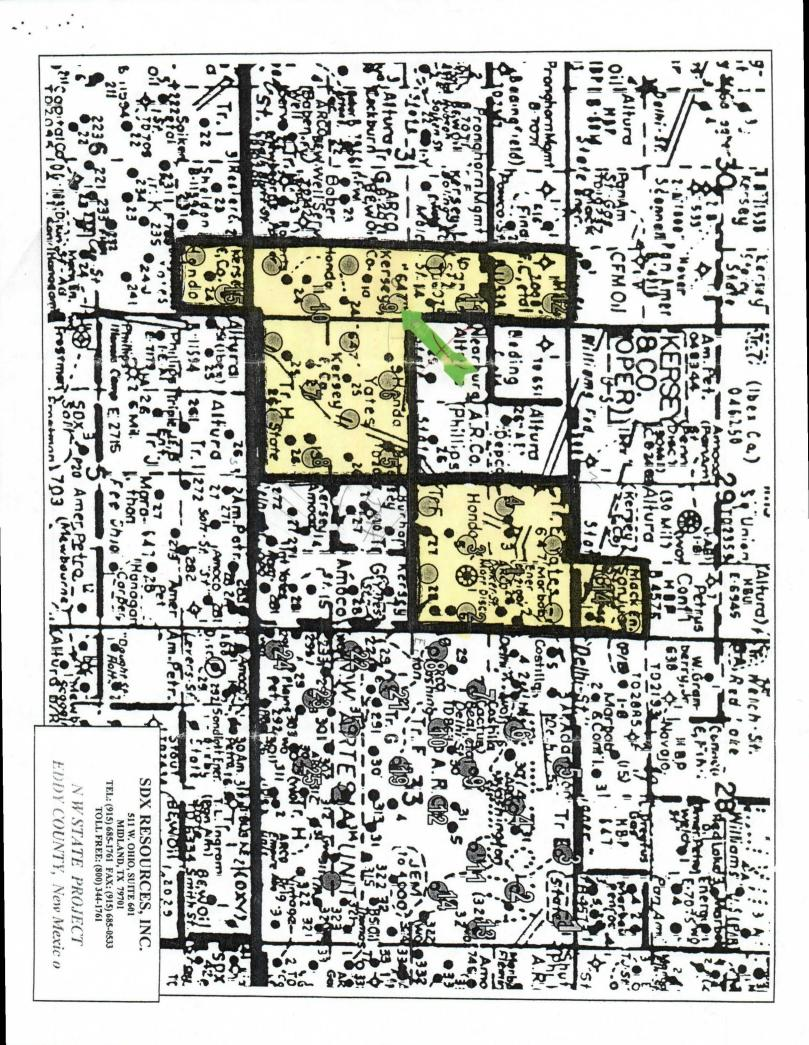
OIL CONSERVATION DIVISION 2040 South Pacheco Santa Fe. NM 87505

Submit to Appropriate District Office

State Lease - 4 Copies Fee Lease - 3 Copies

PRESERVE LY 1948 South Paches	e, Santa Fe,		ELL LO	CATIO	N AND ACR	EAGE DEDIC	ATION PLA	T] AMEI	NDED REPORT	
1,	LPI Number		T	700 Cod 3230		'Ped Name Artesia (QN-GB-SA)					
24439	NW S	TATE	'Preparty Name 'ATE						* Welt Number 9		
OGRID (SDX	RESOUR	Operator Mause RESOURCES, INC.						Elevation 3689 .		
19 Surface Location											
UL or let no.	Section	Lonnopph	Range	Lat tike	Post from the	North/South line	Post from the	East	West tier:	County	
I	31	17-S	28-E		2310	SOUTH	270	EAS	ST	EDDY	
			¹¹ Bo	ttom Hol	e Location If	Different From	n Surface				
till or let us.	Section	Tomatip	Range	Let ide	Papi Sress the	Neeth/Senth Bas	Fact from Out	Past	West line	County	
³⁷ Dedicated Acres 40	Joint or	Infit "C	enselløstien	Code Or	der No.		 				
40					······································						

NO ALLOWABLE WILL BE ASSIGNED TO THIS COMPLETION UNTIL AL INTERESTS HAVE BEEN CONSOLIDATED OR A NON-STANDARD UNIT HAS BEEN APPROVED BY THE DIVISION "OPERATOR CERTIFICATION l hereby certify that the information contained herein is true and tte to the best of my knowledge and belief emoral Bonnie Atwater Regulatory Tech. 10/8/99 "SURVEYOR CERTIFICATION hereby certify that the well location shown on this plat was ted from field nates of actual surveys made by me under my supervision, and that the same is true and correct the best of my belief. 1999 2310



District I PO Box 1980, Hobbs, NM 88241-1980

District II 811 South First, Artesia, NM 88210

District IV 2040 South Pacheco, Santa Fe, NM 87505

District III 1000 Rio Brazos Rd., Aztec, NM 87410

State of New Mexico

Energy, Minerals & Natural Resources Department

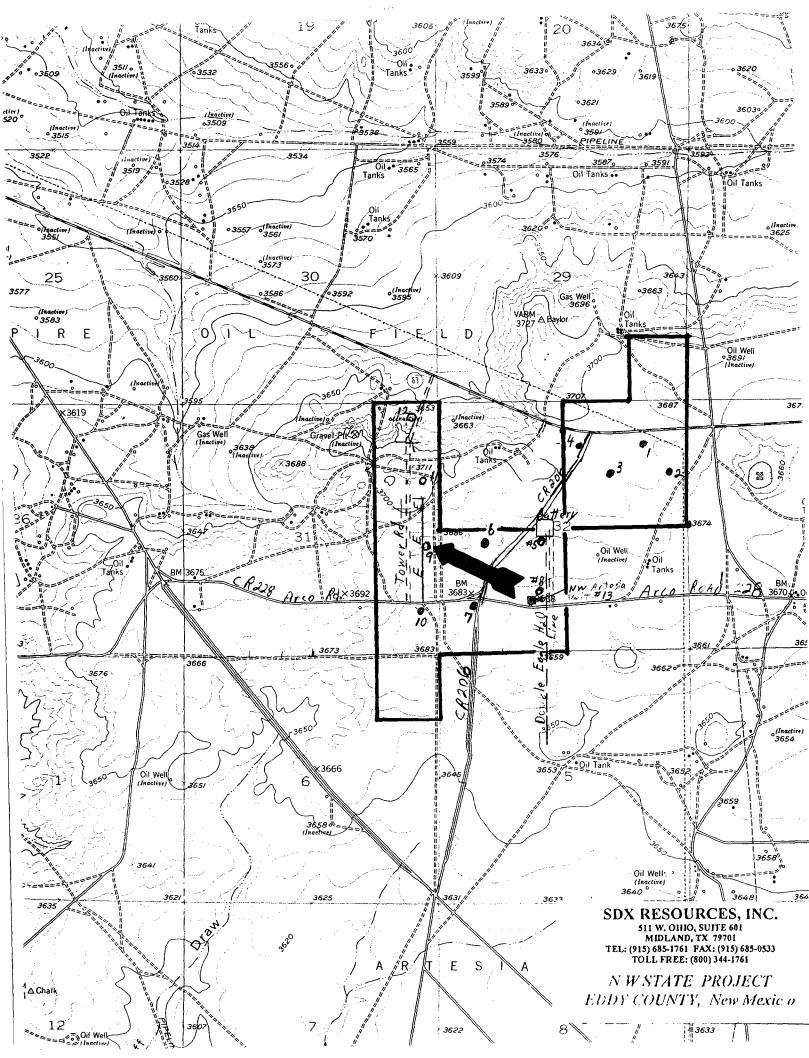
OIL CONSERVATION DIVISION 2040 South Pacheco Santa Fe, NM 87505

Form C-101 Revised October 18, 1994 Instructions on back Submit to Appropriate District Office

State Lease - 6 Copies Fee Lease - 5 Copies

AMENDED REPORT

/ (i Li O/ (I ION I	OKF	=LZIAII I	ואט טוו	LL, KE-EN	HER, DE		IN, PLUGD	AUN,	, UR AL	D A ZONE	
Operator Name and Address SDX Resources, Inc. PO Box 5061										2 OGRID Number 020451		
Midland, TX 79704 915/685-1761									3API Number 30 - 0			
₄Property 2443	N	W State	₅Proper	erty Name					∘Well No. 9			
Surface Location												
UL or lot no.	o. Section Township 31 17S		Range 28E	Lot Idn	Feet from the 2310	North/South line South		Feet from the 270	East/West Line East		County Eddy	
Proposed Bottom Hole Location If Different From Surface												
UL or lot no.	UL or lot no. Section To		Mnship Range Lot Idn		Feet from the	e North/South line		Feet from the	East/West Line		County	
Proposed Pool 2 Artesia (QN-GB-SA) (03230)												
												
11Work Typ N		12Well Type Code		13Cable	/Rotary	14Lease Type Code		15Ground Level Elevation 3689				
16 Multiple No			17Proposed Depth 3500		18Formation QN-GA-SA		19Contractor Capstar		20 Spud Date 10-21-99			
<u> </u>		<u></u>	21	Propose	ed Casing a	and Ceme	nt P	rogram	 -	<u> </u>	<u> </u>	
Hole Size	Casing	Casing Size Casing V		weight/foot	Setting Dep	ng Depth Sacks of Ce		ment Es		stimated TOC		
12-1/4" 7-7/8"			8-5/8' 5-1/2"		24# 14#	450 3500		350 sx Class C 350 POZ + 400 Lite		Surface Surface		
7-7/8		· · · · · · · · · · · · · · · · · · ·	J- 1/2		1477	3300		350 POZ + 400 Lite		Gunace		
22 Describe the nu	ronosed nm	gram If thi	s application	is to DEEDE	N or PI LIG BACK	cive the data or	the o	resent amountive a	one and	proposed ne	w productive zone.	
Describe the blow	wout prever	ntion progra	m, if any. U	se additional	sheets if necessa	ry.	n ute þi	esent productive 2	one and	proposed ne	w productive zone.	
Plan to drill a 12-1/4" hole to appx 450'. Circ Class C cmt. Drill 7-7/8" hole to TD (3500'). Run OH logs. Run 5-1/2" csg & circ cmt. Perf the QN-GB-SA zone & stimulate as necessary for optimum production.												
The second of th												
23I hereby certify that the information given above is true and complete to the best of my knowledge and belief.						OIL CONSERVATION DIVISION						
Signature: Somme Livetus						Approved By:						
Printed name:		Title:										
^{Title:} Regulat	,	Approval Date: Expiration Date:										



OFFSET OPERATORS

Altura Energy ATTN: Land Dept 500 W. Texas Midland, TX 79701

Yates Etal ATTN: Brent May 105 S. Fourth St Artesia, NM 88210