THIS CHECKLIST IS MANDATORY FOR ALL ADMINISTRATIVE APPLICATIONS FOR EXCEPTIONS TO DIVISION RULES AND REGULATIONS WHICH REQUIRE PROCESSING AT THE DIVISION LEVEL IN SANTA FE

## **Application Acronyms:**

[NSL-Non-Standard Location] [NSP-Non-Standard Proration Unit] [SD-Simultaneous Dedication]
[DHC-Downhole Commingling] [CTB-Lease Commingling] [PLC-Pool/Lease Commingling]
[PC-Pool Commingling] [OLS - Off-Lease Storage] [OLM-Off-Lease Measurement]
[WFX-Waterflood Expansion] [PMX-Pressure Maintenance Expansion]
[SWD-Salt Water Disposal] [IPI-Injection Pressure Increase]
[EOR-Qualified Enhanced Oil Recovery Certification] [PPR-Positive Production Response]

[1]	TYPE OF AF	PLICATION	ON - Che	ck Tho	ose Which App	ly for [A]
	EA)	Location -	Spacing	Unit -	Simultaneous	Dedication
		<u>NSL</u>	NSP	SD		

D State 70 30-015-39742

Check One Only for [B] or [C]

- [B] Commingling Storage Measurement
  DHC CTB PLC PC OLS OLM
- [C] Injection Disposal Pressure Increase Enhanced Oil Recovery WFX PMX SWD IPI EOR PPR
- [D] Other: Specify
- [2] NOTIFICATION REQUIRED TO: Check Those Which Apply, or \_ Does Not Apply Working, Royalty or Overriding Royalty Interest Owners
  - Offset Operators, Leaseholders or Surface Owner
  - [C] Application is One Which Requires Published Legal Notice
  - Notification and/or Concurrent Approval by BLM or SLO
    U.S. Bureau of Land Management Commissioner of Public Lands, State Land Office
  - For all of the above, Proof of Notification or Publication is Attached, and/or,
  - [F] Waivers are Attached
- [3] SUBMIT ACCURATE AND COMPLETE INFORMATION REQUIRED TO PROCESS THE TYPE OF APPLICATION INDICATED ABOVE.
- [4] **CERTIFICATION:** I hereby certify that the information submitted with this application for administrative approval is **accurate** and **complete** to the best of my knowledge. I also understand that **no action** will be taken on this application until the required information and notifications are submitted to the Division.

Note: Statement must be completed by an individual with managerial and/or supervisory capacity.

Print or Type Name

BRIAN WOOD (505) 466-8120 FAX 466-9682 Signature

Title

Date

CONSULTANT

1-19-12

Apache Corporation's

e-mail Address

brian@permitswest.com



# REQUEST FOR ADMINISTRATIVE APPROVAL NONSTANDARD LOCATION APACHE CORPORATION D STATE 70 190' FNL & 2380' FEL SECTION 35, T. 17 S., R. 28 E., EDDY COUNTY, NM API 30-015-39742

I. The well is on New Mexico State Land Office (NMSLO) oil and gas lease X0-0647-0405 and State surface. The well is 1,580' from the closest lease line. The proposed oil well is nonstandard for the Artesia; Glorieta-Yeso (O) Pool (96830) due to land uses. A copy of the APD cover sheet is attached (Exhibit A).

Apache requests a nonstandard location due to land uses. There are already 3 Yeso wells, 4 Abo wells, 2 Queen-Grayburg-San Andres wells, 1 plugged and abandoned well, two overhead power lines, one authorized but as yet unbuilt caliche pit, well roads, and multiple pipelines in the NWNE Section 35.

The 8,746.59 acre state lease comprises all of Sections 25 and 26, W2NW4 & NE4 Section 35, N2 Section 36, et al. The well was planned to be staked at 330 FNL & 2310 FEL. However, that spot is already occupied by Quantum's producing Artesia Unit 9 well (330 FNL & 2310 FEL; 30-015-01750) and would force the reroute of 1 road, 2 overhead power lines, and at least 3 pipelines (see Exhibit B). The Artesia Unit 9 produces from the Queen-Grayburg-San Andres.

A standard location must be at least 330' from the quarter-quarter line. The well bore is 190' from the north quarter-quarter line and 260' from the west quarter-quarter line (see C-102 as EXHIBIT C).

II. A C-102 form showing the well and 40 acre pro ration unit (NWNE Section 35) is attached as EXHIBIT D.

The oil and gas lease boundary is marked as a solid line on the attached (EXHIBIT E) topographic map. The well bore encroaches 140' too far north and 70' too far west. All encroachments are part of the same lease. There are 3 Yeso wells (all Apache) in each of the encroached quarter-quarters (SESW & SWSE Section 26 and NENW Section 35). The quarter-quarters are

part of the same state lease. All eight bordering or cornering quarterquarters (dashed line squares) are part of the same state lease.

III. See Exhibit F for existing Yeso wells (circles). Apache operates all Yeso wells (circles on Exhibit F) in the 8 offset quarter-quarters. Closest (636') existing Yeso well is Apache's D State 7 (30-015-31423) at 430 FNL & 2310 FWL 35-17s-28e.

Apache has Yeso wells in 5 of the 8 offset quarter-quarter-quarters. The SESESW & SESWSE Section 26 and SENENW Section 35 do not have Yeso wells. There are no Yeso wells in the SENW and S2NE4 Section 35.

This information is current and correct.

- IV. See Exhibits D and F for the proposed well, proration unit, drilling windows, and all wells. Apache does not believe it is cost effective to directionally drill from an existing pad.
- V. See Exhibits B and F for surface uses (Quantum's Artesia Unit 9 well, two overhead power lines, road, and multiple pipelines) that prevent use of a legal location.
- VI. Archaeology is not an issue.
- VII. The well was planned to be staked at 330 FNL & 2310 FEL. However, that spot is already occupied by Quantum's producing Artesia Unit 9 well (330 FNL & 2310 FEL; 30-015-01750) and would force the reroute of 1 road, 2 overhead power lines, and at least 3 pipelines (see Exhibit B). The Artesia Unit 9 produces from the Queen-Grayburg-San Andres.
- VIII. Apache does not believe directional drilling to a legal bottom hole location is cost effective.
- IX. i hereby certify that Apache Corporation and its partners have 100% of the Yeso working interest in the lease which comprises the proposed 40 acre spacing unit and the adjacent quarter-quarters on one or more of the two sides or the single closest corner to the proposed well toward which it encroaches and that the information is current and correct.



I hereby attest that I, on or before the date that the application was submitted to the division, sent notification to the affected persons (see EXHIBIT G) by certified mail, return receipt requested, advising them that if they have an objection it must be filed in writing within 20 days from the date the division receives the application. These affected persons have working or royalty interests in quarter-quarters which border the 40 acre spacing unit. Said notice was sent to:

NM State Land Office
COG Operating LLC
Khody Land and Minerals Company
Yates Petroleum Corporation
Chase Oil Corporation
Marathon Oil Company

	51	rack
Brian	Wood,	Consultant

1-19-12

Date

STATE OF NEW MEXICO	)
•	) SS
COLINTY OF SANTA FF	)

The foregoing instrument was acknowledged before me this 19th day of January, 2012 by Brian Wood. Witness my hand and official seal.

Notary Public

My Commission Expires:

9-10-15

Business Address: 37 VERANO LCOP, SANTA FE, NM 87508

cc: Flores, OCD (Artesia & Santa Fe)



KATHRYN K. WOOD

District I 1625 N. Franch Dr., Hobbs, NM 88240 Phona:(575) 393-6161 Fax:(575) 393-0720 District II 811 S. First St., Artesia, NM 88210 Phone:(575) 748-1283 Fax:(575) 748-9720 District III 1000 Rio Brazos Rd., Aztec, NM 87410 Phona: (505) 334-6178 Fax: (505) 334-6170 District IV 1220 S. St Francis Dr., Santa Fe, NM 87505 Phona: (505) 476-3470 Fax: (505) 476-3462

## State of New Mexico

**Energy, Minerals and Natural Resources** 

August 1, 2011 Permit 141005

Ferm C-101

**Oil Conservation Division** 1220 S. St Francis Dr. Santa Fe, NM 87505

	APPLICATION FOR PERMIT TO DRILL, RE-ENTER, DEEPEN, 1	PLUGBACK, OR ADD A ZONE
--	--	-------------------------

	INTERCRITION FOR FERMINE TO DIGIDE, ICE ENTERG DELIZA, I DOOD TORY, OR I DONE						
1.	Operator Name and Address	2. OGRID Number					
20	873 3. API Number						
303 Veterans Airpark Lane Midland, TX 79705							
	1120min, 212 ///05	30-015-39742					
4. Property Coda	5. Property Nama	6. Well No.					
308712	D STATE	. 070					

7. Surface Location

UL - Lot	Section	Township	Ranga	Lot Idn	Feet From	N/S Lina	Feet From	E/W Line	County
В	35	178	28E	В	190	N	2380	Ē	EDDY

8. Pool Information

ARTESIA; GLORIETA-YESO (O)	96830

Additional Well Information

r	11001100000 77 Co 20110100000							
l	9. Work Type	10. Well Type OIL		il Type 11. Cable/Rotary 12. Lesse Type		13. Ground Level Elevation		
l	New Well				State	3684		
	14. Multiple	15. Proposed Depth		16. Formation	17. Contractor	18. Spod Date		
l	N	4600		Yeso Formation				
	Depth to Ground water			Distance from nearest fresh water wei	Distance to nearest surface water			

19. Proposed Casing and Cement Program

Type	Hole Size	Casing Type	Casing Weight/ft	Setting Depth	Sacks of Cement	Estimated TOC
Surf	12.25	8.625	24	400	300	
Prod	7.875	5.5	17	4600	740	

Casing/Cement Program: Additional Comments

Proposed Blowout Prevention Program

1 toposed Diowods 1 tevension 1 togram								
Туре	Working Pressure	Test Pressure	Manufacturer					
Hedril	3000	2000						

of my knowledge and belief.  I further certify that the drilling	given above is true and complete to the best pit will be constructed according to	OIL CONSERVATION DIVISION  Approved By: Randy Dade			
NMOCD guidelines , a genera OCD-approved plan .	l permit 🗆, or an (attached) alternative				
Printed Name: Electronically	filed by Bobby Smith	Title: District Supervisor			
Title:		Approved Date: 12/6/2011 Expiration Date: 12/6/2013			
Email Address: bobby.smith	@apachecorp.com				
Date: 12/5/2011	Phone: 432-818-1020	Conditions of Approval Attached			



### SECTION 35, TOWNSHIP 17 SOUTH, RANGE 28 EAST, N.M.P.M. EDDY COUNTY NEW MEXICO 600' CHEVRON PIPELINE CO. BPL SECTION 26 SECTION 35 150' NORTH **OFFSET** 3686.0' EXIST. APACHE EMPIR ABO #E-391 WELL PÄD D STATE #70 150' EAST $\Box$ 0 OFFSET □ 150' WEST 3682.9' ELEV. 3683.8' **OFFSET** LAT.=32.798296° N LONG.=104.145752° W poly line 3684.4 LAT.=32° 47' 54" N LONG.=104° 08' 45" W ENERGY FIELD SERVI ELEC. LN. 4-W O.H. 150' SOUTH "3" POLY (4) 3" FUL IN. ≈ MELROSE OFFSET OPERATING CO. 1 3682.9 3-W O.H. ELEC. LN. ARTESIA UNIT #9| 330 FNL & 2310 FEL poly lines 600' EXHIBIT B DIRECTIONS TO LOCATION FROM THE INTERSECTION OF U.S. HWY. #82 AND CO. 100 100 200 Feet RD. #209 (TURKEY TRACK RD.), GO SOUTH ON LEASE ROÀD APPROX. 300 FEÉT. TURN LEFT AND GO Scale: 1"=100 NORTHEAST APPROX. 0.1 MILE. TURN RIGHT ON LEASE ROAD AND GO APPROX. 0.1 MILE. THE APACHE CORPORATION LOCATION STAKE IS APPROX. 300 FEET EAST OF LEASE ROAD. D STATE #70 WELL LOCATED 190 FEET FROM THE NORTH LINE AND 2380 FEET FROM THE EAST LINE OF SECTION 35, TOWNSHIP 17 SOUTH, RANGE 28 EAST, N.M.P.M., PROVIDING SURVEYING SERVICES EDDY COUNTY, NEW MEXICO SINCE 1946 JOHN WEST SURVEYING COMPANY Survey Date: 11/10/11 Sheet Sheets of 412 N. DAL PASO HOBBS, N.M. 88240 W.O. Number: 11.11.2313 Dr. By: ACR Rev 1: (575) 393-3117 Rel. W.O.: . 11112313 Scale: 1"=100 Date: 11/30/11

DISTRICT II 811 S. First St., Artesia, NM 88210 Phone: (575) 748-1283 Fax: (575) 748-9720

DISTRICT III

1000 Rio Brazus Road, Aztec, NM 87410
Phone: (505) 334-6178 Fax: (505) 334-6170

DISTRICT IV

DISTRICT IV

1220 S. St. Francis Dr., Santa Fe, NM 87505
Phone: (505) 476-3460 Fax: (505) 476-3462

API Number

## State of New Mexico Energy, Minerals & Natural Resources Department OIL CONSERVATION DIVISION 1220 South St. Francis Dr. Santa Fe, New Mexico 87505

Form C-102 Revised August 1, 2011 Submit one copy to appropriate District Office

□AMENDED REPORT

## WELL LOCATION AND ACREAGE DEDICATION PLAT

Pool Code

Property Co	ode			Property Name D STATE				We	Well Number 70		
OGRID No.				Operator Name APACHE CORPORATION					Elevation 3684'		
		l			Surface Locati	·····	9.8.4.1. · · · · · · · · · · · · · · · · · ·		<u> </u>		
UL or lot No.	Section	Townshi	p Range	Lot Idn	Feet from the	North/South line	Feet from the	East/West line	County		
В	35 :	17-S	28-E		190	NORTH	2380	EAST	EDDY		
······································			<del> </del>	Bottom Ho	le Location If Diffe	erent From Surface					
UL or lot No.	Section	Townshi	p Range	Lot Idn	Feet from the	North/South line	Feet from the	East/West line	County		
	; ; a										
Dedicated Acres	Joint or	Infill	Consolidation C	Code Oro	ler No.						
	<u> </u>				, <u>, , , , , , , , , , , , , , , , , , </u>						
NO ALLOWABLE W	ILL BE ASSIG	NED TO THE	S COMPLETION U	NTIL ALL INTI	RESTS HAVE BEEN C	CONSOLIDATED OR A 1	NON-STANDARD UNIT	HAS BEEN APPROVI	ED BY THE DIVISION		
								·			
	; I			· •	l	380'	OPER	ATOR CERTIF	CATION		
	.			!	1			ify that the information b the best of my knowledge			
	; }			190,	1			unization either owns a w neral interest in the land i			
	. 1					•		ttom hole location or has ocation pursuant to a con			
				1			of such min	eral or working interest, o cement or a compulsory p	or to a voluntary		
	<u> </u>							ntered by the division.			
	,				000000000000000000000000000000000000000						
					COORDINATES 27 NME		Signature		Date		
				SURFAC	E LOCATION			, m	m		
	1				4182.2 N		Printed Na	$_{\scriptscriptstyle{ ext{ime}}}$ $\}$ EXHIB	IT C }		
	1 €		•		7639.7 E 2.798296° N			uuu			
	, 1				2.790290 N 04.145752° W		E-mail Ad	dress			
	<del>,</del>				47' 54" N		SURV	EYOR CERTIF	ICATION		
				LONG. = 10	4' 08' 45" W		11	tify that the well location			
				1	I			from field notes of actual my supervision, and that			
	,						11	to the best of my belief.			
	. 1			1			Date of Su	NOVEMBER 10	, 2011		
							Signature &	B. QANI'M Professional	l Surveyor:		
	— <del></del> 1		<del> </del>	1				NALD J E	46.		
	,			-				EN WET			
				1	İ		PS:	3230 0	- 1		
	; I	•		l			<b>法</b>	1XDE/			
	,						6/1/1/6/	1 Cult	#ideon 12642		
				1			Certificate	Number Gary G Ronald In Ulumpun IW	£idson 12641 J. Eidson 3239		
L				1			ACR "	William William IM	SC W.O.: 11.11.2313		

District I
1625 N. French Dr., Hobbs, NM 88240
Phone:(575) 393-6161 Fax:(575) 393-0720
District II
811 S. First St., Artesia, NM 88210
Phone:(575) 748-1283 Fax:(575) 748-9720
District III
1000 Rio Brazos Rd., Aztec, NM 87410
Phone:(505) 334-6178 Fax:(505) 334-6170
District IV
1220 S. St Francis Dr., Santa Fe, NM 87505

Phone:(505) 476-3470 Fax:(505) 476-3462

## State of New Mexico Energy, Minerals and Natural Resources Oil Conservation Division 1220 S. St Francis Dr. Santa Fe, NM 87505

Form C-102 August 1, 2011

Darmit 141005

## WELL LOCATION AND ACREAGE DEDICATION PLAT

30-015-39742	96830	ARTESIA; GLOR	IETA-YESO (O)
4. Property Code	5. Proper		6. Well No.
308712	D ST.		070
7. OGRID No.	8. Operati		9. Elevation
873	APACHI		3684

10. Surface Location

UL - Lot	Section	Township	Range	Lot Idn	Feet From	N/S Line	Feet From	E/W Line	County
В	35	178	28E		190	N	2380	E	EDDY

11. Bottom Hole Location If Different From Surface

UL - Lot	Section	Township	Range	Lot Idn	Feet From	N/S Line	Feet From	E/W Line	County
	cated Acres	13. J	oint or Infill	14	. Consolidation	Code		15. Order No.	

## NO ALLOWABLE WILL BE ASSIGNED TO THIS COMPLETION UNTIL ALL INTERESTS HAVE BEEN CONSOLIDATED OR A NON-STANDARD UNIT HAS BEEN APPROVED BY THE DIVISION

	•	

## OPERATOR CERTIFICATION

I hereby certify that the information contained herein is true and complete to the best of my knowledge and belief, and that this organization either owns a working interest or unleased mineral interest in the land including the proposed bottom hole location(s) or has a right to drill this well at this location pursuant to a contract with an owner of such a mineral or working interest, or to a voluntary pooling agreement or a compulsory pooling order heretofore entered by the division.

E-Signed By: Bobby Smith

Title:

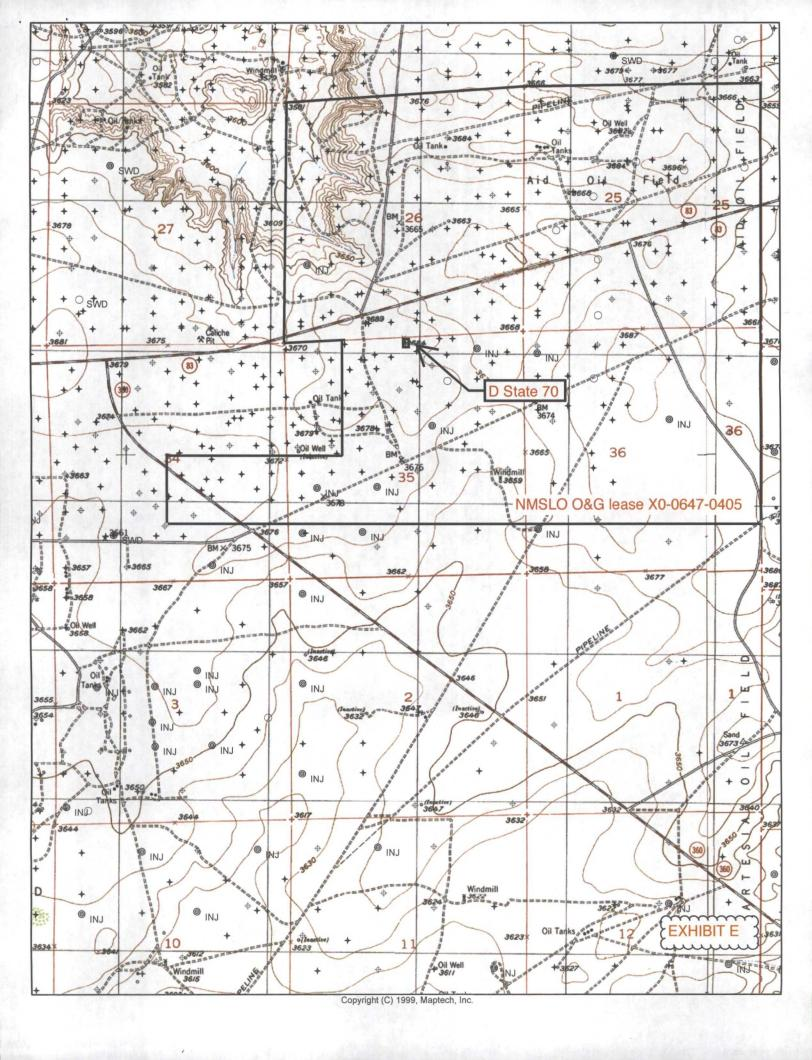
Date: 12/5/2011

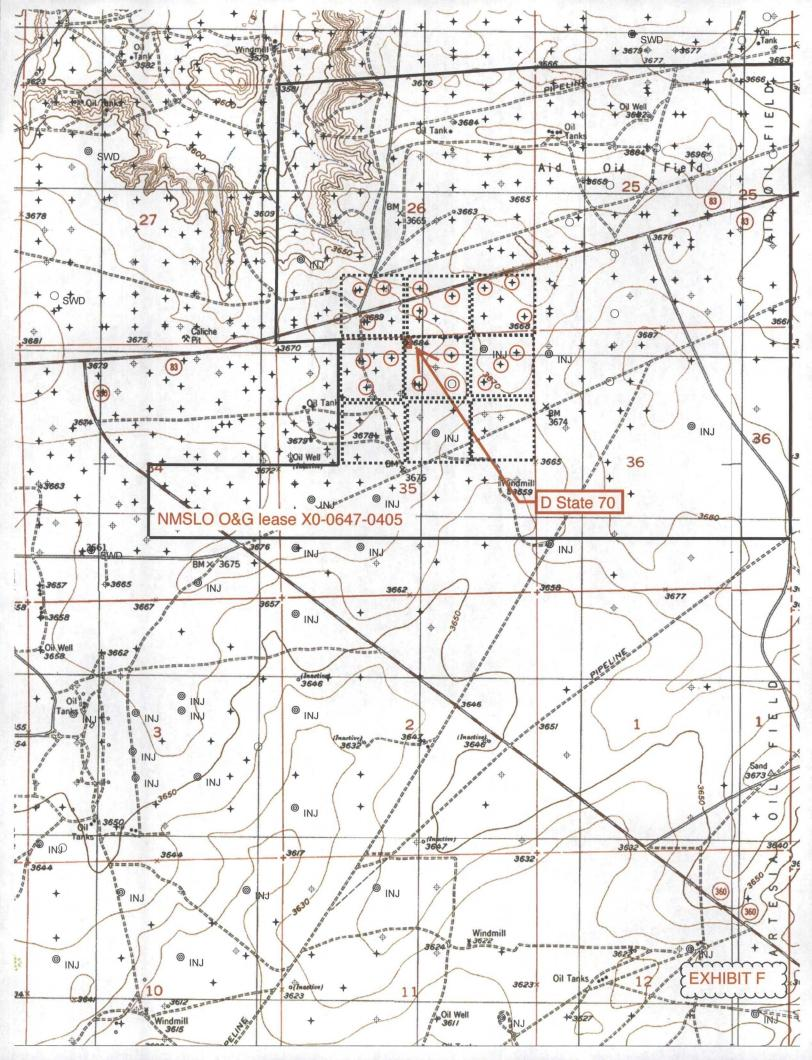
## SURVEYOR CERTIFICATION

I hereby certify that the well location shown on this plat was plotted from field notes of actual surveys made by me or under my supervision, and that the same is true and correct to the best of my belief.

Surveyed By: RONALD EIDSON Date of Survey: 11/10/2011 Certificate Number: 3239







NM State Land Office P. O. Box 1148 Santa Fe, NM 87504

As required by New Mexico Oil Conservation Division Rules, I am notifying you of the following nonstandard location (NSL) for a well. This letter is a notice only. No action is needed unless you have questions or objections.

Apache Corporation is applying to drill its D State 70 oil well. The minimum state distance for such an oil well is 330° from a quarter-quarter line. The well is 140° further north and 70° further west than is standard (see attachment). Thus, it is a nonstandard location. The NSL is due to land uses.

Well Name: D State 70 <u>TD</u>: 4,600' Proposed NSL Zone: Artesia; Glorieta-Yeso (O)

NSL Acreage Dedication: 40 acres (NWNE Section 35, T. 17 S., R.28 E., Eddy County, NM

on State lease X0-0647-0405 (well is ≥1,580' from the closest lease boundary)

Approximate Location: \$10 air miles west-southwest of Loco Hills, NM

Applicant Name: Apache Corporation (432) 818-1167


Applicant's Address: 303 Veterans Airpark Lane, Suite 300, Midland, TX 79705

Submittal Information: Application for a nonstandard location will be filed with the NM Oil Conservation Division (NMOCD). If you have an objection, then it must be filed in writing within 20 days from the date the NMOCD receives the application. The New Mexico Oil Conservation Division address is 1220 South St. Francis Dr. Santa Fe, NM 87505. Their phone number is (505) 476-3440.

Please call me if you have any questions.

Sincerely,

Brian Wood





David Evans COG Operating LLC 550 West Texas Ave., Suite 100 Midland, TX 79701

Dear Mr. Evans:

As required by New Mexico Oil Conservation Division Rules, I am notifying you of the following nonstandard location (NSL) for a well. This letter is a notice only. No action is needed unless you have questions or objections.

Apache Corporation is applying to drill its D State 70 oil well. The minimum state distance for such an oil well is 330' from a quarter-quarter line. The well is 140' further north and 70' further west than is standard (see attachment). Thus, it is a nonstandard location. The NSL is due to land uses.

Well Name: D State 70 TD: 4,600'

Proposed NSL Zone: Artesia, Glorieta-Yeso (O)

NSL Acreage Dedication: 40 acres (NWNE Section 35, T. 17 S., R.28 E., Eddy County, NM

on State lease X0-0647-0405 (well is  $\geq 1,580$ ) from the closest lease boundary)

Approximate Location: ≈10 gir miles west-southwest of Loco Hills, NM

Applicant Name: Apache Corporation (432) 818-1167

Applicant's Address: 303 Veterans Airpark Lane, Suite 300, Midland, TX 79705

Submittal Information: Application for a nonstandard location will be filed with the NM Oil Conservation Division (NMOCD). If you have an objection, then it must be filed in writing within 20 days from the date the NMOCD receives the application. The New Mexico Oil Conservation Division address is 1220 South St. Francis Dr. Santa Fe, NM 87505. Their phone number is (505) 476-3440.

Please call me if you have any questions.

Postage \$ \$0.64 0501

Restricted Delivery Fee (Endorsement Required)

Restricted Delivery Fee (Endorsement Required)

Total Postage & Fees \$ \$5.79 01/19/2012

Sent To

Sireet, Apr. No. or PO Box No.

City, State; ZiP+4

Sincerely,

Brian Wood

Land Department Khody Land and Minerals Company 3817 NW Expressway, Suite 950 Oklahoma City, OK 73112

As required by New Mexico Oil Conservation Division Rules, I am notifying you of the following nonstandard location (NSL) for a well. This letter is a notice only. No action is needed unless you have questions or objections.

Apache Corporation is applying to drill its D State 70 oil well. The minimum state distance for such an oil well is 330' from a quarter-quarter line. The well is 140' further north and 70' further west than is standard (see attachment). Thus, it is a nonstandard location. The NSL is due to land uses.

Well Name: D. State 70 ID: 4,600'

Proposed NSL Zone: Artesia; Glorieta-Yeso (O)

NSL Acreage Dedication: 40 acres (NWNE Section 35, T. 17 S., R.28 E., Eddy County, NM on State lease X0-0647-0405 (well is \$\geq 1,580' from the closest lease boundary)

Approximate Location: ≈10 air miles west-southwest of Loco Hills, NM

Applicant Name: Apache Corporation (432) 818-1167

Applicant's Address: 303 Veterans Airpark Lane, Suite 300, Midland, TX 79705

Submittal Information: Application for a nonstandard location will be filed with the NM Oil Conservation Division (NMOCD). If you have an objection, then it must be filed in writing within 20 days from the date the NMOCD receives the application. The New Mexico Oil Conservation Division address is 1220 South St. Francis Dr. Santa Fe, NM 87505. Their phone number is (505) 476-3440.

Please call me if you have any questions.

Sincerely,

Brian Wood

U.S. Postal Servicem
CERTIFIED MAIL RECEIPT
(Domestic Mail Only: No Insurance Coverage Provided)
SEORGALIVERY Information visit out violation was second
Postage \$ 40.64 0501

Certified Fee \$2.85 AFT A contributed (Endorsement Required)
Restricted Delivery Fee (Endorsement Required)
Total Postage & Fees \$ 5.79 01/19/2012

Sent To
Sireet, Apt. No.;
or PO Box No.
City, State, ZIP+4



Chuck Moran Yates Petroleum Corporation 105 South 4th St. Artesia, NM 88210

Dear Mr. Moran:

As required by New Mexico Oil Conservation Division Rules, I am notifying you of the following nonstandard location (NSL) for a well. This letter is a notice only. No action is needed unless you have questions or objections.

Apache Corporation is applying to drill its D State 70 oil well. The minimum state distance for such an oil well is 330' from a quarter-quarter line. The well is 140' further north and 70' further west than is standard (see attachment). Thus, it is a nonstandard location. The NSL is due to land uses.

Well Name: D State 70 TD: 4,600'

Proposed NSL Zone: Artesia; Glorieta-Yeso (O)

NSL Acreage Dedication: 40 acres (NWNE Section 35, T. 17 S., R.28 E., Eddy County, NM

on State lease X0-0647-0405 (well is  $\geq 1,580$ ' from the closest lease boundary)


Approximate Location: ≈10 air miles west-southwest of Loco Hills, NM

Applicant Name: Apache Corporation (432) 818-1167

Applicant's Address: 303 Veterans Airpark Lane, Suite 300, Midland, TX 79705

Submittal Information: Application for a nonstandard location will be filed with the NM Oil Conservation Division (NMOCD). If you have an objection, then it must be filed in writing within 20 days from the date the NMOCD receives the application. The New Mexico Oil Conservation Division address is 1220 South St. Francis Dr. Santa Fe, NM 87505. Their phone number is (505) 476-3440.

Please call me if you have any questions.



Sincerely,

Brian Wood



Staci Sanders Chase Oil Corporation P. O. Box 960 Artesia, NM 88211-0960

Dear Ms. Sanders:

As required by New Mexico Qil Conservation Division Rules, I am notifying you of the following nonstandard location (NSL) for a well. This letter is a notice only. No action is needed unless you have questions or objections.

Apache Corporation is applying to drill its D State 70 oil well. The minimum state distance for such an oil well is 330' from a quarter-quarter line. The well is 140' further north and 70' further west than is standard (see attachment). Thus, it is a nonstandard location. The NSL is due to land uses:

Well Name: D State 70 ID: 4,600' Proposed NSL Zone: Artesia; Glorieta-Yeso (O)

NSL Acreage Dedication: 40 acres (NWNE Section 35, T. 17 S., R.28 E., Eddy County, NM

on State lease X0:0647-0405 (well is  $\geq 1.580$ ) from the closest lease boundary)

Approximate Location: ≈10 air miles west-southwest of Loco Hills, NM

Applicant Name: Apache Corporation: (432) 818-1167

Applicant's Address: 303 Veterans Airpark Lane, Suite 300, Midland, TX 79705

Submittal Information: Application for a nonstandard location will be filed with the NM Oil Conservation Division (NMOCD). If you have an objection, then it must be filed in writing within 20 days from the date the NMOCD receives the application. The New Mexico Oil Conservation Division address is 1220 South St. Francis Dr. Santa Fe, NM 87505. Their phone number is (505) 476-3440.

Please call me if you have any questions,

Postage \$ \$0.44 0501

Return Recapt Fee \$2.85 05

Return Recapt Fee \$2.30

Rostricted Delivery Fee (Endorsement Required) \$0.00

Total Postage & Fees \$ \$5.59 01/15 About 9 2012

Sent To

Sireet, Apt. No. or PO Box No.

City, State, ZiP.44

Resconsciptions

Sincerely,

Brian Wood

Joe Rusnak Marathon Oil Company 200 North Lorraine, Suite 1222 Midland, TX 79701

Dear Mr. Rusnak:

Astrequired by New Mexico Oil Conservation Division Rules, I am notifying you of the following nonstandard location (NSL) for a well. This letter is a notice only. No action is needed unless you have questions or objections.

Apache Corporation is applying to drill its D State 70 oil well. The minimum state distance for such an oil well is 330' from a quarter-quarter line. The well is 140' further north and 70' further west than is standard (see attachment). Thus, it is a nonstandard location. The NSL is due to land uses.

Well Name: D State

D State 70 TD: 4,600'

Proposed NSL Zone: Artesia; Glorieta-Yeso (O)

NSL Acreage Dedication: 40 acres (NWNE Section 35, T. 17 S., R.28 E., Eddy County, NM

on State lease X0-0647-0405 (well is ≥1,580' from the closest lease boundary)


Approximate Location: ≈10 air miles west-southwest of Loco Hills, NM

Applicant Name: Apache Corporation (432) 818-1167

Applicant's Address: 303 Veterans Airpark Lane, Suite 300, Midland, TX 79705

Submittal Information: Application for a nonstandard location will be filed with the NM Oil Conservation Division (NMOCD). If you have an objection, then it must be filed in writing within 20 days from the date the NMOCD receives the application. The New Mexico Oil Conservation Division address is 1220 South St. Francis Dr. Santa Fe, NM 87505. Their phone number is (505) 476-3440.

Please call me if you have any questions.



Sincerely.

Brian Wood