ABOVE THIS LINE FOR DIVISION USE ONLY

NEW MEXICO OIL CONVERVATION DIVISION

- Engineering Bureau - 1220 South St. Francis Drive, Santa Fe, NM 87505

ADMINISTRATIVE APPLICATION COVERSHEET

		ADMINISTRATIVE	. AFFLIOAT	IOI4 OOVERSIEET	
	THIS COVE		TRATIVE APPLICATIONS FOR	OR EXCEPTIONS TO DIVISION RULES AND REGULATION ON LEVEL IN SANTA FE	5
Application	Acronym:	s:			
[NS	SP-Non-Sta [DHC-Dow [PC-P	andard Location] [NSL-No nhole Commingling] [CTE Pool Commingling] [OLS-C [WFX-Waterflood Expansion] [SWD-Salt Water Disp	3-Lease Commin Off-Lease Storago on] [PMX-Press oosal] [IPI-Injec	ation Unit] [SD-Simultaneous Ded gling] [PLC-Pool/Lease Comming e] [OLM-Off-Lease Measurement] ure Maintenance Expansion] tion Pressure Increase] [PPR-Positive Production Respo	ling]
[1]	FYPE OF [A]	APPLICATION - Check Location - Spacing Unit - S ☐ NSL ◯ NSP ☑	Those Which A Simultaneous Ded SD	Apply for [A] [] lication MAY 0 200	
	Chec	ck One Only for [B] or [C]		THE COLON	
	[B]	Commingling - Storage - M	Measurement PLC PC	OLS OLM	
	[C]	Injection - Disposal - Press ☐ WFX ☐ PMX ☐		hanced Oil Recovery ☐ EOR ☐ PPR	
(a) 1	NOTIFIC	ΑΤΙΛΝ ΒΕΛΙΙΒΕΝ ΤΛ	. Chaola Thosa	Which Apply on Deep Net	A1
[2] I	[A]	ATION REQUIRED TO Working, Royalty or O			Apply
	[B]	Offset Operators, Lease	eholders or Surface	Owner	
	[C]	☐ Application if One Whi	ich Requires Publis	hed Legal Notice	
	[D]	Notification and/or Cor U.S. Bureau of Land Management -			X.
	[E]	For all of the above, Pr	oof of Notification	or Publication is Attached, and/or,	
	[F]	☐ Waivers are Attached			
I he Oil	ereby certify I Conservation complete to the I understand and any r	on Division. Further, I assert that the best of my knowledge and wand that any omission of data (in required notification is cause to	pervision, have reveat the attached applichere applicable, ver actualing API number the application of the control of the application in the appli	PLETE - Certification riewed the applicable Rules and Regulation ication for administrative approval is according that all interest (WI, RI, ORRI) is convers, pool codes, etc.), pertinent information package returned with no action taken managerial and/or supervisory capacity.	urate and mmon. ction
Dennis Bick		- James	(all)	Drilling Superintendent	5/8/2001
Print or Type	e Name	Signature		Title	Date

Dennis.Bickford@Apachecorp.com

e-mail Address



WWW.APACHECORP.COM (713) 296-6000

May 8, 2001

State of New Mexico Oil Conservation Division 1220 South St. Francis Drive Santa Fe, New Mexico 87505

Re: Application to Amend NSP-1823 (L) (SD)
Proposed Owen "B" Well No. 10
Blinebry Oil & Gas (Pro Gas) Pool (72480)
Lea County, New Mexico

Apache Corporation would like to request administrative approval of an amendment to the referenced 120-acre non-standard gas proration unit to include the additional simultaneous dedication of production from Apache's proposed Owen "B" No. 10 in the Blinebry Oil & Gas (Pro Gas) pool.

To support this request we submit the following:

- 1) Apache proposes to drill & complete the Owen "B" No. 10 in the Blinebry O & G (Pro Gas) pool in an effort to fully develop all 120 acres of the existing gas proration unit.
- Owen "B" No. 10, to be directionally drilled due to residential surface obstructions, will be located on the surface at 1137' FSL & 495' FWL, Unit M with actual bottom hole location at a standard gas well location 1980' FSL & 660' FWL, Unit L of Section 34.
- Owen "B" No. 4 (API No. 30-025-06999) located 660' FSL & 1980' FWL, Unit N of Section 34 and Owen "B" No. 6 (API No. 30-025-34321) located 1980' FSL & 2180' FWL, Unit K of Section 34, which share the current simultaneous dedication of the referenced non-standard gas proration unit, have combined marginal production and are both located on the east 80-acres of the Owen "B" lease which consists of 160-acres in its entirety.

- 4) NM-OCD Form C-102 for the Owen "B" No. 4
- 5) NM-OCD Form C-102 for the Owen "B" No. 6
- 6) NM-OCD Form C-102 for the Owen "B" No. 10
- 7) Plat of Owen "B" Lease
- 8) Copy of letter sent (by Certified Mail) to all offset operators in Section 34

If you have any questions or require additional information regarding this application, please contact me at 713-296-6338. Thank you.

Sincerely,

APACHE CORPORATION

Debra J. Anderson

Sr. Engineering Technician

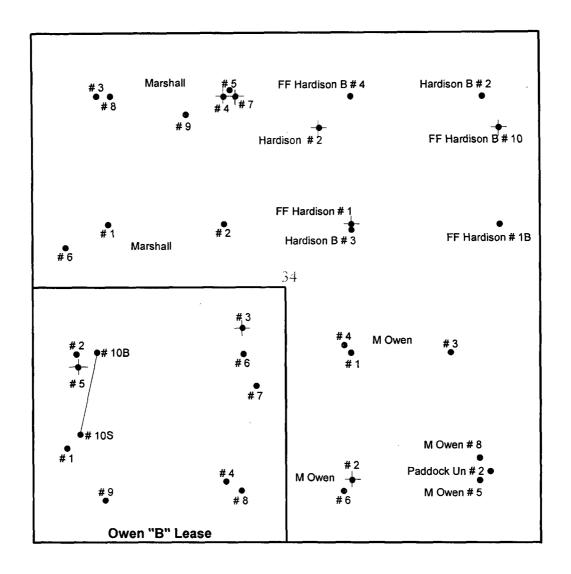
Attachments


cc: New Mexico Oil Conservation Division

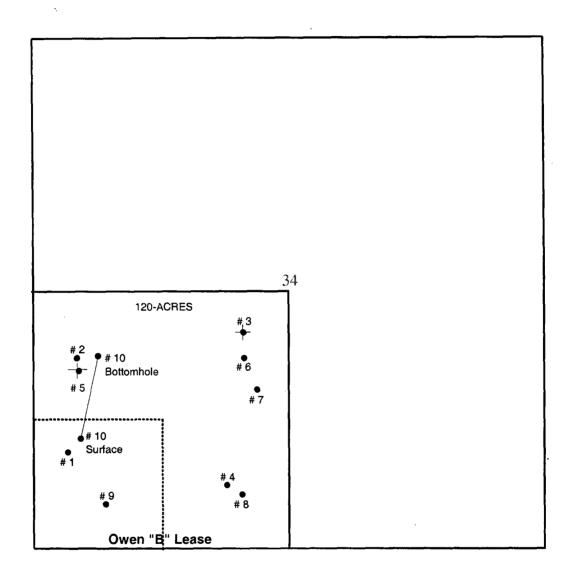
District I

1625 N. French Drive

Hobbs, New Mexico 88240









OWEN "B" NO. 10
SURFACE: 1137' FSL & 495' FWL
BOTTOM: 1980' FSL & 660' FWL
SECTION 34 / T21S / R37E
LEA COUNTY, NEW MEXICO
SCALE: 1" = 1000'

District I 1625 N. French Drive, Hobbs, NM 88240

State of New Mexico Energy, Minerals and Natural Resources Department

OIL CONSERVATION DIVISION

2040 S. Pacheco Santa Fe, New Mexico 87505

Form C-102 Revised October 18, 1994 Instruction on Back Submit to Appropriate District Office State Lease - 4 Copies

District III

District IV

District II

1000 Rio Brazos Rd., Aztec, NM 87410

P O Drawer DD, Artesia, NM 88210

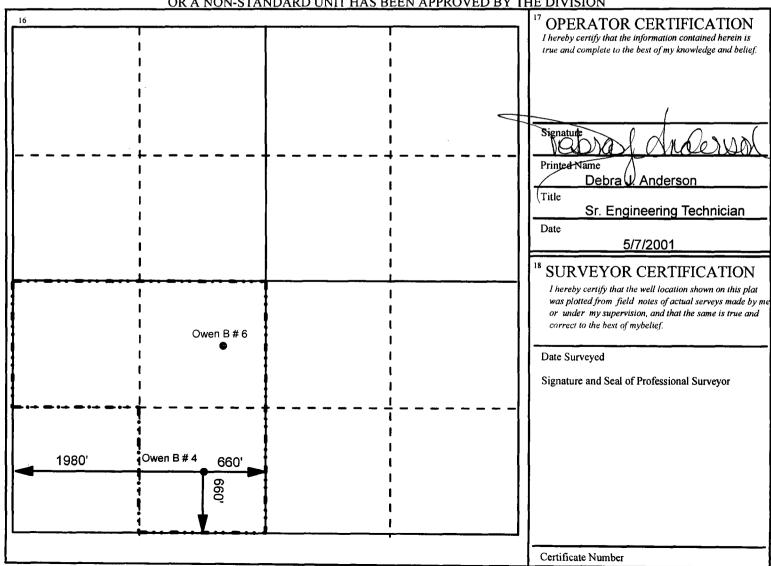
\neg		
	AMENDED	REPORT

Fee Lease - 3 Copies

2040 South Pacheco, Santa Fe, NM 87505	WELL LOCATION AND A	CREAGE DEDICATION PLAT
i API Number	² Pool Code	3 Pool Name
30-025-06999	72480	Blinebry Oil and Gas (Pro Gas)
4 Property Code	5 Property Nar	ne 6 Well Number
22879	Owen 'B	' 4
7 OGRID No.	8 Operator Nar	ne 9 Elevation
000873	Apache Corpora	ation 3435
	¹⁰ Surface I	ocation

Feet from the East/West line UL or Lot No. Section Range Lot Idn Feet from the North/South line County Township 37E 660 South 1980 West Lea Ν 34 **21S** 11 Bottom Hole Location If Different From Surface UL or Lot No. Feet from the North/South line Feet from the East/West line County Section Township Range Lot Idn ¹⁴ Consolidation Code ¹⁴ Order No. 12 Dedicated Acres 13 Joint or Infill

NO ALLOWABLE WILL BE ASSIGNED TO THIS COMPLETION UNTIL ALL INTERESTS HAVE BEEN CONSOLIDATED OR A NON-STANDARD UNIT HAS BEEN APPROVED BY THE DIVISION



District I 1625 N. French Drive, Hobbs, NM 88240

State of New Mexico Energy, Minerals and Natural Resources Department

OIL CONSERVATION DIVISION

2040 S. Pacheco Santa Fe, New Mexico 87505

Form C-102 Revised October 18, 1994 Instruction on Back Submit to Appropriate District Office

State Lease - 4 Copies Fee Lease - 3 Copies

P O Drawer DD, Artesia, NM 88210

District III Dd Artec NM 97410

District III 1000 Rio Brazos	Rd., Aztec	, NM 87410								\square AMI	ENDED REPORT
District IV 2040 South Pack	neco, Santa	Fe, NM 8750)5	WE	LL I	OCATION AN	ND ACREAGE	E DEDI	[CATIO]	N PLAT	
	API Numb				² Pool	Code	10 10101		3 Poo	l Name	
	0-025-34	1321			724				Blinebry	Oil and Gas (P	
4 Proper	•					·	rty Name				6 Well Number
228 7 OGRI		_					en 'B' tor Name				6 9 Elevation
000						Apache Co					3429
000	010						ace Location				<u> </u>
UL or Lot No.	Section	Township	Range	Lot	Idn	Feet from the	North/South line	Feet 1	from the	East/West line	County
K	34	215	37E			1980	South		2180	West	Lea _
<u> </u>					11 B		cation If Differ				
UL or Lot No.	Section	Township	Range	Lot	Idn	Feet from the	North/South line	1	from the	East/West line	County
¹² Dedicated Ac	cres 13 Joint	or Infill 14	Consolid	lation Cod	le 14 (Drder No.					
NO AL	LOWABI						ON UNTIL ALL EEN APPROVEI				SOLIDATED
16			17,110	., .,	,,,,,,,,,,,,,,,,,,,,,,,,,,,,,,,,,,,,,,,	ito civil inno b	BBI (THE THO V BE	<u>, , , , , , , , , , , , , , , , , , , </u>	17	RATOR CER	CIEIC A TION
										inal d	y knowledge and belief.
		1 1) 		Date	5/7/200	1
	218	0' 1	Owen	B#6					I hereby was plot or unde correct t	ted from field notes of r my supervision, and t o the best of mybelief.	TIFICATION ation shown on this plat actual serveys made by me that the same is true and
		 		460'			 		Date Surv Signature	veyed and Seal of Professi	onal Surveyor
30 F4 40 F4		Ower	n B # 4	1980'			 				

Certificate Number

District I 1625 N. French Drive, Hobbs, NM 88240 State of New Mexico
Energy, Minerals and Natural Resources Department

Form C-102 Revised October 18, 1994 Instruction on Back

Instruction on Back Submit to Appropriate District Office

OIL CONSERVATION DIVISION

2040 S. Pacheco Santa Fe, New Mexico 87505

AMENDED REPORT

State Lease - 4 Copies

Fee Lease - 3 Copies

P O Drawer DD, Artesia, NM 88210

District III 1000 Rio Brazos Rd., Aztec, NM 87410

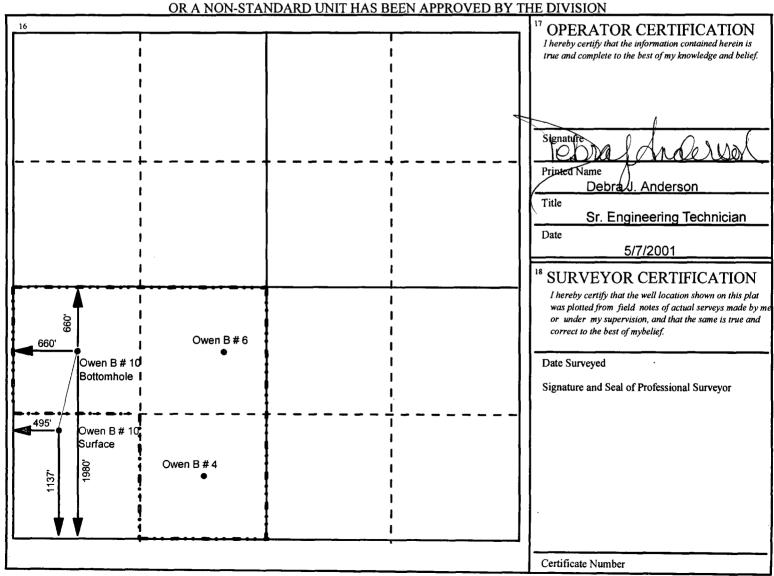
District IV	
-------------	--

District II

2040 South Pacheco, Santa Fe, NM 87505	WELL LOCATION AND A	CREAGE DEDICATION PLAT
API Number	² Pool Code	3 Pool Name
30-025-	72480	Blinebry Oil and Gas (Pro Gas)
4 Property Code	5 Property Na	me 6 Well Number
22879	Owen 'E	10
7 OGRID No.	8 Operator Na	me 9 Elevation
000873	Apache Corpora	ation 3444

					¹⁰ Surfa	ace Location			
UL or Lot No.	Section	Township	Range	Lot Idn	Feet from the	North/South line	Feet from the	East/West line	County
_M	_34	218	37E_		1137	South	495	West	Lea
11 Bottom Hole Location If Different From Surface									
UL or Lot No.	Section	Township	Range	Lot Idn	Feet from the	North/South line	Feet from the	East/West line	County
L	34	21S_	37E		1980	South	660	West	Lea
12 Dedicated Ac	res 13 Joint	or Infill 14	Consolidati	on Code 14 C	order No.				
120									

NO ALLOWABLE WILL BE ASSIGNED TO THIS COMPLETION UNTIL ALL INTERESTS HAVE BEEN CONSOLIDATED





WWW.APACHECORP.COM (713) 296-6000

May 8, 2001

Offset Operator

Re:

Application to Amend NSP-1823 (L) (SD)

Proposed Owen "B" Well No. 10

Blinebry Oil & Gas (Pro Gas) Pool (72480)

Lea County, New Mexico

Attached please find a copy of an application to amend an existing non-standard gas proration unit that Apache Corporation has filed with the New Mexico Oil Conservation Division. If you have an objection to this application, you must notify the OCD in writing within 20 days from the date of this letter.

Sincerely,

APACHE CORPORATION

Debra J. Anderson

Sr. Engineering Technician

Attachments

cc:

New Mexico Oil Conservation Division

1220 South St. Francis Drive Santa Fe, New Mexico 87505

OFFSET OPERATORS OWEN "B" LESE SECTION 34 / T-21S / R-37E LEA COUNTY, NEWMEXICO

Chevron USA Inc. P O Box 1150 Midland, Texas 79702 Certified Receipt # Z-116-149-450 John H Hendrix Corporation Box 3040 Midland, Texas 79702-3040 Certified Receipt # Z-116-149-452

ExxonMobil P O Box 4697 Houston, Texas 77210-4697 Certified Receipt # Z-116-149-451 Titan Resources 500 W. Texas, Suite 500 Midland, Texas 79701 Certified Receipt # Z-116-149-453



NEW MEXICO ENERGY, MINERALS and NATURAL RESOURCES DEPARTMENT

GARY E. JOHNSON Governor Jennifer A. Salisbury **Cabinet Secretary**

December 10, 2001

Lori Wrotenbery Director Oil Conservation Division

Apache Corporation 2000 Post Oak Boulevard - Suite 100 Houston, Texas 77056-4400

Attention:

Debra J. Anderson

Debra.Anderson@Apachecorp.com

Administrative Order NSP-1823-A (L) (SD)

Telefax No. (713) 296-7156

Dear Ms. Anderson:

Reference is made to the following: (i) your application submitted to the New Mexico Oil Conservation Division ("Division") on November 20, 2001 (application reference No. pKRV0-132546671); and (ii) the records of the Division in Santa Fe, including the files on Division Administrative Orders NSP-1823 (L) (SD) and SD-01-03: all concerning Apache Corporation's request to reduce the acreage of the existing 120-acre non-standard gas spacing and proration unit ("GPU") in the Blinebry Gas Pool (72480) comprising the N/2 SW/4 and SE/4 SW/4 of Section 34, Township 21 South, Range 37 East, NMPM, Lea County, New Mexico, which was approved by Division Administrative Order NSP-1823 (L) (SD), dated July 6, 2000, as amended by a corrected order dated May 22, 2001, by omitting the 40 acres comprising the NW/4 SW/4 (Unit L) of Section 34 from this GPU.

This application has been duly filed under the provisions of: (i) Division Rules 104.F and 104.D (2), revised by Division Order No. R-11231, issued by the New Mexico Oil Conservation Commission in Case No. 12119 on August 12, 1999; (ii) Division Rule 605; and (iii) the "Special Rules and Regulations for the Blinebry Oil and Gas Pool", as promulgated by Division Order No. R-8170, as amended.

The aforementioned Division Administrative Order NSP-1823 (L) (SD) and Division Administrative Order SD-01-03, dated June 27, 2001, authorized the simultaneous dedication of this 120-acre GPU to Apache Corporation's: (i) Owen "B" Well No. 4 (API No. 30-025-06999), located at a standard gas well location 660 feet from the South line and 1980 feet from the West line (Unit N) of Section 34; (ii) Owen "B" Well No. 6 (API No. 30-025-34321), located at an unorthodox gas well location [also approved by Division Administrative Order NSP-1823 (L) (SD)] 1980 feet from the South line and 2180 feet from the West line (Unit K) of Section 34; and (iii) Owen "B Well No. 10 (API No. 30-025-35638) at a surface location 1137 feet from the South line and 495 feet from the West line (Unit M) of Section 34 and bottomhole location within the Blinebry formation at an unauthorized (see Division Administrative Order SD-01-03) unorthodox bottomhole gas well location that is 2222 feet from the South line and 706 feet from the West line (Unit L) of Section 34.

It is our understanding that such reduction of acreage is necessary due to the classification of the Owen "B" Well No. 10 as a Blinebry oil completion, which bottomhole location is fortunately considered to be standard [see Rule 2 (b) 2 of the special Blinebry pool rules] for the resulting 40-acre oil spacing and proration unit comprising the NW/4 SW/4 (Unit L) of Section 34.

By the authority granted me under the provisions of Division Rules 104.F (2) and 104.D (2), as revised, Division Rule 605.B (2) (b), and the applicable provisions of the special pool rules governing the Blinebry Oil and Gas Pool, the following-described 80-acre non-standard stand-up gas spacing and proration unit and resulting unorthodox gas well location for the Owen "B" Well No. 6 are hereby approved:

LEA COUNTY, NEW MEXICO TOWNSHIP 21 SOUTH, RANGE 37 EAST, NMPM Section 34: E/2 SW/4.

This newly established 80-acre non-standard gas spacing and proration unit is to be simultaneously dedicated to the above-described Owen "B" Wells No. 4 and 6, with allowable assigned thereto in accordance with Rule 5 of the special Blinebry Oil and Gas Pool rules based upon the unit size of 80 acres.

Further, this order shall serve to supersede both Division Administrative Orders NSP-1823 (L) (SD), as amended, and SD-01-03.

Jurisdiction of this matter shall be further retained for the entry of any such subsequent orders, as the Division may deem necessary.

Sincerely

Lori Wrotenbery

Director

LW/MES/kv

cc: New Mexico Oil Conservation Division - Hobbs

File: NSP-1823 (L) (SD) SD-01-03