<u>.</u>	ABOVE THIS LINE FOR DIVISION USE ONLY
	NEW MEXICO OIL CONSERVATION DIVISION
	- Engineering Bureau -
	1220 South St. Francis Drive, Santa Fe, NM 87505
	ADMINISTRATIVE APPLICATION CHECKLIST
т	HIS CHECKLIST IS MANDATORY FOR ALL ADMINISTRATIVE APPLICATIONS FOR EXCEPTIONS TO DIVISION RULES AND REGULATIONS WHICH REQUIRE PROCESSING AT THE DIVISION LEVEL IN SANTA FE
Applie	ation Acronyms:
	[NSL-Non-Standard Location] [NSP-Non-Standard Proration Unit] [SD-Simultaneous Dedication] [DHC-Downhole Commingling] [CTB-Lease Commingling] [PLC-Pool/Lease Commingling]
	[PC-Pool Commingling] [OLS - Off-Lease Storage] [OLM-Off-Lease Measurement] [WFX-Waterflood Expansion] [PMX-Pressure Maintenance Expansion]
	[SWD-Salt Water Disposal] [IPI-Injection Pressure Increase]
	[EOR-Qualified Enhanced Oil Recovery Certification] [PPR-Positive Production Response]
[1]	TYPE OF APPLICATION - Check Those Which Apply for [A]OGRID 229137[A]Location - Spacing Unit - Simultaneous DedicationAPT, Name, Located, See
	[A] Location - Spacing Unit - Simultaneous Dedication API, Name, Located, see NSL NSP SD Hind Paye (fourth page
	Check One Only for [B] or [C] [P] Commingling Storage Maggurement API 30-015-39476
	[b] Comminging - Storage - Measurement 30 - 015 - 39 ( 5-
	DHC $\ltimes$ CTB $\square$ PEC $\square$ PC $\square$ OLS $\square$ OLM $30 - 015 - 39178$
	[C] Injection - Disposal - Pressure Increase - Enhanced Oil Recovery
	WFX PMX SWD PII EOR PPR two pending:
	[D] Other: Specify /2175 31E
[2]	NOTIFICATION REQUIRED TO: - Check Those Which Apply, or Does Not Apply
[2]	[A] Working, Royalty or Overriding Royalty Interest Owners
	[B] Offset Operators, Leaseholders or Surface Owner
	[C] Application is One Which Requires Published Legal Notice
·	[D] Notification and/or Concurrent Approval by BLM or SLO U.S. Bureau of Land Management - Commissioner of Public Lands, State Land Office
	[E]  For all of the above, Proof of Notification or Publication is Attached, and/or,
	[F] Waivers are Attached
[3]	SUBMIT ACCURATE AND COMPLETE INFORMATION REQUIRED TO PROCESS THE TYPE OF APPLICATION INDICATED ABOVE.
	<b>CERTIFICATION:</b> I hereby certify that the information submitted with this application for administrative val is <b>accurate</b> and <b>complete</b> to the best of my knowledge. I also understand that <b>no action</b> will be taken on this ation until the required information and notifications are submitted to the Division.

Note: Statement must be completed by an individual with managerial and/or supervisory capacity.

Brian Maiorino	R: Dr	-	Regulatory Analyst	5/14/12
Print or Type Name	Signature		Title	Date
			· · · · ·	

bmaiorino@concho.com e-mail Address

New Mexico Oil Conservation Division Richard Ezeanyim 1220 S St. Francis Drive Santa Fe, New Mexico 87505 RECEIVED OCD

Re: Puckett Battery Commingle of Federal Leases NMLC-029415-A and NMLC-029415-B.

Mr. Ezeanyim,

Ś

COG Operating LLC respectfully requests approval for Lease Commingle on our Puckett 12 and 13 Federal Com Lease. These leases will have one battery location requiring Surface Commingling of NMLC-029415-A and NMLC-029415-B.

Production to the Puckett Battery will consist of the following	y wells:
Puckett 12 Fed Com #7H	Puckett 13 Fed Com #6H
Eddy County, NM	Eddy County, NM
API # 30-015-39476	API # Pending
Surface: 15 FSL & 819 FEL, Sec 12, T17S, R31E, Unit P	Surface: 36 FNL & 1627 FEL, Sec 13, T17S, R31E, Unit B
Puckett 12 Fed Com #8H	Puckett 13 Fed Com #7H
Eddy County, NM	Eddy County, NM
API #: Pending	API #: 30-015-39178
Surface: 190 FSL & 626 FEL Sec 12, T17S, R31E, Unit P	Surface: 83 FNL & 970 FEL Sec 13, T17S, R31E, Unit A
Puckett 13 Fed Com #5H	Puckett 13 Fed Com #8H
Eddy County, NM	Eddy County, NM
API # 30-015-39657	API #: 30-015-39658
Surface: 140 FNL & 1907 FEL Sec 13, T17S, R31E, Unit B	Surface: 232 FSL & 459 FEL Sec 12, T17S, R31E, Unit P

Consolidating production from two leases to one battery will extend the economic life for these wells and lessen surface disturbance. Commingling will not reduce the value of production.

The Puckett Battery has diverse ownership for all wells going into that facility. These wells will be producing from the Fren; Glorieta-Yeso. I have attached a diagram of the battery facility, and a map showing all well and facility locations, admin checklist, and notice to all interest owners.

Please contact me at 432-221-0467 should you have any questions.

Sincerely,

Brian Maiorino Regulatory Analyst COG Operating, LLC

CTB-f

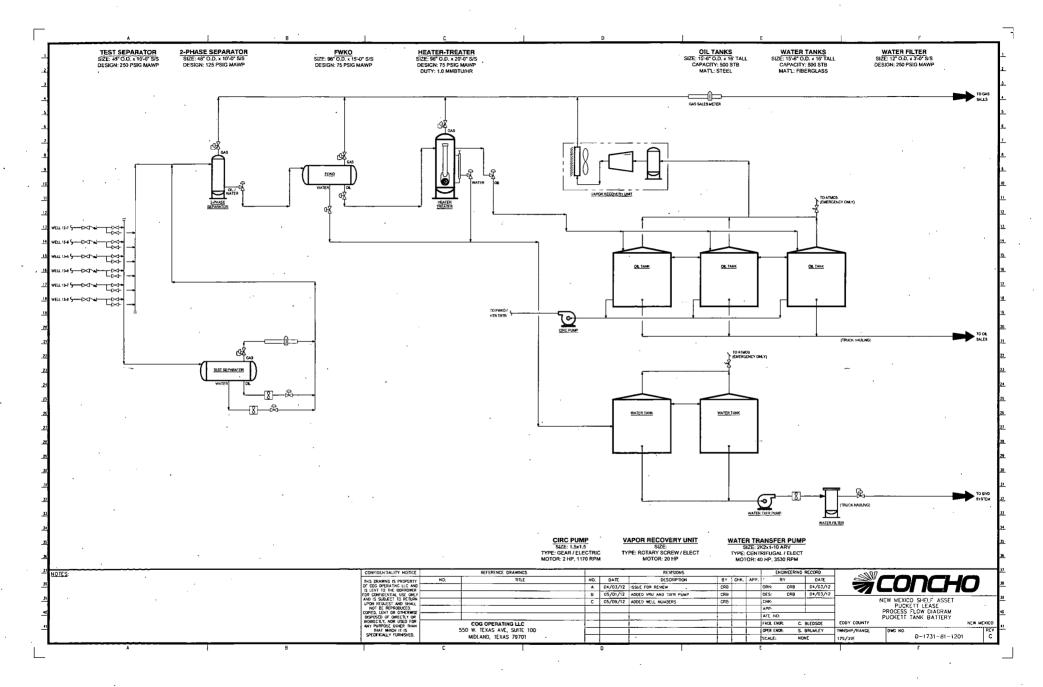
1625 N. French Drive, Hobbs, NM 88240 District II 811 S. First St., Artesia, NM 88210		e of New Mexico d Natural Resources De	epartment		Form C-107-B August 1, 2011
District III		RVATION DIVIS	SION		the original
1000 Rio Brazos Road, Aztec, NM 87410 <u>District IV</u> 1220 S. St. English D. S. et al. En NM		5. St Francis Drive New Mexico 87505		<ul> <li>application to t</li> <li>office with one</li> </ul>	
1220 S. St Francis Dr, Santa Fe, NM 87505	Sunta I C,			appropriate Dis	
APPLICATION	FOR SURFACE	COMMINGLING	G (DIVERSE	OWNERSHIP)	
	perating LL				
OPERATOR ADDRESS: <u>550 W</u> APPLICATION TYPE:	. Texas Ave	, Suite 1300	), Midlan	id, 1X 79701	
Pool Commingling ZLease Commingli	ng Pool and Lease Co	mmingling Off-Lease	Storage and Measu	rement (Only if not Surface	e Commingled)
	State K Fede	,			
Is this an Amendment to existing Orde Have the Bureau of Land Management XYes No					ingling
		DL COMMINGLIN ts with the following in			
(1) Pool Names and Codes	Gravities / BTU of Non-Commingled Production	Calculated Gravities / BTU of Commingled Production		Calculated Value of Commingled Production	Volumes
		_			
				- - -	
<ul> <li>(3) Has all interest owners been notified</li> <li>(4) Measurement type:  Metering</li> <li>(5) Will commingling decrease the value</li> </ul>	□ Other (Specify) of production? □Yes			ing should be approved	
	Please attach shee	ts with the following in		···· ·	
	aniata Vara ()	(770)			
<ol> <li>Pool Name and Code. Fren; G1</li> <li>Is all production from same source of</li> <li>Has all interest owners been notified b</li> <li>Measurement type: XMetering [</li> </ol>	supply? KYes N certified mail of the pro	lo .	<b>⊠</b> Yes □N	lo	
<ul><li>(2) Is all production from same source of</li><li>(3) Has all interest owners been notified by</li></ul>	supply?  XYes  No certified mail of the pro	No . posed commingling?	-	lo	
<ul><li>(2) Is all production from same source of</li><li>(3) Has all interest owners been notified by</li></ul>	supply? Yes N certified mail of the pro Other (Specify) (C) POOL and	lo .	IGLING	lo	
<ul><li>(2) Is all production from same source of</li><li>(3) Has all interest owners been notified by</li></ul>	supply? Yes N certified mail of the pro Other (Specify) (C) POOL and	No . posed commingling?	IGLING	lo	
<ul> <li>(2) Is all production from same source of</li> <li>(3) Has all interest owners been notified by</li> <li>(4) Measurement type: X Metering</li> <li>(1) Complete Sections A and E.</li> </ul>	supply? XYes N certified mail of the pro Other (Specify) (C) POOL and Please attach sheet D) OFF-LEASE ST Please attached she	to posed commingling? I LEASE COMMIN ts with the following in FORAGE and MEA ets with the following	IGLING nformation	lo 	· · · · · · · · · · · · · · · · · · ·
<ul> <li>(2) Is all production from same source of</li> <li>(3) Has all interest owners been notified by</li> <li>(4) Measurement type: XMetering</li> <li>(1) Complete Sections A and E.</li> </ul>	supply? XYes N certified mail of the pro Other (Specify) (C) POOL and Please attach sheet D) OFF-LEASE ST Please attached she supply? Yes N	to posed commingling? I LEASE COMMIN ts with the following in FORAGE and MEA ets with the following	IGLING nformation	lo	
<ul> <li>(2) Is all production from same source of</li> <li>(3) Has all interest owners been notified by</li> <li>(4) Measurement type: X Metering</li> <li>(4) Measurement type: X Metering</li> <li>(1) Complete Sections A and E.</li> <li>(1) Is all production from same source of</li> <li>(2) Include proof of notice to all interest</li> <li>(E) A</li> </ul>	supply? Yes N v certified mail of the pro Other (Specify) (C) POOL and Please attach sheet D) OFF-LEASE ST Please attached she supply? Yes N owners. DDITIONAL INFO Please attach sheet	to posed commingling? I LEASE COMMIN ts with the following in FORAGE and MEA ets with the following	IGLING nformation SUREMENT information		
<ul> <li>(2) Is all production from same source of</li> <li>(3) Has all interest owners been notified by</li> <li>(4) Measurement type: X Metering</li> <li>(4) Measurement type: X Metering</li> <li>(1) Complete Sections A and E.</li> <li>(1) Complete Sections A and E.</li> <li>(1) Is all production from same source of</li> <li>(2) Include proof of notice to all interest</li> </ul>	supply? Yes N y certified mail of the pro Other (Specify) (C) POOL and Please attach sheet D) OFF-LEASE ST Please attached she supply? Yes N DDITIONAL INFO Please attach sheet ding legal location. all well and facility locat	No posed commingling? I LEASE COMMIN ts with the following in FORAGE and MEA ets with the following No DRMATION (for all ts with the following in	GLING nformation SUREMENT information	ypes)	
<ul> <li>(2) Is all production from same source of</li> <li>(3) Has all interest owners been notified by</li> <li>(4) Measurement type: X]Metering</li> <li>(4) Measurement type: X]Metering</li> <li>(1) Complete Sections A and E.</li> <li>(1) Is all production from same source of</li> <li>(2) Include proof of notice to all interest</li> <li>(1) A schematic diagram of facility, inclut</li> <li>(2) A plat with lease boundaries showing</li> </ul>	supply? Yes N certified mail of the pro Other (Specify) (C) POOL and Please attach sheet D) OFF-LEASE ST Please attached she supply? Yes N owners. DDITIONAL INFO Please attach sheet ding legal location. all well and facility locat ers, and API Numbers.	No posed commingling? I LEASE COMMIN ts with the following in FORAGE and MEA ets with the following No DRMATION (for all ts with the following in tions. Include lease numb	IGLING nformation SUREMENT information I application ty nformation ers if Federal or St	ypes)	
<ul> <li>(2) Is all production from same source of</li> <li>(3) Has all interest owners been notified by</li> <li>(4) Measurement type: X]Metering</li> <li>(4) Measurement type: X]Metering</li> <li>(1) Complete Sections A and E.</li> <li>(1) Complete Sections A and E.</li> <li>(1) Is all production from same source of</li> <li>(2) Include proof of notice to all interest</li> <li>(2) Include proof of notice to all interest</li> <li>(1) A schematic diagram of facility, inclut</li> <li>(2) A plat with lease boundaries showing</li> <li>(3) Lease Names, Lease and Well Number</li> </ul>	supply? Yes N certified mail of the pro Other (Specify) (C) POOL and Please attach sheet D) OFF-LEASE ST Please attached she supply? Yes N DDITIONAL INFO Please attach sheet ding legal location. all well and facility locat ers, and API Numbers. s true and complete to the	No posed commingling? I LEASE COMMIN ts with the following in FORAGE and MEA ets with the following No DRMATION (for all ts with the following in tions. Include lease numb	IGLING Information SUREMENT information I application ty nformation ers if Federal or St ad belief.	ypes)	3/2012
<ul> <li>(2) Is all production from same source of</li> <li>(3) Has all interest owners been notified by</li> <li>(4) Measurement type: X]Metering</li> <li>(4) Measurement type: X]Metering</li> <li>(1) Complete Sections A and E.</li> <li>(1) Complete Sections A and E.</li> <li>(1) Is all production from same source of</li> <li>(2) Include proof of notice to all interest</li> <li>(1) A schematic diagram of facility, inclu</li> <li>(2) A plat with lease boundaries showing</li> <li>(3) Lease Names, Lease and Well Number</li> <li>1 hereby certify that the information above to the section of the section</li></ul>	supply? Yes N certified mail of the pro Other (Specify) (C) POOL and Please attach sheet D) OFF-LEASE ST Please attached she supply? Yes N DDITIONAL INFO Please attach sheet ding legal location. all well and facility locat ers, and API Numbers. s true and complete to the	No posed commingling? I LEASE COMMIN Is with the following in FORAGE and MEA ets with the following No DRMATION (for all ts with the following in tions. Include lease number tions. Include lease number	IGLING Information SUREMENT information I application t nformation ers if Federal or St ind belief. ialyst	ypes) ate lands are involved.	

### COG Operating, LLC is Requesting approval for surface commingling from the following formation and wells

Federal Lease No. NMLC-029415-B and NMLC-029415-A

Well Name	API No.	Loc: 1/4-1/4 Sec. Twp. Rng. UL	Formation	<u>BOPD</u>	<u>Oil Gravity</u>	<u>MCFPD</u>	<u>BTU</u>
Puckett 12 Fed #7	30-015-39476	SESE, Sec 12, T17S, R31E, Unit P	Fren; Glorieta-Yeso (26770)		·		
Puckett 12 Fed #8	Pending	SESE, Sec 12, T17S, R31E, Unit P	Fren; Glorieta-Yeso (26770)				
Puckett 13 Fed #5	30-015-39657	NWNE, Sec 13, T17S, R31E, Unit B	Fren; Glorieta-Yeso (26770)				
Puckett 13 Fed #6	Pending	NWNE, Sec 13, T17S, R31E, Unit B	Fren; Glorieta-Yeso (26770)				
Puckett 13 Fed #7	30-015-39178	NENE, Sec 13, T17S, R31E, Unit A	Fren; Glorieta-Yeso (26770)				
Puckett 13 Fed #8	30-015-39658	SESE, Sec 12, T17S, R31E, Unit P	Fren; Glorieta-Yeso (26770)				

The Storage and measuring facility is located at SWSW, Sec 12, T17S, R31E, on lease No. NMLC-029415B, Eddy County, NM BLM will be notified if there is any future change in the facility location



DISTRICT I 1625 N. French Dr., Hobbs, NM 88240 Phone: (573) 393-6161 Fax: (575) 393-0720 DISTRICT II 811 S. First St., Arteaia, NM 88210 Phone: (575) 748-1283 Fax: (575) 748-9720 DISTRICT III 1000 Rio Brazos Road, Aztec, NM 87410 Phone: (505) 334-6178 Fax: (505) 334-6170 DISTRICT IV 1220 S. St. Francis Dr., Santa Pe, NM 87505 Phone: (505) 476-3466 Pax: (505) 476-3462

## State of New Mexico Energy, Minerals & Natural Resources Department OIL CONSERVATION DIVISION 1220 South St. Francis Dr. Santa Fe, New Mexico 87505

Form C-102 Revised August 1, 2011 Submit one copy to appropriate District Office

DAMENDED REPORT

#### WELL LOCATION AND ACREAGE DEDICATION PLAT

Al 30-015-39	PI Number 9476		26770	Pool Code	Fre	Pool Name Fren;Glorieta-Yeso				
Property C	ode	Electric Contraction	Property Name PUCKETT 12 FEDERAL						Well Number 7H	
OGRID 1 229137	ło.	and and		Operator Name COG OPERATING, LLC					Elevation 3965'	
					Surface Locat	ion				
UL or lot No.	Section	Township	Range	Lot Idn	Feet from the	North/South line	Feet from the	East/West line	County	
Р	12	17-S	31-E		15	SOUTH	819	EAST	EDDY	
1.1.1		1.1.1	al and the	Bottom Hole	e Location If Diffe	erent From Surface			direct in	
UL or lot No.	Section	Township	Range	Lot Idn	Feet from the	North/South line	Feet from the	East/West line	County	
Α	12	17-S	31-E	1.1.5	330	NORTH	990	EAST	EDDY	
Dedicated Acres	Joint or	Infill C	Consolidation C	ode Ord	er No.			<u> </u>	No fin	

DETAIL 3964.9' 3968.4' 600' 8 8 9 3959.7' 3964.4'	OPERATOR CERTIFICATION     Ibereby certify that the information herein is true and     complete to the best of my knowledge and belief, and     that this organization either owas a working interest or     unleased mineral interest in the land including the     proposed bottom hole location or has a right to drill this     well at this location pursuant to a contract with an owner     of such mineral or working interest, or to a voluntary     pooling agreement or a compulsory pooling order     heretofore entered by the division.
GEODE TIC COORDINATES NAD 27 NME SURFACE LOCATION Y=670369.4 N X=658684.5 E	SIN Stature 5/21/12 Signature Date Brian Maiorino Printed Name Bmaiorino@concho.com
$\begin{bmatrix} LA1.=32.841664 & W \\ LONG.=103.816666^{\circ} & W \\ \end{bmatrix}$ $\begin{bmatrix} BOTTOM & HOLE & LOCATION \\ Y=675304.1 & N \\ X=658485.4 & E \\ \end{bmatrix}$	Bmaiorino@concho.com E-mail Address SURVEYOR CERTIFICATION I bereby certify that the well location shown on this plat was plotted from field notes of actual surveys made by me or under my supervision, and that the same is true
SECTION TABLE QUARTER & SIXTEENTH CORNER COORDINATES (A) - Y=670360.5 N, X=659503.3 E	and correct to the best of my belief. JUNE 28, 2011 Date of Survey Signature & Seal of Professional Surveyor:
(a) - Y=670350.6 N, X=658184.2 E (c) - Y=675631.7 N, X=658153.1 E	AN MU
@ - Y=672963.2 N, X=654206.0 E	B 15' SEE DETAIL BIJ' AF

DISTRICT I 1625 N. French Dr., Hobbs, NM 88240 Phone: (575) 393-6161 Fax: (575) 393-0720

 District II

 Bill S. First St., Artesia, NM 88210

 Phone: (575) 748-1283 Fax: (575) 748-9720

 District III

 1000 Rio Brazos Road, Aziec, NM 87410

 Phone: (505) 334-6178 Fax: (505) 334-6170

 District IV

 1220 S. St. Francis Dr., Santa Fe, NM 87505

 Phone: (505) 476-3460 Fax: (505) 476-3462

## State of New Mexico Energy, Minerals & Natural Resources Department OIL CONSERVATION DIVISION 1220 South St. Francis Dr. Santa Fe, New Mexico 87505

Form C-102 Revised August 1, 2011 Submit one copy to appropriate District Office

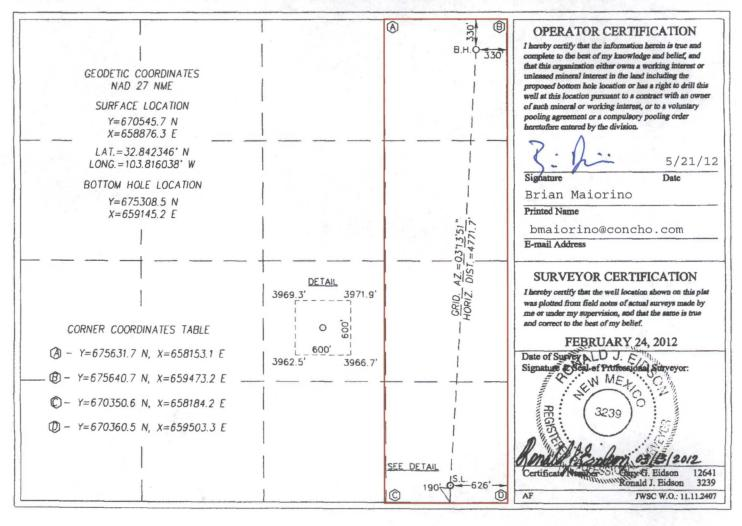
□ AMENDED REPORT

#### WELL LOCATION AND ACREAGE DEDICATION PLAT

API Number		Pool Code		100	Pool Name				
30-015-	26770		Fre	en; Glorieta		Second Second			
Property Code	PUCKETT 12 FEDERAL								
OGRID No. Operator Name 229137 COG OPERATING, LLC							Elevation 3966'		
		1.24	Surface Locati	on					
UL or lot No. Section To	woship Range	Lot Idn	Feet from the	North/South line	Feet from the	East/West line	County		

P	12	17-S	31-E	Lot Idn	190	SOUTH	626	EAST	EDDY	
	1	I		Rottom Hal	a Location If Diffe	ment From Surface				-

UL or lot No.	Section	Township	Range	Lot Idn	Feet from the	North/South line	Feet from the	East/West line	County		
A	12	17-S	31-E		330	NORTH	330	EAST	EDDY		
Dedicated Acres	Joint or	Joint or	Joint or	Infill C	onsolidation Co	Code Orda	der No.				
160											



DISTRICT I 1625 N. French Dr., Hobbs, NM 88240 Phone: (575) 393-6161 Fax: (575) 393-0720 DISTRICT IJ 811 S. First St., Artesia, NM 88210 Phone: (575) 748-1283 Fax: (575) 748-9720 DISTRICT III 1000 Rio Brazos Road, Aztec, NM 87410 Phone: (505) 334-6178 Fax: (505) 334-6170 DISTRICT IV 1220 S. St. Francis Dr., Santa Fe, NM 87505 Phone: (505) 476-3460 Fax: (505) 476-3462

.

.


## State of New Mexico Energy, Minerals & Natural Resources Department OIL CONSERVATION DIVISION 1220 South St. Francis Dr. Santa Fe, New Mexico 87505

Form C-102 Revised August 1, 2011 Submit one copy to appropriate District Office

**AMENDED REPORT** 

#### WELL LOCATION AND ACREAGE DEDICATION PLAT

AP	I Number			Pool Code	1 10	all a second	Pool Nam	c		
30-015-39	657		26770		Fr	Fren; Glorieta-Yeso				
Property Co	ode		Property Name PUCKETT 13 FEDERAL COM						Well Number 5H	
OGRID N 229137	0.		÷		Elevation 3961'					
				-14.3	Surface Locat	ion				
UL or lot No.	Section	Township	Range	Lot Idn	Feet from the	North/South line	Feet from the	East/West line	County	
В	13	17-S	31-E	1.2.1	140	NORTH	1907	EAST	EDDY	
				Bottom Hole	e Location If Diffe	erent From Surface		and the second		
UL or lot No.	Section	Township	Range	Lot Ida	Feet from the	North/South line	Feet from the	East/West line	County	
0	13	17-S	31-E	1518	330	SOUTH	2310	EAST	EDDY	
Dedicated Acres	Joint on	Infill	Consolidation C	ode Ord	er No.	J			1	
160										



DISTRICT I 1625 N. French Dr., Hobbs, NM 88240 Phone: (575) 393-6161 Fax: (575) 393-0720 DISTRICT II 811 S. First St., Artesia, NM 88210 Phone: (575) 748-1283 Fax: (575) 748-9720 DISTRICT III 1000 Rio Brazos Road, Aztoc, NM 87410 Phone: (505) 334-6178 Fax: (505) 334-6170 DISTRICT IV 1220 S. St. Francis Dr., Santa Fe, NM 87505 Phone: (505) 476-3460 Pax: (505) 476-3462

## State of New Mexico Energy, Minerals & Natural Resources Department OIL CONSERVATION DIVISION 1220 South St. Francis Dr. Santa Fe, New Mexico 87505

Form C-102 Revised August 1, 2011 Submit one copy to appropriate District Office

□ AMENDED REPORT


#### WELL LOCATION AND ACREAGE DEDICATION PLAT

A	PI Number		Pool Code Pool Nam				Pool Nam	e			
30-015-			26770		Fi	cen; Gloriet	a-Yeso				
Property C	Code	2	Property Name PUCKETT 13 FEDERAL COM						ell Number 6H		
OGRID 1 229137	No.		Operator Name COG OPERATING, LLC						Elevation 3963'		
					Surface Locat	ion					
UL or lot No.	Section	Township	Range	Lot Idn	Feet from the	North/South line	Feet from the	East/West line	County		
В	13	17-S	31-E	100	36	NORTH	1627	EAST	EDDY		

UL or lot No. O	Section 13	Township 17-S	Range 31-E	Lot Idn	Feet from the 330	North/South line SOUTH	Feet from the 1650	East/West line EAST	County EDDY
Dedicated Acres	Joint or	Infill C	onsolidation C	ode Ord	er No.				
160									

----

....



DISTRICT I 1625 N. FRENCH DR., HOBBS, NM 88240 DISTRICT II 1301 W. GRAND A VENUE, ARTESIA, NM 88210 DISTRICT III 1000 RIO BRAZOS RD., AZTEC, NM 87410 DISTRICT IV 11885 S. ST. FRANCIS DR., SANTA FE, NM 87505

# State of New Mexico Energy, Minerals & Natural Resources Department OIL CONSERVATION DIVISION

1220 South St. Francis Dr. Santa Fe, New Mexico 87505 Form C-102 Revised July 16, 2010 Submit to Appropriate District Office

#### **DAMENDED REPORT**

## WELL LOCATION AND ACREAGE DEDICATION PLAT

		<u> </u>	• • • •			E	ll Number 7H Ilevation
		00	• • • •				levation
	Operator NameElevCOG OPERATING, LLC39						
			Surface Locat	ion			
Township	Range	Lot Idn	Feet from the	North/South line	Feet from the	East/West line	County
17-S	31-E		83	NORTH	970	EAST	EDDY
-	1		17-S 31-E	17-S 31-E 83	17-S 31-E 83 NORTH		17-S 31-E 83 NORTH 970 EAST

UL or lot No. P	Section 13	Township 17-S	Range 31-E	Lot Idn	Feet from the 330	North/South line SOUTH	Feet from the 990	East/West line EAST	County EDDY
Dedicated Acres 160	Joint or	Infill C	consolidation C	ode Ord	er Nó.	· · · · · · · · · · · · · · · · · · ·			

				<u></u>	
DE TAIL 3963.6' 3966.8' 600' 8 9 3958.4' 3961.2'	Penetration Point 330'FNL+ 980'FEL	83'-	S.L. <u>SEE DETAIL</u>		OPERATOR CERTIFICATION I hereby certify that the information herein is true and complete to the best of my knowledge and belief, and that this organization either owns a working interest or unleased mineral interest in the land including the proposed bottom hole location or has a right to drill this well at this location pursuant to a contract with an owner of such mineral or working interest, or to a voluntary pooling agreement or a compulsory pooling order heretofore entered by the division.
GEODETIC COORDINATES NAD 27 NME SURFACE LOCATION Y=670270.3 N X=658534.0 E LAT.=32.841594. N LONG.=103.817157. W		Z.=1.79'54'17"	DIST. = 4868.5'		Robyn Odom <u>Robyn Odom</u> Printed Name <u>Rodom@concho.com</u> E-mail Address
BOTTOM HOLE LOCATION Y=665403.1 N X=658542.0 E SECTION TABLE QUARTER & SIXTEENTH CORN COORDINATES (B) - Y=670360.5 N, X=659503 (B) - Y=670350.6 N, X=658184 (C) - Y=665070.9 N, X=658213	3.3 E	Project Area	HORIZ. Producing Area		SURVEYOR CERTIFICATION I bereby certify that the well location shown on this plat was plotted from field notes of actual surveys made by me or under my supervision, and that the same is true and correct to the best of my belief. JUNE 28, 2011 Date of Survey Signature & Seal of Professional Surveyor: ALD J. FORMAN METORY ALD J. FORMAN ALD
() − Y=665080.1 N, X=659533	3.8 E	В.Н. <b>С</b>	}		Certificate Studieser Gary G. Edgen 12641

DISTRICT I 1625 N. FRENCH DR., HOBBS, NM 88240 DISTRICT II 1301 W. GRAND AVENUE, ARTESIA, NM 88210 DISTRICT III 1000 RIO BRAZOS RD., AZTEC, NM 87410 DISTRICT IV 11885 S. ST. FRANCIS DR., SANTA FE, NM 87505 State of New Mexico Energy, Minerals & Natural Resources Department OIL CONSERVATION DIVISION 1220 South St. Francis Dr. Santa Fe, New Mexico 87505 Form C-102 Revised July 16, 2010 Submit to Appropriate District Office

DAMENDED REPORT

#### WELL LOCATION AND ACREAGE DEDICATION PLAT

API Number			Pool Code				Pool Name				
30-015-39	658		26770		Fr	Fren;Glorieta-Yeso					
Property Code			Property Name PUCKETT 13 FEDERAL COM								
OGRID No. 229137			Operator Name COG OPERATING, LLC						Elevation 3967'		
					Surface Locat	ion					
UL or lot No.	UL or lot No. Section		Range	Lot Idn	Feet from the	North/South line	Feet from the	East/West line	County		
Р	12	17-S	31-E	<	232	SOUTH	459	EAST	EDDY		
	The state			Bottom Hole	e Location If Diffe	erent From Surface		Land Street			
UL or lot No.	Section	Township	Range	Lot Idn	Feet from the	North/South line	Feet from the	East/West line	County		
Р	13	17-S	31-E		330	SOUTH	330	EAST	EDDY		
Dedicated Acres	Joint of	Infill C	onsolidation C	ode Ord	er No.						

