KELEASE Y. 13. Y?

August 17, 1993

New Mexico Oil Conservation Division Attn: Mr. Bill LeMay P.O. Box 2088 310 Old Santa Fe Trail Santa Fe, New Mexico 87501

> Jicarilla 98 Lease Jicarilla 98 #5A N Jicarilla 98 #10 S Jicarilla 98 #10A S Jicarilla 98 #11A N Jicarilla 98 #11A N Jicarilla 98 #12 S Rio Arriba County, New Mexico Downhole Commingling Request

NW/4, Section 20, T26N, R03W SW/4, Section 17, T26N, R03W SE/4, Section 17, T26N, R03W NE/4, Section 18, T26N, R03W NW/4, Section 18, T26N, R03W SE/4, Section 18, T26N, R03W

Dear Mr. LeMay:

RE:

Meridian Oil Inc. is applying for an administrative downhole commingling order for the referenced wells in the Tapacito Pictured Cliffs and the Blanco Mesaverde fields. The ownership of the zones to be commingled is common. All offset interest owners shown on the attached plat and the Bureau of Land Management will receive notice of this commingling application.

The Mesaverde and Pictured Cliffs wells in this area are marginal economic producers based on current rates of 20-80 MCFD for each zone. A reserve study in the area predicts an ultimate recovery of 775 MMCF for the Mesaverde and 700 MMCF for the Pictured Cliffs wells. These reserves and the low current producing rates are uneconomic as separate zone projects. The projects are economic when commingled due to savings realized on surface facilities and tubulars. The only economical way to recover the Mesaverde and Pictured Cliffs reserves identified on the lease is to downhole commingle production from both zones in the wells proposed.

It is proposed to complete the Mesaverde formation and test its production. It is then proposed to set a bridge plug above the Mesaverde, perforate and stimulate the Pictured Cliffs, and test its production. The bridge plug will then be removed, and both zones produced through a single string of tubing. The reservoir characteristics of each of the subject zones are such that underground waste will not be caused by the proposed commingling. The fluids in the two reservoirs are compatible and no precipitates will be formed to cause damage to either reservoir (see attached fluid analyses and compatibility tests). The shut-in pressure for the Mesaverde and Pictured Cliffs are <u>565</u> and <u>496</u> psi, respectively.

New Mexico Oil Conservation Division Mr. Bill LeMay Jicarilla 96 #3A Downhole Commingling Request Page Two

The allocation of the commingled production will be calculated using flow tests from the Mesaverde and Pictured Cliffs during completion operations, and the surrounding production history from both producing intervals. Meridian will consult with the district supervisor of the Aztec NMOCD office for approval of the allocation.

Approval of this commingling application will allow for the prevention of wasted resources and the protection of correlative rights. The Mesaverde and Pictured Cliffs are commingled in two other wells in this township as per NMOCD Order #'s R-5350 and R-6004, dated January 17, 1977 and May 2, 1979, respectively. Both of these wells are producing with no adverse affects from the commingling. Included with this letter are plats showing ownership of offsetting leases for both formations, copies of letters to offset operators and the Bureau of Land Management, and a detailed report of fluid compatibility.

Sincerely,

1. lken

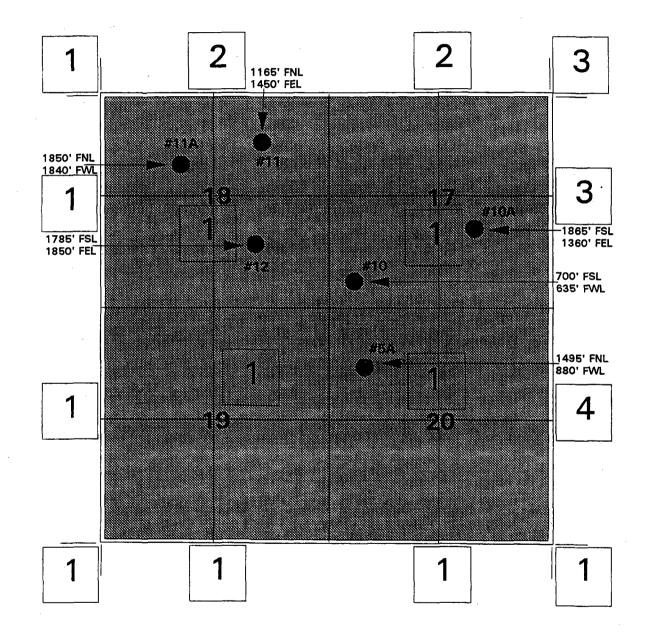
Arden L. Walker, Jr. Regional Production Engineer

LKS:tg Attachments

cc: Frank T. Chavez - NMOCD/Aztec

MERIDIAN OIL INC.

OFFSET OPERATOR/OWNER PLAT Pictured Cliffs/Mesaverde Commingle Township 26 North, Range 3 West Rio Arriba County, New Mexico



See Attached List

Pictured Cliffs/Mesaverde Commingle Township 26 North, Range 3 West Offset Operators

- 1. Meridian Oil Inc. P.O. Box 4289 Farmington, NM 87499-4289
- 2. Consolidated Oil & Gas Corp. 419 17th Street, Suite 400 Denver, CO 80202-4410
- 3. Jerome P. McHugh 650 S. Cherry Street, Suite 1225 Denver, CO 80222
- 4. Jerome P. McHugh 650 S. Cherry Street, Suite 1225 Denver, CO 80222

Dugan Production Corp. P.O. Box 420 Farmington, NM 87499-0402

RECEIVED BLM

August 17, 1993

070 FARMINGTON, NM

93 AUG 26 AM 11: 35

Bureau of Land Management 1235 La Plata Highway Farmington, New Mexico 87401

RE: Jicarilla 98 Lease Jicarilla 98 #5A Jicarilla 98 #10 Jicarilla 98 #10A Jicarilla 98 #11 Jicarilla 98 #11A Jicarilla 98 #12 Rio Arriba County, New Mexico

Downhole Commingling Request

NW/4, Section 20, T26N, R03W SW/4, Section 17, T26N, R03W SE/4, Section 17, T26N, R03W NE/4, Section 18, T26N, R03W NW/4, Section 18, T26N, R03W SE/4, Section 18, T26N, R03W

A INEPALS COSTAN
scups
87.6 888.37.
E78
ALL SUFY.
FILES

Gentlemen:

Meridian Oil, Inc. is in the process of applying for a downhole commingling order for the referenced wells located in Rio Arriba County, New Mexico, in the Blanco Mesaverde and the Tapacito Pictured Cliffs fields.

The purpose of this letter is to notify you of such action. If you have no objections to the proposed commingling order, we would appreciate your signing this letter and returning it to this office.

Your prompt attention to this matter would be appreciated.

Yours trui Les K. Smith

Reservoir Engineering

DEC - 6 1993 OIL CON. DIV. DIST. 3

LKS/tg

The above downhole commingling request is hereby approved:

(Original Signed) HECTOR A. VILLALOBOS

Date: _

DEC 2 1993

August 17, 1993

Bureau of Land Management 1235 La Plata Highway Farmington, New Mexico 87401

RE: Jicarilla 98 Lease NW/4, Section 20, T26N, R03W Jicarilla 98 #5A SW/4, Section 17, T26N, R03W Jicarilla 98 #10 SE/4, Section 17, T26N, R03W Jicarilla 98 #10A NE/4, Section 18, T26N, R03W Jicarilla 98 #11 NW/4, Section 18, T26N, R03W Jicarilla 98 #11A SE/4, Section 18, T26N, R03W Jicarilla 98 #12 **Rio Arriba County, New Mexico Downhole Commingling Request**

Gentlemen:

Meridian Oil, Inc. is in the process of applying for a downhole commingling order for the referenced wells located in Rio Arriba County, New Mexico, in the Blanco Mesaverde and the Tapacito Pictured Cliffs fields.

The purpose of this letter is to notify you of such action. If you have no objections to the proposed commingling order, we would appreciate your signing this letter and returning it to this office.

Your prompt attention to this matter would be appreciated.

Yours truly

Les K. Smith Reservoir Engineering

LKS/tg

The above downhole commingling request is hereby approved:

Date:

Meridian Oil Inc., 3535 East 30th St., P.O. Box 4289, Farmington, New Mexico 87499-4289, Telephone 505-326-9700

-10

August 17, 1993

Consolidated Oil and Gas Corp. 419 17th Street, Suite 400 Denver, Colorado 80202-4410

RE: Jicarilla 98 Lease Jicarilla 98 #5A Jicarilla 98 #10 Jicarilla 98 #10A Jicarilla 98 #11 Jicarilla 98 #11A Jicarilla 98 #12 Rio Arriba County, New Mexico

Downhole Commingling Request

NW/4, Section 20, T26N, R03W SW/4, Section 17, T26N, R03W SE/4, Section 17, T26N, R03W NE/4, Section 18, T26N, R03W NW/4, Section 18, T26N, R03W SE/4, Section 18, T26N, R03W

Gentlemen:

Meridian Oil, Inc. is in the process of applying for a downhole commingling order for the referenced wells located in Rio Arriba County, New Mexico, in the Blanco Mesaverde and the Tapacito Pictured Cliffs fields.

The purpose of this letter is to notify you of such action. If you have no objections to the proposed commingling order, we would appreciate your signing this letter and returning it to this office.

Your prompt attention to this matter would be appreciated.

Yourg truly,

Les K. Smith Reservoir Engineering

LKS/tg

The above downhole commingling request is hereby approved:

Date:

Meridian Oil Inc., 3535 East 30th St., P.O. Box 4289, Farmington, New Mexico 87499-4289, Telephone 505-326-9700

August 17, 1993

Jerome P. McHugh 650 S. Cherry Street, Suite 1225 Denver, Colorado 80222

RE: **Jicarilla 98 Lease** NW/4, Section 20, T26N, R03W Jicarilla 98 #5A Jicarilla 98 #10 SW/4, Section 17, T26N, R03W SE/4, Section 17, T26N, R03W Jicarilia 98 #10A NE/4, Section 18, T26N, R03W Jicarilla 98 #11 NW/4, Section 18, T26N, R03W Jicarilla 98 #11A SE/4, Section 18, T26N, R03W Jicarilla 98 #12 Rio Arriba County, New Mexico **Downhole Commingling Request**

Gentlemen:

Meridian Oil, Inc. is in the process of applying for a downhole commingling order for the referenced wells located in Rio Arriba County, New Mexico, in the Blanco Mesaverde and the Tapacito Pictured Cliffs fields.

The purpose of this letter is to notify you of such action. If you have no objections to the proposed commingling order, we would appreciate your signing this letter and returning it to this office.

Your prompt attention to this matter would be appreciated.

Yours/fruly

Les K. Smith Reservoir Engineering

LKS/tg

The above downhole commingling request is hereby approved:

Date: ____

. Na katalan ang sa katalan ang sa katalan katalan katalan katalan katalan katalan katalan katalan katalan katala Na katalan katal

August 17, 1993

Dugan Production Corp. P.O. Box 420 Farmington, New Mexico 87499-0420

RE: **Jicarilla 98 Lease** Jicarilla 98 #5A NW/4, Section 20, T26N, R03W SW/4, Section 17, T26N, R03W Jicarilla 98 #10 SE/4, Section 17, T26N, R03W Jicarilla 98 #10A NE/4, Section 18, T26N, R03W Jicarilla 98 #11 NW/4, Section 18, T26N, R03W Jicarilla 98 #11A SE/4, Section 18, T26N, R03W Jicarilla 98 #12 **Rio Arriba County, New Mexico Downhole Commingling Request**

Gentlemen:

Meridian Oil, Inc. is in the process of applying for a downhole commingling order for the referenced wells located in Rio Arriba County, New Mexico, in the Blanco Mesaverde and the Tapacito Pictured Cliffs fields.

The purpose of this letter is to notify you of such action. If you have no objections to the proposed commingling order, we would appreciate your signing this letter and returning it to this office.

Your prompt attention to this matter would be appreciated.

Yours truly Les K. Smith

Reservoir Engineering

LKS/tg

The above downhole commingling request is hereby approved:

Date:

JICARILLA 98 AND 96 LEASE RIO ARRIBA COUNTY, NM MESA VERDE/PICTURED CLIFFS FORMATION



The Western Company

LABORATORY INVESTIGATION

PREPARED FOR

LESLEY K. SMITH SR. RESERVOIR ENGINEER

SERVICE POINT

FARMINGTON, NM (505) 327-6222

PREPARED BY LOREN DIEDE / DAVE COLESON

FARMINGTON

MARCH 25, 1993

FM020658

March 25, 1993

Meridian Oil Jicarilla 96 #2 Jicarilla 95 #5

Three samples from Jicarilla 96 #2 (1 oil, 2 water) and two samples from Jicarilla 98 #5 (2 condensates) were submitted for analysis on March 19, 1993 by Mr. Lesley K. Smith, Senior Reservoir Engineer for Meridian Oil.

These samples were to be analyzed to determine if commingling of each of the well products would have adverse efforts on well production.

Samples submitted were:

1.

- Jicarilla 96 #2
 - a. Mesa Verde oil
 - b. Mesa Verde water
 - c. Pictured Cliffs water
- 2. Jicarilla 98 #5
 - a. Mesa Verde condensate
 - b. Pictured Cliffs condensate

Lab analysis performed:

- 1. Oil, condensate analysis
 - a. API gravity
 - b. Pour point
 - c. Cloud point
- Water analysis
 a. API water analysis
- 3. Observation and analysis of commingled oil, condensate and water as applicable for well.

Meridian Oil Jicarilla 96 #2 Result of Analysis: Pictured Cliffs produced water 7.12 : ph Resistivity : 1.65 : 1.00 Sp. Gr. Cations Sodium & Potassium 1601 mg/ l (calc.) 48 mg/ 1 5 mg/ 1 (calc.) Calcium Magnesium Anions Chloride 2061 mg / 1 0 mg / 1 976 mg / 1 Sulfate Bicarbonate Total dissolved solids 4691 Mesa Verde produced water ph : 6.52 Resistivity : 3.70 1.005 Sp. Gr. : Cations Sodium & Potassium 922 mg/ l (calc.) Calcium 40 mg/ 1 5 mg/l (calc.)Magnesium Anions 1649 mg / 1 Chloride 0 mg / 1 850 mg / 1 Sulfate Bicarbonate Total dissolved solids 3466

Meridian Oil Jicarilla 96 #2

Mesa Verde produced oil

Appearance		:	Light, amber oil
API gravity @ 60 degrees	F	:	58.2
Cloud point		:	0 degrees C
Pour point		:	< -10 degrees C

Pictured Cliffs / Mesa Verde produced water Combined (using high shear) with Mesa Verde produced oil (50:50 mix of waters and oil).

Appearance	:	Cloudy, amber emulsion
Separation	:	Beginning on cessation of shear
Precipitation	:	None observed
Separation @ time	:	At 1 hour - complete

Summary of results:

No precipitation or other observed adverse reaction from combined waters or from combination of the oil and waters.

Analysis forms follow.

Analysis done by: Dave Co

Meridian Oil Jicarilla 98 #5

Results of analysis: Pictured Cliffs produced condensate:

Appearance	:	Light, clear oil
API gravity @ 60 degrees F	':	61.3 @ 60 degrees F
Cloud point	:	< -8 degree C
Pour point	:	< -8 degrees C

Mesa Verde produced condensate:

Appearance	:	Light, clear liquid
API gravity @ 60 degrees F	:	62.6 @ 60 degrees F
Cloud point	:	< -8 degree C
Pour point	:	< -8 degrees C

Commingled Pictured Cliffs and Mesa Verde condensates:

Appearance	:	Light, clear liquid
API gravity @ 60 degrees F	:	59.6 @ 60 degrees F
Cloud point	:	< -8 degree C
Pour point	:	< -8 degrees C

Summary of results:

The mixture of the two condensates displayed no adverse reaction regarding precipitation of solids.

Analysis forms follow:

Analysis done by:

7	Y	4	Y	7
W		ii	iri L	N

ANALYSIS NO. 511393

-2/22/33

FIELD RECEIPT NO.

PI FORM 45-1

API WATER ANALYSIS REPORT FORM

Company MERIDIA	A]	Sampie No.	Date Sampled
Field	Legal Description	11. SEC 2 K.O /-CK	
Lease or Unit	Well Glo # -	Depth Formation	Water, B/D
Type of Water (Produ		nt	Sampied By

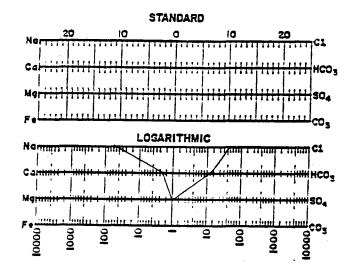
ISSOLVED SOLIDS

<i>ATIONS</i> dium. Na (cale.) leium. Ca ignesium. Mg rium. Ba	mg/l 4γ 	me/l
VIONS loride. Cl lfate. SO4 rbonate. CO3 arbonate. HCO3	 	<u>58</u>

OTHER PROPERTIES

pĦ	7,12
Specific Gravity, 60/60 F.	1.00
Specific Gravity, 60/60 F. Resistivity (ohm-meters) 5F.	1:105
TATAL HARDINESS	140

WATER PATTERNS - me/l



ANALYST:

LASE REFER ANY QUESTIONS TO:

MARKS & RECOMMENDATIONS:

al Dissoived Solids (caic.)

: WESTERN CO. OF NORTH AMERICA MINGTON, N.M. REN L. DIEDE 105) 327-6222

n. Fe (total)

fide. as HaS

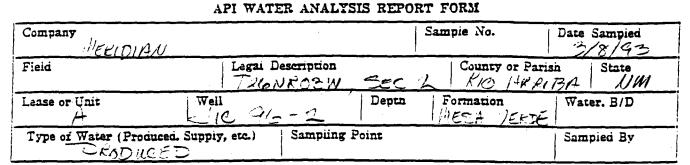
ANALYSIS NO. 311445

112-12

FIELD RECEIPT NO.



PI FORM 45-1



)ISSOLVED SOLIDS

ATIONS	mg/l	me/l
odium. Na (calc.)	1014	itet
alcium. Ca	40	<u></u>
lagnesium. Mg	بیش میں شہر ہے۔	<u> </u>
larium. Ba		
	· 	
INIONS		<i></i>
Inloride. Cl		
ulfate. SO4		
Carbonate, COa		
licarbonate, HCO3	1040	
<u> </u>		

otal Dissoived Solids (calc.)


ron. Fe (total)	
alfide. as H:S	

EMARKS & RECOMMENDATIONS:

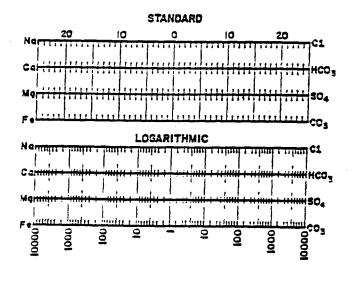
LEASE REFER ANY QUESTIONS TO:

HE WESTERN CO. OF NORTH AMERICA ARMINGTON, N.M. OREN L. DIEDE (505) 327-6222

OTHER PROPERTIES



WATER PATTERNS - me/l





Γ	Y	Y	7
W	ES	na.	N
7			T

ANALYSIS NO. 31 15 3-3

plannin.

FIELD RECEIPT NO.

PI FORM 45-1

API WATER ANALYSIS REPORT FORM

Company IEXIZIAN				Sampie No.	Date	Sampled 8/42
Field		Description	98C 2	County or Pa	urisn Y = yz	State /////
Lease or Unit	Well it	o-2	Depth	Formation DC/1111	Wa	ter. B/D
Type of Water (Produce	a. Suppiy, etc.)	Sampling	Point		San	ipied 3y

ISSOLVED SOLIDS

ATIONS .	mg/l	me/l
dium. Na (cale.)	- in	-41)
deium. Ca	40	20
ignesium. Mg		ار دند
urium. Ba		
<u> </u>		
NIONS		
loride. Cl	123	
lfate. SO4		
rhonate. CO3		
carbonate, HCO3	(z)	يلي !
	·	

tal Dissoived Solids (calc.)


m.Fe (total)	······
ifide. as H2S	

MARKS & RECOMMENDATIONS:

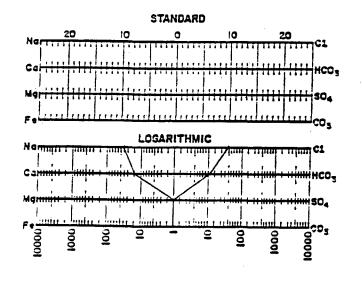
EASE REFER ANY QUESTIONS TO:

E WESTERN CO. OF NORTH AMERICA RMINGTON, N.M. REN L. DIEDE 505) 327-6222

OTHER PROPERTIES



WATER PATTERNS - me/l



ANALYST:



Date 3/22/93 111/3/93

THE WESTERN COMPANY

Oil Analysis

Operator	Date Sampled 3/.8/93
Well_Jic 96-02	Date Received MAK 18 93
Field	Submitted By
Formation MESA NERDE	Worked By DC
Depth	Sample Description
County XG ARRIBA	LIGHT, AMBER /IGUID
State 1/11.	

API Gravity 2.2° at 60°F Paraffin Content % by weight Asphaltene Content % by weight Pour Point °F Cloud Point °F

<u>Comments:</u> 56.2 @ 46 °F



Date 1/22/93

THE WESTERN COMPANY

0il Analysis

Operator	Date Sampled 3/8/93
Well 10 98-5	Date Received 3/19/93
Field	Submitted By
Formation Detuced CLIFES	Worked By
Depth	Sample Description
County RIO HORIBA	CLEAK LIGHT LIGUID
State 1) M	

API Gravity <u>61.3</u>° at 60°F Paraffin Content____% by weight Asphaltene Content____% by weight Pour Point____°F Cloud Point____°F

Comments:

39,9 (2) 21 21 3



Date

THE WESTERN COMPANY

Oil Analysis

Operator	Date Sampled 3/2/2.3
Well, JC 78 -5	Date Received 3/14/93
Field	Submitted By
Formation MERA JORDE	Worked By
Depth	Sample Description
County KIG ARRIIBA	CLEAK LIGUID
State_//WI	

API Gravity<u>62.(0</u>° at 60°F Paraffin Content_____% by weight Asphaltene Content_____% by weight Pour Point_____°F Cloud Point_____°F

Comments: 61 @ 26° F



Date 3/24/93 11132 93

THE WESTERN COMPANY

Oil Analysis

_	
Operator MERITIAN	Date Sampled 3/8 03
Well 1098-5	Date Received
Field	Submitted By
Formation HU/PC	Worked By
Depth	Sample Description
County Rig Happing	TOTH CLEAR & LIGHT
State 1] (11	

API Gravity 6° at 60°F Paraffin Content % by weight Asphaltene Content % by weight Pour Point °F Cloud Point °F

Comments: 60.5 @ 68° = LEAR LIQUED - REMAINED SCEAR & NO FREE HEATTAN