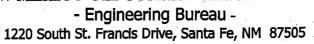
## NEW MEXICO OIL CONSERVATION DIVISION





## ADMINISTRATIVE APPLICATION CHECKLIST

THIS CHECKLIST IS MA	WHICH REQUIRE PROCESSI	NG AT THE DIVISION LEVEL IN SANTA F	E ROLLES AND REGULATIONS
[DHC-Down [PC-Pool ]	idard Location] [NSP-Non-Stan hhole Commingling] [CTB-Lea ol Commingling] [OLS - Off-Lo [WFX-Waterflood Expansion]	ase Commingling] [PLC-Poole ease Storage] [OLM-Off-Leas [PMX-Pressure Maintenance E   [IPI-Injection Pressure Incre	Lease Commingling] se Measurement] expansion] ease]
[1] TYPE OF AP	PLICATION - Check Those William Location - Spacing Unit - Simu NSL NSP S		
Check [B]	One Only for [B] or [C]  Commingling - Storage - Meas  DHC CTB P		OLM
[C]		Increase - Enhanced Oil Recover	
<sup>1</sup> [D]	Other: Specify		en e
[2] NOTIFICATION [A]	ON REQUIRED TO: - Check To Working, Royalty or Over	Those Which Apply, or □ Does I riding Royalty Interest Owners	
[B]	Offset Operators, Leasehol	lders or Surface Owner	
	Application is One Which	Requires Published Legal Notic	en en skriver skriver
ng (p. 1848) (p. 1848) ng (p. 1848) (p. 1848)	Notification and/or Concur U.S. Bureau of Land Management - Com-	rrent Approval by BLM or SLO missioner of Public Lands, State Land Office	
7 Maria (E) 1447	For all of the above, Proof	of Notification or Publication is	Attached, and/or,
[F]	Waivers are Attached	gradien i wago tike g	
	URATE AND COMPLETE IT	NFORMATION REQUIRED	TO PROCESS THE TYPE
approval is accurate and	ION: I hereby certify that the in decomplete to the best of my know ired information and notification	wledge. I also understand that i	no action will be taken on this
Note: \$	Statement must be completed by an in	dividual with managerial and/or supe	rvisory capacity.
Print or Type Name	Ci	m'd.	
Time of Type Ivame	Signature	Title	Date
		e-mail Address	

# SOUTHWEST PETROLEUM LAND SERVICES L.L.C. 100 N. PENNSYLVANIA

**ROSWELL, NEW MEXICQ 88203** 

(505) 622-6713 OFFICE (505) 626-6879 CELLPHONE (505) 622-9282 FAX (505) 622-3615 HM

July 19, 2005

Oil Conservation Division New Mexico State Land Office 1220 S. St. Francis Drive Santa Fe, NM 87505

RE:

McKay Oil Corp.

Non-Standard Location of the Four Mile Draw B Fed. #8
Township 6 South, Range 22 East, NMPM, Sec. 15, Unit D
Chaves County, NM

A PI No. 30-005

Gentlemen:

McKay Oil Corp. desire to drill a location 510' from the north line, and 660' from the west line of Unit D in Sec. 15 of Township 6 South, Range 22 East, NMPM (See Attached Survey Plat). Due to topographical concerns and in an effort to reduce the surface impact, McKay Oil Corp. is requesting an unorthodox location (See Attached Location Verification Map).

The well was originally staked at 660' from the north line and 660' from the west line of Section 15. The location was on a severe slope and it was recommended by the Bureau of Land Management that the well be moved north and east to avoid excessive surface impact (See Rig Plat). Any location feasible to drill would have to be a non-standard location. Therefore, it is our opinion that this location would be the best economical and productive location to drill.

McKay Oil Corp. owns the operating rights surrounding the location, with the exception of the section west of this location, being Sec. 16, T6S, R22E, which is leased to Yates Petroleum Corp. (See Attach Land Map) Attached is a copy of the approval letter from Yates Petroleum Corp.

Therefore, McKay Oil Corporation is requesting that the OCD grant administrative approval to the unorthodox location at 510' form the north line and 660' from the west line in unit D of Section 15, Township 6 South, Range 22 East, NMPM. This location has been approved by the Southern New Mexico Archaeological Services, Inc. and the BLM.

Page 2 of 2 Oil Conservation Division July 19, 2005

Thank you for your cooperation and assistance in this matter.

Sincerely,

James L. Schultz, Manager and as Agent for McKay Oil Corp.

cc: McKay Oil Corp. Yates Petroleum Corp.

3:30 pm Shall What Shall we shall with the same of the shall with the same of the same of

#### State of New Mexico

DISTRICT ·I 1625 N. FRENCE DR., HOBBS, NM 88240

Energy, Minerals and Natural Resources Department

Form C-102

Revised JUNE 10, 2003

Submit to Appropriate District Office State Lease - 4 Copies

#### DISTRICT II 1301 W. GRAND AVENUE, ARTESIA, NM 88210

DISTRICT III 1000 Rio Brazos Rd., Aztec, NM 87410 OIL CONSERVATION DIVISION 1220 SOUTH ST. FRANCIS DR. Santa Fe. New Mexico 87505

Fee Lease - 3 Copies

S. ST. PRANCIS DR., SANTA PR, NM 8  API Number		WELL LOCATION AND ACREAGE DEDICATION PLAT  Pool Code Pool Name						
Property Code	·	perty Name DRAW B FEDERAL		Well Number				
OGRID No.	<u> </u>	rator Name CORPORATION		Elevation 4343'				


### Surface Location

-	UL or lot No.	Section	Township	Range	Lot idn	Feet from the	North/South line	feet from the	East/West line	County
	О	15	6-S	22-E		510	NORTH	660	WEST	CHAVES

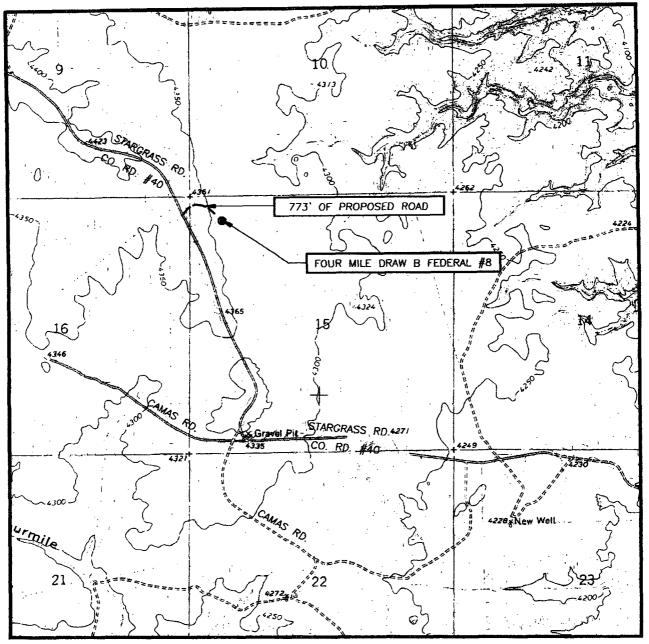
#### Bottom Hole Location If Different From Surface

UL or lot No.	Section	Township	Range	Lot Idn	Feet from the	North/South line	Feet from the	East/West line	County
Dedicated Acres	Joint o	r Infill C	onsolidation	Code Or	der No.			I.	

NO ALLOWABLE WILL BE ASSIGNED TO THIS COMPLETION UNTIL ALL INTERESTS HAVE BEEN CONSOLIDATED OR A NON-STANDARD UNIT HAS BEEN APPROVED BY THE DIVISION



## LOCATION VERIFICATION MAP



SCALE: 1" = 2000'

CONTOUR INTERVAL: MESA SW, N.M. - 10'

SEC. 15 TWP. 6-S RGE. 22-E

SURVEY N.M.P.M.

COUNTY CHAVES

DESCRIPTION 510' FNL & 660' FWL

ELEVATION 4343'

MCKAY OIL

CORPORATION

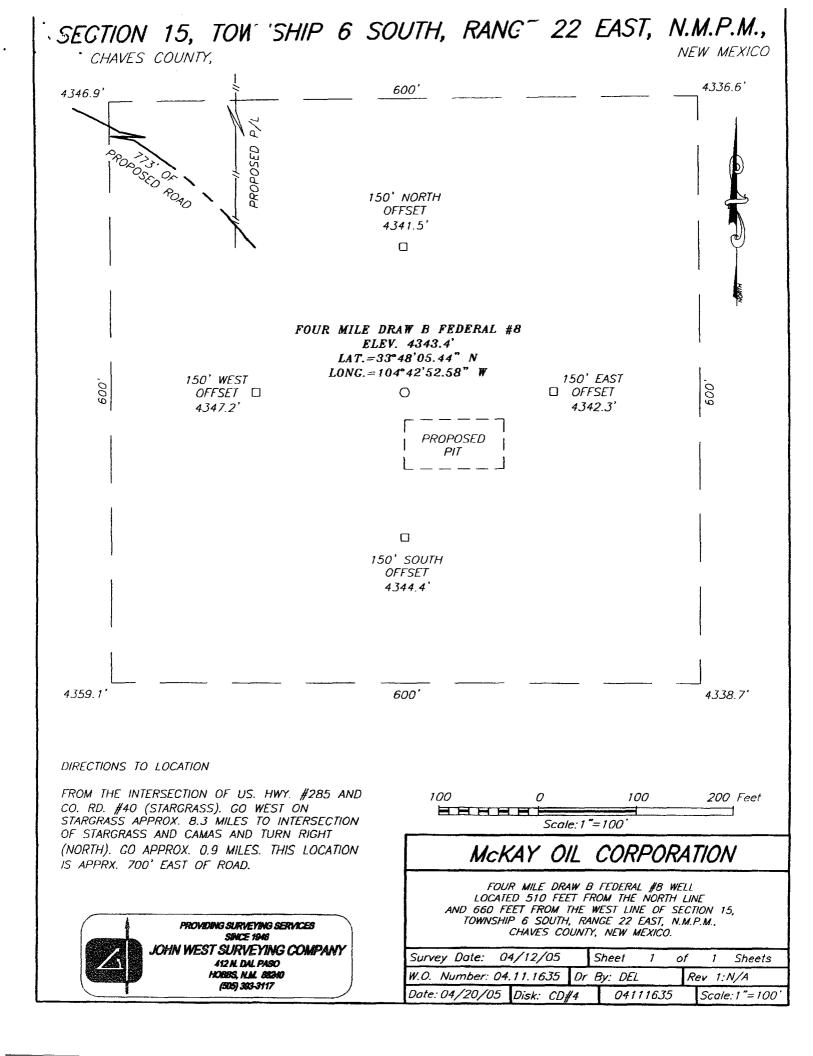
LEASE FOUR MILE B DRAW FEDERAL

U.S.G.S. TOPOGRAPHIC MAP

MESA SW, N.M.



PROVIDING SURVEYING SERVICES
SINCE 1946
IOHIN WEST SURVEYING COMPANY
412 N. DAL PASO
HOBBS, N.M. 88240
(505) 383-3117



2 62 5 62	始	d																						
55 (8) Basses	5 to	Temporis	2 3 3 11 1 1 1 1 1 1 1 1 1 1 1 1 1 1 1 1	MCK	 7	** Te	McKay Oil Aniler-Fed U.S	7) MICKOY () 1	1.2 Mil 2	20 Ten	Snakemeed-1	McKay Oil NI	3.1 Kayale. Fee.	Mchy Fod	MCRay (1.5. 3678		* + Mil Meroy		Thursday 18 1 18	Service Control of the Control of th	The state of the s	1 1 1 1 1 1 1 1 1 1 1 1 1 1 1 1 1 1 1	_	O'10 78. 749.8 P
31	٠. -		چُ ق ق	(open)	3230	Negkang Pilmesa	William Line Feed "	10 25	¥ III	2	A SO	MCKOU OIR" MCKOU	**	* 24	S. Fuur Mile Draw fed.	Acres of S.	1947 1947 1947 1947 1947 1947 1947 1947		**************************************	Y6/19 Pet.	to stoo) 1.5 Mil.	McKnight (Stevens Oper.) X McKnight TO 3161 "China Draw-91"	<b>秦</b> 愿。	Tree State Sell
36	Stole Surange	1	19396 Seese	MeKoy Oil	*	MYS I. MEGO	Lookout Fed Tulo Brown The		***	4	Four Hile grow Fod	McKey Dil 36194	~	23 ESTATE	Ruby (Kennon So. Four Mike Orom-Fad	Action McKey 0.1 2.5 Mill	A P P S S S S S S S S S S S S S S S S S		Craftol Dodger to Feet Contractor Contractor Contractor Contractor U.S.	1	Control of Comp.	Sanders Pers Goodys (5.0 M) (1.0 M) (2.1 M) (2.1 M) (3.1 M) (4.0 M)	(1.00 ) 1.00 (1.00)	, 16 le le
tion al #8	cico .	4	**************************************		*			My Four Mile Draw B Fed. #8457301		, ~	22 Granding At	≱ ZCX	NO.	22 A Section of the s	Kenno Kenno Kenno Kenno	McKay Oil 300 Kennon Royal 86.95	Structure Struct	io de	S II S	20 mm	- T	Sorida Spet.)		ع ا ع ا ع ا
McKay Oil Corporation Four Mile Draw B Federal #8 Section 15, T6S, R22E	Chaves County, New Mexico		Exhibit "E"		36136	<b>6</b>	Lankout Fed	(Varies Pe)   Proti	459 gg	9	Wasser St. 10 State 6	MCKay Dil 6	Vickoy Nickoy To Ba	ر. در		Transwist 605 Remmek - fed	MCKEY O.	Mc Hay Oil 28 Pecos Brief Oper, M. 36:35	McKnight	4	Ţ	7	S S	
McKay Four Mile Sectio	Chaves C	.²- <del> </del>	H	M. Kayl	-	~ 7	4	McKoy Dil # 9		McXay D.	4 2 2 2 2 2 2 2 2 2 2 2 2 2 2 2 2 2 2 2	My Kay (Mittel Electors)	**	20		33 2			,	MChoy Of		32		
32	3,6,6	MEKAL OF THE PERSON	36101 S	Tang Paris	١٠٤٠	Ten Ten	7		1 1 1 1 1 1 1 1 1 1 1 1 1 1 1 1 1 1 1	<u> </u>	Snakereed for	Mary 1 Par Devices Care Devices Albertains	- F	M. Kay Oil	NGK Name Name Name Name Name Name Name Name	Mercal district	31 2 2 2 Tea	30	<b>T</b>	Mirrain Chr. Pro. Roy Person Services	M. Kong (A)	5 F	Sa D	
	-	, J-,	Fa.	1		1987 Wells		_	1	1		T	1	w					- in	16 / 16 / 16 / 16 / 16 / 16 / 16 / 16 /	2		=	

Tim

## SOUTHWEST PETROLEUM LAND SERVICES L.L.C. 100 N. PENNSYLVANIA ROSWELL, NEW MEXICO 88203

(505) 622-6713 OFFICE (505) 626-6879 CELLPHONE (505) 622-9282 FAX (505) 622-3615 HM

1-20-05

July 19, 2005

Copy to:

Yates Petroleum Corp. 105 S. Fourth Street Artesia, NM 88210 Mark M. Dave B.

Attention:

Kathy Porter

RE:

McKay Oil Corp.

Non-Standard Location of the Four Mile Draw B Fed. #8 Township 6 South, Range 22 East, NMPM, Sec. 15, Unit D

Chaves County, NM

Dear Kathy:

McKay Oil Corp. requests a non standard location for the Lookout B Federal #5 location at 510' FNL and 660' FWL, Sec. 15, T6S, R22E. Should you not object to this location, please sign in the space below and return via fax at the above fax number.

Should you have any questions please do not hesitate to contact me. Thank you for your cooperation and assistance in this matter.

Sincerely,

James L. Schaltz, Manager and as Agent for McKay Oil Corp.

Yates Petroleum Corp. has no objection to this location.

BY: H. Tim Meller

Date: 7-29-05

cc: McKay Oil Corp.