DATE IN	-14-12 SUSPEN	12-4 ENGINEER DB LOGGED IN 11-20 NSL PDKB1232563101
		ABOVE THIS LINE FOR DIVISION USE ONLY ROLL TO THE PORT OF THE PORT
		NEW MEXICO OIL CONSERVATION DIVISION - Engineering Bureau - 1220 South St. Francis Drive, Santa Fe, NM 87505 ABOVE THIS LINE FOR DIVISION USE ONLY Robert 7. Baylows had body Robert 7. Baylows had body Howeshup Relations Howeshup Relations
	** 	ADMINISTRATIVE APPLICATION CHECKLIST
т	HIS CHECKLIST IS N	IANDATORY FOR ALL ADMINISTRATIVE APPLICATIONS FOR EXCEPTIONS TO DIVISION RULES AND REGULATIONS 6744
Арріі	[DHC-Dow [PC-Po	s: ndard Location] [NSP-Non-Standard Proration Unit] [SD-Simultaneous Dedication] nhole Commingling] [CTB-Lease Commingling] [PLC-Pool/Lease Commingling] bol Commingling] [OLS - Off-Lease Storage] [OLM-Off-Lease Measurement] [WFX-Waterflood Expansion] [PMX-Pressure Maintenance Expansion] [SWD-Salt Water Disposal] [IPI-Injection Pressure Increase] lified Enhanced Oil Recovery Certification] [PPR-Positive Production Response]
[1]	TYPE OF AI	PLICATION - Check Those Which Apply for [A]
(,)	[A]	Location - Spacing Unit - Simultaneous Dedication
	Check [B]	Cone Only for [B] or [C] Commingling - Storage - Measurement DHC CTB PLC PC OLS OLM
	[C]	Injection - Disposal - Pressure Increase - Enhanced Oil Recovery
	[D]	Other: Specify
[2]	NOTIFICAT [A]	ION REQUIRED TO: - Check Those Which Apply, or Does Not Apply Working, Royalty or Overriding Royalty Interest Owners
	[B]	Offset Operators, Leaseholders or Surface Owner
	[C]	Application is One Which Requires Published Legal Notice
	[D]	Notification and/or Concurrent Approval by BLM or SLO U.S. Bureau of Land Management - Commissioner of Public Lands, State Land Office
	[E]	For all of the above, Proof of Notification or Publication is Attached, and/or,
	[F]	Waivers are Attached

[3] SUBMIT ACCURATE AND COMPLETE INFORMATION REQUIRED TO PROCESS THE TYPE OF APPLICATION INDICATED ABOVE.

[4] **CERTIFICATION:** I hereby certify that the information submitted with this application for administrative approval is **accurate** and **complete** to the best of my knowledge. I also understand that **no action** will be taken on this application until the required information and notifications are submitted to the Division.

Note: Statement must be completed by an individual with managerial and/or supervisory capacity.

Print or Type Name

Signature

Title

Date

e-mail Address



Robert L. Bayless, Producer LLC

Post Office Box 168 368 New Mexico Highway 170 Farmington, New Mexico 87499 505- 326- 2659 Fax 505- 326- 6911

621 Seventeenth Street, Suite 2300 Denver, Colorado 80293 / 303- 296- 9900 Fax 303- 296- 0753

November 12, 2012

OIL CONSERVATION DIVISION 1220 South St. Francis Dr. Santa Fe, NM 87505 Attn: Mr. David Brooks

Ļγ

Re: Request for Unorthodox Location for Horseshoe Gallup 18-8H

Dear Mr. Brooks,

Robert L. Bayless, Producer LLC, is requesting an unorthodox location for the Horseshoe Gallup 18-8H, API#: 30-045-35373, Lease #:NMNM121498 per Rule 19.15.15.13. This well's bottom hole location of the horizontal Toe is 1,737' FNL & 253' FWL. The well project area is designated to the S/2 N/2 as a Horseshoe Gallup Oil well. The well encroaches on the 330' required offset to the west SE/4 NE/4 Section 13 T30N R15W (see attached map). The encroached upon spacing unit is un-leased federal lease. The BLM has been notified of the encroachment. See attached letter of notification. Also attached is the C-102 as drilled Plat with the dedicated acreage. Please let me know if you have any question.

Sincerely,

John D Thomas Operations Engineer Robert L. Bayless, Producer LLC Office: 505-564-7806 Cell: 505-320-5234 ithomas@rlbayless.com

 District II

 1625 N. French Dr., Hobbs, NM. 88240

 Phone. (575)393-6161

 Pastrict II

 811 S. First St., Artesia, NM. 88210

 Phone. (575) 748-1283

 Fax. (575) 748-9720

 District III

1000 Rio Brazos Rd., Aztec, NM 87410 Phone: (505) 334-6178 Fax: (505) 334-6170

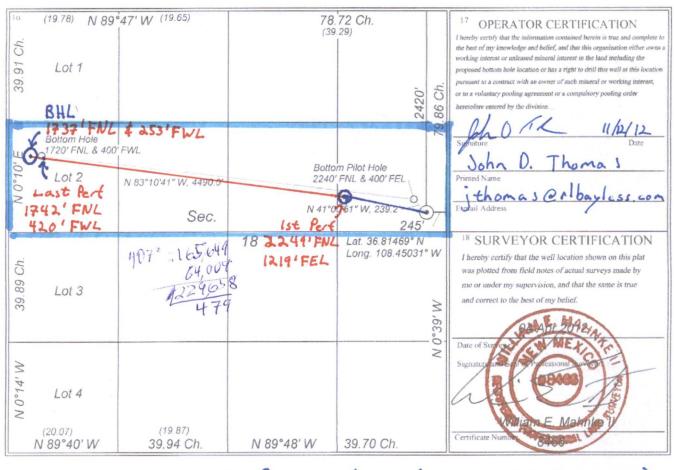
District IV

1220 S. St. Francis Dr., Santa Fe, NM 87505 Phone: (505) 476-3460 Fax: (505) 476-3462 State of New Mexico Energy, Minerals & Natural Resources Department OIL CONSERVATION DIVISION 1220 South St. Francis Dr. Santa Fe, NM 87505 Form C-102 Revised August 1, 2011 Submit one copy to appropriate District Office

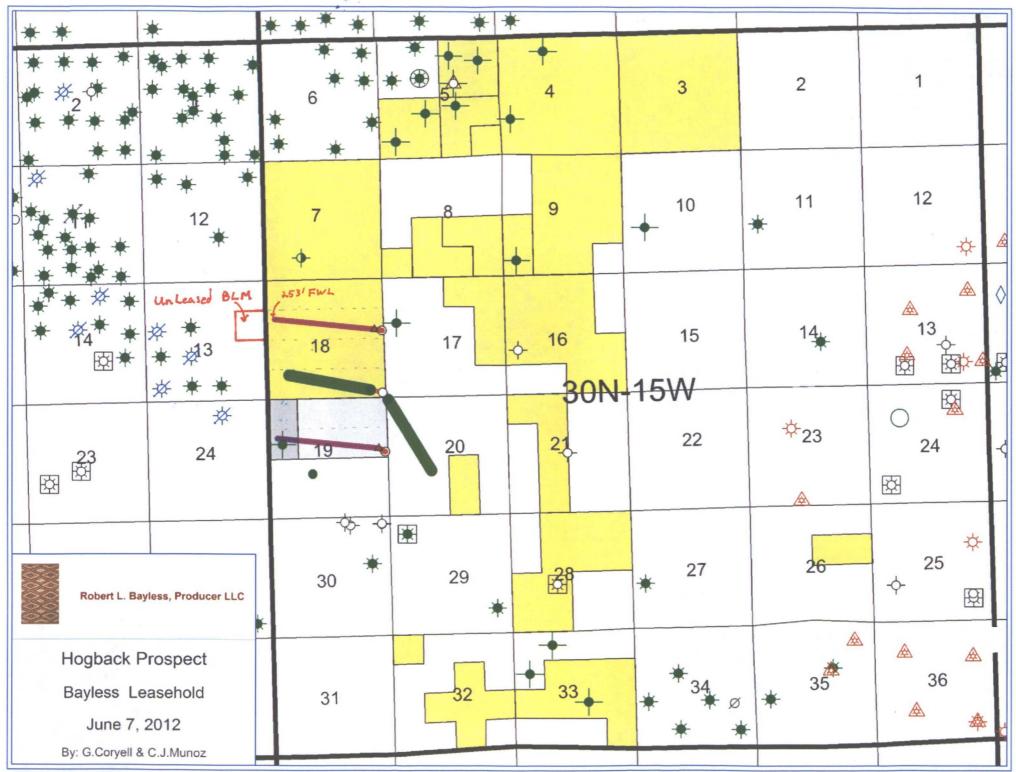
AMENDED REPORT

30-04	5373		² Pool Code 32870		HORSESHOE GALLUP				
4 Property Code			⁵ Property Name HORSESHOE GALLUP 18						
² OGRID No. 150182		⁸ Operator Name ROBERT L. BAYLESS, PRODUCER LLC							⁹ Elevation 5396
					¹⁰ Surface I	ocation			
UL or Lot No H	Section 18	Township 30 N	Range 15 W	Lot Idn.	Feet from the 2420	North/South Line North	Feet from the 245	East/West Line East	County San Juan
	-		11 Bo	ttom Hol	le Location If	Different From	Surface		
UL or Lot No 2	Section 18	Township 30 N	Range 15 W	Lot Idn.	Feet from the 1720	North/South Line North	Feet from the 400	East/West Line West	County San Juan
Dedicated Acres	13 Joint o	r Infill 1-	Consolidation	Code 15 C)rder No.			1	

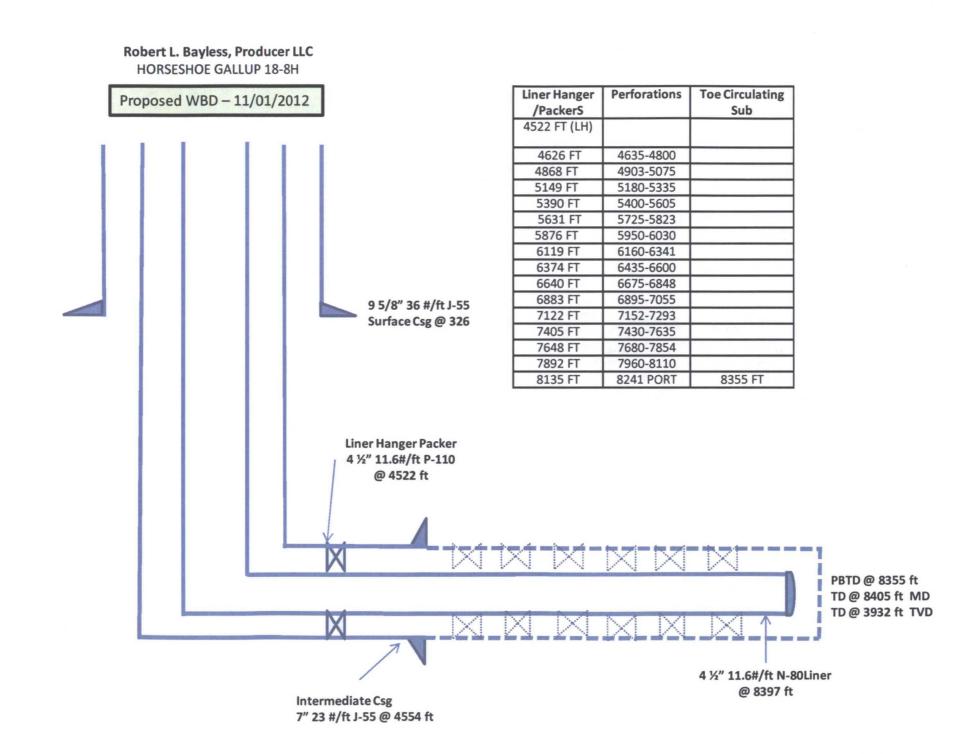
No allowable will be assigned to this completion until all interests have been consolidated or a non-standard unit has been approved by the division.



Project Area (Lease No. NMNM 121498)



PETRA 6/7/2012 11:50:39 AM





Robert L. Bayless, Producer LLC PO Box 168 Farmington, NM 87499 (505) 326-2659 office (505) 326-6911 fax

Letter of Transmittal

Date: 11.13.2012

Hand Delivered

To:

Mr. Jim Lovato US DEPARTMENT OF INTERIOR / BLM 6251 College Blvd., Suite A Farmington, NM 87402 From:

Mr. John D. Thomas ROBERT L. BAYLESS, PRODUCER LLC 368 NM Hwy 170 - PO Box 168 Farmington, NM 87499

RE: Notification of Horseshoe Gallup 18-8H (Lease #: NMNM121498) Notification of request for Unorthodox location and Encroachment on Un-leased federal Acreage

Enclosed is an original letter, a copy of the letter with copies of the OCD Well Location Form C-102 and the Bayless Leasehold Plat.

Hand Delivered by:

Received by:

Signature

Helen Trujilia Printed Name

11/13/2012 Date

11-13-1

Printed Name

į

in





Robert L. Bayless, Producer LLC

Post Office Box 168 368 New Mexico Highway 170 Farmington, New Mexico 87499 505- 326- 2659 Fax 505- 326- 6911

621 Seventeenth Street, Suite 2300 Denver, Colorado 80293 303- 296- 9900 Fax 303- 296- 0753

November 6, 2012

U.S. DEPARTMENT OF THE INTERIOR BUREAU OF LAND MANAGEMENT 6251 College Blvd. Suite A Farmington, NM 87402 Attn: Mr. Jim Lovato

Re: Notification of Horseshoe Gallup 18-8H (Lease #: NMNM 121498) Notification of request for Unorthaodox location and Encroachment on Un-leased federal Acreage

Dear Mr. Lovato,


This is a notification that the Horseshoe Gallup 18-8H Well, API #:30-045-35373, Lease #: NMNM 121498 has crossed the NMOCD required offset for a Horseshoe Gallup Oil well of 330'. The well encroaches on un-leased BLM acreage in SE/4 of NE/4 of S: 13 T: 30N R: 16W. The wells BHL location is 1737' FNL & 253' FWL. Robert L Bayless, Producer LLC will request an unorthodox location for this well from the NMOCD. The BLM has 20 days from the date the division receives the application to object to unorthodox location approval. I have attached a plat with the location of the well and the application sent to the NMOCD. Please let me know if you have any questions.

Sincerely,

OTR Jph

John D Thomas Operations Engineer Robert L Bayless, Producer LLC 505-564-7806 505-320-5234 (Cell) jthomas@rlbayless.com





Robert L. Bayless, Producer LLC

Post Office Box 168 368 New Mexico Highway 170 Farmington, New Mexico 87499 505- 326- 2659 Fax 505- 326- 6911

621 Seventeenth Street, Suite 2300
 Denver, Colorado 80293
 303- 296- 9900
 Fax 303- 296- 0753

November 12, 2012

OIL CONSERVATION DIVISION 1220 South St. Francis Dr. Santa Fe, NM 87505 Attn: Mr. David Brooks

Re: Request for Unorthodox Location for Horseshoe Gallup 18-8H

Dear Mr. Brooks,

Robert L. Bayless, Producer LLC, is requesting an unorthodox location for the Horseshoe Gallup 18-8H, API#: 30-045-35373, Lease #:NMNM121498 per Rule 19.15.15.13. This well's bottom hole location of the horizontal Toe is 1,737' FNL & 253' FWL. The well project area is designated to the S/2 N/2 as a Horseshoe Gallup Oil well. The well encroaches on the 330' required offset to the west SE/4 NE/4 Section 13 T30N R15W (see attached map). The encroached upon spacing unit is un-leased federal lease. The BLM has been notified of the encroachment. See attached letter of notification. Also attached is the C-102 as drilled Plat with the dedicated acreage. Please let me know if you have any question.

Sincerely,

1/1

John D Thomas Operations Engineer Robert L. Bayless, Producer LLC Office: 505-564-7806 Cell: 505-320-5234 jthomas@rlbayless.com



District I 1625 N. French Dr., Hobbs, NM, 88240 Phone, 1575/3893-6161, Fax, (575)395-0720 District III \$11.5, Farst St., Artesia, NM 88210 Phone, 1573) 748-1283, Fax, (575) 748-9720

District III 1000 Rio Berger Rd, Arter, NM 87410

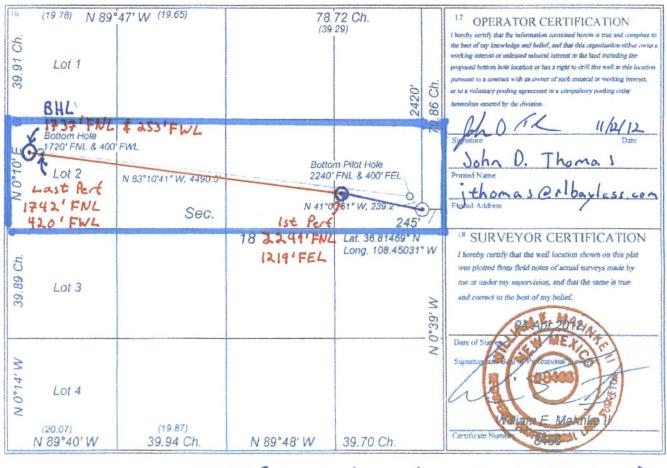
1000 Rio Brazos Rd., Aztoc, NM 87410 Phone. (505) 334-6178 Fax: (505) 334-6170 District IV

1220 S. St. Francis Dr., Santa Fe, NM 87505 Pixener (505) 476-3460 Fax: (505) 476-3462 State of New Mexico Energy, Minerals & Natural Resources Department OIL CONSERVATION DIVISION 1220 South St. Francis Dr. Santa Fe, NM 87505 Form C-102 Revised August 1, 2011 Submit one copy to appropriate District Office

AMENDED REPORT

-				Pool Code 32870		HORSESHOE GALLUP				
* Property Code				Н	* Property ORSESHOE	GALLUP 18		* Well Number 8H		
¹ OGRUD No. 150182		Operator Name ROBERT L. BAYLESS, PRODUCER LLC							* Elevation 5396	
					¹⁰ Surface I	ocation				
UL or Loi No H	Section 18	Township 30 N	Range 15 W	Lot Idn.	Feet from the 2420	North/South Line North	Feet from the 245	East/West Line East	County San Juan	
			11 Bo	ttom Hol	e Location If	Different From	Surface			
UL or Lot No 2	Section 18	Township 30 N	Range 15 W	Let Idn	Feet from the 1720	North/South Line North	Feet from the 400	East/West Line West	County San Juan	
Dedicated Acres	17 Joint o	e Infil) 14 (Consolidation	Code 15 0	hder No	Au	L	- An and a second second		

No allowable will be assigned to this completion until all interests have been consolidated or a non-standard unit has been approved by the division.



Project Area (Lease No. NMNM 121498)

