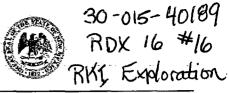
TYPE NSL

RPRG 1306056099

ABOVE THIS LINE FOR DIVISION USE ONLY

## NEW MEXICO OIL CONSERVATION DIVISION

- Engineering Bureau -1220 South St. Francis Drive, Santa Fe, NM 87505



	THIS CHECKLIST IS N	ADMINISTRATIVE APPLICATION AND ATOMY FOR ALL ADMINISTRATIVE APPLICATION AND ADMINISTRATIVE APPLICATION ADMINISTRATIVE APPLICATIVE APPLICATION ADM	CATIONS FOR EXCEPTIONS TO DIVISION RULES AN	D REGULATIONS				
Appl	ication Acronym		THE DIVISION LEVEL IN SANTA FE	64				
	[DHC-Dow	nhole Commingling] [CTB-Lease ( ool Commingling] [OLS - Off-Lease [WFX-Waterflood Expansion] [PM [SWD-Salt Water Disposal] [I	Proration Unit] [SD-Simultaneous Dedic Commingling] [PLC-Pool/Lease Commin Storage] [OLM-Off-Lease Measurement X-Pressure Maintenance Expansion] PI-Injection Pressure Increase] Cation] [PPR-Positive Production Resp	ngling] nt]				
[1]		PPLICATION - Check Those Which						
	[A]	Location - Spacing Unit - Simultane  NSL NSP SD		· .				
	[B]	Cone Only for [B] or [C] Commingling - Storage - Measurem DHC CTB PLC						
	[C]	Injection - Disposal - Pressure Incre	ase - Enhanced Oil Recovery  IPI					
	[D]	Other: Specify						
[2]	NOTIFICAT [A]	ION REQUIRED TO: - Check Thos  Working, Royalty or Overridin	e Which Apply, or Does Not Apply Royalty Interest Owners					
	[B]	Offset Operators, Leaseholders or Surface Owner						
	[C]	DHC CTB PLC PC OLS OLM  [C] Injection - Disposal - Pressure Increase - Enhanced Oil Recovery WFX PMX SWD IPI EOR PPR  [D] Other: Specify  [C] TCATION REQUIRED TO: - Check Those Which Apply, or Does Not Apply [A] Working, Royalty or Overriding Royalty Interest Owners  [B] Offset Operators, Leaseholders or Surface Owner  [C] Application is One Which Requires Published Legal Notice						
	[D]	[D] Notification and/or Concurrent Approval by BLM or SLO U.S. Burëau of Land Management - Commissioner of Public Lands, State Land Office						
	[E]	[E] For all of the above, Proof of Notification or Publication is Attached, and/or,						
	[F]	Waiyers are Attached						
[3]		CURATE AND COMPLETE INFO	RMATION REQUIRED TO PROCES	Ŝ THE TYPE				
	val is accurate a		nation submitted with this application for a dge. I also understand that no action will e submitted to the Division.					
	Note:	Statement must be completed by an individ	lual with managerial and/or supervisory capacity.	·				
Cody Reid			Land Manager - Permian	3/1/13				
Print	or Type Name	Signature	Title	Date				
			creid@rkixp.com					

# RKI Exploration & Production, LLC

210 Park Avenue, Suite 900, Oklahoma City, OK 73102 405-949-2221 Fax 405-949-2223

March 1, 2013

Oil Conservation Division 1220 South St. Francis Drive Santa Fe, NM 87505

Attention:

Ms. Jami Bailey, CPG

**Division Director** 

RE:

Application for Unorthodox Location Administrative Approval Request RDX 16 #16 API No. 30-015-40189 2,610' FSL &330' FWL (Unit L) Section 16-26S-30E

Eddy County, New Mexico

Dear Ms. Bailey:

RKI Exploration & Production, LLC ("RKI") respectfully requests administrative approval of an unorthodox oil well location for its RDX 16 #16 well at the location described above, which is currently permitted in the Brushy Draw; Delaware, East Pool (8090), which requires standard 40-acre spacing with wells located no closer than 330 feet to the outer boundary of the spacing unit.

The RDX 16 #16 was originally planned to be staked at an orthodox location of 2,310' FSL & 330' FWL but had to be moved north to its existing location of 2,610' FSL &330' FWL due to topographic issues (caliche pit and large drainage feature to the south).

RKI is the operator and sole lessee of all offsetting tracts, being Units E and F of Section 16-26S-30E and Unit H of Section 17-26S-30E; therefore notification of this application is not required.

Please find attached a Form C-102 showing the well location and affected offsets along with aerial and topographic plats.

Thank you for your assistance in this matter. Should you have any questions or need any additional information, please do not hesitate to contact me by phone at 405.996.5767 or via email at creid@rkixp.com.

Sincerely,

**RKI EXPLORATION & PRODUCTION, LLC** 

Cody Reid Landman DISTRICT I
162 N. Fench Dt., Hobbs, NA 88240
Fencir (1793) 24-504 Faxi. (379) 393-0720
DISTRICT II
811 S. Fins St., Antila, NA 88240
Fencir (1793) 243-1230 Faxi (279) 745-9720
DISTRICT III
1003 Roi fizzon RA, Aziec, NA 87410
Pencir (1993) 334-6178 Faxi (203) 334-6170
DISTRICT IV
2120. S. S. Fannis Dt., Santi Fe, NA 875-935
Pencir (505) 476-3469 Faxi (503) 476-3162

# State of New Mexico Energy, Minerals & Natural Resources Department OIL CONSERVATION DIVISION 1220 South St. Francis Dr. Santa Fe, New Mexico 87505

Form C-102 Revised August 1, 2011 Submit one copy to appropriate District Office

☐ AMENDED REPORT

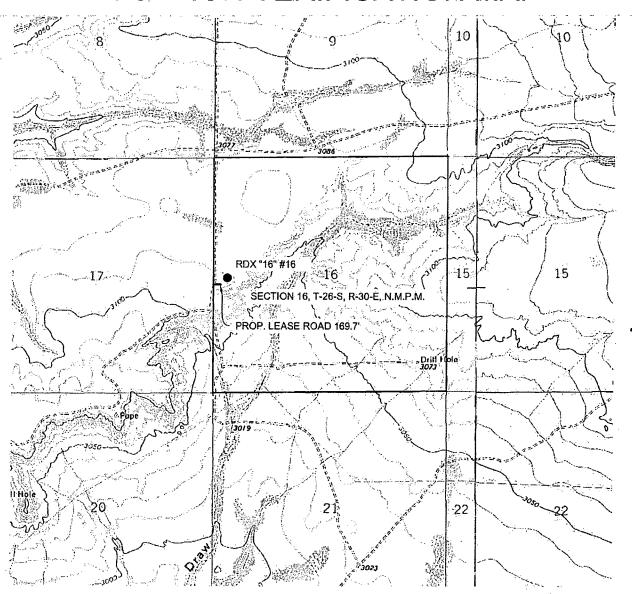
## WELL LOCATION AND ACREAGE DEDICATION PLAT

30-015-40189			8090 Brushy Draw; Delaware, East						
Property C	ode		•		Property Name	0		Well Nu	
					RDX "16"			16	,
OGRID N					Operator Name			Elevat	ion
273753			RKI EXPLORATION & PRODUCTION					3090	
Surface Location									
UL or lot no.	Section	Township	Range	Lot Idn	Feet from the	.North/South line	Feet from the	East/West line	County
, L	1,6	26 S	30 E		2610	SOUTH	330	WEST	EDDY
Bottom Hole Location If Different From Surface									
UL or lot no.	Section	Township	Range	Lot Idn	Feet from the	North/South line	Feet from the	East/West line	County
Dedicated Acres	Joint or	Infili	Consolidated Co	de Orde	r No.	<u> </u>	<u> </u>	<u> </u>	
							<u> </u>		

No allowable will be assigned to this completion until all interests have been consolidated or a non-standard unit has been approved by the division.

				OPERATOR CERTIFICATION  I hereby certify that the information contained herein is true and complete to the best of my knowledge and belief, and that this organization either owns a working interest or unleased mineral interest in the land including the proposed bottom hole location or has a right to drill this well at this location pursuant to a contract with an owner of such a mineral or working interest, or to voluntary pooling agreement or a compulsory pooling order heretofore entered by the division.
ナルシージュ	330. Unit 12	an, t.F.		Signature Date  Print Name  E-mail Address
	unit L	NMSP-E (NAD 83) Y = 379452.9' N X = 677513.8' E N LAT = 32° 02' 32.79' W LONG = -103° 53' 37.82''  NMSP-E (NAD 27) Y = 379395.4' N X = 636327.8' E N LAT = 32.0423093' W LONG = -103.8933583'		SURVEYORS CERTIFICATION  I hereby certify that the well location shown on this plat was plotted from field noise of cotual surveys made by me or under my supervision, and that the same is true and correct to the best of my belief.  April 11, 2012  Date of Survey  Signature and Scal of Protospetal Surveyor Tomo  MEX.
	.261			Job No. WTC48507  JAMES E. TOMPKINS 14729 Certificate Number

# LOCATION VERIFICATION MAP



SCALE: 1" = 2000"

SECTION 16, T-26-S, R-30-E, N.M.P.M.

COUNTY: EDDY

STATE: NM

DESCRIPTION: 2,610' FSL & 330' FWL

OPERATOR: RKI EXPLORATION & PRODUCTION

WELL NAME: RDX "16" #16



WEST TEXAS CONSULTANTS, INC.
ENGINEERS PLANNERS SURVEYORS
405 S.W. 191. STREET
ANDREWS, TEXAS 79714
(432) 523-2181
TEXAS REGISTERED ENGINEERING FIRM F-2746
TEXAS REGISTERED SURVEYOR FIRM #100792-00

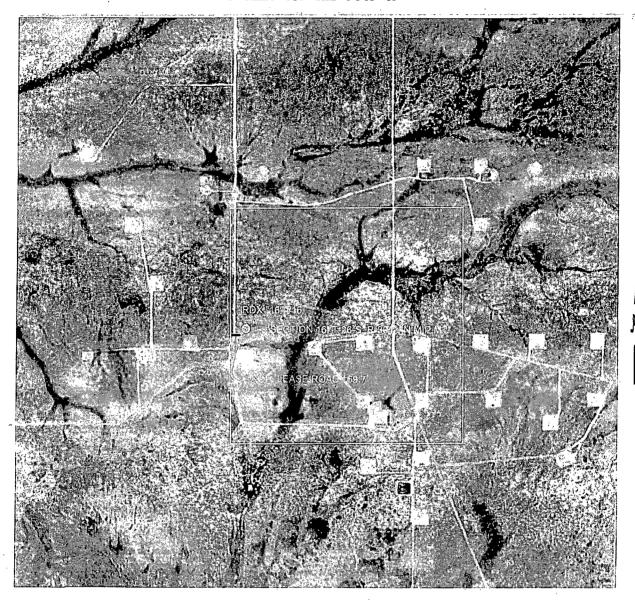
#### DRIVING DIRECTIONS:

Beginning at US 285 at the Texas-New Mexico State line go Northerly 3.7 miles to CR 725 (Longhorn Road). On CR 725 go Northeasterly around a bend, and across Pecos River for approx. 4.2 miles to a "Y". Take left fork going Northeasterly (Pipeline Rd.) for approx. 6.2 miles to a lease road 4-way. Turn right and go South on lease road for approx. 1.51 miles from which the location flag is  $\pm$  170.00 feet East.

**RKI EXPLORATION & PRODUCTION** 

JOB No.: WTC48507

# **AERIAL MAP**



SCALE: 1" = 2000"

SECTION 16, T-26-S, R-30-E, N.M.P.M.

COUNTY: EDDY

STATE: NM

DESCRIPTION: 2,610' FSL & 330' FWL

OPERATOR: RKI EXPLORATION & PRODUCTION

WELL NAME: RDX "16" #16



WEST TEXAS CONSULTANTS, INC.
ENGINEERS PLANNERS SURVEYORS
405 S.W. 1st. STREET
ANDREWS, TEXAS 79714
(432) 523-2181
TEXAS REGISTERED ENGINEERING FIRM F-2746
TEXAS REGISTERED SURVEYOR FIRM #100792-00

### **DRIVING DIRECTIONS:**

Beginning at US 285 at the Texas-New Mexico State line go Northerly 3.7 miles to CR 725 (Longhorn Road). On CR 725 go Northeasterly around a bend, and across Pecos River for approx. 4.2 miles to a "Y". Take left fork going Northeasterly (Pipeline Rd.) for approx. 6.2 miles to a lease road 4-way. Turn right and go South on lease road for approx. 1.51 miles from which the location flag is ± 170.00 feet East.

**RKI** EXPLORATION & PRODUCTION

JOB No.: WTC48507