11/04	12014 SUSPEN	SE ENGINEER	11/05/2014	O Lug	Puy Aug / 4 30945687
	. <u></u> .	NEW MEXICO OIL CO	ing Bureau -	ġ,	
		ADMINISTRATIVE	· · · · · · · · · · · · · · · · · · ·		
Applicat	t <b>ion Acronym</b> [NSL-Non-Star [DHC-Down [PC-Po	s: ndard Location] [NSP-Non-S nhole Commingling] [CTB-	ESSING AT THE DIVISION LE tandard Proration Un Lease Commingling] f-Lease Storage] [0 ] [PMX-Pressure Ma sal] [1PI-Injection P	VEL IN SANTA FE [t] [SD-Simulta [PLC-Pool/Le DLM-Off-Lease aintenance Exp ressure Increa	aneous Dedication] ease Commingling] Measurement] pansion] se]
[1]		PLICATION - Check Those Location - Spacing Unit - Si NSL NSP	Which Apply for [A] imultaneous Dedication		- OLM 92 -LOSOS OpenAting 289408
	Check [B]	One Only for [B] or [C] Commingling - Storage - M DHC CTB		OLS	
	[C]	Injection - Disposal - Pressu			
2]	[D] NOTIFICAT [A]	Other: Specify ION REQUIRED TO: - Che Working, Royalty or O	verriding Royalty Inte	rest Owners	ot Apply
	[B]	Offset Operators, Lease	eholders or Surface Ov	vner	-RoAdmannen 11
	[C] [D]	Application is One Wh     Notification and/or Cor     U.S. Bureau of Land Management -	ncurrent Approval by	d Legai Notice	30-045-35522 Poul
	. <sup>.</sup> [E] [F]	For all of the above, Pr	oof of Notification or	Publication is A	Leu - RoAdrynmen 14 30-045-35522 Pour - purers PO: No. Attached, and/or, Gallyp DAY 19859

٢

SUBMIT ACCURATE AND COMPLETE INFORMATION REQUIRED TO PROCESS THE TYPE [3] OF APPLICATION INDICATED ABOVE.

[4] **CERTIFICATION:** I hereby certify that the information submitted with this application for administrative approval is accurate and complete to the best of my knowledge. I also understand that no action will be taken on this application until the required information and notifications are submitted to the Division.

Note: Statement must be completed by an individual with managerial and/or supervisory capacity.

Tamra Sessions	Tanfession	Operatio
Print or Type Name	Signature	Title

ons Technician

10/30/14

tsessions@logosresourcesllc.com

e-mail Address

i -



4001 N. Butler Ave Farmington, NM 87401 Phone: (505) 215-8215 Fax: (303) 974-1767

Date: 10/30/2014

To: New Mexico Oil Conservation Division, Santa Fe

Re: Roadrunner 1H - Off-lease Gas Measurement

Logos Operating, LLC, as operator of the above referenced well, requests approval to measure and sell the gas production from the Roadrunner 1H (API 30-045-35522) off lease. The developing production will be from the N2N2 of Section 2, T24N, R08W; State of New Mexico Lease LG-1916. The well will produce from the Dufers Point-Gallup Dakota pool.

Off-Lease measurement of natural gas will occur in the NE/SE of Section 2, T24N, R08W where the pipeline will tie into a Williams Field Service meter. There will be no commingling of oil or condensate with naturally produced gas in the pipeline.

All working interest owners, royalty owners and surface owner have been notified via certified mail.

Regards, An

Tamra Sessions Operations Technician tsessions@logosresourcesllc.com 505-330-9333

District I 1625 N. French Drive, Hobbs, NM 88240 District II 811 S. First St., Artesia, NM 88210 District III 1000 Rio Brazos Road, Aztec, NM 87410 District IV 1220 S. St Francis Dr, Santa Fe, NM 87505 State of New Mexico Energy, Minerals and Natural Resources Department

#### OIL CONSERVATION DIVISION 1220 S. St Francis Drive

Santa Fe, New Mexico 87505

Submit the original application to the Santa Fe office with one copy to the appropriate District Office.

## APPLICATION FOR SURFACE COMMINGLING (DIVERSE OWNERSHIP)

OPERATOR NAME:	Logos Operating, LLC
OPERATOR ADDRESS:	4001 N. Butler, Bldg 7101, Farmington, NM 87401

APPLICATION TYPE:

LEASE TYPE:

Pool Commingling Lease Commingling Pool and Lease Commingling 🖾 Off-Lease Storage and Measurement (Only if not Surface Commingled)

🗋 Fee 🖾 State 🗌 Federal

(A) POOL COMMINGLING Please attach sheets with the following information					
(1) Pool Names and Codes	Gravities / BTU of Non-Commingled Production	Calculated Gravities / BTU of Commingled Production		Calculated Value of Commingled Production	Volumes
					_
<ul> <li>(2) Are any wells producing at top a</li> <li>(3) Has all interest owners been noti</li> <li>(4) Measurement type:  <ul> <li>(4) Measurement type:</li> </ul> </li> </ul>	fied by certified mail of the pr	oposed commingling?	□Yes □No.		

(4) Measurement type: <u>IMetering</u> <u>I Other (Specify)</u>
 (5) Will commination document the value of modultion?

(5) Will commingling decrease the value of production? Yes No If "yes", describe why commingling should be approved

#### (B) LEASE COMMINGLING Please attach sheets with the following information

□Yes □No

(1) Pool Name and Code.

(2) Is all production from same source of supply?  $\Box$  Yes  $\Box$  No

(3) Has all interest owners been notified by certified mail of the proposed commingling?

(4) Measurement type: Metering Other (Specify)

### (C) POOL and LEASE COMMINGLING Please attach sheets with the following information

(1) Complete Sections A and E.

#### (D) OFF-LEASE STORAGE and MEASUREMENT Place attached sharts with the following information

Please attached sheets with the following information

Is all production from same source of supply? ☑ Yes □No
 Include proof of notice to all interest owners.

(E) ADDITIONAL INFORMATION (for all application types) Please attach sheets with the following information				
(1) A schematic diagram of facility, including legal location.				
(2) A plat with lease boundaries showing all well and facility locations. Include lease numbers if Federation	ral or State lands are involved.			
(3) Lease Names, Lease and Well Numbers, and API Numbers.				
I hereby certify that the information above is true and complete to the best of my knowledge and belief.				
SIGNATURE: TITLE: Operations Technician	DATE: /0/30/14			
TYPE OR PRINT NAMETamra Sessions	TELEPHONE NO.:_505-330-9333			
E-MAIL ADDRESS: tsessions@logosresourceslic.com				

District 1	
1625 N. French Dr., Hobbs, NM 88240	
Phone: (575) 393-6161 Fax: (575) 393-0720	Ene
District II	Elic
811 S. First St., Artesia, NM 88210	
Phone: (575) 748-1283 Fax: (575) 748-9720	
District III	
1000 Rio Brazos Road, Aztec, NM 87410	
Phone: (595) 334-6178 Fax: (505) 334-6170	
District IV	
1220 S. St. Francis Dr., Santa Fe, NM 87505	
Phone: (505) 476-3460 Est: (505) 476-3467	

## State of New Mexico Energy, Minerals & Natural Resources Department OIL CONSERVATION DIVISION 1220 South St. Fancis Dr. Santa Fe, NM 87505

Form C-102 Revised August 1, 2011 Submit one copy to appropriate District Office

and the second

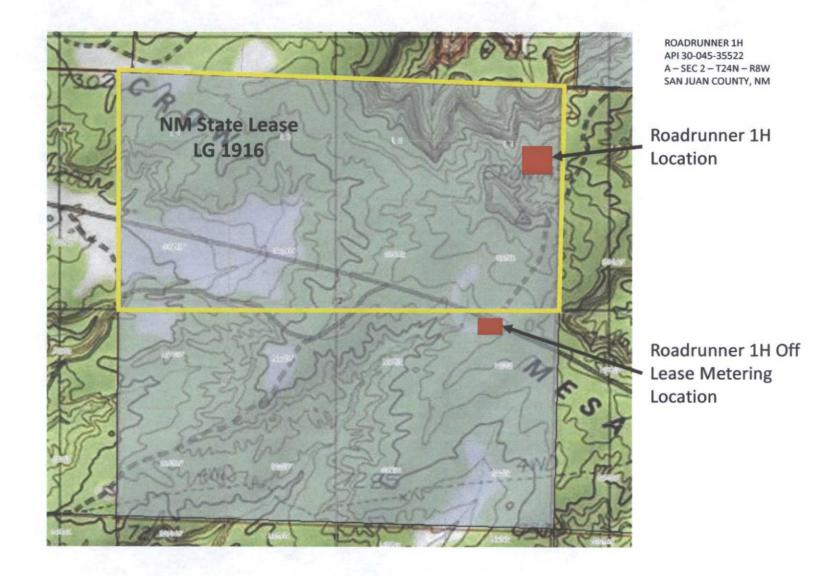
. . .

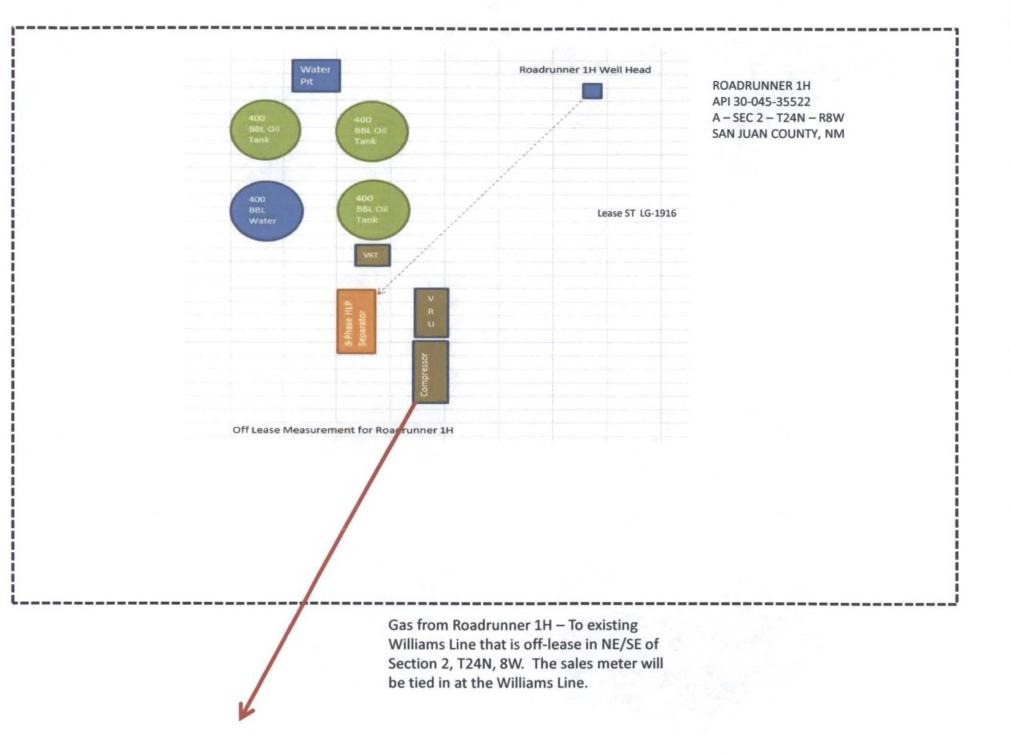
AMENDED REPORT

#### WELL LOCATION AND ACREAGE DEDICATION PLAT API Number <sup>2</sup> Pool Code Pool Name 19859 Dufers Point - Gallup Dakota 30-045-35522 <sup>4</sup> Property Code Property Name Well Number ROADRUNNER 1H 40163 OGRID No. Operator Name Elevation 289408 Logos Operating, LLC. 7344 "Surface Location UL or lot no. Section Township Feet from the Range Lot Ido North/South line Feet from the East/West line County 2 T24N R8W 904' NORTH 336' EAST SAN JUAN Α ١ "Bottom Hole Location If Different From Surface UL or lot no. Section Township Range Lot Ida Feet from the North/South line Fect from the East/West line County 33Ó' D 2 T24N R8Ŵ 1\_ NORTH 330' WEST SAN JUAN 12 Dedicated Acres <sup>13</sup> Joint or Iofill 14 Consolidation Code <sup>13</sup> Order No. 336.80

No allowable will be assigned to this completion until all interests have been consolidated or a non-standard unit has been approved by the division.  $FD_{2,2,1/2}^{\circ} BC_{2,1/2}^{\circ}$ 

A 16	·	•	1947 QL.Q	<b>*</b>
" 330° 8.H.L FD. 2 1/2° 8.C. 1947 GL 0	2853.89' FD. 2 1/2" B.C. 1947 G.LO NB85702"W B.H.L NAD 83 LAT:N36.34927 LONG: W107.66025 GPS: PDOP 1.4	N8958'57'W ISHR 63' S.H.L NAD 83 LAT: N36.34760 LONG: W107.64451 GPS: PDOP 1.4	FD. 2 1/2" B.C. 1947 GL.O.	" OPERATOR CERTIFICATION I hereby certify that the information contained herein is true and complete to the best of my knowledge and belief, and that this organization either owns a working interest or unleased mineral interest in the land including the proposed bottom hule location or has a right to drift this well at this location pursuant to a contract with an owner of such a mineral or working interest, or tu a voluntary pooling ugreement or a compulsory pooling order heretofure entered by the division. Tampa Sessions Printed Name tsessions@logosresourcesllc.com Emit Address SURVEYOR CERTIFICATION I herehy certify that the well location shown on this plat was plotted from field notes of actual surveys made by me or under my supervision, and that the same is true and correct to the the best of my helify Signature Scal al interest on the same is true and correct of the the best of the the set of the the set of the same is true and corrects of the the best of the the set of the the set of the the set of the same is true and correct of the the best of the same is true and correct of the the best of the same is true and correct of the the best of the same is true and correct of the the best of the same is true and correct of the the best of the same is true and correct of the the best of the the same is true and correct of the the best of the same is true and correct of the the best of the the same is true and correct of the the best of the the same is true and correct of the the best of the the same is true and correct of the the best of
				Signature and Scal of Horgeronal Surveyor:







Date: 10/22/2014

[INSERT INTEREST OWNER INFORMATION]

Re: Roadrunner 1H - Off-lease Gas Measurement NE/NE Section 2, T24N, R08W San Juan County, NM

Dear Owner:

Logos Operating, LLC, as operator of the above referenced well, is seeking approval from New Mexico Oil Conservation Division for an Application for Off-Lease Measurement and sale of produced natural gas from the well. The developing production will be from the N2N2 of Section 2, T24N, R08W; State of New Mexico Lease LG-1916.

Off-Lease measurement of natural gas will occur in the NE/SE of Section 2, T24N, R08W where the pipeline will tie into a Williams Field Service meter.

This matter does not require any action on your part. Current NMOCD Regulations require that all affected interest owners receive notice of proposed Off-Lease Measurement.

Should you have any objections to our application, please contact the NMOCD directly with your objections within twenty (20) days from the date the NMOCD receives our application. The mailing address for the NMOCD is 1220 St. Francis Drive, Santa Fe, New Mexico 87505 and phone number 505-476-3467.

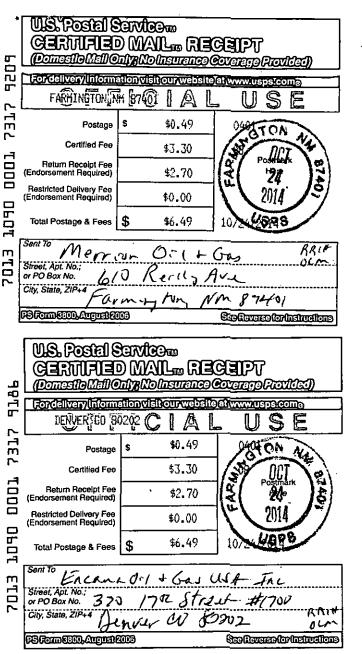
Should you have any questions, concerns or need additional information please contact Austin Akers @ 615-523-2661 or <u>aakers@logosresourcesllc.com</u>.

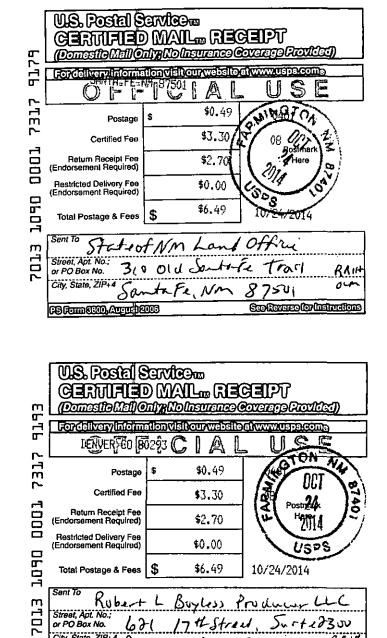
Regards,

Tamra Sessions Operations Technician Logos Resources, LLC tsessions@logosresourcesllc.com

# Interest owners

- Merrion Oil & Gas Corp (Working Interest and ORRI)
  - 610 Reilly Ave, Farmington, NM 87401
- Robert L. Bayless Producer, LLC (Working Interest and ORRI)
  - 621 17<sup>th</sup> Street Suite 2300 Denver, Colorado 80293
- EnCana Oil & Gas USA Inc. (Working Interest)
  - 370 17th St #1700, Denver, CO 80202
- State of New Mexico Land Office (Royalty) (Surface)
  - 310 Old Santa Fe Trail, Santa Fe NM 87501
- Bayless Ranches, LLC (ORRI)
  - 621 17<sup>th</sup> Street Suite 2300 Denver, Colorado 80293





Ca

Junver

80293

R.R. I

arm

SeeReverse for Instructions

		FS Form 2000.A	ugus12005		
7 9162	(PomesticiMail)(	D MAIL III RECEIPT DIVINO Insurance Coverage Rovin Ellonvisitour website as www.usps.com			
.TEZ	Postage				
F-1	Certified Fee	\$3.30 OCT	30		
000	Return Receipt Fee (Endorsement Required)	\$2.70 Pothark	13		
04	Restricted Delivery Fee (Endorsement Required)	\$0.00			
107	Total Postage & Fees	\$ \$6.49 10/24/2014			
m	Sent To Bayles	Ranke LLC	]		
707	or PO BOX NO. 621 17 th Street Swite 23 50				
	Denver CD 80293 RAIH				
Ľ	BRam 6800, August 20	06 Scolleversetorins	lacilions		

City, State, ZIP+4