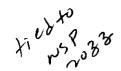
ŝ

ABOVE THIS LINE FOR DIVISION USE ONLY



NEW MEXICO OIL CONSERVATION DIVISION

- Engineering Bureau -

1220 South St. Francis Drive, Santa Fe, NM 87505



ADMINISTRATIVE APPLICATION CHECKLIST

TH	HIS CHECKLIST IS M	NDATORY FOR ALL ADMINISTRATIVE APPLICATIONS FOR EXCEPTIONS TO DIVISION RULES AND REGULATIONS WHICH REQUIRE PROCESSING AT THE DIVISION LEVEL IN SANTA FE
Applic	ation Acronym	A/(Y / U_3)
	[DHC-Dow	phole Commingling] [CTB-Lease Commingling] [PLC-Pool/Lease Commingling] Commingling [OLS - Off-Lease Storage] [OLM-Off-Lease Measurement]
	-	[WFX-Waterflood Expansion] [PMX-Pressure Maintenance Expansion]
	[EOR-Qua	ified Enhanced Oil Recovery Certification] [PPR-Positive Production Response]
[1]		PLICATION - Check Those Which Apply for [A]
	[A]	[SWD-Salt Water Disposal] [IPI-Injection Pressure Increase] ified Enhanced Oil Recovery Certification] [PPR-Positive Production Response] PLICATION - Check Those Which Apply for [A] Location - Spacing Unit - Simultaneous Dedication NSL NSP SD AVI: 30-029-42609 One Only for [B] or [C]
		One Only for [B] or [C]
	[B]	Commingling - Storage - Measurement DHC CTB PLC PC OLS OLM
	[C]	[WFX-Waterflood Expansion] [PMX-Pressure Maintenance Expansion] [SWD-Salt Water Disposal] [IPI-Injection Pressure Increase] ified Enhanced Oil Recovery Certification] [PPR-Positive Production Response] PLICATION - Check Those Which Apply for [A] Location - Spacing Unit - Simultaneous Dedication Well: Lucky. 13 Federal Contil NSL NSP SD NSP STORAGE - Measurement NSL Storage - Measurement NSL Storage - Measurement NSL Storage - Measurement NSD STORAGE - Enhanced Oil Recovery NSP SWD SWD SWD SWD SWD PPR SWD
	[D]	Other: Specify
[2]		ON REQUIRED TO: - Check Those which Apply, or Does Not Apply
	[A]	Working, Royalty or Overriding Royalty Interest Owners
	[B]	Offset Operators, Leaseholders or Surface Owner
	[C]	Offset Operators, Leaseholders or Surface Owner Application is One Which Requires Published Legal Notice Notification and/or Concurrent Approval by BLM or SLO Pool Bed Hills, Upper Bone Spring Shele
	[D]	Notification and/or Concurrent Approval by BLM or SLO U.S. Bureau of Land Management - Commissioner of Public Lands, State Land Office
	[E]	For all of the above, Proof of Notification or Publication is Attached, and/or,
	[F]	Waivers are Attached
[3]		CURATE AND COMPLETE INFORMATION REQUIRED TO PROCESS THE TYPE TION INDICATED ABOVE.
	al is <mark>accurate</mark> a	TION: I hereby certify that the information submitted with this application for administrative ad complete to the best of my knowledge. I also understand that no action will be taken on this juired information and notifications are submitted to the Division.
	Note;	Statement must be completed by an individual with managerial and/or supervisory capacity.
Jorda	n L. Kessler	Attorney
Print or Type Name		Signature Title Date
		jlkessler@hollandhart.com
		, c-mail Address

July 16, 2015

MECEIVED OUD

VIA HAND DELIVERY

0

David Catanach
Oil Conservation Division
New Mexico Department of Energy,
Minerals and Natural Resources
1220 South Saint Francis Drive
Santa Fe, New Mexico 87505

Re: Application of EOG Resources, Inc. for administrative approval of an unorthodox well location for its Lucky 13 Fed Com No. 4H Well in the E/2 NW/4 of Section 13 and the E/2 SW/4 and SE/4 NW/4 of Section 12, Township 25 South, Range 33 East, N.M.P.M., Lea County, New Mexico.

Dear Mr. Catanach:

EOG Resources, Inc. (OGRID No. 7377) seeks administrative approval of an unorthodox well location for its **Lucky 13 Fed Com No. 4H Well** (API number pending) to be completed within the Red Hills; Upper Bone Spring Shale Pool (Pool Code 97900) underlying Sections 12 and 13, Township 25 South, Range 33 East, N.M.P.M., Lea County, New Mexico. The **Lucky 13 Fed Com No. 4H Well** will be an infill well for a non-standard project area previously approved by the Oil Conservation Division. *See* NSP-2033. This well will be drilled from a surface location 2315 feet from the South line and 2357 feet from the West line (Unit K) of Section 13. The upper most perforation will be located 2590 feet from North line and 1939 feet from the West line (Unit F) of Section 13 and the lower most perforation will be 1650 feet from the North line and 1935 feet from the West line of Section 12 (Unit F). Since this acreage is governed by the Division's statewide rules which provides for wells to be located no closer than 330 feet to the outer boundary of the spacing unit, the completed interval for this well will be unorthodox because it is closer than 330 feet to the southern boundary of the project area. Approval of the unorthodox completed interval will allow for efficient spacing of horizontal wells and thereby prevent waste.

As support for this application, EOG provides the following additional information and exhibits:

Exhibit A is the Well Location and Acreage Dedication Plat (Form C-102), which shows the proposed non-standard location of the Lucky 13 Fed Com No. 4H Well.



Exhibit B is a land plat for Sections 12 and 13 and the surrounding sections that shows the Lucky 13 Fed Com No. 4H Well in relation to the adjoining units and existing wells.

Exhibit C is a list of the parties affected by EOG's request for an unorthodox location. Each of these parties has been provided a copy of this application and all attachments by certified mail, and has been advised that if they have an objection it must be filed in writing with the division within 20 days from the date the division receives this application. In addition, a courtesy copy of this application has been provided to the Bureau of Land Management-Carlsbad.

Your attention to this application is appreciated.

Sincerely,

Jordan L. Kessler

ATTORNEY FOR EOG RESOURCES, INC.

cc: Bureau of Land Management 620 E. Green Street Carlsbad, NM 88220 District I
1625 N. French Dr., Hobbs, NM 88240
Phone: (575) 393-6161 Fax: (575) 393-0720
District II
811 S. First St., Artesia, NM 88210
Phone: (575) 748-1283 Fax: (575) 743-9720
District III
1000 Rio Brazos Road, Aztec, NM 87410
Phone: (505) 334-6178 Fax: (505) 334-6170
District IV
1220 S. St. Francis Dr., Sante Fe, NM 87505
Phone: (505) 476-3460 Fax: (505) 476-3462

State of New Mexico
Energy, Minerals & Natural Resources
Department
OIL CONSERVATION DIVISION
1220 South St. Francis Dr.
Sante Fe, NM 87505

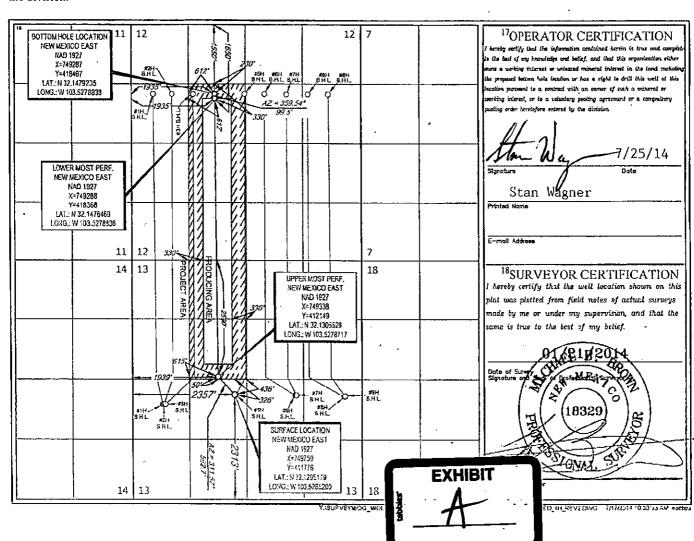
FORM C-102 Revised August 1, 2011 Submit one copy to appropriate District Office

AMENDED REPORT

WELL LOCATION AND ACREAGE DEDICATION PLAT

¹ API Number			_	² Pool Code		³ Pool Name				
36	0-025-	- 4260°	7	97900		RED HILLS;	UPPER B	ONE SPRING	SHALE	
Property Code					³ Property Na	operty Name			Well Number	
				LUCKY 13 FED COM					#4H	
70GRID N	Ψo.	BOperator Name						·····	y Elevation	
7377		EOG RESOURCES, INC.							3353'	
					¹⁰ Surface Loc	cation				
UL or lot no.	Section	Township	Range	Lot Ida	Feet from the	North/South line	Feet from the	e East/West line	County	
K	13	25-S	33-E	-	2315	SOUTH	2357'	WEST	LEA	
								·		
UL or lot no.	Section	Township	Range	Lot Ida	Feet from the	North/South line	Feet from the	e East/West line	Connly	
F	12	_25−S	33-E	-	1550'	NORTH	1935'	WEST	LEA	
12 Dedicated Acres	13 Joint or 1	infill 14 Cor	nsolidation Code	e ¹⁵ Order	No.				L-	
200.00										

No allowable will be assigned to this completion until all interests have been consolidated or a non-standard unit has been approved by the division.



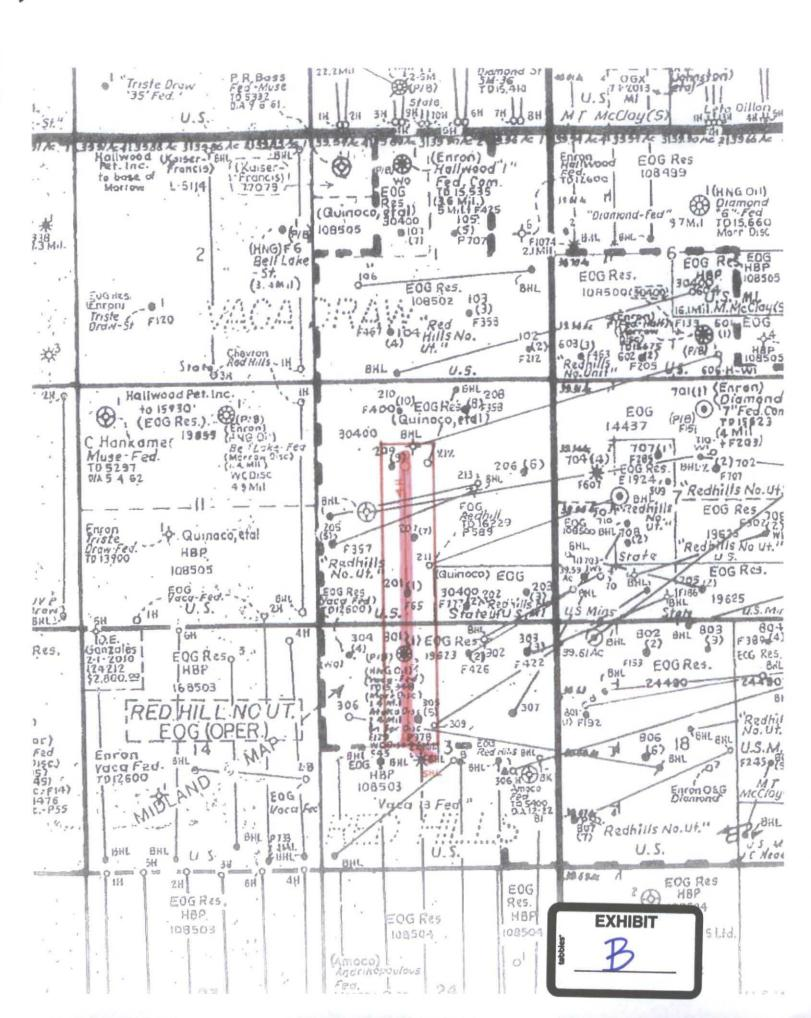


Exhibit C

Yates Petroleum Corporation ATTN: Land Manager 105 S. Fourth Street Artesia, NM 88210



Jordan L. Kessier Associate Phone (505) 988-4421 Fax (505) 983-6043 jlkessler@hollandhart.com

July 16, 2015

VIA CERTIFIED MAIL RETURN RECEIPT REQUESTED

TO AFFECTED PARTIES

Re: Application of EOG Resources, Inc. for administrative approval of an unorthodox well location for its Lucky 13 Fed Com No. 4H Well in the E/2 NW/4 of Section 13 and the E/2 SW/4 and SE/4 NW/4 of Section 12, Township 25 South, Range 33 East, N.M.P.M., Lea County, New Mexico.

Ladies and Gentlemen:

Enclosed is a copy of the above-referenced application which was filed with the New Mexico Oil Conservation Division on this date. Any objection to this application must be filed in writing within twenty days from this date with the applicant and the New Mexico Oil Conservation Division, 1220 South St. Francis Drive, Santa Fe, New Mexico, 87505. If no objection is received within this twenty-day period, this application may be approved administratively by the Division.

If you have any questions about this application, please contact the following:

Dan McCright
EOG Resources, Inc.
(432) 686-3741
Dan McCright@eogresources.com

Sincerely,

Jordan L. Kessler

ATTORNEY FOR EOG RESOURCES, INC.

