

NEW MEXICO ENERGY, MINERALS and NATURAL RESOURCES DEPARTMENT

BILL RICHARDSON
Governor
Joanna Prukop

Cabinet Secretary

Mark E. Fesmire, P.E.
Director
Oil Conservation Division

NOTE TO FILE: __*PMESO- 53/333843*

FROM:

Michael E. Stogner, Engineer

DATE:

November 3, 2005

SUBJECT:

EOG Resources, Inc.'s ("EOG") proposed Nile "22" State Com. Well No. 2 and Jordan "22" Fee Com. Well No. 1 to be drilled as horizontal infill wells within existing 320-acre project areas in Section 22, Township 17 South, Range 24 East, NMPM, Collins Ranch-Wolfcamp Gas Pool (75010), Eddy County, New Mexico.

Mr. William F. Carr, Legal Counsel for EOG, and I met this afternoon in the Division's record room at about 3:30 p.m. to discuss Division Rules 104.C (2) and 111 and how they apply to EOG's existing and proposed Wolfcamp development within Section 22. The similarities of EOG's intentions in Section 22 with their previous application and the provisions of Division Administrative Order SD-05-02 dated August 24, 2005, were also discussed.

From this discussion, I informed Mr. Carr that I could work with the information that he had provided me at our meeting and the Division's records to approval EOG's requests.

DISTRICT I 1625 N. French Dr., Hobbs, NM 88240 State of New Mexico

Form C-102 Revised August 15, 2000

DISTRICT II
1301 W. Grand Avenue, Artesia, NM 88210

Energy, Minerals, and Natural Resources Department

Submit to Appropriate District Office

OIL CONSERVATION DIVISION
1220 South St. Francis Dr.

State Lease - 4 copies
Fee Lease - 3 copies

1000 Rio Brazos Rd., Aztec, NM 87410

Santa Fe, New Mexico 87505

AMENDED REPORT

DISTRICT IV 1220 S. St. Francis Dr., Santa Fe, NM 87505

WELL LOCATION AND ACREAGE DEDICATION PLAT

API Number

Property Code

Property Name
NILE STATE "22" COM

Operator Name
Poperator Name
Poperat

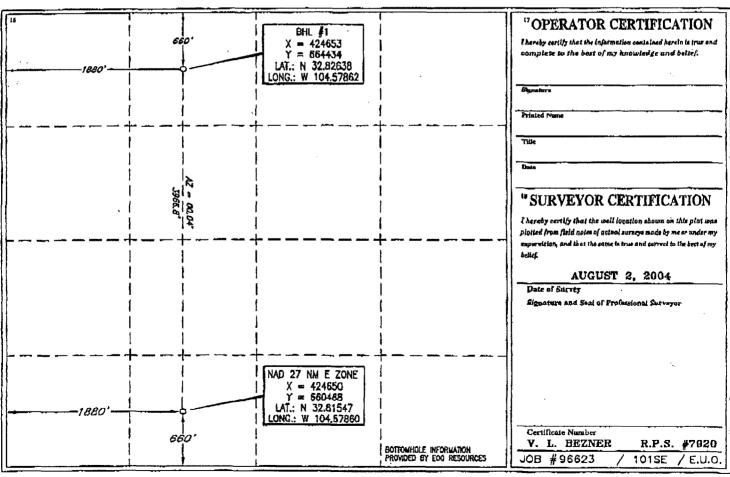
¹⁰ Surface Location

UL or lot po. S	Section	Township	Range	Lot Ida	Feet from the	Nerth/South line	Feet from the	Rost/West line	County
N .	. 22	17 SOUTH	24 EAST, N.M.P.M.		660'	SOUTH	1880'	WEST	EDDY

Bottom Hole Location If Different From Surface

ſ	UL or lat no.	Section	Township	Ronge	Lot Ich	Feet from the	North/South line	Feet from the	East/West line	County
1	C	22	17 SOUTH	24 EAST, N.M.P.M.		860'	NORTH	1880'	west	EDDY
ŀ	Dedicated Acres	13 Jo	int or Infil	12 Consolidation Code	11 Order N	0,				
1		ļ								

NO ALLOWABLE WELL BE ASSIGNED TO THIS COMPLETION UNTIL ALL INTERESTS HAVE BEEN CONSOLIDATED OR A NON-STANDARD UNIT HAS BEEN APPROVED BY THE DIVISION



Date: 10/21/2005

Form C-101

Permit 17260

District II 1301 W. Grand Ave., Artesia, NM 88210 Phone: (505) 748-1283 Fax: (505) 748-9720

State of New Mexico Energy, Minerals and Natural Resources

Oil Conservation Division 1220 S. St Francis Dr.

Santa Fe, NM 87505 APPLICATION FOR PERMIT TO DRILL, RE-ENTER, DEEPEN, PLUGBACK, OR ADD A ZONE 1. Operator Name and Address 2. OGRID Number EOG RESOURCES INC 7377 PO Box 2267 3. API Number Midland, TX 79702 4. Property Code 5. Property Name 6. Well No. 34244 NILE 22 STATE COM 002H 7. Surface Location UL - Lot Section Township Range Lot Idn Feet From N/S Line Feet From E/W Line County 22 17**S** 24E M 960 S 760 w **EDDY** M 8. Pool Information COLLINS RANCH, WOLFCAMP (GAS) 75010 Additional Well Information 11. Cable/Rotary 9. Work Type 10. Well Type 12. Lease Type 13. Ground Level Elevation New Well GAS State 3765 14. Multiple 15, Proposed Depth 16. Formation 17. Contractor 18. Spud Date 5400 Wolfcamp 11/15/2005 Depth to Ground water Distance from nearest fresh water well Distance to nearest surface water 100 > 1000 300 Clay Pit Volume: 7000 bbls Drilling Method: Liner: Synthetic 🔀 12 mils thick Fresh Water Diesel/Oil-based Gas/Air Closed Loop System 19. Proposed Casing and Cement Program Hole Size Casing Type Casing Weight/ft Setting Depth Sacks of Cement **Estimated TOC** Type Surf 12.25 8.625 32 900 325 7.875 4.5 11.6 8455 900 Prod Casing/Cement Program: Additional Comments Proposed Blowout Prevention Program Working Pressure Test Pressure Type Manufacturer 3000 DoubleRam 3000 I hereby certify that the information given above is true and complete to the best of my knowledge and belief. I further certify that the drilling pit will be constructed according to NMOCD guidelines. A general permit ..., or an OIL CONSERVATION DIVISION (attached) alternative OCD-approved plan 🗔 Approved By: Printed Name: Electronically filed by Mike Francis Title: Title: ROW Agent Approved Date: Expiration Date: Email Address: mike_francis@eogresources.com

Conditions of Approval Attached

Phone: 4326863714

District I

1625 N. French Dr., Hobbs, NM 88240

<u>District II</u>

1301 W. Grand Ave., Artesia, NM 88210

District III

1000 Rio Brazos Rd., Aztec, NM 87410

District IV

1220 S. St Francis Dr., Santa Fe, NM 87505

State of New Mexico

Form C-102 Permit 17260

Energy, Minerals and Natural Resources

Oil Conservation Division 1220 S. St Francis Dr.

Santa Fe, NM 87505

WELL LOCATION AND ACREAGE DEDICATION PLAT

1. API Number	2. Pool Code 75010	COLLINS R	3. Pool Name ANCH; WOLFCAMP (GAS)
4. Property Code	5. Propert	•	6. Well No.
34244	NILE 22 ST		002H
7. OGRID No.	8. Operato		9. Elevation
7377	EOG RESOL		3765


10. Surface Location

1	UL - Lot	Section	Township	Range	Lot Idn	Feet From	N/S Line	Peet From	E/W Line	County
	М	22	178	24E	М	960	S	7 60	W	EDDY

11. Bottom Hole Location If Different From Surface

UL - Lot D	Section 22	Township 17S	Range 24E	Lot Idn	Feet From 660	N/S Lit N	ree Feet From 760	E/W Line W	County EDDY
1	cated Acres 0.00	13. 3	loint or Infill	1	4. Consolidation (Code		15. Order No.	

NO ALLOWABLE WILL BE ASSIGNED TO THIS COMPLETION UNTIL ALL INTERESTS HAVE BEEN CONSOLIDATED OR A NON-STANDARD UNIT HAS BEEN APPROVED BY THE DIVISION



OPERATOR CERTIFICATION

I hereby certify that the information contained herein is true and complete to the best of my knowledge and belief.

E-Signed By: Mike Francis

Title: ROW Agent Date: 10/21/2005

SURVEYOR CERTIFICATION

I hereby certify that the well location shown on this plat was plotted from field notes of actual surveys made by me or under my supervision, and that the same is true and correct to the best of my belief.

Surveyed By: V.L. Bezner Date of Survey: 9/30/2005 Certificate Number: 7920

Permit Conditions of Approval

Operator: EOG RESOURCES INC, 7377 Well: NILE 22 STATE COM #002H

API:

OCD Reviewer	Condition
BArrant	Will require a directional survey with the C-104
BArrant	Pit construction and closure must satisfy all requirements of your approved plan, O.C.D. Rule 19.15.2.50, and the Pit and Selow-Grade Tank Guidelines
BArrant	Will require administrative order for non-standard spacing unit

LAND DEPT

PAGE 11/13 Page 4 of 4

Permit Comments

Operator: EOG RESOURCES INC, 7377
Well: NILE 22 STATE COM #002H

API:

11/02/2005 09:56

C101All

Created By	Comment	Comment Date
MFRANCIS	Plat, Detailed Casing, Mud, Cement and Drilling Plan along with H2S Letter being mailed	10/19/2005
BArrant	AS NOTED IN SAME PROATION UNIT, ANOTHER WELL IS PROJECTED TO PRODUCE FROM SAME FORMATION. AN ADMISTRATIVE ORDER IS REQUIRED FOR APPROVAL IN PART OF APD.	10/24/2005

DISTRICT I 1625 N. French Dr., Hobbs, NM 68240

State of New Mexico

Form C-102 Revised August 15, 2000

Energy, Minerals, and Natural Resources Department

Submit to Appropriate District Office

DISTRICT II 1301 W. Grand Avenue, Artesia, NM 88210 State Lease - 4 copies

<u>DIST</u>RICT III

1220 South St. Francis Dr.

Fee Lease - 3 copies

1000 Rio Brazos Rd., Aztec, NM 87410

Santa Fe, New Mexico 87505

AMENDED REPORT

1220 S. St. Francis Dr., Santa Fe, NM 87505

WELL LOCATION AND ACREAGE DEDICATION PLAT

OIL CONSERVATION DIVISION

API Number	Pool Code	² Pool Naum
Property Code	Property Name NILE STATE "22	2" COM 2H
OGRID No.	EOG RESOURCE	S, INC. 'Elevation 3765'

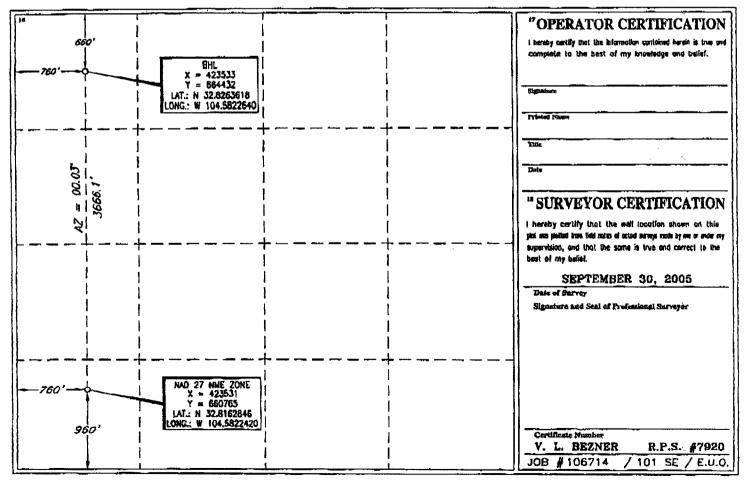
Surface Location

ſ	UL or let no.	Section	Township	Range	Lot idn	Feet from the	North/South line	Feet from the	East/West line	County
	M	52	17 SOUTH	24 EAST, N.M.P.M.		860,	SOUTH	760'	West	EDDY

Bottom Hole Location If Different From Surface

UL or lat go.	Section 22	Township 17 SOUTH	Range 24 EAST, N.M.P.M.	l	Feet from the 660'	North/South line NORTH	Feet from the 760'	Rast/West line WEST	County EDDY
12 Declicated Acre	12 Jo	rint or Infil	14 Consulidation Code	13 Order N	0.				

NO ALLOWABLE WELL BE ASSIGNED TO THIS COMPLETION UNTIL ALL INTERESTS HAVE BEEN CONSOLIDATED OR A NON-STANDARD UNIT HAS BEEN APPROVED BY THE DIVISION



Standard 640-acre Series

Pool Collins Ranch - Wolfcomp 695 County Eddy 24 E 175 Range NMPM 10 ----11--17 --16 14 -18 - 21-- 20 -- 23--19 -- 24 --30 -29-28 -26 -- 25 -- 32 -- 36 -Desc. N/2 sec 35 (R-6724, 7-16-81) EXT: E/2 sec 34 (R-8827, 12-22-88) EXT: W/2 Sec 34 (R-8969, 8-1-89) EXT: N/2 SEC 33 (R-9096, 1-1-90) Ext: 4/2 Sec. 22, 4/2 Sec. 27 (R-12357,5-25-05)

CMD : OG5SECT

, ONGARD INQUIRE LAND BY SECTION

11/04/05 13:11:49 OGOMES -TQNK PAGE NO: 1

Sec : 22 Twp : 17S Rng : 24E Section Type : NORMAL

		で、これには、 こののできた はずりのを表明のは、「これのは、これでは、これのできた。」	
Fee owned C A	Fee owned C	V07123 0000 CAPSTONE OIL & GA C 08/01/09 A	V07123 0000 CAPSTONE OIL & GA C 08/01/09
P 40.00	0 40.00	N 40.00 CS	м 40.00 CS
I	J	K	L
40.00	40.00	40.00	40.00
CS	CS	CS	CS
V07123 0000	V07123 0000	V07123 0000	V07123 0000
CAPSTONE OIL & GA	CAPSTONE OIL & GA	CAPSTONE OIL & GA	CAPSTONE OIL & GA
C 08/01/09	C 08/01/09	C 08/01/09	C 08/01/09
Federal owned	Federal owned C	Federal owned	Federal owned
C		C	C
H	G	F	40 E
40.00	40.00	40.00	
Federal owned	Federal owned	Federal owned	Federal owned
C	C	C	
A	B	C	40.00
40.00	40.00	40.00	