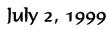
NSL 7/26/99



New Mexico Energy, Minerals & Natural Resources Department Oil ConservationDivision 2040 South Pacheco Santa Fe, New Mexico 87505

energy corporation

Attn: Mike Stogner

RE: Application for Administrative Approval of Unorthodox Location / Red Federal #4 *B*-015-30193 2310' FSL and 1575' FEL Section 17-17S-30E Eddy County, New Mexico

Dear Mr. Stogner:

Marbob Energy Corporation hereby makes Application pursuant to Oil Conservation Division Rule 104.F for Administrative approval to drill the above referenced Red Federal No. 4. Marbob Energy proposes to drill the Red Federal No. 4 to an approximate depth of 4800'. If successful, the proposed well would be completed in the Loco Hills Paddock Pool.

The orthodox location of 2310' FSL and 1650' FEL placed the well pad directly over a PNM Gas Services pipeline. A move to the west would have placed the well pad between the before mentioned PNM pipeline and a GPM natural gas pipeline. Marbob Energy preferred to move, to the east, the minimum distance needed to safely construct and drill the Red Federal No. 4. This move resulted in the unorthodox location of 2310' FSL and 1575' FEL. Therefore, requiring this Application for Administrative Approval of Unorthodox Location.

Attached to this application, please find a Form C-102 showing the footage and the proration unit of the proposed well. Also, attached are plats showing the offset interest owners of the producing interval (Exhibit A) and the layout of the proposed location (Exhibit B).

We affirm that notice has been sent to the offset operators or lease owners. A list of which is enclosed for your review. Marbob Energy Corporation respectfully requests you consider approval of this unorthodox location. Please do not hesitate to contact us should you have any questions or require additional information.

Thank you for your consideration.

Sincerely,

Dean Chumbley Land Department

DC/mm Enclosures

## List of Offset Operators and Interest Owners

Mack Energy Corporation Post Office Box 276 Artesia, New Mexico 88211

Southwest Royalties, Inc. 407 North Big Springs, Suite 300 Midland, Texas 79701

Texaco Exploration & Production, Inc. Post Office Box 3109 Midland, Texas 79702-3109 Arco Permian Post Office Box 1610 Midland, Texas 79702

GPII Energy, Inc. Post Office Box 50682 Midland, Texas 79710

Phillips Petroleum Co. 4001 Penbrook Odessa, Texas 79762

DISTRICT I P.Q. Box 1980, Hobbs, NM 88241-1980

DISTRICT II P.O. Drawer DD, Artenia, NM 88211-0719

DISTRICT III 1000 Rio Brazos Rd., Aztec, NM 87410

DISTRICT IV P.O. Box 2088, Santa Fe, NM 87504-2088

# WELL LOCATION AND ACREAGE DEDICATION PLAT

Pool Name **API** Number Pool Code 96718 LOCO HILLS PADDOCK **Property** Code Property Name Well Number **RED FEDERAL** 23064 4 Operator Name Elevation OGRID No. 14049 MARBOB ENERGY CORPORATION 3672 Surface Location North/South line Lot Idn Feet from the Feet from the East/West line UL or lot No. Section Township Range County 17 S 2310 SOUTH 1575 J 17 30 E EAST EDDY Bottom Hole Location If Different From Surface Lot Idn Feet from the North/South line UL or lot No. Section Township Range Feet from the East/West line County Joint or Infill **Consolidation** Code Dedicated Acres Order No. 40 NO ALLOWABLE WILL BE ASSIGNED TO THIS COMPLETION UNTIL ALL INTERESTS HAVE BEEN CONSOLIDATED OR A NON-STANDARD UNIT HAS BEEN APPROVED BY THE DIVISION **OPERATOR CERTIFICATION** I hereby certify the the information ed herein is true and complete to the And the best of my knowledge and belief. lnun Signature ROBIN COCKRUM Printed Name PRODUCTION ANALYST Title 4/30/99 Date SURVEYOR CERTIFICATION 3670.2' 3671.8' I hereby certify that the well location shown on this plat was plotted from field notes of -1575' н actual surveys made by ms or under my supervison and that the same is true and 3672.1' 3678.2 correct to the best of my belief. Date Surveyed 19, 1999 JLP Signatora DSeal 540 ò WA METIC 531 IGC, av.O. (Num 3239 Think PROFES 12641

#### Form C-102 Revised February 10, 1994 Submit to Appropriate District Office State Lease - 4 Copies

Fee Lease - 3 Copies

## OIL CONSERVATION DIVISION

P.O. Box 2088 Santa Fe, New Mexico 87504-2088

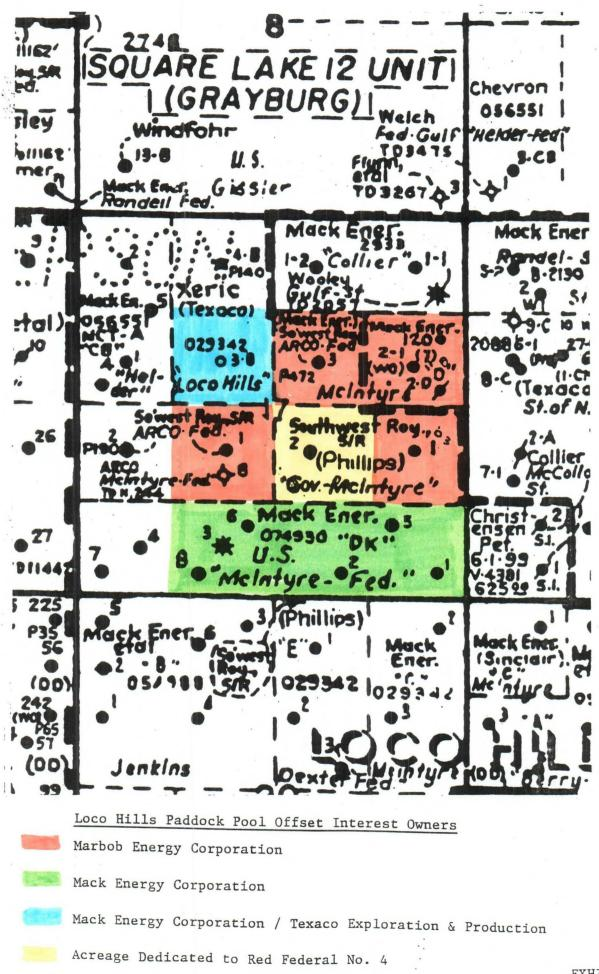
□ AMENDED REPORT

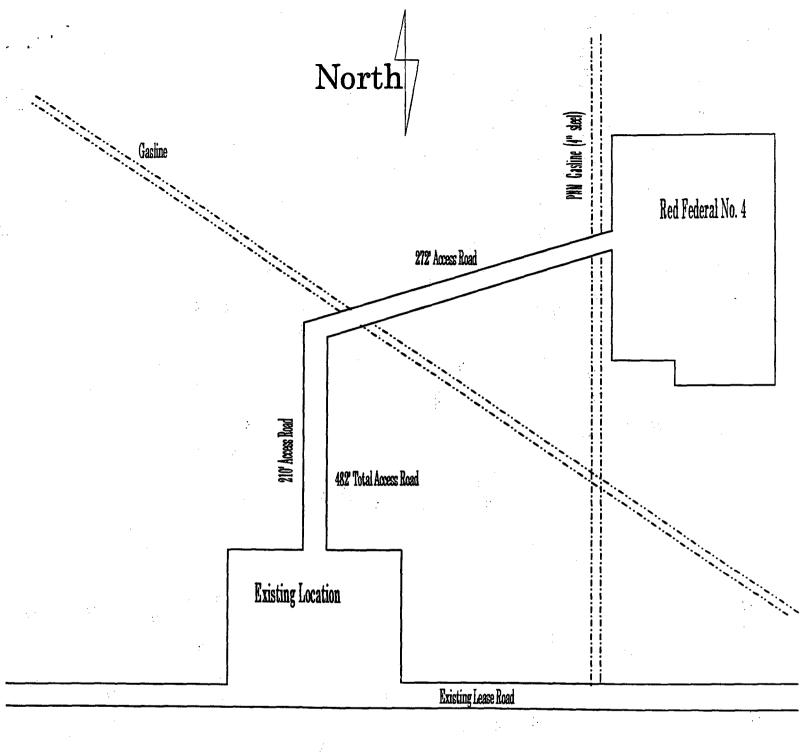
12185

## State of New Mexico

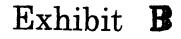
• • • • •

ergy, Minerals and Natural Resources Department





RED FEDERAL No. 4 2310' FSL & 1575' FEL Section 17; T17S - R30E Eddy County, New Mexico



POOL LOCO Hills - Paddock county Eddy South Range 30 East NMPM TOWNSHIP I 6 10 11 12 8 14 13 16 15 18 \* à. 19-23-24-· 26 · 29 28· 27 -25 30 31-32 33. 34 -35 36 -Description: NW/ Sec. 20 (R-10822 6-17-97) Ext: NE/ Ser20, NW/Sec. 21 (R-10951,2-4-98) Ext: <sup>S/2</sup> Sec. 17, <sup>SE/4</sup> Sec. 20, <sup>NEA</sup>Sec. 21(R-11003, 7-24-98) Ext: <sup>SU/4</sup> Sec. 20(R-11067, 10-20-98) EXt: <sup>N/2</sup> Sec. 72 (R-11097, 12-10-98) Ext: <sup>NE/4</sup> Sec. 17, <sup>SE/4</sup> Sec. 22 (R-11120, 1-21-99) Ext; <sup>SE/4</sup> Sec. 21(R-11220, 7-1) Ext: 55/4 Sec. 21 (A-11220,7-12-99)

(