NEW MEXICO OIL CONSERVATION DIVISION

- Engineering Bureau -1220 South St. Francis Drive, Santa Fe, NM 87505



·	AD	MINISTRA	ATIVE A	PPLICA	TION	CHECK	LIST	·_ · · · · · · · · · · · · · · · · · ·	
THIS CHECK	LIST IS MANDA	TORY FOR ALL ADM	MINISTRATIVE A	APPLICATIONS F	OR EXCEPT	TONS TO DIVIS	ION RULES AN	ID REGUL	ATIONS
Application Ac	cronvms:	***************************************							
[DH	ion-Standar IC-Downhol IPC-Pool C IWF	d Location] [N3 e Commingling] ommingling] X-Waterflood Ex [SWD-Salt Wat i Enhanced Oil	[CTB-Lea [OLS - Off-Lea (pansion] ter Disposal]	ise Comming easé Storage [PMX-Pressi [IPI-Inject	iling] [l] [OLN ire Maint ion Press	PLC-Pool/Le I-Off-Lease i enance Exp sure increas	ase Commi Measureme ansion] :e]	ngling] nt]	
T13: 975/7377	OF A DDT I	CATION Cha	als Those W/	hiak Amaler fa	f A 1.				
[1] TYPE	[A] Lo	CATION - Che cation - Spacing NSL N	g Unit - Simu	iltaneous Dec					
		e Only for [B] or ommingling - Sto DHC	orage - Meas	urement		ols 🗌 o	LM		
	[C] Inj	ection - Disposa					PPR		
	[D] Ot	her: Specify							
[2] NOTIF	FICATION [A]	REQUIRED T Working, Roy					t Apply		\$ 1000 P 1000 P
	[B]	Offset Operato	ors, Leasehol	lders or Surfa	ce Owner	•			
	[C]	Application is	One Which	Requires Pub	lished Le	gal Notice	•		
digital server elli. Li server elli server	[D]	Notification as U.S. Bureau of Land N	nd/or Concur Management - Com	rent Approva	al by BLN Lands, State L	f or SLO and Office			·
to the state of the	[E]	For all of the a	bove, Proof	of Notification	on or Pub	lication is At	tached, and	or,	
a et e	[F]	Waivers are A	ttached		.u			•	
		ATE AND COI N INDICATEI			ON REQ		PROCES	S THE	ГҮРЕ
approval is accu	rate and co the required	I: I hereby certimplete to the beat information an ment must be com	est of my kno d notification	wledge. I als ns are submit	so underst ted to the	tand that no Division.	action will		
Deina and The Dr		<u> </u>							
Print or Type Nam	ie	Signature		÷1.	Title			Dat	e

e-mail Address



2005 NOV 17 Alsen1F4Deral Express

November 16, 2005

Mr. Michael Stogner New Mexico Oil Conservation Division 1220 South St. Francis Drive Santa Fe, New Mexico 87504

Re:

Sunray A #2B

1915' FSL, 470' FEL, Section 10, T-30-N, R-10-W, Rio Arriba County

30-045-33126

Dear Mr. Stogner:

Burlington Resources proposes to drill the above referenced well location as a commingled well in the Mesaverde and Dakota formations and is applying for administrative approval of an unorthodox gas well location for the Blanco Mesaverde and the Basin Dakota formations. This well is located within a standard E/2 proration unit. The primary reason for the non-standard staking of this proposed well is the number of natural drainage-ways, which if disturbed, may result in substantial erosion. This topography has severely limited the choices within the prescribed window. The presence of existing producing wells of the Blanco Mesaverde formation, namely the Sunray A #2A in the SE/4 and both the Sunray A #2 and Sunray A #2R in the NE/4, further restrict the placement of the aforementioned project.

The subject well has therefore been staked 1915 feet FSL and 470 feet FEL due to extreme topographic relief within the legal spacing window for the Mesaverde and the Dakota formations, as shown on the attached aerial photography and topography map.

The following attachments are for your review:

ambrod

- ➤ Approved application for Permit to Drill and C-102 at referenced location
- > Offset operators plat
- > Topographic Map
- > Aerial Photography Map

Copies of this application are being submitted to offset operator / working interest owners by certified mail. Please let me know if you have any questions about this application.

Singerely,

Sharon Zubrod

Project Supervisor

UNITED STATES DEPARTMENT OF THE INTERIOR BUREAU OF LAND MANAGEMENT

CH

	APPLICATION FOR PERMIT TO DRILL,	•
1a.	Type of Work DRILL	5. Lease Number NMNM-03202 Unit Reporting Number
1b.	Type of Well GAS	6. If Indian, All. or Tribe
2.	Operator BURLINGTON RESCURCES Oil & Gas Company	7. Unit Agreement Name
3.	Address & Phone No. of Operator PO Box 4289, Farmington, NM 87499 (505) 326-9700	8. Farm or Lease Name Sunray A 9. Well Number #2B
4.	Location of Well Unit I (NESE), 1915' FSL, 470' FEL	10. Field, Pool, Wildcat Blanco Mesaverde/ Basin Dakota
	Latitude 36° 49.4527'N Longitude 107° 51.7867'W	11. Sec., Twn, Rge, Mer. (NMPM) Sec. 10, T30N, R10W API # 30-045- 33/74
14.	Distance in Miles from Nearest Town 11 miles to Aztec, NM	12. County 13. State San Juan NM
15.	Distance from Proposed Location to Nearest Property or	Lease Line
16.	470' Acres in Lease	17. Acres Assigned to Well 313.52 E/2
18.	Distance from Proposed Location to Nearest Well, Drlg, C 1200' - Sunray A #2A	compl, or Applied for on this Lease
19.	Proposed Depth 7883'	20. Rotary or Cable Tools Rotary
21.	Elevations (DF, FT, GR, Etc.) 6668' GL	22. Approx. Date Work will Start
23.	Proposed Casing and Cementing Program See Operations Plan attached	
24.	Authorized by: Sr. Regulatory Specialists	4/12/05 Date-
PERM	MIT NO. APPRI	OVAL DATE
APPR	ROVED BY DIFFIGURE ACTION	DATE 6-18-05

Archaeological Report attached

Threatened and Endangered Species Report attached

NOTE: This format is issued in lieu of U.S. BLM Form 3160-3

Title 18 U.S.C. Section 1001, makes it a crime for any person knowingly and willfully to make to any department or agency of the United States any false, fictitious or fraudulent statements or presentations as to any matter within its jurisdiction.

10bbs, NM 88241-1980

DD. Artesia, NM 88211-0719

State of New Mexico Energy, Minerals & Natural Resources Department

Form C-102 Revised February 21, 1994 Instructions on back

Submit to Appropriate District Office

East/West line

Pool Name

Feet from the

¹⁵ Order No.

OIL CONSERVATION DIVISION PO Box 2088 Santa Fe, NM 87504-2088

State Lease - 4 Copies Fee Lease - 3 Copies

vistrict IV PO Box 2088, Santa Fe, NM 87504-2088

API Number

Section

313.52 acres

UL or lot no.

12 Dedicated Acres

E/2

.ćt III ∮Rjo Brazos Ad., Aztec, NM ∙87410

AMENDED REPORT

County

WELL LOCATION AND ACREAGE DEDICATION PLAT

30-045-		:	72319/71599			Blanco Mesaverde/Basin Dakota						
*Property	Property Code		⁵ Property Name							*Well Number		
7561		SUNRAY A								2B		
'OGRID 14538	No.	*Operator Name BURLINGTON RESOURCES OIL & GAS COMPANY, LP							°Elevation 6668			
					^{lo} Surface	Location		·····		·		
UL or lot no.	Section	Township	Aange	Lot Idn	Feet from the	North/South line	Feet from the	East/West	line	County		
I	10	30N	10W		1915	SOUTH	470	EAST	r	SAN JUAN		
		11 B	ottom	Hole L	ocation I	f Different	From Surf	ace	· · · · · · ·			

North/South line

¹⁴ Consolidation Code

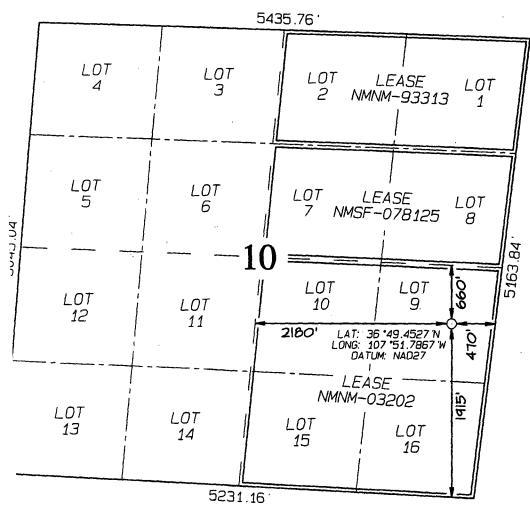
Pool Code

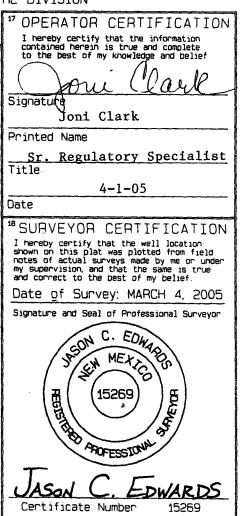
Lot Idn

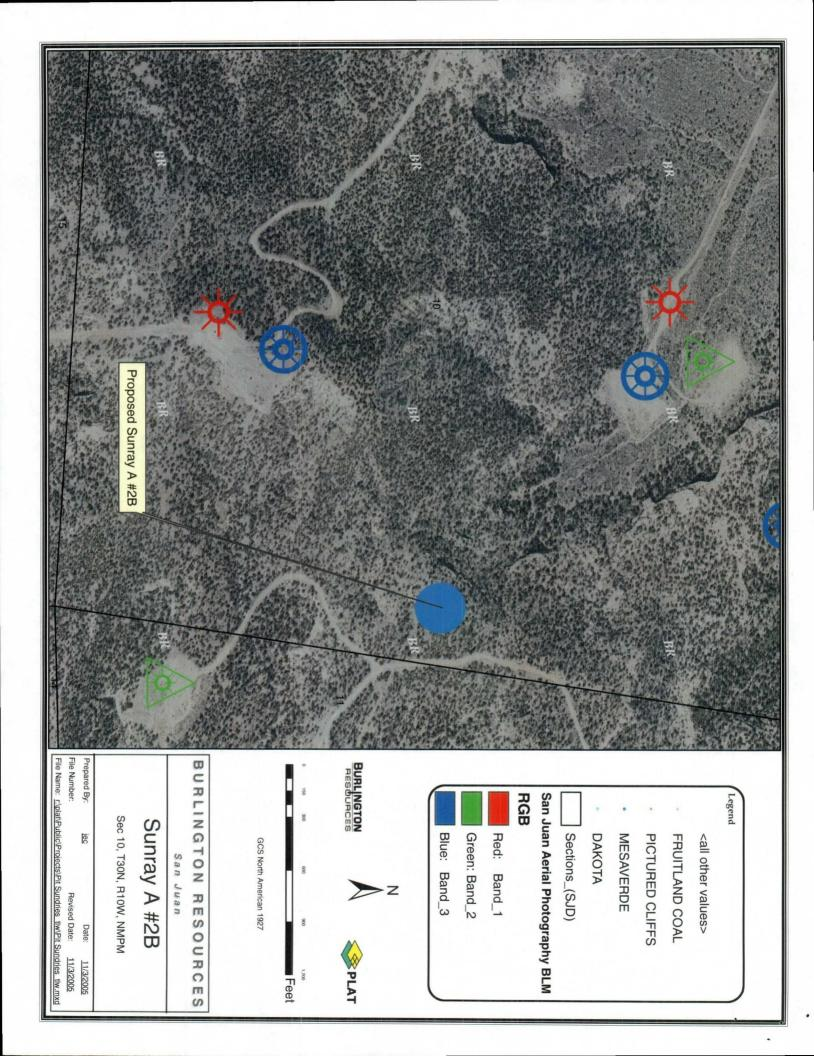
NO ALLOWABLE WILL BE ASSIGNED TO THIS COMPLETION UNTIL ALL INTERESTS HAVE BEEN CONSOLIDATED OR A NON-STANDARD UNIT HAS BEEN APPROVED BY THE DIVISION

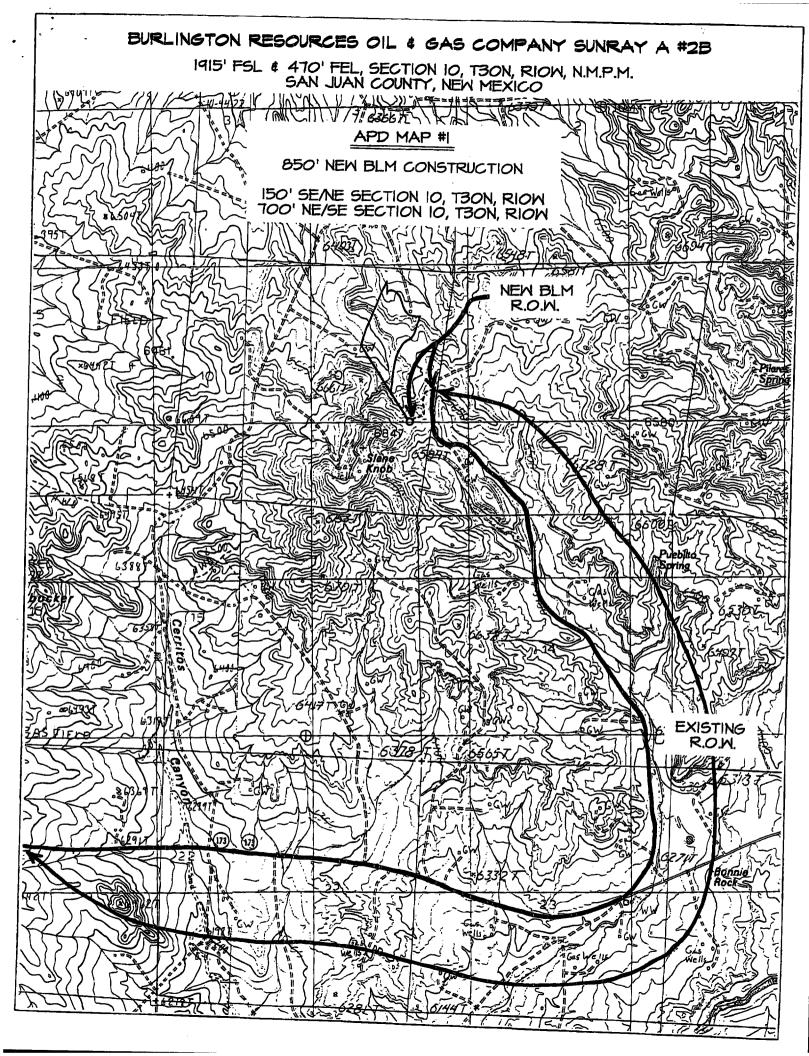
Feet from the

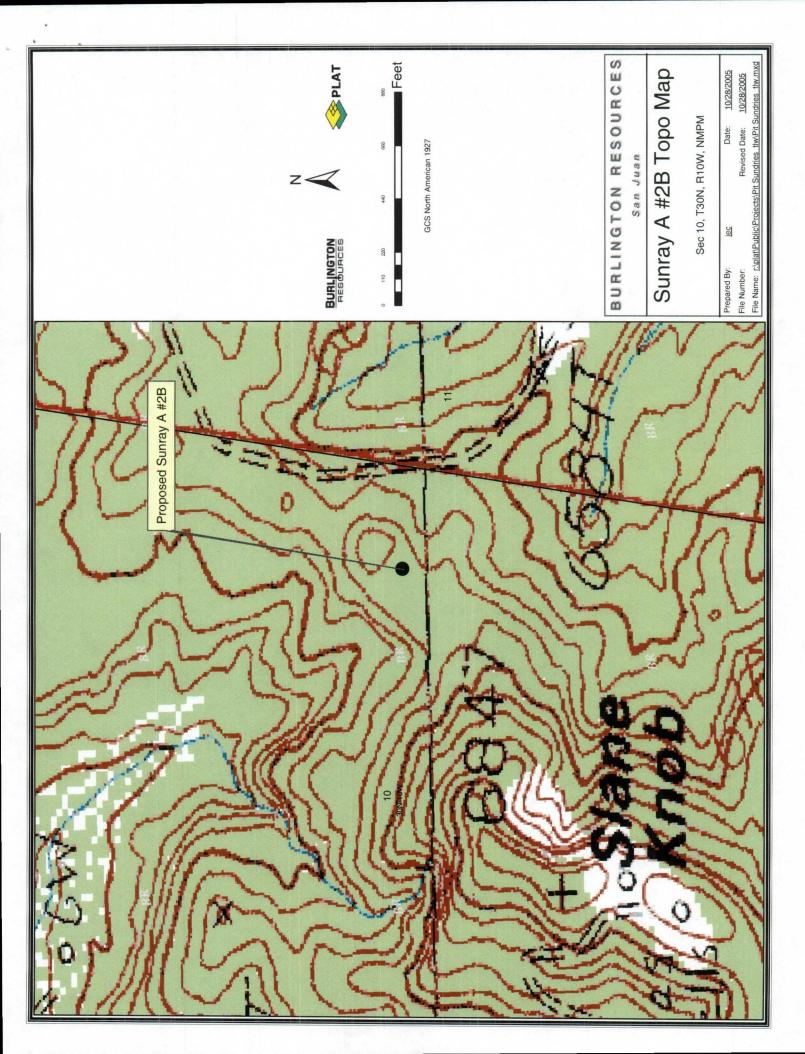
¹³ Joint or Infill

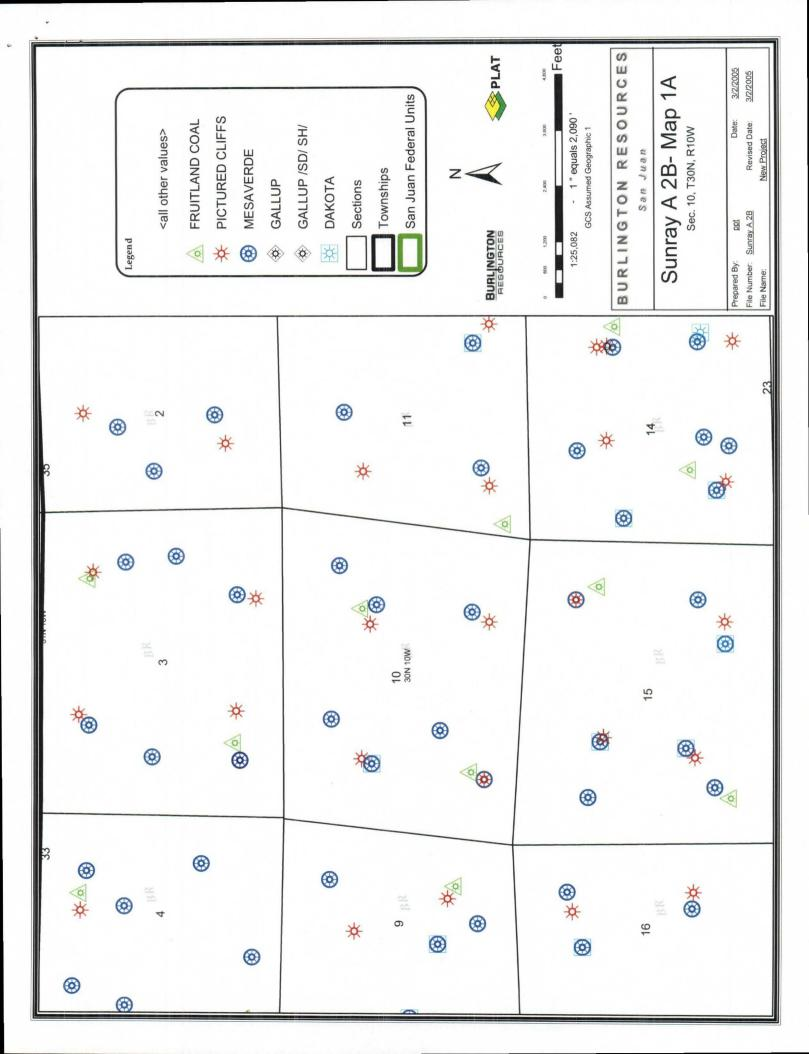


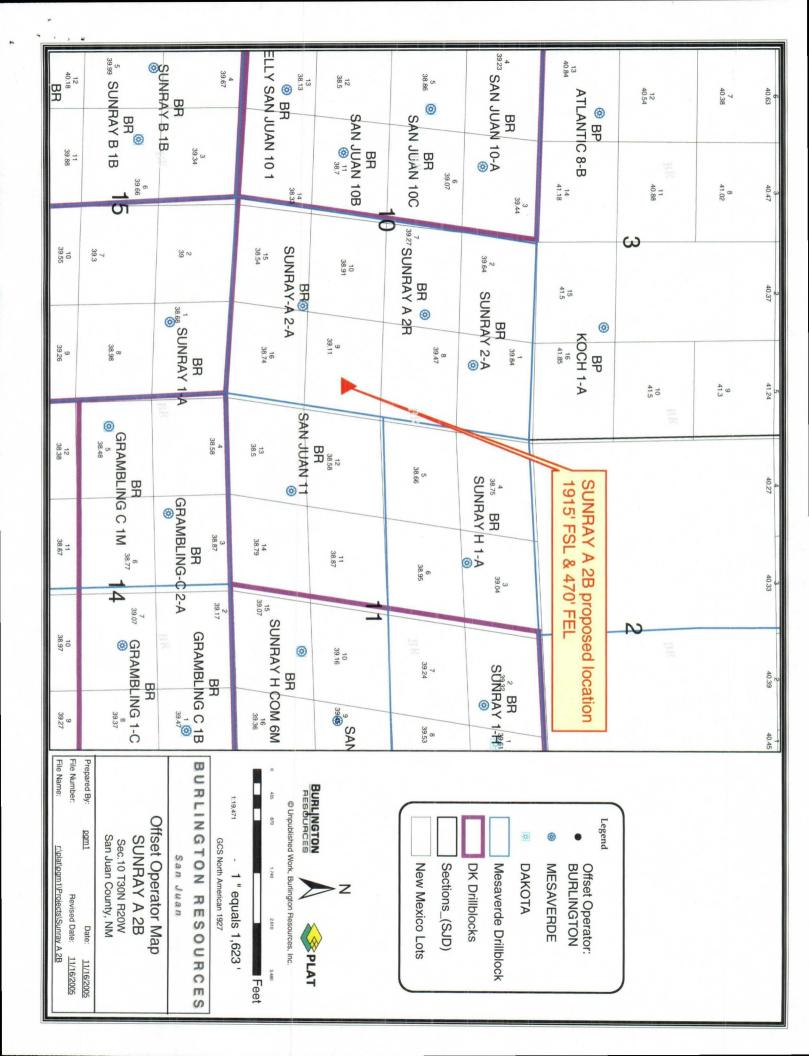












CMD : OG5SECT

ONGARD . INQUIRE LAND BY SECTION

11/17/05 13:11:31 OGOMES -TQ1D PAGE NO: 1

Sec : 10 Twp : 30N Rng : 10W Section Type : NORMAL

13 38.13 Federal	13 38.13			Federal	12 38.50	A A	Federal	38.86		Federal	4 39.23	
	Lowned			lowned			Lowned			l owned		ŀ
•••	Federal owned	14 38.33	А	Federal owned	11 38.70		Federal owned	6 39.07	А	Federal owned	39.44	
	Federal owned	15 38.54		Federal owned	10 9 '	A A A	Federal owned	39.27		Federal owned	39.64	
	Federal owned	16 38.74	А	Federal owned	39.11	22	 Federal owned	8 39.47	А	Federal owned	39.84	