5/18/24L

OLM

PMAM 1613941440

ABOVE THIS LINE FOR DIVISION USE ONLY

NEW MEXICO OIL CONSERVATION DIVISION

- Engineering Bureau -

1220 South St. Francis Drive, Santa Fe, NM 87505



ADMINISTRATIVE APPLICATION CHECKLIST THIS CHECKLIST IS MANDATORY FOR ALL ADMINISTRATIVE APPLICATIONS FOR EXCEPTIONS TO DIVISION RULES AND REGULATIONS WHICH REQUIRE PROCESSING AT THE DIVISION LEVEL IN SANTA FE **Application Acronyms:** [NSL-Non-Standard Location] [NSP-Non-Standard Proration Unit] [SD-Simultaneous Dedication] [DHC-Pownhole Commingling] [CTB-Lease Commingling] [PLC-Pool/Lease Commingling] [PC-Pool Commingling] [OLS - Off-Lease Storage] [OLM-Off-Lease Measurement] [WFX-Waterflood Expansion] [PMX-Pressure Maintenance Expansion] [SWD-Salt Water Disposal] [IPI-Injection Pressure Increase] 224/37 [EOR-Qualified Enhanced Oil Recovery Certification] [PPR-Positive Production Response] [1] TYPE OF APPLICATION - Check Those Which Apply for [A] Location - Spacing Unit - Simultaneous Dedication [A] - ILE DANCER ☐ NSL ☐ NSP ☐ SD 30 Federal Con Check One Only for [B] or [C] #211 (B) Commingling - Storage - Measurement ☐ DHC ☐ CTB ☐ PLC ☐ PC ☐ OLS ☑ OLM 30-015-39473 Injection - Disposal - Pressure Increase - Enhanced Oil Recovery [C] ☐ WFX ☐ PMX ☐ SWD ☐ IPI ☐ EOR ☐ PPR - Forty-niners Ridge Bone Spring, west [D]Other: Specify [2] NOTIFICATION REQUIRED TO: - Check Those Which Apply, or Does Not Apply Working, Royalty or Overriding Royalty Interest Owners 98 96526 [B] Offset Operators, Leaseholders or Surface Owner Application is One Which Requires Published Legal Notice [D] Notification and/or Concurrent Approval by BLM or SLO U.S. Bureau of Land Management - Commissioner of Public Lands, State Land Office [E] For all of the above, Proof of Notification or Publication is Attached, and/or, [F] Waivers are Attached SUBMIT ACCURATE AND COMPLETE INFORMATION REQUIRED TO PROCESS THE TYPE [3] OF APPLICATION INDICATED ABOVE. [4] CERTIFICATION: I hereby certify that the information submitted with this application for administrative approval is accurate and complete to the best of my knowledge. I also understand that no action will be taken on this application until the required information and notifications are submitted to the Division. Note: Statement must be completed by an individual with managerial and/or supervisory capacity. agvery Concho.com

District I
1625 N. French Dr., Hobbs, NM 88240
District II
1301 W. Grand Avenue, Artesia, NM 88210
District III
1000 Rio Brazos Rd., Aztec, NM 87410
District IV

1220 S. St. Francis Dr., Santa Fe, NS) 87505

State of New Mexico Energy, Minerals & Natural Resources Department OIL CONSERVATION DIVISION 1220 South St. Francis Dr. Santa Fe. NM 87505

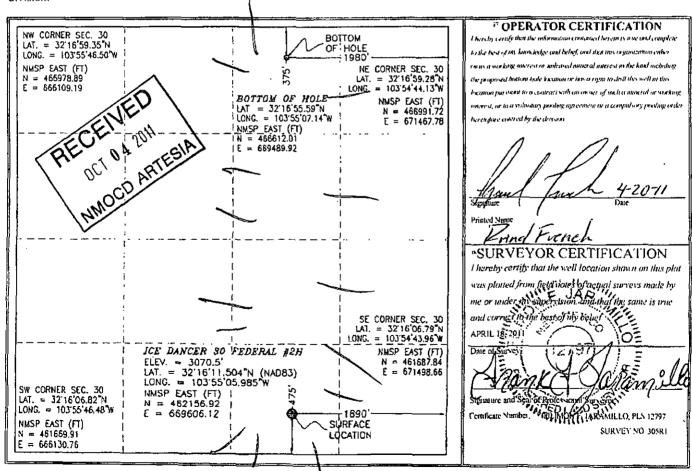
Form C-102
Revised October 15,2009
Submit one copy to appropriate
District Office

☐ AMENDED REPORT

WELL LOCATION AND ACREAGE DEDICATION PLAT

36-015-	API Number	73	94	S26	F	pety Ning	e Ridge	Boge S	deny, West
2002	Lode	· · ·	•	, .	Property				Well Number
<u> </u>			ICE DANCER 30 FEDERAL Com						2H
OGRID	No.				^a Operator	Name			`Elevation
22913	7 /	/		(COG OPERAT	TING, LLC			3070.5
					'' Surface	Location	-		
UL or lot no.	Section	Township	Range	Lot Idn	Feet from the	North/South line	Feet from the	East/West line	County
0	30	23 S	30 E		475	SOUTH	1890	EAST	EDDY
	L	· · · · · · · · · · · · · · · · · · ·	" Bo	ttom Ho	le Location I	f Different Fron	n Surface		
UL or lot no.	Section	Township	Range	Lot Idn	Feet from the	North/South line	Feet from the	East/West line	County
В	30	23 S	30 E		375	NORTH	1980	EAST	EDDY
Dedicated Acres	Joint o	r Infill 11 C	onsolidation	Code "O	rder No.				
140.00	,			ľ					

No allowable will be assigned to this completion until all interests have been consolidated or a non-standard unit has been approved by the division.







May 17, 2016

New Mexico Oil Conservation Division 1220 S St. Francis Drive Santa Fe, NM 87505

Dear Mr. McMillan,

COG Operating LLC respectfully requests approval for Off-Lease Measurement of oil and gas on the following well:

Ice Dancer 30 Federal Com #2H
Eddy County
API# 30-015-39473
SHL 475' FSL & 1980' FEL of Sec 30-T23S- R30E
BHL 342' FNL & 2256' FEL of Sec 30- T23S- R30E
Forty Niner Ridge, BS

The Off-Lease Measurement meter will be located at the Gold Rush 31 Federal #1, 660' FNL & 330' FEL of Sec 31-T23S-R30E. The gas sales meter is located at Sec 23-T23S-R29E. Latitude 32.272885 and Longitude -103.948023.

COG Operating LLC will keep all production separate.

I have attached proof of notice to our working interest owners, a diagram of our battery facility and a map with lease boundaries showing all well and facility locations.

Sincerely,

Amanda Avery

Regulatory Technician

Amanda Avery



May 17, 2016

Dear Interest Owner

This letter will serve as notice, under Rule 19.15.N.1207.A, that COG Operating LLC has requested administrative approval from the Oil and Gas Division in Santa Fe, NM for Off-Lease Measurement of only for the following well:

Ice Dancer 30 Federal Com #2H Eddy County, NM API# 30-015-39473

SHL: 475' FSL & 1980' FEL of Sec 30- T23S R30E BHL: 342' FNL & 2256' FEL of Sec 30- T23S R30E

Forty Niner Ridge: BS

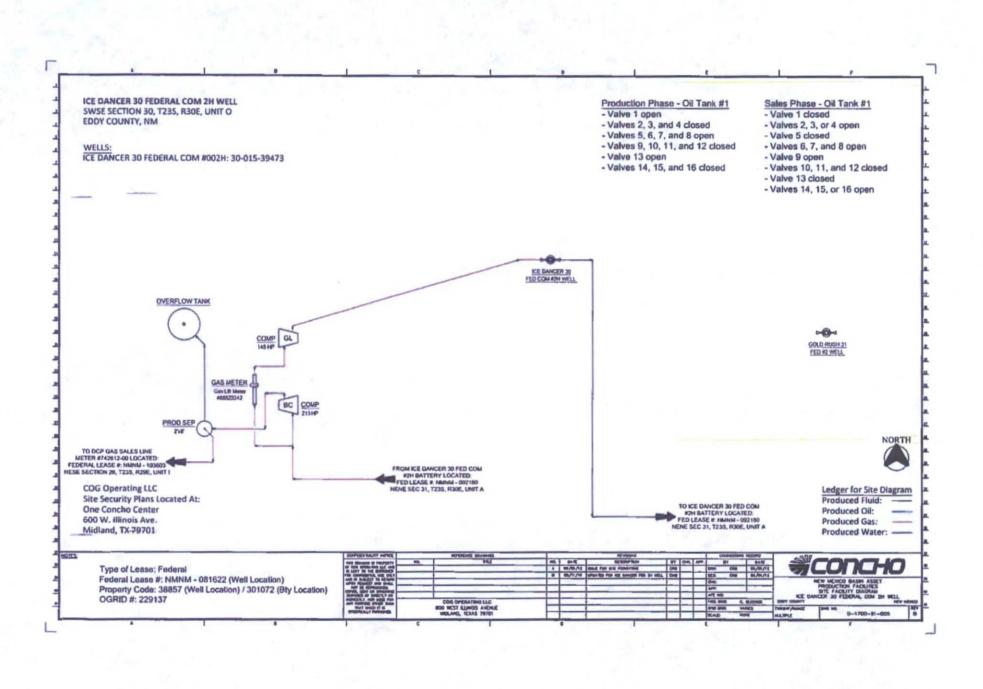
The Off-Lease Measurement facility will be located at the Gold Rush 31 Federal #1. 660 'FNL & 330' FEL of Sec 31-T23S R30E. The gas sales meter is located at SESE Sec 23 T23S R29E. Latitude 32,272885 and Longitude -103.948023.

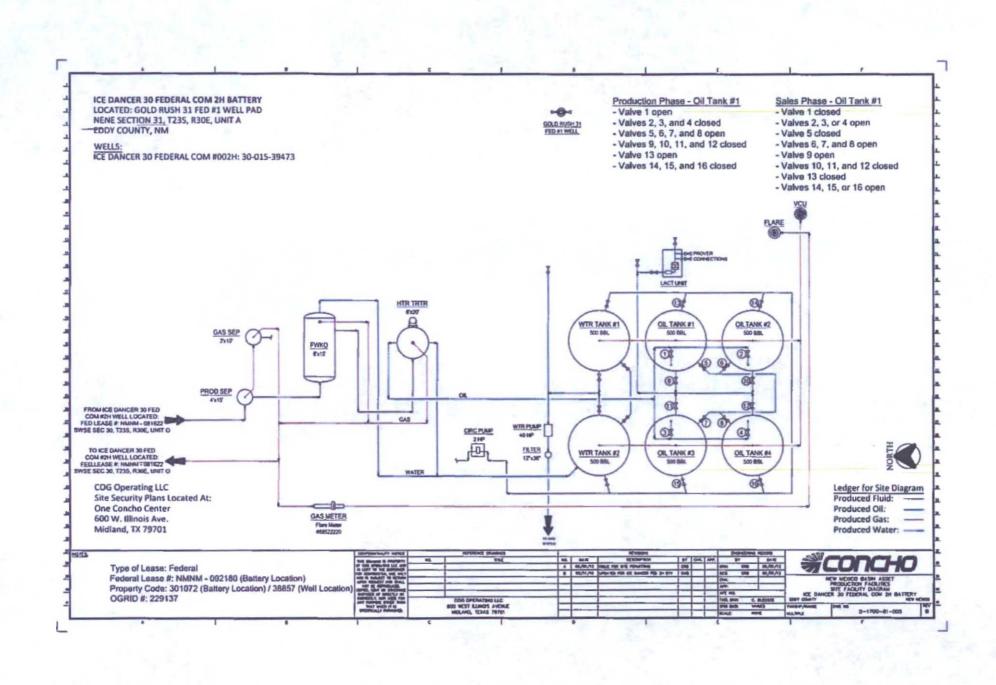
Should you or your company have an objection, it must be filed in writing within twenty (20) days from the date of this notice. The Division Director may approve the Off-Lease Measurement Facility if no objection has been made within the twenty (20) days after the application has been received.

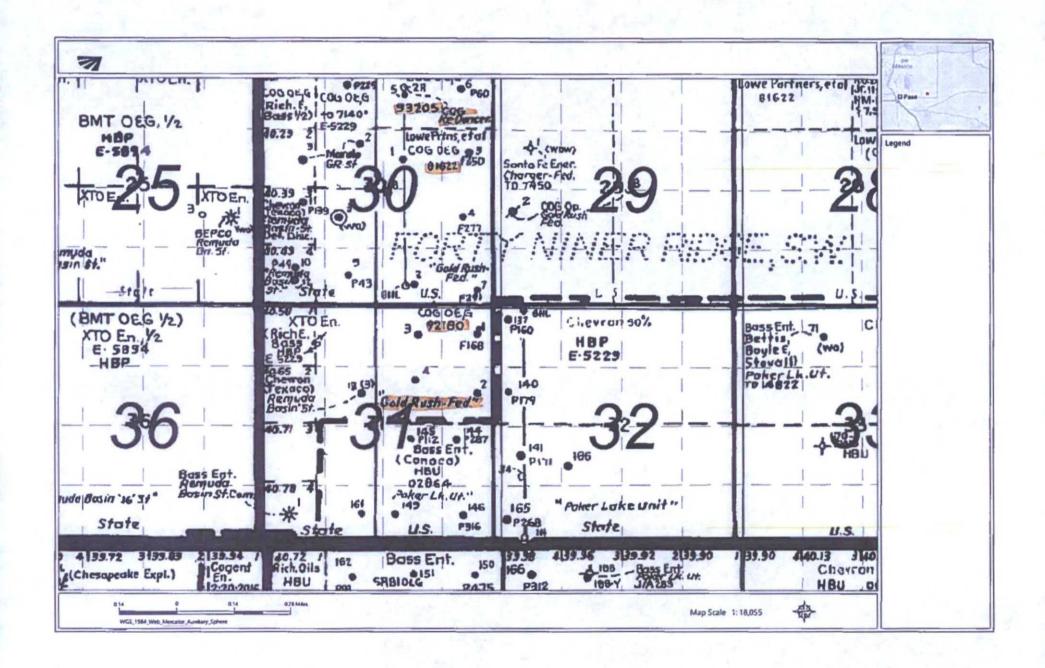
Sincerely,

Amanda Avery
Regulatory Tech

	Date Sent		Document Type	Well Name	Sent Certified Return Receipt to:	Receipt No.
	5/17/2016 5/17/2016	AA AA	Off Lease Measurement Off Lease Measurement	ice Dancer 30 Federal Com #2H ice Dancer 30 Federal Com #2H	Conoco Phillips Company 22295 Network Place Chicago IL 60673-1222 Khody Land and Minerals Company One Williams Center Tulsa, OK 74172	70133020000087500286 70133020000087502044
	•					
	#	• .				
		· · · .				
			· .			
•						
		٠ .				
	•					
•		:				
	•					
:		•-				
	,					
		,				
		i				
7						
			9			
*	A					
	1 1 1 1 1 1 1 1 1 1 1 1 1 1 1 1 1 1 1					
٠. ٠						
	a in in the second					
-	· · · · · · · · · · · · · · · · · · ·	: `				
		• .				
-		•				
			:			•
				•		







Form 3160-5 (August 2007)

UNITED STATES DEPARTMENT OF THE INTERIOR CONSERVATION BUREAU OF LAND MANABEMENT TESTA DI

FORM APPROVED OMB NO. 1004-0135 Expires: July 31, 2010 ase Serial No. MNM93205

BUNEAU OF EMILIBILITY DEMENDED IN THE STATE OF THE STATE	S. Le
SUNDRY NOTICES AND REPORTS ON WELLS (U)	N
SUNDRY NOTICES AND REPORTS ON WELLS LUID not use this form for proposals to drill or to re-enter an	
	1 6 11 1

andari inclines	MIND KELOKIS ON METER	-	(114114) NOUZOO	
Do not use this form for abandoned well. Use for	an ials IVED	If Indian, Allottee or Tri	oe Name 🕡	
SUBMIT IN TRIPLICATE -	Other instructions on reverse s	ide. 7.	If Unit or CA/Agreemen	, Name and/or No.
1. Type of Well Gas Well Other		8.1	Well Name and No. ICE DANCER 30 FED	ERAL COM 2H
Name of Operator COG OPERATING LLC E-	Contact: MAYTE X REYES Mail: mreyes1@concho.com	9.	API Well No. 30-015-39473	
3a. Address 2208 WEST MAIN STREET ARTESIA, NM 88210	3b. Phone No: (inchu Ph: 575-748-694	ie area code) 10. 5	Field and Pool, or Expl FORTY NINER RID	GE; BS, W
4. Location of Well (Footage, Sec., T., R., M., or S	urvey Description)	· 11.	County or Parish, and S	tate
Sec 30 T23S R30E SWSE 475FSL 1890	FEL		EDDY COUNTY, NI	vi
12. CHECK APPROPRIATE	BOX(ES) TO INDICATE NAT	URE OF NOTICE, REPO	RT, OR OTHER D	ATA
TYPE OF SUBMISSION		TYPE OF ACTION		
Notice of Intent ☐ Acid	ze 🔲 Decpen	Production ((Start/Resume) , 🗆	Water Shut-Off
Alter	Casing	eat	ı 🗆	Well Integrity
· · · · · · · · · · · · · · · · · · ·	ng Repair 🔲 New Const	. —		Other hange to Original .
	ge Plans Plug and A	and the second s	Abandon P	D
13. Describe Proposed or Completed Operation (clear	ert to Injection Plug Back	☐ Water Dispo		
If the proposal is to deepen directionally or recompartant the Bond under which the work will be perfollowing completion of the involved operations. Itesting has been completed. Final Abandonment of determined that the site is ready for final inspection. Due to past flooding events and subsequapproval to construct and install an off sit the current Gold Rush 31 Federal #1 local T23S, R30E. A flowline of approximately Federal #1. Authorize of form and authority for the flood final field flood	formed or provide the Bond No. on file will the operation results in a multiple complication shall be filed only after all requirer in.) tent settling of the location COG rele tank battery for the Ice Dancer lation which is located at 660' FNL v 1800' will follow the existing road	th BLM/BIA. Required subsequence or recompletion in a new intents, including reclamation, have espectfully requests 30 Federal Com #2H at 8, 330' FEL Section 31, to the Gold Rush 31	ient reports shall be filed interval, a Form 3160-4 s ve been completed, and the completed in NIVION	within 30 days half be filed once he operator has P/I6 DT TOCOTO
14. I hereby centify that the foregoing is true and con Electronic	Submission #329686 verified by the For COG OPERATING LLC, se	e BLM Well Information Synt to the Carisbad	stem	
Name (Printed/Typed) MAYTE X REYES	Title	REGULATORY ANALY	'ST	
Signature (Electronic Submission)	Date	01/25/2016		
THI	S SPACE FOR FEDERAL OF	STATE OFFICE USE		
Approved By Conditions of approval, if any, are attached. Approval certify that the applicant holds legal or equitable title to	those rights in the subject lease	05-		/-74-/L Date
which would endile the applicant to conduct operations Tite 18 U.S.C. Section 1001 and Title 43 U.S.C. Section	n 1212 make it a crime for any person kr		o any department or agen	cy of the United

States any false, fictitious or fraudulent statements or representations as to any matter within its jurisdiction.

Form 3160-5 (August 2007)

UNITED STATES DEPARTMENT OF THE INTERIOR BUREAU OF LAND MANAGEMENT

SUNDRY NOTICES AND REPORTS ON WELLS
Do not use this form for proposals to drill or to re-enter an

FORM APPROVED OMB NO. 1004-0135 Expires: July 31, 2010

Lease Serial No.
 NMNM81622
 If Indian, Allostee or Tribe Name

abandoned we	6. If Indian, Allottee or Tribe Name						
SUBMIT IN TRI	PLICATE - Other Instruc	tions on rev	erse side.		7. If Unit or CA/Agreer	nent, Name and/or No.	
i. Type of Well ☑ Oil Well ☐ Gas Well ☐ Otl	ner		· .	8. Well Name and No. ICE DANCER 30 FEDERAL 2H			
2. Name of Operator COG OPERATING LLC	Contact: / E-Mail: aavery@co	AMANDA L A	VERY		9. API Well No. 30-015-39473		
3a. Address 2208 W MAIN STREEET ARTESIA, NM 88210		3b. Phone No Ph: 575-74	. (include area code 18-6940)	10. Field and Pool, or E FORTY NINER R	xploratory IDGE, BS	
4. Location of Well (Footage, Sec., 7	, R. M. or Survey Description)	1 .			11. County or Parish, ar	d State	
Sec 30 T23S R30E SWSE 47	5FSL 1980FEL				EDDY COUNTY,	NM	
12. CHECK APPI	ROPRIATE BOX(ES) TO	INDICATE	NATURE OF	NOTICE, RE	PORT, OR OTHER	DATA	
TYPE OF SUBMISSION			туре о	F ACTION		2.	
□ Notice of Intent	☐ Acidize	☐ Dec	pen	☐ Product	ion (Start/Resume)	☐ Water Shut-Off	
	☐ Alter Casing	☐ Frac	ture Treat	☐ Reclama	ation	☐ Well Integrity	
Subsequent Report Subsequent Re	Casing Repair	□ Nev	Construction	□ Recomp	lete	Ø Other	
☐ Final Abandonment Notice	☐ Change Plans	Pluj	g and Abandon	□ Tempor	arily Abandon	Off-Lease Measuremen	
	Convert to Injection	- Plug	Back	☐ Water D	isposal		
testing has been completed. Final Al determined that the site is ready for f COG Operating LLC respectfithe Ice Dancer 30 Federal #2! All Interest owners have been No Federal or Indian Royalties. The off lease measurement m Sec 31-T23S R30E. The gas Longitude -103.948023.	inal inspection.) Illy requests permission for the continuous proposal. In the continuous proposal is will be reduced by the appretence is located at the Gold sales meter is located at the continuous proposal.	or Off Lease oproval of thi	Measurement for sapplication.	r oil and gas	for		
14. I hereby certify that the foregoing is	true and correct. Electronic Submission #3	39592 verifle	d by the BLM We	II Information	Svstem	***	
	For COG O	PERATING L	.C, sent to the C	arisbad			
Name (Printed/Typed) AMANDA	L AVERY		Title REGUI	LATORY TE	CH .		
		•.•					
Signature (Electronic	Submission)	·	Date 05/18/2	2016			
	THIS SPACE FO	R FEDERA	L OR STATE	OFFICE U	SE		
Approved By Conditions of approval, if any, are attache certify that the applicant holds legal or eq			Title	-	,	Date	
which would entitle the applicant to condi	uct operations thereon.		Office	l willfully to	ke to any department or a	gency of the United	
Title 18 U.S.C. Section 1001 and Title 43 States any false, fictitious or fraudulent	o.a.c. accion (212, make it a statements or representations as	to any matter w	ithin its jurisdiction	a winiuny to mi	же о ину першинен от а	gency of the Office	

Additional data for EC transaction #339592 that would not fit on the form

32. Additional remarks, continued

- Map showing lease numbers and locations of leases and wells that will contribute production to the off lease measurement.
 Facility Diagrams
 Plat of the location
 Interest owners notification letters.