			1. 1.		10 A -	
DATE	N9916 SUSPENSE	ENGINEER LEC	LOGGED IN 9 12 16	TYPE N.SL	APP NO. pKSC162	5634414
			VE THIS LINE FOR DIVISION USE ONLY		T TLAP	
	NEV	V MEXICO OIL CO - Engineer	NSERVATION DI ring Bureau -	VISION		
		1220 South St. Francis I	•	7505		
	AD	MINISTRATIV		N CHECK	LIST	
1	THIS CHECKLIST IS MANDA		IVE APPLICATIONS FOR EX ESSING AT THE DIVISION L		SION RULES AND REGU	LATIONS
Appli	[DHC-Downhold [PC-Pool Cd [WF)	Location] [NSP-Non-S Commingling] [CTB ommingling] [OLS - O (-Waterflood Expansion [SWD-Sait Water Dispo Enhanced Oil Recover	-Lease Commingling) ff-Lease Storage)] [PMX-Pressure M sal] [IPI-Injection F	[PLC-Pool/Le OLM-Off-Lease laintenance Exp Pressure Increas	ease Commingling] Measurement] pansion] se]	-
[1]	[A] Lo	CATION - Check Those cation - Spacing Unit - S NSL NSP	Simultaneous Dedicati		2010	
		Only for [B] or [C] mmingling - Storage - M DHC D CTB	feasurement] PLC [] PC [] OLS 📋 G	DLM I	
	[C] Inj	ection - Disposal - Press WFX D PMX			ت) بب	
	[D] Ot	ner: Specify				
[2]	NOTIFICATION [A]	REQUIRED TO: - Che Working, Royalty or C			NSC EOG RU (7377)	7468 asources,Inc
	[B] 🗸	Offset Operators, Leas	seholders or Surface O	wner	Dellaz	FED Com#601
	[C]	Application is One W	hich Requires Publishe	ed Legal Notice	Lea; Bone (375	Spring, South 80) 2025-43054
	[D] 🗸	Notification and/or Co U.S. Bureau of Land Management	oncurrent Approval by - Commissioner of Public Lands,	BLM or SLO State Land Office	API#3	0-025-43054
	(E] 🗸	For all of the above, P	roof of Notification or	Publication is A	ttached, and/or,	

[F] Waivers are Attached

[3] SUBMIT ACCURATE AND COMPLETE INFORMATION REQUIRED TO PROCESS THE TYPE OF APPLICATION INDICATED ABOVE.

[4] **CERTIFICATION:** I hereby certify that the information submitted with this application for administrative approval is **accurate** and **complete** to the best of my knowledge. I also understand that **no action** will be taken on this application until the required information and notifications are submitted to the Division.

Note: Statement must be completed by an individual with managerial and/or supervisory capacity.

Jordan L. Kessler	di	l In-	Attorney	9/972016
Print or Type Name	Signature		Title	Date 7
	1		jlkessler@hollandhart.com	

e-mail Address



Jordan L. Kessler Associate Phone (505) 988-4421 Fax (505) 983-6043 jikessler@hollandhart.com

September 9, 2016

VIA HAND DELIVERY

David Catanach Oil Conservation Division New Mexico Department of Energy, Minerals and Natural Resources 1220 South Saint Francis Drive Santa Fe, New Mexico 87505

Re: Application of EOG Resources, Inc. for administrative approval of an unorthodox well location for its Della 29 Fed Com No. 602H Well in the E/2 E/2 of Section 29, Township 20 South, Range 34 East, N.M.P.M., Lea County, New Mexico.

Dear Mr. Catanach:

EOG Resources, Inc. (OGRID No. 7377) seeks administrative approval of an unorthodox well location for its **Della 29 Fed Com No. 602H Well** to be completed within the Lea; Bone Spring (South) Pool (Pool Code 37580) underlying Section 29, Township 20 South, Range 34 East, N.M.P.M., Lea County, New Mexico. This well was drilled from a surface location 250 feet from the South line and 1,300 feet from the East line (Unit P) of Section 29. The upper most perforation is located 455 feet from South line and 1,214 feet from the East line (Unit P) and the lower most perforation will be 330 feet from the North line and 1,194 feet from the East line (Unit A) of Section 29. Since this acreage is governed by the Division's statewide rules which provides for wells to be located no closer than 330 feet to the outer boundary of the spacing unit, the completed interval for this well will be unorthodox because it is closer than 330 feet to the northwestern and western boundaries of the project area. Approval of the unorthodox completed interval will allow for efficient spacing of horizontal wells and thereby prevent waste.

Exhibit A is an as-drilled plat for the Della 29 Fed Com No. 602H Well which shows that the completed interval encroaches on the spacing and proration unit to the Northwest and West.

Exhibit B is a land plat for Sections 29 and the surrounding sections that shows the **Della 29 Fed Com No. 602H Well** in relation to adjoining units and existing wells.

Exhibit C is spreadsheet showing the parties affected by the encroachment to the Northwest and West. Each of these parties has been provided notice of this application by certified mail. A courtesy copy of this application has been sent to the Bureau of Land Management—Carlsbad Field Office.

Holland & Hart LLP

110 North Guadalupe Suite 1 Santa Fe, New Mexico 87501 Mailing Address P.O. Box 2208 Santa Fe, NM 87504-2208

Aspen Boulder Carson City Colorado Springs Denver Denver Tech Center Billings Boise Cheyenne Jackson Hole Las Vegas Reno Satt Lake City Santa Fe Washington, D.C. O



Your attention to this matter is appreciated.

Sincerely,

du S.L

Jordan L. Kessler ATTORNEY FOR EOG RESOURCES, INC.

cc: Bureau of Land Management 620 E. Green Street Carlsbad, NM 88220 District I 1625 N. French Dr., Hobbs, NM 88240 Phone: (575) 393-6161 Fax: (575) 393-0720

District II 811 S. First St., Artesia, NM 88210 Phone: (575) 748-1283 Fax: (575) 748-9720

District III 1000 Rio Brazos Road, Aztec, NM 87410

Phone: (505) 334-6178 Fax: (505) 334-6170 District IV 1220 S. St. Francis Dr., Sante Fe, NM 87505

Phone: (505) 476-3460 Fax: (505) 476-3462

160

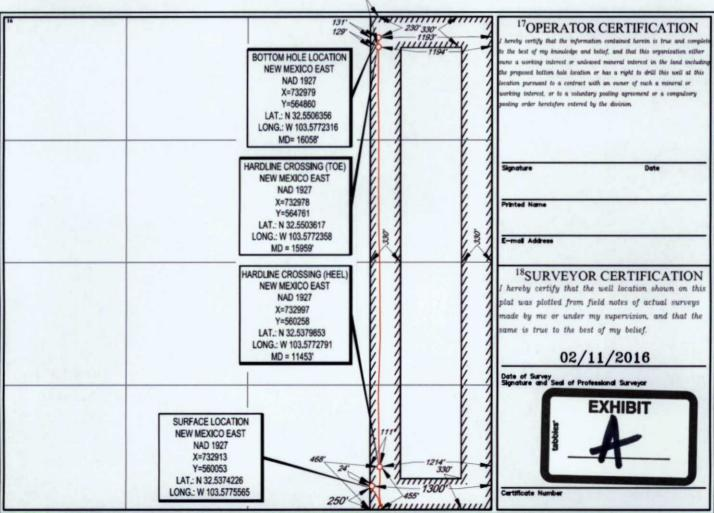
State of New Mexico Energy, Minerals & Natural Resources Department OIL CONSERVATION DIVISION 1220 South St. Francis Dr. Sante Fe, NM 87505

FORM C-102 Revised August 1, 2011 Submit one copy to appropriate **District Office**

AMENDED REPORT

025	API Number		1	² Pool Code	o 1	au iBS	Pool Name		3.4
*Property		2	9	190	⁵ Property Nat	1 . /	, South	6Wel	Number BO2H
⁷ OGRID No.		^{*Operator Name} EOG RESOURCES, INC.					⁹ Elevation 3714'		
	1.111				¹⁰ Surface Loc	ation			
UL or lot no. P	Section 29	Township 20-S	Range 34-E	Lot Idn	Feet from the 250'	North/South line SOUTH	Feet from the 1300'	East/West line EAST	County LEA
UL or lot no. A	Section 29	Township 20-S	Range 34-E	Lot Idn	Feet from the 230'	North/South line	Feet from the 1193'	East/West line EAST	County

No allowable will be assigned to this completion until all interests have been consolidated or a non-standard unit has been approved by the division.



YEOG_MIDLANDIDELLA_29_FEDIFINAL_PRODUCTSIC_DELLA29FED_602H_C-102.DWG 9/9/2016 9:03:10 AM

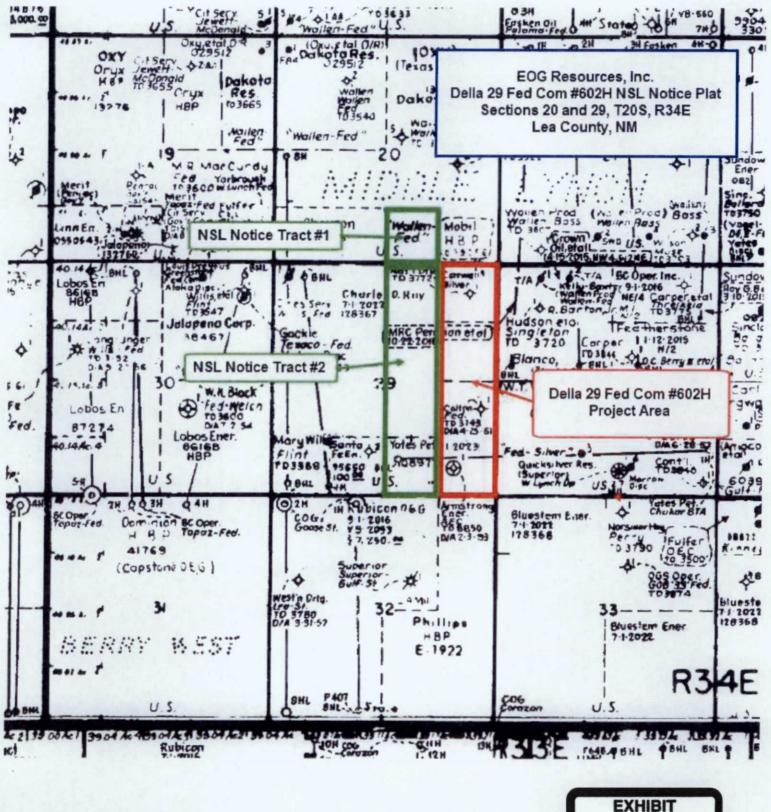



	EXHIBIT	
is .	R	
tabt	D	
tabi	D	

	Interest Owner	Tract Number	Tracking Number
	OXY USA WTP LP Partnership		
	5 Greenway Plaza, Suite 110	1	7016 0340 0000 0203 032:
	Houston, TX 77043-0521		
	Doyle Hartman and wife, Margaret		
	500 N. Main	1	7016 0340 0000 0203 0338
	Midland, TX 7970		
	James A. Davidson		
	P.O. Box 494	1	7016 0340 0000 0203 0239
	Midland, TX 79702		
,, ,	Larry A. Nermyr		
	110 North Marienfield, Ste. 400	1	7016 0340 0000 0203 0222
	Midland, TX 79701		
	James E. Burr and wife, Laveta		
	P.O. Box 8050	1	7016 0340 0000 0203 0215
	Midland, TX 79708		· · · · · · · · · · · · · · · · · · ·
	Jack Fletcher and wife, Delphia		1
	4800 Oakwood Dr.	1	7016 0340 0000 0203 0208
	Odessa, TX 79761		
	Ruth Sutton	· · · · · · · · · · · · · · · · · · ·	
	2826 Moss	1	7016 0340 0000 0203 0192
	Midland, TX 79702		
·······	Ronnie H. Westbrook and wife, Karen		
	P.O. Box 3171	1	7016 0340 0000 0203 0185
	Midland, TX 79702		
	Michael L. Klein and wife, Jeanne		
	500 West Texas Ave., Ste. 1230	1	7016 0340 0000 0203 0178
	Midland, TX 79701		
~*	John H. Hendrix Corporation		
	P.O. Box 3040	1	7016 0340 0000 0203 0161
	Midland, TX 79702		
	Legado Investments, LLC		
	6001 W. Industrial Ave.		
	Midland, TX 79706	2	7016 0340 0000 0203 0154
	Attn: Paul Anderson		
	Transrepublic Resources, Ltd.		
	P.O. Box 3638		
	Midland, TX 79702	2	7016 0340 0000 0203 0147
	Attn: Greg Baiano		
	Lucy Montgomery Lindsay		
	P.O. Box 2690		
	San Angelo, TX 76902	2	7016 0340 0000 0203 0130
	Attn: Marshall Brown		



	Interest Owner	Tract Number	Tracking Number
	TX WizKidd, LLC		
	801 S. Abe St.	2	7016 0340 0000 0203 0123
	San Angelo, TX 76903	2	7018 0340 0000 0203 0125
	Attn: Scott Wisniewski		
	Phoenix Hydrocarbons, LLLP		
	P.O. Box 2802	2	7016 0340 0000 0203 0116
	Midland, TX 79702	2	1018 0340 0000 0203 0118
	Attn: C. Randy Bailey		
1	PD III Exploration, Ltd.		
	P.O. Box 871	2	7016 0340 0000 0203 0109
	Midland, TX 79707	2	7018 0340 0000 0203 0109
	Attn: Paul L. Davis III		
	Spring Bone, LLC		
	737 N. Michigan Ave., Ste. 1570		7016 0340 0000 0303 0003
Í	Chicago, IL 60611	2	7016 0340 0000 0203 0093
	Attn: Mark Egan		
	Stillwater Investments		
	6403 Sequoia Dr.		7016 0340 0000 0303 0086
	Midland, ⊤X 79707	2	7016 0340 0000 0203 0086
	Attn: Jack Erwin		
	Antelope Energy Company, LLC		
	1801 Broadway, Suite 1550	2	7016 0340 0000 0203 0079
	Denver, CO 80202	2	
	Attn: Reed Gilmore, Jr.		
	Buckhorn Energy, LLC		
	1801 Broadway, Suite 1550	2	7016 0340 0000 0203 0062
	Denver, CO 80202	2	
	Attn: Reed Gilmore, Jr.		
	Sharktooth Resources, Ltd.		
	1801 Broadway, Suite 1550	2	7016 0340 0000 0203 0055
	Denver, CO 80202	2	7016 0340 0000 0203 0055
	Attn: Reed Gilmore, Jr.		
	Luke Morrow and wife, Lori Morrow		
	P.O. Box 61447	2	7016 0340 0000 0203 0048
	Midland, TX 79711		
	Paul Morrow and Katherine Morrow		
	P.O. Box 61447	2	7016 0340 0000 0202 9769
	Midland, TX 79711		
	TLM2, Ltd.		
]	808 W. Wall St.	2	7016 0340 0000 0202 9752
	Midland, TX 79701		
	Pipkin & Gray, Ltd.		
	P.O. Box 4129	2	7016 0340 0000 0202 9745
	Horseshoe Bay, TX 78657	É	1010 0340 0000 0202 9/45
	Attn: Chad Pipkin		

	Interest Owner	Tract Number	Tracking Number
	Valentine Ventures LLC		
	1590 Highway 49		7016 0340 0000 0202 9738
	Columbiana, AL 35051	2	
	Attn: Terry Valentine		
	Black Oak Energy LLC		
	101 N. Robinson Ave., Suite 800	2	7016 0240 0000 0202 0721
	Oklahoma City, OK 73102	2	7016 0340 0000 0202 9721
	Attn: Buddie Livingston		
	C4J&M LP		
	3801 Saint Andrews Ct.	2	7016 0340 0000 0202 9714
	Midland, TX 79707		
	Louellen Mays		7016 0340 0000 0202 9707
	3108 Preston Drive	2	
	Midland, TX 79707		
	Williamson O&G, LLLC		
1	303 Veterans Airpark Ln., Suite 1100	2	7016 0340 0000 0202 9691
i	Midland, TX 79705		
	JS&AL Family Ltd. Partnership		
	303 Veterans Airpark Ln., Suite 1100	2	7016 0340 0000 0202 9684
ł	Midland, TX 79705		
	Charles D. Ray		
	P.O. Box 51608	2	7016 0340 0000 0202 9677
	Midland, TX 79710		



Jordan L. Kessier Associate Phone (505) 988-4421 Fax (505) 983-6043 jlkessler@hoilandhart.com

September 9, 2016

VIA CERTIFIED MAIL RETURN RECEIPT REQUESTED

TO AFFECTED PARTIES

Re: Application of EOG Resources, Inc. for administrative approval of an unorthodox well location for its Della 29 Fed Com No. 602H Well in the E/2 E/2 of Section 29, Township 20 South, Range 34 East, N.M.P.M., Lea County, New Mexico.

Ladies and Gentlemen:

Enclosed is a copy of the above-referenced application which was filed with the New Mexico Oil Conservation Division on this date. Any objection to this application must be filed in writing within twenty days from this date with the applicant and the New Mexico Oil Conservation Division, 1220 South St. Francis Drive, Santa Fe, New Mexico, 87505. If no objection is received within this twenty-day period, this application may be approved administratively by the Division.

If you have any questions about this application, please contact the following:

Matthew Phillips EOG Resources, Inc. (432) 686-3649 Matthew_Phillips@eogresources.com

Sincerely,

In P.N.

Jordan L. Kessler ATTORNEY FOR EOG RESOURCES, INC.

Phone [505] 988-4421 Fax [505] 983-6043 www.hollandhart.com

110 North Guadalupe Suite 1 Santa Fe, New Mexico 87501 Mailing Address P.O. Box 2208 Santa Fe, NM 87504-2208

Aspen Bouider Carson City Colorado Springs Denver Denver Tech Center Billings Boise Cheyenne Jackson Hole Las Vegas Reno Salt Lake City Santa Fe Washington, D.C. O

Lowe, Leonard, EMNRD

From:Jordan L. Kessler <JLKessler@hollandhart.com>Sent:Tuesday, October 11, 2016 3:47 PMTo:Lowe, Leonard, EMNRDCc:Jones, William V, EMNRDSubject:RE: NSL application for Della 29 Federal Com Well No. 602HAttachments:3754_001.pdf

Hi Leonard,

As an initial matter, ownership throughout Section 29 is identical—all of the parties noticed in the W/2 E/2 have identical ownership in the E/2 E/2. While EOG does not currently have a well scheduled to be drilled in the W/2 E/2, they plan to drill this well and will evaluate the W/2 E/2. EOG has informed me that it would be a logical next drilling place. EOG spaced this well off of an existing horizontal well in the W/2 W/2 of Section 28 and believes that this is the most efficient spacing for wells in the area. The BLM has approved this permit, including the surface location, pending approval by the Division. They have also been provided notice of this request.

Best, Jordan

From: Lowe, Leonard, EMNRD [mailto:Leonard.Lowe@state.nm.us] Sent: Tuesday, October 11, 2016 3:11 PM To: Jordan L. Kessler Subject: NSL application for Della 29 Federal Com Well No. 602H

Ms. Jordan Kessler,

Your NSL Application for Della 29 Federal Com Well No. 602H

OCD has a few questions on your application.

- 1. What are EOG's plans for the W/2 E/2 area?
- 2. Why is the well being drilled so close to W/2 E/2?
- 3. Does the BLM approve of your drilling location? BLM approved surface location and permit—pending NSL approval from Division

Leonard Lowe

Engineering Bureau Oil Conservation Division Energy Minerals and Natural Resources Department 1220 South St. Frances Santa Fe, New Mexico 87004 Office: 505-476-3492 Cell: 505-930-6717 Fax: 505-476-3462 E-mail: <u>leonard.lowe@state.nm.us</u> Website: http://www.emnrd.state.nm.us/ocd/

Lowe, Leonard, EMNRD

From:	Lowe, Leonard, EMNRD
Sent:	Thursday, October 13, 2016 7:32 AM
То:	'Jordan L. Kessler'
Cc:	Brown, Maxey G, EMNRD; Kautz, Paul, EMNRD; McMillan, Michael, EMNRD; Goetze, Phillip, EMNRD; Jones, William V, EMNRD; 'lisa@rwbyram.com'; 'jglover@blm.gov'; 'scaffey@blm.gov'; 'jstovall@blm.gov'
Subject:	NSL-7468_Della 29 Federal Com Well No. 602H, Lea County_SEC 29 20S 34E
Importance:	High

Ms. Jordan Kessler

The following permit has been issued and will soon be available on the Division's web site: <u>http://ocdimage.emnrd.state.nm.us/Imaging/Default.aspx</u>.

NSP-7468

EOG Resources, Inc. API #: 30-025-43054 WELL: Della 29 Federal Com Well No. 602H, Lea County

Leonard Lowe

Engineering Bureau Oil Conservation Division Energy Minerals and Natural Resources Department 1220 South St. Frances Santa Fe, New Mexico 87004 Office: 505-476-3492 Fax: 505-476-3462 E-mail: leonard.lowe@state.nm.us Website: http://www.emnrd.state.nm.us/ocd/