	·····									
	Submit 1 Copy To Office District I – (575) 3	Appropriate District	and the second	ate of New M inerals and Na		es <u></u>	Revised July	n C-103 / 18, 2013		
	、 、	., Hobbs, NM 88240 748-1283	i l'Enco	SERVATIO		J WELL AP	30-025-42947			
•	District III – (505) 1000 Rio Brazos R	334-6178 d., Aztec, NM 87410	1220	South St. Fra anta Fe, NM 8	ancis Dr.	5. Indicate	Type of Lease			
· · ·	<u>District IV</u> – (505) 1220 S. St. Francis 87505	476-3460 5 Dr., Santa Fe, NM			57505	6. State U	il & Gas Lease No.			
	· · · · · · · · · · · · · · · · · · ·	IS FORM FOR PROF	TICES AND REPO POSALS TO DRILL OR LICATION FOR PERMI	TO DEEPEN OR P	LUG BACK TO A		Jame or Unit Agreement	Name		
	PROPOSALS.)	· · · · · · · · · · · · · · · · · · ·	Gas Well 🔲 O	· · · ·	ND	8. Well N	McCloy SWD	· · · · · · · · · · · · · · · · · · ·		
	2. Name of Op	perator	VD Operating, LL			· · · · · ·	9. OGRID Number			
··· <u>·</u>	3. Address of	Operator		 			<u>308339</u> ame or Wildcat			
. :	4. Well Locati		Vestchester Dr.,	Ste.850, Dall	as, TX 75225	<u> </u>	SWD; Devonian	<u></u>		
:	Unit L		: 1595 feet fr		uth line an Range 32-		feet from the East			
	Sectio	<u>n</u> 19	11. Elevation (S		R, RKB, RT, G		County Lea			
				3599' G	i,L.					
	· · · · · · · · · · · · · · · · · · ·	12. Check	Appropriate Bo	x to Indicate	Nature of No	otice, Report or	Other Data			
	PERFORM RE TEMPORARIL PULL OR ALTE DOWNHOLE C CLOSED-LOOI OTHER:	MEDIAL WORK [Y ABANDON [ER CASING [COMMINGLE [P SYSTEM [CHANGE PLAN MULTIPLE COM Adjust Total I	ANDON 🗌 IS 🛛 MPL 🗍 Depth 🔲	REMEDIAL COMMENC CASING/CE	WORK E DRILLING OPN EMENT JOB				
	of start		work). SEE RULE				ent dates, including estin attach wellbore diagram			
	Wall	is being drilled	Mudlogging an	d other ons i	dicato tho r	and to go doon	er than permitted d	onth		
	of 18	and the second		u otner ops n		ieed to go deep	er than permitted d	eptin		
	New	TD will be 18.7	50' – Silurian for	mation		· · · · · · · · · · · · · · · · · · ·				
	Will f	ile SWD amenc	Iment w/ OCD Sa	inta Fe includ	ling new not	ice & publicatio	n for additional inte	rval.		
	(Upd	ated wellbore a	liagram attached	1.)						
S	pud Date:	5/11/2	017	Rig Release I	Date:					
	L_				· · ·	· · · ·				
Ī	hereby certify t	hat the informatio	n above is true and o	complete to the	best of my kno	wledge and belief.				
· · · · ·	· · ·	26	/					· · · · · · · · · · · · · · · · · · ·		
	IGNATURE	Sen Jo	11c		ent/consulta		DATE 9/28/2 0			
	ype or print nat		<u>.: ` </u>	_ E-mail addre	ss: <u>ben@so</u>	<u>sconsulting.us</u>	PHONE: 903-488	-9850		
: T	or State Use O	<u>Dnly</u>								
	PPROVED BY	/:			· · · · · · · · · · · · · · · · · · ·		DATE			
	PPROVED BY			TITLE			DATE			
	PPROVED BY	/:					DATE			

SOS Consulting, LLC

September 29, 2017

New Mexico Oil Conservation Division 1220 South St. Francis Drive Santa Fe, New Mexico 87505

Attn: Mr. David Catanach, Director

Re: Request for AMENDMENT of Administrative Order SWD-1593 pertaining to Owl SWD Operating, LLC's McCloy SWD No.2; to Deepen Permitted Injection Interval; located in Section 15, T24S-R32E, NMPM, Lea County, New Mexico.

Oil & Gas Accounting _- Regulatory Processing Assistance

- Oil Field Technical Assistance

info@sosconsulting.us

Dear Mr. Catanach,

The C-108 application and resulting permit specified a Devonian completion from a top of 16,500 feet to a maximum depth of 18,250 feet. Owl SWD Operating is currently drilling the subject well and in the course of mudlogging and other operations, it has been determined that the well should go deeper to include additional Silurian formation openhole interval; to a maximum depth of 18,750 feet.

As this is considered a major modification to the permit, legal notice will be published in the September 30th edition of the Hobbs News-Sun and, all affected parties have been noticed via U.S. certified mail. This amendment request package also include a current drilling wellbore diagram with the proposed total depth.

At this time, Owl respectfully requests an additional 500 feet of total depth amendment to the permit.

If you or your staff has any questions, please do not hesitate to call or email me.

P.O. Box 300__Como, Texas 75431__903-488-9850__Fax 866-400-7628

Best regards,

Ben Stone, SOS Consulting, LLC Agent for Owl SWD Operating, LLC

Cc: Project file

C-108 ITEM XIII – PROOF OF NOTIFICATION INTERESTED PARTIES LIST

SURFACE OWNER

1 McCLOY RANCH (USPS Certified Mail) Attn: Mark McCloy P.O. Box 1076 Jal, NM 88252-1076 Certified: 7015 3010 0001 3789 9729

OFFSET MINERALS LESSEES and OPERATORS (All Notified via USPS Certified Mail)

BLM Lease NMNM-0039880 Lessee

2 CHEVRON USA, INC. P.O. Box 1635 Houston, TX 77251-1635 Certified: 7015 3010 0001 3789 9712

BLM LeaseS NMNM-113964; NMNM-119276 Lessee

3 DEVON ENERGY PRODUCTION CO., LP 333 W. Sheridan Avenue OKC, OK 73102-5010 Certified: 7015 3010 0001 3789 9705

BLM Leases NMNM-029694; NMNM-016353 Lessee

4 EXXONMOBIL CORPORATION P.O. Box 4358 Houston, TX 77210-4358 Certified: 7015 3010 0001 3789 9699

BLM Lease NMLC-0062269A Lessees

- 5 APACHE CORPORATION 303 Veterans Airpark Lane, Ste.3000 Midland, TX 79705 Certified: 7015 3010 0001 3789 9682
- 6 CHISOS, LTD 670 Dona Ana Road SW Deming, NM 88030 Certified: 7015 3010 0001 3789 9675
- 7 CROSS BORDER RESOURCES, INC. 2515 McKinney Ave., Ste.900 Dallas, TX 75201-1945 Certified: 7015 3010 0001 3789 9668

Operators

8 MCI OPERATING OF NM, LLC P.O. Box 471 Denver City, TX 79323 Certified: 7015 3010 0001 3789 9651

C-108 ITEM XIII – PROOF OF NOTIFICATION INTERESTED PARTIES LIST (cont.)

BLM Lease NMLC-0062269A (cont.) Operators

9 ROBERT H. FORREST JR, OIL LLC 609 Elora Drive Carlsbad, NM 88220 Certified: 7015 3010 0001 3789 9644

State Lease V0-4095-0000 Lessee

10 EOG Y RESOURCES, INC. 105 S. 4th Street Artesia, NM 88210 Certified: 7015 3010 0001 3789 9620

State Lease V0-4095-0002

Lessee DEVON ENERGY PRODUCTION CO., LP 333 W. Sheridan Avenue OKC, OK 73102-5010

BLM Lease NMNM-055953 Lessee

11 EOG RESOURCES, INC. P.O. Box 2267 Midland, TX 79702-2267 Certified: 7015 3010 0001 3789 9637

OFFSET MINERALS OWNERS (All Notified via USPS Certified Mail)

- 12 U.S. DEPARTMENT OF INTERIOR Bureau of Land Management Oil & Gas Division 620 E. Greene St. Carlsbad, NM 88220 Certified: 7015 3010 0001 3789 9613
- 13 NEW MEXICO STATE LAND OFFICE Commissioner of Public Lands 310 Old Santa Fe Trail Santa Fe, NM Certified: 7015 3010 0001 3789 9606

REGULATORY

NEW MEXICO OIL CONSERVATION DIVISION (FedEx'ed original and copy) 1220 S. St. Francis Dr. Santa Fe, NM 87505

C-108 ITEM XIII – PROOF OF NOTIFICATION INTERESTED PARTIES LIST (cont.)

REGULATORY (cont.)

NEW MEXICO OIL CONSERVATION DIVISION (FedEx'ed copy) 811 S. First St. Artesia, NM 88210

U.S. DEPARTMENT OF INTERIOR Bureau of Land Management Oil & Gas Division 620 E. Greene St. Carlsbad, NM 88220 SOS Consulting, LLC

September 28, 2017

NOTIFICATION TO INTERESTED PARTIES via U.S. Certified Mail

To Whom It May Concern:

Owl SWD Operating, LLC, 8214 Westchester Dr., Ste.850, Dallas, TX 75255, applied for and received approval by SWD-1593 issued November 5, 2015 for its McCloy SWD No.2 located in 15-24S-32E, Lea County, New Mexico. The C-108 application and resulting permit specified a Devonian completion from a top of 16,500 feet to a maximum depth of 18,250 feet. The well is currently being drilled and in the course of mudlogging and other operations, it has been determined that the well should go deeper to include additional Silurian formation openhole interval; to a maximum depth of 18,750'.

Oil & Gas Accounting - Regulatory Processing Assistance - Oil Field Technical Assistan

A request for an <u>additional 500' total depth amendment</u> to the permit is being sent to the Oil Conservation Division in Santa Fe, NM.

Interested parties wishing to object to the proposed amendment must file with the New Mexico Oil Conservation Division, 1220 St. Francis Dr., Santa Fe, NM 87505, (505) 476-3460 within 15 days of the date of this notice.

Additional information may be obtained from the applicant's agent, SOS Consulting, LLC, (903)488-9850 or, email info@sosconsulting.us.

You have been identified as a party who may be interested as an offset lessee or operator.

Thank you for your attention in this matter.

Best regards,

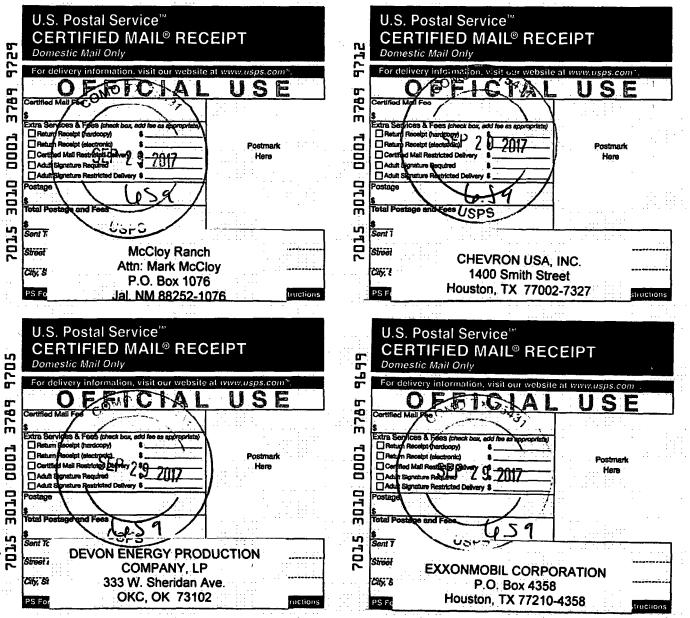
Cc:

Ben Stone, SOS Consulting, LLC Agent for Owl SWD Operating, LLC

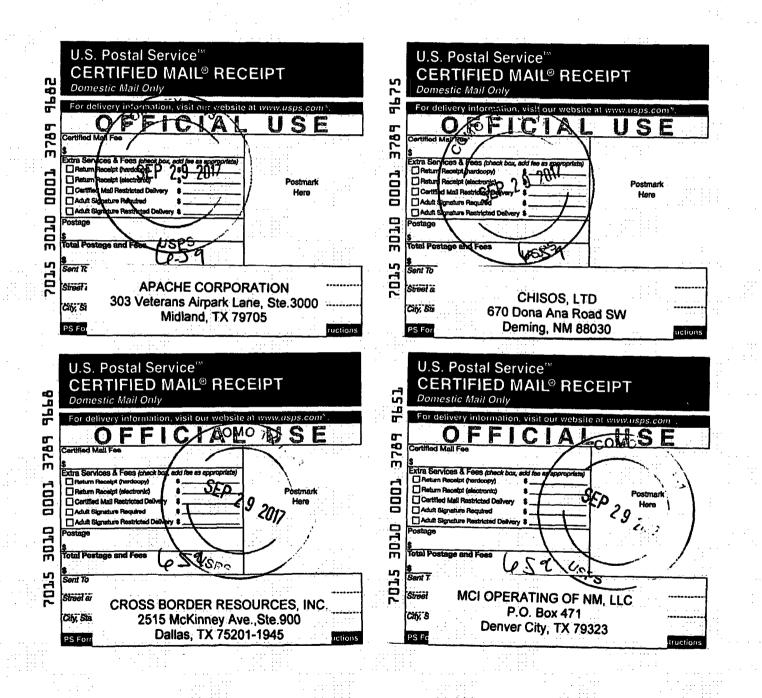
Application File

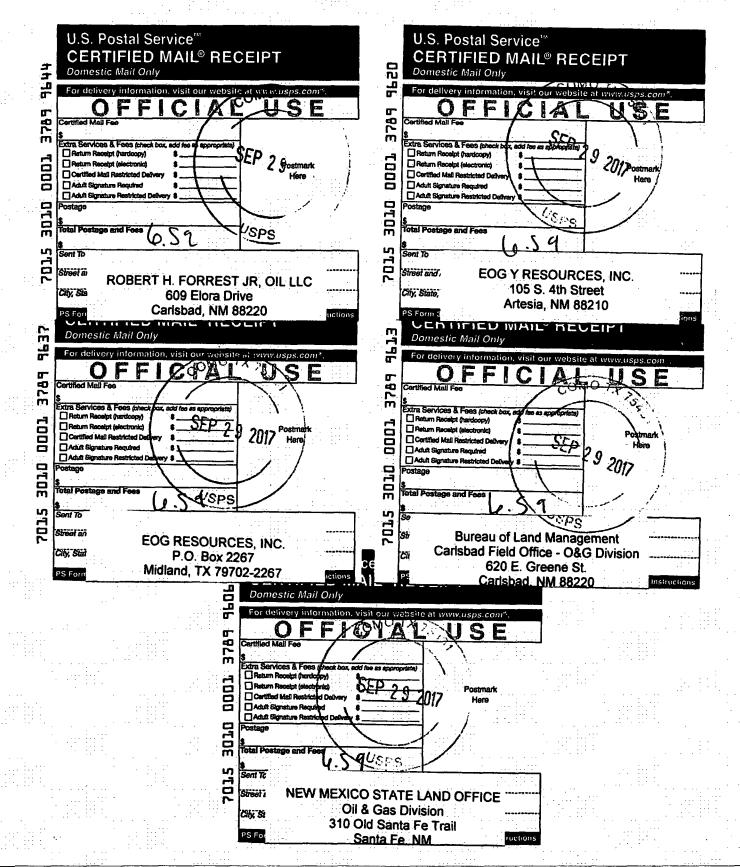
P.O. Box 300....Como, Texas 75431....903-488-9850....Fax 866-400-7628....info@sosconsulting.us.....

Proof of Notice (Certified Mail Receipts)



Proof of Notice (Certified Mail Receipts - cont.)





Proof of Notice (Certified Mail Receipts - cont.)

Proof of Notice – Legal Notice Newspaper of General Circulation

LEGAL NOTICE September 30, 2017

September 30, 2017 Owl SWD Operating, LLC, 8214 Westchester Dr., Ste.850, Dallas, TX 75255 Applied for and received approval by SWD-1593 issued November 5, 2015 for its McCloy SWD No.2 located in 15-24S-32E, Lea County, New Mexico. The C-108 application and resulting permit specified a Devonian completion from a top of 16,500 feet to a maximum depth of 18,250 feet. The well is currently being drilled and in the course of mudlogging and other operations, it has been determined that the well should go to include additional Silurian formation openhole interval to a maximum depth of 18,750'.

A request for an amendment is being sent to the Oil Conservation Division in Santa Fe, NM.

Interested parties wishing to object to the proposed amendment must file with the New Mexico Oil Conservation Division, 1220 St. Francis Dr., Santa Fe, NM 87505, (505)476-3460 within 15 days of the date of this notice. Additional Information may be obtained from the applicant's agent, SOS Consulting, LLC. (903)488-9850 or, email info@sosconsulting.us. #32119

The above is the "Proof Copy" sent from the Hobbs News-Sun. The affidavit of publication will be forwarded as soon as it is received.

Affidavit of Publication

STATE OF NEW MEXICO COUNTY OF LEA

I, Daniel Russell, Publisher of the Hobbs News-Sun, a newspaper published at Hobbs, New Mexico, solemnly swear that the clipping attached hereto was published in the regular and entire issue of said newspaper, and not a supplement thereof for a period of 1 issue(s).

> Beginning with the issue dated September 30, 2017 and ending with the issue dated September 30, 2017.

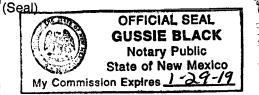
Publisher

Sworn and subscribed to before me this 30th day of September 2017.

Cark

Business Manager

My commission expires



This newspaper is duly qualified to publish legal notices or advertisements within the meaning of Section 3, Chapter 167, Laws of 1937 and payment of fees for said

LEGAL NOTICE September 30, 2017

Owl SWD Operating, LLC, 8214 Westchester, Dr., Ste.850, Dallas, TX 75255 Applied for and received approval by SWD-1593 issued November 5, 2015 for its McCloy SWD No.2 located in 15-24S-32E, Lea County, New Mexico. The C-708-application and resulting permit specified a Devonian completion from a top of 16,500 feet to a maximum depth of 18,250 feet. The well is currently being drilled and in the course of mudlogging and other operations, it has-been determined that the well should go to include additional Silurian formation openhole interval to a maximum depth of 18,750'.

A request for an amendment is being sent to the Oil Conservation Division in Santa Fe, NM.

Interested parties wishing to object to the proposed amendment must file with the New Mexico Oil Conservation Division, 1220 St. Francis Dr., Santa Fe, NM 87505, (505)476-3460 within 15 days of the date of this notice. Additional information may be obtained from the applicant's agent, SOS Consulting, LLC, (903)488-9850 or, email info@sosconsulting.us. #32119

67104420

00200403

BEN STONE SOS CONSULTING, LLC. P.O. BOX 300 COMO, TX 75431 RECEIVED OCD

Goetze, Phillip, EMNRD

From:	ben@sosconsulting.us	•
Sent:	Friday, September 29, 2017 9:48 AM	
То:	Catanach, David, EMNRD; Goetze, Phillip, EMNRD	
Subject:	AMENDMENT request: Owl's McCloy SWD No.2; SWD-1593 -	Deepen Permitted
	Interval	: · · ·
Attachments:	AMEND_Owl-McCloy_SWD1593 AsSubmitted_20170929.pdf	

Gentlemen:

Attached is a package requesting an amendment to SWD-1593 to allow deepening of the interval to 18,750'.

The original permitted interval was for a max depth of 18,250'.

All parties have been noticed and legal publication is scheduled for tomorrow - affidavit will be forwarded upon receipt.

Per OCD rules and regs, the final wellbore will be documented on a C-105 within 20 days of completion.

After reviewing the information in the package, please let me know if additional information is needed.

PHILLIP, DO YOU NEED A HARD COPY OF THIS?

Thanks, Ben



Visit us on the web at www.sosconsulting.us!

This electronic message and all attachments are confidential, and are intended only for the use of the individual to whom it is addressed; information may also be legally privileged. This transmission is sent in trust for the sole purpose of delivery to the intended recipient. If you have received this transmission in error, you are hereby notified that any use, dissemination, distribution or reproduction of this transmission is strictly prohibited and may be unhawful. If you are not the intended recipient, you must delete this message and all addressed; information may also be legally privileged. This transmission is sent in trust for the sole purpose of delivery to the intended recipient, you must delete this message and any copy of it (in any form) without disclosing it. If this message has been sent to you in error, please notify the sender by replying to this transmission, or by calling SOS Consulting, LLC. 903-488-9850. Unless expressly stated in this e-mail, nothing in this message should be construed as a digital or electronic signature. Thank you for your cooperation.

Affidavit of Publication

STATE OF NEW MEXICO COUNTY OF LEA

I, Daniel Russell, Publisher of the Hobbs News-Sun, a newspaper published at Hobbs, New Mexico, solemnly swear that the clipping attached hereto was published in the regular and entire issue of said newspaper, and not a supplement thereof for a period of 1 issue(s).

> Beginning with the issue dated September 30, 2017 and ending with the issue dated September 30, 2017.


hund

Publisher

Sworn and subscribed to before me this 30th day of September 2017.

Business Manager

My commission expires



This newspaper is duly qualified to evaluate legal notices or advertisements within the meaning of Section 3, Chapter 167, Laws of 1937 and payment of fees for said

LEGAL NOTICE September 30, 2017

Owl SWD Operating, ILC, 8214 Westchester, Dr., Ste.850, Dallas, TX 75255 Applied for and received approval by SWD-1583 Issued November 5, 2015 for Its McCloy SWD No.2 Jocated In 15-24S-32E, Lea County, New Maxico, The C 188-800 fictulor rank Jesuting permit specified a Devonlan completion from a top of 16,500 feet to a maximum depth of 18,250 feet. The well is currently being dilled and in the course of mudiogging and other operations, It has-been determined that the well should go to include additional Silurian formation openhole interval to a maximum depth of 18,750

A request for an amendment is being sent to the Oil Conservation Division in Santa Fe, NM.

Santa F8, NM. Interested parties wishing to object to the proposed amendment must file with the New Mexico Oil Conservation Division, 1220 St. Francis Dr., Santa Fe, NM 87505, (505)476-3460 within 15 days of the date of this notice. Additional information may be obtained from the applicant's agent, SOS Consulting, LLC, (903)488-9850 or, email info@ sosconsulting.us.

67104420

BEN STONE SOS CONSULTING, LLC. P.O. BOX 300 COMO, TX 75431

00200403

· · · · · · · · · · · · · · · · · · ·							
·	09 29 17	SUSPENSE	ENGINEER	LOGGED IN 09 29 17	TYPE SUD	PPRG 17293	41431
		· · · · · · · · · · · · · · · · · · ·	ABOVE T	HIS LINE FOR DIVISION USE ONLY	· · ·		<u> </u>
		NEW MI	XICO OIL CON	SERVATION D	IVISION	ALA	
· · ·		-	- Engineerir South St. Francis Dr	ng Bureau -			
		ADMIN	ISTRATIVE	APPLICATI	ON CHECK	LIST	
	THIS CHECKLI		OR ALL ADMINISTRATIV			SION RULES AND REG	ULATIONS
· · · · · ·	Application Act INSL-N		ation] [NSP-Non-St	andard Proration (Unit1 ISD-Simult	aneous Dedicatio	n]
	[DHC	C-Downhole Com	mingling] [CTB-L	ease Commingling] [PLC-Pool/Lo	ease Commingling	
		PC-Pool Commin [WFX-Wat]	erflood Expansion]	Lease Storage] [PMX-Pressure]	OLM-Off-Lease] Maintenance Ex	-	·
:	ſEOI)-Salt Water Dispos Inced Oil Recovery			-	:
		· · · · ·	ON - Check Those		· · · · ·		L' 'i .:
 		[A] Location	- Spacing Unit - Si			· · · · · · · · · · · · · · · · · · ·	
			L 🗌 NSP 🗍	SD			
		Check One Only			· · · · · · · · · · · · · · · · · · ·		
· ·			gling - Storage - Me C 🔲 CTB 🗍			DLM	
		··· <u>·</u> ···	n - Disposal - Pressu				
			$X \square PMX \bigotimes$				
		[D] Other: S	pecify Amend	SWD-1593; Deep	oen Interval	·	
	[2] NOTIF	ICATION REO	UIRED TO: - Che	k Those Which Ar	anly_or □ Does N	ot Apply	
			rking, Royalty or O				
		[B] 🛛 Off	set Operators, Lease	holders or Surface	Owner		
· · · ·		[C] 🔀 Ap	olication is One Whi	ch Requires Publis	hed Legal Notice		
	· · · · · · · · · · · · · · · · · · ·	[D] 🛛 Not u.s. r	ification and/or Con Bureau of Land Management -	current Approval b Commissioner of Public Land	y BLM or SLO s, State Land Office		
	:	[E] 🔀 For	all of the above, Pro	oof of Notification	or Publication is	Attached, and/or,	
··· · .	· · *	[F] 🗌 Wa	ivers are Attached				
	[3] SUBM]	IT ACCURATE	AND COMPLETI	E INFORMATIO	N REQUIRED T	O PROCESS TH	ETYPE
	OF AP	PLICATION IN	DICATED ABOV	E.			
	approval is accu	irate and comple	ereby certify that the tereby certify that the tere to the best of my primation and notific	knowledge. I also	understand that r	o action will be ta	
	apprication units		nust be completed by a				
	Ben Stone	· · · · · · · · · · · · · · · · · · ·		$\overline{\leq}$	· · · · · · · · · · · · · · · · · · ·	ND Operating, LLC	9/29/17
	Print or Type Nan	ne	Signature	Jose	Title		Date
					ben@sosconsul e-mail Address	ting.us	
· · · · · ·		·	· · · · · · · · · · · · · · · · · · ·				
· · · · · ·	· · · · ·		r <u>i i i i i i i i i i i i i i i i i i i</u>			· · · · · · · · · · · · · · · · · · ·	
	· · · · · · · · · · · · · · · · · · ·	· · · · · · · · · · · · · · · · · · ·				· · · · · · · · · · · · · · · · · · ·	
·							

.

Goetze, Phillip, EMNRD

From: ben@sosconsulting.us	· · · · ·
Sent: Thursday, October 5, 2017 5:07 PM	
To: Goetze, Phillip, EMNRD; McMillan, Michael, EMNRD	
Subject: Affidavit - Owl's McCloy SWD No.2 - deepening amendmen	t'
Attachments: Affidavit_Owl_McCloyAmend_20171005001.pdf	

Affidavit attached - Hard copy via U.S. mail.

Thanks guys, Ben



Visit us on the web at www.sosconsulting.us!

This electronic message and all attachments are confidential, and are intended only for the use of the individual to whom it is addressed: information may also be legally privileged. This transmission is sent in trust for the sole purpose of delivery to the intended recipient. If you have received this transmission in error, you are hereby notified that any use, dissemination, distribution or reproduction of this transmission is strictly prohibited and may be unlawful. If you are not the intended recipient, you must delete this message and any copy of it (in any form) without disclosing it. If this message has been sent to you in error, please notify the sender by replying to this transmission, or by caling SOS Consulting, LLC. 903-488-9850. Unless expressly stated in this e-mail, nothing in this message has de a digital or electronic signature. Thank you for your cooperation.

1