	12-13-208 RECEIVED:	M Any	NSP	DMAM	Revised March 23, 2017 1834759775
	RECEIVED:	REVIEWER:	TYPE:	APP NO:	520 13 2018 P408:11
_			ABOVÉTHISTABLE FOR OCCIDIVISION OF THIS TABLE FOR OCCIDIVISION	ON DIVISION ireau –	
	2		VE APPLICATION		
	THIS CHECK!	IST IS MANDATORY FOR ALL ADI REGULATIONS WHICH REQUIRE			IVISION RULES AND
	plicant: Devon Energy Pr	oduction Company, LP Fed Com No. 713H Well, 733H	Well & 622H Well	OGRID	Number: 319562
Pod	ol: Priole S	K CL		Pool Co	de: 98220
1)	TYPE OF APPLICATION  A. Location - Spo	IN  ON: Check those which  acing Unit — Simultane  NSP(PROJECT	ch apply for [A] cous Dedication		ETYPE OF APPLICATION
	□DHC	ling – Storage – Meas C DCTB DPLC - Disposal – Pressure II	□PC □OLS ncrease – Enhance	□OLM ed Oil Recovery □PPR	FOR OCD ONLY
2)	A. Offset oper B. Royalty, ov C. Application D. Notification	UIRED TO: Check those rators or lease holders retriding royalty owner requires published not and/or concurrent of	rs, revenue owners otice approval by SLO	S	FOR OCD ONLY  Notice Complete  Application Content Complete
	F. Surface ow	e above, proof of no		ation is attached	•
3)	administrative appunderstand that <b>no</b>	ereby certify that the i roval is <b>accurate</b> and action will be taken comitted to the Division	<b>complete</b> to the bon this application	est of my knowl	edge. I also
	Note: Sta	tement must be completed b	y an individual with mand	agerial and/or supervi	sory capacity.
				12/132018	

	12/132018	
Jordan L. Kessler	Date	_
Print or Type Name	505-988-4421	
	Phone Number	_
Signature	jlkessler@hollandhart.com e-mail Address	
Signature V	e-mail Address	_



Jordan L. Kessler Associate Phone (505) 988-4421 Fax (505) 983-6043 jlkessler@hollandhart.com

December 13, 2018

DEC 13 2018 PH09:51

### **VIA HAND DELIVERY**

Heather Riley
Oil Conservation Division
New Mexico Department of Energy,
Minerals and Natural Resources
1220 South Saint Francis Drive
Santa Fe, New Mexico 87505

Re: Application of Devon Energy Production Company, LP for administrative approval of a 200-acre non-standard horizontal spacing unit in the Purple Sage Pool (98220) comprised of the E/2W/2 of Section 27 and the NE/4NW/4 of Section 34, Township 25 South, Range 31 East, NMPM, Eddy County, New Mexico.

Dear Ms. Riley:

Pursuant to Rule 3 of the Special Rules for the Purple Sage-Wolfcamp Gas Pool and NMAC 19.15.16.15(B)(5), Devon Energy Production Company, LP ("Devon") (OGRID 319562) seeks administrative approval of a 200-acre non-standard horizontal spacing unit comprised of the E/2W/2 of Section 27 and the NE/4NW/4 of Section 34, Township 25 South, Range 31 East, NMPM, Eddy County, New Mexico. The proposed non-standard spacing unit will be dedicated to the Lusitano 27-34 Fed Com No. 713H Well; the Lusitano 27-34 Fed Com No. 733H Well, and the Lusitano 27-34 Fed Com No. 622H Well.

The proposed wells will develop the Wolfcamp formation (Purple Sage; Wolfcamp Gas Pool (98220)). Pursuant to the Special Rules for the Purple Sage-Wolfcamp Gas Pool, set forth in Order No. R-14262, and NMAC 19.15.16.15(B)(3) and (4), an operator may elect to build standard gas spacing units out of standard 160-acre or 320-acre tracts. NMAC 19.15.16.15(B)(5) authorizes administrative approval of non-standard spacing units to prevent waste and protect correlative rights in conformance with NMAC 16.15.15.11(B). Devon seeks approval of this non-standard spacing unit to most efficiently develop the Wolfcamp in this area. The request for a non-standard spacing unit is due to the boundaries of XTO's adjacent Poker Lake Unit. All tracts excluded from the proposed spacing unit are within the boundaries of the Poker Lake Unit.

**Exhibit A** is a copy of the Well Location and Acreage Dedication Plat (Form C-102) for the each of the proposed wells and spacing unit.

**Exhibit B** is a map showing the proposed well and the proposed non-standard spacing unit in the E/2W/2 of Section 27 and the NE/4NW/4 of Section 34. The outline of XTO's Poker Lake Unit is shown in grey and purple. The tracts affected by this request are all of Sections 27 and 34. All acreage affected by this application is operated by either XTO or Devon. Devon owns 100 percent of the working interest in the E/2 of Sections 27 and 34.

**Exhibit C** is a waiver letter from XTO. XTO has expressly waived its right to object to Devon's request for a non-standard spacing unit. Accordingly, there are no affected parties. A courtesy copy of this letter has been provided to the Bureau of Land Management.

Your attention to this matter is appreciated.

Sincerely,

Jordan L. Kessler

ATTORNEY FOR DEVON ENERGY PRODUCTION

COMPANY, LP

cc: Bureau of Land Management 620 E. Green Street Carlsbad, NM 88220 1625 N. French Dr., Hobbs, NM 88240
Phone: (375) 393-6161 Fax: (575) 393-0720
Distrist III
811 S. First St., Artesia, NM 88210
Phone: (375) 748-1283 Fax: (575) 748-9720
District III
1000 Rio Brazos Road, Aztec, NM 87410
Phone: (505) 334-6178 Fax: (505) 334-6170
District IV
1220 S. St. Francis Dr., Santa Fe, NM 87505
Phone: (505) 476-3460 Fax: (505) 476-3462

District I

### State of New Mexico Energy, Minerals & Natural Resources Department OIL CONSERVATION DIVISION 1220 South St. Francis Dr. Santa Fe. NM 87505

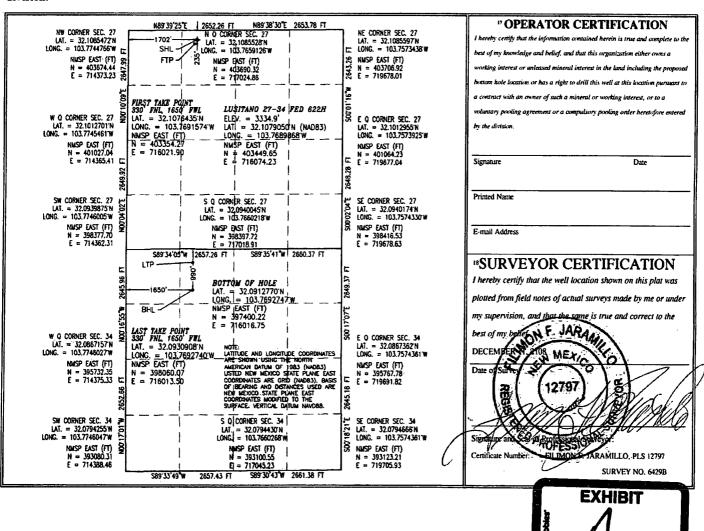
Form C-102 Revised August 1, 2011 Submit one copy to appropriate District Office

■ AMENDED REPORT

### WELL LOCATION AND ACREAGE DEDICATION PLAT

١,	API Numbe	r		<sup>2</sup> Pool Cod	le	³ Pool Name						
<sup>4</sup> Property Code					•	° Well Number						
					LUSITANO 2	27-34 FED			622H			
OGRID :				* Operator	Name			° Elevation				
6137			DEV	ON ENE	RGY PRODUC	CTION COMPA	NY, L.P.		3334.9			
					Surface	Location						
UL or lot no.	Section	Township	Range	Lot Idn	Feet from the	North/South line	Feet from the	East/West line	County			
C	27	25 S	31 E		235	NORTH	1702	WEST	EDDY			
			<sup>11</sup> Во	ttom Ho	le Location I	f Different Fro	m Surface		<u> </u>			
UL or lot no.	Section	Township	Range	Lot Idn	Feet from the	North/South line	Feet from the	East/West line	County			
С	34	25 S	31 E	E 990		NORTH 1650		WEST	EDDY			
Dedicated Acres	edicated Acres   13 Joint or Infill   14		onsolidation	Code 15 O	rder No.	<u> </u>						

No allowable will be assigned to this completion until all interests have been consolidated or a non-standard unit has been approved by the division.



District I
1625 N. French Dr., Hobbs, NM 88240
Phone: (575) 393-6161 Fax: (575) 393-0720
District II
811 S. First St., Artesia, NM 88210
Phone: (575) 748-1283 Fax: (575) 748-9720
District III
1000 Rio Brazos Road, Aztec, NM 87410
Phone: (505) 334-6178 Fax: (505) 334-6170
District IV
1220 S. St. Francis Dr., Santa Fe. NM 87505

Phone: (505) 476-3460 Fax: (505) 476-3462

# State of New Mexico Energy, Minerals & Natural Resources Department OIL CONSERVATION DIVISION 1220 South St. Francis Dr. Santa Fe, NM 87505

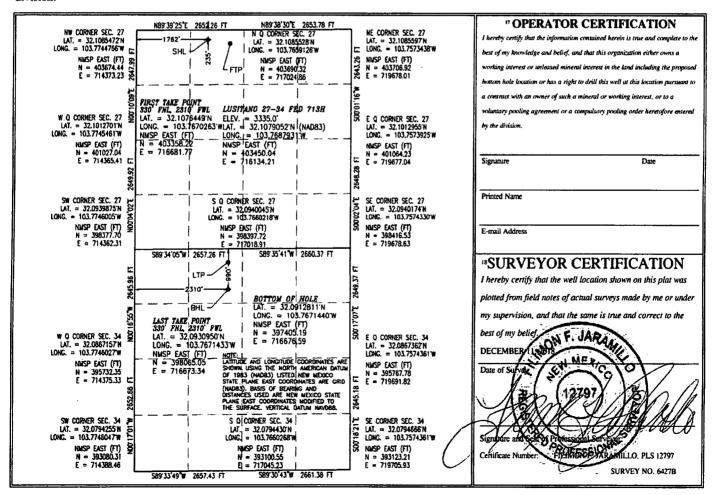
Form C-102
Revised August 1, 2011
Submit one copy to appropriate
District Office

■ AMENDED REPORT

#### WELL LOCATION AND ACREAGE DEDICATION PLAT

s ,	API Numbe	r		<sup>2</sup> Pool Co	ode	³ Pool Name					
<sup>4</sup> Property (					° Well Number 713H						
'OGRID 1	· .		DEV		° Elevation						
				· · · · · · · · · · · · · · · · · · ·	" Surface	Location					
UL or lot no.	Section 27	Townshi 25 S	P Range	Lot ldn	Feet from the 235	North/South line NORTH	Feet from the 1762	East/West line WEST	County EDDY		
			<sup>11</sup> Во	ttom Ho	ole Location I	f Different Fro	m Surface				
UL or lot no.	Section 34	Townshi 25 S	.   .	Lot Idn	Feet from the	North/South line NORTH	Feet from the 2310	East/West line WEST	County EDDY		
12 Dedicated Acres	<sup>13</sup> Joint o	r Infill	"Consolidation	Code 15 (	Order No.						

No allowable will be assigned to this completion until all interests have been consolidated or a non-standard unit has been approved by the division.



1625 N. French Dr., Hobbs, NM 88240 Phone: (575) 393-6161 Fax: (575) 393-0720 District II 811 S. First St., Artesia, NM 88210 Phone: (575) 748-1283 Fax: (575) 748-9720 District III 1000 Rio Brazos Road, Aztec, NM 87410 Phone: (505) 334-6178 Fax: (505) 334-6170 District IV 1220 S. St. Francis Dr., Santa Fe. NM 875105

Phone: (505) 476-3460 Fax: (505) 476-3462

**Dedicated Acres** 

13 Joint or Infili

4 Consolidation Code

District I

## State of New Mexico Energy, Minerals & Natural Resources Department OIL CONSERVATION DIVISION 1220 South St. Francis Dr. Santa Fe, NM 87505

Form C-102 Revised August 1, 2011 Submit one copy to appropriate District Office

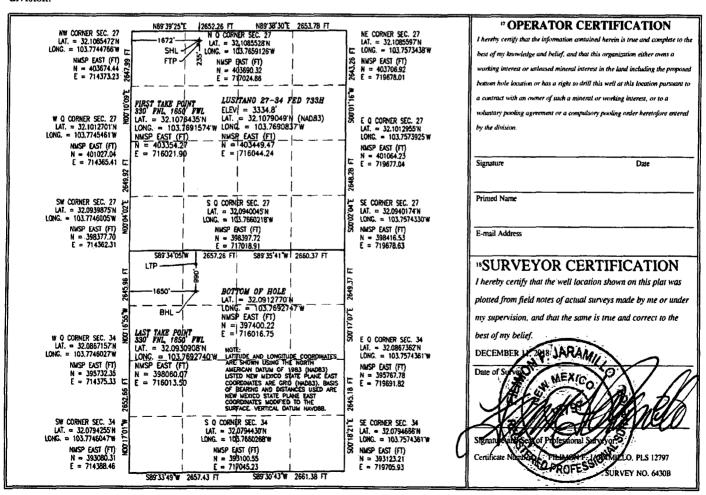
☐ AMENDED REPORT

#### WELL LOCATION AND ACREAGE DEDICATION PLAT

1	API Number Pool Code Pool Name									
' Property	Code		<sup>5</sup> Property Name LUSITANO 27-34 FED							
'OGRID 6137			Operator Name DEVON ENERGY PRODUCTION COMPANY, L.P.							
					» Surface	Location				
UL or lot no.	Section 27	Township 25 S	Range 31 E	Lot Idn	Feet from the 235	North/South line NORTH	Feet from the 1672	East/West line WEST	County EDDY	
			" Bo	ttom Hol	e Location I	Different Fro	m Surface			
UL or lot no. C	Section 34	Township 25 S	Range 31 E	Lot Idn	Feet from the 990	North/South line NORTH	Feet from the 1650	East/West line WEST	County EDDY	

No allowable will be assigned to this completion until all interests have been consolidated or a non-standard unit has been approved by the division.

15 Order No.



La Contraction of the Contractio		
8 <sup>32</sup> 25S - 31E - 28	25S - 3	1E - 27
Poker Lake Unit	Lusitano Spacing Unit	
25S - 31E - 33	25S - 3	1E - 34





RTO Energy fra Enisc W4 4A 175 22717 Soringw body N Diez Filwy String TX 77387 1425 832 025 3994 : Greek Phyrie Siake\_mundiedf noorargy com

December 6, 2018

Devon Energy Production Company, L.P. Attn: Tim Prout 333 W. Sheridan Ave; Oklahoma City, OK 73102

Re: Request for Weiver of Objection: Non-Standard Spacing Unit or Units
Any combination of the SW 4 SW/4 of Section 22, W/2 of Section 27, W/2 W/2 of Section
34. 1-25 South, R-31 East and W/2 NW/4 of Section 3, T-26 South, R-31 East, Eddy County,
New Mexico for wells yet to be named

Dear Mr. Prout.

XTO Permian Operating, LLC intends to apply to the New Mexico Oil Conservation Division for approval of a non-standard splicing, unit or units comprised of a combination of the SW(4-SW(4-of Section 22, W/2-W/2 of Section 37, W/2-W/2 of Section 34, T-25 South, R-31 East and W/2-NW(4-of Section 3, T-26 South, R-31 East, Eddy County, New Mexico. The terrange is expected to be placed in the Purple Sager, Wolfcamp Pool (Pool Code 98820). Accordingly, the proposed specing unit or units are non-standard because they do not include all-or parts of the E-2-W/2, NW(4-SW(4) and SW(4-NW), 4 of Section 22, F/2-W/2 of Section 27 and the NE/4-NW/4 of Section 34, T-25 South, R-31 East and E/2-W/2 and W/2-SW(4-of Section 3, T-26 South, R-31 East, Eddy County, New Mexico.

XTO respectfully requests that Devon Energy Production Company, L.P. wrive any objection to the non-standard spacing unit or units. Please indicate your agreement to wrive any objection to formation of one or more non-standard spacing units by having an authorized party date and execute both copies of this letter in the spaces provided below on behalf of your company. Please return one executed copy to the attention of Blake Huesse at the address listed above.

Should you have any questions, please do not hevitate to contact me directly at \$32-625-3994

Thank you in advance for your prompt attention to this matter

Sincerely,

XTO Permian Operating, LLC

Design Energy Production Company, L.P. hereby waives its right to object to the application of \$100 ft = 7 min Operating. LLC for an administrative order from the New Mexico Oil Grands and Company of Section 27 of Section 27, W. 2 W. 2 of Section 27, W. 2 W. 2 of Section 27, W. 2 W. 2 of Section 28, T-25 South, R-31 East, Eddy

County.

89:

10 July 2-1--

DATE

An Exponition I Subjectory

EXHIBIT



Devon Energy Production Company. L.P. Tim Prout, Landman 333 West Sheridan Avenue Oklahoma City, OK 73102

405 552 6113 Phone www.devonenergy.com

December 10, 2018

XTO Permian Operating, LLC Attn: Blake Hueske 22777 Springwoods Village Pkwy. Spring, TX 77389-1425

Re:

Request for Waiver of Objection: Non-Standard Spacing Unit E/2 W/2 of Sec. 27 and NE/4 NW/4 Sec. 34, T-25 South, R-31 -East, Eddy County, New Mexico Lusitano 27-34 Fed 733H

Dear Mr. Hueske:

Devon Energy Production Company, L.P. has applied to the New Mexico Oil Conservation Division for approval of a non-standard spacing unit comprised of the E/2 W/2 of Section 27 and NE/4 NW/4 of Section 34, Township 25 South, Range 31 East, Eddy County, New Mexico. The acreage has been placed in the Purple Sage; Wolfcamp Pool (Pool Code 98820). Accordingly, the proposed spacing unit is non-standard because it does not include the W/2 W/2 of Section 27 and NW/4 NW/4 of Section 34.

Devon respectfully requests that XTO Permian Operating, LLC waive any objection to the nonstandard spacing unit. Please indicate your agreement to waive any objection to formation of a nonstandard spacing by having an authorized party date and execute both copies of this letter in the spaces provided below on behalf of your company. Please return one executed copy to the attention of Tim Prout at the address listed below.

Should you have any questions, please do not hesitate to contact me directly at 405-552-6113. Thank you in advance for your prompt attention to this matter.

Sincerely.

Devon Energy Production Company, L.P.

Tim Prout Landman

Blake Hueske Page 2 December 10, 2018

XTO Permian Operating, LLC hereby waives its right to object to the application of Devon Energy Production Company, L.P. for an administrative order from the New Mexico Oil Conservation Division approving Devon's application for a non-standard spacing unit comprised of the E/2 W/2 of Section 27 and NE/4 NW/4 of Section 34, Township 25 South, Range 31 East, Eddy County, New Mexico.

BY:\_\_

ITS: Sr. Staff Lardner

DATE: 12 -10-18



### **Shipment Confirmation Acceptance Notice**

### Mailer Action

Note to Mailer: The labels and volume associated to this form online, must match the labeled packages being presented to the USPS® employee with this form.

Devon Energy Lusitano wells CM# 41132.0002 20181213 **BLM** 

Shipment Date:	12/13/2018
Shipped From:	
Name:	HOLLAND & HART LLP
Address:	110 N GUADALUPE ST # 1
Citv:	SANTA FE
State:	

Type of Mail	Volume
Priority Mail Express®*	
Priority Mail®	0
First-Class Package Service®	
Returns	
International*	
Other	1
Total	1

<sup>\*</sup>Start time for products with service guarantees will begin when mail arrives at the local Post Office™ and items receive individual processing and acceptance scans.

### B. USPS Action

Note to RSS Clerk:

- 1. Home screen > Mailing/Shipping > More
  2. Select Shipment Confirm
  3. Scan or enter the barcode/lahel pumber
  4. Scan by Scan or enter the barcode/lahel pumber
  5. Scan or enter the barcode/lahel pumber
  6. Scan or enter the barcode/lahel pu
- Scan or enter the barcode/label number from PS Form 5630
   Confirm the volume count message by selecting Yes or No
   Select Pay and End Visit to complete transaction

USPS EMPLOYEE: Please scan upon pickup or receipt of mail. Leave form with customer or in customer's mail receptacle.

**USPS SCAN AT ACCEPTANCE** 

9275 0901 1935 6200 0011 7546 01



Name and Address of	Sender	Check type of mail or service														
المسالة فالمسالة	n	☐ Adult Signature Required	☐ Priority Mail Express													
Holland & Hart LL		☐ Adult Signature Restricted Delivery	/ □ Registered Mail	Aff	ix Stam	n Here										
110 N Guadalupe Santa Fe NM 875	01	☑ Certified Mail	Affix Stamp Here (if issued as an international													
Santa re ivivi 6/5	O I	certificate of mailing or for														
		☐ Certified Mail Restricted Delivery ☐ Collect on Delivery (COD)	Merchandise  ☐ Signature Confirmation			pies of thi										
		☐ Insured Mail	☐ Signature Confirmation	Postmark with Date of Receipt.												
		☐ Priority Mail	Restricted Delivery													
USPS Tracking	/Article Number	Addressee (Name, Street, City	✓ State & ZIP Code™)	Postage	(Extra	Handling	Actual Value	Insured	Due	ASR	ASRD	RD	RR	sc	SCRD	SH
COT C Trucking	,,,,,,,,,,,,,,,,,,,,,,,,,,,,,,,,,,,,,,,	, viadiosos (viamo, Suosi, Su	,, 51415, 41211 5545 )	Collago	Service)	Charge	if Registered	Value	Sender if	Fee	Fee	Fee	Fee	Fee	Fee	Fee
				ļ	Fee				COD							
1. 9214 8901 9403 83	376 3629 33	NM BLM Carlsbad District Offices 620 E Greene St	Carlsbad NM	3.52	3.45	ļ							1.50		ŀ	
		88220														Ì
						Φ										
						=										
				]		value									ļ	
						.⊆										
						0								ľ		Ì
						00									Delivery	
						O,					0				Q)	
				1		\$50,					.≥					
				1		<u> </u>				þ	Deliver			<b>E</b>	0	
				1		over	)			<u>.</u>	1			.0	cted	Ì
										Required	Restricted	Deliver	بيد	onfirmation	See.	වු
				1		ลาด	1			ě	ಕ	.≥	l <del>g</del>	E	S	
						ଟ	1			LLC.	îri	e	Ce	iii	œ	ם
				1		Registered				Signature	es		Receipt	ဝ	nfirmation Restr	Handling
						ē ē				311		ő	F 25-53	<del>-0- </del>	<del>.</del> 2	[
				1		St				Ë	5	ಕ್ಷ	L	9	20	<u>.a</u>
				1	1	ကြွ				5	ţ	ا ت:	Return	2	5	မ
						&				رن	Signature	estricte	œ	nature	=	Special
						<u> </u>	<del>                                     </del>			Adult	<u>5</u>	œ		Sig	उ	
				1						<b>₽</b> d	S			တ		- 1
				ŀ	1	<u>o</u>					#				<u> </u>	i
			<del></del>	•		<u>5</u>					Adult	l			ature	
				· · · · · · · · · · · · · · · · · · ·		Charge	<del> </del>				~		-		2	
				1		C									Sign	
				}	1	D D			1			] '		]	S)	1
				-	ĺ	≟										
				<del>                                     </del>		Handling	<del> </del>				ļ					
				{	l	<u>@</u>									l	ļ
				1	1									[		
				1					1							
Total Number of Pieces	Total Number of Pieces	Postmastas Dos (Alares - 5	anning ample (22)	<b> </b>	<u> </u>	L	L		L		L					
Listed by Sender	Received at Post Office	Postmaster, Per (Name of r	eceiving employee)	1												
_ · -,····		1														