LOGGED IN 7/18/06

NSL

APP NO. 0 TD.5061993575

ABOVE THIS LINE FOR DIVISION USE ONLY

NEW MEXICO OIL CONSERVATION DIVISION

- Engineering Bureau -1220 South St. Francis Drive, Santa Fe, NM 87505



Kay.Maddox@yahoo.com

e-mail Address

		ADMINISTRATIVE APPLICATION CHECKLIST	•
ТНІ	S CHECKLIST IS N	IANDATORY FOR ALL ADMINISTRATIVE APPLICATIONS FOR EXCEPTIONS TO DIVISION RULE WHICH REQUIRE PROCESSING AT THE DIVISION LEVEL IN SANTA FE	S AND REGULATIONS
Applic	[DHC-Dow		nmingling] ement]
[1]	TYPE OF AF	PLICATION - Check Those Which Apply for [A] Coation - Spacing Unit - Simultaneous Dedication XX	2006 JUL 17 PM 2 20
[2]	NOTIFICAT [A] [B] [C] [D] [E] [F]	TION REQUIRED TO: - Check Those Which Apply, or □ Does Not Apply Working, Royalty or Overriding Royalty Interest Owners XX Offset Operators, Leaseholders or Surface Owner □ Application is One Which Requires Published Legal Notice □ Notification and/or Concurrent Approval by BLM or SLO U.S. Bureau of Land Management - Commissioner of Public Lands, State Land Office □ For all of the above, Proof of Notification or Publication is Attached, a □ Waivers are Attached	
[3]		CURATE AND COMPLETE INFORMATION REQUIRED TO PROCE ON INDICATED ABOVE.	ESS THE TYPE OF
[4] approva applica	al is accurate a tion until the re	TION: I hereby certify that the information submitted with this application found complete to the best of my knowledge. I also understand that no action with quired information and notifications are submitted to the Division.	ll be taken on this
<u>Kay Madd</u> Print or		Statement must be completed by an individual with managerial and/or supervisory capa April 1	7/13/2006 Date

July 13, 2006

Mr. Michael Stogner New Mexico Oil Conservation Division Engineering Bureau 1220 South St. Francis Drive Santa Fe, NM 87505

Re:

Application for Administrative Non-Standard Location Order for:

Rubicon Oil and Gas, LLC Overshot State 10 #1 API # 30-015-21639 2141 FSL & 656 FEL Section 10, T21S, R25E, Unit Ltr I Eddy County, NM Wildcat Morrow

underignated Catchew Draw Morrow

Dear Mr. Stogner,

Rubicon Oil and Gas, LLC requests that a non-standard location order be issued for the above listed well. The well was originally drilled by Cotton Petroleum Corporation as the State LG 2727, at a standard location of 1980 FSL & 660 FEL. The well never produced and was plugged as a dry hole January 1, 1976. Rubicon proposes to re-enter this well and try to complete the Morrow. Rubicon had the well re-surveyed in April 2006 and the well footages have determined that the well is now at a non-standard location.

Rubicon Oil and Gas respectfully requests that an administrative non-standard location order be granted for this well. The operator would be utilizing an existing wellbore that was previously permitted and drilled at a standard location, to test for commercial oil reserves.

The offset operators have been notified. See attached verification.

Sincerely,

Kay Maddox - Regulatory Agent

(432) 638-8475

Kay.Maddox@yahoo.com

MO. OF COPIES RECE	IVED		4									Form C		
DISTRIBUTIO	N		_									Superse	des Old nd C-103	
SANTA FE			_	N	EW ME	XICD O	IL CON	SERVAT	ION COM	AISSIOI	N		na C-103 • 1-1-65	ı
FILE			7											
U.S.G.S.			1							c		5a. Indicate	Type of	Lease
LAND OFFICE			1				Pic v		-,,			State X		Fee [
OPERATOR	i		1									5. State Oil		ecse No
			j									LG27		
		C1 11 15 1			4 4 4 1 2							Tille	m	mm
(DO NOT USE 1	THIS FOR	SUNDA M FOR PR	CY NU	TO DRIL	L OR TO	DEEPEN	OR PLUG	N WELLS	BIFFERPAT	RES ERV	oir.			
1. 01L	GAS WELL											7. Unit Agre	ement N	ame
2. Name of Operator	WELL	LXI	ОТН	ER.			 					8, Form or I	.ease Na	me
Cotton P	atro	Jaum	Corr	oorai	t i on							1	e LG	
3. Address of Operator		ream	2011	MIA	<u> </u>							9. Well No.	<u>C 11G</u>	2121
-		_ _		3 ± 1	L			_a m.	~··~~ '	7070	,	1		
816 Buil	aing	OI T	ine s	outi	nwes	t, M	<u>101a</u>	na, T	exas	7970	<u> 1</u>	1		
4. Location of Well										_		10. Field an	•	
UNIT LETTER	<u> </u>	<u>_ 1</u> 9) 80	FEET	FROM '	THE S	outh	LINE A	. 660)	_ FEET FROM	Undesi	gnate	ed Morr
													IIII	IIIIIII
THE East	LN	NE. SECTI	on 10)	T 01	WNSHIP	21-	s .	NGE 25	5-E		MMM	(((()	/////////
											(R M F M .	IIIIII	/////	
THITTINITY	1111	IIII	7777	15.1	Elevatio	on (Show	whether	DF, RT,	GR, etc.)			12. County		///////
	/////	./////	11111.	\mathcal{F}	3339	' GL						Eddy		
16,	7777	77777	77777											
						ro inai	cate I	vature o	f Notice	_	ort or Oth			
N	NOTICE	E OF IN	ITENT	ION T	0:			ł		SUB	SEQUENT	REPORT	OF:	
	_													
PERFORM REMEDIAL WO	ик []				PLUG A	ND ABAND	ON	REMEDIA	LWORK			A	LTERING C	CASING
TEMPORARILY ABANDON		•						COMMEN	CE DRILLING	OPHS.		PI	UG AND A	BANDONMENT
PULL OR ALTER CASING					CHANGE	PLANS		CASING T	EST AND CE	MENT J	a. []			
								OTHE	R		_			1
OTHER														l
								(
17. Describe Proposed	or Com;	pleted Op	erations	(Clearl	y state	all perti	nent det	ails, and g	ive pertine	nt dates	, including	estimated date	of start	ing any propos
work) SEE RULE	1103.					•	て	D 10'	700				•	
1/1-76 - 0	cant i	ioned	wel	1 ws	as n	ermar	ent	Iv bli	naaed	hy I	allib	irton C	~ +}	nie
												# K-55		
											the h			
													he ho	
			a w/	9.4	fgal	• muc	ı and	the	TOTIC	MTU	g cemer	nt plug	s wer	re
S	spott		_						30 -			REI	EI	VED
		35		Cla	iss (Nea	at ce	ement			LO,300			
			sx.	"		r, 11		**			8,450			
		35		"		. 11		11			7,400		113	1976
		35	sx.	11) (11 11		11			5,000	1	-	
		35	sx.	**) (11 11		11			3,440		. ~ .	-
		45		67		t 11		11			2,135		I. C. (
		10		11		17 79		11			surfa		BIA, OI	FFICE
п	The 3			nad	hae	heer		ared		_		e pits v		ho
														ne
1	.evel	.ea 1	11 OO.	-90	uays	s WNE	n tr	тей из	ive su	TITC	:TeurT]	dried	,	
												, · .	77 July 1	
												1	". z	
												1 4	, ,,,	7 -
												1	- "	• •
		<u></u>												
8. I hereby certify that	the info	rmation e	bove is	true and	d compl	ete to th	e best o	my knowl	edge and b	elief.				•
1. 0	^	/ ,	/	//										
8//		111.	The state of the s				. Div	ision	Prod	ucti	on Mar	· DATE]	/8/7	6
IGNED //	-b'	~ # #	<u></u>			TITL						- DATE	-/ -/ /	<u> </u>
	1.	120	_											
PPROVED BY	42.	<u>-71.</u>	Cine	_ ومسرت		TITLE	·					DATE		

CONDITIONS OF APPROVAL, IF ANYI

District I

1625 N. French Dr., Hobbs, NM 88240

District.II

1301 W. Grand Avenue, Artesia, NM 88210

District III

1000 Rio Brazos Rd., Aztec, NM 87410

District IV

State of New Mexico Energy, Minerals & Natural Resources Department OIL CONSERVATION DIVISION 1220 South St. Francis Dr.

Santa Fe, NM 87505

Form C-102 Revised October 12, 2005 Submit to Appropriate District Office State Lease - 4 Copies

Fee Lease - 3 Copies

1220 S. St. Francis	Dr., Santa r	e, NM 5/:	305					L. AMENL	JED REPORT		
			WELL LO	OCATIO	N AND ACRI	EAGE DEDICA	ATION PLAT	1			
17	API Number	r		² Pool Code	:		³ Pool Name	2			
30-	015-216	39					Wildcat Mo	rrow			
⁴ Property Code				⁵ Property Name					Well Number		
				0	VERSHOT S	TATE 10			1		
⁷ OGRID I	Vo.				⁸ Operator N	ame		' EI	levation		
194266				Ru	ibicon Oil and	3.	3350'				
					¹⁰ Surface I	ocation					
UL or lot no.	Section	Township	p Range	Lot Idn	Feet from the	North/South line	Feet from the	East/West line	County		
1	10	21-S	25-E		2141	South	656	East	Eddy		
			¹¹ B	ottom Ho	ole Location If	Different From	Surface				
UL or lot no.	Section	Township			Feet from the	North/South line	Feet from the	East/West line	County		
12 Dedicated Acres	J ¹² Joint o	r Infill	¹⁴ Consolidation	Code 15 Or	rder No.						
320											

No allowable will be assigned to this completion until all interests have been consolidated or a non-standard unit has been approved by the division.

17 OPERATOR CERTIFICAT I hereby certify that the information contained herein is true complete to the best of my knowledge and belief, and that the organization either owns a working interest or unleased mi interest in the land including the proposed bottom hole local right to drill this well at this local including interest, or to a contract owner of such a mineral or working interest, or to a voluntal agreement or a compulsory pooling order heretofore entered division. Signature Natural Machdox 7/3/2006 Printed Name	ed herein is true and ief, and that this or unleased mineral ottom hole location or has a at to a contract with an or to a voluntary pooling
complete to the best of my knowledge and belief, and that the organization either owns a working interest or unleased my interest in the land including the proposed bottom hole local right to drill this well at this location pursuant to a contract owner of such a mineral or working interest, or to a voluntal agreement or a compulsory pooling order heretofore entered division. Signature Date	ief, and that this or unleased mineral outom hole location or has a nt to a contract with an or to a voluntary pooling
organization either owns a working interest or unleased minterest in the land including the proposed bottom hole local right to drill this well at this location pursuant to a contract owner of such a mineral or working interest, or to a voluntal agreement or a compulsory pooling order heretofore entered division. Signature Date Computer Date Date	or unleased mineral ottom hole location or has a at to a contract with an or to a voluntary pooling
interest in the land including the proposed bottom hole local right to drill this well at this location pursuant to a contract owner of such a mineral or working interest, or to a voluntal agreement or a compulsory pooling order heretofore entered division. Aug. Maddiax Date Date Signature Date Signature Date Signature Date Signature Signa	ottom hole location or has a at to a contract with an or to a voluntary pooling
right to drill this well at this location pursuant to a contract owner of such a mineral or working interest, or to a volunta agreement or a compulsory pooling order heretofore entere division. Signature Date Kay Maddax 7/3/2006	nt to a contract with an or to a voluntary pooling
owner of such a mineral or working interest, or to a voluntal agreement or a compulsory pooling order heretofore entered division. Signature Date Company Comp	or to a voluntary pooling
agreement or a computacry pooling order heretofore enteredivision. Signature Kay Maddox 7/3/2006	
division. Signature Kay MaddoX Date Kay Maddox 7/3/2006	reassore entered by the Oute
Kay Maddox Signature Kay Maddox 7/3/2006	<u>LOX</u>
	2006
<u></u>	
18 SURVEYOR CERTIFICA I hereby certify that the well location shown on was plotted from field notes of actual surveys n or under my supervision, and that the same is to correct to the best of my belief.	n shown on this plat al surveys made by me
Date of Survey	
Signature and Seal of Professional Surveyor. 2141' Cartificate Number	yca:.
The state of the s	

Notification Of Offset Operators:

Devon Energy Corporation 20 N Broadway Oklahoma City, OK 73102

Marbob Energy PO Box 227 Artesia, NM 88211

Bureau Of Land Management PO Box 27115 Santa Fe, NM 87502

Surface Owner:

New Mexico State Land Office PO Box 1148 Santa Fe, NM 87504

The above listed parties have been sent by certified mail a copy of this Non-standard location order application on this the 13th day of July, 2006.

Kay Maddox-Regulatory Agent

U.S. Postal Servicer

CERTIFIED MAILTM RECEIPT
(Domestic Mail Only; No Insurance Coverage Provided)

For delivery information visit our website at www.usps.coms

Postage \$

Certified Fee

Return Receipt Fee (Endorsement Required)

Restricted Delivery Fee (Endorsement Required)

Total Postage & Fees \$

Sent To BLM POBOX 27 11 5

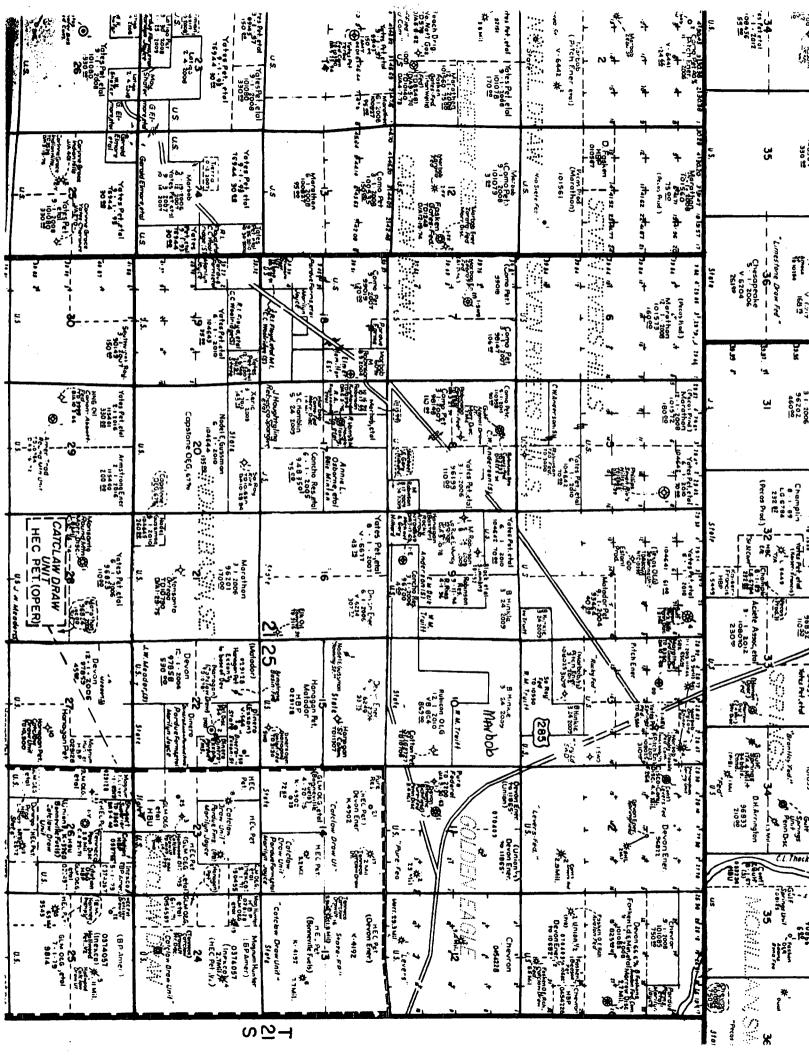
Street, Apr. No.; or PO Box No.

City, State, ZIP+4 Scanta FC, NM § 750 2-

4077	U.S. Postal Servicetta CERTIFIED MAILTM RECEIPT (Domestic Mail Only; No Insurance Coverage Provided)							
	For delivery information visit our website at www.usps.com _®							
974	() fine fair	ICIAL	. US					
m	Postage	\$						
105	Certified Fee		. Restments					
000	Return Receipt Fee (Endorsement Required)		Postmark Here					
1160	Restricted Delivery Fee (Endorsement Required)							
	Total Postage & Fees	\$.						
7005	Sent To NM	State Land	1 office					
, <u>~</u>		BOX 1148	<i>W</i>					
	City, State, ZIP+4	enta te, NA	n87504					
	PS Form 3800, June 200	2	See Reverse for Instructions					

4055	(Damagtic Mail Of	ervice™ MAIL™ REC nly; No Insurance C tion visit our website	at www.usps.com _®
93.4 	Car from the	16 4 W E 10 E 10 E	
E,	Postage	\$	
0.5	Certified Fee		Postmark
000	Return Receipt Fee (Endorsement Required)		Here
1160	Restricted Delivery Fee (Endorsement Required)		
7	Total Postage & Fees	\$	
7005	Sent To Ma	rbob Energ	,
•	or PO Box No. City, State, ZIP+4	10 Box 22 7 littesia, N	m 88211
		11/162101 1.	See Reverse for Instructions

4062	U.S. Postal ServiceTM CERTIFIED MAILTM RECEIPT (Domestic Mail Only; No Insurance Coverage Provided) For delivery Information visit our website at www.uaps.come							
91,4	Company to	e 2	C	::	A	Ĺ.	U 5 E	
m	Postage	\$						
0005	Certified Fee					7	_	
	Return Receipt Fee (Endorsement Required)					٦	Postmark Here	
1160	Restricted Delivery Fee (Endorsement Required)							
	Total Postage & Fees	\$						
7005	Sent To							
Ö	LEVIN	?	Eh	en	au	12	CY O	
1-	Street, Apt. No.; or PO Box No.) h/	1	$\tilde{\mathcal{Q}}$	VO	0 d	mp lway	
	City, State, ZIP+4 OK	ah	iGn	1)	(')	h,	6K 73102	
	PS Form 3800, June 200	_		Ħ			See Reverse for Instructions	



FRUM: MADDUK UIL PRUPERTIES, Inc. FAK NU. : 1226835168 Aug. 17 2006 01:11PM P1

August 17, 2006 FAX to: (505) 476-3462

Attention Mr. David K Brooks

August 17, 2006 FAX to: (505) 476-3462

Attention Mr. David K Brooks

5 pages including cover

Concerning:

Rubicon Oil & Gas, LLC Overshot State 10 #1 API # 30-015-21639 Section 10, T21S, R25E, Unit Ltr I Eddy County, NM

NSL Application # pTDso619935751

Dear Mr. Brooks,

Please see attached documentation. I have notified all the people that hold leases in the N/2 of Section 2. Please let me know as soon as possible if this satisfies the requirements. Thank you!

Kay Maddox (432) 638-8475 kay maddox@yahoo.com August 17, 2006

FAX to: (505) 476-3462

Attention Mr. David K Brooks

5 pages including cover

Concerning:

Rubicon Oil & Gas, LLC Overshot State 10 #1 API # 30-015-21639 Section 10, T21S, R25E, Unit Ltr I Eddy County, NM

NSL Application # pTDso619935751

Dear Mr. Brooks,

Please see attached documentation. I have notified all the people that hold leases in the N/2 of Section 2. Please let me know as soon as possible if this satisfies the requirements. Thank you!

Kay Maddox (432) 638-8475 kay.maddox@yahoo.com Rubicon Oil & Gas, LLC Overshot State 10 #1 API # 30-015-21639 Wildcat Morrow

Notification of offset lease owners in the N/2 of Section 10, T21S, R25E, Eddy County, NM

Pitch Energy Corporation PO Box 304

Artesia, NM 88211-0304

Rick Sell

C/O Riverway Petroleum Partners 3700 Buffalo Speedway, Suite 703

Houston, TX 77098

John D. Pool PO Box 5441 Midland, TX 79704

Thomas Malcolm Wade

11618 Monica Houston, TX 77024

Eram Ali PO Box 81052 Midland, TX 79708

Charles M. Morgan 105 Windridge Circle Midland, TX 79705

Mitchell E. Cheney 14511 Falling Creek Suite 300 Houston, TX 77014 Fred Corey 2602 Terrace Midland, TX 79705

Lynn S. Charuk 705 Riviera Court Midland, TX 79705

Steve Sell PO Box 5061 Midland, TX 79704

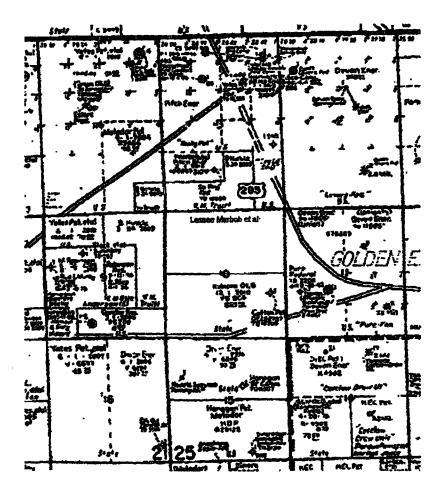
A copy of the Non-standard location application has been sent by certified mail to the above listed parties on this the seventeenth day of August 2006. See attached documentation.

Kay Maddox – Regulatory Agent

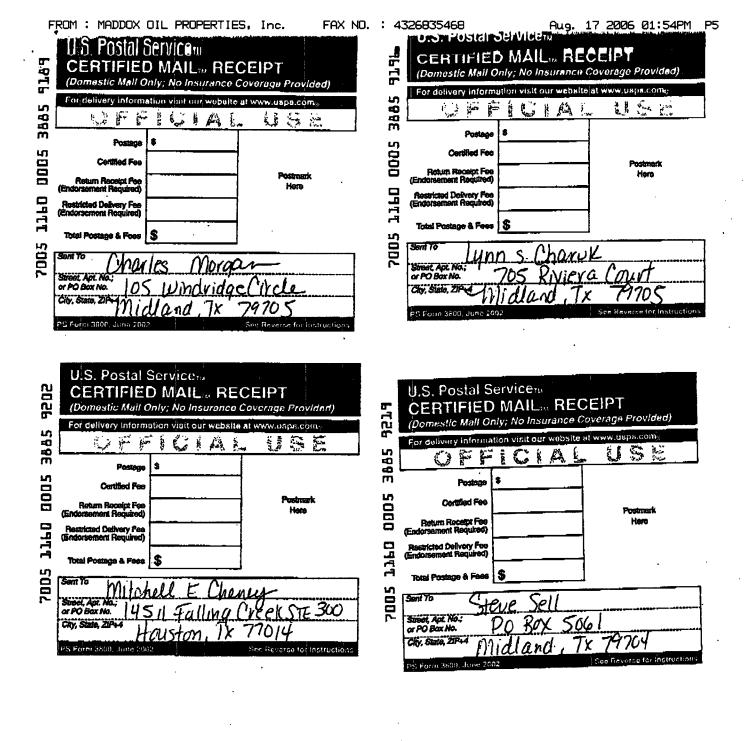
<u>Identification of the interests owner by the persons notified of this application</u> which occasioned their inclusion on the notice list.

Partner and major lessee in the N/2 Section 10 - Marbob Energy, previously notified July 13, 2006

Operator in W/2 Section 11 - Devon Energy, previously notified July 13, 2006



Identification of Offset
Operator/Owners
Rubicon Oil and Gas, LLC
Overshot State 10 #1
Section 10, T-21-S, R-25-E
Eddy County, New Mexico



August 17, 2006 FAX to: (505) 476-3462

RECEIVED

AUG 21 2004

Attention Mr. David K Brooks

5 pages including cover

Oil Conservation Division 1220 S. St. Francis Drive Santa Fe, NM 87505

Concerning:

Rubicon Oil & Gas, LLC Overshot State 10 #1 API # 30-015-21639 Section 10, T21S, R25E, Unit Ltr I Eddy County, NM

NSL Application # pTDso619935751

Dear Mr. Brooks,

Please see attached documentation. I have notified all the people that hold leases in the N/2 of Section 2. Please let me know as soon as possible if this satisfies the requirements. Thank you!

Kay Maddox (432) 638-8475 kay.maddox@yahoo.com Rubicon Oil & Gas, LLC Overshot State 10 #1 API # 30-015-21639 Wildcat Morrow

Notification of offset lease owners in the N/2 of Section 10, T21S, R25E, Eddy County, NM

Pitch Energy Corporation

PO Box 304

Artesia, NM 88211-0304

Midland, TX 79704

John D. Pool

PO Box 5441

Rick Sell

C/O Riverway Petroleum Partners 3700 Buffalo Speedway, Suite 703

Houston, TX 77098

Thomas Malcolm Wade

11618 Monica

Houston, TX 77024

Eram Ali

PO Box 81052

Midland, TX 79708

Fred Corey

2602 Terrace

Midland, TX 79705

Charles M. Morgan 105 Windridge Circle

Midland, TX 79705

Mitchell E. Cheney

14511 Falling Creek Suite 300

Houston, TX 77014

Lynn S. Charuk 705 Riviera Court

Midland, TX 79705

Steve Sell

PO Box 5061

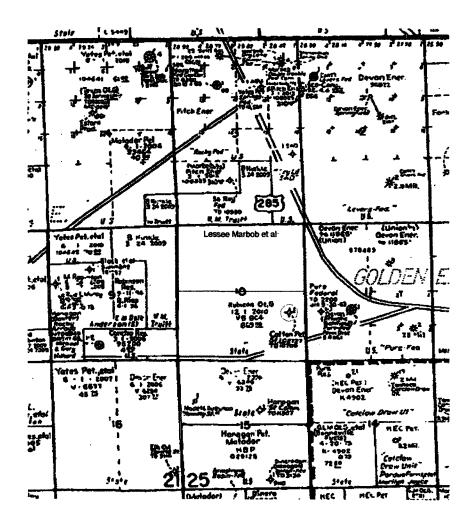
Midland, TX 79704

A copy of the Non-standard location application has been sent by certified mail to the above listed parties on this the seventeenth day of August 2006. See attached documentation.

Identification of the interests owner by the persons notified of this application which occasioned their inclusion on the notice list.

Partner and major lessee in the N/2 Section10 - Marbob Energy, previously notified July 13, 2006

Operator in W/2 Section 11 - Devon Energy, previously notified July 13, 2006



Identification of Offset
Operator/Owners
Rubicon Oil and Gas, LLC
Overshot State 10 #1
Section 10, T-21-S, R-25-E
Eddy County, New Mexico

σ

From: kay maddox [kay.maddox@yahoo.com]

Sent: Wednesday, August 23, 2006 9:52 PM

To: Brooks, David K., EMNRD

Subject: Re: Rubicon Oil and Gas, LLC NSL Application #pTDS0619935751 - Overshot State 10 #1

Dear Mr Brooks - Will you let the Carlsbad office know so they can sign off on the APD?

"Brooks, David K., EMNRD" <david.brooks@state.nm.us> wrote:

Dear Ms. Maddox

I have received the materials sent with your letter of August 17th.

This appears to complete the information needed for this application.

Thanks for your attention.

Very truly yours,

David K. Brooks Assistant General Counsel (505)-476-3450

Confidentiality Notice: This e-mail, including all attachments is for the sole use of the intended recipient(s) and may contain confidential and privileged information. Any unauthorized review, use, disclosure or distribution is prohibited unless specifically provided under the New Mexico Inspection of Public Records Act. If you are not the intended recipient, please contact the sender and destroy all copies of this message. -- This email has been scanned by the Sybari - Antigen Email System.

Yahoo! Messenger with Voice. Make PC-to-Phone Calls to the US (and 30+ countries) for 2¢/min or less.

From: Brooks, David K., EMNRD

Sent: Monday, August 21, 2006 2:35 PM

To: 'kay maddox'

Subject: Rubicon Oil and Gas, LLC NSL Application #pTDS0619935751 - Overshot State 10 #1

Dear Ms. Maddox

I have received the materials sent with your letter of August 17th.

This appears to complete the information needed for this application.

Thanks for your attention.

Very truly yours,

David K. Brooks Assistant General Counsel (505)-476-3450

From: kay maddox [kay.maddox@yahoo.com]

Sent: Thursday, August 17, 2006 8:47 PM

To: Brooks, David K., EMNRD

Subject: RE: Rubicon Oil and Gas, LLC NSL Application #pTDS0619935751 - Overshot State 10 #1

Thank you very much!

"Brooks, David K., EMNRD" <david.brooks@state.nm.us> wrote:

Dear Ms Maddox

Yes, I did receive the FAX. It appears to contain all the information that I requested.

I will calendar this application for processing on September 6.

Thank you,

David K. Brooks Assistant General Counsel (505)-476-3450

From: kay maddox [mailto:kay.maddox@yahoo.com]

Sent: Thursday, August 17, 2006 2:33 PM

To: Brooks, David K., EMNRD

Subject: RE: Rubicon Oil and Gas, LLC NSL Application #pTDS0619935751 - Overshot State 10 #1

Dear Mr. Brooks,

I sent you a fax about an hour ago - did you receive it? Is it what you wanted? I also sent a hard copy. Let me know - thank you!

Kay Maddox

"Brooks, David K., EMNRD" <david.brooks@state.nm.us> wrote:

Dear Ms Maddox

Thanks

Either e-mail or fax delivery will be ok. The Division's FAX number is (505)-476-3462. Indicate on the cover sheet that it is to go to me.

Very truly yours,

David K. Brooks Assistant General Counsel (505)-476-3450 From: kay maddox [mailto:kay.maddox@yahoo.com]

Sent: Wednesday, August 16, 2006 9:58 AM

To: Brooks, David K., EMNRD

Subject: RE: Rubicon Oil and Gas, LLC NSL Application #pTDS0619935751 - Overshot State 10

#1

Dear Mr. Brooks,

Thank you for the clarification - can I email you a map attachment identifying them or fax it to you? If so, what fax number?

"Brooks, David K., EMNRD" <david.brooks@state.nm.us> wrote:

Dear Ms Maddox:

We need documentation showing compliance with the applicable provisions of Rule 1210.A(2).

At location stated in your application, this well encroaches towards both the North half of Section 10 and the West half or South half of Section 11. That means you were required to notify the operators of each of those units, or, if there is no operator, the oil and gas lessees (or if there is no lessee, the mineral owner[s]). Your application states that you noticed Devon, Marbob and BLM. I assume that these were the people you were required to notify, but you application does not document this, in that it does not say that any of the noticed entities is the operator of the N/2 10, the lessee or the S/2 11, or whatever. This is the information that I want.

Please feel free to call me if you have questions.

Very truly yours,

David K. Brooks Assistant General Counsel (505)-476-3450

From: kay maddox [mailto:kay.maddox@yahoo.com]

Sent: Tuesday, August 15, 2006 2:08 PM

To: Brooks, David K., EMNRD

Subject: Re: Rubicon Oil and Gas, LLC NSL Application #pTDS0619935751 - Overshot

State 10 #1

Mr Brooks - I am not clear as to what you are asking for. Are you asking for a list of the the working/royalty/override interest owners from the operator/lessor of the offset acreage?

"Brooks, David K., EMNRD" <david.brooks@state.nm.us> wrote:

Dear Ms. Maddox

We are in receipt of the referenced application.

In order to complete our processing of this application, we need the following information:

Identification of the interests owner by the persons notified of this application which occasioned their inclusion on the notice list. This information is needed to document compliance with the applicable notice requirements of OCD Rule 1210.

Thanks for your cooperation.

David K. Brooks Assistant General Counsel david.brooks@state.nm.us (505)-476-3450

Confidentiality Notice: This e-mail, including all attachments is for the sole use of the intended recipient(s) and may contain confidential and privileged information. Any unauthorized review, use, disclosure or distribution is prohibited unless specifically provided under the New Mexico Inspection of Public Records Act. If you are not the intended recipient, please contact the sender and destroy all copies of this message. -- This email has been scanned by the Sybari - Antigen Email System.

Falk is cheap. Use Yahoo! Messenger to make PC-to-Phone calls. Great rates starting at 1¢/min.

Confidentiality Notice: This e-mail, including all attachments is for the sole use of the intended recipient(s) and may contain confidential and privileged information. Any unauthorized review, use, disclosure or distribution is prohibited unless specifically provided under the New Mexico Inspection of Public Records Act. If you are not the intended recipient, please contact the sender and destroy all copies of this message. -- This email has been scanned by the Sybari - Antigen Email System.

Do you Yahoo!?

Next-gen email? Have it all with the all-new Yahoo! Mail Beta.

Confidentiality Notice: This e-mail, including all attachments is for the sole use of the intended recipient(s) and may contain confidential and privileged information. Any inauthorized review, use, disclosure or distribution is prohibited unless specifically provided under the New Mexico Inspection of Public Records Act. If you are not the intended recipient, please contact the sender and destroy all copies of this message. -- This email has been scanned by the Sybari - Antigen Email System.

Do you Yahoo!?

Next-gen email? Have it all with the all-new Yahoo! Mail Beta.

Confidentiality Notice: This e-mail, including all attachments is for the sole use of the intended recipient(s) and may contain confidential and privileged information. Any unauthorized review, use, disclosure or distribution is prohibited unless specifically provided under the New Mexico Inspection of Public Records Act. If you are not the intended recipient, please contact the sender and destroy all copies of this message. -- This email has been scanned by the Sybari - Antigen Email System.

Jet your email and more, right on the new Yahoo.com

From: kay maddox [kay.maddox@yahoo.com]

Sent: Wednesday, August 16, 2006 9:58 AM

To: Brooks, David K., EMNRD

Subject: RE: Rubicon Oil and Gas, LLC NSL Application #pTDS0619935751 - Overshot State 10 #1

Dear Mr. Brooks,

Thank you for the clarification - can I email you a map attachment identifying them or fax it to you? If so, what fax number?

"Brooks, David K., EMNRD" <david.brooks@state.nm.us> wrote:

Dear Ms Maddox:

We need documentation showing compliance with the applicable provisions of Rule 1210.A(2).

At location stated in your application, this well encroaches towards both the North half of Section 10 and the West half or South half of Section 11. That means you were required to notify the operators of each of those units, or, if there is no operator, the oil and gas lessees (or if there is no lessee, the mineral owner[s]). Your application states that you noticed Devon, Marbob and BLM. I assume that these were the people you were required to notify, but you application does not document this, in that it does not say that any of the noticed entities is the operator of the N/2 10, the lessee or the S/2 11, or whatever. This is the information that I want.

Please feel free to call me if you have questions.

Very truly yours,

David K. Brooks Assistant General Counsel (505)-476-3450

From: kay maddox [mailto:kay.maddox@yahoo.com]

Sent: Tuesday, August 15, 2006 2:08 PM

To: Brooks, David K., EMNRD

Subject: Re: Rubicon Oil and Gas, LLC NSL Application #pTDS0619935751 - Overshot State 10 #1

Mr Brooks - I am not clear as to what you are asking for. Are you asking for a list of the the working/royalty/override interest owners from the operator/lessor of the offset acreage?

"Brooks, David K., EMNRD" <david.brooks@state.nm.us> wrote:

Dear Ms. Maddox

We are in receipt of the referenced application.

In order to complete our processing of this application, we need the following information:

Identification of the interests owner by the persons notified of this application which occasioned their inclusion on the notice list. This information is needed to document compliance with the applicable notice requirements of OCD Rule 1210.

Thanks for your cooperation.

David K. Brooks Assistant General Counsel david.brooks@state.nm.us (505)-476-3450

Confidentiality Notice: This e-mail, including all attachments is for the sole use of the intended recipient(s) and may contain confidential and privileged information. Any unauthorized review, use, disclosure or distribution is prohibited unless specifically provided under the New Mexico Inspection of Public Records Act. If you are not the intended recipient, please contact the sender and destroy all copies of this message. -- This email has been scanned by the Sybari - Antigen Email System.

Talk is cheap. Use Yahoo! Messenger to make PC-to-Phone calls. Great rates starting at 1¢/min.

Confidentiality Notice: This e-mail, including all attachments is for the sole use of the intended recipient(s) and may contain confidential and privileged information. Any unauthorized review, use, disclosure or distribution is prohibited unless specifically provided under the New Mexico Inspection of Public Records Act. If you are not the intended recipient, please contact the sender and destroy all copies of this message. -- This email has been scanned by the Sybari - Antigen Email System.

Do you Yahoo!?

Next-gen email? Have it all with the all-new Yahoo! Mail Beta.

From: kay maddox [kay.maddox@yahoo.com]

Sent: Tuesday, August 15, 2006 2:08 PM

To: Brooks, David K., EMNRD

Subject: Re: Rubicon Oil and Gas, LLC NSL Application #pTDS0619935751 - Overshot State 10 #1

Mr Brooks - I am not clear as to what you are asking for. Are you asking for a list of the the working/royalty/override interest owners from the operator/lessor of the offset acreage?

"Brooks, David K., EMNRD" <david.brooks@state.nm.us> wrote:

Dear Ms. Maddox

We are in receipt of the referenced application.

In order to complete our processing of this application, we need the following information:

Identification of the interests owner by the persons notified of this application which occasioned their inclusion on the notice list. This information is needed to document compliance with the applicable notice requirements of OCD Rule 1210.

Thanks for your cooperation.

David K. Brooks Assistant General Counsel david.brooks@state.nm.us (505)-476-3450

Confidentiality Notice: This e-mail, including all attachments is for the sole use of the intended recipient(s) and may contain confidential and privileged information. Any unauthorized review, use, disclosure or distribution is prohibited unless specifically provided under the New Mexico Inspection of Public Records Act. If you are not the intended recipient, please contact the sender and destroy all copies of this message. -- This email has been scanned by the Sybari - Antigen Email System.

Talk is cheap. Use Yahoo! Messenger to make PC-to-Phone calls. Great rates starting at 1¢/min.