DHC 6/13/00



# NEW MEXICO OIL CONSERVATION DIVISION APPLICATION FOR EXCEPTION TO RULE 303: DOWNHOLE COMMINGLING SOUTH CULEBRA BLUFF (BONE SPRING) & EAST LOVING DELAWARE (BRUSHY CANYON) UNIT A, SECTION 27, T23S, R28E

APPLICATION MADE BY TITAN RESOURCES I, INC. 500 WEST TEXAS, SUITE 200 MIDLAND, TX 79701

EDDY COUNTY, NEW MEXICO

Titan Resources I, Inc., is requesting exception to permit the downhole commingling of production from the South Culebra Bluff (Bone Springs), pool code 15011, and East Loving Delaware (Brushy Canyon), pool code 40350, both of which are oil zones. Case No. 9647, Order No. R-8918 by NMOCD authorized downhole commingling of these two zones on April 12, 1989 regarding Parker and Parsley's (now operated by Titan Resources I, Inc.) Pardue Farms 27 No. 4 well, having concluded, in part:

The proposed commingling will result in recovery of additional hydrocarbons from each of the subject pools, thereby preventing waste and not violating any correlative rights;

The reservoir characteristics of each of the subject zones are such that underground waste would not be caused by commingling as proposed, provided that the well is not shut in for an extended period of time.

The Pardue Farms 27 No. 7 was tested in the Bone Springs but completed in the Brushy Canyon in 1989. In 1993 an order was issued by the OCD increasing the GOR for the pool to 8:1.

Titan will be forced to abandon a productive zone and likely lose the lease and additional reserves if approval cannot be obtained for downhole commingling of the South Culebra Bluff (Bone Springs) and East Loving Delaware (Brushy Canyon).

## RULE 303. SEGREGATION OF PRODUCTION FROM POOLS

## DOWNHOLE COMMINGLING

The total combined daily oil production from oil zones before commingling is <u>11</u>. The lowermost perforation in the lower pool is <u>7027</u>.

Both oil zones require artificial lift.

The fluids from each zone have been analyzed and are compatible. Therefore, combining the fluids should not cause damage to either reservoir.

The observed gravity of the crude is similar and the total value of the crude will not be reduced.

.

The working interest, royalty, and overriding royalty of the zones to be commingled have common ownership.

The commingling will not jeopardize the efficiency of future secondary recovery operations. Neither zone (in this area) has the characteristics to justify secondary recovery.

Included with this application are the forms C-107 and C-107A for this well along with required submittals for each form. *Note: The Pardue Farms properties were exempt from C-116 testing; accurate production information is provided on the C-115s as filed.* 

District I 1625 N. French Dr., Hobbs, NM 88240 District II 811 South First, Artesia, NM 88210 District III 1000 Rio Brazos Road, Aztec, NM 87410 District IV 2040 South Pacheco, Santa Fe, NM 87505

## State of New Mexico Energy Minerals and Natural Resources

#### Oil Conservation Division 2040 South Pacheco Santa Fe, NM 87505

Form C-107 Revised March 17, 1999

> Filing Instructions At Bottom of Page

## APPLICATION FOR MULTIPLE COMPLETION

Titan Resources I, Inc., 500 W. Texas, Suite 200, Midland, TX 79701OperatorAddress

Pardue Farms 27	7	A	27 T-23-S R-28-E	Eddy
Lease	Well No.	Unit Ltr.	- Sec - Twp - Rge	County

All applicants for multiple completion must complete Items 1 and 2 below.

1. The following facts are submitted:	Upper Zone	Intermediate Zone	Lower Zone
a. Name of Pool and Formation	40350 East Loving Delaware		15011 South Culebra Bluff
<ul> <li>b. Top and Bottom of Pay Section (Perforations)</li> </ul>	6040' 6251'		6295' 7027'
c. Type of production (Oil or Gas)	oil		oil
d. Method of Production (Flowing or Artificial Lift)	artificial lift		artificial lift
e. Daily Production X Actual Estimated Oil Bbls. Gas MCF Water Bbls.	6 BOPD 42 MCFPD 14 BWPD	· .	9 BOPD 70 MCFPD 5 BWPD

2. The following must be attached:

a. Diagrammatic Sketch of the Multiple Completion, showing all casing strings, including diameters and setting depths, centralizers and/or turbolizers and location thereof, quantities used and top of cement, perforated intervals, tubing strings, including diameters and setting depth, location and type of packers and side door chokes, and such other information as may be pertinent.

- b. Plat showing the location of all wells on applicant's lease, all offset wells on offset leases, and the names and addresses of operators of all leases offsetting applicant's lease.
- c. Electrical log of the well or other acceptable log with tops and bottoms of producing zones and intervals of perforation indicated thereon. (If such log is not available at the time application is filed it shall be submitted as provided by Rule 112-A.)

OPERATOR:	OIL CONSERVATION DIVISION
I hereby certify above information is true and complete to best of my knowledge, and belief.	
Signature Aura Clamer	Approved by
Printed Name & Title_Regulatory Analyst	Title
Date 4/18/2000 Telephone 915/498-8662	Date

NOTE: If the proposed multiple completion will result in an unorthodox well location and/or a non-standard proration unit in one or more of the producing zones, then separate application for approval of the same should be filed simultaneously with this application.

#### FILING INSTRUCTIONS:

- 1) District Approval -- See rule 112-A-B -- Submit 4 copies of Form C-107 with attachments to appropriate district office.
- Division Director Administrative Approval -- See Rule 112-C -- Submit 2 copies of Form C-107 with attachments to Division office in Santa Fe and 2 copies of Form C-107 with attachments to appropriate district office.
- 3) Multiple completions not qualifying for District or Division Director approval may be set for hearing as outlined in Rule 1 12-A-E.

DISTRICT I 1825 N. French Dr., Hobbs, NM 88240 DISTRICT II 811 South First St. Artesia, NM 88210 DISTRICT III 1000 Rio Brazos Rd, Aztec, NM 87410 DISTRICT IV 2040 S. Pacheco, Santa Fe, NM 87505	State of Ne Energy, Minerals and Natu OIL CONSERVA 2040 S. I Santa Fe, New Me APPLICATION FOR DOW	ral Resources Department TION DIVISION Pacheco exico 87505-6429	Form C-107-A Revised August 1999 APPROVAL PROCESS: AdministrativeHearing EXISTING WELLBORE YESNO
<u>Titan Resources I, Inc.</u> , Operator	500 West Texas, Suite Addres	e 200, Midland, TX 79	9701
Pardue Farms 27	7 A Well No. Unit Ltr.	27 T23S, R28E	Eddy County
OGRID NO. 150661 Property Cod	de_23464API_NO30		acing Unit Lease Types: (check 1 or more), State, (and/or) FeeX
The following facts are submitted in support of downhole commingling; 1. Pool Name and Pool Code	Upper Upper Zone East Loving Delaware 40350	Intermediale Zone	Lower Zone South Culebra Bluff 15011
2. Top and Bottom of Pay Section (Perforations)	6040' - 6251'		6295' - 7027'
3. Type of production (Oil or Gas)	oil		oil
4. Method of Production (Flowing or Artificial Lift)	artificial lift		artificial lift
5. Bottomhole Pressure Oil Zones - Artificial Lift: Estimated Current Gas & Oil - Flowing: Measured Current All Gas Zones: Estimated Or Measured Original	a. <sup>(Current)</sup> <u>1250</u> b. <sup>(Original)</sup> 2447	a. b.	a. <u>1300</u> b. <u>2580</u>
6. Oil Gravity (EAPI) or Gas BTU Content	40.7		
7. Producing or Shut-In?	producing		shut-in
Production Marginal? (yes or no)  * If Shut-In, give date and oil/gas/ water rates of last production	Y Date: Rates:	Date: Rates:	Y Date: 2-8-89 Rates: (no rate established)
Note: For new zones with no production history, applicant shall be required to attach production estimates and supporting data * If Producing, give date andoil/gas/ water rates of recent test (within 60 days)	Date: 2-00 Rates: 7 BOPD 64 MCFPD 21 RWPD	Date: Rates:	Date: Rates:
<ol> <li>8. Fixed Percentage Allocation Formula -% for each zone (total of %'s to equal 100%)</li> <li>9. If allocation formula is based units of the second secon</li></ol>	Oil: Gas: 52.94 % 33.77 %	Oii: Gas: %	oil: Gas: 47.06 66.28

attachments with supporting data and/or explaining method and providing rate projections or other required data. \_<u>x</u> Yes \_\_\_ No \_\_\_ Yes \_\_\_ No

10. Are all working, overriding, and royalty interests identical in all commingled zones? If not, have all working, overriding, and royalty interests been notified by certified mail?

Will cross-flow occur? \_\_\_\_Yes x No If yes, are fluids compatible, will the formations not be damaged, will any cros flowed production be recovered, and will the allocation formula be reliable. \_\_\_Yes \_\_\_No (If No, attach explanation) 11. Will cross-flow occur? If yes, are fluids compatible, will the formations not be damaged, will any cross-

<u>x</u> Yes \_\_\_ No 12. Are all produced fluids from all commingled zones compatible with each other?

13. Will the value of production be decreased by commingling? Yes <u>x</u> No (If Yes, attach explanation)

14. If this well is on, or communitized with, state or federal lands, either the Commissioner of Public Lands or the United States Bureau of Land Management has been notified in writing of this application. \_\_\_Yes \_\_\_\_No

15. NMOCD Reference Cases for Rule 303(D) Exceptions:

ORDER NO(S). Case No. 9647, Order No. <u>R-8918</u>

ستالين المهم والرمول

16. ATTACHMENTS:
\* C-102 for each zone to be commingled showing its spacing unit and acreage dedication.
\* Production curve for each zone for at least one year. (If not available, attach explanation.)
\* For zones with no production history, estimated production rates and supporting data.
\* Data to support allocation method or formula.
\* Notification list of working, overriding, and royalty interests for uncommon interest cases.
\* Any additional statements, data, or documents required to support commingling.

I hereby certify that the information above is true and complete to the best of my knowledge and belief

SIGNATURE	
TYPE OR PRINT NAME Laura Clepper	TELEPHONE NO $(915)$ 498-8662

District I PO Box 1980, Hobbs, NM 88241-1980 District II 811 South First, Artesia, NM 88210 District III 1000 Rio Brazos Rd., Aztec, NM 87410 District IV 2040 South Pacheco, Santa Fe, NM 87505

.

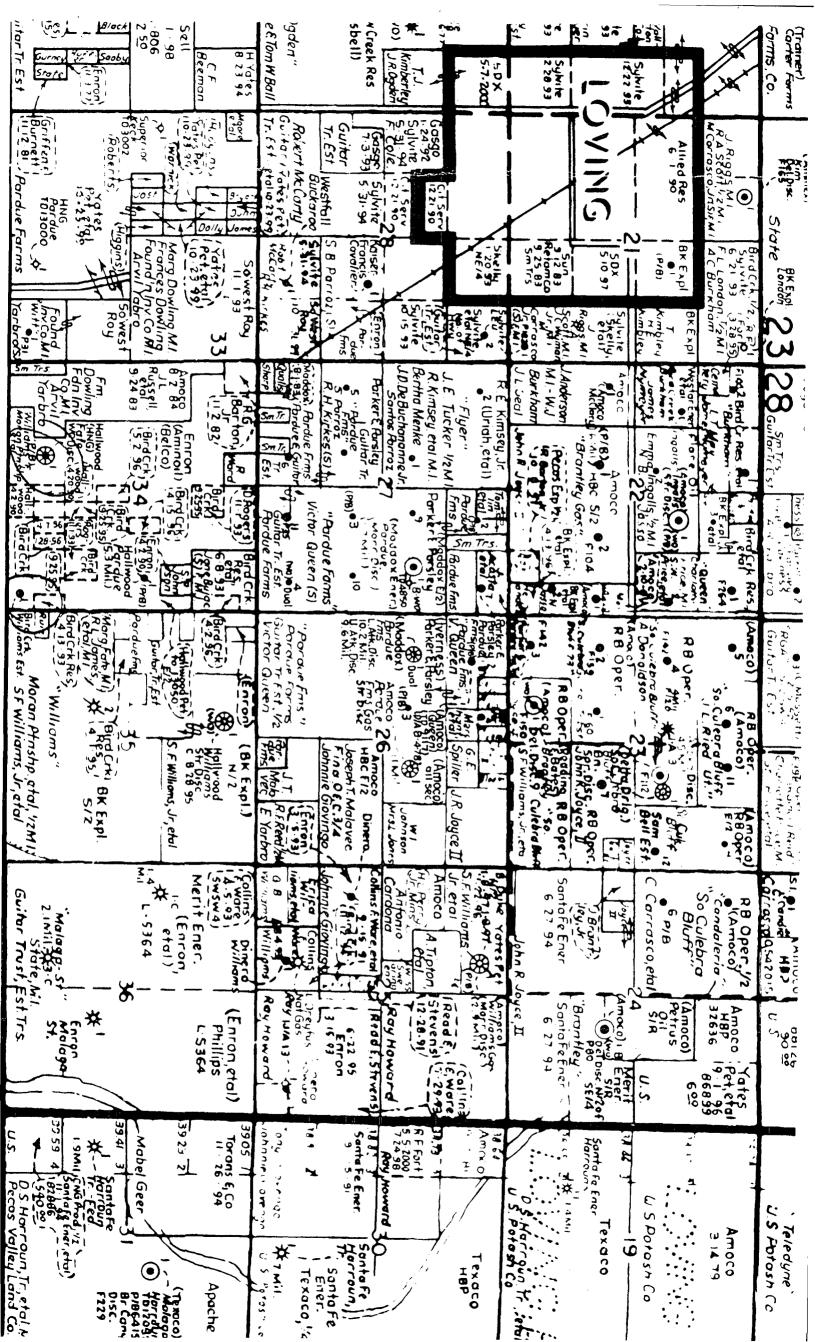
## State of New Mexico Energy, Minerals & Natural Resources Department

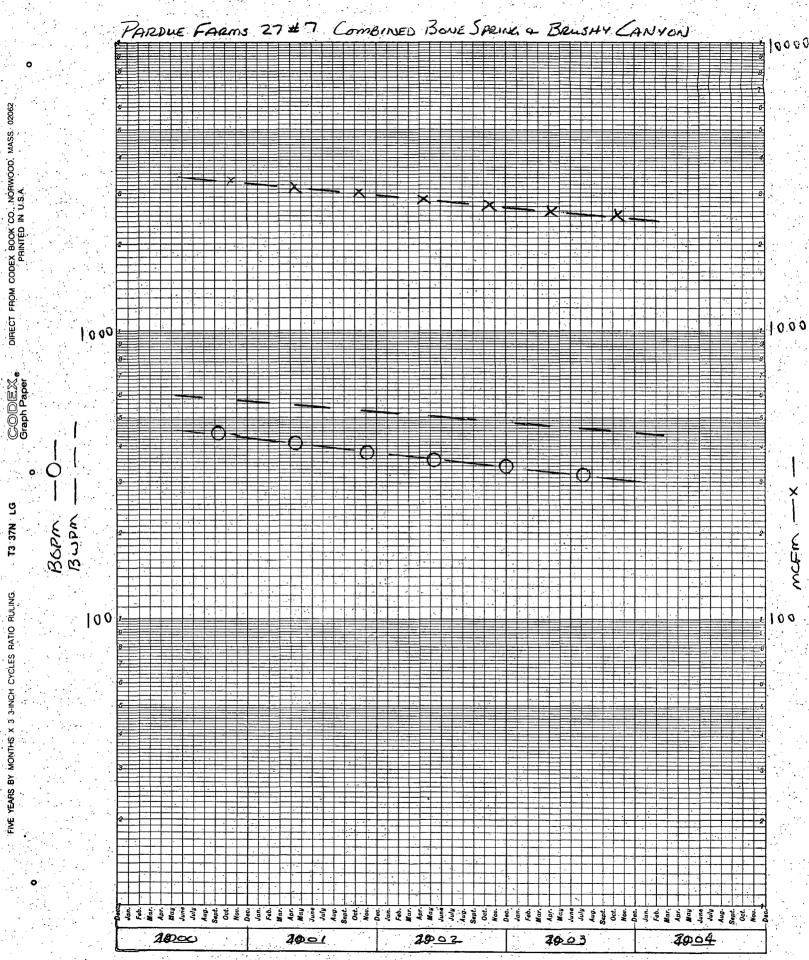
## OIL CONSERVATION DIVISION 2040 South Pacheco Santa Fe, NM 87505

Form C-102 Revised October 18, 1994 Instructions on back Submit to Appropriate District Office State Lease - 4 Copies Fee Lease - 3 Copies

AMENDED REPORT

			W	ELL LO	CATION	I AND A	ACR	EAGE DEDI	CATION PL	.AT		
	Å	PI Numbe	<b>:</b> r		<sup>2</sup> Pool Code				' Pool Na	ume		
30-	-015-2	26036			40320			East Lov	ing Delawar	ce (Bru	shv Ca	nvon)
4 F	roperty (	Code				' Pro	operty					Well Number
234	464				Pardue 1	Farms 27	7					7
,	OGRID !	No.				* Op	erator	Name				* Elevation
150	661			Tit	an Resou		_				3	036' GR
						<sup>10</sup> Surf	face	Location				
UL or	lot no.	Section	Township	p Range	Lot Idn	Feet from	the	North/South line	Feet from the	East/Wes	st line	County
A		27	235	28E		560		north	560	east		Eddy
				<sup>11</sup> Bot	tom Hol	e Locati	on I	f Different Fro	om Surface			-
UL or	lot no.	Section	Township	Range	Lot Idn	Feet from	the	North/South line	Feet from the	East/We	st line	County
										l		
<sup>12</sup> Dedi	cated Acr	es <sup>13</sup> Joint	or Infill	<sup>14</sup> Consolidati	on Code <sup>15</sup> C	Order No.						
80	0											
NO	ALLOV	VABLE						ON UNTIL ALL			EN COI	NSOLIDATED
			OR	A NON-ST	ANDARD	UNIT HA	AS B	EEN APPROVED	BY THE DIV	ISION		
16			1		§				<sup>17</sup> OPE	RATOR	CERT	<b><i>TIFICATION</i></b>
					1			Zr				contained herein is knowledge and belief
					ş			0-56		were to the	vesi oj my i	κποντεαχε απά θεαεj
					1							
					ų.				<b>y</b> ,			
					lance		_		- Au	ısa (4	GNR	'n
									Signature		- app of	
										Cléppe	r	
									Printed Nat	me itovy A	nalvet	
									Title	LODY A	liaryst	- · · · -
									4-18-2	2000		
									Date			
							,		18SUR	VEYOR	CER	<b><i>TIFICATION</i></b>
									11			n shown on this plat
									was plotted	from field no	xes of actu	al surveys made by m
										supervision the best of my		he same is true and
											-	
									Date of Sur	vey		
<b> </b>			1						Signature as	nd Scal of Pr	ofessional	Surveyer:
1												
		•										
									Certificate	Number		
_	_		-					1	11			





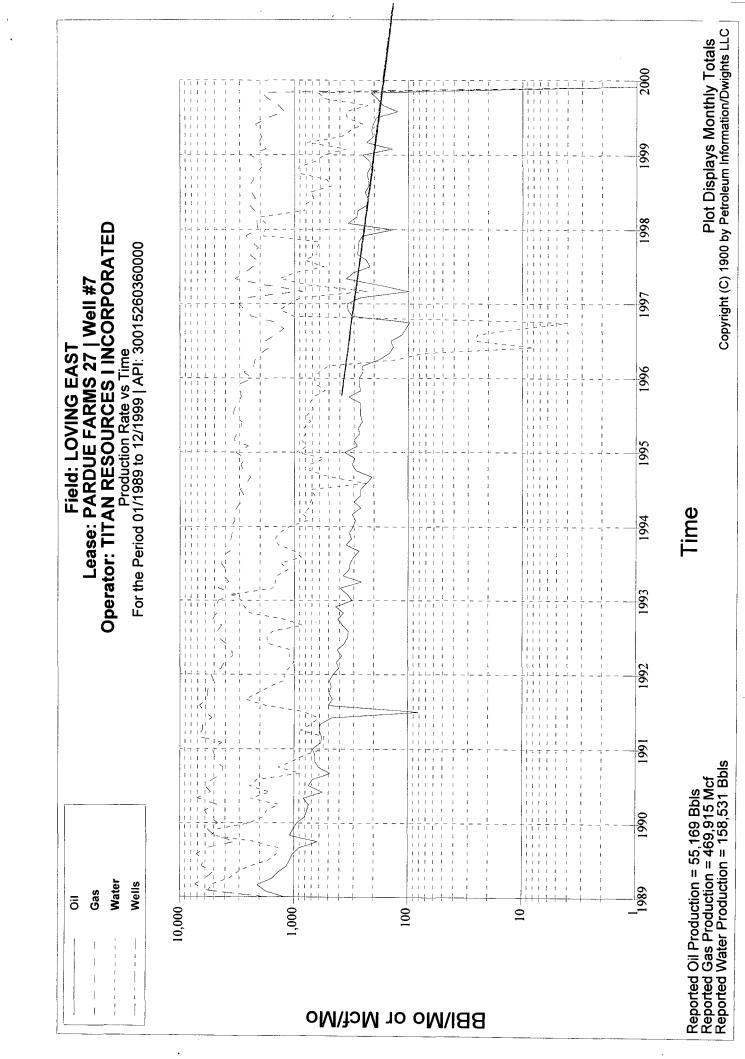
YEARS

RULING.

RATIO ŝ CYCL

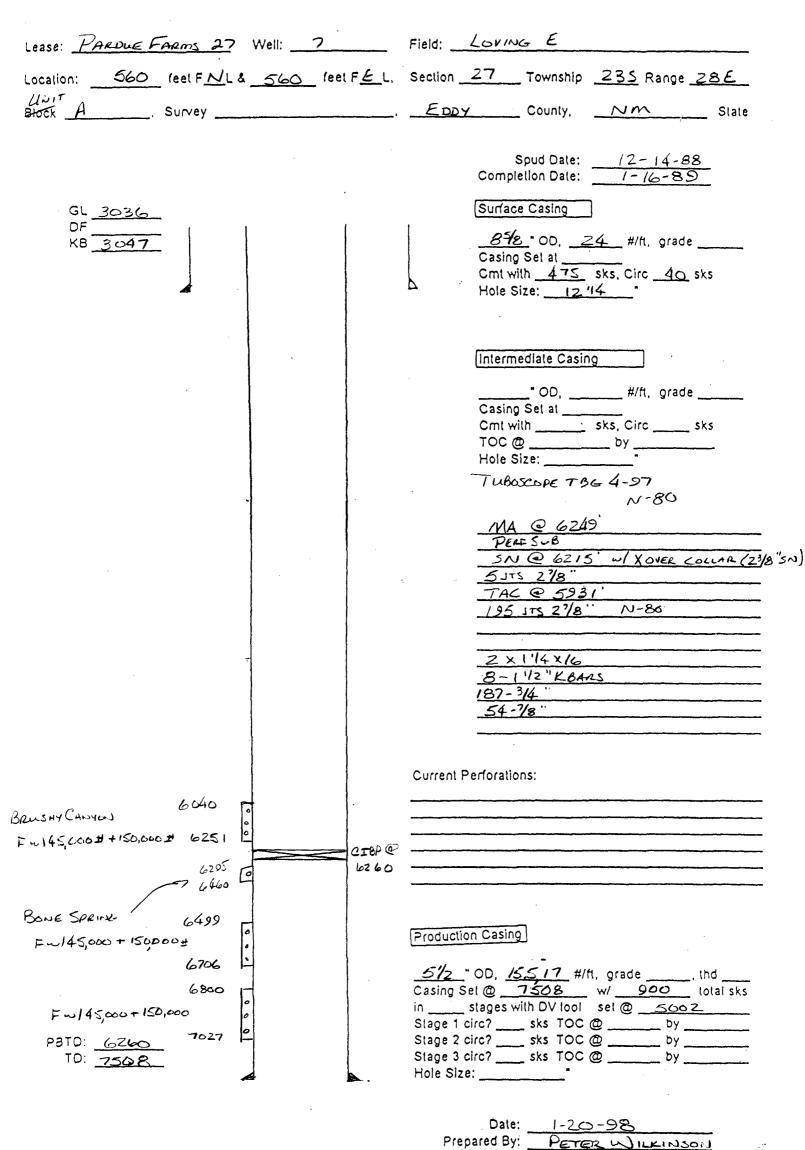
02062 MASS.

DIRECT



A.P.I. Number: <u>30-015-26036</u>

Well Bore Schematic



MAR 22 189 08:13 BITITAN (ODESSA, TEXAS)



	:	Please Reply 223 6. Grandview R. G. Sox 2072 Odesca, TX 78780
Parker & Parsley Pardue Farms Station: Hobbs		3-21-89 Craig Bailey Waters & Oils
PURPOSE: To analyze the water same the oil samples with each	les and check the other.	compatibility of
WATER ANALYSIS:	Bone Springs	Brush Canyon
Specific Gravity @ 60 <sup>0</sup> F: pH:	1.186 5.94	1.196 6.08
RADICALS		<u>,</u>
Total Hardness Calcium Magnesium Iron(Dissolved) Barium *Sodium	80,000 28,800 1,920 38 ND 91,701	88,000 32,800 1,440 1 ND 87,998
Chlori <b>des</b> Sulfate Bicarbonate Sulfide	198,000 282 312 NP	198,000 295 171 NP
Hydrogen Sulfide	NP	NP
TDS	321,053	320,705
Scaling Tendency: CaCO <sub>3</sub> : CaSO <sub>4</sub> :	Probable Possible	Probable Possible
OIL ANALYSIS:		
API GRAVITY @ 60°F:	42.0	45.0

There was no emulaton problems observed between the two off samples at a 50:50 mixture.

\*Sodium is a calculated value to balance the equation.

Lab. Report: 3W-032 Analyzed By: David Ellison

# PARDUE FARMS 27 #7

SEC.	27 ,	T23-R28	, EDDY	CO. N.M.	 an maanimaa maaa	en en adria de renterenda A
DELAV	VARE	(BRUSHY	CANYON)			

	CRUDE OR PRODUCTS RECEIPT TICKET
	PERMIAN OPERATING LIAITED PARTNERSHIP 4/
	CE WESTERN OIL TRANSPORTATION
	FROM P.O. BOX 1183 HOUSTON, TEXAS 77291-1183
	New PARAUE KARMS 27
	1 OPENING DATE
••••	
•	565681 62320
-	A STADON NO
	TANK SIZE - MM M M M M M M M M M M M M M M M M M
	427 50 10////
7	TANK GAUGE OIL LEVEL
	READ PREPER BRIEN TANK REMPT PARK BOTTER
	METER READINGS
-	CLOSING ANDRENS
	OPENING HNORTHS
	GROSS BARRELS HANDRIHS 2
	NET BARRELS HNORTHS
	И. 167, 17 REMARKS
	ENNY CONTRA
	Sec 27-T339-Roll Oniver-anaden III. KAII-D 29
	WITNESS WITNESS
	ORIVER - GALIGER TIME DATE
	WITNESS AND IN SEAL N/A
	OCR 1-400M REV. 12-87
	CUSTOMER

### PARDUE FARMS 27 #6

•

SEC. 27, T23-R28, EDDY CO. N.M. S. CULEBRA BLUFF (BONE SPRING)

CRUDE OR PRODUCTS RECEIPT TICKET WESTERN OIL TRANSPORTATION DOTHER 77251 FRO R. BARE OPENING DATE 15785 889 2 8 3 q Ь 2 5 9 1.1 TADIK SIZE 🔶 Š 2 2:0 TANK GAUGE OIL LEVEL M.M. En! 54 8 0 C 10 8 5 З METER READINGS CALCULATIONS ///// 83.14 REMARKS 35-78E  $\mathcal{L}$ DATE 28-89 DATE - GAUGER <u>58-8</u>5 OCR 1-400M REV. 12-87 CUSTOMER

Same Same

,

. .

PRECISION SERVICE INC. Flow Measurement Engineers Analysis Results Summary Casper, WY 82601

"Let your Interest in Measurement be our Concern"

. . . .

 Run No.
 316-9

 Date Run
 03/16/89

 Date Sampled
 03/16/89

# BRUSHY CANYON

Lease: PARDUE FA	ARMS 27 H	/	Producer		ARSLEY PETR	
Location			County	EDDY	State	NEW MEXICO
Purpose	N		Sampled By	BRCW		
Sampling Temp. 60	۴		Atmos Temp		°F	
Volume/day			Formation			
Pressure on Bomb 93	5		PSIG; Line Pressu	re <u>106.2</u>	PSIA PSI	G
	Gas Cor	nponent	Analysis	Press.	Base: 14.7	3
	Mol. %	Liq. %	GPM Per MCF			
Carbon Dioxide CO2	.722			BTU Dry		1211
Oxygen O2		. <u></u>		8TU Wet		1190
Nitrogen N2	4.687			Calc. Specific C	Bravity	
Hydrogen Sulfide H <sub>2</sub> S						
				0	enter de la companya de la comp	14 /0/
Markage C1	75.902		<u></u>	BTU Dry	Std. Press.	14.698
Methane C1	10,378		2.776	BTU Wet		1188
Ethane C2	4.792		1.320	10 Wet		1100
Propane C3 Iso-Butane IC4	.560	<u> </u>	.193	Calc. Vap. Pres	• #/C= i=	
Nor-Butane NC4	1.582		. 499	Reid Vap. Pres		<u></u>
				field Faptified	. «/uq.m.	
Iso-Pentane IC5	. 376		,138	Z Factor		, 9967
Nor-Pentane NC5	.418		,152	N Value	·	1.2833
Hexanes plus	. 583		.269	Ave Mol	Wt	21,4440
Hexanes C6 Heptanes		······································		Ave Cu F	t∕Gal	
Heptanes Plus C7+				Run by	JEFFREY A.	PROPP
Total	100.000		5.336	Calculated By	JEFFREY A.	PROPP
			. 558			
Pentane + G.P.M. 'r opane + GPM			2.561			
6-lb Gasoline			للوليولات ، شد			
emarks;			·····			
······································		·····				
			· · · · · · · · · · · · · · · · · · ·			
Distribution:		·····		· · · · · · · · · · · · · · · · · · ·		
·	······································		······			
				<del></del>		
		·····		a an		

		at work Internet is	n Measurement be our Co		
1 ·				1105114	
1 . 			ION SERVICE INC.	Run No.	
	(( • )))		easurement Engineers is Results Summary		316-8
			sper, WY 82601	Date Run Date Sampled	03/16/89
	Ŧ		SPRINGS		02/10/07
	•	DONE	SPRINGS		
	PENNETT & CAT	HEY WRLN.			
	FARMS 27 #6		Producer	PARKER PARSLEY P	
ocation			County	EDITY Stat. E & C WRLN.	NEW MEXICO
Purpose Sampling Temp	<u>60</u> °⊨		Atmos Temp.		
/olume/day			Formation	••••••••••••••••••••••••••••••••••••••	
ressure on Bomb	50		PSIG: Line Pressure	63.2 PSTA	PSIG
	Gas Co	mponent	Analysis	Press. Base: 1	u 77
					1947 ) (už
	Mol. %	Liq. %	GPM Per MCF		
arbon Dioxide CO2	5,146			BTU Dry	1276
)xygen Oʻ2				BTU Wet	1254
litrogen N <sub>2</sub>	4.313			Calc. Specific Gravity	. 852
lydrogen Sulfide H <sub>2</sub> S					
lethane C1	67.787			@ Std. Pre BTU Dry	
thane C2	10.312	<b>.</b>	2.758	BTU Wet	1273 1251
ropane C3	6.217		1.713		با، ليب مله ب
io-Butane IC4	, 832		.272	Calc. Vap. Press. #/Sq.in.	
lor-Butane NC4	2.448		.772	Reid Vap. Press. #/Sq.In.	
o-Pantane IC5	, 744		. 272	Z Factor	*~~~
lor-Pentane NC5	.896	·	. 324	N Value	·9958 1.2737
iexanes plus	1.305		. 602	Ave Mol Wt	24.5877
exanes C6		<b>***</b> • • • • • • • • • • • • • • • • • •		Ave Cu Ft/Gal	24,0011
leptanes					
eptanes Plus C7+			····	Run by JEFFREY	A. PROPP
otal	100.000		6.714	Calculated By JEFFREY	A. PROPP
				······································	
entane + G.P.M. 'opane + GPM			1,199 3.956		
opane + opm b-lb Gasoline			3.735		
· · · · · · · · · · · ·					
marks:					
	······································				
<b></b>			••••••••••••••••••••••••••••		
		· · · · · · · · · · · · · · · · · · ·			
stribution:	· · · · · · · · · · · · · · · · · · ·	<del>.</del>			
······································		<u> </u>			
	······	••••••••••••••••••••••••••••••••••••••		,,	
		· · · · · · · · · · · · · · · · · · ·			
		·····			
· · · · · · · · · · · · · · · · · · ·					
·····				<u> </u>	
			· · · · · · · · · · · · · · · · · · ·		

DTT HIGGINS TRUST ROXIE L. WILLIAMS TRUST ROXIE L. WILLIAMS TRUST ROXIE L. WILLIAMS TRUST ROXIE L. WILLIAMS TRUST N. JONES N. R. JONES		DN 2/		
NTLEY, JR. CARRASCO T CARRASCO T CARRASCO R A GALE KERN P. R A GALE KERN P. A GALE KERN CO SCOTT HIGGINS CO				
NTLEY, JR. CARRASCO T & GALE KERN P. Relation P. Relation Corpored truitians trust Corpored truitians trust Corpored truition Corpored truitians trust Corpored truster Corpored t	ion 22:			
CARRASCO       T       & GALE KERN       P.       RiGHT       Robert       Robert       CD       CBURKHAM       CO SCOTT HIGGINS       VBL       CO SCOTT HIGGINS       Signation       CO SCOTT HIGGINS       CBURKHAM       CO SCOTT HIGGINS       CBURKHAM       CO SCOTT HIGGINS       CBURKHAM       CO SCOTT HIGGINS       CO SCOTT HIGGINS       CO SCOTT HIGGINS       CO PORATION       CO	I DRAPER BRANTLEY, JR.		<b>706 WEST RIVERSIDE DRIVE</b>	CARLSBAD, N M 88220
T     & GALE KERN       P.     & GALE KERN       P.     & GALE KERN       RIGHT     CO SCOTT HIGGINS       RURKHAM     CO ATHE ROXE L. WILLIAMS TRUST       RURKHAM     CO PATRICIA J. COOPER, TRUSTE       RURKHAM     CO ADHN R. JONES	G. & ELENA H. CARRASCO		2487 PECOS HWY	CARLSBAD, N M 88220
& GALE KERN       P.       P.       RIGHT       RIGHT       CUSEDT HIGGINS       BURKHAM       CO SCOTT HIGGINS       BURKHAM       CO SCOTT HIGGINS       BURKHAM       CO SCOTT HIGGINS       CO SCOTT HIGGINS       CO PORPORATION       CO       D.       BAR       D.       BAR       CO       D.       BAR       CO       D.       BAR       CO       D.       BAR       CO       BAR       CO       D.       BAR       D.       BAR       D.       BAR       D.       D.       BAR       D.    <	4 W. ARMBRUST		3730 N. KEDVALE	CHICAGO, IL 60641
P.       RIGHT       RIGHT       CURRKHAM       CUREVLIAM       CURDATION       C.S. JASSO       O.S. PORDATION       NTLEY, JR.       NTLEY, JR.       NTLEY, JR.       D.       D.       BAR       D.       BAR       D.       BAR       CO.       D.       BAR       D.       BAR       CO.       D.       BAR       CO.	GARET K. RICE & GALE KERN		2240 E. STATE HWY 94	DALLAS CITY, IL 62330
RIGHT     CO SCOTT HIGGINS       RURKHAM     CO SCOTT HIGGINS       S. JASSO     CO SCOTT HIGGINS       S. JASSO     CO SCOTT HIGGINS       C. JASSO     CO THE COLE L. WILLIAMS TRUST       D.     CO       BAR     CO       BAR     CO       CO.     CO       BAR     CO       CO.     CO       CO.     CO       CO.     CO       CO     CO       CO     CO       CO     CO       CO     CO       CO     CO	PARTNER - I, L.P.		3141 HOOD STREET, STE. 350	DALLAS, TX 75219
LBURKHAM     CIO SCOTT HIGGINS       (S. JASSO       (S. C)	MY J. & ANN WRIGHT		192 ASH ROAD	LOVING, N M 88256
RURKHAM     C/O SCOTT HIGGINS       (S. JASSO     C/O SCOTT HIGGINS       (S. JASSO     NILEY, JR.       (S. JASSO     CORPORATION       (S. JUNC)     CO       (S. JUNC)     CO       (S. CO)     CO       (S. THE ROXIE L. WILLIAMS TRUST       (S. CO)     CO	/ JACK BAKER		P 0 B0X 154	LOVING, N M 88256
IS. JASSO       ICRPORATION       INTLEY, JR.       ILEY       ILEY       ILEY       D.       BAR       D.       D.       D.       D.       D.       D.       D.       D. <t< td=""><td></td><td>O SCOTT HIGGINS</td><td>184 OAK STREET</td><td>LOVING, N M 88256</td></t<>		O SCOTT HIGGINS	184 OAK STREET	LOVING, N M 88256
CORPORATION       NTLEY. JR.       NTLEY. JR.       NTLEY       ITEY       D.       BAR       O.       BAR       O.       BAR       O.       BAR       OF       HE       RE       ALLIAMS TRUST       Indif:       Indit:       Indit:       I	ES B. & AMALIA S. JASSO		R 142 OAK STREET	LOVING, N M 88256
NTLEY.JR. TLEY D. BAR ET AL, TRUSTEES OF THE ROXIE L. WILLIAMS TRUST ET AL, TRUSTEES OF THE ROXIE L. WILLIAMS TRUST i CO. i CO. i INC. i INC.	XPLORATION CORPORATION		810 SOUTH CINCINNATI, STE. 208	TULSA, OK 74119
NTLEY, JR. TLEY D. BAR ET AL, TRUSTEES OF THE ROXIE L. WILLIAMS TRUST ET AL, TRUSTEES OF THE ROXIE L. WILLIAMS TRUST I. INC. L. ILIAMS TRUST I. INC. CO. EUM, INC. CO. CO. CO. CO. CO. CO. CO. C	ion 23:			
TLEY D. BAR ET AL, TRUSTEES OF THE ROXIE L. WILLIAMS TRUST ET AL, TRUSTEES OF THE ROXIE L. WILLIAMS TRUST i CO. i CO. i INC. i I	I DRAPER BRANTLEY, JR.		706 WEST RIVERSIDE DRIVE	CARLSBAD, N M 88220
TLEY D. BAR ET AL, TRUSTEES OF THE ROXIE L. WILLIAMS TRUST ET AL, TRUSTEES OF THE ROXIE L. WILLIAMS TRUST i CO. i CO. half: half: half: half: l. INC. EUM, INC. CO. ORPORATION ET AL, TRUSTEES OF THE ROXIE L. WILLIAMS TRUST ET AL, TRUSTEES OF THE ROXIE L. WILLIAMS TRUST UST C/O PATRICIA J. COOPER, TRUSTEE UST C/O JOHN R. JONES C/O JOHN R. JONES	BRANTLEY		706 WEST RIVERSIDE DRIVE	CARLSBAD, N M 88220
D. BAR OF THE ROXIE L. WILLIAMS TRUST ET AL, TRUSTEES OF THE ROXIE L. WILLIAMS TRUST i CO. half: half: h. INC. ELUM, INC. DEPORATION ET AL, TRUSTEES OF THE ROXIE L. WILLIAMS TRUST COPPER, TRUSTEE UST C/O PATRICIA J. COOPER, TRUST UST C/O JOHN R. JONES C/O JOHN R. JONES	IE-ANNE BRANTLEY		706 WEST RIVERSIDE DRIVE	CARLSBAD, N M 88220
BAR ET AL, TRUSTEES OF THE ROXIE L. WILLIAMS TRUST ET AL, TRUSTEES OF THE ROXIE L. WILLIAMS TRUST CO. half: half: l, INC. EUM, INC. ORPORATION ELUM, INC. ORPORATION COPORATION COPORATION COPORE L. WILLIAMS TRUST CO PATRICIA J. COOPER, TRUSTEE UST C/O JOHN R. JONES C/O JOHN R. JONES	RA ENERGY LTD.		P O BOX 4294	HOUSTON, TX 77210-4294
ET AL, TRUSTEES OF THE ROXIE L. WILLIAMS TRUST I. CO. <i>half:</i> <i>half:</i> <i>half:</i> <i>half:</i> <i>half:</i> <i>half:</i> <i>half:</i> <i>half:</i> <i>half:</i> <i>half:</i> <i>half:</i> <i>half:</i> <i>half:</i> <i>half:</i> <i>half:</i> <i>half:</i> <i>half:</i> <i>half:</i> <i>half:</i> <i>half:</i> <i>half:</i> <i>half:</i> <i>half:</i> <i>half:</i> <i>half:</i> <i>half:</i> <i>half:</i> <i>half:</i> <i>half:</i> <i>half:</i> <i>half:</i> <i>half:</i> <i>half:</i> <i>half:</i> <i>half:</i> <i>half:</i> <i>half:</i> <i>half:</i> <i>half:</i> <i>half:</i> <i>half:</i> <i>half:</i> <i>half:</i> <i>half:</i> <i>half:</i> <i>half:</i> <i>half:</i> <i>half:</i> <i>half:</i> <i>half:</i> <i>half:</i> <i>half:</i> <i>half:</i> <i>half:</i> <i>half:</i> <i>half:</i> <i>half:</i> <i>half:</i> <i>half:</i> <i>half:</i> <i>half:</i> <i>half:</i> <i>half:</i> <i>half:</i> <i>half:</i> <i>half:</i> <i>half:</i> <i>half:</i> <i>half:</i> <i>half:</i> <i>half:</i> <i>half:</i> <i>half:</i> <i>half:</i> <i>half:</i> <i>half:</i> <i>half:</i> <i>half:</i> <i>half:</i> <i>half:</i> <i>half:</i> <i>half:</i> <i>half:</i> <i>half:</i> <i>half:</i> <i>half:</i> <i>half:</i> <i>half:</i> <i>half:</i> <i>half:</i> <i>half:</i> <i>half:</i> <i>half:</i> <i>half:</i> <i>half:</i> <i>half:</i> <i>half:</i> <i>half:</i> <i>half:</i> <i>half:</i> <i>half:</i> <i>half:</i> <i>half:</i> <i>half:</i> <i>half:</i> <i>half:</i> <i>half:</i> <i>half:</i> <i>half:</i> <i>half:</i> <i>half:</i> <i>half:</i> <i>half:</i> <i>half:</i> <i>half:</i> <i>half:</i> <i>half:</i> <i>half:</i> <i>half:</i> <i>half:</i> <i>half:</i> <i>half:</i> <i>half:</i> <i>half:</i> <i>half:</i> <i>half:</i> <i>half:</i> <i>half:</i> <i>half:</i> <i>half:</i> <i>half:</i> <i>half:</i> <i>half:</i> <i>half:</i> <i>half:</i> <i>half:</i> <i>half:</i> <i>half:</i> <i>half:</i> <i>half:</i> <i>half:</i> <i>half:</i> <i>half:</i> <i>half:</i> <i>half:</i> <i>half:</i> <i>half:</i> <i>half:</i> <i>half:</i> <i>half:</i> <i>half:</i> <i>half:</i> <i>half:</i> <i>half:</i> <i>half:</i> <i>half:</i> <i>half:</i> <i>half:</i> <i>half:</i> <i>half:</i> <i>half:</i> <i>half:</i> <i>half:</i> <i>half:</i> <i>half:</i> <i>half:</i> <i>half:</i> <i>half:</i> <i>half:</i> <i>half:</i> <i>half:</i> <i>half:</i> <i>half:</i> <i>half:</i> <i>half:</i> <i>half:</i> <i>half:</i> <i>half:</i> <i>half:</i> <i>half:</i> <i>half:</i> <i>half:</i> <i>half:</i> <i>half:</i> <i>half:</i> <i>half:</i> <i>half:</i> <i>half:</i> <i>half:</i> <i>half:</i> <i>half:</i> <i>half:</i> <i>half:</i> <i>half:</i> <i>half:</i> <i>half:</i> <i>half:</i> <i>half:</i> <i>half:</i> <i>half:</i> <i>half:</i> <i>half:</i> <i>half:</i> <i>half:</i> <i>half:</i> <i>half:</i> <i>half:</i> <i>half:</i> <i>half:</i> <i>half:</i> <i>half:</i> <i>half:</i> <i>half:</i> <i>half:</i> <i>half:</i> <i>half:</i> <i>half:</i> <i>half:</i> <i>half:</i> <i>half:</i> <i>half:</i> <i></i>	& JEAN ESCOBAR		246 ASH ROAD	LOVING, N M 88256
I I NC. I I INC. I I INC. EUM, INC. EUM, INC. COPPORATION COPPORATION COPPORATION COPPOREL. WILLIAMS TRUST COPPER, TRUSTEE UST C/O PATRICIA J. COOPER, TRUSTEE UST C/O JOHN R. JONES C/O JOHN R. JONES		F THE ROXIE L. WILLIAMS TRUST	2236 E. FAIRFIELD	MESA, AZ 85213
i co. half: I, inc. EUM, inc. EUM, inc. ORPORATION R ET AL, TRUSTEES OF THE ROXIE L. WILLIAMS TRUST R ET AL, TRUSTEES OF THE ROXIE L. WILLIAMS TRUST UST C/O PATRICIA J. COOPER, TRUSTEE UST C/O JOHN R. JONES	ENERGY, INC.		601 N. MARIENFELD, STE. 102	MIDLAND, TX 79701
haif: I, INC. EUM, INC. EUM, INC. ORPORATION R ET AL, TRUSTEES OF THE ROXIE L. WILLIAMS TRUST UST UST C/O PATRICIA J. COOPER, TRUSTEE UST C/O JOHN R. JONES C/O JOHN R. JONES	CO OPERATING CO.		5100 EAST SKELLY DRIVE, STE 650	TULSA, OK 74135
half: I, INC. EUM, INC. EUM, INC. ORPORATION ET AL, TRUSTEES OF THE ROXIE L. WILLIAMS TRUST ET AL, TRUSTEES UST C/O PATRICIA J. COOPER, TRUSTEE UST C/O JOHN R. JONES C/O JOHN R. JONES				
I, INC. EUM, INC. ORPORATION ET AL, TRUSTEES UST UST C/O PATRICIA J. COOPER, TRUSTE UST C/O JOHN R. JONES	ion 26 - west half:			
EUM, INC. ORPORATION ET AL, TRUSTEES OF THE ROXIE L. WILLIAMS TRUST UST C/O PATRICIA J. COOPER, TRUSTEE UST C/O PATRICIA J. COOPER, TRUSTEE C/O JOHN R. JONES	I RESOURCES I, INC.		500 W. TEXAS, STE. 200	MIDLAND, TX 79701
EUM, INC. ORPORATION E TAL, TRUSTEES OF THE ROXIE L. WILLIAMS TRUST UST C/O PATRICIA J. COOPER, TRUSTEE UST C/O JOHN R. JONES C/O JOHN R. JONES	ion 95.			
CPPORATION EET AL, TRUSTEES OF THE ROXIE L. WILLIAMS TRUST UST C/O PATRICIA J. COOPER, TRUSTEE UST C/O JOHN R. JONES C/O JOHN R. JONES				
ET AL, TRUSTEES OF THE ROXIE L. WILLIAMS TRUST UST C/O PATRICIA J. COOPER, TRUSTEE UST C/O PATRICIA J. COOPER, TRUSTEE	KPI ORATION CORPORATION		810 SOLITH CINCINNATI STF 208	TIII SA OK 74119
ET AL, TRUSTEES OF THE ROXIE L. WILLIAMS TRUST UST C/O PATRICIA J. COOPER, TRUSTEE C/O PATRICIA J. COOPER, TRUSTEE C/O JOHN R. JONES	ND E. SCHURR		353 ELM STREET N., #B-5	TWIN FALLS, ID 83301-4884
UST C/O PATRICIA J. COOPER, TRUSTEE C/O JOHN R. JONES	<u> </u>	F THE ROXIE L. WILLIAMS TRUST	2236 E. FAIRFIELD	MESA, AZ 85213
C/O JOHN R. JONES		O PATRICIA J. COOPER, TRUSTEE	1409 S. SUNSET	ROSWELL, N M 88201
C/O JOHN R. JONES				
C/O JOHN R. JONES	ion 34:			
C/O JOHN R. JONES	HA STRIBLING		1931 SAN MATEO, NE	ALBUQUERQUE, N M 87110
		D JOHN R. JONES	1801 EL VISTA CIRCLE	ARCADIA, CA 91006-1615
	OGDEN		24030 NE AIRPORT ROAD	AURORA, OR 97002
MARY JO DICKERSON 501 S. OLTORF	JO DICKERSON		501 S. OLTORF	AUSTIN, TX 78704

. •

,

•

Constance         Stit N.SH         Constance         Constance         Constance           JORNE CORFORT & NUTL RENIN         MAYL LENIN         2111 LINES         Constance	TH GREGORY & E. PETSCHKE E. PETSCHKE E. PETSCHKE E. PETSCHKE E. PETSCHKE S. PETSCHKE I. PE	221 N. ASH 2111 LA HUERTA DR. 404 W. TEXAS 509 1/2 N. MESA 509 1/2 N. MESA 519 OHIO 5519 OHIO 7 0 BOX 1687 7 0 BOX 2018 7 0 BOX 2018 7 126 E EDWARD DRIVE 7 0 BOX 20189 7 0 BOX 100635 9 0 BOX 100635 9 0 BOX 1919 7 0 BOX 156 7 0 BOX 888 7 0 BOX 888	CARLSBAD, N.M. 88220         CARLSBAD, N.M. 88221-1687         CARLSBAD, N.M. 88220         CARLSBAD, N.M. 88221-1687         CARLSBAD, N.M. 88220         CARLSBAD, N.M. 88221-2018         CLINTON TOWNSHIP, MI 48038         DALLAS, TX 75218         DALLAS, TX 75218         FT. WORTH, TX 76161-0089         FT. WORTH, TX 76185-0635         HOBBS, N.M. 88240-2712         HOBBS, N.M. 88241         LITTLEFIELD, TX 79339         LITTLEFIELD, TX 79339
Z111 LA HUERTA DR.         Z111 LA HUERTA DR.         CARLSBAD, IM 8220           MARY I. ERVIN         60 12. MISSA         CARLSBAD, IM 8220           60 12. MISSA         F0 10. MISSA         CARLSBAD, IM 8220           70 11. LA LERTA DR.         CARLSBAD, IM 8220         CARLSBAD, IM 8220           70 12. MISSA         Z519 0HIO         CARLSBAD, IM 8220           71 12. MISSA         Z619 CHIO         CARLSBAD, IM 8221           71 12. MISSA         CARLSBAD, IM 8221         CARLSBAD, IM 8221           71 200 BILLYE RAMSEY JOHNSON         915 FOREST HILLS         CARLSBAD, IM 8221           71 201 20. BILLYE RAMSEY JOHNSON         915 FOREST HILLS         CARLSBAD, IM 8221           71 201 21. MISSA         PO BOX 10053         F1 . WORTH, IX 78161-01           71 21 21 21 11 WINER ST.         HOBBS, IM 8224-712           71 21 21 21 11 WINER ST.         HOBBS, IM 8224-713           71 21 21 21 21 21 21 21 21 21 21 21 21 21	R R E. PETSCHKE E. PETSCHKE ERN & ERN & KSPOON JR. AND & ROYALTY SSHIP K	2111 LA HUERTA DR. 2014 W. TEXAS 209 1/2 N. MESA 200 1/2 N. MESA 2519 OHIO 2 0 BOX 1687 2 0 BOX 1687 2 0 BOX 2018 415 FOREST HILLS 2 0 BOX 20189 2 0 BOX 10635 2 0 BOX 1019 2 0 BOX 1919 2 0 BOX 156 2 0 BOX 156 2 0 BOX 888 2 0 BOX 888	CARLSBAD, N M 88220 CARLSBAD, N M 88220 CARLSBAD, N M 88220 CARLSBAD, N M 88220 CARLSBAD, N M 88221-1687 CARLSBAD, N M 88221-1687 CARLSBAD, N M 88221-2018 CARLSBAD, N M 88221-2018 CARLSBAD, N M 88221-2018 CARLSBAD, N M 88221-2018 FT. WORTH, T 7518 DALLAS, T 75218 FT. WORTH, T 76185-0635 HOBBS, N M 88240-2712 HOBBS, N M 88241 LITTLEFIELD, T 79339 LITTLEFIELD, T 79339
MARY L ERVIN         dot W. TEXAS         CARLSBAD, NM 88220           PO BORVIER AA         CARLSBAD, NM 88220           PO BORY 1687         CARLSBAD, NM 88220           PO BORY 1687         CARLSBAD, NM 88220           PO BORY 1687         CARLSBAD, NM 88220           PO BORY 2016         CARLSBAD, NM 88220           Z519 OHIO         CARLSBAD, NM 88220           Z610 FIL         CARLSBAD, NM 88221           PO BORY 2016         CARLSBAD, NM 88221           Z712 FIL         CARLSBAD, NM 88221           Z00 BILLYE RAMSEY JOHNSON         9415 FOREST HILLS         CARLSBAD, NM 88221           Z00 BILLYE RAMSEY JOHNSON         P0 BOX 20163         FT. WORTH, TX 75165           Z01 SC JUL         P0 BOX 106655         FT. WORTH, TX 75165           Z01 SC JULB DRIVE         P0 BOX 10655         UTTLEFIELD, TY 7333           Z01 SC JULB DRIVE         P0 BOX 155         UTTLEFIELD, TY 7333           Z01 SC JULB DRIVE         DONOVENT         LUNCHER, TX 7333           Z01 SC JULB DRIVE         LONOVEN, TX 75602-16         LONOVEN, TX 75602-16           Z01 SC JULB DRIVE         LONOVEN, TX 75602-16         LONOVEN, TX 75602-16           Z01 SC JULB DRIVE         LONOVEN, TX 75602-16         LONOVEN, TX 75602-16           Z01 SC JL S WITT <t< td=""><td>RE PETSCHKE E. PETSCHKE E. PETSCHKE E. PETSCHKE AND &amp; ROYALTY AND &amp; ROYALTY SSHIP CSHIP CS</td><td>09 1/2 N. TEXAS 09 1/2 N. MESA 0 DRAWER AA 2619 OHIO 0 BOX 1687 0 BOX 1687 0 BOX 2018 20126 E. EDWARD DRIVE 4415 FOREST HILLS 2 0 BOX 961089 0 0 BOX 9919 0 0 BOX 1919 0 BOX 1919 0 BOX 156 0 BOX 888 0 BOX 888</td><td>CARLSBAD, N M 88220 CARLSBAD, N M 88220 CARLSBAD, N M 88220 CARLSBAD, N M 88220 CARLSBAD, N M 88221-1687 CARLSBAD, N M 88221-1687 CARLSBAD, N M 88221-2018 CARLSBAD, N M 88221-2018 CLINTON TOWNSHIP, MI 48038 DALLAS, TX 75218 FT. WORTH, TX 76165-0635 FT. WORTH, TX 76165-0635 FT. WORTH, TX 76165-0635 HOBBS, N M 88240-2712 HOBBS, N M 88241 LITTLEFIELD, TX 79339 LITTLEFIELD, TX 79339</td></t<>	RE PETSCHKE E. PETSCHKE E. PETSCHKE E. PETSCHKE AND & ROYALTY AND & ROYALTY SSHIP CSHIP CS	09 1/2 N. TEXAS 09 1/2 N. MESA 0 DRAWER AA 2619 OHIO 0 BOX 1687 0 BOX 1687 0 BOX 2018 20126 E. EDWARD DRIVE 4415 FOREST HILLS 2 0 BOX 961089 0 0 BOX 9919 0 0 BOX 1919 0 BOX 1919 0 BOX 156 0 BOX 888 0 BOX 888	CARLSBAD, N M 88220 CARLSBAD, N M 88220 CARLSBAD, N M 88220 CARLSBAD, N M 88220 CARLSBAD, N M 88221-1687 CARLSBAD, N M 88221-1687 CARLSBAD, N M 88221-2018 CARLSBAD, N M 88221-2018 CLINTON TOWNSHIP, MI 48038 DALLAS, TX 75218 FT. WORTH, TX 76165-0635 FT. WORTH, TX 76165-0635 FT. WORTH, TX 76165-0635 HOBBS, N M 88240-2712 HOBBS, N M 88241 LITTLEFIELD, TX 79339 LITTLEFIELD, TX 79339
(600 1/2 N. MESA         CARLSBAD, NM 88220           P O DRAWER AA         CARLSBAD, NM 88220           P O DRAWER AA         CARLSBAD, NM 88220           P O DRAWER AA         CARLSBAD, NM 88220           P O BOX 3015         CARLSBAD, NM 88221           P O DRAWER AMSEY JOHNSON         P 0 BOX 3016         CARLSBAD, NM 88221           CARLSBAD, NM 88221         CARLSBAD, NM 88221         CARLSBAD, NM 88221           CO BILLY EAMSEY JOHNSON         9415 FOREST HILLS         CARLSBAD, NM 88221           CANTA FE RALLWAY COMPANY         P 0 BOX 3019         FT. WORTH, TX 75161-0           CARLSBAD, NM 8221         P 0 BOX 1018         FT. WORTH, TX 75161-0           CARLSBAD, NM 8221         P 0 BOX 1018         FT. WORTH, TX 75161-0           CARLSBAD, NM 8221         P 0 BOX 1018         FT. WORTH, TX 75161-0           CARLSBAD, NM 8221         P 0 BOX 1018         FT. WORTH, TX 75161-0           CARLSBAD, NM 8221         P 0 BOX 1018         FT. WORTH, TX 75161-0           CARLSBAD, NM 8221         P 0 BOX 1018         FT. WORTH, TX 75161-0           CARLSBAD, NM 8221         P 0 BOX 1018         FT. WORTH, TX 75161-0           CARLSBAD, NM 8221         P 0 BOX 1018         P 0 BOX 1018           P 0 BOX 1018         P 0 BOX 802         LITTLEFIELD, TX 75032      <	E. PETSCHKE ERN & SSPOON JR. AND & ROYAL TY SSHIP VING & GREAK VING & GREAK	009 1/2 N. MESA 0 DRAWER AA 2519 OHIO 0 BOX 1687 0 BOX 2018 12126 E. EDWARD DRIVE 415 FOREST HILLS 0 BOX 201089 0 BOX 100635 1919 N. TURNER ST. 0 BOX 1919 0 BOX 156 0 BOX 158 0 BOX 888	CARLSBAD, N M 88220 CARLSBAD, N M 88220 CARLSBAD, N M 88220 CARLSBAD, N M 88221-1687 CARLSBAD, N M 88221-1687 CARLSBAD, N M 88221-2018 CARLSBAD, N M 88221-2018 T NORTH, TX 76161-0089 FT. WORTH, TX 76161-0089 FT. WORTH, TX 76165-0635 HOBBS, N M 88240-2712 HOBBS, N M 88240-2712 HOBBS, N M 88240-2712 HOBBS, N M 88240-2712 LITTLEFIELD, TX 79339 LITTLEFIELD, TX 79339
P O DRAWER AA         CARLSBAD, NM 88220           2619 OHIO         Z619 OHIO         CARLSBAD, NM 88220           2619 OHIO         CARLSBAD, NM 88220         CARLSBAD, NM 88221           P O BOX 1837         P O BOX 1837         CARLSBAD, NM 88221           7 CARLSBAD, NM 88221         CARLSBAD, NM 88221         CARLSBAD, NM 88221           7 CARLSBAD, NM 88221         24126 E EDWARD DRIVE         CLINTON TOWNHIP, NR 756140           7 COBILLYE RAMSEY JOHNSON         3415 FOREST HILLS         CLINTON TOWNHIP, NR 756140           7 COBILLYE RAMSEY JOHNSON         3415 FOREST HILLS         CLINTON TOWNHIP, NR 756140           7 COD BRETT WITHERSPONN         P O BOX 1919         POBBS, NM 88240-712           7 COD BRETT WITHERSPONN         P O BOX 1916         HOBBS, NM 88240-712           7 COD JS, NUT         P O BOX 1916         HOBBS, NM 88240-713           7 S CO JS         P O BOX 1919         HOBBS, NM 88240-713           7 S CO J, S, WIT         P O BOX 1825         LITTLEFIELD, TX 7333           7 S CO J, S, WIT         P O BOX 1279         LONGVIEW, TX 75602-14           7 S S S CO J, S CO J, S CULB DRIVE         LONGVIEW, TX 75602-14         LONGVIEW, TX 75602-14           7 S S S CO J, S CULJ DRIVE         LONGVIEW, TX 75602-14         LONGVIEW, TX 75602-14           7 S S J, S CU J, S WIT	E. PETSCHKE ERN & REPOON JR. AND & ROYAL TY KSHIP KSHIP ING & GREAK	0 0 DRAWER AA 5519 OHIO 2 0 BOX 1687 2 0 BOX 2018 42126 E. EDWARD DRIVE 9415 FOREST HILLS 2 0 BOX 100635 1919 N. TURNER ST. 2 0 BOX 1919 2 0 BOX 1919 2 0 BOX 156 2 0 BOX 156 2 0 BOX 888	CARLSBAD, N M 88220 CARLSBAD, N M 88220 CARLSBAD, N M 88221-1687 CARLSBAD, N M 88221-1687 CARLSBAD, N M 88221-2018 CARLSBAD, N M 88221-2018 CLINTON TOWNSHIP, MI 48038 DALLAS, TX 75218 FT. WORTH, TX 76161-0089 FT. WORTH, TX 76161-0089 FT. WORTH, TX 76185-0635 HOBBS, N M 88241 HOBBS, N M 88241 HOBBS, N M 88241 LITTLEFIELD, TX 79339 LITTLEFIELD, TX 79339
23:9 OHIO         23:9 OHIO         CARLSBAD, NM 88220           P O BOX 1637         C ARLSBAD, NM 88221           P O BOX 1637         C ARLSBAD, NM 88221           P O BOX 1647         C ARLSBAD, NM 88221           ATT C ARLSBAD, NM 88271         2000 TOWNSHIP, MI 88271           CO BILLYE RAMSEY JOHNSON         9415 FOREST HILS         D ALLAS, TX 75218           SANTA FE RALWAY COMPANY         P O BOX 9606         FT. WORTH, TX 761650           CO BILLYE RAMSEY JOHNSON         P O BOX 9606         FT. WORTH, TX 761650           CO BILLYE RAMSEY JOHNSON         P O BOX 9606         FT. WORTH, TX 761650           CO BILLYE RAMSEY JOHNSON         P O BOX 960         HTLAS, TX 7533           COO BILLYE RAMSEY JOHNSON         P O BOX 960         HTLAS, TX 7533           D BARTON BOTHERS         P O BOX 960         HTLEFIELD, TX 79339           D BARTON POWNEND         P O BOX 988         LITTLEFIELD, TX 79339           D BARTON         D BOX 986         LITTLEFIELD, TX 79339           D BARTON         D BOX 986         LITTLEFIELD, TX 79339           D BARTON         D BOX 982         LITTLEFIELD, TX 79339           D BARTON         D BOX 9826         LITTLEFIELD, TX 79339           D BARTON         D BOX 9826         LITTLEFIELD, TX 79339           <	E. PETSCHKE ERN & KSPOON JR. AND & ROYALTY KSHIP KSHIP ING & GREAK	2519 OHIO 2 0 BOX 1687 2 0 BOX 2018 22126 E. EDWARD DRIVE 2415 FOREST HILLS 2415 FOREST HILLS 2415 FOREST HILLS 2 0 BOX 100635 20 BOX 1919 2 0 BOX 1919 2 0 BOX 156 2 0 BOX 158 2 0 BOX 888	CARLSBAD, N M 88220 CARLSBAD, N M 88221-1687 CARLSBAD, N M 88221-1687 CARLSBAD, N M 88221-2018 CLINTON TOWNSHIP, MI 48038 CLINTON TOWNSHIP, MI 48038 DALLAS, TX 75218 PALLAS, TX 75218 FT. WORTH, TX 76161-0089 FT. WORTH, TX 76161-0089 FT. WORTH, TX 76185-0635 HOBBS, N M 88241 HOBBS, N M 88241 HOBBS, N M 88241 HOBBS, N M 88241 LITTLEFIELD, TX 79339 LITTLEFIELD, TX 79339
P 0 B0X 1687         CARLSBAD, N M 88221-1           P 0 B0X 2018         CARLSBAD, N M 88221-1           CO BILLYE RAMSEY JOHNSON         94126 E EDWARD DRVE         CARLSBAD, N M 88221-1           SANTA FE RALWAY COMPANY         P 0 B0X 10655         F1. WORTH, TX 75161-0           SANTA FE RALWAY COMPANY         P 0 B0X 10655         F1. WORTH, TX 75161-0           SANTA FE RALWAY COMPANY         P 0 B0X 10655         F1. WORTH, TX 75161-0           SANTA FE RALWAY COMPANY         P 0 B0X 10655         F1. WORTH, TX 75161-0           SANTA FE RALWAY COMPANY         P 0 B0X 10655         HOBBS, N M 88241           P 0 B0X 155         P 0 B0X 156         UTTLEFIELD, TX 7333           P 0 B0X 166         P 0 B0X 10655         UTTLEFIELD, TX 7333           P 0 B0X 167         P 0 B0X 1075         UTTLEFIELD, TX 7333           P 0 B0X 167         UTTLEFIELD, TX 7333         UTTLEFIELD, TX 7333           P 0 B0X 167         UTTLEFIELD, TX 7333         UTTLEFIELD, TX 7333           P 0 B0X 167         UTTLEFIELD, TX 7333         UTTLEFIELD, TX 7333           P 0 B0X 1779         P 0 B0X 1779         UDNG/EW, TX 7560-11           P 1 0 D13         P 0 B0X 1279         UTLLEFIELD, TX 7333           P 1 0 D13         P 0 B0X 1279         UTLLEFIELD, TX 7333           P 1 0 D13 <td>E. PETSCHKE ERN &amp; RSPOON JR. AND &amp; ROYAL TY SHIP SHIP SHIP ING &amp; GREAK</td> <td>0 0 BOX 1687 0 BOX 2018 12126 E. EDWARD DRIVE 1415 FOREST HILLS 0 0 BOX 961089 0 0 BOX 100635 1919 N. TURNER ST. 0 0 BOX 1919 0 0 BOX 156 0 0 BOX 888 0 0 BOX 888</td> <td>CARLSBAD, N M 88221-1687 CARLSBAD, N M 88221-2018 CLINTON TOWNSHIP, MI 48038 DALLAS, TX 75218 FT. WORTH, TX 76161-0089 FT. WORTH, TX 76185-0635 HOBBS, N M 88240-2712 HOBBS, N M 88241 HOBBS, N M 88241 HOBBS, N M 88241 LITTLEFIELD, TX 79339 LITTLEFIELD, TX 79339</td>	E. PETSCHKE ERN & RSPOON JR. AND & ROYAL TY SHIP SHIP SHIP ING & GREAK	0 0 BOX 1687 0 BOX 2018 12126 E. EDWARD DRIVE 1415 FOREST HILLS 0 0 BOX 961089 0 0 BOX 100635 1919 N. TURNER ST. 0 0 BOX 1919 0 0 BOX 156 0 0 BOX 888 0 0 BOX 888	CARLSBAD, N M 88221-1687 CARLSBAD, N M 88221-2018 CLINTON TOWNSHIP, MI 48038 DALLAS, TX 75218 FT. WORTH, TX 76161-0089 FT. WORTH, TX 76185-0635 HOBBS, N M 88240-2712 HOBBS, N M 88241 HOBBS, N M 88241 HOBBS, N M 88241 LITTLEFIELD, TX 79339 LITTLEFIELD, TX 79339
PC BOX 2018         CARLSBAD, NM 882214           CLINTON ITONNISOIN         42126 E. EDWARD DRIVE         CLINTON TOWNISHIP, MI           CJO BILLYE RAMSEY JOHNSON         P0 BOX 1015         T. WORTH, TX 75161-01           SANTA E FRALWAY COMPANY         P0 BOX 1069         F1. WORTH, TX 75161-01           CJO BRETT WITHERSPOIN         P0 BOX 1019         P0 BBS, NM 88241           BARTON BROTHERS         P0 BOX 1019         HOBBS, NM 88241           P0 BOX 1015         P0 BOX 1019         HOBBS, NM 88241           P1 F1 WITHERSPOIN         P0 BOX 1019         HOBBS, NM 88241           P1 P1 P1 P1 P1         P0 BOX 1019         HOBBS, NM 88241           P1 P1 P1 P1 P1         P0 BOX 1019         HOBBS, NM 88241           P1 P1 P1 P1 P1         P0 BOX 1019         HOBBS, NM 88241           P1 P1 P1 P1 P1         P1 P1 P1         P1 P1           P1 P1 P1 P1         P1 P1 P1         P1 P1           P1 P1 P1 P1         P1 P1         P1 P1           P1 P1 P1 P1         P1 P1         P1 P1           P1 P1 P1 P1         P1 P1         P1 P1           P1 P1 P1 P1         P1 P1         P1 P1           P1 P1 P1         P1 P1         P1 P1           P1 P1 P1         P1 P1         P1 P1	E. PETSCHKE ERN & KSPOON JR. AND & ROYALTY SHIP VING & GREAK VING & GREAK	0 0 BOX 2018 22126 E. EDWARD DRIVE 415 FOREST HILLS 0 180X 961089 0 0 BOX 100635 1919 N. TURNER ST. 0 0 BOX 1919 0 0 BOX 156 0 0 BOX 888 0 0 BOX 888	CARLSBAD, N M 88221-2018 CLINTON TOWNSHIP, MI 48038 DALLAS, TX 75218 FT. WORTH, TX 76161-0089 FT. WORTH, TX 76185-0635 HOBBS, N M 88240-2712 HOBBS, N M 88241 LITTLEFIELD, TX 79339 LITTLEFIELD, TX 79339
Actical E EDWARD DRIVE         CLINTON TOWNSHIP, MI           CO BILLYE RAMSEY JOHNSON         3415 FOREST HILLS         DALLAS, TX 75218           SANTA FE RALIWAY COMPANY         P O BOX 100635         DALLAS, TX 7618-00           CO BRETT WITHERSPOON         1919 NL TURNER ST.         HOBBS, NM 8824-713           BARTON BROTHERS         P O BOX 1919         HOBBS, NM 88241           P O BOX 1919         P O BOX 1919         HOBBS, NM 88241           P O BOX 1915         P O BOX 1919         HOBBS, NM 88241           P O BOX 156         UTTLEFIELD, TX 73339         LITTLEFIELD, TX 73334           P O BOX 157         P O BOX 158         LITTLEFIELD, TX 73334           P O BOX 158         DALLAG, TX 75602-11         2354 9376 STREET           P O BOX 250         LITTLEFIELD, TX 73334         LITTLEFIELD, TX 73335           D J S, WIT         P O BOX 250         LITTLEFIELD, TX 73335           D J S, WIT         P O BOX 250         LITTLEFIELD, TX 73335           D J S, WIT         P O BOX 250         LITTLEFIELD, TX 73335           D J S, WIT         P O BOX 250         LITTLEFIELD, TX 73935           D J S, WIT         P O BOX 250         LITTLEFIELD, TX 73936           D J S, WIT         P O BOX 251         LITTLEFIELD, TX 79701           D J S, WIT	E. PETSCHKE ERN & KSPOON JR. AND & ROYALTY SSHIP SSHIP VING & GREAK VING & GREAK	42126 E. EDWARD DRIVE 4415 FOREST HILLS 0 BOX 961089 0 BOX 100635 9 0 BOX 1919 0 BOX 1919 0 BOX 156 0 BOX 888 0 BOX 888	CLINTON TOWNSHIP, MI 48038 DALLAS, TX 75218 FT. WORTH, TX 76161-0089 FT. WORTH, TX 76165-0635 HOBBS, N M 88240-2712 HOBBS, N M 88241 HOBBS, N M 88241 LITTLEFIELD, TX 79339 LITTLEFIELD, TX 79339
Cio Bill YE RAMSEY JOHNSON         9415 FOREST HILLS           SANTA FE RAILWAY COMPANY         P O BOX 961089           Cio BRETT WITHERSPOON         P O BOX 100635           BARTON BROTHERS         1919 N. TURNER ST.           BARTON BROTHERS         P O BOX 1919           P O BOX 1919         P O BOX 1919           P O BOX 1919         P O BOX 1919           P O BOX 187         P O BOX 187           P O BOX 188         P O BOX 188           P O BOX 188         P O BOX 188           P O BOX 188         P O BOX 187           P O BOX 188         P O BOX 282           P O BOX 202         201 S. CLUB DRIVE           P O BOX 292         201 S. CLUB DRIVE           P O BOX 292         201 S. CLUB DRIVE           P O BOX 279         P O BOX 279           P O BOX 279         P O BOX 279           P O BOX 270         P O BOX 270           P O BOX 271         P O BOX 270           P O BOX 271         P O BOX 272           P O BOX 272         P O BOX 272           P O BOX 27	ERN & SEPOON JR. AND & ROYAL TY SSHIP SSHIP UING & GREAK	9415 FOREST HILLS 0 BOX 961089 0 BOX 100635 1919 N. TURNER ST. 0 BOX 1919 0 BOX 156 0 BOX 888 0 BOX 888	DALLAS, TX 75218 FT. WORTH, TX 76161-0089 FT. WORTH, TX 76185-0635 HOBBS, N M 88240-2712 HOBBS, N M 88241 HOBBS, N M 88241 LITTLEFIELD, TX 79339 LITTLEFIELD, TX 79339
SANTA FE RAILWAY COMPANY         P O BOX 961089           C/O BRETT WITHERSPOON         P O BOX 100635           BARTON BROTHERS         1919 N. TURNER ST.           P O BOX 1919         P O BOX 1919           P O BOX 156         P O BOX 156           P O BOX 156         P O BOX 252           P O BOX 252         235-B 23RD STREET           P O BOX 252         201 S. CLUB DRIVE           P O BOX 252         201 S. CLUB DRIVE           P O BOX 2510         P O BOX 2510           P O BOX 2510         P O BOX 2510           P O BOX 2510         P O BOX 2510           P O BOX 1010ISIANA         P O BOX 2512           P O BOX 2512         P O BOX 2512           P O BOX 2515         P O BOX 2512	ERN & SSPOON JR. AND & ROYAL TY SSHIP SSHIP VING & GREAK VING & GREAK	0 BOX 961089 0 BOX 100635 1919 N. TURNER ST. 0 BOX 1919 0 BOX 156 0 BOX 888 0 BOX 888	FT. WORTH, TX 76161-0089 FT. WORTH, TX 76185-0635 HOBBS, N M 88240-2712 HOBBS, N M 88241 HOBBS, N M 88241 LITTLEFIELD, TX 79339 LITTLEFIELD, TX 79339
C/O BRETT WITHERSPOON         P O BOX 100635           BARTON BROTHERS         1919 N. TURNER ST.           BARTON BROTHERS         1919 N. TURNER ST.           BARTON BROTHERS         1919 N. TURNER ST.           P O BOX 1919         P O BOX 1916           P O BOX 186         P O BOX 186           P O BOX 283         P O BOX 888           P O BOX 888         P O BOX 888           P O BOX 888         P O BOX 888           P O BOX 800         235-B 23RD STREET           P O BOX 810         P O BOX 810           P O BOX 1279         201 S. CLUB DRIVE           P O BOX 1279         P O BOX 1279           P P O BOX 1279         P O BOX 1279           P P O BOX 1018         P O BOX 10428           P P O BOX 10428         P O BOX 10428           P P O BOX 10428         P O BOX 10428           P P BOX 10428         P O BOX 10428           P P BOX 10428         P O BOX 10428	RSPOON JR. AND & ROYALTY KSHIP KSHIP IING & GREAK IING & GREAK	0 0 BOX 100635 1919 N. TURNER ST. 2 0 BOX 1919 2 0 BOX 156 2 0 BOX 888 2 0 BOX 888	FT. WORTH, TX 76185-0635 HOBBS, NM 88240-2712 HOBBS, NM 88241 HOBBS, NM 88241 LITTLEFIELD, TX 79339 LITTLEFIELD, TX 79339
BARTON BROTHERS         1919 N. TURNER ST.           PO BOX 1919         PO BOX 1919           PO BOX 1916         PO BOX 1916           PO BOX 201         PO BOX 888           PO BOX 888         PO BOX 888           PO BOX 808         PO BOX 888           PO BOX 808         PO BOX 888           PO BOX 808         PO BOX 808           PO BOX 922         201 S. CLUB DRIVE           C/O J. S. WITT         PO BOX 222           OF THE ROXIE L. WILLIAMS TRUST         2236 E. FAIRFIELD           OF THE ROXIE L. WILLIAMS TRUST         2236 E. FAIRFIELD           OF THE ROXIE L. WILLIAMS TRUST         2236 E. FAIRFIELD           OF THE ROXIE L. WILLIAMS TRUST         2236 E. FAIRFIELD           OF THE ROXIE L. WILLIAMS TRUST         200 V 0393           OF THE ROXIE L. WILLIAMS TRUST         200 W 00016A28           OF OD OK 26	AND & ROYALTY TSHIP TSHIP ASHID ASHI	1919 N. TURNER ST. 2 0 BOX 1919 2 0 BOX 156 2 0 BOX 888 2 0 BOX 888	HOBBS, N M 88240-2712 HOBBS, N M 88241 HOBBS, N M 88241 LITTLEFIELD, TX 79339 LITTLEFIELD, TX 79339
PO BOX 1919           PO BOX 156           PO BOX 888           PO BOX 952           235-B 23RD STREET           PO BOX 952           2015. CLUB DRIVE           2017. CLUB DRIVE           2017. CLUB DRIVE           2017. CODFR. TRUSTE           2017. CODFR. TRUSTE           2017. CONTRATI, STE. 200           COTH CINNATI, STE. 208           200 W. DOUGLAS, STE. 600	ING & GREAK	0 BOX 1919 2 0 BOX 156 2 0 BOX 888 2 0 BOX 888	HOBBS, N M 88241 HOBBS, N M 88241 LITTLEFIELD, TX 79339 LITTLEFIELD, TX 79339
P 0 B0X 156           P 0 B0X 888           P 0 B0X 888           P 0 B0X 888           P 0 B0X 888           P 0 B0X 952           235-B 23RD STREET           P 0 B0X 952           P 0 B0X 952           201 S. CLUB DRIVE           201 S. WITT           P 0 B0X 292           CO J. S. WITT           P 0 B0X 292           CO J. S. WITT           P 0 B0X 292           P 0 B0X 292           P 0 B0X 510           P 0 B0X 510           P 0 B0X 1279           P 0 B0X 1279           P 0 B0X 10428           P 0 B0X 51510           P 0 B0X 51510           P 0 B0X 51510           P 0 B0X 10428           P 0 B0X 51510	VING & GREAK	0 BOX 156 0 BOX 888 0 BOX 888	HOBBS, N M 88241 LITTLEFIELD, TX 79339 LITTLEFIELD, TX 79339
PO BOX 888           PO BOX 888           PO BOX 888           235-B 23RD STREET           235-B 23RD STREET           201 S. CLUB DRIVE           201 S. WITT           212 INDIANA	ING & GREAK	0 BOX 888 0 BOX 888	LITTLEFIELD, TX 79339 LITTLEFIELD, TX 79339
PO BOX 888           235-B 23RD STREET           201      200           200     <	ĽC.	 2 O BOX 888	LITTLEFIELD, TX 79339
235-B 23RD STREET         PO BOX 952         201 S. CLUB DRIVE         201 S. WITT         212 INDIANA         200 WEST LOUISIANA         200 WEST LOUISIANA         200 W. FOUGLABLE         200 W. FOUGLABLE         200 W. DOUGLAS, STE. 600	INC.		
PO BOX 952           201 S. CLUB DRIVE           201 S. CLUB DRIVE           201 S. CLUB DRIVE           201 S. CLUB DRIVE           PO BOX 292           C/O J. S. WITT           PO BOX 292           C/O J. S. WITT           PO BOX 292           C/O J. S. WITT           PO BOX 292           PO BOX 292           PO BOX 292           PO BOX 1279           PO BOX 510           2112 INDIANA           OF THE ROXIE L. WILLIAMS TRUST           2122 INDIANA           OF THE ROXIE L. WILLIAMS TRUST           2112 INDIANA           OF THE ROXIE L. WILLIAMS TRUST           2112 INDIANA           OF THE ROXIE L. WILLIAMS TRUST           2112 INDIANA           PO BOX 510           PO BOX 593           PO BOX 5150           PO BOX 51510           TRUSTEES-ALLEN REVOCABLE TRUST           PO BOX 51510           TRUSTEES-ALLEN REVOCABLE TRUST           CO PATRICIA J. COOPER, TRUSTE           R100 S. SUNSET           CO PATRICIA J. COOPER, TRUST           200 W. POUGLAS, STE. 600	INC.	235-B 23RD STREET	LITTLEFIELD, TX 79339
201 S. CLUB DRIVE         201 S. CLUB DRIVE         201 S. CLUB DRIVE         PO BOX 292         C/O J. S. WITT         PO BOX 292         PO BOX 292         PO BOX 1279         PO BOX 1279         PO BOX 1279         PO BOX 1279         PO BOX 510         PO BOX 5150         PO BOX 5151         PO BOX 51510         TRUSTEES-ALLEN REVOCABLE TRUST         PO BOX 51510         TRUSTEES-ALLEN REVOCABLE TRUST         PO BOX 51510         TRUSTEES-ALLEN REVOCABLE TRUST         PO BOX 51510         FO PO SUNSET         C/O PATRICIA J. COOPER, TRUSTE         B10 SOUTH CINNATI, STE. 208	INC.	P O BOX 952	LITTLEFIELD, TX 79339
201 S. CLUB DRIVE         PO BOX 292         C/O J. S. WITT         PO BOX 1279         PO BOX 510         2112 INDIANA         OF THE ROXIE L. WILLIAMS TRUST         2236 E. FAIRFIELD         1000 WEST LOUISIANA         PO BOX 510         PO BOX 993         PO BOX 510         PO BOX 1684         PO BOX 1684         PO BOX 2572         OF THE RSG TRUST DTD 9-3-99         PO BOX 2572         OF THE RSG TRUST DTD 9-3-99         PO BOX 2572         OF THE RSG TRUST DTD 9-3-99         PO BOX 2572         OF THE RSG TRUST DTD 9-3-99         PO BOX 2572         OF DOX 2572         OF THE RSG TRUST DTD 9-3-99         PO BOX 2572         OF THE RSG TRUST DTD 9-3-99         PO BOX 2572         OF DOX 2572         OF DOX 2572         OF DOX 2572         OF DOX 2572		201 S. CLUB DRIVE	LONGVIEW, TX 75602-1509
PO BOX 292           C/O J. S. WITT         PO BOX 1279           C/O J. S. WITT         PO BOX 510           PO BOX 510         PO BOX 510           OF THE ROXIE L. WILLIAMS TRUST         2112 INDIANA           OF THE ROXIE L. WILLIAMS TRUST         2236 E. FAIRFIELD           OF THE ROXIE L. WILLIAMS TRUST         2236 E. FAIRFIELD           OF THE ROXIE L. WILLIAMS TRUST         2236 E. FAIRFIELD           OF THE ROXIE L. WILLIAMS TRUST         2236 E. FAIRFIELD           OF THE ROXIE L. WILLIAMS TRUST         2236 E. FAIRFIELD           OF THE ROXIE L. WILLIAMS TRUST         2236 E. FAIRFIELD           OF THE ROXIE L. WILLIAMS TRUST         200 X 1684           PO BOX 5572         0           OF THE RSG TRUST D1D 9-3-99         PO BOX 1684           PO BOX 2572         PO BOX 2572           OF THE RSG TRUST D1D 9-3-99         PO BOX 5572           OF THE RSG TRUST D1D 9-3-99         PO BOX 5572           OF THE RSG TRUST D1D 9-3-99         PO BOX 5572           OF THE RSG TRUST D1D 9-3-99         PO BOX 5572           OF THE RSG TRUST D1D 9-3-99         PO BOX 51540           TRUSTEES-ALLEN REVOCABLE TRUST         12717 ARROWHEAD DRIVE           C/O PATRICIA J. COOPER, TRUST         12717 ARROWHEAD DRIVE           C/O PATRICIA J. COOPER,		201 S. CLUB DRIVE	LONGVIEW, TX 75602-1509
C/O J. S. WITT       P O BOX 1279         C/O J. S. WITT       P O BOX 510         P O BOX 510       2112 INDIANA         OF THE ROXIE L. WILLIAMS TRUST       2236 E FAIRFIELD         OF THE ROXIE L. WILLIAMS TRUST       2236 E FAIRFIELD         OF THE ROXIE L. WILLIAMS TRUST       2236 E FAIRFIELD         OF THE ROXIE L. WILLIAMS TRUST       2236 E FAIRFIELD         OF THE ROXIE L. WILLIAMS TRUST       200 K 0933         OF THE ROXIE L. WILLIAMS TRUST       P O BOX 993         P O BOX 1684       P O BOX 1684         P O BOX 1684       P O BOX 2572         OF THE RSG TRUST DTD 9-3-99       P O BOX 2572         OF THE RSG TRUST DTD 9-3-99       P O BOX 2572         OF THE RSG TRUST DTD 9-3-99       P O BOX 2572         OF THE RSG TRUST DTD 9-3-99       P O BOX 2572         OF THE RSG TRUST DTD 9-3-99       P O BOX 2572         OF THE RSG TRUST DTD 9-3-99       P O BOX 2572         OF THE RSG TRUST DTD 9-3-99       P O BOX 2572         OF THE RSG TRUST DTD 9-3-99       P O BOX 51610         TRUSTEES-ALLEN REVOCABLE TRUST       12717 ARROWHEAD DRIVE         C/O PATRICIA J. COOPER, TRUST       1409 S. SUNSET         C/O PATRICIA J. COOPER, TRUST       200 W. DOUGLAS, STE. 600		P O BOX 292	LOVING, N M 88256-0292
PO BOX 510           0F THE ROXIE L. WILLIAMS TRUST         212 INDIANA           0F THE ROXIE L. WILLIAMS TRUST         2236 E. FAIRFIELD           1000 WEST LOUISIANA         1000 WEST LOUISIANA           PO BOX 993         1000 WEST LOUISIANA           PO BOX 903         PO BOX 1684           PO BOX 1684         PO BOX 1684           PO BOX 1684         PO BOX 2572           OF THE RSG TRUST DTD 9-3-99         PO BOX 2572           OF THE RSG TRUST DTD 9-3-99         PO BOX 2572           OF THE RSG TRUST DTD 9-3-99         PO BOX 2572           OF THE RSG TRUST DTD 9-3-99         PO BOX 2572           OF THE RSG TRUST DTD 9-3-99         PO BOX 2572           OF THE RSG TRUST DTD 9-3-99         PO BOX 2572           OF THE RSG TRUST DTD 9-3-99         PO BOX 2572           OF DATRICIA J. COOPER, TRUST         1001 X10, KTE. 208           TRUSTEES-ALLEN REVOCABLE TRUST         1409 S. SUNSET           CO PATRICIA J. COOPER, TRUSTEE         1409 S. SUNSET           CO PATRICIA J. COOPER, TRUSTEE         200 W. DOUGLAS, STE. 600	JERRY WILLIAMS NEVILL MANNING	P O BOX 1279	LOVING, N M 88256-1279
2112 INDIANA       OF THE ROXIE L. WILLIAMS TRUST     2236 E. FAIRFIELD       000 WEST LOUISIANA     1000 WEST LOUISIANA       1000 WEST LOUISIANA     PO BOX 993       PO BOX 993     PO BOX 1684       PO BOX 1684     PO BOX 16428       PO BOX 10428     PO BOX 10428       PO BOX 51510     PO BOX 51510       TRUSTEES-ALLEN REVOCABLE TRUST     12717 ARROWHEAD DRIVE       CO PATRICIA J. COOPER, TRUSTE     1409 S. SUNSET       CO PATRICIA J. COOPER, TRUSTEE     1409 S. SUNSET       B10 SOUTH CININATI, STE. 208     P0 W. DOUGLAS, STE. 600	NEVILL MANNING	P O BOX 510	LOVINGTON, N M 88260
OF THE ROXIE L. WILLIAMS TRUST2236 E. FAIRFIELD000 WEST LOUISIANA1000 WEST LOUISIANA1000 WEST LOUISIANAPO BOX 993PO BOX 913PO BOX 1684PO PO POX 1684PO BOX 1684PO PO POX 1684PO BOX 1684PO POURTICIA J. COOPER, TRUSTE1409 S. SUNSETCO PATRICIA J. COOPER, TRUSTE1409 S. SUNSETPO POURTICIA J. COOPER, TRUSTE810 SOUTH CININATI, STE. 208PO POURTICIA J. COOPER, TRUSTE200 W. DOUGLAS, STE. 600		2112 INDIANA	LUBBOCK, TX 79410
1000 WEST LOUISIANA       PO BOX 993       PO BOX 1684       PO BOX 10428       PO POTH CINCINNATI, STE. 208       PO BOX FILENDAR FILL       PO BOX FILLINARTI, STE. 208       PO BOX FILLINARTI, STE. 600		2236 E. FAIRFIELD	MESA, AZ 85213
PO BOX 993           PO BOX 1684         PO BOX 1684           PO BOX 1684         PO BOX 2572           OF THE RSG TRUST DTD 9-3-99         PO BOX 10428           OF THE RSG TRUST DTD 9-3-99         PO BOX 10428           TRUSTEES-ALLEN REVOCABLE TRUST         PO BOX 51510           TRUSTEES-ALLEN REVOCABLE TRUST         12717 ARROWHEAD DRIVE           C/O PATRICIA J. COOPER, TRUSTEE         1409 S. SUNSET           C/O PATRICIA J. COOPER, TRUSTEE         810 SOUTH CINCINNATI, STE. 208           E         200 W. DOUGLAS, STE. 600	DEBRA H. KUNKEL	1000 WEST LOUISIANA	MIDLAND, TX 79701
P O BOX 1684       P O BOX 2572       OF THE RSG TRUST DTD 9-3-99     P O BOX 2572       OF THE RSG TRUST DTD 9-3-99     P O BOX 10428       TRUSTEES-ALLEN REVOCABLE TRUST     P O BOX 51510       TRUSTEES-ALLEN REVOCABLE TRUST     12717 ARROWHEAD DRIVE       C/O PATRICIA J. COOPER, TRUSTEE     1409 S. SUNSET       C/O PATRICIA J. COOPER, TRUSTEE     1409 S. SUNSET       C/O PATRICIA J. COOPER, TRUSTEE     1403 S. SUNSET       C/O PATRICIA J. COOPER, TRUSTEE     200 W. DOUGLAS, STE. 208	THE BEVERIDGE COMPANY	0 BOX 993	MIDLAND, TX 79702
P O BOX 2572         OF THE RSG TRUST DTD 9-3-99       P O BOX 10428         OF THE RSG TRUST DTD 9-3-99       P O BOX 51510         TRUSTEES-ALLEN REVOCABLE TRUST       12717 ARROWHEAD DRIVE         C/O PATRICIA J. COOPER, TRUSTEE       1409 S. SUNSET         C/O PATRICIA J. COOPER, TRUSTEE       810 SOUTH CINCINNATI, STE. 208         A403 SHERIDAN ST.       200 W. DOUGLAS, STE. 600	GULF COAST OIL & GAS COMPANY	2 O BOX 1684	MIDLAND, TX 79702
OF THE RSG TRUST DTD 9-3-99     P O BOX 10428       P O BOX 51510     P O BOX 51510       TRUSTEES-ALLEN REVOCABLE TRUST     12717 ARROWHEAD DRIVE       C/O PATRICIA J. COOPER, TRUSTEE     1409 S. SUNSET       810 SOUTH CINNATI, STE. 208       403 SHERIDAN ST.       200 W. DOUGLAS, STE. 600	RICHARD S. GADDY	P 0 BOX 2572	MIDLAND, TX 79702
P O BOX 51510       TRUSTEES-ALLEN REVOCABLE TRUST     12717 ARROWHEAD DRIVE       C/O PATRICIA J. COOPER, TRUSTEE     1409 S. SUNSET       810 SOUTH CININATI, STE. 208       4403 SHERIDAN ST.       200 W. DOUGLAS, STE. 600		0 BOX 10428	MIDLAND, TX 79702
TRUSTEES-ALLEN REVOCABLE TRUST       12711 ARROWHEAD DRIVE         C/O PATRICIA J. COOPER, TRUSTEE       1409 S. SUNSET         810 SOUTH CINCINNATI, STE. 208         4403 SHERIDAN ST.         200 W. DOUGLAS, STE. 600	BRAD BENNETT	P O BOX 51510	MIDLAND, TX 79710-1510
C/O PATRICIA J. COOPER, TRUSTEE 1409 S. SUNSET 810 SOUTH CINCINNATI, STE. 208 4403 SHERIDAN ST. 200 W. DOUGLAS, STE. 600		12717 ARROWHEAD DRIVE	OKLAHOMA CITY, OK 73120
810 SOUTH CINCINNATI, STE. 208 4403 SHERIDAN ST. 200 W. DOUGLAS, STE. 600		1409 S. SUNSET	ROSWELL, N M 88201
4403 SHERIDAN ST. 200 W. DOUGLAS, STE. 600	BK EXPLORATION CORPORATION	310 SOUTH CINCINNATI, STE. 208	TULSA, OK 74119
200 W. DOUGLAS, STE: 600	DONNA KIRK STRAHAN	4403 SHERIDAN ST.	UNIVERSITY PARK, MD 20782
	KEITH C. WINSOR & JEANNEEN C. MOORE	200 W. DOUGLAS, STE. 600	WICHITA, KS 67202-3089

•

•

ł,

Section 33:			
CORINNE GRACE		P O BOX 1418	CARLSBAD, N M 88221-1418
W. W. DOLLY	C/O JOHN W. HELD	5710 FAIRVIEW ROAD	GADSDEN, AL 35904-7123
<b>BARTON BROTHERS</b>		1919 N. TURNER ST.	HOBBS, N M 88240-2712
FELIPE & LINDA BARRERA		1929 PECOS HWY	LOVING, N M 88256
VIVIANO & DELIA TREVINO		P 0 B0X 277	LOVING, N M 88256-0277
GASGO, INC.		P 0 B0X 4122	MIDLAND, TX 79702
Section 28:			
SOUTHWESTERN PUBLIC SERVICE CO.		P 0 B0X 1261	AMARILLO, TX 79170-1261
DR. A. H. GUTIERREZ		RR 10, BOX 513C	EDINBURG, TX 78539
VILLAGE OF LOVING		P O BOX 565	LOVING, N M 88256-0056
VICTOR F. ONSUREZ		P O BOX 393	LOVING, N M 88256-0393
SDX ENERGY PARTNERS, L.L.C		511 WEST OHIO, STE. 601	MIDLAND, TX 79701
KAISER-FRANCIS OIL COMPANY		P 0 BOX 21468	TULSA, OK 74121-1468
SYLVITE CORPORATION		6966 SOUTH UTICA, SUITE 200	TULSA, OK 74136

•

۰.

.