j C DATE IN	117/06	SUSPENSE		R Ezcanyim	10/25/040 LOGGED IN	TYPE NSL	APP NO. DTDS062984/1672
				ABOVE	THIS LINE FOR DIVISION USE ONLY		
		N		- Engineeri	SERVATION DI ng Bureau - ive, Santa Fe, NM 8		
		A	DMI	ISTRATIVE	APPLICATIO	ON CHECK	LIST
т	HIS CHECKL	IST IS MAN			E APPLICATIONS FOR EX SSING AT THE DIVISION L		ION RULES AND REGULATIONS
Арри	[DH (on-Stand C-Downi [PC-Poo [\	iard Loc hole Con I Commi NFX-Wat [SW]	nmingling] [CTB-l Ingling] [OLS - Off terflood Expansion] D-Salt Water Dispos		[PLC-Pool/Le OLM-Off-Lease laintenance Exp Pressure Increas	ase Commingling] Measurement] ansion] se]
[1]				n - S <u>pa</u> cing Unit <u>- Si</u>	Which Apply for [A] multaneous Dedication SD	-	
			•	y for [B] or [C] ngling - Storage - Me IC CTB] ols 🗌 d	DLM
		[C]			re Increase - Enhance SWD 🔲 IPI [PPR
		[D]	Other: S	Specify			_
[2]		ICATIO [A]			ck Those Which App verriding Royalty Inte		ot Apply
		[B]	Of	fset Operators, Lease	holders or Surface O	wner	
		[C]	Ap	plication is One Whi	ich Requires Publishe	ed Legal Notice	
		[D]			commissioner of Public Lands,		
		[E]	For	all of the above, Pro	oof of Notification or	Publication is A	ttached, and/or,
		[F]	🗌 Wa	ivers are Attached			
[3]	SUBMI	T ACC	URATE	AND COMPLETI	E INFORMATION	REQUIRED TO	O PROCESS THE TYPE

OF APPLICATION INDICATED ABOVE.

[4] **CERTIFICATION:** I hereby certify that the information submitted with this application for administrative approval is **accurate** and **complete** to the best of my knowledge. I also understand that **no action** will be taken on this application until the required information and notifications are submitted to the Division.

Note: Statement must be completed by an individual with managerial and/or supervisory capacity.

Print or Type Name

Signåture

Title

Date

ConocoPhillips

°J.

2006 OCT 17 AM 10 27

P.O. Box 4289 Farmington, NM 87499

Sent Federal Express

October 16, 2006

New Mexico Oil Conservation Division 1220 South St. Francis Drive Santa Fe, New Mexico 87504

Re: Helen Jackson #2M Unit P, 1188' FSL & 218' FEL, Sec. 33, T29N, R9W San Juan Co, NM API- 30-045-33919

(CASA) FOR its

Dear Sirs:

ConocoPhillips proposes to drill the above reference well location as a commingled well in the Mesaverde and Dakota formations and is applying for administrative approval of an unorthodox gas well location for the Blanco Mesaverde and the Basin Dakota formations.

The subject well was staked 1188' FSL & 218' FEL. Sec. 33, T29N, R9W. Attempts were made to stake the subject well inside the legal window, but we couldn't because of existing facilities, pipeline, washes and extreme terrain in this area we were not able to.

To comply with the New Mexico Oil Conservation Division rules, we are submitting the following for your approval of this non-standard:

- > Approved application for Permit to Drill and C102 at referenced location
- > Offset operator plat
- > 9 section plat
- > Topography plat of Section 33
- > Photo of cliffs surrounding wellsite

Production from the Mesaverde and Dakota is included in the 320-acre gas spacing unit, the east half dedication of Section 33, T29N, R9W.

Burlington Resources, a wholly owned subsidiary of ConocoPhillips is the offset operator of the affected section, and therefore no notification is necessary.

Sincerely Yours

alsy Clussom Patsy Clugston

Sr. Regulatory Specialist

UNITED STATES DEPARTMENT OF THE INTERIOR BUREAU OF LAND MANAGEMENT

1. (1997) (#1597-1977) 1.

h

<u>به د.</u> ۲۰

<u>–––</u> 1a.	Type of Work	5. Lease Number
	DRILL	MMSV NM-079947
		Unit Reporting Number
ь.	Type of Well	6. If Indian, All. or Tribe
	GAS	
•	Operator	7. Unit Agreement Name
	ConocoPhillips	-
	Address & Phone No. of Operator	8. Farm or Lease Name
	PO Box 4289, Farmington, NM 87499	Helen Jackson
		9. Well Number
	(505) 326-9700	#2M
ŀ.	Location of Well	10. Field, Pool, Wildcat
	Unit P (SESE), 1188' FSL & 218' FEL,	Basin DK/Blanco MV
		11. Sec., Twn, Rge, Mer. (NMPM)
	Latitude 360 40' 43.07653 N	Sec. 33, T29N, R09W
	Longitude 107 ⁰ 46'43.32387 W	يېسىرى يې ^{مىرى} نى يەنەبىي
		api# 30-045- 33919
4.	Distance in Miles from Nearest Town	12. County 13. State
	6 mile/Blanco	San Juan Co. NM
5.	Distance from Proposed Location to Nearest Property or 218 '	Lease Line
6.	Acres in Lease	17. Acres Assigned to Well
		DK & MV - 320.0 - (E/2)
8.	Distance from Proposed Location to Nearest Well, Drlg, (Compl, or Applied for on this Lease
9.	Proposed Depth	20. Rotary or Cable Tools
	6777 <i>′</i>	Rotary
1.	Elevations (DF, FT, GR, Etc.)	22. Approx. Date Work will Start
	5851.5' GL	
23.	Proposed Casing and Cementing Program	
	See Operations Plan attached	
24.	Authorized by:	and the second
	Regulatory Assistant	Date
-		
CRM	IT NO. APPF	IOVAL DATE
		Atra abo
APPR	OVED BY	<u>+1-11</u> DATE <u>7/10</u>
Archa	eological Report attached	
~ ~ ~ 10		
'hrea	tened and Endangered Species Report attached This format is issued in lieu of U.S. BLM Form 3160-3	

DRILLING OPERATIONS AUTHORIZED ARE SUBJECT TO COMPLIANCE WITH ATTACHED "GENERAL REQUIREMENTS".

OPERATOR

This action is subject to technical and procedural review pursuant to 43 CFR 3165.8 and oppeal pursuant to 43 CFR 3165.4

District I 1625 N. French Dr., Hobbs, NM 88240 District II (391 W. Grand Avenue, Artesis, NM 88210 <u>District III</u> 1000 Rio Brazos Rd., Aztoc, NM 87410 <u>District IV</u> 1220 S. St. Francis Dr., Santa Fe, NM 87505

State of New Mexico Energy, Minerals & Natural Resources Department OIL CONSERVATION DIVISION 1220 South St. Francis Dr. Santa Fe, NM 87505

Fee Lease - 3 Copies State Lease - 7 Copies Submit to Appropriate District Office Revised June 10, 2003 Form C-102

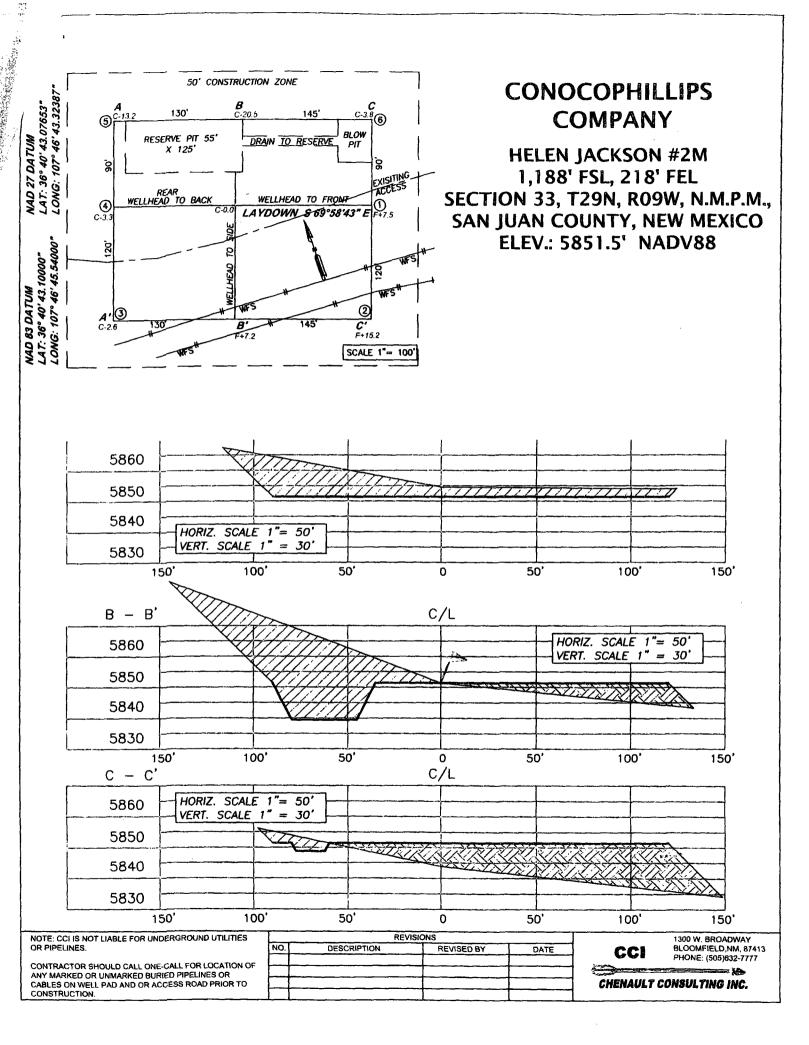
AMMENDED REPORT

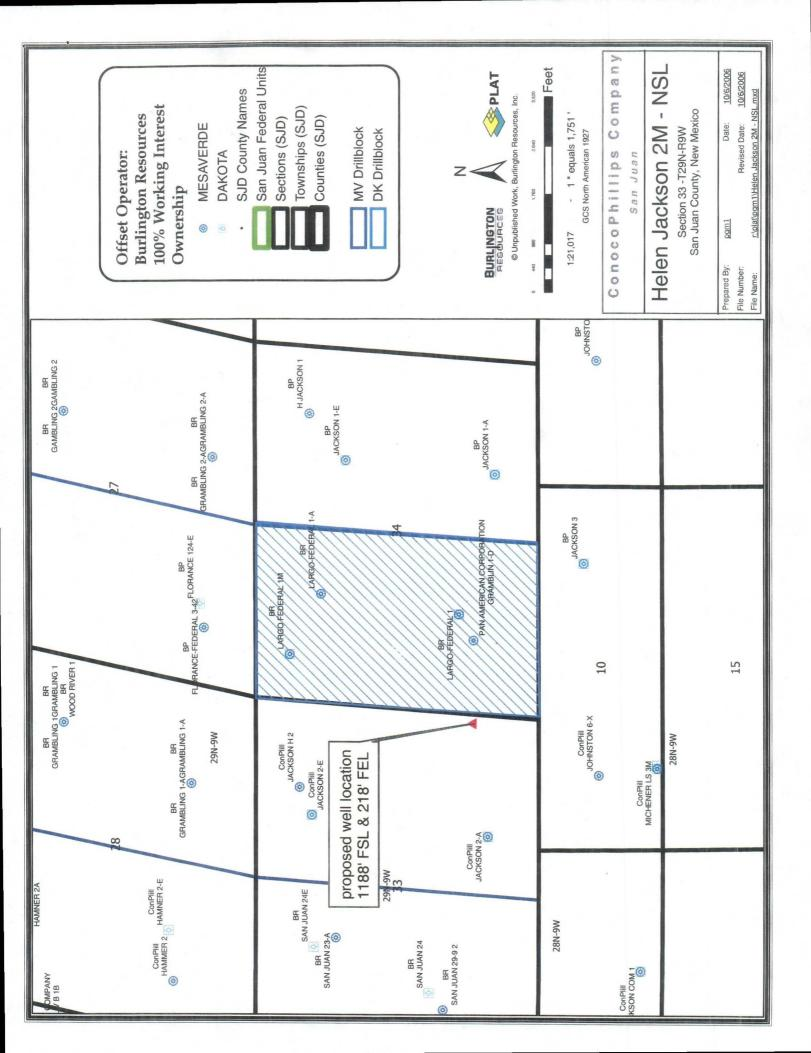
WELL LOCATION AND ACREAGE DEDICATION PLAT


1 API Number			2	Pool Code		³ Pool Name			
30-045-				71599 /	72319		C	DAKOTA / Mes	averde
⁴ Property Co		⁵ Property Name							6 Well Number
		HELEN JACKSON							2M
7 OGRID No.		⁸ Operator Name							⁹ Elevation
217817		CONOCOPHILLIPS COMPANY							5851.5
¹⁰ SURFACE LOCATION									
UL or lot no.	Section	Township	Range	Lot Idn	Feet from the	North/South line	Feet from the	Bast/West line	County
P	33	29-N	0 9- W		1188	SOUTH	218	EAST	SAN JUAN
	·····		¹¹ B	Bottom Ha	ole Location	n If Different From	m Surface		<u></u>
UL or lot no.	Section	Township	Range	Lot Ida	Feet from the	North/South line	Feet from the	East/West line	County
ĺ	1								
¹² Dedicated Acres ¹³ Joint or Infili ¹⁴ Consolidation Code ¹⁵ Order No.									
320.0	1.								
						· ····			

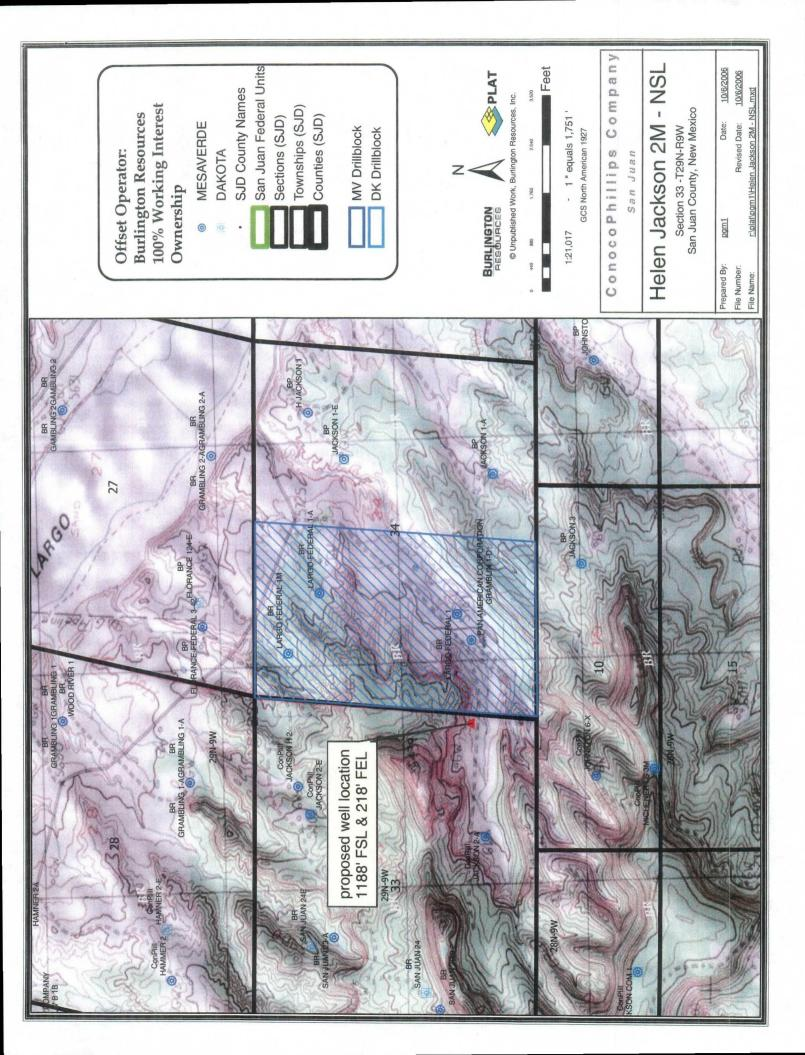
NO ALLOWABLE WILL BE ASSIGNED TO THIS COMPLETION UNTIL ALL INTERESTS HAVE BEEN CONSOLIDATED OR A NON-STANDARD UNIT HAS BEEN APPROVED BY THE DIVISION

16	NORTHEAST OTR COR FD 3-1/4* BRASS CAP	¹⁷ OPERATOR CERTIFICATION
	DEDICATED E/2 SF-079947 SECTION 33 T29N, R09W	17 OPERATOR CERTIFICATION 1 hereby certify that the information constained herein is true and complete to the beat of my knowledge and beild, and that this organization either owns a working interest or unleased netword interest in the land including the proposed bottom hole location or here a right to drill the well at this location purmant to a contract with an owner of such a minoral or working interest, or to a volumeary pooling agreement or a compulsory pooling order hereinfore entered by the diversa. Signoture Patsy Clugston Printed Name Sr. Regulatory Specialist Title ond E-mail Address Date 18 SURVEYOR CERTIFICATION 1 hereby certify that the well location shown on this plat was plotted from felid notes of actual narways made by me or under my appendix, and that the same is true and correct to the best of my beligf. Date of Survey: 06/08/06 Signature ond Seal of Professional Surveyof:
	NAD 83 DATUM LAT: 36° 40' 43.10000" LONG: 107° 46' 45.54000" NAD 27 DATUM LAT: 36° 40' 43.07653" LONG: 107° 46' 43.32387" *	Formes Ale
ALC	N 89"56'00" W 5189(CALC) N 88"24'00" W 5305.74(R)	Certificate Number All 11398










APPENDIX C PHOTOGRAPH OF SURVEY AREA



From corner 5 (northwest), facing wellhead stake (southeast)



From corner 2 (southeast) facing wellhead stake (northwest)

Biological Survey Report Helen Jackson #2M