hSh-919



Southland Royalty Company

December 30, 1977

Rule Februare Mesouride

Mr. Joe D. Ramey Secretary-Director New Mexico Oil Conservation Commission P. O. Box 2088 Santa Fe, New Mexico 87501

Dear Sir:

Southland Royalty Company hereby makes application for administractive approval of the unorthodox location of the Hanks #24 well to be completed in the Mesaverde formation. The proposed location is 650' FNL & 1850' FEL, of Section 5, T27N, R9W, San Juan County, New Mexico.

The unorthodox location is due to difficult terrain, specifically the edge of Harris Mesa.

The operators of the offset acreage are El Paso Natural Gas Company, Tenneco and AMAX Petroleum Corp. They have been notified of this application by certified mail.

Yours truly,

Curtis C. Parsons District Engineer

CCP/eg

CC - Al Kendrick (NMOCC)

OIL CONSERVATION COMMISSION P.O. BOX 2088 SANTA FE, NEW MEXICO 87501

January 23, 1978

Southland Royalty Company
P. O. Drawer 570
Farmington, New Mexico 87401

Attention: Curtis C. Parsons

Re: Request for Non-Standard Locations East Well No. 5A and Hanks Well No. 24

Dear Mr. Parsons:

In reviewing the subject applications I find:

(1) That the Form C-102, Well Location and Acreage Dedication Plat, filed for the East Well No. 5A does not reflect the non-standard proration unit outlined in your application and;

(2) That the plat accompanying the Hanks Well No. 24 application does not identify the lease ownership West and South of the proration unit, the acreage to be dedicated to the well, nor does it describe the existant topographical conditions all as required.

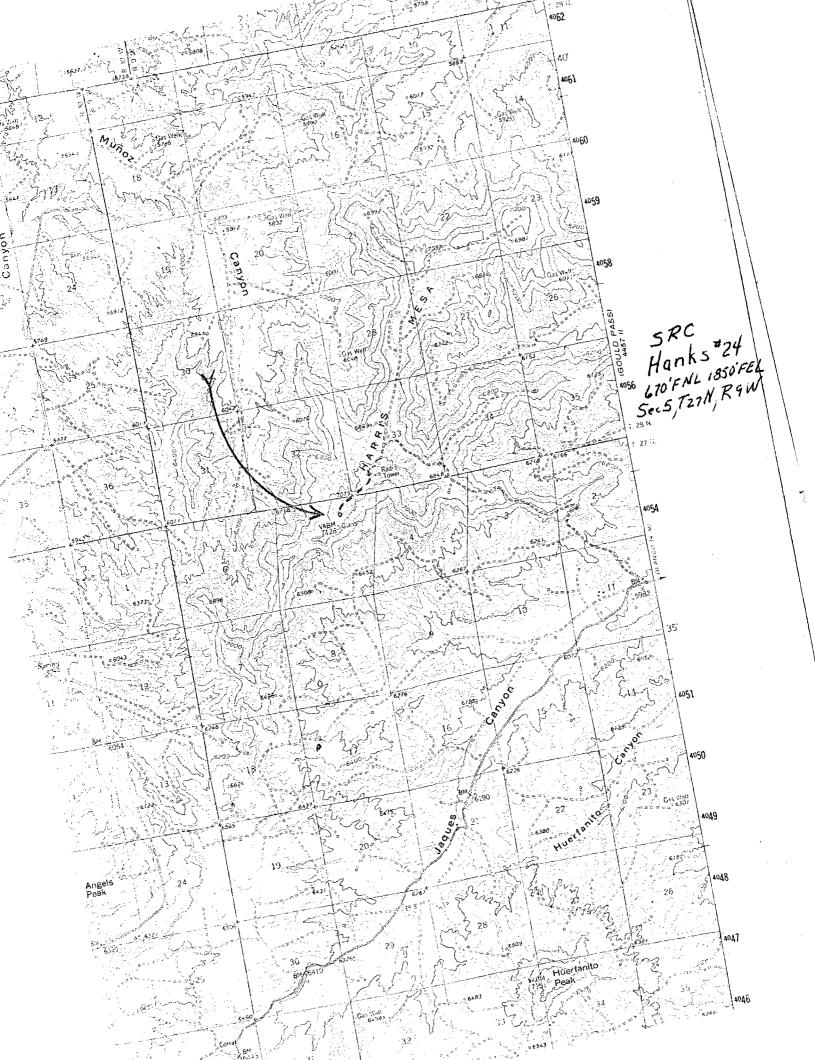
Please clarify these matters or complete the applications as noted above. Upon receipt of the additional required data, we will process the applications.

Very truly yours,

R. L. STAMETS Technical Support Chief

RLS/jr

Enc.





January 30, 1978

R. L. Stamets New Mexico Oil Conservation Commission P. O. Box 2088 Santa Fe, New Mexico 87501

RE: Request for Non-standard Location for Hanks #24

Dear Sir:

The attached plat and topographic map are submitted to show acreage dedication, ownership of offset acreage, and severe topographical conditions pertinent to the application for non-standard location of the Hanks #24, Mesa Verde Well.

Please attach this to the original application dated December 30, 1977.

Yours truly,

Curtis C. Parsons

District Engineer

CCP/eg

Attachments

-1 1978



PETROLEUM CORPORATION

900 TOWN & COUNTRY LANE, SUITE 400 ◆ HOUSTON, TEXAS 77024

TELEPHONE (713) 467-2200 TELEX 77-5705

January 30, 1978

New Mexico Oil Conservation Commission Box 2088 Santa Fe, New Mexico 87501

Reference: NM-09541

Dakota Sand Unit

San Juan County, New Mexico

Gentlemen:

Enclosed herewith is a copy of a letter dated December 30, 1977 from Southland Royalty Company evidencing AMAX's approval of the proposed unorthodox location for the Hanks #24, a Mesaverde test to be drilled 670' FNL and 1850' FEL, Section 5, T27N-R9W, San Juan County, New Mexico.

Yours very truly,

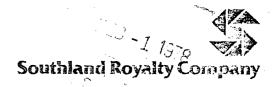
R. J/Nelson Land Manager

RJN.se Enclosure

xc: Southland Royalty Company

P. O. Drawer 570

Farmington, New Mexico 87401



December 30, 1977

AMAX Petroleum Corp. 900 Town & Country Lane, Suite 400 Houston, Texas 77024

Dear Sir:

Southland Royalty Company is making application for administrative approval of the unorthodox location of the Hanks #24. This is a Mesaverde well to be drilled 670' FNL & 1850' FEL, Section 5, T27N, R9W, San Juan County, New Mexico.

Topography, specifically the southeast edge of Harris Mesa, makes it impractical to build an orthodox location.

If you have no objection to this location, please sign the bottom of this letter and forward to the New Mexico Oil Conservation Commission. Please, also, sign the attached copy and return for our files. Addressed envelopes have been enclosed.

If you have any questions, please contact me. Thank you for your assistance.

Yours truly,

Curtis C. Parsons District Engineer

Date: 1-26-78

APPROVED:

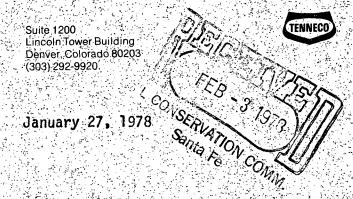
Lloyd L. Parks, President

Company: Amax Petrolene Corporation

CCP/eg Enclosures CC - EPNG (Farmington)

Tenneco (Denver)





Southland Royalty Company P. O. Drawer 570 Farmington, New Mexico 87401

Attention: Mr. Curtis C. Parsons

New Mexico 011 Conservation Commission P. O. Box 2088 Santa Fe, New Mexico 87501

Re: Hanks #24

NE/4 Section 5, T27-N.R9W San Juan County, New Mexico

Gentlemen:

Tenneco Oil Company acknowledges notification by Southland Royalty Company of their request for the granting of a non-standard location for the captioned well. As an offset operator, we have no objection to the approval of this request.

Yours very truly.

TENNECO OIL COMPANY

D. D. MYERS

D. D. Myers Division Production Manager

RJG: DDM: v

Tenneco Oil Company
Penthouse 720 So. Colorado Blvd.
Denver, Colorado 80222

Attention: L. L. Parish

Dear Sir:

Southland Royalty Company is making application for administrative approval of the unorthodox location of the Hanks #24. This is a Mesaverde well to be drilled 670' FNL & 1850' FE1, Section 5, T27N, R9W, San Juan County, New Mexico.

Topography, specifically the southeast edge of Harris Mesa, makes it impractical to build an orthodox location.

If you have no objection to this location, please sign the bottom of this letter and forward to the New Mexico Oil Conservation Commission. Also, please sign the attached copy and return for our files. Addressed envelopes have been enclosed.

If you have any questions, please contact me. Thank you for your assistance.

Yours truly,

Curtis C. Parsons District Engineer

APPROVED:

Name: Date: 1-27-78

CCP/eg Enclosures

CC - EPNG (Farmington)

Amax Petroleum Corp. (Houston)







June 29, 1978

Oil Conservation Division Energy and Minerals Department State of New Mexico P. O. Box 2088 Santa Fe, New Mexico 87501

Attention: Mr. Joe D. Ramey

Re: Unorthodox Gas Well Location

Gentlemen:

Attached is one signed copy of Southland Royalty's letter of June 21 requesting approval for an unorthodox location for a well in the Mesa Verde pool (Hanks #24).

Yours very truly,

TENNECO OIL COMPANY

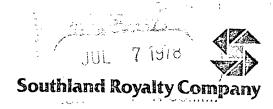
D. D. Myers

Division Production Manager

D. D. Myers

RJG:DDM:v Attachment

cc: Southland Royalty Company



June 21, 1978

El Paso Natural Gas Company P. O. Box 990 Farmington, New Mexico 87401

Attention: Mr. Carl Matthews

Dear Sir:

Southland Royalty Company is making application for administrative approval of the unorthodox location of the Hanks #24, Mesa Verde well. The proposed location is 670' FNL & 1850' FEL, Section 5, T27N, R9W, San Juan County, New Mexico.

The unorthodox location is necessary due to topography, specifically the edge of Harris Mesa.

If you do not object to the unorthodox location, please sign the bottom of this letter and forward to Oil Conservation Division. Please, also, sign the attached copy and return for our files. Addressed envelopes are enclosed.

If you have any questions, please contact me. Thank you for your assistance.

Yours truly,

C. C. Parsons

District Engineer

APPROVED:

COMPANY:

NAME: \mathcal{L}

DATE:

6/29/78

CCP/eg

CC - Tenneco - D.D. Myers





June 21, 1978

Tenneco Oil Company Penthouse 720 South Colorado Blvd Denver, Colorado 80222

Attention: Mr. D. D. Myers

Dear Sir:

Southland Royalty Company is making application for administrative approval of the unorthodox location of the Hanks #24, Mesa Verde well. The proposed location is 670' FNL & 1850' FEL, Section 5, T27N, R9W San Juan County, New Mexico.

The unorthodox location is necessary due to topography, specifically the edge of Harris Mesa.

If you do not object to the unorthodox location, please sign the bottom of this letter and forward to Oil Conservation Division. Please, also, sign the attached copy and return for our files. Addressed envelopes are enclosed.

If you have any questions, please contact me. Thank you for your assistance.

Yours truly

C. Parsons

District Engineer

APPROVED:

DATE: June 28, 1978

EL PASO NATURAL GAS COMPANY

CCP/eg

EPNG - Carl Matthews

OIL CONSERVATION COMMISSION Legite DISTRICT

OIL CONSERVATION COMMISSION BOX 2088	DATE June 28, 197
	PR
SANTA FE, NEW MEXICO	RE: Proposed MC
1918	Proposed DHC
The same of the sa	Proposed NSL
29 1910	Proposed SWD
1011 29 1918	Proposed WFX
JOIN JOHN THE PROPERTY OF THE	Proposed PMX
Carlo Carlo Es	
01	
Gentlemen:	
	1 21.28
I have examined the application dated	6-21-78
for the Santhland Royalty Co. Hans	ly#24 B-5-27N-9W
Operator / Lease and Wel	1 No. Unit, S-T-R
and my recommendations are as follows:	
	Request
Copper Control of the	- grace
1 Des 1152- 919	
	Yours very truly,

OIL CONSERVATION COMMISSION Autle DISTRICT



OIL CONSERVA	ATION COMMISSION	1	•	DATE	/- 7	7-1	78	
SANTA FE, NE	EW MEXICO			RE:	Propose	d MC		
•					Propose			
~ / /	2 2				Propose			
	Stamet	1						
$K \bar{A}$	A Samet	1			Propose			—
140/1	Special				Propose			
					rropose	d IIIV		
					•			
Gentlemen:								
och b t Chicke								
	examined the ap				·			
for the Sau	thland Raymo	Otri Cu	Han	lis #2	4 /	7-5	-27N-	9 U
	Operator		Lease and	Well No.	. 1	Unit,	S-T-R	
and my recon	mendations are	as follo	ows:					
Alora	ue_							
1/								
	······································							
	· · · · · · · · · · · · · · · · · · ·							
								

Yours very truly,

Al Ludrida