Northwest Pipeline Corporation



PRODUCTION & DRILLING P. O. BOX 90 FARMINGTON, NEW MEXICO 87401

5110.1-42-81

NSL- 10#F Rule Marsuerder Bland Dece Plu-APR 15 19

April 13, 1981

OIL COMS RVATE N DRUSION JANTA FE

Mr. R. L. Stamets NMOCC P.O. Box 2088 Santa Fe, New Mexico 87501

Re: Application for Non-Standard location San Juan 31-6 Unit #3A 745' FSL & 1955' FEL Sec 6, T3ON, R6W

Dear Mr. Stamets:

Northwest Pipeline Corp. requests permission to drill the above captioned well in a Non-Standard location due to topographical reasons. The proposed well is currently staked as close as possible to the canyon wall which overlooks Lake Navajo. A copy of the surveyors plat and a topographical map are attached.

The El Paso Company is the only offset owner to this well and they have been notified of the Non-Standard location by certified mail. A copy of this letter along with a copy of the receipts for certified mail are enclosed.

Thank you

Paul C. Thompson

Paul C. Thompson Drilling Engineer

PCT/djb Enclosure

Northwest Pipel'ine Corporation



PRODUCTION & DRILLING P. O. BOX 90 FARMINGTON, NEW MEXICO 87401

5110.1-41-81

April 10, 1981

Mr. John Ahlm El Paso Natural Gas Company P.O. Box 289 Petroleum Plaza Bldg. Farmington, N.M. 87401

Dear Mr. Ahlm:

.

Northwest Pipeline has requested permission from the New Mexico Oil Conservation Commission to drill a well in a Non-Standard location due to topography. Our records show you are an offset owner of the well which is described below. Notify Joe Ramey, with the NMOCC in Santa Fe, if you have any objections to this location within 20 days. This letter is being sent by certified mail in accordance with NMOCC regulations.

San Juan 31-6 Unit #3A - 745' FSL & 1955' FEL - Sec 6, T3ON, R6W

Sincerely,

Paul C. Thompson

. •

Paul C. Thompson Drilling Engineer

PCT/djb

DIXANE OF NEW MEXICO сиено

. .

OIL CONSERVATION DIVISION P. O. UOX 2088

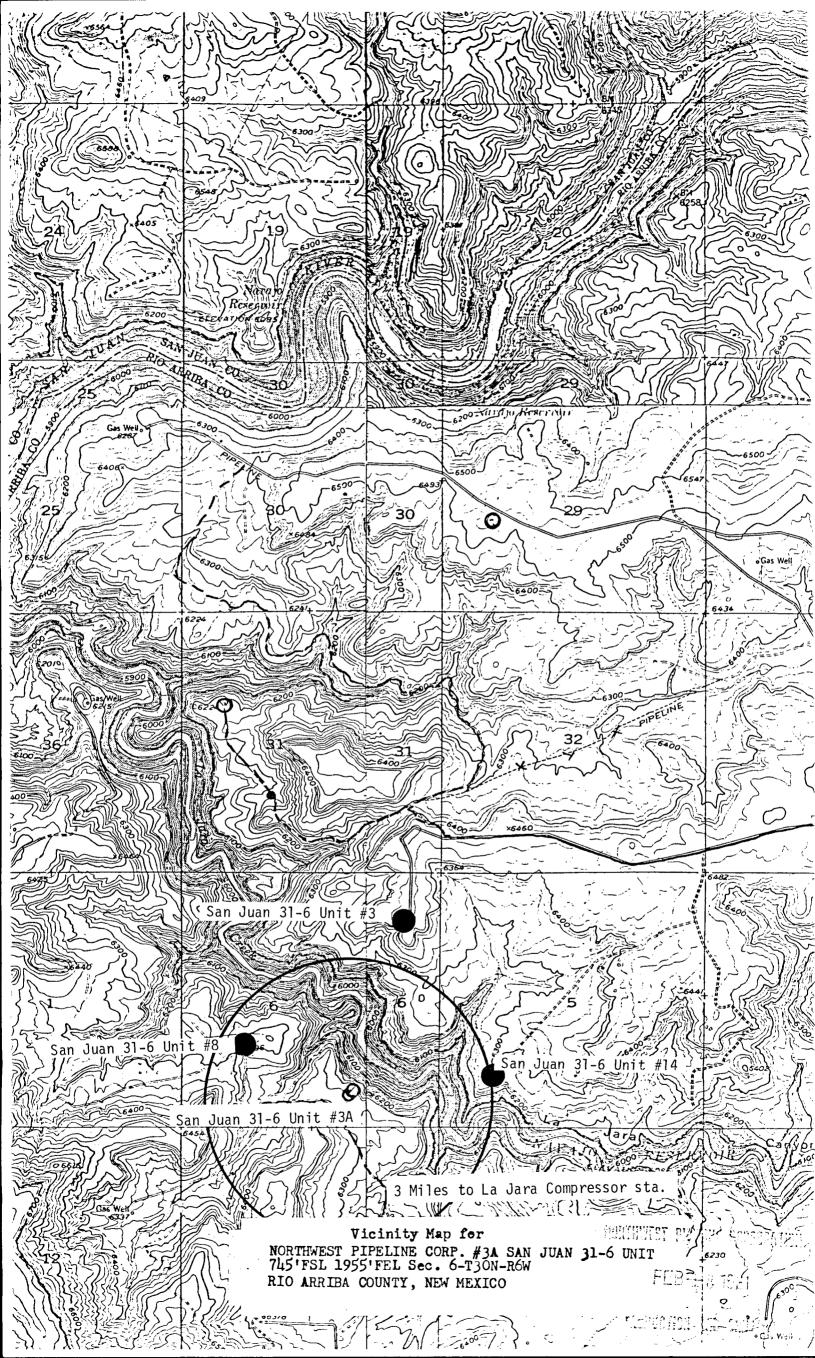
Form C-107 keyised 10 - 7B

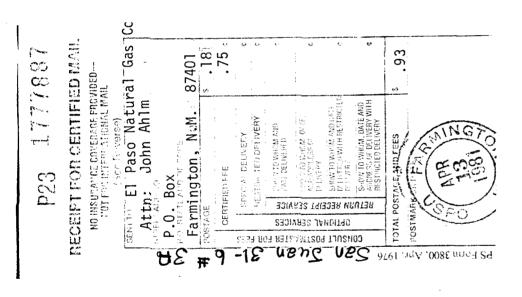
. •.

.

RGY AND MINERALS L		SANTA FE, slances must he from	NEW MEXI		Μ.		
	PELINE CORPORAT	ION	SAN JUAN 3			Well No.	· · · · · · · · · · · · · · · · · · ·
Unit Letter Sec O		30N	Range 6W	County Ri	o Arriba		
	et from the Sout		1955	feet from the	East	line	
Ground Level Elev: 6280	Producing Formation Mesa Verde	1	Blanco Me	sa Verde	1	Dedicated Acreage: 320	Acres
 2. If more than interest and r 3. If more than c dated by comr X Yes 	one lease of differe nunitization, unitiz] No If answer "no," list the owne	cated to the well, nt ownership is do ation, force-poolin is "yes," type of	outline each an edicated to the g. etc? consolidation _	nd identify the NOR well, have the Unitizat	ownership th THWEST PIPE interests of FEB ion PREDUCTION	ALE DESILARS	onsoli-
No allowable	will be assigned to , or otherwise) or un				•	approved by the C	
						CERTIFICATION	
· ·	1		1		· · ·	ertify that the informat ein is true and complet	
•			0			knowledge and belief.	<u></u>
~ <u></u>	+				Position	. Thompson ng Engineer	
	Sec.		 1 1		Northwe Date 2-19-8	est Pipeline C	orp
<u>.</u>	1	6			shown on notes of	certify that the well i this plat was plotted fr actual surveys mode by	om field 7 me or
		_			is true a	supervision, and that th nd correct to the best and belief.	
	1 1 1		44e 195	5!			
.	 - <u> </u>	745	1		Frede	Bloty Jr	
	Scale:	1"=10001			3950		

FORM 24-11





STATE OF NEW MEXICO

ENERGY AND MINERALS DEPARTMENT

DIL CONSERVATION DIVISION

April 27, 1981

BRUCE KING

LARRY KEHOE SECRETARY

POST GERCE 2014 1000 STATE LAND CORE 2010 SANTA FELMENT MM 2010 1011 ISO51 827 10114

Northwest Pipeline Corporation P. D. Box 90 Farmington, New Mexico 87401

Re:

Application for Non-Standard Location: San Juan 31-6 Unit Well
No. 3-A, Sec. 6, T-30-N, R-6-W,
Rio Arriba County, New Mexico

We may not process the subject application for non-standard location until the required information or plats checked below (is) (are) submitted.

 \square

A plat must be submitted clearly showing the ownership of the offsetting leases.

A statement must be submitted that offset owners have been notified of the application by certified mail.



A plat must be submitted fully identifying the topography necessitating the non-standard location.

 $\overline{X7}$

Other: The plat submitted shows El Paso as an offset operator, however, they do not appear to have been notified.

R. L. STAMETS Technical Support Chief

RLS/dr



STATE OF NEW MEXICO ENERGY AND MINERALS DEPARTMENT OIL CONSERVATION DIVISION

April 16, 1981

POST OFFICE BOX 2088 STATE LAND OFFICE BUILDING SANTA FE, NEW MEXICO 87501 (505) 827-2434

BRUCE KING GOVERNOR

SECRETARY

Northwest Pipeline Corporation P. O. Box 90 Farmington, New Mexico 87401

Application for Non-Standard Re: Location: San Juan 30-5 Unit Well No. 74) and San Juan 31-6 Unit Well No. 3A

We may not process the subject applications for non-standard location until the required information or plats checked below (is) (are) submitted.



A plat must be submitted clearly showing the ownership of the offsetting leases.

7 A statement must be submitted that offset owners have been notified of the application by certified mail.

A plat must be submitted fully identifying the topography necessitating the non-standard location.

7 Other:

R. L. STAMETS Technical Support Chief

RLS/dr

BLACKWOOD & NICHOLS CO. P.O. BOX 1237 DURANGO, COLORADO 81301 THE CONSERVATION DIVISION (303) 247-0728 SANTA EF

April 27, 1981

265

.

New Mexico Oil Conservation Commission P. O. Box 2088 Santa Fe, New Mexico 87501

Attention: Joe D. Ramey, Director

Dear Mr. Ramey:

Blackwood & Nichols Co., Ltd., as operator of the Northeast Blanco Unit does not object to Northwest Pipeline Corporation's proposed non-standard Well No. San Juan 31-6 Unit #3A to be located in the SW/SE Sec. 6 - T30 N - R6 W, Rio Arriba County, New Mexico.

Very truly yours,

BLACKWOOD & NICHOLS CO., LTD.

a

DeLasso Loos, District Manager

DL:st

cc: Paul C. Thompson Northwest Pipeline Corp. P. O. Box 90 Farmington, New Mexico 87401

NORTHWEST PIPELINE CORPORA	ATION	CORPOR	PIPELINE	VORTHWEST	NC
----------------------------	-------	--------	----------	-----------	----

PRODUCTION & DRILLING P.O. BOX 90 FARMINGTON, NEW MEXICO 87401

5110.1-52-81

May 4, 1981

OIL CONSERVATION DIVISION

SANTA FE

Mr. R. L. Stamets Energy & Minerals Department **Oil Conservation Division** Santa Fe Land Office Bldg. Santa Fe, New Mexico 87501

Re: Application for Non-Standard Location San Juan 31-6 Unit #3A

Dear Mr. Stamets:

Enclosed you will find a copy of the surveyors plat identifying the topography necessitating the Non-Standard location. El Paso was notified of this wells Non-Standard location by certified mail on April 13, 1981. A copy of this letter along with a copy of the certified mail receipt is also enclosed.

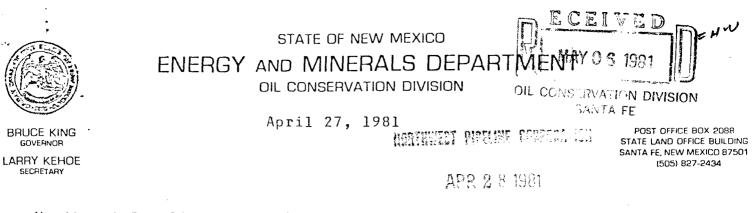
Sincerely,

and C. Thompson

Paul C. Thompson Drilling Engineer

PCT/djb

Enclosure.



Northwest Pipeline Corporation P. O. Box 90 Farmington, New Mexico 87401

PRESIDIES AND DIVIS

Re: Application for Non-Standard Location: San Juan 31-6 Unit Well No. 3-A, Sec. 6, T-30-N, R-6-W, Rio Arriba County, New Mexico

We may not process the subject application for non-standard location until the required information or plats checked below (is) (are) submitted.

A plat must be submitted clearly showing the ownership of the offsetting leases.

A statement must be submitted that offset owners have been notified of the application by certified mail.



A plat must be submitted fully identifying the topography necessitating the non-standard location.

X / Other: The plat submitted shows El Paso as an offset operator, however, they do not appear to have been notified.

R. L. STAMETS Technical Support Chief

RLS/dr

BTATE OF NEW MEXICO ENERGY AND MINERALS DEPARTMENT Form C-107 Kevised 10-1-78

STATE OF NEV ENGY AND MINERAL		TMENT		א. ס. דа Fe, I	VATION . BOX 2088 NEW MEXI he cuter hound	CO 879	; O 1	MAY C	1 V I. D 13 1981	Form C-	107 10-1
NORTHWEST	PIPELIN Section		RATION	Lec	SAN JUAN 3		IT unty	S4N	TA FE Well	SION No. SA	
0 · · ·	6		Township 30N		Range 6W			Arriba			
Actual Footage Loc 745			· · · · · · · · · · · · · · · · · · ·		1055			East	•.		
Ground Level Elev:	feet from Pro	ducing Form	ation	ine and Poo		feet fro		Latov	line Dedicated Ac	creage;	
6280		Mesa Ve	erde ed to the sub		Blanco Me				320	Acr	:e s
interest ar 3. If more tha	nd royalty an one le	y). ase of dif zation, un	dedicated to t Iferent owners litization, forc swer is "yes,"	hip is ded e-pooling.	icated to the etc?	well, ha	NORTH ve the int tizatic	WEST PE terests o FEB on	CLINE CORP	SAAIDN s been cons	
this form i No allowat	f necessa ole will b	e assigne	wners and trac d to the well u or until a non-s	ntil all in	terests have	been con	ally been solidated	consolic l (by cor	lated. (Use 	reverse side on, unitizati	ion,
	 							toined h best of r Paulo Norme	erein is true o ny knowledge	he information of and complete to and belief. I compScriptory	
		Sec	•		 			Position Drill Company	ing Engin vest Pipe)
	; ; ; ; ;							shown of notes of under my is true	n this plat wa octual surve supervision,	the well locat s plotted from f. ys made by me and that the so to the best of	ield • Or ame
	 			745.		51		Registered	B. Kerr	981 Engineer J.J.	
		Scale	e: 1"=1000"					Fred Certificate 3950	B. Kerr		

Northwest Pipeline Corporation



OIL COLOR DA LAN DIVISION

PRODUCTION & DRILLING P. U. BOX 90 FARMINGTON, NEW MEXICO 87401

5110.1-41-81

April 10, 1981

Mr. John Ahlm El Paso Natural Gas Company P.O. Box 289 Petroleum Plaza Bldg. Farmington, N.M. 87401

Dear Mr. Ahlm:

Northwest Pipeline has requested permission from the New Mexico Oil Conservation Commission to drill a well in a Non-Standard location due to topography. Our records show you are an offset owner of the well which is described below. Notify Joe Ramey, with the NMOCC in Santa Fe, if you have any objections to this location within 20 days. This letter is being sent by certified mail in accordance with NMOCC regulations.


San Juan 31-6 Unit #3A - 745' FSL & 1955' FEL - Sec 6, T30N, R6W

Sincerely,

Paul C. nson

Paul C. Thompson Drilling Engineer

PCT/djb



R		NO		FOR CERTIFI Inance coverage pro- FOR INTERNATIONAL M/ (See Reverse) El Paso Natur : John Ahlm Box	VIDED AIL	Cc
ち	P.0 F	ar ar	mi mi	ngton, NoM.	87401 3 .18	
ف				IED FEE	.75	
31-	A HES		-	ECIAL DELIVERY	÷	
su u	TER FO	ICES	iice I	SHOW TO WHOM AND CATE DELIVERED		
San Juan 31-	Oction 3	L SEAU	PT STA	SHOW TO WHOM DAVE. AND ADDRESS OF DELIVERY	 C	
S	4 - C	171 BAR	nicfi	NON TO WHAT AND DATE		
	ŝ	;				
L61 - 2	; ;	Get.	: OS	ja za zaz	° . 93	
5. 10 3860, Apr. [976	PC	572 •		- FR		
11 North		1		APR 1		
1.1.1	- - -			181/9		