
=	dp
	1111

dugan production corp.



October 28, 1981

 $\parallel \parallel$

Mr. Joe D. Ramey, Division Director New Mexico Oil Conservation Division P 0 Box 2088 Santa Fe, NM 87501

RE: Application for Administrative Approval of Unorthodox Location for Dugan Production Corp. July Jubilee #1, 1650' FNL - 1520' FEL, Sec 30 T24N R9W, San Juan County, NM

NS 10 H LAS Rule of Liente

Dear Mr. Ramey:

Sincerely.

We hereby request approval of an unorthodox location for the above-referenced well. Copies of the well location plat and a production map showing offsetting operators are attached for your reference.

This well was approved as a gas well in the Dakota Formation and was an orthodox location for a Dakota well; however, it was completed in the Basin Dakota and <u>Undesignated Gallup Formations</u>, with production commingled in the well bore. It is an unorthodox location for an oil well. Our application for downhole commingling is pending approval.

A copy of this application is being submitted to all offsetting operators by certified mail with a request that they furnish your office a waiver of objection.

We request your approval of this location under the provisions of NMOCD Rule 104-F.

Jerome P. McHugh Jr. Landman	
fp	
cc: Frank Chavez, NMOCD, Aztec, NM James Sims, USGS, Farmington, NM Offsetting Operators	
	WAIVER
APPLICATION FOR UNORTHODOX LOCATION.	HEREBY WAIVES OBJECTION TO THE ABOVE
DATE	ВҮ

) OIL CONSERVATION DIVIS P. O. BOX 2088 SANTA FE, NEW MEXICO 8750 DE DE DE PREVISED 10-1-78 STATE OF NEW MEXICO ENERGY AND MINERALS DEPARTMENT

	ib IIA	stances must be	rom the outer boundar	les of the Section	n.	1001
Operator		•	Lease		001 30	1081 Well to.
	ction Corporation		July Jubi Range			371 01/15/01
G	30 24	North	9 West		JuasANTA	
Actual Footage Location 1650	of Well: the North	line and	1520	leet from the	East	line
Ground Level Elev. 5980	Producing Formation Dakota		_{P∞1} Basi	n Dakota		Dedicated Acreage: 320 Acres
1. Outline the ac	reage dedicated to t	he subject we	ell by colored pen	cil or hachure	marks on th	
2. If more than a interest and ro		ed to the wel	, outline each an	d identify the	ownership th	hereof (both as to working
	unitization, unitizatio	n, force-pooli	ng. etc?			all owners been consoli-
XXX Yes	No If answer is	"yes;" type o	consolidation _	Communitiz	ation -	
this form if nec	essary.)		•		·	ated. (Use reverse side of
	-				-	munitization, unitization, approved by the Division.
	ł .		State of the state	1		CERTIFICATION
			rn Union Explo rm-out NM 2466		I hereby c	ertify that the information con-
		la	1650!		3 1	ein is true and complete to the
					Dest of my	knowledge and belief.
	+			- 	Name Jerome	P. McHugh Jr.
	1		© 1 :	1520' —	Position Landma	n
			1		Company Dugan	Production Corp.
	Sec.	-30	i i		5-4-81	
	1		l Dugan	Produc-	3144	al RISEN
	1		tion C NM 107		sharingi s	RISENTAL HOLD Incoming the Metal
					under mes	civel surveyed by me or une 52 Zon and the same
	1				Is a we on	d cource to the beat of my
	t				23414	Salf belief. Sandar Strains
) (roduction Cor 4958	p.	Date Surveye	
	1		i		Registered Pr and/or Land S	rolessional Engineer Surveyor
		<u> </u>				P. Risenhoover
Parameter Property					Certificate No	3313
0 330 660 60 1	320 1680 1980 2310 26	40 2000	1500 1000	500 0	j Edgar L.	. Risenhoover, L.S.

7 $\frac{\zeta}{\infty}$ 33 20 NM 24661 NM 2-1661 NM 10783 E-4912.20 NM 4958 * 30 85bH WN , 856H WN Un leased land

DUGAN PRODUCTION CORP. July Jubilee #1 USA NM 24661 NE/4 Sec. 30 T-24-N, R-9-W

OFF-SET OPERATORS AND LEASES T-24-N, R-9-W Sec. 19: SW/4

Dugan Production Corp. USA NM 4958

Sec. 30: W/2 Dugan Production Corp. USA NM 4958

Sec. 31: NW/4 Unleased Federal Lands

Sec. 19: SE/4 'Southern Union' Exploration USA NM 24661

Sec. 31: NE/4 Dugan Production Corp. USA NM 4958

Sec. 20: SW/4 Dugan Production Corp. USA NM 10755

Sec. 29: W/2 Dugan Production Corp. USA NM 24661

Sec. 32: W/2 NW/4 Tenneco Oil Company State of NM E-4912-20

Sec. 32: S/2 NW/4 Questo Petroleum, Inc. State of NM J.G-5685

RIOW	. 36	N 25	24
	6	*	* -T
R9W	3	* 30 * 5	
	32	. 29	* 20

SURROUNDING PRODUCTION

T24N R9W

Sec 19: SW/4 - Dugan Production Corp.

Sec 20: NW/4 - Dugan Production Corp. Harvey #2

Sec 29: W/2 - Southern Union Exploration

Sec 30: W/2 - Dugan Production Corp. April Surprise #2

T24N R10W

Sec 24: S/2 - Dugan Production Corp. Merry May #1

Sec 25: N/2 - Dugan Production Corp. June Joy #2

DUGAN PRODUCTION CORP.
July Jubilee #1
1650' FNL - 1520' FEL
Sec 30 T24N R9W
San Juan County, NM



dugan production corp.



Mr. Joe D. Ramey, Division Director New Mexico Oil Conservation Division P 0 Box 2088 Santa Fe, NM 87501

RE: Application for Administrative Approval of Unorthodox Location for Dugan Production Corp. July Jubilee #1, 1650' FNL - 1520' FEL, Sec 30 T24N R9W, San Juan County, NM

October 28, 1981 OIL CONSERVATION DIVISION

Dear Mr. Ramev:

We hereby request approval of an unorthodox location for the above-referenced well. Copies of the well location plat and a production map showing offsetting operators are attached for your reference.

This well was approved as a gas well in the Dakota Formation and was an orthodox location for a Dakota well; however, it was completed in the Basin Dakota and Undesignated Gallup Formations, with production commingled in the well bore. It is an unorthodox location for an oil well. Our application for downhole commingling is pending approval.

A copy of this application is being submitted to all offsetting operators by certified mail with a request that they furnish your office a waiver of objection.

We request your approval of this location under the provisions of NMOCD Rule 104-F.

Sincerely, Jerome P. Mitty Who.

Ĵerome P. McHuah Jr.

Landman

fp

Frank Chavez, NMOCD, Aztec, NM James Sims, USGS, Farmington, NM

Offsetting Operators

SIGN & RETURN THIS COPY

WAIVER

IENNELO APPLICATION FOR UNORTHODOX LOCATION. HEREBY WAIVES OBJECTION TO THE ABOVE

Tenneco Oil **Exploration and Production**


A Tenneco Company

Rocky Mountain Division

P.O. Box 3249 Englewood, Colorado 80155 (303) 740-4800

Dugan Production Company P.O. Box 208 Farmington, New Mexico 87401

Attention: Jerome P. McHugh Jr.



CANTA FO

TENNEC

Delivery Address: 6061 South Willow Drive Englewood, Colorado

November 5, 1981

New Mexico Oil Conservation Division P.O. Box 2088 Santa Fe, New Mexico 87501

Attention: Joe D. Ramey

Unorthodox Location

Dugan Production Corporation

July Jubilee #1 NE/4 30-24-9W

San Juan CO., New Mexico

Gentlemen:

Tenneco Oil Company has no objection to the proposed unorthodox location for the captioned well.

Very truly yours,

TENNECO OIL COMPANY

R. J. Gibb


Petroleum Engineering Supervisor

RJG:DGL:rc



Southern Union Exploration Company of Texas

Suite 400 Texas Federal Building 1217 Main Street Dallas, Texas 75202 214 742-6051



November 12, 1981

New Mexico Oil Conservation Division P.O. Box 2088 Santa Fe, NM 87501

RE: July Jubilee #1, 1650' FNL & 1520' FEL, Sec 30, T24N, R9W, San Juan County, NM

Dear Mr. Ramey:

Enclosed please find the originally signed Waiver on the above referenced well.

If you have any problems or questions, please feel free to contact me.

Sincerely,

Ronald M. Sentzioz

Drilling & Production Engineer

RMS:bz

Enclosure



dugan production corp

October 28, 198

Mr. Joe D. Ramey, Division Director New Mexico Oil Conservation Division P O Box 2088 Santa Fe, NM 87501

RE: Application for Administrative Approval of Unorthodox Location for Dugan Production Corp. July Jubilee #1, 1650' FNL - 1520' FEL, Sec 30 T24N R9W, San Juan County, NM

Dear Mr. Ramey:

We hereby request approval of an unorthodox location for the above-referenced well. Copies of the well location plat and a production map showing offsetting operators are attached for your reference.

This well was approved as a gas well in the Dakota Formation and was an orthodox location for a Dakota well; however, it was completed in the Basin Dakota and Undesignated Gallup Formations, with production commingled in the well bore. It is an unorthodox location for an oil well. Our application for downhole commingling is pending approval.

A copy of this application is being submitted to all offsetting operators by certified mail with a request that they furnish your office a waiver of objection.

We request your approval of this location under the provisions of NMOCD Rule 104-F.

Sincerely, Jerome P. McHy Wp.

Jerome P. McHugh Jr.

Landman

fp

cc: Frank Chavez, NMOCD, Aztec, NM James Sims, USGS, Farmington, NM

Offsetting Operators

SIGN & RETURN
THIS COPY

WAIVER

Southern Union Exploration Co. of TX
APPLICATION FOR UNORTHODOX LOCATION.

HEREBY WAIVES OBJECTION TO THE ABOVE

November 9, 1981
DATE

James G. Ellis

BY Vice-Pres. & Chief Engineer



STATE OF NEW MEXICO

ENERGY AND MINERALS DEPARTMENT

OIL CONSERVATION DIVISION AZTEC DISTRICT OFFICE

1000 RIO BRAZOS ROAD AZTEC, NEW MEXICO 87410

OIL CONSERVATION DIVISION		(505) 334-6178
BOX 2088 SANTA FE, NEW MEXICO 87501		
DATE April 9, 1981		
RE: Proposed MC Proposed DHC Proposed NSL Proposed SWD Proposed WFX Proposed PMX		
Gentlemen:		
	n dated March 30, 1981	
for the South land Royalty (H 32 32 11 Unit, S-T-R
and my recommendations are as		ome, o rak
A a second	1011043,	
HOPROVE		
Yours truly,		
Jeff Edmister		