EIPaso EXPLORATION COMPANY

APR 08 1982 HONE 500-325-2841

OIL CONS

April 6, 1982 3 Pool

NS Whise FE

Bland 10 4 ST

New Mexico Oil Conservation Division Post Office Box 2088 Santa Fe, New Mexico 87501 Attention: Joe Ramey

Gentlemen:

This is a request for administrative approval for an unorthodox gas well location in the Blanco Mesa Verde Pool.

It is intended to locate the El Paso Natural Gas Company's Neudecker #3 at 1840' from the North Line and 2140' from the East Line of Section 35, T-29-N, R-10-W, San Juan County, New Mexico.

Due to the existing houses, pipeline, and irrigated farm land in the northeast corner of this section it is impossible to build an orthodox gas well location.

A copy of this application is being submitted to all offset operators by certified mail with a request that they furnish your Santa Fe office with a Waiver of Objection, and return a copy to this office.

Plats showing the proposed well location and the terrain of Section 35, along with an ownership plat, are attached.


Sincerely yours

Gary W Brink

Project Drilling Engineer

GWB/dv

WAIVER



hereby waives objection to El Paso Natural Gas Company's application for an unorthodox location for their Neudecker #3 as proposed above.

| By: | |
|-------|--|
| Date: | |

Copies to:

Supron Energy Corp.
Bldg. V. 5th Floor
10300 North Central Expressway
Dallas, Texas 75231
Attention: Mr. Haskell Fleetwood

Mesa Petroleum 1660 Lincoln St. Suite 2800 Denver, Colorado 80203 Attention: Mr. Dave Hamilton

Amoco Production CO.
Security Life Bldg.
Denver Co. 80202
Attention: Western Divn. Engr. Manager.

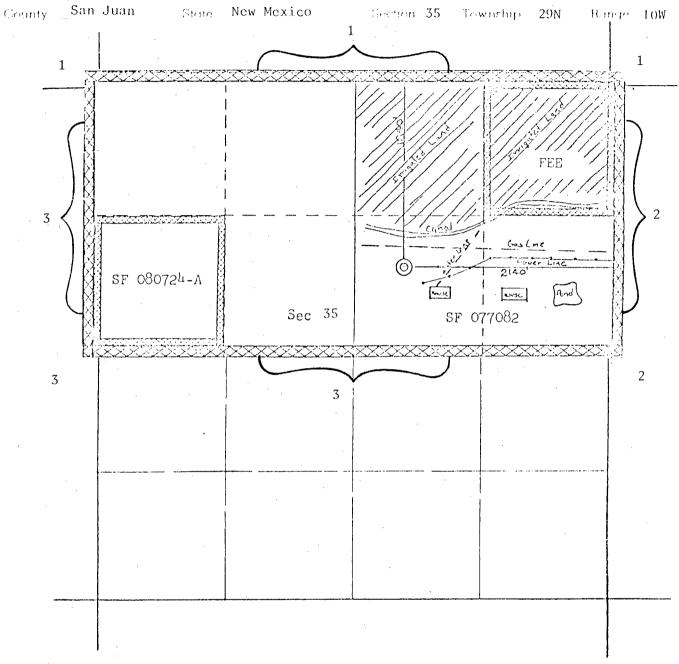
Amoco Production CO. 501 Airport Drive Farmington, New Mexico 87401 Attention: Mr. R. W. Schroeder

EL PASO NATURAL GAS COMPANY

Well Name Neudecker #3, Blanco Mesaverde (SF-077082)

Footage---- 1840' FNL, 2140' FEL

APPLICATION FOR NON-STANDARD LOCATION




- REMARKS: (1) Amoco Production Company
 - Mesa Petroleum (2)
 - (3)Supron Energy Corporation

REHABILITATION AGREEMENT

| Lease No.: SF-07708 | 2 ;Well Name | ξ No.: Neudecker #3 | | | |
|---|--|---|--|--|--|
| Location: SW 4 | NE 4 Sec. 35 , | T. <u>29</u> N., R. <u>10</u> W. | | | |
| · | | | | | |
| • | | | | | |
| El Paso Natural Gas Co | mpany intends to dri | 11 a well on surface owned by | | | |
| 7 11 7 | The lessed/approximation | | | | |
| agrees to complete the | following rehabilita | ation work if the well is a producer: | | | |
| | • | | | | |
| | |) | | | |
| X Yes No | | oads and provide adequate drainage | | | |
| • , | to road | | | | |
| X Yes No | Reshape and resecu | d any area in excess of the pump and | | | |
| į X | support facilities | | | | |
| | | | | | |
| : | , | | | | |
| Other requirements: | | | | | |
| | | | | | |
| : | | | | | |
| The following work wil | 1 be completed when t | the well is abandoned: | | | |
| | | | | | |
| Yes X No | Site will require | reshaping to conform to existing | | | |
| | topography. | • | | | |
| | D' 111 1 C | | | | |
| X Yes No | and the second s | Pit will be fenced until dry, then filled to conform to topography. | | | |
| | to topography. | | | | |
| X Yes No Entire disturbed area will be reseeded. If yes, | | | | | |
| | the following seed mixture will be used: | | | | |
| | | | | | |
| | RECOMMENDED PROCE | EDURE AT TIME OF ABANDONMENT | | | |
| | | | | | |
| X Yes No | Access road will b | he rehabilitated and recorded using | | | |
| X les _ NO | Access road will be rehabilitated and reseaded using the same seed mixture as above. | | | | |
| | | | | | |
| Yes No | Access road will r | remain for landowner's use. | | | |
| • | | | | | |
| Other requirements: | · · · · · · · · · · · · · · · · · · · | | | | |
| | | · · · · · · · · · · · · · · · · · · · | | | |
| Landowner | | Operator/Lessee . | | | |
| Name: J. H. Jones | • | Name: EL PASO NATURAL GAS COMPANY | | | |
| Address: Box 563 | | Address: P. O. Box 990 | | | |
| City: Bloomfield | | City: Farmington | | | |
| State: New Mexico | 87413 | State: New Mexico 87401 | | | |
| Telephone: | | Telephone: (505) 325-2841 | | | |
| Date: 3-29-82 | | Date: 3-29-82 | | | |
| X Yes No I certify rehabilitation has been discussed with the | | | | | |
| M 103 | surface owner. | a Alla | | | |
| | | M. A. COREM -Regional Land Manager | | | |
| | | rements only and does not affect any | | | |
| other agreements between the lessee/operator and surface owner. | | | | | |
| | | | | | |





April 12, 1982

SANTA FE

New Mexico Oil Conservation Division Post Office Box 2088 Santa Fe, New Mexico 87501

Attention: Mr. Joe Ramey

Gentlemen:

Subject: Blanco Prospect - OP 06-NM-0751

Waiver of Objection EPNG's Neudecker #3

San Juan County, New Mexico

Enclosed please find the captioned waiver which has been executed in behalf of Mesa Petroleum Co.

Sincerely

Arthur S. Brewster Division Land Manager

ASB/cc

Enclosure

Copy to: El Paso Exploration Company

WAIVER

Mesa Petroleum Co. hereby waives objection to El Paso Natural Gas Company's application for an unorthodox location for their Neudecker #3 as proposed above.

Arthur S. Brewster, Attorney-in-Fact

Date: April 12, 1982

Copies to:

Supron Energy Corp.
Bldg. V. 5th Floor
10300 North Central Expressway
Dallas, Texas 75231
Attention: Mr. Haskell Fleetwood

 PLEASE NOTE CHANGE!

Amoco Production CO.
Security Life Bldg.
Denver Co. 80202
Attention: Western Divn. Engr. Manager.

Amoco Production CO. 501 Airport Drive Farmington, New Mexico 87401 Attention: Mr. R. W. Schroeder