

administrative approval to drill their McCord Well No. 10E as a Gallup-Dakota test, in a non-standard location due to topographical reasons. (See attached topographical map).

This proposed well would be located 1864 feet from the North line and 1447 feet from the West line of Section 33, Township 30 North, Range 13 West, N.M.P.M, San Juan County, New Mexico. Flora Vista Golup Ext. & Basin Dakota Pools

Attached are the following copies:

- 1. C-102 "Acreage Dedication Plat"
- 2. Offset Operator's Plat
- 3. Enlargement of Topographical Section
- 4. Copies of Letters Sent to Offset Operators

Your earliest consideration of this request would be most appreciated.

Yours truly,

UNION TEXAS PETROLEUM CORPORATION

Rudy D. Motto Area Operations Manager

RDM:1m

enclosures:



STATE OF NEW MEXICO ENERGY AND MINERALS DEPARTMENT

.

OIL CONSERVATION DIVISION

Form C-102 Revised 10-1-7

ENERGY AND MINI	ERALS DEPARTMEN	T SANTA F	E, NEW MEXICO	87501	Revised 10-1-1
		All distances must be fi	om the outer boundaries c	of the Section.	
Operator UNTON TEXA	S PETROLEUN	1 CORPORATION	Leose MCCORD		Well No. 10E
Unit Letter	Section	Township	Range	County	l.
F	.33	30 NORTH	13 WEST	SAN JUAN	
Actual Footage Loca	tion of Well:				
1864	feet from the NO	RTH line and	1447 to	et from the WEST	line
Ground Level Elev.	Producing For Gallup Or		P∞1 Flora Vista		1 Tup: NW 160.00
5726			Basin Dakota	aI _{Da}	kota:N1/2 320.00°
1. Outline the	acreage dedica	ted to the subject we	II by colored pencil	or hachure marks on the p	lat below.
2. If more the interest and		dedicated to the well	, outline each and id	entify the ownership there	of (both as to workin
		ifferent ownership is d nitization, force-poolir		have the interests of all	owners been consoli
Yes	NoIfan	nswer is "yes," type of	consolidation		
	•				
If answer is	"no;" list the	owners and tract descr	iptions which have a	ctually been consolidated	. (Use reverse side o
	necessary.)				
				consolidated (by commun	
forced-pooli	ng, or otherwise)	or until a non-standard	unit, eliminating suc	ch interests, has been app	proved by the Divisio
····		u=		·	
		27. 10 - 7. M.T. Martin and Told Joseph Conference on the Conference on the Conference on the Conference on the	l	CE	RTIFICATION
	I I		1		
	11		1 •	I hereby certif	y that the information con
	1			1	is true and complete to th
			•	best of my kno	pledge photoelies
	0	ne volumente de la constance de	ł		Y tott
	1 8		I	Norne	HIMA
	- +			Rudy D. Mo	++0
	1		Ì	Position	
	1		1	Area Opera	tions Manager
1447'			1	Company	<u></u>
	ł		I	Union Texa	s Petroleum Corp.
	1			Date	······································
			1	September	26, 1983 ·
The SCHERCHER CONTRACTOR	an a		· · · · · · · · · · · · · · · · · · ·	<u> </u>	
· ·	ł		i		
	8 1 .			- and a second	ly that the well location
	1				olat was plotted from field
	1	6	- I		Lurveys made by me of
	1		667 1 2 1983	Undermite	tistign and that the some
	1		0011-0-000	now I good and	Addated the Dest of my
	_ +		SONSERVALIUM -	now land	occess.
	1		SANTA FE	599	2 1 1 1 1 2 2 2
	•	· ·	-1	ABAR	JEHET P-11
	• •		i		
	i		l	Registered Profes	stongl Enstruce
	+		. I . I	and/or Land Sarve	
	,				,
	1		1 5. 1		
	1		••	Michael	Dalv
······································	Proventual			Michael	Daly

Well: McCord Well No. 10-E

Location: 1864 feet from the North line and 1447 feet from the West line of Section 33, Township 30 North, Range 13 West, N.M.P.M., San Juan County, New Mexico.

	·······					
	King #1 Energy Re	s.	McCord #8 UTPC 🥮		<pre>McGee#1 UTPC</pre>	
	29	. 28	·	McGee#1E UTPC	27	
	LaPlata #1 🛞 EPNG	• 6	Fed B#1 Ladd Pet.	McCord #5 UTPC	McCord#5	E
	Farmington Com#1 Ladd Pet. 💮		McCord#10 UTPC	McCord #3E UTPC	McCord # WTPC	3
	32	(33	ord #10E UTPC	-	34	
		McCord	μ10	McCord UTPC	#2	
		UTPC	=		2	
	Knight#1 Okla.Oil 5 Knight #1E	McCord# UTPC	McCord#7 UTPC 7R 💮 💮	3		
	OKla. Oil Oil @R/G Drlg.	Rourke Consol	McCord#7E #1 UTPC			
•						

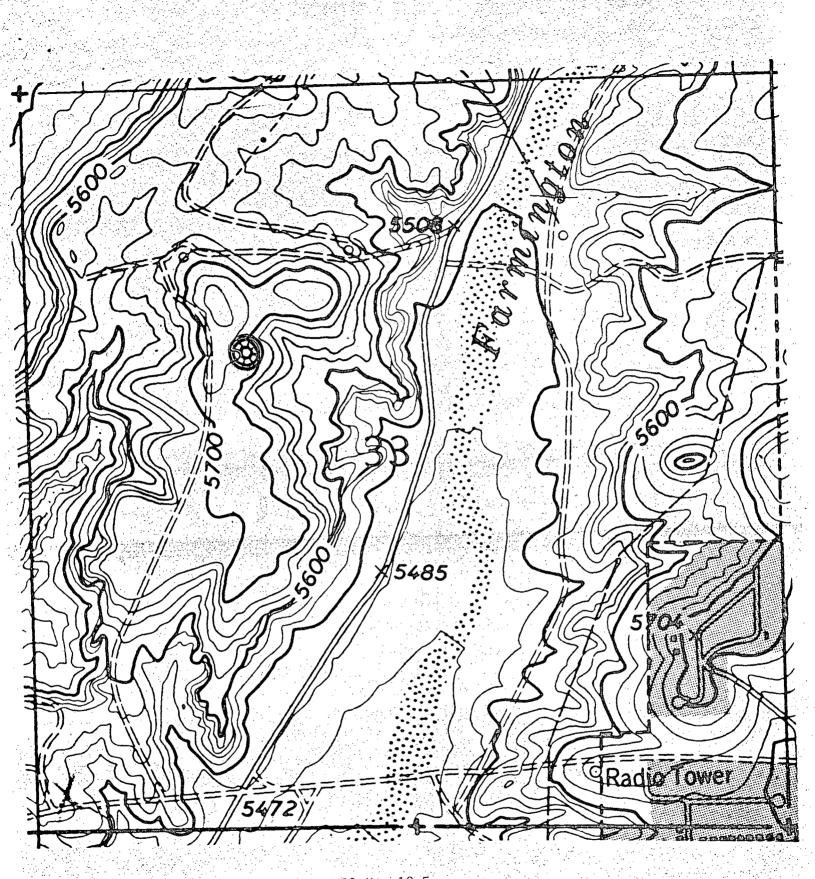


6

14

Proposed Non Standard Completion

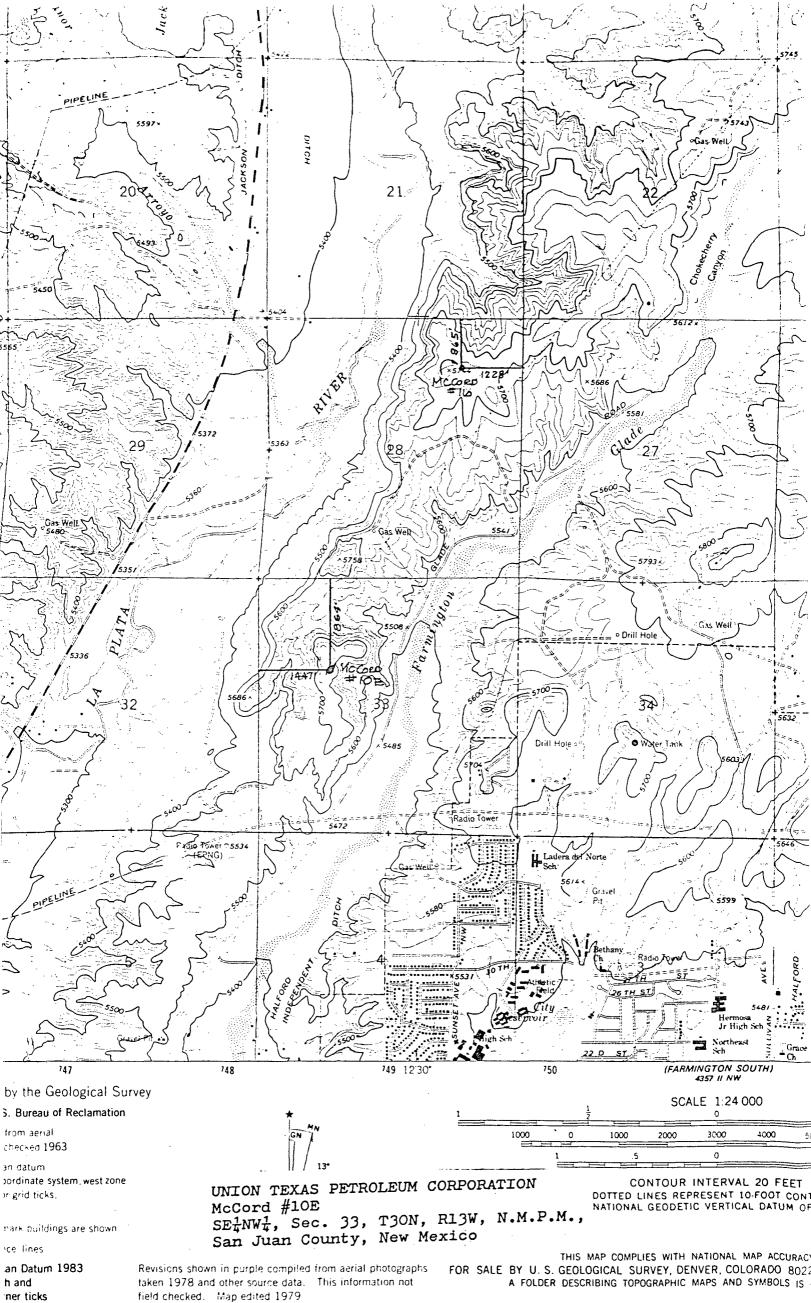
Basin Dakota



Well: McCord Well No. 10-E

4

Location: 1864 feet from the North line and 1447 feet from the West line of Section 33, Township 30 North, Range 13 West, N.M.P.M., San Juan County, New Mexico.



areas

	STATE OF NËW MEXICO ENERGY AND MINERALS DEPARTMENT OIL CONSERVATION DIVISION AZTEC DISTRICT OFFICE
-	DIL CONSERVATION DIVISION BOX 2088 SANTA FE, NEW MEXICO 87501 DATE <u>10-31-83</u> RE: Proposed MC Proposed DHC Proposed NSL <u>X</u> Proposed SWD Proposed WFX Proposed PMX
	Gentlemen: I have examined the application dated <u>10-7-83</u> for the <u>UNITOW TEXAS PETROLEUM MECORD IDE</u> <u>F</u> <u>33-30N-R/3</u> Operator Lease and Well No. Unit, S-T-R and my recommendations are as follows: <u>Approace</u>
	Yours truly,

х .

October 6. OIL CONSERVATION DIVISION

Consolidated Oil and Gas Inc. P.O. Box 2038 Farmington, New Mexico 87499

Union Texas

Petroleum

Gentlemen:

Union Texas Petroleum Corporation proposes to drill their McCord Well No. 10-E as a Gallup-Dakota test located 1864 feet from the North line and 1447 feet from the West line of Section 33, Township 30 North, Range 13 West, N.M.P.M., San Juan County, New Mexico. The well is located in a non-standard location due to the topography of the area. A topographical map of the area is attached.

Our records indicate that you are the owner and operator of acreage which adjoins this drilling block. If you have no objections to this proposed non-standard location, we would appreciate your signing the attached two (2) copies of this letter and returning same to this office.

Your prompt consideration of this matter will be greatly appreciated.

Yours truly,

UNION TEXAS PETROLEUM CORPORATION

图 16台

SANTA FE

Rudy D. Motto Area Operations Manager

RDM:1m

11

This above non-standard location is hereby approved.

By:

Title:


Date:

October 6, 1983

Oklahoma Oil Company 1 Energy Square Suite 1120 Dallas, Texas 75206

Union Texas

Petroleum



SANTA FE

Gentlemen:

Union Texas Petroleum Corporation proposes to drill their McCord Well No. 10-E as a Gallup-Dakota test located 1864 feet from the North line and 1447 feet from the West line of Section 33, Township 30 North, Range 13 West, N.M.P.M., San Juan County, New Mexico. The well is located in a non-standard location due to the topography of the area. A topographical map of the area is attached.

Our records indicate that you are the owner and operator of acreage which adjoins this drilling block. If you have no objections to this proposed non-standard location, we would appreciate your signing the attached two (2) copies of this letter and returning same to this office.

Your prompt consideration of this matter will be greatly appreciated.

Yours truly,

UNION TEXAS PETROLEUM CORPORATION

Rudy D. Motto Area Operations Manager

RDM:1m

ų'

This above non-standard location is hereby approved.

By:_____

Title:_____


Date:

October 6, 1983

R and G Drilling Company, Inc. P.O. Drawer 419 Farmington, New Mexico 87499

Union Texas

Petroleum



Gentlemen:

Union Texas Petroleum Corporation proposes to drill their McCord Well No. 10-E as a Gallup-Dakota test located 1864 feet from the North line and 1447 feet from the West line of Section 33, Township 30 North, Range 13 West, N.M.P.M., San Juan County, New Mexico. The well is located in a non-standard location due to the topography of the area. A topographical map of the area is attached.

Our records indicate that you are the owner and operator of acreage which adjoins this drilling block. If you have no objections to this proposed non-standard location, we would appreciate your signing the attached two (2) copies of this letter and returning same to this office.

Your prompt consideration of this matter will be greatly appreciated.

Yours truly,

UNION TEXAS PETROLEUM CORPORATION

Rudy D. Motto Area Operations Manager

RDM:1m

This above non-standard location is hereby approved.

By:


Title:_____

Date:

Union Texas Petroleum P. O. Box 1290 Farmington, N.M. 87499 (505) 325-3587

October 6, 1983

El Paso Natural Gas Company P.O. Box 990 Farmington, New Mexico 87499



Gentlemen:

Union Texas Petroleum Corporation proposes to drill their McCord Well No. 10-E as a Gallup-Dakota test located 1864 feet from the North line and 1447 feet from the West line of Section 33, Township 30 North, Range 13 West, N.M.P.M., San Juan County, New Mexico. The well is located in a non-standard location due to the topography of the area. A topographical map of the area is attached.

Our records indicate that you are the owner and operator of acreage which adjoins this drilling block. If you have no objections to this proposed non-standard location, we would appreciate your signing the attached two (2) copies of this letter and returning same to this office.

Your prompt consideration of this matter will be greatly appreciated.

Yours truly,

UNION TEXAS PETROLEUM CORPORATION

Rudy D. Motto Area Operations Manager

RDM:1m

This above non-standard location is hereby approved.

By:_____

Title:_____

Date:

October 6, 1983



Energy Reserve Group 7 P.O. Box 3280 Casper, Wyoming 82602

Union Texas

Petroleum

Gentlemen:

Union Texas Petroleum Corporation proposes to drill their McCord Well No. 10-E as a Gallup-Dakota test located 1864 feet from the North line and 1447 feet from the West line of Section 33, Township 30 North, Range 13 West, N.M.P.M., San Juan County, New Mexico. The well is located in a non-standard location due to the topography of the area. A topographical map of the area is attached.

Our records indicate that you are the owner and operator of acreage which adjoins this drilling block. If you have no objections to this proposed non-standard location, we would appreciate your signing the attached two (2) copies of this letter and returning same to this office.

Your prompt consideration of this matter will be greatly appreciated.

Yours truly,

UNION TEXAS PETROLEUM CORPORATION

Rudy Ø. Motto Area Operations Manager

RDM:1m

This above non-standard location is hereby approved.

By:_____


Title:

Date:

Union Texas Petroleum P. O. Box 1290 Farmington, N.M. 87499 (505) 325-3587

October 6, 1983

Ladd Petroleum 830 Denver Club Bldg. Denver, Colorado 80202



Gentlemen:

Union Texas Petroleum Corporation proposes to drill their McCord Well No. 10-E as a Gallup-Dakota test located 1864 feet from the North line and 1447 feet from the West line of Section 33, Township 30 North, Range 13 West, N.M.P.M., San Juan County, New Mexico. The well is located in a non-standard location due to the topography of the area. A topographical map of the area is attached.

Our records indicate that you are the owner and operator of acreage which adjoins this drilling block. If you have no objections to this proposed non-standard location, we would appreciate your signing the attached two (2) copies of this letter and returning same to this office.

Your prompt consideration of this matter will be greatly appreciated.

Yours truly,

UNION TEXAS PETROLEUM CORPORATION

Rudy D. Motto Area Operations Manager

RDM:1m

This above non-standard location is hereby approved.

Ву:_____

Title:

Date:

ENERGY AND MINERALS DEPARTMENT OIL CONSERVATION DIVISION

October 13, 1983

TONEY ANAYA

POST OFFICE BOX 2008 STATE LAND OFFICE BUILDING SANTA FE, NEW MEXICO 97501 (505) 827-5800

Union Texas Petr. Corp. P. O. Box 1290 Farmington, NM 87499

> Re: Application for Non-Standard Location: McCord Wells #10 in

Sec. 33, and #16 in Sec.28, T-30-N,

R-13-W, San Juan County, №

We may not process the subject application for non-standard location until the required information or plats checked below (is)(are) submitted.

XXX A plat must be submitted clearly showing the ownership of the offsetting leases. The operators notified do not appear to match the names shown on the plats.

XXX

7 A statement must be submitted that offset owners have been notified of the application by certified mail.

____7

A plat must be submitted fully identifying the topography necessitating the non-standard location.

Other:

R. L. STAMETS Technical Support Chief

RLS/dr ·

Union Texas Petroleum P. O. Box 1290 Farmington, N.M. 87499 (505) 325-3587

October 20, 1983:

OCT 25 1983 OIL CONSERVATION DIVISION

SANTA FE

L.

Energy and Minerals Department Oil Conservation Division R. L. Stamets Technical Support Chief P.O. Box 2088 Santa Fe, New Mexico 87501

Dear Mr. Stamets:

Reference: McCord Well No. 10-E McCord Well No. 16 OCD Notification dated October 13, 1983

We are in receipt of your notification regarding the referenced wells. In response, we offer the following information:

McCord Well No. 10-E - Lease No. 078214

A revised offset operator's plat is enclosed indicating only those offset operator's acreage which adjoins the drilling unit and the spacing of adjacent well sites as they apply to this non-standard location. Copies of the offset operator's letters (Energy Reserve and Ladd Petroleum) are enclosed with evidence that they were notified by certified mail. In the original offset operator's plat that was previously submitted, several operator's were advised of our intent to drill in this non-standard location. We request that those respective operator's be disregarded in this request, as they do not apply.

McCord Well No. 16 - Lease No. 078214

After revising the offset operator's plat for this particular well, it was apparent that we offset ourselves. Therefore, previous notification to the offset operator's reflected on the original plat submitted should also be disregarded. The proposed non-standard location is located in Union Texas Petroleum acreage.

Yours truly,

UNION TEXAS PETROLEUM CORPORATION

W. K. Cooper

Field Operations Manager

WKC:1m



C SETNDER: Complete items 1, 2, 5, and 4. Add your address in the "RETURN TO on reverse. (COILSULT POSTILASTER FOR FEES) 1. The following service is requested (check one). Show to whom and date delivered	RECEIPT FOR CERTIFIED MAIL NO INSURANCE COVERAGE PROVIDED- NOT FOR INTERNATIONAL MAIL (See Reverse) SECTIFO Ladd Petroleum STREET AND NO. 830 Denver Club Bldg. PC: STATE AND 20 FOODE Denver, CO 80202 PC: TAGE \$ 37 CERTIFIED FEE 75 C SPECIAL DELIVERY C FOR FOR DELIVERY C SPECIAL DELIVERY C FOR FOR DELIVERY C FOR FOR DELIVERY C SPECIAL DELIVERY C FOR FOR FOR DELIVERY C FOR FOR FOR DELIVERY C FOR FOR FOR DELIVERY C FOR FOR FOR FOR DELIVERY C FOR FOR FOR FOR FOR FOR FOR FOR FOR FOR	· · · ·
DATE OF DELIVERY DATE OF DELIVERY DRESSEE'L ADORESS (Only if requisited) 7. UNADLE TO DELIVER BECAUSE: 7. DELIVER BECAUSE		·
P 324 535 686 RECEIPT FOR CERTIFIED MAIL NO INSURANCE COVERAGE PROVIDED- NOT FOR INTERNATIONAL MAIL (See Reverse) SENT TO Energy Reserve Group STREET AND NO. P.O. BOX 3280 P.O. STATE AND 21P CODE Casper Wyoming 82602 POSTAGE 377 CERTIFIED FEE 75 C SHOW TO WHOM AND CO STREET RICTED DELIVERY C STREET RICTED DELIVERY C SHOW TO WHOM DATE SHOW TO WHOM DATE SHOW TO WHOM AND CALL SHOW TO WHOM DATE SHOW TO WHOM DATE	MCCOrd 10-E © SENDER: Complete items 1, 2, 3, and 4. Add your address in the "RETURN TO" space on reverse. (CONSULT POSTMASTER FOR FEES) 1. The following service is fequested (check one). Show to whom and date delivered	