DATE IN	SUSPEN	+//0/ SE		LOGGED IN	TYPE		F#165-136			
				ABOVE THIS LINE FOR DIVISION USE ON	ίLΥ	A STAD	Q			
			- Engine	CONSERVATION eering Bureau - is Drive, Santa Fe, NM			5677			
		ADMI	VISTRATI	VE APPLICAT	ION CHEC	KLIST				
		1		RATIVE APPLICATIONS FOR ROCESSING AT THE DIVISIO			ID REGULATIONS			
Аррис	[DHC-Down [PC-Po	ndard Loc nhole Cor ol Comm [WFX-Wa [SW]	nmingling] [C ingling] [OLS terflood Expans D-Salt Water Dis	on-Standard Proration TB-Lease Comminglia - Off-Lease Storage] sion] [PMX-Pressure sposal] [IPI-Injectio very Certification]	ng] [PLC-Pool [OLM-Off-Leas Maintenance E n Pressure Incre	/Lease Commi se Measureme Expansion] ease]	ingling] ent]			
[1]	TYPE OF AP [A]		n - S <u>pa</u> cing Unit	hose Which Apply for t - Simultaneous Dedic SD						
	Check [B]	Commi	y for [B] or [C] ngling - Storage HC CTB		OLS 🗌	OLM	RE AND AUG			
	[C]			ressure Increase - Enha						
	[D]	Other: S	Specify							
[2]	NOTIFICAT [A]	W	orking, Royalty o	Check Those Which A or Overriding Royalty	Interest Owners	Not Apply	3 V 3 M			
	[B]	Of M	fset Operators, L	Leaseholders or Surfac	e Owner					
	[C]	Ap	oplication is One	Which Requires Publ	ished Legal Noti	ce				
	[D]	[D] Notification and/or Concurrent Approval by BLM or SLO U.S. Bureau of Land Management - Commissioner of Public Lands, State Land Office								
	[E]	A								
	[F]	🗌 W	aivers are Attach	ned						
[3]	SUBMIT ACCURATE AND COMPLETE INFORMATION REQUIRED TO PROCESS THE TYPE OF APPLICATION INDICATED ABOVE.									
[4] appro				hat the information sub f my knowledge. I als						

and the second

Note: Staten	1, 2,	vidual with managerial and/or supervisor	y capacity.
James Bruce	James Ju	Attorney for	r Applicant 0/10/
P.O. Box 1056	Signature	Title	Date
Santa Fe, New Mexico 87504		jamesbruc@a	ol.com
	(e-mail Address	

JAMES BRUCE ATTORNEY AT LAW

POST OFFICE BOX 1056 SANTA FE, NEW MEXICO 87504

369 MONTEZUMA, NO. 213 SANTA FE, NEW MEXICO 87501

(505) 982-2043 (Phone) (505) 660-6612 (Cell) (505) 982-2151 (Fax)

jamesbruc@aol.com

August 1, 2007

Hand delivered

Mark E. Fesmire Oil Conservation Division 1220 South St. Francis Drive Santa Fe, New Mexico 87505

Re: Re-submittal of Administrative Application No. pCLP0711652736

Dear Mr. Fesmire:

Pursuant to Division Rule 104.F(2), Cimarex Energy Co. of Colorado applies for approval of an unorthodox gas well location for the following well:

<u>Well</u> :	Ozley 25 Fed. Well No. 1				
Surface Location:	330 feet FSL & 150 feet FEL				
Well Unit:	<u>Upper Penn (Cisco/Canyon) formation</u>				
	E ¹ / ₂ §25-24S-25E, Lea County, New Mexico				
	Top of Cisco/Canyon: 644 feet FSL & 606 feet FEL				
	Base of Cisco/Canyon: 892 feet FSL and 974 feet FEL				

The well was drilled to and completed in the Morrow formation, and the location was orthodox in that zone. <u>See</u> Exhibit A. Applicant now desires to re-complete the well in the Cisco/Canyon formation (wildcat Cisco/Canyon). The formation is spaced on statewide rules, with 320 acre spacing and wells to be located no closer than 660 feet to a quarter section line and 10 feet to a quarter-quarter section line. A Form C-102 is attached as Exhibit B.

The original application requested approval of unorthodox locations in both the Wolfcamp and Cisco/Canyon formations. Applicant now seeks approval only for the Cisco/Canyon formation.

Attached as Exhibit C is a land plat. The offset operator to the east and southeast is Chevron U.S.A. Inc. The offset acreage to the south is leased by Magnum Hunter Production, Inc., a sister corporation of applicant. The royalty owner in that acreage is the State of New Mexico (there are no overriding royalty owners). Notice has been given to these two offsets, as shown on Exhibit D.

Please contact me if you need further information.

Mery truly yours,

۰.

۲.

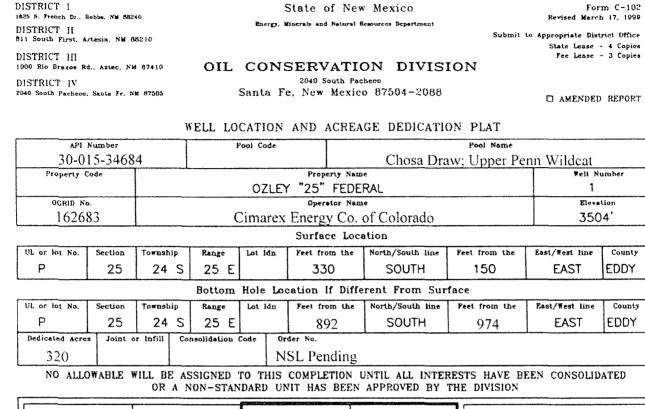
James Bru


Attorney for Cimarex Energy Co. of Colorado

3

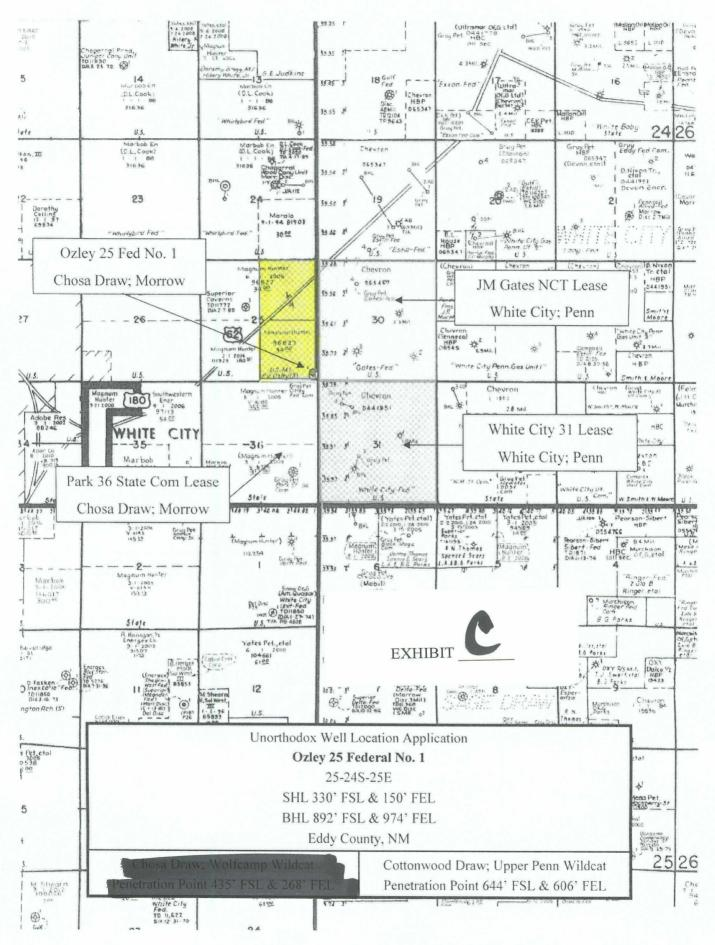
.....

Do not us abandone SUBMIT IN TRIPLIC 1. Type of Wel! Oil Well X Gas Well Othe 2. Name of Operator Cimarex Energy Co. of Colorado 3a. Address PO Box 140907; Irving, TX 75014-090	ed well. Use form 3160-3 CATE - Other Instruction T	INTERIOR ANAGEMENT PORTS ON WELLS s to drill or to re-enter an (APD) for such proposals.		SIA FORM APPROVED OMB No. 1004-0135 Expires July 31, 1996 5. Lease Serial No. NM-96827 6. If Indian, Allottee or Tribe Name 7. If Unit or CA/Agreement, Name and/or No. 8. Well Name and No. Ozley 25 Federal No. 1 9. APt Well No. 30-015-34684 10. Field and Pool, or Exploratory Area			
	 Location of Well (Footage, Sec., T., R., M., or Survey Description) SHL: 330' FSL & 150' FEL; 25-24S-25E 						
BHL: 892' FSL & 974' FEL; 25-24S				11. County or Parish, State Eddy County, NM			
12. CHECK APPRO	PRIATE BOX(ES) TO	INDICATE NAT	URE OF NOTIC	CE, REPORT, OR OTHER DATA			
TYPE OF SUBMISSION	an a	T	YPE OF ACTION				
X Notice of Intent	Acidize Alter Casing	Deepen Fracture Treat	Production (Start	/Resume) Water Shut-Off			
Subsequent Report	Casing Repair Change Plans	New Construction	X Recomplete	ndon			
Final Abandonment Notice	Convert to Injection	X Plug Back	Water Disposal				
If the proposal is to deepen directionally or recomplete horizontally, give subsurface locations and measured and true vertical depths of all performent markers and zones. Attach the bond under which the work will be performed or provide the Bond No. on file with BLM/BLA. Required subsequent reports shall be filed within 30 days following completion of the involved operations. If the operation results in a multiple completion or recompletion in a new interval, a Form 3160-4 shall be filed once testing has been completed. Final Abandonment Notices shall be filed only after all requirements, including reclamation, have been completed, and the operator has determined that the site is ready for final inspection.) The Ozley 25 Federal No. 1 is currently producing 0 BO and 5 mcf per day from the Chosa Draw; Morrow zone. Cimarex intends to re-enter, set a CIBP @ 10500' w/ 35' cmt, and perforate and stimulate as follows: Perf Cisco Canyon 9963'-10200.' Frac with plan devised at time of operation. Perf Wolfcamp 9005'-9062', 9187'-9269', & 9292'-9442.' Frac with plan devised at time of operation. Cimarex would then like to DHC the Cisco-Canyon and Wolfcamp. However, we are requesting permission to run a production log to establish each zone's production rates instead of running well tests because of the Cisco-Canyon's sensitivity to being shut-in. Please see attached C-102s. SUBJECT TO LIKE							
APPROVAL BY STATE 14. thereby certify that the foregoing is true and correct EXHIBIT							
Name (Printed/Typed) Natalie Krueger		Reg Analys	™e Reg Analyst 1				
Signature Date February 22, 2007							
THIS SPACE FOR FEDERAL OR STATE OFFICE USE							
Approved by	Title	Date					
Conditions of Approval, if any, are attached. Appr certify that the applicant holds legal or equitable ti which would entitle the applicant to conduct opera	tle to those rights in the subject itions thereon.	Office	FEB 2 8 2007				
Title 18 U.S.C. Section 1001, makes it a crime for any person knowingly and willfully to make to any department or agency of the United States and Alexandre							





.



Server Street

JAMES BRUCE ATTORNEY AT LAW

• • • •

POST OFFICE BOX 1056 SANTA FE, NEW MEXICO 87504

369 MONTEZUMA, NO. 213 SANTA FE, NEW MEXICO 87501

(505) 982-2043 (Phone) (505) 660-6612 (Cell) (505) 982-2151 (Fax)

jamesbruc@aol.com

August 1, 2007

Certified Mail - Return Receipt Requested

Chevron U.S.A. Inc. 15 Smith Road Midland, Texas 79705

Oil, Gas & Minerals Division Commissioner of Public Lands P.O. Box 1148 Santa Fe, New Mexico 87504

Ladies and gentlemen:

Cimarex Energy Co. of Colorado has filed an application with the New Mexico Oil Conservation Division seeking an unorthodox gas well location in the E¹/₂ of Section 25, Township 24 South, Range 25 East, N.M.P.M., Eddy County, New Mexico. A copy of the application is enclosed. If you object to the application, you must notify the Division in writing no later than 20 days from the date of this letter (the Division's address is 1220 South St. Francis Drive, Santa Fe, New Mexico 87505). Failure to object will preclude you from contesting this matter at a latter date.

Verly truly yours,

James Bruce

Actorney for Cimarex Energy Co. of Colorado





NEW MEXICO ENERGY, MINERALS and NATURAL RESOURCES DEPARTMENT

BILL RICHARDSON Governor **Joanna Prukop** Cabinet Secretary

1 PM 3 27 2007 AUG

May 8, 2007

Mark E. Fesmire, P.E. Director **Oil Conservation Division**

Cimarex Energy Co. of Colorado c/o Mr. James Bruce P.O. Box 1056 Santa Fe, New Mexico 87504

May 8, 2007 May 8, 2007 Ne sol Switch when we way to way of the way of the way of the work of the total to the total total total to the total to Non-Standard Well Location Re: Ozley "25" Federal Well No. 1 Section 25, T-24 South, R-25 East, NMPM, Eddy County, New Mexico

Dear Mr. Bruce:

Reference is made to your administrative application on behalf of Cimarex Energy Co. of Colorado dated April 25, 2007 (Reference No. pCLP0711652736) for a non-standard well location for the Ozley "25" Federal Well No. 1 located in Unit P of Section 25, Township 24 South, Range 25 East, NMPM, Eddy County, New Mexico.

Please-be-advised that by letter dated May 4, 2007, the Division has received an objection to the broposed location from the Commissioner of Public Lands for the State of New-Mexico (copy-enclosed). Since there is a pending objection to this application, the Division cannot process the application administratively, consequently, I am returning the application to you.

If you wish to pursue approval of this application, you may set the application for hearing before a Division examiner. You may also re-submit the application to the Division for administrative approval if the objection to the proposed location is withdrawn.

Sincerely,

David Catanach Engineer

Xc: State Land Office-Oil & Gas Division Attn: Mr. Jeff Albers



PATRICK H. LYONS

COMMISSIONER



State of New Mexico Commissioner of Public Lands

310 OLD SANTA FE TRAIL P.O. BOX 1148 SANTA FE, NEW MEXICO 87504-1148

May 4, 2007

New Mexico Energy, Minerals, and Natural Resources Department Oil Conservation Division 1220 S. Saint Francis Dr. Santa Fe, New Mexico 87505

Attn: David Catanach

Re: Proposed Non Standard Location: Cimarex Energy Co. of Colorado Ozley 25 Fed. Well #1 SESE, Section 25, Township 24 South, Range 25 East Eddy County, New Mexico

Dear Mr. Catanach:

Please accept this statement as an objection to the above proposed re-completion by Cimarex Energy Co. of Colorado from the Commissioner of Public Lands.

The proposed unorthodox location, and subsequent production from the Wolfcamp formation, would not be in the best interest of the New Mexico State Land Office with respect to its acreage ownership and participation in Section 36, Township 24 South, Range 25 East.

If you have any questions or care to discuss this further, please feel free to contact me.

Sincerely

Jeff Albers, Petroleum Engineer
Oil, Gas & Minerals Division
(505) 827-5759
JA/ja
XC: James Bruce, Attorney at Law POB 1056 Santa Fe, NM 87504

-State Land Office Beneficiaries -

Carrie Tingley Hospital • Charitable Penal & Reform • Common Schools • Eastern NM University • Rio Grande Improvement • Miners' Hospital of NM •NM Boys School • NM Highlands University • NM Institute of Mining & Technology • New Mexico Military Institute•NM School for the Deaf • NM School for the Visually Handicapped • NM State Hospital • New Mexico State University • Northern NM Community College • Penitentiary of New Mexico • Public Buildings at Capital • State Park Commission • University of New Mexico • UNM Saline Lands • Water Reservoirs • Western New Mexico University

COMMISSIONER'S OFFICE Phone (505) 827-5760

Fax (505) 827-5766 www.nmstatelands.org



State of New Mexico Commissioner of Public Lands

COMMISSIONER'S OFFICE

Phone (505) 827-5760 Fax (505) 827-5766 www.nmstatelands.org

An 11

いた

310 OLD SANTA FE TRAIL P.O. BOX 1148 SANTA FE, NEW MEXICO 87504-1148

May 4, 2007

New Mexico Energy, Minerals, and Natural Resources Department **Oil Conservation Division** 1220 S. Saint Francis Dr. Santa Fe, New Mexico 87505

David Catanach Attn:

Re: Proposed Non Standard Location: Cimarex Energy Co. of Colorado Ozlev 25 Fed. Well #1 SESE, Section 25, Township 24 South, Range 25 East Eddy County, New Mexico

Dear Mr. Catanach:

Please accept this statement as an objection to the above proposed re-completion by Cimarex Energy Co. of Colorado from the Commissioner of Public Lands.

The proposed unorthodox location, and subsequent production from the Wolfcamp formation, would not be in the best interest of the New Mexico State Land Office with respect to its acreage ownership and participation in Section 36, Township 24 South, Range 25 East.

If you have any questions or care to discuss this further, please feel free to contact me.

Sincerely,

Alben

feff Albers, Petroleum Engineer Oil, Gas & Minerals Division (505) 827-5759 JA/jac Montel Land Statut Bagerias Figs XC: James Bruce, Attorney at Law

and the net beginner to an appear and the proceeding of the

POB 1056 Santa Fe, NM 87504

-State Land Office Beneficiaries -

Carrie Tingley Hospital • Charitable Penal & Reform • Common Schools • Eastern NM University • Rio Grande Improvement • Miners' Hospital of NM • NM Boys School • NM Highlands University • NM Institute of Mining & Technology • New Mexico Military Institute • NM School for the Deaf • NM School for the Visually Handicapped • NM State Hospital • New Mexico State University • Northern NM Community College • Penitentiary of New Mexico • Public Buildings at Capital • State Park Commission • University of New Mexico • UNM Saline Lands • Water Reservoirs • Western New Mexico University

PATRICK H. LYONS COMMISSIONER