

W. J. Holcomb District Manager

April 17, 1985

Mr. Gilbert Quintana New Mexico Oil Conservation Division P. O. Box 2088 Santa Fe, NM 87501

File: DDL-400-400.1

Application for Unorthodox Location State Gas Com "CB" No. 1 Blanco Pictured Cliffs San Juan County, New Mexico

#### Amoco Production Company

Petroleum Center Building 501 Airport Drive Farmington, New Mexico 87401 505-325-8841



NSL-2046: RUE-104/EZ)

160 and dedication SE/4 Section 32

Amoco Production Company hereby requests approval of an unorthodox well location for the State Gas Com "CB" No. 1. The proposed location is 680' FSL x 1770' FEL of Section 32, T29N, R9W, San Juan County, New Mexico,

This well was restaked in the unorthodox location indicated above to avoid steep cliffs on the west and north.

A copy of this application is being sent by certified mail to the offset lease holders, Tenneco, Lear Petroleum Exploration, El Paso Natural Gas, Elko Development, Southland Royalty, and Conoco with the request that they furnish you a waiver of objection and return one copy of the same to me.

Sincerely,

LJM/ct

Attachments

Mr. Ernie Bush New Mexico Oil Conservation Division 1000 Rio Brazos Road Aztec, NM 87410

R. J. Criswell cc: Denver

> J. D. Cutter Denver

hereby waives objection to Amoco's application for an unorthodox location as proposed above.

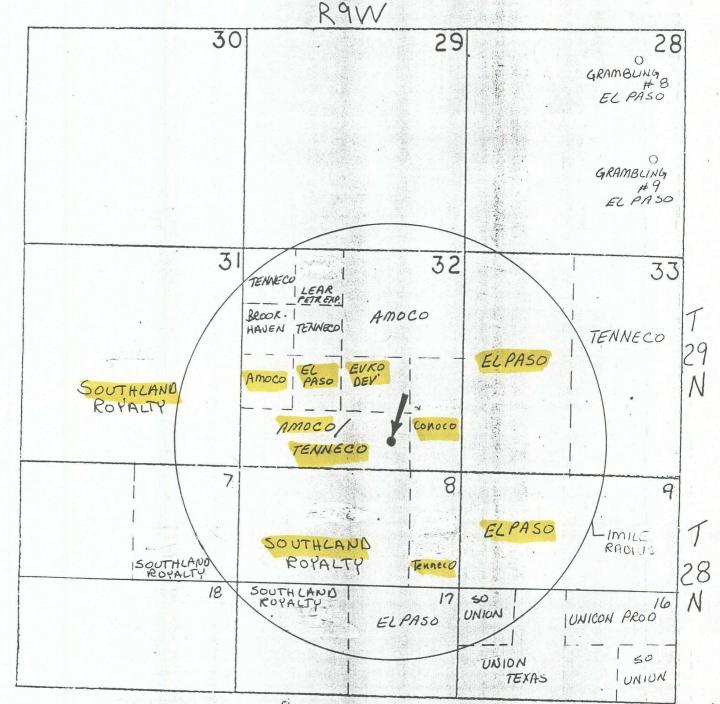
AM18

Form C-107 kevised 10-1-78

All distances must be from the cuter boundaries of the Section.

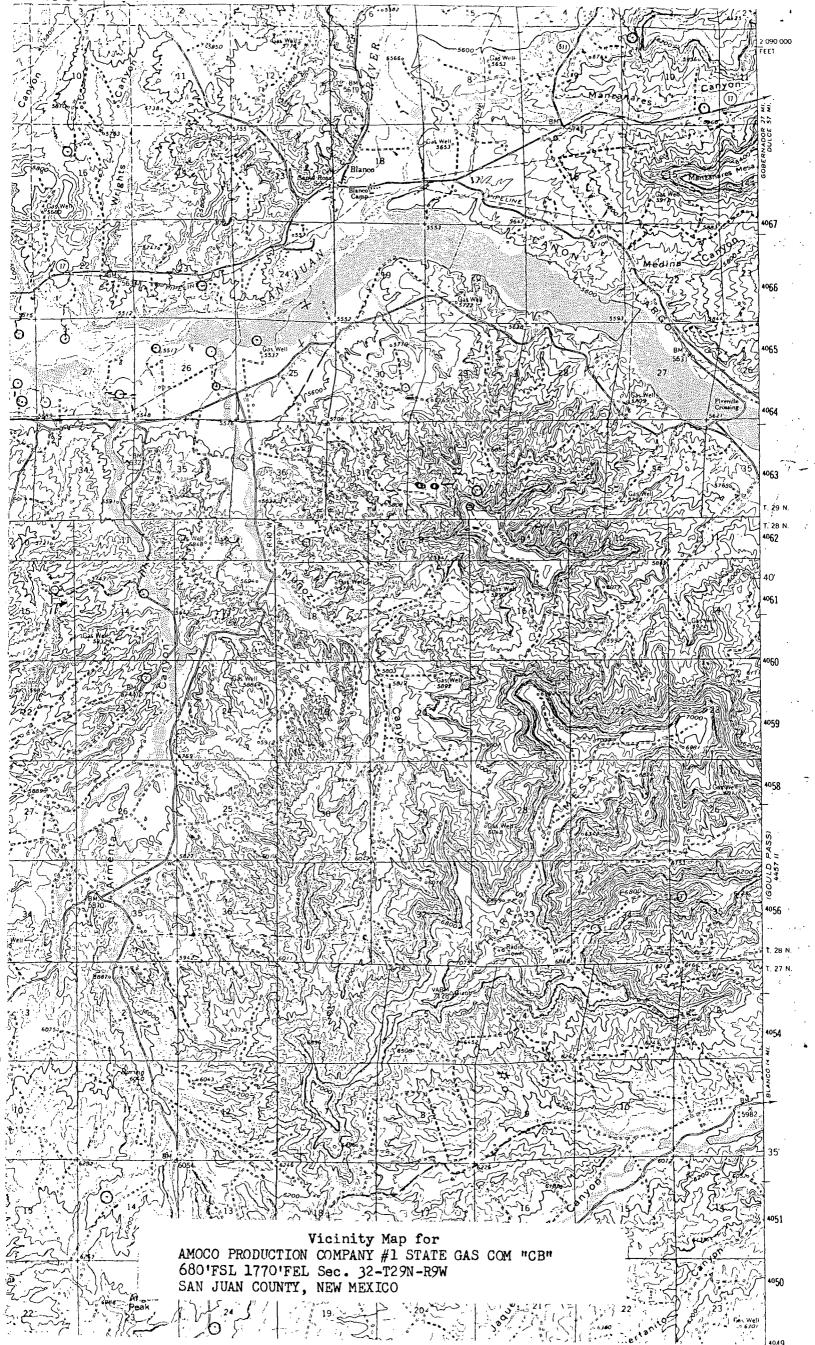
	<u> </u>							
Operator		, and the second	Lease				Well No.	• • • • •
AMOCO PRODU	CTION COMPANY		STATE	E GAS CCM	"CB"		] 1	
Unit Letter	Section	Township	Range		County			
0 .	· 32	29N		9W	San	Juan		į
Actual Footage Loc		1		<u> </u>	· · · · · · · · · · · · · · · · · · ·			
680	feet from the	South line and	1770			East	**	
Ground Level Elev:	Producing For	11110 4110	Pool	leet	from the	7	line Dedicated Acreager	
6597	1	ctured Cliffs	-	c Pictur	ed Cli	ffs	160	
0)/1		curca CIIIIS	112 00	C I I C C C C I	ca cii	113	100	Acres
1. Outline the	e acreage dedica	ited to the subject w	ell by col	ored pencil o	r hachure	marks on th	he plat below.	
interest an	d royalty). In one lease of d	dedicated to the wel	dedicated	•		•.		
				Com	mn.i.+.i	703		
X Yes	☐ No If an	nawer is "yes;" type o	f consolid	lation	muniti	zed		
	. <del>-</del>	, , ,		_			٠,	
this form if No allowab	necessary.)le will be assign	owners and tract desc ed to the well until al or until a non-standar	interests	have been o	onsolidat	ed (by com	munitization, uni	itization,
a sion.	MARINE STATE OF			ere.				
PART OF THE REST						1		
			j				CERTIFICATION	
						, tained he	certify that the informing in the informing in the company knowledge and believes	lete to the
<del>.</del>			<del>-</del>  -			Norme B.D.	Shaw	
		2.5			- [	Position		
	i i	,				Adm.	Supervisor	
						Company AMOC	o Productio	n Co.
	sec	•				Date	0.5	
The						4/6./	85	-
	!		· · · · · · · · · · · · · · · · · · ·					
					-		According to control that a statement A of	
-			1	-		1 hereby	certify that the we	II location
	:	3.3	A TOP EN			1	this plat was plotted	
	<b>!</b>	34	ار کری ک	<b>ג</b> ע		1	actual surveys made	
	1	S <sup>o</sup>			- 11	1	supervision, and tha	
	1	i nev				1		
	i		. W		Ħ	i	and correct to the b	- sr or my
	'		2 9 ;			knowledge	e and belief.	
	<u> </u>							
	1							
•	1		FE 1		· ·	Date Survey	yes - 316 S	
	i	HE .	illustre.			Januar	v 16. 1935	
	ı	2/1, II-1	3 / / / / / / / / / / / / / / / / / / /	1770'		Registered	<u> </u>	7
	1	Co.			Sec. A	1 1 11	Surveyor	1)
	1	<b>1</b>			į	2	L'RUL	k
	1	~ ~ ~ ~ ~ ~ ~ ~ ~ ~ ~ ~ ~ ~ ~ ~ ~ ~ ~ ~	1			opera	The state of the s	
	·					rredit	Nerr Jr.	
eng til kan ar	Scale	e: 1"=1000"				Gertificate	NERT. MERT.	

## STATE GAS COM "CB" #1



O BLANCO PICTURED CLIFF WELLS

<sup>•</sup> PROPOSED WELL



# RETURN THIS COPY TO NMOCD.





#### **Amoco Production Company**

Petroleum Center Building 501 Airport Drive Farmington, New Mexico 87401 505-325-8841

W. J. Holcomb District Manager

April 17, 1985

Mr. Gilbert Quintana New Mexico Oil Conservation Division P. O. Box 2088 Santa Fe, NM 87501

File: DDL-400-400.1

Application for Unorthodox Location State Gas Com "CB" No. 1 Blanco Pictured Cliffs San Juan County, New Mexico

Amoco Production Company hereby requests approval of an unorthodox well location for the State Gas Com "CB" No. 1. The proposed location is 680' FSL x 1770' FEL of Section 32, T29N, R9W, San Juan County, New Mexico.

This well was restaked in the unorthodox location indicated above to avoid steep cliffs on the west and north.

A copy of this application is being sent by certified mail to the offset lease holders, Tenneco, Lear Petroleum Exploration, El Paso Natural Gas, Elko Development, Southland Royalty, and Conoco with the request that they furnish you a waiver of objection and return one copy of the same to me.

Sincerely,

Original Signed W. J. Holcomb by BDS

LJM/ct

Attachments

cc: Mr. Ernie Bush

New Mexico Oil Conservation Division

1000 Rio Brazos Road

Aztec, NM 87410

cc: R. J. Criswell

Denver

J. D. Cutter Denver

Mandian Dilling hereby waives objection to Amoco's application for an unorthodox location as proposed above.

AM18

### RETURN THUS COPY TO NIMOCO.



W. J. Holcomb District Manager

April 17, 1985


**Amoco Production Company** 

Petroleum Center Building 501 Airport Drive Farmington, New Mexico 87401 505-325-8841

Mr. Gilbert Quintana New Mexico Oil Conservation Division P. O. Box 2088 Santa Fe, NM 87501

File: DDL-400-400.1

Application for Unorthodox Location State Gas Com "CB" No. 1 Blanco Pictured Cliffs San Juan County, New Mexico



Amoco Production Company hereby requests approval of an unorthodox well location for the State Gas Com "CB" No. 1. The proposed location is 680' FSL x 1770' FEL of Section 32, T29N, R9W, San Juan County, New Mexico.

This well was restaked in the unorthodox location indicated above to avoid steep cliffs on the west and north.

A copy of this application is being sent by certified mail to the offset lease holders, Tenneco, Lear Petroleum Exploration, El Paso Natural Gas, Elko Development, Southland Royalty, and Conoco with the request that they furnish you a waiver of objection and return one copy of the same to me.

Sincerely,

Original Signed W. J. Holsomb by BDS LJM/ct

Attachments

cc: Mr. Ernie Bush

New Mexico Oil Conservation Division

1000 Rio Brazos Road

Aztec, NM 87410

cc: R. J. Criswell

Denver

J. D. Cutter Denver

TENNELO CLUMPANY hereby waives objection to Amoco's application for an unorthodox location as proposed above.

AM18

APR 23 1985

TENNECO OIL COMPANY
WRMD Joint Interest Dans



Donald W. Johnson Division Manager Production Department Hobbs Division North American Production Conoco Inc. P.O. Box 460 726 East Michigan Hobbs, NM 88240 (505) 393-4141

April 26, 1985

New Mexico Oil Conservation Division P.O. Box 2088 Santa Fe, New Mexico 87501



Attention Mr. Gilbert P. Quintana

Gentlemen:

Unorthodox Location State Gas Com "CB" No. 1 Blanco Pictured Cliffs San Juan County, New Mexico

Conoco Inc. has approved as offset operator Amoco's request for unorthodox location of the subject well to 680' FSL & 1770' FEL of Section 32, T-29-N, R-9-W, San Juan County, New Mexico. One copy is enclosed herewith and one copy is being returned to Amoco.

Yours very truly,

Donald W. Johnson Division Manager

HAI:tr

cc: Amoco, Farmington

# RETURN THIS COPY TO AMOCO PRODUCTION CO



W. J. Holcomb District Manager

April 17, 1985

Mr. Gilbert Quintana New Mexico Oil Conservation Division P. O. Box 2088 Santa Fe. NM 87501

File: DDL-400-400.1

Application for Unorthodox Location State Gas Com "CB" No. 1 Blanco Pictured Cliffs San Juan County, New Mexico **Amoco Production Company** 

Petroleum Center Building 501 Airport Drive Farmington, New Mexico 87401 505-325-8841

APR22			
	aten	Hules	ilad e
Div. Manager	1		
Asst. Div. Mgr.			
Div. Adm. Mgr.			
Div. Engr.			
Drlg. Supt.			
Sys. Supv.			
Cons'v. Count.			2
Training Coord.			2
Adm. SupvAPM		•	
Adm.SupvS&S		MS	
Sup. Prod. Eng.			_
oup, a rou. mag.			
Sup. Resv. Eng.		1	

Amoco Production Company hereby requests approval of an unorthodox well location for the State Gas Com "CB" No. 1. The proposed location is 680' FSL x 1770' FEL of Section 32, T29N, R9W, San Juan County, New Mexico.

This well was restaked in the unorthodox location indicated above to avoid steep cliffs on the west and north.

A copy of this application is being sent by certified mail to the offset lease holders, Tenneco, Lear Petroleum Exploration, El Paso Natural Gas, Elko Development, Southland Royalty, and Conoco with the request that they furnish you a waiver of objection and return one copy of the same to me.

Sincerely,
Original Signed
W. J. Holecomb
by 1810S

LJM/ct

Attachments

cc: Mr. Ernie Bush
New Mexico Oil Conservation Division
1000 Rio Brazos Road
Aztec, NM 87410

cc: R. J. Criswell Denver

J. D. Cutter

application for an unorthodox location as proposed above.

AM18

#### METURN THIS COPY TO NAOCID



W. J. Holcomb District Manager

April 17, 1985

MAY -7 1985

OIL GONSERVATION DIVISION
SANTA FE


Amoco Production Company

Petroleum Center Building 501 Airport Drive Farmington, New Mexico 87401 505-325-8841

Mr. Gilbert Quintana New Mexico Oil Conservation Division P. O. Box 2088 Santa Fe, NM 87501

File: DDL-400-400.1

Application for Unorthodox Location State Gas Com "CB" No. 1 Blanco Pictured Cliffs San Juan County, New Mexico



Amoco Production Company hereby requests approval of an unorthodox well location for the State Gas Com "CB" No. 1. The proposed location is 680' FSL x 1770' FEL of Section 32, T29N, R9W, San Juan County, New Mexico.

This well was restaked in the unorthodox location indicated above to avoid steep cliffs on the west and north.

A copy of this application is being sent by certified mail to the offset lease holders, Tenneco, Lear Petroleum Exploration, El Paso Natural Gas, Elko Development, Southland Royalty, and Gonoco with the request that they furnish you a waiver of objection and return one copy of the same to me.

Sincerely,

Original Signed W. J. Holcomb by BDS

LJM/ct

Attachments

cc: Mr. Ernie Bush New Mexico Oil Conservation Division 1000 Rio Brazos Road Aztec, NM 87410 cc: R. J. Criswell Denver

> J. D. Cutter Denver

Amoco's application for an unorthodox location as proposed above.

лм19

ί.