Release 9-23-15				
Leculery on Destruit				
MERIDIAN OIL				

SFP 03 1985 CHL CONCERNATION ETVISION SANTA FE

August 29, 1985

By DRC

NSL-2166 RUE-104 F(I) 160 Acres Deduided SEIH, Section 17.

Mr. Richard Stamets New Mexico Oil Conservation Division Post Office Box 2088 Santa Fe, New Mexico 87501

4

Dear Mr. Stamets:

This is a revised request for administrative approval for an unorthodox gas well location in the Aztec Pictured Cliffs Pool.

It is intended to locate the El Paso Natural Gas Company's Bloomfield #3 at 680' from the South line and 2200' from the East line of Section 17, T-29-N, R-11-W, San Juan County, New Mexico.

The Bureau of Land Management requested this well be placed at this location in order not to interfere with their surface gravel mining leases. An orthodox location would require strip mining 8' to 10' of gravel off the location prior to spudding the well.

A copy of this application is being submitted to all offset operators by certified mail with a request that they furnish your Santa Fe office with a Waiver of Objection, and return one copy to this office.

Plats showing the proposed well location and the terrain in Section 17, along with an ownership plat, are attached.

WAIVER

Sincerely yours,

G! W. Brink Project Drilling Engineer

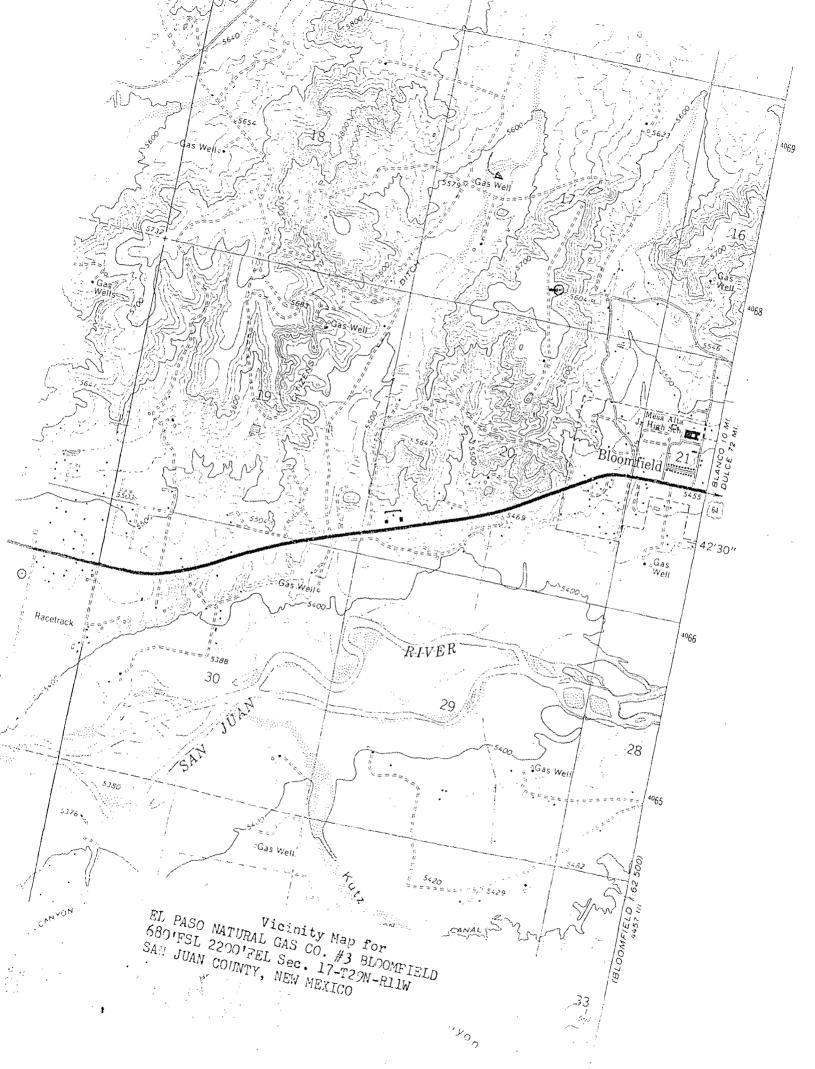
OKW7 83684

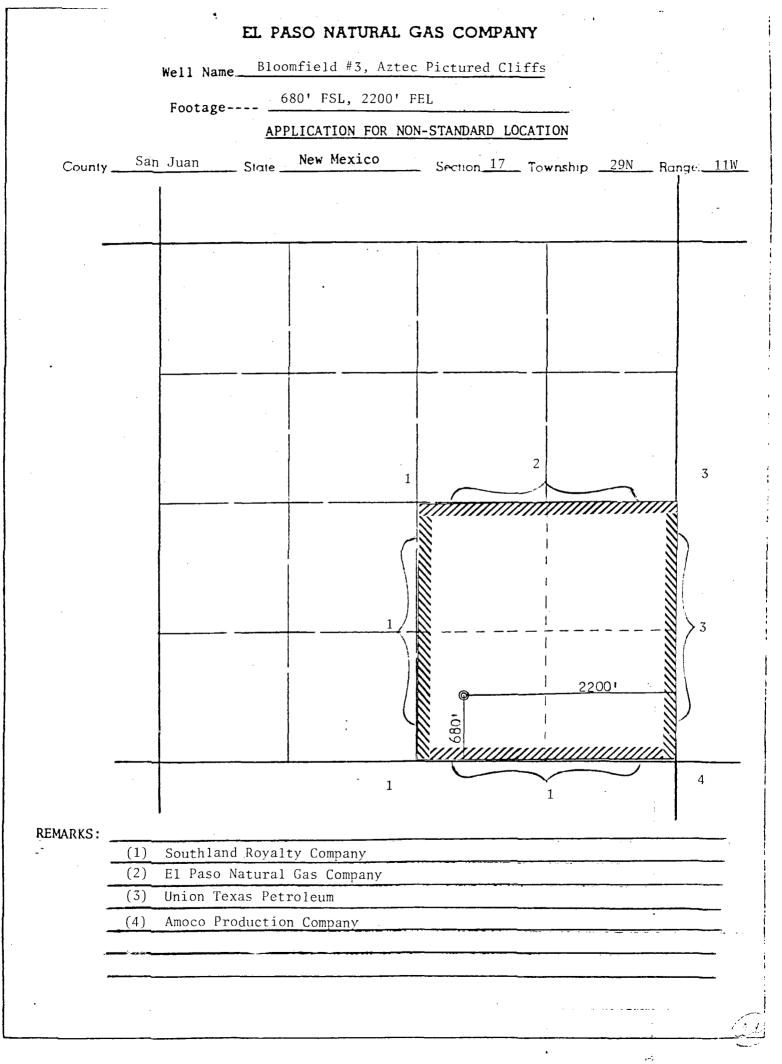
encl.

hereby waives objection to El Paso Natural Gas Company's application for an unorthodox location for their Bloomfield #3 as proposed above. By: Date:

cc: Southland Royalty Union Texas Petroleum Elvis Roberts Southern Union Exploration

Meridian Oil Inc., 3535 East 30th St., P.O. Box 4289, Farmington, New Mexico 87499, Telephone 505-325-2841






NEW MEXICO OIL CONSERVATION COMMISSION WELL LOCATION AND ACREAGE DEDICATION PLAT

.

Form C-102 Supersedes C-128 Effective 1-1-65

Y	All	l distances must be	from the outer boundarie	s of the Section.		
Operator			Lease		. Well N	lo.
EL PASO NATUR	AL GAS COMPANY		BLOOMFIELD	(NM 019405)	3	
Unit Letter Sect		ship	Range	County		
0	17	29N	WIL	San Juan		
Actual Footage Location	_ <u></u>				······	
1 (00	t from the South	line and	2200	feet from the Eas	t line	·
Ground Level Elev:	Producing Formation	line and	P001	rear nom the Dub	Dedicated Act	eage:
5706	Pictured	Cliffe	Aztec	· • .	160	Acres
2. If more than o interest and ro	ne lease is dedic yalty).	ated to the we	vell by colored penc ll, outline each and	identify the owners	hip thereof (both	as to working
dated by comm	unitization, unitiza No If answer	ition, force-pool	of consolidation			
this form if nec No allowable wi forced-pooling, c	essary.) ill be assigned to t or otherwise) or unt	he well until al	riptions which have l interests have bee d unit, eliminating s ed 8-2-85	n consolidated (by	communitizatio	n, unitization,
	·				CERTIFICA	TION
			1			
			1	l he	reby certify that the	information con-
I			-	tain	ed herein Is true an	d complete to the
1			i t	best	of my knowledge a	ad belief.
1			. ł		1 . C.	
1			I		eggin X	Joah
}			1	Nome		
		-		- — — —   Dri	lling Cler	k
1			I	Positio		
1			1	E1	Paso Natur	al Gas Co
			1	Comp	ny	
			ſ		init 29	1985
1	~			Date	11	••••••••••••••••••••••••••••••••••••••
	Sec.		1		U .	
I			1			······································
1	·	VIIIII				
			1	N I ha	reby certify that t	he well location
		8	1	N	n on this plat was p	
		17	. 1	N	s of actual surveys	
[		$\otimes$	1	NI	r my supervision, a	•
- 1		$\otimes$	I		ue and correct to	
		$\otimes$				me pest of my
		$\otimes$	1	N Know	ledge and bellef.	
		- 🕅	• · · · · · · · · ·_			
1				8		· · · · · · · · · · · · · · · · · · ·
1		N.		Date St	irveyed	
1			22001	, 🕅 🗌 Aug	ust 1, 1985	
1		N @	2200		red Professional Er	iginees
				amd	and Surveyor	្រាំ
Ĭ		6801	i	N Z	a CEta	de K
. T		N. 9		Fre	d. 3. Kerr Jr	
<u> </u>					ate No.4	·
	Scale: 1"	=1000'		. 395	0	



September 5, 1985

Mr. Richard Stamets New Mexico Oil Conservation Division Post Office Box 2088 Santa Fe. New Mexico 87501

Dear Mr. Stamets:

MERIDIAN OIL

This is a revised request for administrative approval for an unorthodox gas well location in the Aztec Pictured Cliffs Pool.

It is intended to locate the El Paso Natural Gas Company's Bloomfield #3 at 680' from the South line and 2200' from the East line of Section 17, T-29-N, R-11-W, San Juan County, New Mexico.

The Bureau of Land Management requested this well be placed at this location in order not to interfere with their surface gravel mining leases. An orthodox location would require strip mining 8' to 10<sup>1</sup> of gravel off the location prior to spudding the well.

A copy of this application is being submitted to all offset operators by certified mail with a request that they furnish your Santa Fe office with a Waiver of Objection, and return one copy to this office.

Plats showing the proposed well location and the terrain in Section 17, along with an ownership plat, are attached.

Sincerely yours,

W. Brink Project Drilling Engineer

encl.

## WAIVER

hereby waives objection to El Paso Natural Gas Company's application for an unorthodox location for their Bloomfield #3 as proposed above. By:

Date:

Southland Royalty cc: Union Texas Petroleum Amoco Production Co

MERIDIAN OIL

CH CONSERVATION DIVISION SANTA PA

August 29, 1985

المعادي والمتعاجي والا

Mr. Richard Stamets New Mexico Oil Conservation Division Post Office Box 2088 Santa Fe, New Mexico 87501

Dear Mr. Stamets:

This is a revised request for administrative approval for an unorthodox gas well location in the Aztec Pictured Cliffs Pool.

It is intended to locate the El Paso Natural Gas Company's Bloomfield #3 at 680' from the South line and 2200' from the East line of Section 17, T-29-N, R-11-W, San Juan County, New Mexico.

The Bureau of Land Management requested this well be placed at this location in order not to interfere with their surface gravel mining leases. An orthodox location would require strip mining 8' to 10' of gravel off the location prior to spudding the well.

A copy of this application is being submitted to all offset operators by certified mail with a request that they furnish your Santa Fe office with a Waiver of Objection, and return one copy to this office.

Plats showing the proposed well location and the terrain in Section 17, along with an ownership plat, are attached.

Sincerely yours,

G. W. Brink Project Drilling Engineer

encl.

WAIVER

<u>Ann PEXAS PETROLEUM</u> hereby waives objection to El Paso Natural Gas Company's application for an unorthodox location for their Bloomfield #3 as proposed above. By: <u>UK</u><u>Vopu</u> Date: <u>9/12/81</u>

cc: Southland Royalty Union Texas Petroleum Elvis Roberts Southern Union Exploration

ŧ

ţ

MERIDIAN OIL

SEP 13 18 **OIL CONSERVATION DIVISION** 

September 5, 1985

SANTA FE

Mr. Richard Stamets New Mexico Oil Conservation Division Post Office Box 2088 Santa Fe, New Mexico 87501

Dear Mr. Stamets:

This is a revised request for administrative approval for an unorthodox gas well location in the Aztec Pictured Cliffs Pool.

It is intended to locate the El Paso Natural Gas Company's Bloomfield #3 at 680' from the South line and 2200' from the East line of Section 17, T-29-N, R-11-W, San Juan County, New Mexico.

The Bureau of Land Management requested this well be placed at this location in order not to interfere with their surface gravel mining leases. An orthodox location would require strip mining 8' to 10' of gravel off the location prior to spudding the well.

A copy of this application is being submitted to all offset operators by certified mail with a request that they furnish your Santa Fe office with a Waiver of Objection, and return one copy to this office.

Plats showing the proposed well location and the terrain in Section 17, along with an ownership plat, are attached.

Sincerely yours,

W. Brink

Project Drilling Engineer

encl.

WAIVER

Jour Koyelly hereby waives objection to El Paso Natural Gas Company's application for an unorthodox location for their Bloomfield #3 as proposed above. Bv:

Date: 9-10-85

Southland Royalty cc: Union Texas Petroleum Amoco Production Co





September 5, 1985

SEP 24 1985

OIL CONSERVATION DIVISION

SANTA FE

Mr. Richard Stamets New Mexico Oil Conservation Division Post Office Box 2088 Santa Fe, New Mexico 87501

Dear Mr. Stamets:

This is a revised request for administrative approval for an unorthodox gas well location in the Aztec Pictured Cliffs Pool.

It is intended to locate the El Paso Natural Gas Company's Bloomfield #3 at 680' from the South line and 2200' from the East line of Section 17, T-29-N, R-11-W, San Juan County, New Mexico.

The Bureau of Land Management requested this well be placed at this location in order not to interfere with their surface gravel mining leases. An orthodox location would require strip mining 8' to 10' of gravel off the location prior to spudding the well.

A copy of this application is being submitted to all offset operators by certified mail with a request that they furnish your Santa Fe office with a Waiver of Objection, and return one copy to this office.

Plats showing the proposed well location and the terrain in Section 17, along with an ownership plat, are attached.

Sincerely yours,

G. W. Brink

Project Drilling Engineer

encl.

WAIVER

<u>Amoco Poop</u>. hereby waives objection to El Paso Natural Gas Company's application for an unorthodox location for their Bloomfield #3 as proposed above. By: <u>Mayes For R. Criswen</u> Date: <u>9/19/85</u> cc: Southland Royalty

Union Texas Petroleum Amoco Production Co

TT. BIAN	STATE OF NEW MEX	ICO	,
	ENERGY AND MINERALS	DEPARTMENT	· · ·
	DIL CONSERVATION DI	VISION	
U. 3. 2. CO.	AZIEC DISTRICT OFFIC	E	
		$\gamma^{v}$	1000 RID BRAZOS ROAD
	OIL CONSERVATION DIVISION BOX 2088		
	SANTA FE, NEW MEXICO 87501		
-	DATE 10-1-85		
•	RE: Proposed MC	Contraction and a second	•
	Proposed DHC Proposed NSL ×		
	Proposed SWD		
	Proposed WFX Proposed PMX		
-			х.
	Gentlemen:		
	I have examined the application dated	9-6-85	
			17 25412565
	for the <u>F/Paso Matural</u> Gos Co. A Operator Lease	and Well No.	1 <u>7-29N-11</u> W Jnit, S-T-R
	and my recommendations are as follows:		
	H- Affrance		
-	· · ·	· · · · · · · · · · · · · · · · · · ·	
		· .	
	Yours truly,		
	2150		·
:	Com feel		
	·		
	:	·	