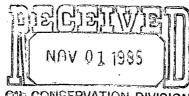
Release Immediately No afficts





CAL CONSERVATION DIVISION

Amoco Production Company

Petroleum Center Building 501 Airport Drive Farmington, New Mexico 87401 505-325-8841

5 5 5

R. J. Broussard District Manager

October 30, 1985 ~

Mr. Gilbert Quintana New Mexico Oil Conservation Division P. O. Box 2088 Santa Fe, NM 87501

NSL - 2182 RULE - 104 F (Z) Ojeto Collep Dakota Bol 40 Acres dedication ŝ SEIN SEIN Section 26.

File: DDL-1251-400.1

Application for Unorthodox Location Jicarilla Apache Tribal A-118 No. 17 Ojito Gallup-Dakota Field Rio Arriba County, New Mexico

Amoco Production Company hereby requests approval of an unorthodox well location for the Jicarilla Apache Tribal A-118 No. 17. The proposed location is 765' FSL x 1120' FEL of Section 26, T26N, R3W, Rio Arriba County, New Mexico.

This well was staked in the unorthodox location indicated above in order to avoid an archeaological site to the west of the proposed location.

There are no offset lease holders to this lease.

Sincerely,

Browsarders

LJM/ct

Attachments

cc: Mr. Ernie Busch New Mexico Oil Conservation Division 1000 Rio Brazos Road Aztec, NM 87410

- R. J. Criswell Denver
- J. D. Cutter Denver

PE6

		• * .		÷
STA	TE CF	NEW	MEXICO	1. 1.A

OIL CONSERVATION DIVISION P. O. BOX 2058

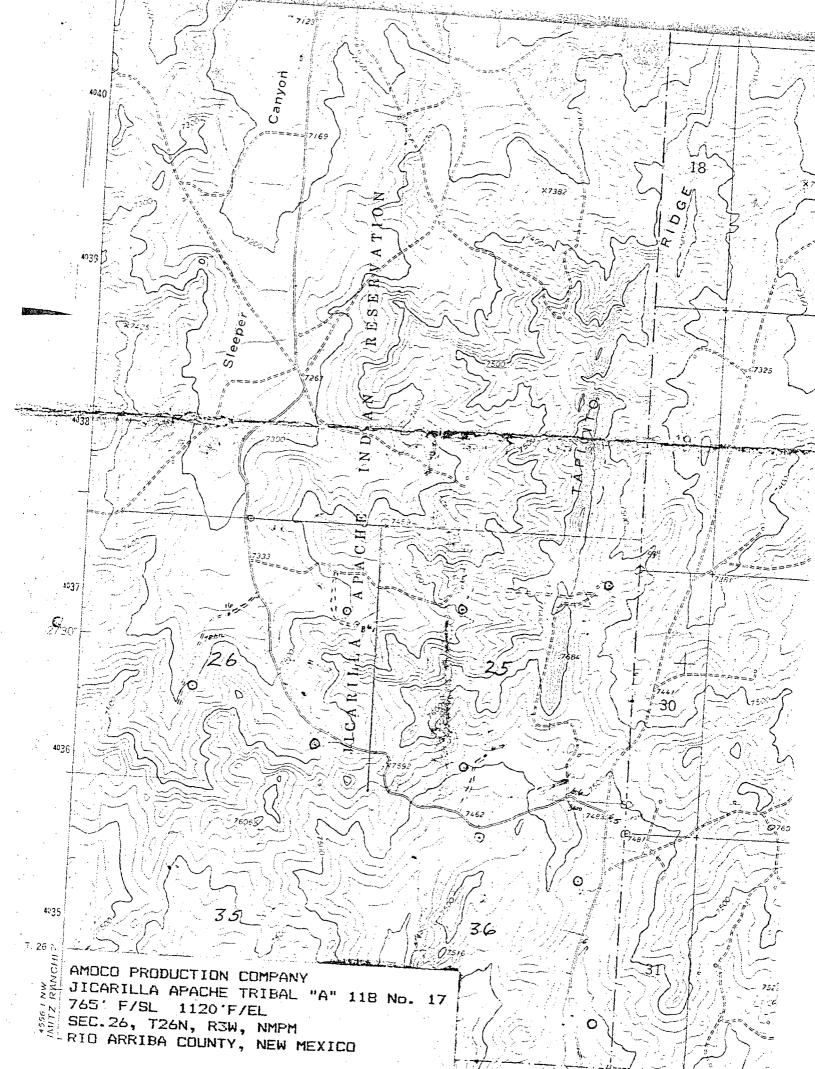
	F NEW MEXICO NEFALS DEPARTMEN		SERVATION DI P. O. BOX 2058 FE, NEW MEXICO S			form C-102 Revised 10-1-78
	t		from the outer boundaries a		، ۲۰۰۰ ۳ ۰۰ میں ۱۹۹۵ - ۲۰۰۶ میں اور ۱۹۹۵ - ۲۰۰۰ میں	
AMOCO	PRODUCTION CO	OMPANY	JICARILLA APA	CHE TRIBA	L "A" 118	Well No. 17
Unit Latter	Section 26	Z6 NORTH	a WEST	County	RIO ARRIBA	
Actual Footogo Loc 765	lest from the	SOUTH line and	والمشارك والمتحدث والمترجبين الشتوجبين المحتين والمحادث والمحتين المتحجب	at from the	EAST	
Ground Level Elev. 7479	Producing For Gallup	n-Dakota	Pool Ojito Gallup	-Dakota	Dedic	40 Across
 2. If more the interest and 3. If more the 	nan one lease is nd royalty). an one lease of d	ted to the subject we dedicated to the wel ifferent ownership is mitization, force-pooli	l, outline each and id dedicated to the well,	entify the o	wnership thereol	(both as to working
this form i No allowal	is "no;" list the f necessary.) ble will be assigned	nswer is "yes," type o owners and tract desc ed to the well until all or until a non-standard	riptions which have a interests have been	consolidate	d (by communiti	zation, unitization,
1 / A					I hereby certify s tained herein is bast of my knowl Name	TFICATION hot the Information com- true and complete to the rege and belief. Shaw
		26			Position Adm. S Company Amoco Date	upervisor Production Co. ber 8, 1985
			00' 5000	20'	under En supering is monthe com know is off and so Parts Care Surveyed	(D. VA Apple location 10.106 from field 10.106 from a st 10.106
			-1 lavel No Sti	- (Registered Protossi and/or LAnd Survefi Gary D.	onal Engin eer Di

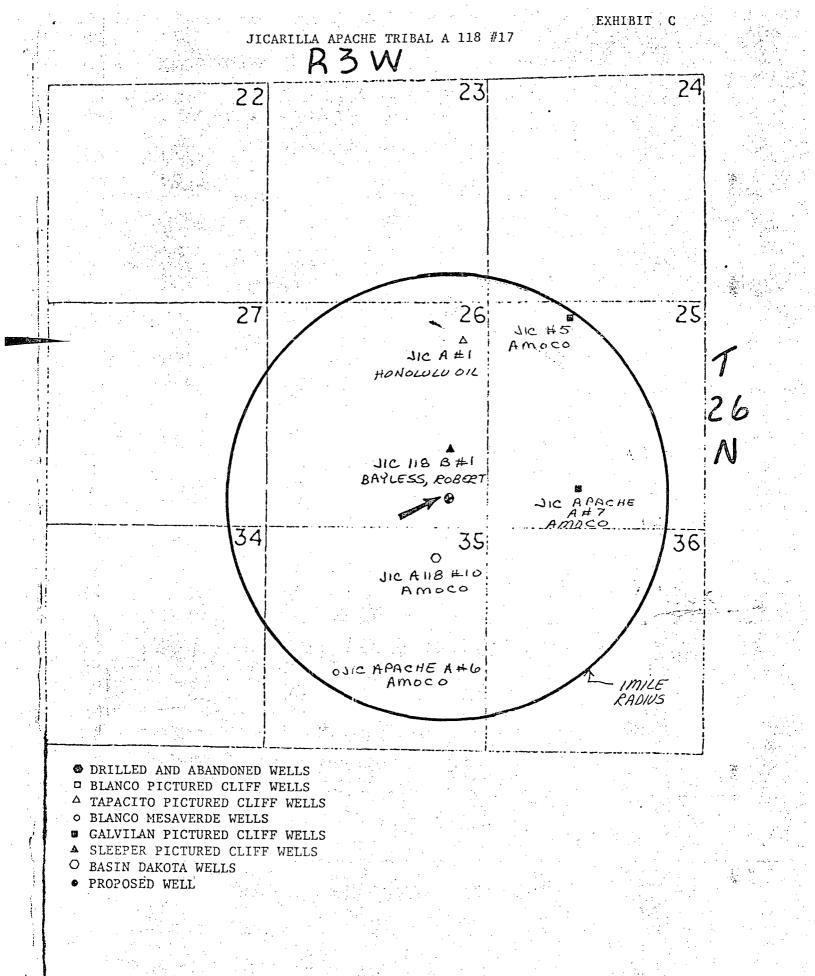
220 660 40 1920 1650 1980 2310 2940 2000 1200 1000

500

0

7016





E. BTAT	STATE OF NEW MEXICO	
	ENERGY AND MINERALS DEPARTMENT	•
	OIL CONSERVATION DIVISION AZTEC DISTRICT OFFICE	
	1000 8/2	BRAZOS RDAD
	AZIEC, NE	W MEXICO 87410
	OIL CONSERVATION DIVISION BOX 2088	•
· .	SANTA FE, NEW MEXICO 87501	•
•	DATE 11-8-85 DEGENVENIN NSC-2	-187-
•	RE: Proposed MC	
		·
	Proposed SWD ONSERVITION DIVISION Proposed WFX	19*
,	Proposed PMX	
	Gentlemen:	
	I have examined the application dated 10-31-85	
		10.21
	for the Auoco Jic Apache Toilo A118#17 P-26-2 Operator Lease and Well No. Unit;	5-T-R
	and my recommendations are as follows:	
	Mpproue	
·		
	Yours truly,	
	The Bench	
		_
		·

•

:

,