

C-117

YEAR(S):

2004 - 2000

District I 1625 N, French Dr., Hobbs, NM 88240 District II 1301 W, Grand Avenue, Artesia, NM 88210 District III 1000 Rio Brazos Road, Aztec, NM 87410 District IV

1220 S. St. Francis Dr., Santa Fe, NM 87505

State of New Mexico Energy Minerals and Natural Resources

Oil Conservation Division 1220 South St. Francis Dr. Santa Fe, NM 87505 , Shop

Form C-117 A Revised June 10, 2003

Submit 5 Copies to Appropriate District Office

PERMIT NO. 4-27085

TANK CLEANING, SEDIMENT OIL REMOVAL, TRANSPORTATION OF MISCELLANEOUS HYDROCARBONS AND DISPOSAL PERMIT

Lease or Facility Name East Hobbs Junction ConocoPhillips Remediation Site Location Sec8, T19S, R38E U.L Sec Twp Rge. OPERATION TO BE PERFORMED: ☐ Tank Cleaning ☐ Sediment Oil Removal ☑ Transportation of Miscellaneous Hydrocarbons Operator or Owner Representative authorizing work ☐ Greg W. Pope Date Work to be Performed ☐ April 19, 2004 TANK CLEANING DATA ☐ Tank Number ☐ Volume ☐ Volume ☐ ConocoPhillips Remediation Site ☐ Location ☐ Sec8, T19S, R38E U.L Sec Twp Rge.
OPERATION TO BE PERFORMED: Tank Cleaning Sediment Oil Removal Transportation of Miscellaneous Hydrocarbons Operator or Owner Representative authorizing work Greg W. Pope Date Work to be Performed April 19, 2004
☐ Tank Cleaning ☐ Sediment Oil Removal ☒ Transportation of Miscellaneous Hydrocarbons Operator or Owner Representative authorizing work Greg W. Pope Date Work to be Performed April 19, 2004
Date Work to be Performed April 19, 2004
Date Work to be Performed April 19, 2004 TANK CLEANING DATA Tank Number Volume
13174 (733) 11173 1774 177
Tank Type Volume Below Load Line SEDIMENT OIL OR MISCELLANEOUS HYDROCARBON DATA
Sediment Oil from: Pit Cellar Other
MISCELLANEOUS OIL
Tank Bottoms From: Pipeline Station Crude Terminal Refinery Other*
Catchings From: Gasoline Plant Gathering Lines Salt Water Disposal System Other*
Pipeline Break Oil or Spill
*Other (Explain) Remediation System Groundwater and Crude Oil Recovery Tank
VOLUME AND DESTINATION: Estimated Volume 85 Bbls. Field test volume of good oil Bbls. (Not required prior to Division approval)
Destination (Name and Location of treating plant or other facility) Sundance Services, Eunice, NM
DESTRUCTION OF SEDIMENT OIL BY: Burning Pit Disposal Use on Roads or firewalls Other
(Explain)
Location of Destruction
Justification of Destruction
CERTIFICATION: (APPLICATION MAY BE MADE BY EITHER OF THE FOLLOWING) I hereby certify that the information above is true and complete to the best of my knowledge and belief.
Owner ConocoPhillips, Inc. Transporter Key Energy Services
By Greg W. Pope (Maxim Technologies, Inc.) Address 418 S. Grimes, Hobbs, NM 88240
Title Project Manager De Signature
E-mail Address gn pone57/avant.com E-mail Address
Date April 13, 2004 Title Date
OIL CONSERVATION DIVISION
Approved By Smla Williams Title Dignet. (moligst Date 4-15-04
DISTRIBUTION BY OCD
A COPY OF THIS FORM MUST BE ON LOCATION DURING TANK CLEANING, REMOVAL OF SEDIMENT OIL OR MISCELLANEOUS HYDROCARBONS, AND MUST BE PRESENTED WITH TANK BOTTOMS, SEDIMENT OIL OR MISCELLANEOUS HYDROCARBONS, AND MUST BE PRESENTED WITH TANK BOTTOMS, SEDIMENT OIL OR MISCELLANEOUS HYDROCARBONS, AND MUST BE PRESENTED WITH TANK BOTTOMS, SEDIMENT OIL OR MISCELLANEOUS HYDROCARBONS, AND MUST BE PRESENTED WITH TANK BOTTOMS, SEDIMENT OIL OR MISCELLANEOUS HYDROCARBONS, AND MUST BE PRESENTED WITH TANK BOTTOMS, SEDIMENT OIL OR MISCELLANEOUS HYDROCARBONS, AND MUST BE PRESENTED WITH TANK BOTTOMS, SEDIMENT OIL OR MISCELLANEOUS HYDROCARBONS, AND MUST BE PRESENTED WITH TANK BOTTOMS, SEDIMENT OIL OR MISCELLANEOUS HYDROCARBONS, AND MUST BE PRESENTED WITH TANK BOTTOMS, SEDIMENT OIL OR MISCELLANEOUS HYDROCARBONS, AND MUST BE PRESENTED WITH TANK BOTTOMS, SEDIMENT OIL OR MISCELLANEOUS HYDROCARBONS, AND MUST BE PRESENTED WITH TANK BOTTOMS, SEDIMENT OIL OR MISCELLANEOUS HYDROCARBONS, AND MUST BE PRESENTED WITH TANK BOTTOMS, SEDIMENT OIL OR MISCELLANEOUS HYDROCARBONS, AND MUST BE PRESENTED WITH TANK BOTTOMS, SEDIMENT OIL OR MISCELLANEOUS HYDROCARBONS, SEDIMENT OIL OR MISCELLANEOUS HYDROCARBONS, AND MUST BE PRESENTED WITH TANK BOTTOMS, SEDIMENT OIL OR MISCELLANEOUS HYDROCARBONS, AND MUST BE PRESENTED WITH TANK BOTTOMS.
MISCELLANEOUS HYDROCARBONS AT THE TREATING PLANT TO WHICH IT IS DELIVERED.
Transporter (2)

1000 Rio Brazos Rd, Azzec, NM 87410

DISTRICT II

DISTRICT III

State of New Mexico Energy, Minerals and Natural Resources Department

Form C-117 A Revised 4-1-9

Operator

OIL CONSERVATION DIVISION

2040 Pacheco St.

Santa Fe,

NM 87505

PERMIT NO. # 27074

TANK CLEANING, SEDIMENT OIL REMOVAL, TRANSPORTATION OF MISCELLANEOUS HYDROCARBONS AND DISPOSAL PERMIT CAPATAZ OPERATING Address P.O. Box 10549 MIDLAND, TX 797C Bull DURHAM #1 Location P, See 14-205-38E Lease or Facility Name___ OPERATION TO BE PERFORMED: Tank Cleaning Sediment Oil Removal Transportation of Miscellaneous Hydrocarbons Operator or Owner Representative authorizing work Glenn Tuence SE Date Work to be Performed_4 300 TANK CLEANING DATA Tank Number 5483 Volume Tank Type_ STEEL Volume Below Load Line 20 SEDIMENT OIL OR MISCELLANEOUS HYDROCARBON DATA Pit Cellar Other Sediment Oil from: MISCELLANEOUS OIL Pipeline Station Crude Terminal Refinery Tank Bonoms From: Other* Catchings From: Gasoline Plant Gathering Lines Salt Water Disposal System Other* Pipeline Break Oil or Spill *Other (Explain)_ Estimated Volume 60 Bbls. Field test volume of good oil **VOLUME AND DESTINATION:** (Not required prior to Division approval) Destination (Name and Location of treating plant or other facility) SUNDANCE NM ON HWY 18 **DESTRUCTION OF SEDIMENT OIL BY:** Pit Disposal Use on Roads or firewalls Burning (Explain)_ Location of Destruction Justification of Destruction_ **CERTIFICATION:** (APPLICATION MAY BE MADE BY EITHER OF THE FOLLOWING) I hereby certify that the infomation above is true and complete to the best of my knowledge and belief. Owner By__ Date OIL CONSERVATION DIVISION DISTRIBUTION BY O Santa Fo A COPY OF THIS FORM MUST BE ON LOCATION DURING TANK CLEANING, REMOVAL OF SEDIMENT OIL OR MISCELLANEOUS HYDROCARBONS, AND MUST BE PRESENTED WITH TANK BOTTOMS, SEDIMENT OIL File

OR MISCELLANEOUS HYDROCARBONS AT THE TREATING PLANT TO WHICH IT IS DELIVERED.

1000 Rio Brazos Rd, Aziec, NM 87410

DISTRICT III

State of New Mexico Energy, Minerals and Natural Resources Department

Form C-117 A Revised 4-1-9

Орегалог

OIL CONSERVATION DIVISION

2040 Pacheco St.

Santa Fe,

NM 87505

PERMIT NO. #- 27074

Operator or Owner	CAPATAZ	OPERATING	*	Address P. C	0. Box 10	0549	MIDLAN	O.TX 79%
Lease or Facility Nam		LRHAM #		1	ocation P	Sec	14-205-	38E
·	O BE PERFORMI				,		U.L Sec Tw	pRge.
OI LICATION TO	Tank Cles		Oil Removal	Transportation of M	√lisœllæneous i	Hydrocarbo	ons	
	Operator or Owner Re	presentative authorizing	gwork Glen	'N TURNER	SR		·	
		med 4-13-						
	TANK CLEANIN	G DATA Tank Num	ber <u>5483</u>	· 	Volume	300	<u> </u>	
			STEEL	RBON DATA	Volume Be	ow Load I	inc 20	
·	Sediment Oil from:	Piı 📗	Cellar Other	r				
	MISCELLANEO Tank Bottoms From:		ıztion 🔲 Cnıde Ten	ninaì 🗌 Refir	nery 🗌	Other*		
	Catchings From:	Gasoline Plant	Gathering Lines] Salt Water Disp	oosal System		Other*	
	Pipeline Break Oil o	r Spill 🔲	•					
	*Other (Explain)							
DESTRUCTIO		and Location of treating Wy 18 TOIL BY:	plant or other facility Burning	SUNDA Pil Dis		EWICE	oads or firewalls	OF GUUI
	Location of Desirate	ion						
	Justification of Dest		·					
	ION: (APPLICATI	ON MAY BE MADE I			belief.		_	
	Owner	· · · · · · · · · · · · · · · · · · ·		Transp	poner MA	elaskey	1.DILFIEL	n S Exvic
	Ву		······································	Addre	25 P.O.	Box:	580 HOB	85, NH 88.
	Title			Signat	pure [] []	ux 1	Kluis	<u> </u>
	Date			Tide_	SA	les_	Da	ate 4~13-
OIL CONSER	Sheron	ION Pricha	Title				Date 4/k	3/04
MISCELLANEOU	IS HYDROCARBONS	I LOCATION DURING , AND MUST BE PRE ONS AT THE TREATI	SENTED WITH TAN	K BOTTOMS, SEI	DIMENT OIL	LOR	DIST	Santa Fe File

DISTRICTI

State of New Mexico Energy, Minerals and Natural Resources Department

Form C-117 A Revised 4-1-9

Santa Fe

Operator

File

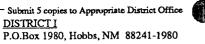
OIL CONSERVATION DIVISION

2040 Pacheco St.

DISTRICT III NM 87505 Santa Fe. 1000 Rio Brazos Rd, Aziec, NM 87410 TANK CLEANING, SEDIMENT OIL REMOVAL, TRANSPORTATION OF MISCELLANEOUS HYDROCARBONS AND DISPOSAL PERMIT Operator or Owner GIRUY PETROLEUM MANAGEMENT Address P.O. Box 1237 EUNICE, NM 8823/ Lease or Facility Name STATE OPERATION TO BE PERFORMED: Transportation of Miscellaneous Hydrocarbons Tank Cleaning Sediment Oil Removal Operator or Owner Representative authorizing work DAVIO HAVES Date Work to be Performed 26 MARCH 2004 TANK CLEANING DATA Tank Number N 500 Bb/s Volume Below Load Line_ 33 /36/ Tank Type STEEL WEUDED SEDIMENT OIL OR MISCELLANEOUS HYDROCARBON DATA Pit Cellar Other Sediment Oil from: MISCELL'ANEOUS OIL Pipeline Station Crude Terminal Refinery Other* Tank Bonoms From: Catchings From: Gasoline Plant Gathering Lines Salt Water Disposal System Other* Pipeline Break Oil or Spill *Other (Explain)_ Estimated Volume 260 Bbls. **VOLUME AND DESTINATION:** Field test volume of good oil (Not required prior to Division approval) Destination (Name and Location of treating plant or other facility) SUNDANCE N.E. OF EUNICE, NM ON HWY 18 DESTRUCTION OF SEDIMENT OIL BY: Burning Pit Disposal Use on Roads or firewalls (Explain)_ Location of Destruction Justification of Destruction CERTIFICATION: (APPLICATION MAY BE MADE BY EITHER OF THE FOLLOWING) I hereby certify that the infomation above is true and complete to the best of my knowledge and belief. Transporter MACLASKEY DILFIELD SERVICES Owner Ву____ Date OIL CONSERVATION DIVISION

A COPY OF THIS FORM MUST BE ON LOCATION DURING TANK CLEANING, REMOVAL OF SEDIMENT OIL OR MISCELLANEOUS HYDROCARBONS, AND MUST BE PRESENTED WITH TANK BOTTOMS, SEDIMENT OIL

OR MISCELLANEOUS HYDROCARBONS AT THE TREATING PLANT TO WHICH IT IS DELIVERED.



State of New Mexico Energy, Minerals and Natural Resources Department

Form C-117 A Revised 4-1-91

Operator Transporter (2)

DISTRICT II

P.O. Drawer DD, Artesia, NM 88211-0719

DISTRICT III

OIL CONSERVATION DIVISION

P.O. Box 2088

4-27/11

1000 Rio Brazos Rd, Aziec, NM 87410

DISTRICT II

DISTRICT III

State of New Mexico Energy, Minerals and Natural Resources Department

Form C-117 A Revised 4-1-9

OIL CONSERVATION DIVISION

2040 Pacheco St.

Santa Fe,

NM 87505

PERMIT NO. H -27005

Operator or Owner_	CARUY PETEOLEUM MANAGEMENT Addre	P.D. Box 1237 Funice, NM 882
•	me Byers # 1	Location 3 EC 3 T 175 \$37E
Lease of Facility Na	THE SUCK S	U.L Sec Twp Rge.
OPERATION 1	FO BE PERFORMED:	on of Miscellaneous Hydrocarbons
	Operator or Owner Representative authorizing work DAUIN HA	·
	Date Work to be Performed 25 MARCH, 2004	7
	TANK CLEANING DATA Tank Number D/A	Volume 500 BBL
	Tank Type_WELDED SEDIMENT OIL OR MISCELLANEOUS HYDROCARBON DA'	Volume Below Load Line
	Sediment Oil from: Pit Cellar Other	
	MISCELL'ANEOUS OIL Tank Bottoms From: Pipeline Station Crude Terminal	Refinery
	Catchings From: Gasoline Plant Gathering Lines Salt Water	er Disposal System 🔲 Other*
	Pipeline Break Oil or Spill	
	*Other (Explain)	
	Destination (Name and Location of treating plant or other facility) SUND. Smiles N. E. OF EUNICE, D. M.	WILE PARASO SING
DESTRUCTI	ON OF SEDIMENT OIL BY: Burning	Pit Disposal Use on Roads or firewalls O
DESTRUCTION	ON OF SEDIMENT OIL BY: Burning (Explain)	Pit Disposal Use on Roads or firewalls O
DESTRUCTION		Pit Disposal Use on Roads or firewalls O
DESTRUCTION	(Explain)	Pit Disposal Use on Roads or firewalls O
<u>CERTIFICA</u>	(Explain)	G)
<u>CERTIFICA</u>	(Explain) Location of Destruction Justification of Destruction TION: (APPLICATION MAY BE MADE BY EITHER OF THE FOLLOWING toy certify that the infomation above is true and complete to the best of my knowledge	G) ge and belief. Transporter MACASNEY ON FIELD SERVICE
<u>CERTIFICA</u>	(Explain) Location of Destruction Justification of Destruction TION: (APPLICATION MAY BE MADE BY EITHER OF THE FOLLOWING toy certify that the infomation above is true and complete to the best of my knowledge Owner	G) ge and belief.
<u>CERTIFICA</u>	(Explain) Location of Destruction Justification of Destruction TION: (APPLICATION MAY BE MADE BY EITHER OF THE FOLLOWING toy certify that the information above is true and complete to the best of my knowledge Owner By	G) ge and belief. Transporter MACASNEY ON FIELD SERVICE
<u>CERTIFICA</u>	(Explain) Location of Destruction Justification of Destruction TION: (APPLICATION MAY BE MADE BY EITHER OF THE FOLLOWING toy certify that the information above is true and complete to the best of my knowledge Owner By	G) ge and belief. Transporter Maclashey On FIELD SERVICE Address P.O. Box 580 Horas, WM 88.
CERTIFICATI hereb	(Explain) Location of Destruction Justification of Destruction TION: (APPLICATION MAY BE MADE BY EITHER OF THE FOLLOWING by certify that the infomation above is true and complete to the best of my knowledge Owner By Title	G) ge and belief. Transporter Maclas NEY OIL FIELD SERVICE Address P.O. Box 580 Horas, NM 88. Signamy Langel Rep. Date 3/85/2 Title Field Rep. Date 3/85/2 Date 3/85/2

DISTRICT II

State of New Mexico Energy, Minerals and Natural Resources Department

Form C-117 A Revised 4-1-9

OIL CONSERVATION DIVISION

2040 Pacheco St.

Santa Fe, NM 87505

PERMIT NO. H-2703

P.O. Drawer DD, Arlesia, NM 88211-0719

<u>DISTRICT III</u>

1000 Rio Brazos Rd, Azzec, NM 87410

	• • • • • • • • • • • • • • • • • • • •								1 224.	<u> </u>		
TANK CLEA	ANING, SE	DIMENT OIL	REMOVAL, T	RANSPOR	TATION OF	MISCELL	ANEOUS H	YDROCA	RBON	S AND DISPO	SAL PER	MIT
Operator or Owner	Geny	Pereo	ain _			Addres	P.O. 1	30x 12	37 0	EUNICE, A	IM 88	<u>23 </u>
Lease or Facility Nam												
Lease or Facility Nam	ac	ALC I	<i>P</i>					1	1	<i>T165, I</i> J.L Sec Tw) Rge.	
OPERATION TO												
		Tank Cleanin	g Sedime	nt Oil Remoy	<u> </u>		n of Misœll: ∫		pocarbo	ıs		
	Operator o	OwnerRepre	sentative authori:	zing work	Davi	<u> </u>	ave:	<u> </u>				
	Date Work	to be Performe	3-3	31-64	/							
			DATA Tank N		I/A		Vol	ume	500	2		
	SEDIM	ENT OIL OF	Tank T		DROCARI			ume Below	Load Li	ne 33		
	Sediment	Oil from:	☐ Pit	Cellar	Other							
		LANEOUS oms From:		e Station	Crude Termi	nal 🗌	Refinery		Other*			
	Catchings	From: G	asoline Plant [Gathering	Lines 🗌	Salt Wate	т Disposal Sy	/stem [Other*		
	Pipeline I	Break Oil or Sp	an 🗆									
	-	_										
	*Other (E	хрині)										
				<u>-</u>				 				
VOLUME AND	D DESTI	NATION:	Estima	ued Volume _	10	Вы	s. Fie	ld test volu	me of go	ood oil		Bbls
	Destination	on (Name and	Location of treat	ting plant or o	ther facility)	PARA	80 Su			FACILITY		
			8 NE	- •		NM.						
					wite, a					<u>i-</u>		
DESTRUCTIO	N OF SI (Explain)		OIL BY:		Burning		rit Disposal		se on Ro	ads or firewalls		O1 ——
	Location	of Destruction										
	Justificat	ion of Desinic	ion									
CERTIFICAT I hereby			MAY BE MAI									
-	•			•		_		Maria	SF0.	Augus A	Seassia	y .
							C _ransporter_	POTACEA	3004	LOBBS, NO	SCHOIL	<u> </u>
	Ву	·				 •	Address_TiC	6		~ · /		41
	Title						Signature	<u> </u>	msI	Sneuro	_	
	Date						Title <u>S</u> e	rles		Da	12 4-2	
OIL CONSER	(VATIO	DIVISIO	<u>y</u> 7							APR (2 20	04

A COPY OF THIS FORM MUST BE ON LOCATION DURING TANK CLEANING, REMOVAL OF SEDIMENT OIL OR MISCELLANEOUS HYDROCARBONS, AND MUST BE PRESENTED WITH TANK BOTTOMS, SEDIMENT OIL OR MISCELLANEOUS HYDROCARBONS AT THE TREATING PLANT TO WHICH IT IS DELIVERED.

any W. Wink

DISTRIBUTION BY OC

FIELD REPRESENTATIVE II/STAFF MANAGER

Santa Fe

File

Operator

1000 Rio Brazos Rd, Aztec, NM 87410

DISTRICT III

State of New Mexico Energy, Minerals and Natural Resources Department

Form C-117 A Revised 4-1-91

Operator
Transporter

OIL CONSERVATION DIVISION

2040 Pacheco St.

Santa Fe, NM 87505

PERMIT NO. +/-270/2

TANK CLEANING, SEDIMENT OIL REMOVAL, TRANSPORTATION OF MISCELLANEOUS HYDROCARBONS AND DISPOSAL PERMIT Operator of Owner GRRUY PETROLEUM MANAGEMENT Address P.O. Box 1237 EUNICE, NM 8823/ Location Unit L Sec 16, 1765 R37E Lease or Facility Name_STATE OPERATION TO BE PERFORMED: ☐ Tank Cleaning ☐ Sediment Oil Removal Transportation of Miscellaneous Hydrocarbons Operator or Owner Representative authorizing work DAVIO HAVES Date Work to be Performed 26 March 2004 TANK CLEANING DATA Tank Number // Volume 500 Bb/s Tank Type STEEL SEDIMENT OIL OR MISCELLANEOUS HYDROCARBON DATA Pit Cellar Other Sediment Oil from: MISCELL'ANEOUS OIL Pipeline Station Crude Terminal Refinery Other* Tank Bouoms From: Catchings From: Gasoline Plant Gathering Lines Salt Water Disposal System Other* Pipeline Break Oil or Spill *Other (Explain) Estimated Volume 260 Bbls. **VOLUME AND DESTINATION:** Field test volume of good oil_ (Not required prior to Division approval) Destination (Name and Location of treating plant or other facility) SUNDANCE N.E. OF EUNICE, NM ON HWY 18 **DESTRUCTION OF SEDIMENT OIL BY:** Burning Pit Disposal Use on Roads or firewalls (Explain)_ Location of Destruction Justification of Destruction **CERTIFICATION:** (APPLICATION MAY BE MADE BY EITHER OF THE FOLLOWING) I hereby certify that the infomation above is true and complete to the best of my knowledge and belief. Transporter MACLOSKUY DILFIELD SERVICE Owner_____ OIL CONSERVATION DIVISION Santa Fe A COPY OF THIS FORM MUST BE ON LOCATION DURING TANK CLEANING, REMOVAL OF SEDIMENT OIL OR MISCELLANEOUS HYDROCARBONS, AND MUST BE PRESENTED WITH TANK BOTTOMS, SEDIMENT OIL File OR MISCELLANEOUS HYDROCARBONS AT THE TREATING PLANT TO WHICH IT IS DELIVERED.

DISTRICT I

P.O.Box 1980, Hobbs, NM 88241-1980

DISTRICT II

P.O. Drawer DD, Artesia, NM 88211-0719

DISTRICT III

State of New Mexico Energy, Minerals and Natural Resources Department

Form C-117 A Revised 4-1-91

Transporter (2)

OIL CONSERVATION DIVISION

P.O. Box 2088

H-AMII

1000 Kio Brazos Ko	Salita Fe, New Mexico 8/304-2088 PERMIT NO. IT O'T O'T
TANK CLEA	NING, SEDIMENT OIL REMOVAL, TRANSPORTATION OF MISCELLANEOUS HYDROCARBONS AND DISPOSAL PERMIT
Operator or Owner	CTRUY PETROLEUM MANAGEMENT Address P.O. Box 1237 EUNICE, NM 88231
Lease or Facility Name	C #1 #1 #1 #27
OPERATION TO	U.L Sec Twp Rge.
0121011101110	Tank Cleaning Sediment Oil Removal Transportation of Miscellaneous Hydrocarbons
	Operator or Owner Representative authorizing work DAVID HAYES
	Date Work to be Performed 26 MARCH, 2004
	TANK CLEANING DATA Tank Number N/A Volume 500 Bb/
	Tank Type SIFEL Welded Volume Below Load Line 33 SEDIMENT OIL OR MISCELLANEOUS HYDROCARBON DATA
	Sediment Oil from: Pit Cellar Other
	MISCELLANEOUS OIL Tank Bottoms From: Pipeline Station Crude Terminal Refinery Other*
	Catchings From: Gasoline Plant Gathering Lines Salt Water Disposal System Other*
	Pipeline Break Oil or Spill
	*Other(Explain)
VOLUME AND	DESTINATION: Estimated VolumeBbls. Field test volume of good oilBbls. (Not required prior to Division approval)
	Destination (Name and Location of treating plant or other facility) SUNDANCE PACILITY 5 MILES
DECEDITORIO	N.E. OF EUDICE, NM ON HWY 18
DESTRUCTION	NOF SEDIMENT OIL BY: Burning Pit Disposal Use on Roads or firewalls Other (Explain)
	Location of Destruction
	Justification of Destruction
	ON: (APPLICATION MAY BE MADE BY EITHER OF THE FOLLOWING) entify that the information above is true and complete to the best of my knowledge and belief.
	Owner Transporter MACIASKEY DIVERED SERVICE
	By Address P.D. Box 580 Hobbs, NM 88241
	TitleSignature Large A
	Date Title Field Kup. Date 3/26/04
OIL CONSERV	ATION DIVISION .
Approved By	nda Welleus Title Meg ma Cenalept Date 3-26-04
·	DISTRIBUTION BY OCD
MISCELLANEOUS I	DRM MUST BE ON LOCATION DURING TANK CLEANING, REMOVAL OF SEDIMENT OIL OR HYDROCARBONS, AND MUST BE PRESENTED WITH TANK BOTTOMS, SEDIMENT OIL File
OR MISCELLANEO	US HYDROCARBONS AT THE TREATING PLANT TO WHICH IT IS DELIVERED.

1000 Rio Brazos Rd, Aziec, NM 87410

DISTRICT II

DISTRICT III

State of New Mexico Energy, Minerals and Natural Resources Department

Form C-117 A Revised 4-1-9

OIL CONSERVATION DIVISION

2040 Pacheco St.

Santa Fe, NA

NM 87505

PERMIT NO. <u>H</u> -27005

TANK CLE	ANING, SEDIMENT OIL REMOVAL, TRANSPORTATION OF MISCELLANEOUS HYDROCARBONS AND DISPOSAL PERMIT
Operator or Owner_	GRUY / ETEOLGUM MANAGEMENT Address P.D. BOX 1237 EUNICE, NM 8823
Lease or Facility Nat	TRUY PETEOLEUM MANAGEMENT Address P.D. BOX 1237 EUNICE, NM 8823 me BYERS # / Location SEC 37175 R37E
OPERATION T	U.L Sec Twp Rge. O BE PERFORMED: Tank Cleaning Sediment Oil Removal Transportation of Miscellaneous Hydrocarbons
	Operator or Owner Representative authorizing work DAUIN HAYES
	Date Work to be Performed 25 MARCH, 2004
	TANK CLEANING DATA Tank Number \mathcal{N}/A Volume 500 BBL
	Tank Type WELDED Volume Below Load Line 33 RBLS SEDIMENT OIL OR MISCELLANEOUS HYDROCARBON DATA
	Sediment Oil from: Pit Cellar Other
	MISCELLANEOUS OIL. Tank Bottoms From: Pipeline Station Crude Terminal Refinery Other*
	Catchings From: Gasoline Plant Gathering Lines Salt Water Disposal System Other*
	Pipeline Break Oil or Spill
	*Other (Explain)
DESTRUCTION	(Not required prior to Division approval) Destination (Name and Location of treating plant or other facility) SUDANCE PARASO SING Smiles D. E. OF EUNICE, D ON OF SEDIMENT OIL BY: Burning Pit Disposal Use on Roads or firewalls 0
	(Explain)
	Location of Destruction
	Justification of Destruction
7 11.7.2.0	Owner
	By Address P.O. Box 580 Hopps, NM 88
	Title Signany Ham of R. S.
	Date Title Field Rep. Date 3/45/
Approved By	RVATION DIVISION Foula Welliams Title Mystalust Date 3/25/04 DISTRIBUTION BY O SERIE FE SERIE FE
MISCELLANEO	US HYDROCARBONS, AND MUST BE PRESENTED WITH TANK BOTTOMS, SEDIMENT OIL

DISTRICTI

P.O.Box 1980, Hobbs, NM 88241-1980

DISTRICT II

P.O. Drawer DD, Artesia, NM 88211-0719

DISTRICT III

1000 Rio Brazos Rd, Aziec, NM 87410

State of New Mexico Energy, Minerals and Natural Resources Department

Form C-117 A Revised 4-1-91

OIL CONSERVATION DIVISION

P.O. Box 2088

Santa Fe, New Mexico 87504-2088

PERMIT NO. # - 26929

Operator or Owner_	SAGA	Address 2121 FRE	ENCH DRIVE	Horse, NM8824
Lease or Facility Nar	ne STATE COM #Z	Location	Sec 2, 778	15, R33E
OPERATION T	O BE PERFORMED: Tank Cleaning Sediment Oil Removal	Transportation of Miscellaneou		:c Twp Rge.
	Operator or Owner Representative authorizing work	VIN WILKS		
	Date Work to be Performed 5 MARCH, 2004		·	
	TANK CLEANING DATA Tank Number 16595	Volume	210	
	Tank Type STEGL SEDIMENT OIL OR MISCELLANEOUS HYDRO		Below Load Line	
	Sediment Oil from: Pit Cellar (Other		
	MISCELLANEOUS OIL Tank Bottoms From: Pipeline Station Crude	Terminal Refinery	Other*	
	Catchings From: Gasoline Plant Gathering Lines	Salt Water Disposal System	Other*	·
	Pipeline Break Oil or Spill		•	
	*Other (Explain)		<u></u>	
VOLUME ANI	DESTINATION: Estimated Volume 5 Destination (Name and Location of treating plant or other factors) NM ON HWY 18	_	st volume of good oil_ (Not required prior to Div	Bbls. OF GUNICE
DESTRUCTIO	N OF SEDIMENT OIL BY: Burnin (Explain)	ng Pit Disposal	Use on Roads or fir	ewalls Other
	Location of Destruction			
	Justification of Destruction			
	ION: (APPLICATION MAY BE MADE BY EITHER OF THE certify that the information above is true and complete to the best		0	
	Owner	Transporter MAC	CLASKEY VILL	ELD SEWICE, INC
	Ву	Address \overrightarrow{P}	BOX 580 M	losas, NM 8824/
	Title	Signature N ()	Jan Drei	ust - 1
	Date	Title <u>a</u>	185	Date
OIL CONSERV	VATION DIVISION (A) A Total	Mant analy	Nt Days 31	15/04
Approved By	Title Title	0	Date_9/	DISTRIBUTION BY OCD
				1 1/ 1 C C-

A COPY OF THIS FORM MUST BE ON LOCATION DURING TANK CLEANING, REMOVAL OF SEDIMENT OIL OR MISCELLANEOUS HYDROCARBONS, AND MUST BE PRESENTED WITH TANK BOTTOMS, SEDIMENT OIL OR MISCELLANEOUS HYDROCARBONS AT THE TREATING PLANT TO WHICH IT IS DELIVERED.

DISTRIBUTION BY OCD

Santa Fe

File

Operator

Transporter (2)

DISTRICT II

DISTRICT III

P.O.Box 1980, Hobbs, NM 88241-1980

1000 Rio Brazos Rd, Aztec, NM 87410

P.O. Drawer DD, Artesia, NM 88211-0719



State of New Mexico Energy, Minerals and Natural Resources Department

Form C-117 A Revised 4-1-91

Operator
Transporter (2)

OIL CONSERVATION DIVISION

P.O. Box 2088

Santa Fe, New Mexico 87504-2088

PERMIT NO. H -269.30

TANK CLEA	ANING, SEDIMENT OIL REMOVAL, TRANSPORTATION OF M	ISCELLANEOUS HYDRO	CARBONS AND DIS	POSAL PERMIT
Operator or Owner_	POWN QUEST	Address 105 E AVE	KERMIT, TX	79745
Lease or Facility Nam	ne LANEY REESE	Location S Ec		
OPERATION TO	O BE PERFORMED: Tank Cleaning	nsportation of Miscellaneous l	U.L Sec Hydrocarbons	Twp Rge.
	Operator or Owner Representative authorizing work TERR	y CowAN		
	Date Work to be Performed 3-6-2004			
	TANK CLEANING DATA Tank Number 6/78/	Volume	500 Blos	
	Tank Type STEEL WELDER SEDIMENT OIL OR MISCELLANEOUS HYDROCARBO	OFAT Volume Be ON DATA	elow Load Line 33	
	Sediment Oil from: Pit Cellar Other			
	MISCELLANEOUS OIL Tank Bottoms From: Pipeline Station Crude Termina	al Refinery	Other*	
	Catchings From: Gasoline Plant Gathering Lines S	Salt Water Disposal System	Other*	
	Pipeline Break Oil or Spill			
	*Other (Explain)			
	DESTINATION: Estimated Volume	SUNDANCE FA	volume of good oil	EUNICE,
DESTRUCTION	N OF SEDIMENT OIL BY: Burning (Explain)	Pit Disposal	Use on Roads or firewal	lls Other
	Location of Destruction			
	Justification of Destruction			
	[ON: (APPLICATION MAY BE MADE BY EITHER OF THE FOLL certify that the information above is true and complete to the best of my kr	nowledge and belief.	. 0	
	Owner	·	/	SERVICE, INC.
	Ву	Address P. D. Boy	580 HOBBS, N	JM 88241
	Title	Signature 1	Mu Den	wh
	Date	Title <u>a</u>	<u>ES</u> I	Date 3 - 4-04
OIL CONSERY Approved By	YATION DIVISION Linda William Title Mi	yn Devole	J Date 3/	15/04
MISCELLANEOUS	FORM MUST BE ON LOCATION DURING TANK CLEANING, REM HYDROCARBONS, AND MUST BE PRESENTED WITH TANK BO DUS HYDROCARBONS AT THE TREATING PLANT TO WHICH IT	TTOMS, SEDIMENT OIL	7	Santa Fe File

DISTRICT II

State of New Mexico Energy, Minerals and Natural Resources Department

Form C-117 A Revised 4-1-91

OIL CONSERVATION DIVISION

2040 Pacheco St.

DISTRICT III PERMIT NO. #-26909 NM 87505 Santa Fe. 1000 Rio Brazos Rd, Azzec, NM 87410 TANK CLEANING, SEDIMENT OIL REMOVAL, TRANSPORTATION OF MISCELLANEOUS HYDROCARBONS AND DISPOSAL PERMIT KICE OPERATING, INC Address 122 W TAYLOR MOSES NM 88240 Lease or Facility Name OPERATION TO BE PERFORMED: Transportation of Miscellaneous Hydrocarbons Operator or Owner Representative authorizing work CRAller MAX ... I 1,000 BBL 500 BBL. TANK CLEANING DATA Tank Number_ Tank Type STEEL Volume Below Load Line SEDIMENT OIL OR MISCELLANEOUS HYDROCARBON DATA Sediment Oil from: Pin Cellar Other MISCELLANEOUS OIL Pipeline Station Cnude Terminal Refinery Tank Bottoms From: Other* Catchings From: Gasoline Plant Gathering Lines Salt Water Disposal System Other Pipeline Break Oil or Spill *Other (Explain)_ **VOLUME AND DESTINATION:** Field test volume of good oil Estimated Volume (Not required prior to Division approval) Destination (Name and Location of treating plant or other facility)_ NORTH & EAST OF EUNICE, NM DESTRUCTION OF SEDIMENT OIL BY: Pit Disposal Use on Roads or firewalls Burning

<u>CERTIFICATION</u>: (APPLICATION MAY BE MADE BY EITHER OF THE FOLLOWING)

I hereby certify that the information above is true and complete to the best of my knowledge and belief.

Owner	Transporter Maclaskay Dunian STRUKE,
Ву	Address P.O. Box 580 HOBBS, NAI 80
Title	Signature Long of Royal
Date_	Title Fold Rep Date 3/4/0.

OIL CONSERVATION DIVISION

(Explain)

Location of Destruction

Justification of Destruction

A COPY OF THIS FORM MUST BE ON LOCATION DURING TANK CLEANING, REMOVAL OF SEDIMENT OIL OR MISCELLANEOUS HYDROCARBONS, AND MUST BE PRESENTED WITH TANK BOTTOMS, SEDIMENT OIL OR MISCELLANEOUS HYDROCARBONS AT THE TREATING PLANT TO WHICH IT IS DELIVERED.

File Operator

Transporter

Santa Po

District I 1625 N. French Dr., Hobbs, NM 88240 District II 811 South First, Artesia, NM 88210 District III 1000 Rio Brazos Road, Aztec, NM 87410 District IV 2040 South Pacheco, Santa Fe, NM 87505

State of New Mexico Energy Minerals and Natural Resources

Form C-117 A Revised March 17, 1999

Transporter (2)

Oil Conservation Division 2040 South Pacheco Santa Fe, NM 87505 Submit 5 Copies to Appropriate District Office

PERMIT NO. H - 26889

TANK CLEANING, SEDIMENT OIL REMOVAL, TRANSPORTATION OF MISCELLANEOUS HYDROCARBONS AND DISPOSAL PERMIT
Operator or Owner Conoco Phillips Address PO Box 180 Mals NM 8826
Lease or Facility Name Wyatt "A" Fed Btry Location S33-7175-R33E
OPERATION TO BE PERFORMED: Tank Cleaning Sediment Oil Removal Transportation of Miscellaneous Hydrocarbons
Operator or Owner Representative authorizing work Mark Bishop
Date Work to be Performed 4/24/04 TANK CLEANING DATA Tank Number 0/1 Tanks Volume 2 500 RBCS
Tank Type Welded C/B Volume Below Load Line 33 SEDIMENT OIL OR MISCELLANEOUS HYDROCARBON DATA
Sediment Oil from: Pit Cellar 🔀 Other
MISCELLANEOUS OIL Tank Bottoms From: Pipeline Station Crude Terminal Refinery Other*
Catchings From: Gasoline Plant Gathering Lines Salt Water Disposal System Other*
Pipeline Break Oil or Spill *Other (Explain) Routine Cleaning
VOLUME AND DESTINATION: Estimated Volume250Bbls. Field test volume of good oilBbls.
Destination (Name and Location of treating plant or other facility) Destination (Name and Location of treating plant or other facility) Sundance Swp, Eunice DESTRUCTION OF SEDIMENT OIL BY: Burning Pit Disposal Use on Roads or firewalls Other
(Explain)
Location of Destruction
Location of Destruction
Justification of Destruction
Justification of Destruction CERTIFICATION: (APPLICATION MAY BE MADE BY EITHER OF THE FOLLOWING) I hereby certify that the information above is true and complete to the best of my knowledge and belief.
Justification of Destruction CERTIFICATION: (APPLICATION MAY BE MADE BY EITHER OF THE FOLLOWING) I hereby certify that the information above is true and complete to the best of my knowledge and belief. Owner Conoco Phillips Transporter Pool Co
Justification of Destruction
Justification of Destruction CERTIFICATION: (APPLICATION MAY BE MADE BY EITHER OF THE FOLLOWING) I hereby certify that the information above is true and complete to the best of my knowledge and belief. Owner Conoco Phillips Transporter Pool Co By Mark Bishop Address 3221 West Co Rd Hobbs W. Title Co Rep Signature Randy Daws
Justification of Destruction CERTIFICATION: (APPLICATION MAY BE MADE BY EITHER OF THE FOLLOWING) I hereby certify that the information above is true and complete to the best of my knowledge and belief. Owner Conoco Phillips Transporter Pool Co By Mark Bishop Address 3221 West Co Rd Hobbs W. Title Co Rep Signature Randy Davis Date 4/24/04 OIL CONSERVATION DIVISION Title Supervisor Date 4/24/04
Dustification of Destruction CERTIFICATION: (APPLICATION MAY BE MADE BY EITHER OF THE FOLLOWING) I hereby certify that the information above is true and complete to the best of my knowledge and belief. Owner Conoco Phillips Transporter Pool Co By Mark Bishop Address 3221 West Co Rol Hobbs W. Title Co Rep Signature Randy Daws Date 3/24/04 Title Supervisor Date 4/24/04 OIL CONSERVATION DIVISION Approved By Inda Walliams Title Dant. Quality Date 2/25/04

District I 1625 N. French Dr., Hobbs, NM 88240 District II 811 South First, Artesia, NM 88210 District III 1000 Rio Brazos Road, Aztec, NM 87410 District IV 2040 South Pacheco, Santa Fe, NM 87505

State of New Mexico Energy Minerals and Natural Resources

Form C-117 A Revised March 17, 1999

> Operator Transporter (2)

Oil Conservation Division 2040 South Pacheco Santa Fe. NM 87505 Submit 5 Copies to Appropriate District Office
PERMIT NO. H -26890

Salita Pe, INIVI 87303	- ,
TANK CLEANING, SEDIMENT OIL REMOVAL, TRANSPORTATION OF MISCELLANEOUS HYDROCARBONS AND DISPOSAL PERMIT	
Operator or Owner Conoco Phillips Address PO Box 180 Mali NM 8	820
Lease or Facility Name Uncus 31 State #1 Location S31-T175-R34E	
OPERATION TO BE PERFORMED: Tank Cleaning Sediment Oil Removal Transportation of Miscellaneous Hydrocarbons	
Operator or Owner Representative authorizing work Mark Bishop	
Date Work to be Performed 2/24/04 TANK CLEANING DATA Tank Number 69173 Volume 210	
Tank Type Welded F/B Volume Below Load Line 14 SEDIMENT OIL OR MISCELLANEOUS HYDROCARBON DATA	_
Sediment Oil from: Pit Cellar 🔀 Other	•
MISCELLANEOUS OIL Tank Bottoms From: Pipeline Station Crude Terminal Refinery Other*	
Catchings From: Gasoline Plant Gathering Lines Salt Water Disposal System Other*	
Pipeline Break Oil or Spill	
*Other (Explain) Routine Cleaning	
VOLUME AND DESTINATION: Estimated Volume / 5 Bbls. Field test volume of good oil Bb	ols.
(Not required prior to Division approval)	
Destination (Name and Location of treating plant or other facility) Sundance SWD, Eunice	
DESTRUCTION OF SEDIMENT OIL BY: Burning Pit Disposal Use on Roads or firewalls Other	
(Explain)	
Location of Destruction	
Justification of Destruction	
CERTIFICATION: (APPLICATION MAY BE MADE BY EITHER OF THE FOLLOWING)	
I hereby certify that the information above is true and complete to the best of my knowledge and belief. Owner Conoco Phillips Transporter Pool Co	
	- UM
Title Co Rep Signature Budy Dais	2(
Date 2/24/04 Title Supervisor Date 3/24	104
OIL CONSERVATION DIVISION	/
Approved By Finda William Title Ment analyst Date 2/25/6	, Y
DISTRIBUTION BY O)CD
A COPY OF THIS FORM MUST BE ON LOCATION DURING TANK CLEANING, REMOVAL OF SEDIMENT OIL OR MISCELLANEOUS HYDROCARBONS, AND MUST BE PRESENTED WITH TANK BOTTOMS, SEDIMENT OIL OR MISCELLANEOUS HYDROCARBONS AT THE TREATING PLANT TO WHICH IT IS DELIVERED.	

DISTRICT I P.O.Box 1980, Hobbs, NM 88241-1980

DISTRICT II

P.O. Drawer DD, Artesia, NM 88211-0719

DISTRICT III.

1000 Rio Brazos Rd, Azzec, NM 87410

State of New Mexico Energy, Minerals and Natural Resources Department

Form C-117 A Revised 4-1-91

OIL CONSERVATION DIVISION

P.O. Box 2088

Santa Fe, New Mexico 87504-2088

PERMIT NO. #- 26848

Operator Transporter (2)

Operator or Owner_	CROWN QUEST	Address	OS EAST AVENUE	KERMIT, TX 7974
Lease or Facility Na	, 1		ocation Sec 30 -	
OPERATION T	O BE PERFORMED:		U.L.	- Sec Twp Rge.
	Tank Cleaning Sediment Oil Removal	Transportation of I	Miscellaneous Hydrocarbons	
	Operator or Owner Representative authorizing work	ey Cowan		
	Date Work to be Performed 15 FEB, 2004			
	TANK CLEANING DATA Tank Number 4600	3	Volume	Bhl
	Tank Type WELDER SEDIMENT OIL OR MISCELLANEOUS HYDRO	F/B DCARBON DATA	Volume Below Load Line_	20 Bb/
	Sediment Oil from: Pit Cellar	Other		
	MISCELLANEOUS OIL Tank Bottoms From: Pipeline Station Crud	e Terminal 🔲 Refii	nery Other*	
	Catchings From: Gasoline Plant Gathering Lines	Salt Water Disp	oosal System Othe	er*
	Pipeline Break Oil or Spill			
	*Other (Explain)			
	Destination (Name and Location of treating plant or other fa	cility) Sund		o Division approval) FACILITY
DESTRUCTIO	ON OF SEDIMENT OIL BY: Burn (Explain)	ing 🗌 Pit Dis	posal Use on Roads o	r firewalls Other
	Location of Destruction			:
•	Justification of Destruction			
	ION: (APPLICATION MAY BE MADE BY EITHER OF I certify that the infomation above is true and complete to the best		, , ,	
	Owner	Transpo	orter MACIASKEY &	ILFIELD SERVICE, IN
	Ву	Addres	s F.O. Box 580	HOBBS, NN 88241
	Title	Signatu	oto Juy	<u></u>
	Date	Title	the offy	Date
OIL CONSER	Maron Puchan Tile	Clark	Date	2/17/04
A COPY OF THIS MISCELLANEOUS	FORM MUST BE ON LOCATION DURING TANK CLEANIS HYDROCARBONS, AND MUST BE PRESENTED WITH TO US HYDROCARBONS AT THE TREATING PLANT TO W	ANK BOTTOMS, SEDI	IMENT OIL	DISTRIBUTION BY OCD Santa Fe File

Submit 5 copies to Appropriate District Office

DISTRICTI P.O.Box 1980, Hobbs, NM 85241-1980

State of New Mexico Energy, Minerals and Natural Resources Department

DISTRICT II

P.O. Drawer DD, Amesia, NM 88211-0719

DISTRICTIII 1000 Rio Brazos Rd, Azzec, NM 57410

OIL CONSERVATION DIVISION P.O. Box 2088

Santa Fe. New Mexico 87504-2088

Form C-117 A Revised 4-1-91

. Operator 1 Transporter (2)

TANK CLEANING, SEDIMENT OIL REMOVAL, TRANSPORTATION OF MISCELLANEOUS HYDROCARBONS AND DISPOSAL PERMIT	r
Operator or Owner Cheuron-Texaco Addiress 2401 QUE O Eunica N.m	
Lease or Facility Name V.M. Handerson Batt Location Unit H, Sec 30, Tals, R.	<u>3'</u>
OPERATION TO BE PERFORMED: Tank Gearing Sediment Oil Removal Transponation of Miscellaneous Hydrocarbons Operator or Owner Representative authorizing work John Tatter Son Date Work to be Performed February 21, 2004	
TANK CLEANING DATA Tank Number Gun Barrel Volume 750 bl. Tank Tank Type Cone Bottom Volume Below Load Line 33 bls. SEDIMENT OIL OR MISCELLANEOUS HYDROCARRON DATA Sesiment Oil from: Pit Cellar Other	
Sediment Oil from: Pit Cellar Other ATISCELLANEOUS OIL Tank Bonoms From: Pipeline Station Crude Terminal Refinery Other Catchings From: Gasoline Plant Gathering Lines Salt Water Disposal System Other	
Pipeline Break Oil or Spill *Other (Explain) Stock Tank	
VOLUME AND DESTINATION: Estimated Volume 150 Bbls. Field test volume of good oilBbls. (Not required prior to Division approval) Destination (Name and Location of treating plant or other facility) Sundance Sevuices Inc.	
DESTRUCTION OF SEDIMENT OIL BY: Burning Pit Disposal Use on Roads or firewalls Oth	iet
Location of Destruction	
Justification of Destruction	
IERTIFICATION: (APPLICATION MAY BE MADE BY EITHER OF THE FOLLOWING) Thereby certify that the information above is true and complete to the best of my knowledge and belief. Owner Cherron Terror	
By John Patterson Address 3221 West County Road	
Tiuc Company Rep Signature Manuel Timence	
Date February 21, 2004 Tille Field Supervisor Date 2-21-04	<u>/</u>
PPROVED BY MAGE WULLIAMS Title MANT Cenal Date 2-23-04	
COPY OF THIS FORM MUST BE ON LOCATION DURING TANK CLEANING, REMOVAL OF SEDIMENT OIL OR ISCELLANEOUS HYDROCARBONS, AND MUST BE PRESENTED WITH TANK BOTTOMS, SEDIMENT OIL IT IS DELIVERED.	

+ Submit 5 copies to Appropriate District Office DISTRICT I P.O.Box 1980, Hobbs, NM 88241-1980

1000 Rio Brazos Rd, Aztec, NM 87410

DISTRICT II

DISTRICT III

State of New Mexico Energy, Minerals and Natural Resources Department

Form C-117 A Revised 4-1-91

OIL CONSERVATION DIVISION

P.O. Drawer DD, Artesia, NM 88211-0719

P.O. Box 2088 Santa Fe, New Mexico 87504-2088

PERMIT NO. #- 26848

Operator Transporter (2)

TANK CLEA	NING, SEDIMENT OIL REMOVAL, TRANSPORTA	TION OF MISCE	LLANEOUS HYDF	ROCARBONS ANI	D DISPOSAL PI	ERMIT
Operator or Owner	CROWN QUEST	Add	lress 105 EAS	T AVENUG	KERMIT,	Tx 7979
Lease or Facility Name	LANEY A		Location	Sec 30 -	T185-R3	9E
OPER ATION: TO	/ D BE PERFORMED:				Sec Twp Rge.	
O' LIGHT TOTAL	☐ Tank Cleaning ☐ Sediment Oil Removal	Transport	ation of Miscellaneou	s Hydrocarbons		
	Operator or Owner Representative authorizing work	ERRY Com	AN	<u></u>	······································	
	Date Work to be Performed 15 FEB, 2004					
	TANK CLEANING DATA Tank Number 460	03	Volume	400 "	Bbl	
	Tank Type <u>WELDE</u> SEDIMENT OIL OR MISCELLANEOUS HYD	ROCARBON D	Volume ATA	Below Load Line	20 Bb/	
	Sediment Oil from: Pit Cellar	Other				
	MISCELLANEOUS OIL Tank Bottoms From: Pipeline Station Co	nude Terminal	Refinery	Other*		
	Catchings From: Gasoline Plant Gathering Lin	nes 🗌 Salt W	ater Disposal System	Other*	•	
	Pipeline Break Oil or Spill					
	*Other (Explain)					
	Destination (Name and Location of treating plant or other	facility) S	LNDAUCE	(Not required prior to I	FACILITY	
DESTRUCTION	N OF SEDIMENT OIL BY: B	urning [Pit Disposal	Use on Roads or f	firewalls	Other
	Location of Destruction					
,	Justification of Destruction			· · · · · · · · · · · · · · · · · · ·		
	ON: (APPLICATION MAY BE MADE BY EITHER OF			3 - 1 - 1 - 1 - 1 - 1 - 1 - 1 - 1 - 1 -		• .
	Owner		Λ	<u>claskby Oi</u>		,
	By		Address 1.0, A	Box 580 H	OBBS, NA	88241
	Title		Signature	to Just	-	
	Date		Title Stato	Jug .	Date	<u>19-04</u>
OIL CONSERV	havon Kruhan Tid	e Clerk		Date	2/17/	04
_		_		-	DISTRIBUTION B	Y ÓCD
MISCELLANEOUS I	ORM MUST BE ON LOCATION DURING TANK CLEA HYDROCARBONS, AND MUST BE PRESENTED WITH LIS HYDROCARBONS AT THE TREATING PLANT TO	H TANK BOTTOM	IS, SEDIMENT OIL	LOR	Santa Fe	



District I 1625 N. French Dr., Hobbs, NM 88240 District II 1301 W. Grand Avenue, Artesia, NM 88210 District III 1000 Rio Brazos Road, Aztec, NM 87410 District IV 1220 S. St. Francis Dr., Santa Fe, NM 87505

State of New Mexico Energy Minerals and Natural Resources

Oil Conservation Division 1220 South St. Francis Dr. Santa Fe, NM 87505 H-26844 Form C-117 A Revised June 10, 2003

Submit 5 Copies to Appropriate District Office

Transporter (2)

PERMIT NO. # 26844

TANK CLEANING, SEDIMENT OIL REMOVAL, TRANSPORTATION OF MIS	SCELLANEOUS HYDROCARBONS AND	DISPOSAL PERMIT
Operator or Owner Maxim Technologies, Inc. (ConocoPhillips, Inc.)	Address 1703 W. Industrial Ave.,	Midland, TX 79701
Lease or Facility Name <u>East Hobbs Junction ConocoPhillips Remediation Site</u>		
OPERATION TO BE PERFORMED: Tank Cleaning	 U.I., - Sec ■ Transportation of Miscellaneous Hydronic 	c Twp Rge. drocarbons
Operator or Owner Representative authorizing work Greg W.	Pone	
		an a sainte ann an Airm ann an Airm ann an Airm an Air
Date Work to be Performed February 10, 2004 TANK CLEANING DATA Tank Number		
Tank Type	Volume Below Load Line	
Sediment Oil from: Pit Cellar Other		
MISCELLANEOUS OIL Tank Bottoms From: Pipeline Station Crude Terminal	☐ Refinery ☐ Other*	
Catchings From: Gasoline Plant Gathering Lines Salt V	Vater Disposal System 🗵 Other*	
Pipeline Break Oil or Spill		
*Other (Explain) Remediation System Product Recovery Tank	·	
VOLUME AND DESTINATION: Estimated Volume 140		Bbls.
Destination (Name and Location of treating plant or other facility)		
DESTRUCTION OF SEDIMENT OIL BY: Burning Pit	Disposal Use on Roads or firewall	s Other
(Explain)		
Location of Destruction		
Justification of Destruction	and the second s	ferfrags, and the Mallfall After for a fragility, as a second constitution of the second constitution
CERTIFICATION: (APPLICATION MAY BE MADE BY EITHER OF I hereby certify that the information above is true and complete to the best of my known to the complete to the c		
Owner ConocoPhillips, Inc.	Transporter Key Energy Services	
By Greg W. Pope (Maxim Technologies. Inc.)	Address 418 S. Grimes, Hobbs, NM 882-	40
Title Project Manager PH 432-686-8081	Signature	
E-mail Address gwpope57@aol.com F 432 - 686. 8085	E-mail Address	
OIL CONSERVATION DIVISION	Title	Date
	nt anal Date	2-11-04
		DISTRIBUTION BY OCD
A COPY OF THIS FORM MUST BE ON LOCATION DURING TANK CLEANING, REM MISCELLANEOUS HYDROCARBONS, AND MUST BE PRESENTED WITH TANK BO	TTOMS, SEDIMENT OIL OR	Santa Fe
MISCELLANEOUS HYDROCARBONS AT THE TREATING PLANT TO WHICH IT IS I	ՆԵԼIVԷ ΚԵD.	Operator

District I
1625 N. French Dr., Hobbs, NM 88240
District II
811 South First, Artesia, NM 88210
District III
1000 Rio Brazos Road, Aztec, NM 87410
District IV
2040 South Pacheco, Santa Fe, NM 87505

State of New Mexico Energy Minerals and Natural Resources

Form C-117 A Revised March 17, 1999

Oil Conservation Division 2040 South Pacheco Santa Fe, NM 87505 Submit 5 Copies to Appropriate District Office PERMIT NO. 4 - 2683.7

File

Operator
Transporter (2)

•	·		*,		- 64
TANK CLEANING, SEDIMENT OIL REMOVAL, TRANSPORTATION OF MISC	CELLANEOUS HYDRO	CARBONS A	ND DISPOS	AL PERMIT	
Operator or Owner CONOCO Phillips	Address PD Box	× 180	Malj	NM 882	Ŀ
Lease or Facility Name Baish A BTry	Location	Sec 21-	T175 -	R32E	# 5
OPERATION TO BE PERFORMED:		U.L	Sec. –Twp	Rge.	***
Tank Cleaning Sediment Oil Removal	Transportation of M	liscellaneous H	lydrocarbor	ıs	
Operator or Owner Representative authorizing work <u>Danie</u>	Kosa	·			
Date Work to be Performed 2-10-04					_
TANK CLEANING DATA Tank Number 389 630 2		500	BBLS		
Tank Type Welded Flase SEDIMENT OIL OR MISCELLANEOUS HYDROCARBON		Below Load Li	ne	3	
Sediment Oil from: Pit Cellar Other				•	
MISCELLANEOUS OIL Tank Bottoms From: Pipeline Station Crude Terminal	Refinery	Other*			
Catchings From: Gasoline Plant Gathering Lines Salt Wa	ter Disposal System	Other*			
Pipeline Break Oil or Spill		•			
*Other (Explain) Koutine Cleaning		·	· · · · · · · · · · · · · · · · · · ·		
VOLUME AND DESTINATION: Estimated Volume /30	Bbls. Field test v	olume of good		Bbls.	
Destination (Name and Location of treating plant or other facility) Sunc	Anne Sw		prior to Divis	on approval)	
EUDICE UM	revice ou				
	isposal Use on I	Roads or firewa	lls	Other	
(Explain)					
Location of Destruction					
Justification of Destruction					٠.
<u>CERTIFICATION</u> : (APPLICATION MAY BE MADE BY EITHER OF T I hereby certify that the information above is true and complete to the best of my known					
Owner Conoco Phillips	Transporter Poo	1 Co			·
By Daniel Rosa	Address 3221 (0)	1. Co. Rd	Hok	ebs NM	<u>-</u> :
Title Co. Rep.	Signature Rand	dy Pai	لار		å.
Date	Title Supervi	sor	Date	2-9-04	
OIL CONSERVATION DIVISION		Q * * * * * * * * * * * * * * * * * * *	<u></u>	-11-0d	京の野の寝
Approved By Land Willam Title Title	uno	Da		T C T	ф П
A COPY OF THIS FORM MILET BE ON LOCATION DIDING TANK OF FAMING DEMON	AL OF SEDIMENT OF	OR.	DISTRIE	SUTION BY OCD	4

MISCELLANEOUS HYDROCARBONS, AND MUST BE PRESENTED WITH TANK BOTTOMS, SEDIMENT OIL OR MISCELLANEOUS HYDROCARBONS AT THE TREATING PLANT TO WHICH IT IS DELIVERED.

- Submit 5 copies to Appropriate District Office

DISTRICT I

P.O.Box 1980, Hobbs, NM 88241-1980

DISTRICT II P.O. Drawer DD, Anesia, NM 88211-0719

DISTRICT III 1000 Rio Brazos Rd, Aztec, NM 87410

State of New Mexico Energy, Minerals and Natural Resources Department

Form C-117 A Revised 4-1-91

OIL CONSERVATION DIVISION

P.O. Box 2088 Santa Fe, New Mexico 87504-2088

Operator Transporter (2)

TANK CLEANING, SEDIMENT OIL REMOVAL, TRANSPORTATION OF MISCELLANEOUS HYDROCARBONS AND DISPOSAL PERMIT	
Operator or Owner RICE OF ERATING TWC. Address 124 W. TAYLOR HOASS, N. W. 8834	0_
Lease or Facility Name <u>FMF Sudd WELLK-33</u> Location <u>SEV 33 TADS R37E</u>	
OPERATION TO BE PERFORMED: Tank Cleaning Sediment Oil Removal Transportation of Miscellaneous Hydrocarbons	
Operator or Owner Representative authorizing work CRAIN WAX WELL	
Date Work to be Performed 2-11-12-04	
TANK CLEANING DATA Tank Number ω/A Volume 500	
Tank Type <u>ISBIRIALS</u> Volume Below Load Line <u>S/A</u> SEDIMENT OIL OR MISCELLANEOUS HYDROCARBON DATA	
Sediment Oil from: Pit Cellar Other	
MISCELLANEOUS OIL Tank Bottoms From: Pipeline Station Crude Terminal Refinery Other*	
Catchings From: Gasoline Plant Gathering Lines Salt Water Disposal System Other*	
Pipeline Break Oil or Spill	_
*Other(Explain)	
VOLUME AND DESTINATION: Estimated Volume 400 Bbls. Field test volume of good oil Bbls. (Not required prior to Division approval) Destination (Name and Location of treating plant or other facility) SUNDANCE PARABO SUND 5 miles NOF Eurice, J.M. on STATE ROAD #18	
DESTRUCTION OF SEDIMENT OIL BY: Burning Pit Disposal Use on Roads or firewalls Oth (Explain)	er ——
Location of Destruction	
Justification of Destruction	
CERTIFICATION: (APPLICATION MAY BE MADE BY EITHER OF THE FOLLOWING) I hereby certify that the infomation above is true and complete to the best of my knowledge and belief.	
Owner Transponer/JALIASKEYS OULFIELD SERVICE I	110
By Address P.D. Box 580, HoAA3, D. M. 883.41	
TitleSignature	
Date	_
OIL CONSERVATION DIVISION Approved By Mala Welliams Title Mgmllual Date 2-11-04	
Approved By Date Distribution BY OCD]
A COPY OF THIS FORM MUST BE ON LOCATION DURING TANK CLEANING, REMOVAL OF SEDIMENT OIL OR MISCELLANEOUS HYDROCARBONS, AND MUST BE PRESENTED WITH TANK BOTTOMS, SEDIMENT OIL File Fil	

OR MISCELLANEOUS HYDROCARBONS AT THE TREATING PLANT TO WHICH IT IS DELIVERED.

DISTRICT I

OR MISCELLANEOUS HYDROCARBONS AT THE TREATING PLANT TO WHICH IT IS DELIVERED.

State of New Mexico Energy, Minerals and Natural Resources Department

Form C-117 A Revised 4-1-91

P.O.Box 1980, Hobbs, NM 88241-1980 DISTRICT II P.O. Drawer DD, Artesia, NM 88211-0719

DISTRICT III

1000 Rio Brazos Rd, Aztec, NM 87410

OIL CONSERVATION DIVISION

P.O. Box 2088 Santa Fe, New Mexico 87504-2088

File

Operator Transporter (2)

TANK CLEANING. SEDIMENT OIL REMOVAL, TRANSPORTATION OF MISCELLANEOUS HYDROCARBONS AND DISPOSAL PERMIT Address IDS E. AVENUE KERMIT TX 19745 Lease or Facility Name OPERATION TO BE PERFORMED: X Tank Cleaning Sediment Oil Removal Transportation of Miscellaneous Hydrocarbons Operator or Owner Representative authorizing work JERRY Cow AN Date Work to be Performed 3 FEBRUARY TANK CLEANING DATA Tank Number_ WELDED Volume Below Load Line Tank Type_ SEDIMENT OIL OR MISCELLANEOUS HYDROCARBON DATA Sediment Oil from: Pit Cellar Other MISCELLANEOUS OIL Pipeline Station Crude Terminal Refinery Tank Bottoms From: Other* Catchings From: Gasoline Plant Gathering Lines Salt Water Disposal System Other* Pipeline Break Oil or Spill *Other (Explain) **YOLUME AND DESTINATION:** Estimated Volume ________ Field test volume of good oil Bbls. (Not required prior to Division approval) Destination (Name and Location of treating plant or other facility) SUNDANCE -ACILITY ON N. E. OF EUNICE DM. **DESTRUCTION OF SEDIMENT OIL BY:** Burning Pit Disposal Use on Roads or firewalls \Box Other (Explain) Location of Destruction Justification of Destruction **CERTIFICATION:** (APPLICATION MAY BE MADE BY EITHER OF THE FOLLOWING) I hereby certify that the information above is true and complete to the best of my knowledge and belief. Transporter MACHSKEY DILFIELD SERVICE HOBBS Date OIL CONSERVATION DIVISION Approved By DISTRIBUTION BY OCD Santa Fc A COPY OF THIS FORM MUST BE ON LOCATION DURING TANK CLEANING, REMOVAL OF SEDIMENT OIL OR MISCELLANEOUS HYDROCARBONS, AND MUST BE PRESENTED WITH TANK BOTTOMS, SEDIMENT OIL

1220 S. St. Francis Dr., Santa Fe. NM 87505



1-485 P.03/03 Job-526

District I State of No. 1625 N. Fronch Dr., Hobbs, NM 88240
District II Energy Minerals and 1301 W Grand Avenue, Artesia, NM 88210
District III Olistrict III Olistrict III Olistrict IV 1220 South 5

State of New Mexico
Energy Minerals and Natural Resources

Form C-117 A Revised June 10, 2003

Oil Conservation Division 1220 South St. Francis Dr. Santa Fe, NM 87505 Submit 3 Copies to Appropriate District Office PERMIT NO. # 26819

ease or Faci	wher ORFAT WESTERN Lity Name SYLVESTER JOHNSON TANK	BTV Location NW	14 NE 14 SEC 8 T-
		7	U.L Sec Twp Rgc 5-12 30
PEKAIR	ON TO BE PERFORMED: Tank Cleaning	Transportation of Missalli	encous Hydrocarbons
c	Operator or Owner Representative authorizing work		
	Date Work to be Performed 1-14-03 cr 1-1	4-04(15-1	
	TANK CLEANING DATA Tank Number 689	78 Volume	
~ S	Tank Type 500 R SEDIMENT OIL OR MISCELLANEOUS HYDROCAR		Lond Line 20 BBLS
	Sediment Oil from:		
_ 1	MISCELLANFOUS OIL		
•	Tank Bostoms From: P:peline Station Crude Termin	nal C Reilnery C	Öther*
	Catchings From: 🔲 Gasoline Plant 🖺 Cathering Lines 🔲 🤄	Salt Water Disposol System 🔲 🤇	Chiner
	Pipeline Break Oil or Spili		
	*Other (Explain) REMOVED TANK BOTTOM	5 FROM OIL PI	PODUCTION
	TANK.		
DLUME	AND DESTINATION: Estimated Volume 20	Bbls. Field test volume	af good oilBbls.
			for regulard print to Discusion appropriate
	S		dot regulad prior to Division approval)
	Destination (Name and Location of treating plant or other racility)	INDANCE SERVICE	
		INDANCE SERVICE	S EUNICE NM
ESTRUC	TION OF SEDIMENT OIL BY: Burning	Pit Diaposal Use on Roads	S EUNICE NM
CTRUC	TION OF SEDIMENT OIL BY: Burning (Expluin)	Pit Diaposal Use on Roads	S EUNICE NM
ESTRUC	TION OF SEDIMENT OIL BY: Burning (Explain) Location of Destruction	Pit Diaposal Use on Roads	S EUNICE KM
ESTRUC	TION OF SEDIMENT OIL BY: Burning (Explain) Location of Destruction Justification of Destruction	PIL Disposal Use on Roads	S EUNICE NM
estruc Ertipic	TION OF SEDIMENT OIL BY: Burning (Explain) Location of Destruction	PILDISPOSAL USC ON ROADS OF THE FOLLOWING)	S EUNICE NM
ERTIPIC	TION OF SEDIMENT OIL BY: Burning (Explain) Location of Destruction Justification of Destruction ATION: (APPLICATION MAY BE MADE BY EITHER	PILDISPOSAL USC ON ROADS OF THE FOLLOWING)	S EUNICE KM
estruc Ertipic	TION OF SEDIMENT OIL BY: Burning Captain) Location of Destruction ATION: (APPLICATION MAY BE MADE BY EITHER by that the information above is true and complete to the best of no	OF THE FOLLOWING) y knowledge and boligf. Transporter	S EUNICE KM
estruc Ertipic	TION OF SEDIMENT OIL BY: Burning (Explain) Location of Destruction Justification of Destruction ATION: (APPLICATION MAY BE MADE BY EITHER by that the information above is true and complete to the best of my Owner Offst WESTERN By RICHARD Chomic	OF THE FOLLOWING) y knowledge and boligf. Transporter TFH Address 2904 I	or firewalls Other
estruc Ertipic	TION OF SEDIMENT OIL BY: Burning (Explain) Location of Destruction ACTION: (APPLICATION MAY BE MADE BY EITHER by that the information above is true and complete to the best of my Dener Offset WESTERN By RICHARD Chome Thus PRODUCTION Supervisor	OF THE FOLLOWING) y knowledge and belief. Transporter TFH Address 2904 I	or firewalls Other
PSTRUC	TION OF SEDIMENT OIL BY: (Explain) Location of Destruction Justification of Destruction ATION: (APPLICATION MAY BE MADE BY EITHER fy that the information above is true and complete to the heat of my Denier (OFFAT WESTERN) By RICHARD Chome Time PROSECTION Supervisor E-mail Address	Pit Disposal Use on Roads OF THE FOLLOWING) y knowledge and boligh. Transporter TFH Address 2904 I	or firewalls Other N. MARLAND Pueyroan
ERTIPIC	TION OF SEDIMENT OIL BY: (Explain) Location of Destruction Justification of Destruction ATION: (APPLICATION MAY BE MADE BY EITHER by that the information above is true and complete to the heat of my Dener Offst WESTELN By Chard Chort Title FERDS CITON Superisor F-mail Address Date 1-14-03 ERVATION DIVISION	OF THE FOLLOWING) y knowledge and belief. Transporter TFH Address 2904 I	or firewalls Other N. MARLAND Pulyean Date 1-14-93
ERTIPIC CERTIFIC CERT	TION OF SEDIMENT OIL BY: (Explain) Location of Destruction Justification of Destruction ATION: (APPLICATION MAY BE MADE BY EITHER fy that the information above is true and complete to the heat of my Destruction By RICHARD Chome Title FROSCITION Supervisor E-mail Address Date 1-4-03 EEVATION DIVISION	Pit Disposal Use on Roads OF THE FOLLOWING) y knowledge and boligh. Transporter TFH Address 2904 I	or firewalls Other N. MARLAND Pulyman Dai: 1-14-93
ERTIPIC ereby certification	TION OF SEDIMENT OIL BY: (Explain) Location of Destruction Justification of Destruction ATION: (APPLICATION MAY BE MADE BY EITHER fy that the information above is true and complete to the heat of my Destruction By RICHARD Chome Title FROSCITION Supervisor E-mail Address Date 1-4-03 EEVATION DIVISION	Pit Disposal Use on Roads OF THE FOLLOWING) y knowledge and boligh. Transporter TFH Address 2904 I	or firewalls Other N. MARLAND Pulyean
ERTIPIC ACCEPT OF	TION OF SEDIMENT OIL BY: (Explain) Location of Destruction Justification of Destruction ATION: (APPLICATION MAY BE MADE BY EITHER fy that the information above is true and complete to the heat of my Dener (DEAT WESTERN) By RICHARD ChOATE Title PROSECTION Supervisor E-mail Address Date 1-14-03 ERVATION DIVISION Title This FORM MUST DE ON LOCATION DURING TANK CLEANING.	PIL DISPOSAL USC ON ROADS OF THE FOLLOWING) y knowledge and bolige. Transporter 1 FH Address 2904 / Signature OREG E-mail Address Title SALESMAN AMA OF SEDIMENT OIL OK	Date 2-04-04 DISTRIBUTION BY OCD
ERTIPIC ERTIPI	TION OF SEDIMENT OIL BY: Burning Caplain Location of Destruction Justification of Destruction ATTON: (APPLICATION MAY BE MADE BY EITHER fy that the information above is true and complete to the heat of my Dener OFFAT WESTERN By RICHARD ChOATE Title FROM CTION Supervisor Finall Address Date - 14.03 REVATION DIVISION Title Dene CTION DURING TANK CLEANING, NEOUS ITYDROCARBONS, AND MUST BE PRESENTED WITH TAN	PIL DISPOSAL USE ON ROADS OF THE FOLLOWING) y knowledge and boligh. Transporter Address 2904 / Signature Of G	Date 2-04-04 DISTRIBUTION BY OCD
ERTIPIC hereby cert pproved By A CGPY OF	TION OF SEDIMENT OIL BY: (Explain) Location of Destruction Justification of Destruction ATION: (APPLICATION MAY BE MADE BY EITHER fy that the information above is true and complete to the heat of my Dener (DEAT WESTERN) By RICHARD ChOATE Title PROSECTION Supervisor E-mail Address Date 1-14-03 ERVATION DIVISION Title This FORM MUST DE ON LOCATION DURING TANK CLEANING.	PIL DISPOSAL USE ON ROADS OF THE FOLLOWING) y knowledge and boligh. Transporter Address 2904 / Signature Of G	Date 2-04-04 Distribution by ocd

PH 397-3270 AL 391-3934 FAX

+ Submit 5 copies to Appropriate District Office
DISTRICT I

DISTRICT II

DISTRICT III

P.O.Box 1980, Hobbs, NM 88241-1980

1000 Rio Brazos Rd, Aztec, NM 87410

P.O. Drawer DD, Artesia, NM 88211-0719

State of New Mexico Energy, Minerals and Natural Resources Department

Form C-117 A

OIL CONSERVATION DIVISION

P.O. Box 2088

Santa Fe, New Mexico 87504-2088

PERMIT NO. 4 - 26820

Operator
Transporter (2)

TANK CLEANING, SEDIMENT OIL REMOVAL, TRANSPORTATION OF MISCELLANEOUS HYDROCARBONS AND DISPOSAL PERMIT Operator or Owner RICE OF EXATING Address 121 W. TAYLOR HOBES N. M. 88241 Lease or Facility Name A-15000 N-18 OPERATION TO BE PERFORMED: Tank Cleaning Sediment Oil Removal Transportation of Miscellaneous Hydrocarbons Operator or Owner Representative authorizing work EAAL MAXIDE! Date Work to be Performed____ Volume 500 RAL TANK CLEANING DATA Tank Number UNI OF DIAXO Volume Below Load Line_______ Tank Type FIBERGLASS SEDIMENT OIL OR MISCELLANEOUS HYDROCARBON DATA Cellar Other Sediment Oil from: Pit MISCELLANEOUS OIL Pipeline Station Crude Terminal Refinery Tank Bottoms From: Other* Catchings From: Gasoline Plant Gathering Lines Salt Water Disposal System Other* Pipeline Break Oil or Spill *Other (Explain)____ .50 Bbls. **YOLUME AND DESTINATION:** Estimated Volume Field test volume of good oil _ Rbls (Not required prior to Division approval) Destination (Name and Location of treating plant or other facility) Sundance SMIPS N. E. DELOUINETON N.M. DASTATE ROAD **DESTRUCTION OF SEDIMENT OIL BY:** Burning Pit Disposal Use on Roads or firewalls Other (Explain)_ Location of Destruction Justification of Destruction_ CERTIFICATION: (APPLICATION MAY BE MADE BY EITHER OF THE FOLLOWING) I hereby certify that the infomation above is true and complete to the best of my knowledge and belief. Transporter NACLASKY SOILFIELD SYEJKE INC. LOUSED HOLDS D.M. 88241 Date_ OIL CONSERVATION DIVISION -DISTRIBUTION BY OCD Santa Fe A COPY OF THIS FORM MUST BE ON LOCATION DURING TANK CLEANING, REMOVAL OF SEDIMENT OIL OR MISCELLANEOUS HYDROCARBONS, AND MUST BE PRESENTED WITH TANK BOTTOMS, SEDIMENT OIL File

OR MISCELLANEOUS HYDROCARBONS AT THE TREATING PLANT TO WHICH IT IS DELIVERED.

DISTRICT I

P.O.Box 1980, Hobbs, NM 88241-1980

DISTRICT II P.O. Drawer DD, Artesia, NM 88211-0719

DISTRICT III
1000 Rio Brazos Rd, Aziec, NM 87410

State of New Mexico Energy, Minerals and Natural Resources Department

Form C-117 A Revised 4-1-91

Transporter (2)

OIL CONSERVATION DIVISION

P.O. Box 2088

Santa Fe, New Mexico 87504-2088

PERMIT NO.

TANK CLEANING, SEDIMENT OIL REMOVAL, TRANSPORTATION OF M	ISCELLANEOUS HYDROCARBONS AND DISPOSAL PERMIT
Operator or Owner CROWN QUEST	Address LOS E, AVENUE KERMIT, TX 79745
Lease or Facility Name PEARL GOODE 1245E	
OPERATION TO BE PERFORMED:	U.L Sec Twp Rge.
	nsportation of Miscellaneous Hydrocarbons
Operator or Owner Representative authorizing work JERRY	Cowar
Date Work to be Performed 3 FEBRUARY 04	
TANK CLEANING DATA Tank Number 2 114	Volume 400
Tank Type (DELDE) SEDIMENT OIL OR MISCELLANEOUS HYDROCARBO	Volume Below Load Line 2011
Sediment Oil from: Pit Cellar Other	
MISCELLANEOUS OIL Tank Bottoms From: Pipeline Station Crude Termina	al Refinery Dther*
Catchings From: Gasoline Plant Gathering Lines	Salt Water Disposal System Other*
Pipeline Break Oil or Spill	
*Other(Explain)	
VOLUME AND DESTINATION: Estimated Volume /00	Bbls. Field test volume of good oilBbls.
Destination (Name and Location of treating plant or other facility)	SUNDANCE PARABO FACILITY ON
Huy 18 N. E. OF EUNICE, DM.	/
DESTRUCTION OF SEDIMENT OIL BY: Burning (Explain)	Pit Disposal Use on Roads or firewalls Other
Location of Destruction	
Justification of Destruction	
CERTIFICATION: (APPLICATION MAY BE MADE BY EITHER OF THE FOLI I hereby certify that the information above is true and complete to the best of my kr	
Owner	Transporter MACLASKEY DILFIELD SERVICE
Ву	Address P. D Box 580 HOBBS, NM 8824
Title	Signatupe Agency J. Res
Date	Title Field Ros Date 3/04
OIL CONSERVATION DIVISION.	
Approved By Shela Williams Title Mc	yml and Date 2-3-04
A COPY OF THIS FORM MUST BE ON LOCATION DURING TANK CLEANING, REM MISCELLANEOUS HYDROCARBONS, AND MUST BE PRESENTED WITH TANK BO OR MISCELLANEOUS HYDROCARBONS AT THE TREATING PLANT TO WHICH IT	TTOMS, SEDIMENT OIL



T-485 P.03/03 Job-526

PERMIT NO.

District I 1625 N. Fronch Dr., Hobbs, NM 88240 District II 1301 W. Grand Avenue, Artesia, NM 88210 District III 1000 Ris Brassop Road, Astes, NM 87410 District IV

1220 S. St. Francis Dr., Santa Fe. NM 87505

State of New Mexico Energy Minerals and Natural Resources

Form C-117 A Revised June 10, 2003

Oil Conservation Division 1220 South St. Francis Dr. Santa Fe, NM 87505 Submit 3 Coples to Appropriate District Office

perator or Owner <u>ORES</u>		Address		1/2 - 10 -
ase or Facility Name	LYESTER JOHNSON T	ANK BTY Location	NW 4 NE	14 SEC 0 1
PERATION TO BE PEI	RFORMED: k Cleaning	emoval Pransportation	of Miseo)Imrsous Hydrod	arbons
Operator or Owner	Representative authorizing work		<u> </u>	
Date Work to be Pe	erformed 1-14-03 CV	(1-14-04(WEST)		
TANK CLEAN		08978 W Volum	.m	
- SEDIMENT OF	Tank Type 501		ne Below Load Line	20 BBC
Sediment Oil from:	D Prit Cellar 💆 O	ther		
MISCELLANE	/ -			
Tunk Bottom From		nide Terminal Refinery	Other *	
Catchings From:	Gwoline Plant Gathering Lin	es Salt Water Disposal System	□ Oxiner*	
•	Pipeline Break Oil or Spili	_ , ,		
*Other (Explain)		STIOMS FROM OF	(DANDUCTI	n N
Tank			<u> </u>	
OLUME AND DESTINA	TION: Estimated Volume	20 Bbls Fleld to	st volume of good oil	Bbls.
- Harris Control	TELLINGEN A DIRECTOR			
	······································		(Not required prior t	
Destination (Name a		Commence Co	(Not required prior to	
Destination (Name a	and Lucusion of treating plans or other facility	Commence Co	(Not required prior to	
	and Lucusion of treating plans or other facility	SUNDANCE SE	(Not required prior to	
ESTRUCTION OF SEDI	ind Lucution of treating plant or other facility	SUNDANCE SE	(Not required prior to	a (Division approve) FUNICE NO
ESTRUCTION OF SEDI	and Lucution of treating plant or other facility	SUNDANCE SE	(Not required prior to	a (Division approve) FUNICE NO
ESTRUCTION OF SEDI (Explain)	ind Lucution of creating plans or other facility IMENT OIL BY: Burning	SUNDANCE SE	(Not required prior to	a (Division approve) FUNICE NO
ESTRUCTION OF SERDI (Explain) Location of Destruct Justification of Destruct	and Lucution of treating plans or other mellic MENT OIL BY: Burnix tion	SUNDANCE SE	(Not required grian to CVICES on Roads or firewalls	a (Division approve) FUNICE NO
ESTRUCTION OF SERDI (Explain) Location of Destruct Justification of Destruct ESTIFICATION: (APP)	IMENT OIL BY: Burnix Burnix Burnix Burnix Burnix Burnix Burnix Burnix	SUNDANCE SE	(Not required grian to CVICES on Roads or firewalls	a (Division approve) FUNICE NO
(Explain) (Explain) Location of Destruct Justification of Destruct ERTIFICATION: (APP:	and Lucution of treating plans or other mellic MENT OIL BY: Burnix tion	SUNDANCE SE	(Not required grian to CVICES on Roads or firewalls	a (Division approve) FUNICE NO
ESTRUCTION OF SERDI (Explain) Location of Destruct Justification of Destruct ESTIFICATION: (APP)	IMENT OIL BY: Burnix Burnix Burnix Burnix Burnix Burnix Burnix Burnix	SUNDANCE SE	(Not required grian to CVICES on Roads or firewalls	a (Division approve) FUNICE NO
(Explain) (Explain) Location of Destruct Justification of Destruct ERTIFICATION: (APP:	IMENT DIL BY: Burning plant or other facility Burning B	EITHER OF THE FOLLOWIN best of my knowledge and belief. Transporter Address 290	(Not required grian to CVICES on Roads or firewalls	a (Division approve) FUNICE NO
(Explain) Location of Destruct Justification of Destruct ERTIFICATION: (APP) hereby carrify that the informs	IMENT OIL BY: Burnix	EITHER OF THE FOLLOWIN best of my knowledge and belief. Transporter Address 290	(Not required grian to CVICES on Roads or firewalls	a (Division approve) FUNICE NO
(Explain) (Explain) Location of Destruct Justification of Destruct FRIPICATION: (APP: hereby certify that the informs Owner Office By Chi	IMENT OIL BY: Burnix	EITHER OF THE FOLLOWIN best of my knowledge and belief. Transporter Address 290	(Not required grian to CVICES on Roads or firewalls	a (Division approve) FUNICE NO
(Explain) Location of Destruct Justification of Destruct FRITIPICATION: (APP) hereby certify that the information of Destruct By China Robert Final Address	IMENT OIL BY: Burning plans or other facility Burning B	EITHER OF THE FOLLOWING beat of my knowledge and belief. Transporter Address Signature E-mail Address	on Roads or firewalls G) FH GY W. MAS	Cither CLAND
(Explain) Location of Destruct Justification of Destruct ERTIFICATION: (APP) hereby carrify that the informs Destruct By Richi Time Read a	IMENT OIL BY: Burning plans or other facility Burning B	EITHER OF THE FOLLOWING beat of my knowledge and belief. Transporter Address Signature Signature	(Not regalled griar to evices) on Roads or firewalls G) FH GY W. MAS FG Pucy FA	Clarker Character 14-93
ESTRUCTION OF SEIDS (Explain) Location of Destruct Justification of Destruct ERTIFICATION: (APP) hereby carrify that the informs Dwner Offs By CChi Time PRODU F-mail Address Date	IMENT OIL BY: Burnix	EITHER OF THE FOLLOWING beat of my knowledge and belief. Transporter Address Signature E-mail Address	(Not regalled griar to evices) on Roads or firewalls G) FH GY W. MAS FG Pucy FA	Clarker Character 14-93
(Explain) (Explain) Location of Destruct Justification of Destruct Service (APP) hereby carrify that the information of Destruct By Charles Fine PROD Fine PR	IMENT OIL BY: Burnix	EITHER OF THE FOLLOWING Signature Signature E-mail Address Title SALESA	(Not required prior to evices) on Roads or firewalls G) FH GY W. MAS GP PULYER MAN Date G	CITY CENTRE NATIONAL CONTRACTOR OF THE CONTRACTO
ESTRUCTION OF SEDION (Explain) Location of Destruct Justification of Destruct ERTIFICATION: (APP) hereby certify that the informs Demer Office By Rich Title Ledge Finall Address Lieux J. M. Deproved By J. M. A. And J. M. A. Deproved By J. M. A. And J. M. A. Explain Address Deproved By J. M. A. And J. M. A. Deproved By J. M. A. And J. M. A. Explain Address Deproved By J. M. A. And J. M. A. Deproved By J. M. A. And J. M. A. Deproved By	MENT OIL BY: Burnix	EITHER OF THE FOLLOWING Beat of my knowledge and beligh. Transporter Address Signature E-mail Address Tide SALESA	(Not required prior to evices on Roads or firewalls G) FH GY W. MA FG Pucy 64 NAW Date G	CITY OF THE STRIBUTION BY OCD
ESTRUCTION OF SEDDI (Explain) Location of Destruct Justification of Destruct Justification of Destruct ERTIFICATION: (APP) Hereby certify that the information of Destruct By CCh Title PRODU E-mail Address Lieu - / Y Deproved By Judge A COPY OF THIS FORM MUST MISCELLANEOUS HYDROCA	MENT OIL BY: Burning Burning	EITHER OF THE FOLLOWING Beat of my knowledge and belief. Transporter Address Signature E-mail Address Title SALESA Title Drynt Qual KANING, REMOVAL OF SEDIMENT	(Not required grian to evices) on Roads or firewalls G) FH GY W. MAS GP PULYER Date G	Cother Cother
ESTRUCTION OF SEEDS (Explain) Location of Destruct Justification of Destruct Justification of Destruct ERTIFICATION: (APP) hereby certify that the information of Destruct By CCh Title RODO F-mail Address Library ATTON D pproved By Judge A CCPY OF THIS FORM MUST MISCELLANEOUS HYDROCA	MENT OIL BY: Burnix	EITHER OF THE FOLLOWING Beat of my knowledge and belief. Transporter Address Signature E-mail Address Title SALESA Title Drynt Qual KANING, REMOVAL OF SEDIMENT	(Not required grian to evices) on Roads or firewalls G) FH GY W. MAS GP PULYER Date G	CLAND Date / -14-93 2-04-04 ISTRIBUTION BY OCC

7 397-3270 AL 391-3934 FAX

DISTRICTI

P.O.Box 1980, Hobbs, NM 88241-1980

DISTRICT II P.O. Drawer DD, Artesia, NM 88211-0719

DISTRICT III 1000 Rio Brazos Rd, Aztec, NM 87410

State of New Mexico Energy, Minerals and Natural Resources Department

Form C-117 A Revised 4-1-91

OIL CONSERVATION DIVISION

P.O. Box 2088 Santa Fe, New Mexico 87504-2088

File

Operator Transporter (2)

TANK CLEANING, SEDIMENT OIL REMOVAL, TRANSPORTATION OF MISCELLANEOUS HYDROCARBONS AND DISPOSAL PERMIT Operator or Owner RICE DAERATING Address 121 in TAYLOR HOBES N. M. 88241 Lease or Facility Name B-DSWD N-18 U.L. - Sec. - Twp. - Rge. OPERATION TO BE PERFORMED: Tank Cleaning Sediment Oil Removal Transportation of Miscellaneous Hydrocarbons Operator or Owner Representative authorizing work ERAIL MAXLEDE! Date Work to be Performed_ Volume 500RAL TANK CLEANING DATA Tank Number U. D. Officiales Volume Below Load Line WA Tank Type FIBERGASS SEDIMENT OIL OR MISCELLANEOUS HYDROCARBON DATA Sediment Oil from: Pit Cellar Other MISCELLANEOUS OIL Pipeline Station Crude Terminal Refinery Tank Bottoms From: Other* Catchings From: Gasoline Plant Gathering Lines Salt Water Disposal System Other* Pipeline Break Oil or Spill *Other (Explain)_____ 50 Bbls. **VOLUME AND DESTINATION:** Estimated Volume Field test volume of good oil _ Bbls. (Not required prior to Division approval) Destination (Name and Location of treating plant or other facility) Sundance Marker Sco) SMIRS N. E. DELOUINDATAN DIM. DA STATE **DESTRUCTION OF SEDIMENT OIL BY:** Burning Pit Disposal Use on Roads or firewalls Other (Explain)_ Location of Destruction Justification of Destruction **CERTIFICATION:** (APPLICATION MAY BE MADE BY EITHER OF THE FOLLOWING) I hereby certify that the infomation above is true and complete to the best of my knowledge and belief. Transporter NAVLASKY & OILFIELD SYEJKE TAKE Date OIL CONSERVATION DIVISION -DISTRIBUTION BY OCD Santa Fe A COPY OF THIS FORM MUST BE ON LOCATION DURING TANK CLEANING, REMOVAL OF SEDIMENT OIL OR MISCELLANEOUS HYDROCARBONS, AND MUST BE PRESENTED WITH TANK BOTTOMS, SEDIMENT OIL

OR MISCELLANEOUS HYDROCARBONS AT THE TREATING PLANT TO WHICH IT IS DELIVERED.



p. 1

Submit 5 copies to Appropriate District Office DISTRICT I P.O.Box 1980, Hobbs, NM 88241-1980 DISTRICT II

P.O. Drawer DD, Artesia, NM 88211-0719

State of New Mexico Energy, Minerals and Natural Resources Department

Form C-117 A Revised 4-1-91

OIL CONSERVATION DIVISION

P.O. Box 2088

PERMIT NO. <u>A-1419</u> 8

d Aming NIM 97410			D 77D	1.14	1198
,	,				
		_		_	_
MARATHON DIL	ComPany	Address	2, Bux 552	MIDLAND, IX	7970L
ie YATES FEDERAL	3 BATTERY	Loca	tion <u>E - SEC</u>	17- 1205- R2	28 <u>6</u>
O BE PERFORMED:				O.B. Bool Tap. Tigo.	
Tank Cleaning : Se	diment Oil Removal	Transportation e 'Misc	ellaneous Hydrocarb	ons	
Operator or Owner Representative au	thorizing work IERRY	MOCREMEIN			
Date Work to be Performed 27	SADUARY, 2004				
TANK CLEANING DATA TE	ınk Number <i>5/3 49</i>		Volume 500	, Bbl	
			Volume Below Load	Line	
Sediment Oil from:	it Cellar Othe	er			
MISCELLANEOUS OIL Tank Bottoms From: Pi	peline Station 🔲 Crude Ter	minal Refinery	Cother*		
Catchings From: Gasoline Plan	nt Gathering Lines	Salt Water E isposa	System	Other*	
Pipeline Break Oil or Spill					
*Other (Explain)					
D DESTINATION: E	stimated Volume 130	Bbls.	Field test volume of	good oil	_ 8bls.
Destination (Name and Location of	f treating plant or other facility				
/				_	Other
(Explain)	Buming	l'it i isposa	Use on R	hads or firewalls	Other
Location of Destruction			<u> </u>		
Justification of Destruction			· , ,		
•	•	,			<
Oumar		Trat enortes	IVINCLHSKI	SU WILFIELD	JORKINH
		Ital aporto	0 - 0 -	100 11 -	144 52000
Ву		Add uss	P. D Box 5	80 HOBBS, N.	1.4 8829
		Add uss Sign sture	DO BOX 5	(80 Hosas, N	. <u>4 882</u> 4
By		Add uss	P. O Box 5	Date / - S	7-04
By		Add viss	Do Box 5	Date / - S	. <u>4 882</u> 4
ByTitle		Add viss	P. D Box 5	Date / S	7-04
ByTitle		Add vssSign atureTitle	P. D Box 5	Date / - G	<u>7-04</u> 0 4 2004
By Title Date VATION DIVISION FORM MUST BE ON LOCATION D	Title	Add uss_A Sign ature_ Titl LINDA (BEOLOGICAL TECHI REMOVAL OF SEDIM	NELSON / PETROLE VICIAN ENTOILOR	Date / G FFB Distribution B' Santa Fe	<u>7-04</u> 0 4 2004
By Title Date VATION DIVISION	Title DURING TANK CLEANING, BE PRESENTED WITH TANI	Add tiss	NELSON / PETROLE VICIAN ENTOILOR	Date / - G	<u>7-04</u> 0 4 2004
	MARATHON DIC MARATHON DIC ME YATES FEDERAL OF SEPERFORMED: Tank Cleaning Separation of Separation of Destruction Date Work to be Performed 27. TANK CLEANING DATA Tank CLEANING DATA Tank CLEANING DATA Tank CLEANING DATA Tank Bottoms From: MISCELLANEOUS OIL Tank Bottoms From: Gasoline Plant Pipeline Break Oil or Spill *Other (Explain) DESTINATION: Explain Destination of Destruction Justification of Destruction Justification of Destruction [ON: (APPLICATION MAY BE Market) CON: (APPLICATION MAY BE Market) CON: (APPLICATION MAY BE Market)	A AZIEC, NM 87410 Santa FC, New Mexical NING, SEDIMENT OIL REMOVAL, TRANSPORTATION OF MARATHON OIL Company BE PERFORMED: Tank Cleaning Sediment Oil Removal Operator or Owner Representative authorizing work Terry Date Work to be Performed 27 SANIARY, 2004 TANK CLEANING DATA Tank Number 5/3 69 Tank Type STEEL WESSEDIMENT OIL OR MISCELLANEOUS HYDROCA Sediment Oil from: Pit Cellar Other MISCELLANEOUS OIL Tank Bottoms From: Gasoline Plant Gathering Lines Pipeline Break Oil or Spill *Other (Explain) DESTINATION: Estimated Volume 130 Destination (Name and Location of treating plant or other facility STATE H. G.W.W. 18 GASS ON OF SEDIMENT OIL BY: DISTINATION: Burning (Explain) Location of Destruction Justification of Destruction [ON: (APPLICATION MAY BE MADE BY EITHER OF THE Incertify that the information above is true and complete to the best of the certify that the information above is true and complete to the best of the certify that the information above is true and complete to the best of the certify that the information above is true and complete to the best of the certify that the information above is true and complete to the best of the certify that the information above is true and complete to the best of the certify that the information above is true and complete to the best of the certify that the information above is true and complete to the best of the certify that the information above is true and complete to the best of the certification of the certi	NING, SEDIMENT OIL REMOVAL, TRANSPORTATION OF MISCELLAN EOUS MARATHON OIL COMPANY Address DE PERFORMED: Tank Cleaning Sediment Oil Removal Transportation of Misco Operator or Owner Representative authorizing work Terry Morreact of Date Work to be Performed 27 Sangary 2004 TANK CLEANING DATA Tank Number 5/349 Tank Type Steek Well And SEDIMENT OIL OR MISCELLANEOUS HYDROCARBON DATA Sediment Oil from: Pit Cellar Other MISCELLANEOUS OIL Tank Bottoms From: Gasoline Plant Gathering Lines Salt Water Disposal Pipeline Break Oil or Spill *Other (Explain) DESTINATION: Estimated Volume 130 Bbls. Destination (Name and Location of treating plant or other facility) Shall Market Control of Destruction Justification of Destruction below is true and complete to the best of my knowledge at J believer the part of the policy of the	A AZIEC, NM 87410 SANTA FC, New Mexico 87504-2(88 PER INING, SEDIMENT OIL REMOVAL, TRANSPORTATION OF MISCELLAN EOUS HYDROCARBON MARATHON DIL Company Address Lo. Box 552 Location E - Sec. DE PERFORMED: X Tank Cleaning Sediment Oil Removal Transportation of Miscellaneous Hydrocarb Operator or Owner Representative authorizing work Terry Mogrefice 1 Date Work to be Performed 27 SANLARY 2004 TANK CLEANING DATA Tank Number 5/3 49 Volume SOC SEDIMENT OIL OR MISCELLANEOUS HYDROCARBON DATA Sediment Oil from: Pit Cellar Other MISCELLANEOUS OIL Tank Bottoms From: Pipeline Station Crude Terminal Refinery Other Catchings From: Gasoline Plant Gathering Lines Salt Water Disposal System Pipeline Break Oil or Spill *Other (Explain) DESTINATION: Estimated Volume 13 C Bbls. Field test volume of Not requires DESTINATION: Burning Pit 1 risposal Use on Referring the formation of Destruction Justification of Destruction Justification of Destruction Justification of Destruction Justification above is true and complete to the best of my knowledge at 1 belief. Owner Transporter MacLAS Ket Descript that the information above is true and complete to the best of my knowledge at 1 belief. Owner Transporter MacLAS Ket	SANTA FC, Now Mexico 87504-2(88 PERMIT NO

DISTRICT I

+ Submit 5 copies to Appropriate District Office

P.O.Box 1980, Hobbs, NM 88241-1980

maclaskey oilfield servic 505 393 1455

State of New Mexico

Energy, Minerals and Natural Resources Department 6 9 2004

Form C- 17 A Revised · -1-91

p.2

DISTRICT II P.O. Drawer DD, Anesia, NM 88211-0719

P.O. Box 2088

OIL CONSERVATION DIVISION CONSERVATION

DISTRICT III 1000 Rio Brazos Rd, Aztec, NM 87410

Santa Fe, New Mexico 87504-2088

DIVISION A-14111

TANK CLE	EANING, SEDIMENT OIL REMOVAL, TRANSPORTATION OF MISCELLAN EOUS HYDROCARBONS AND DISPOSAL PEF MIT
Operator or Owner_	MARATHON OIL COMPANY Address PO. Box 552 MIDLAND, TX 19702
Lease or Facility Nan	me VATES FEOBLAL 3 BATTERY LOCATION E - 17 - T205-R296
OPERATION T	U.L Sec Twp Rge. TO BE PERFORMED: Tank Cleaning Sediment Oil Removal Transportation c Miscellaneous Hydrocarbons
	Operator or Owner Representative authorizing work TERRY MOORE HEAD
	Date Work to be Performed JANUARY 13, 2004
	TANK CLEANING DATA Tank Number Volume 500 Bb1
	Tank Type STEEL WELDED Volume Below Load Line SEDIMENT OIL OR MISCELLANEOUS HYDROCARBON DATA
	Sediment Oil from: Pit Cellar Other
	MISCELLANEOUS OIL Tank Bottoms From: Pipeline Station Crude Terminal Re inery Cother*
	Catchings From: Gasoline Plant Gathering Lines Salt Water D sposal System Other*
	Pipeline Break Oil or Spill
	*Other (Explain)
VOLUME ANI	DDESTINATION: Estimated Volume 130 Bbls. Field test volume of good oil 1 bls. (Not required prior to Division approval)
	Destination (Name and Location of treating plant or other facility) SUNDANCE SERVICES ON STATE YWY 18 EAST OF EUNICE, NM
DESTRUCTIO	ON OF SEDIMENT OIL BY: Burning Pit D: sposal Use on Roads or firewalls Other (Explain)
	Location of Destruction
	Justification of Destruction
	TON: (APPLICATION MAY BE MADE BY EITHER OF THE FOLLOWING) certify that the infomation above is true and complete to the best of my knowledge and belief.
	Owner Trans writer MACLASKEY OINFIELD SER'ILES,
	By Addre is P.O. Box 580 HOBBS, NM 887
	TitleSigna are Jan h
	Date
OIL CONSER	LINDA NELSON GEOLOGICAL / PETROLEUM FFB 0 4 2004
Approved By	Title TECHNICIAN Date Distribution BY Q D
MISCELLANEOUS	FORM MUST BE ON LOCATION DURING TANK CLEANING, REMOVAL OF SI DIMENT OIL OR DIS HYDROCARBONS, AND MUST BE PRESENTED WITH TANK BOTTOMS, SEI IMENT OIL EOUS HYDROCARBONS AT THE TREATING PLANT TO WHICH IT IS DELIVER 3D. Operator Tradsporter 2)

+

DISTRICT III



505 393 1455

+ Submit 5 copies to Appropriate District Office DISTRICT I P.O.Box 1980, Hobbs, NM 88241-1980 DISTRICT II

P.O. Drawer DD, Artesia, NM 88211-0719

1000 Rio Brazos Rd, Aztec, NM 87410

State of New Mexico Energy, Minerals and Natural Resources Department

Form C-I17 A Revised 4-1-91

OIL CONSERVATION DIVISION

P.O. Box 2088

Santa Fe, New Mexico 87504-2038

PERMIT NO. A-1417,2

TANK CLEANING, SEDIMENT OIL REMOVAL, TRANSPORTATION OF MISCELLAN :OUS HYDROCARBONS AND DISPOSAL PER AIT
Operator or Owner MARATHON OIL COMPANY Address 1.0. Box 552 MIDLAND, TX 79702
Lease or Facility Name WILLIAMSON FEDERAL #5 Location SEC 15-T205-R29E
OPERATION TO BE PERFORMED: Tank Cleaning Sediment Oil Removal Transportation of Miscellaneous Hydrocarbons
Operator or Owner Representative authorizing work TERRY MODRIEK (SAD)
Date Work to be Performed JANUARY 14, 200 \$
TANK CLEANING DATA Tank Number /882 Volume 300 Bb/
Tank Type STEEL WELDED Volume Below Load Line
Sediment Oil from: Pit Cellar Other
MISCELLANEOUS OIL Tank Bottoms From: Pipeline Station Crude Terminal Ref nery Cother*
Catchings From: Gasoline Plant Gathering Lines Salt Water Di posal System Other*
Pipeline Break Oil or Spill
*Other(Explain)
VOLUME AND DESTINATION: Estimated Volume 130 Bbls. Field test volume of good oil I bls. (Not required prior to Division approval)
Destination (Name and Location of treating plant or other facility) SUNDINCE FACILITY ON HWY 13
EAST OF EUNICE, NM
DESTRUCTION OF SEDIMENT OIL BY: Burning Pit Di posal Use on Roads or firewalls Other (Explain)
Location of Destruction
Justification of Destruction
CERTIFICATION: (APPLICATION MAY BE MADE BY EITHER OF THE FOLLOWING) I hereby certify that the infomation above is true and complete to the best of my knowledge and relief.
OwnerTransj order MACLASKEY DILFIELD SERVICES, TWO
By Addre : P.D. Box 580 Morses, NM (1824)
Title Signat me for faith.
Date
OIL CONSERVATION DIVISION LINDA NELSON GEOLOGICAL / PETROLEUM FEB 0 4 2004
Approved By TitleTECHNICIAN DISTRIBUTION BY O. D.
A COPY OF THIS FORM MUST BE ON LOCATION DURING TANK CLEANING, REMOVAL OF SE DIMENT OIL OR MISCELLANEOUS HYDROCARBONS, AND MUST BE PRESENTED WITH TANK BOTTOMS, SECIMENT OIL OR MISCELLANEOUS HYDROCARBONS AT THE TREATING PLANT TO WHICH IT IS DELIVER ID. Operator Transporter 2)

P.O.Box 1980, Hobbs, NM 88241-1980

State of New Mexico Energy, Minerals and Natural Resources Department

Form C-117 A Revised 4-1-91

Transporter (2)

DISTRICT II

P.O. Drawer DD, Artesia, NM 88211-0719

DISTRICT III

1000 Rio Brazos Rd, Aztec, NM 87410

OIL CONSERVATION DIVISION

P.O. Box 2088

Santa Fe, New Mexico 87504-2088

PERMIT NO. H-26806

TANK CLEA	NING, SEDIMENT OIL REMOVAL, TRANSPORTATION OF	MISCELLANEOUS HYDROCARBONS A	ND DISPOSAL PERMIT
Operator or Owner	CROWN QUEST	Address 105 E. AVENUE	KERMIT, TX 79745
Lease or Facility Nam	Ran C	Location 3 E C 3 / 7/6	
OPERATION TO	D BE PERFORMED: [X] Tank Cleaning	U.L. Transportation of Miscellaneous Hydrocarbons	- Sec Twp Rge.
	Operator or Owner Representative authorizing work JERR		
		COWAN	
	TANK CLEANING DATA Tank Number 21147	Volume_ 400	
	Tank Type (DELDE) SEDIMENT OIL OR MISCELLANEOUS HYDROCAR	Volume Below Load Line_	JOBALS
	Sediment Oil from: Pit Cellar Other		
	MISCELLANEOUS OIL Tank Bottoms From: Pipeline Station Crude Term	ninal 🗌 Refinery 🔲 Other*	
	Catchings From: Gasoline Plant Gathering Lines	Salt Water Disposal System Othe	er*
	Pipeline Break Oil or Spill		
	*Other (Explain)		
		·	
VOLUME AND	DESTINATION: Estimated Volume	Bbls. Field test volume of good (Not required prior to SUNDANCE PARARO F	Division approval)
	Huy 18 N. E. DF EUNICE, NM		,
DESTRUCTIO	N OF SEDIMENT OIL BY: Burning (Explain)	Pit Disposal Use on Roads o	r firewalls Other
	Location of Destruction		
	Justification of Destruction		
	ON: (APPLICATION MAY BE MADE BY EITHER OF THE FO		
	Owner	Transporter MACLASKEY O	LFIELD SERVICE
	Ву	^ ^	HOBBS NM 8824
	Title	Signature Areas of	
	Date	Title Field Roll	Date 1/3/04
OIL CONSERV	ATION DIVISION.		
Approved By	Jula Williams Tile / M	gmb (inal Date_	2-3-04 DISTRIBUTION BY OCD
MISCELLANEOUS	ORM MUST BE ON LOCATION DURING TANK CLEANING, RI HYDROCARBONS, AND MUST BE PRESENTED WITH TANK OUS HYDROCARBONS AT THE TREATING PLANT TO WHICH	BOTTOMS, SEDIMENT OIL	Santa Fe File Operator

State of New Mexico Energy, Minerals and Natural Resources Department

Form C-117 A Revised 4-1-91

P.O.Box 1980, Hobbs, NM 88241-1980

<u>DISTRICT II</u>

P.O. Drawer DD, Antesia, NM 88211-0719

OIL CONSERVATION DIVISION
P.O. Box 2088

DISTRICT III
1000 Rio Brazos Rd, Aztec, NM 87410

P.O. Box 2088 Santa Fe, New Mexico 87504-2088 PERMIT NO. H-26807

Operator
Transporter (2)

TANK CLEANING, SEDIMENT OIL REMOVAL, TRANSPORTATION	N OF MISCELLANEOUS HYDROCARBONS AND DISPOSAL PERMIT
Operator or Owner ChawlouesT	Address 105 E. AUE. KERMIT, TX 79745
Lease or Facility Name LANEY "A" LEASE	Location_SEC 307/83 R39E
OPERATION TO BE PERFORMED: [] Tank Cleaning	U.L Sec Twp Rge. Transportation of Miscellaneous Hydrocarbons
Operator or Owner Representative authorizing work	RY COWAN
Date Work to be Performed 2-3/1-4-6	, .
TANK CLEANING DATA Tank Number 4600	Volume_ 500 BBL
Tank Type Life Local SEDIMENT OIL OR MISCELLANEOUS HYDROG	Volume Below Load Line 33866
Sediment Oil from: Pit Cellar (Diher
MISCELLANEOUS OIL Tank Bottoms From: Pipeline Station Crude	Terminal Refinery Other*
Catchings From: Gasoline Plant Gathering Lines	Salt Water Disposal System Other*
Pipeline Break Oil or Spill	
*Other (Explain)	
5 miles N.E. OF EUDICES M. D.D.	(Not required prior to Division approval) lity) 5 (WALLE PARADO = CALADO =
DESTRUCTION OF SEDIMENT OIL BY: Burnin (Explain)	g Pit Disposal Use on Roads or firewalls Other
Location of Destruction	
Justification of Destruction	
CERTIFICATION: (APPLICATION MAY BE MADE BY EITHER OF THE I hereby certify that the infomation above is true and complete to the best of the complete to the co	of my knowledge and belief.
Owner	Transporter MANASKEY'S OUFFELD STRUCE THE. Address P.O. SOX 580 Holls J.M. 88241
By	
Title	Signature Agency 31 . Res
Date	Date 4,504
OIL CONSERVATION DIVISION Approved By The William Title	Mgm J aval. Date 2-3-04
A COPY OF THIS FORM MUST BE ON LOCATION DURING TANK CLEANING MISCELLANEOUS HYDROCARBONS, AND MUST BE PRESENTED WITH TA OR MISCELLANEOUS HYDROCARBONS AT THE TREATING PLANT TO WH	NK BOTTOMS, SEDIMENT OIL File



District I 1625 N. French Dr., Hobbs, NM 88240 District II 811 South First, Artesia, NM 88210 District III 1000 Rio Brazos Road, Aztec, NM 87410 District IV 2040 South Pacheco, Santa Fe, NM 87505

State of New Mexico Energy Minerals and Natural Resources

Form C-117 A Revised March 17, 1999

Oil Conservation Division 2040 South Pacheco Santa Fe, NM 87505 Submit 5 Copies to Appropriate District Office

Operator
Transporter (2)

PERMIT NO.

TANK CLEANING, SEDIMENT OIL REMOVAL, TRANSPORTATION OF MISCELLANEOUS HYDROCARBONS AND DISPOSAL PERMIT
Operator or Owner Conoco / Phillips Address PO Bx 180 Malyamar NM 88
Operator or Owner Conoco / Phillips Address PD Bx 180 Malamar NM 883 Lease or Facility Name Cabin Lake Water Inj Station Location S2-T225-R30E U.LSecTwp Rge.
OPERATION TO BE PERFORMED: Tank Cleaning Sediment Oil Removal Transportation of Miscellaneous Hydrocarbons
Operator or Owner Representative authorizing work Mark Bishop
Date Work to be Performed 1-23-04 TANK CLEANING DATA Tank Number Prod Water Volume 1300
Tank Type Welded F/B Volume Below Load Line 66 SEDIMENT OIL OR MISCELLANEOUS HYDROCARBON DATA
Sediment Oil from: Pit Cellar X Other
MISCELLANEOUS OIL Tank Bottoms From: Pipeline Station Crude Terminal Refinery Other*
Catchings From: Gasoline Plant Gathering Lines Salt Water Disposal System Other*
Pipeline Break Oil or Spill
*Other (Explain) Routine Cleaning
VOLUME AND DESTINATION: Estimated Volume/3 OBbls. Field test volume of good oilBbls. (Not required prior to Division approval)
Destination (Name and Location of treating plant or other facility) Sundance SWD
Eunice SM DESTRUCTION OF SEDIMENT OIL BY: Burning Pit Disposal Use on Roads or firewalls Other
(Explain)
Location of Destruction
Justification of Destruction
CERTIFICATION: (APPLICATION MAY BE MADE BY EITHER OF THE FOLLOWING) I hereby certify that the information above is true and complete to the best of my knowledge and belief.
Owner Conoco / Phillips Transporter Pool Company
By Mark Bishop Address 3221 West Co Rd Hobbs
Title CO Rep Signature Kandy Daeso
Date 1-22-04 Title Supervisor Date 1-22-04
OIL CONSERVATION DIVISION
Approved By Thila Millians Title Nephllua Date 1-22-04
DISTRIBUTION BY OCD
A COPY OF THIS FORM MUST BE ON LOCATION DURING TANK CLEANING, REMOVAL OF SEDIMENT OIL OR MISCELLANEOUS HYDROCARBONS, AND MUST BE PRESENTED WITH TANK BOTTOMS, SEDIMENT OIL OR MISCELLANEOUS HYDROCARBONS AT THE TREATING BY ANT TO WHICH IT IS DELIVEDED.



District I 1625 N. French Dr., Hobbs, NM 88240 District II 811 South First, Artesia, NM 88210 District III 1000 Rio Brazos Road, Aztec, NM 87410 District IV 2040 South Pacheco, Santa Fe, NM 87505

State of New Mexico Energy Minerals and Natural Resources

Form C-117 A Revised March 17, 1999

Oil Conservation Division 2040 South Pacheco Santa Fe, NM 87505 Submit 5 Copies to Appropriate District Office

Operator
Transporter (2)

PERMIT NO. <u>#1-26765</u>

TANK CLEANING, SEDIMENT OIL REMOVAL, TRANSPORTATION OF MISCELLANEOUS HYDROCARBONS AND DISPOSAL PERMIT
Operator or Owner Conoco Phillips Address PO Bx 180 Malyamar NM 883 Lease or Facility Name Cabin Lake Water Inj Station Location S2-T225-R30E U.L Sec Twp Rge.
Lease or Facility Name Cabin Lake Water Inj Station Location S2-7225-R30E
OPERATION TO BE PERFORMED: ☐ Tank Cleaning ☐ Sediment Oil Removal ☐ Transportation of Miscellaneous Hydrocarbons
Operator or Owner Representative authorizing work Mark Bishop
Date Work to be Performed 1-23-04 TANK CLEANING DATA Tank Number Prod Water Volume 1300
Tank Type Welded F/B Volume Below Load Line 66 SEDIMENT OIL OR MISCELLANEOUS HYDROCARBON DATA
Sediment Oil from: Pit Cellar X Other
MISCELLANEOUS OIL Tank Bottoms From: Pipeline Station Crude Terminal Refinery Other*
Catchings From: Gasoline Plant Gathering Lines Salt Water Disposal System Other*
Pipeline Break Oil or Spill *Other (Explain) Routine Cleaning
<u>VOLUME AND DESTINATION:</u> Estimated Volume/30Bbls. Field test volume of good oilBbls. (Not required prior to Division approval)
Destination (Name and Location of treating plant or other facility) Sundance SWD
Eunice SM DESTRUCTION OF SEDIMENT OIL BY: Burning Pit Disposal Use on Roads or firewalls Other
(Explain) Location of Destruction
Justification of Destruction
CERTIFICATION: (APPLICATION MAY BE MADE BY EITHER OF THE FOLLOWING) I hereby certify that the information above is true and complete to the best of my knowledge and belief.
Owner Conoco / Phillips Transporter POOI Company
By Mark Bishop Address 3221 West Co Rd Hobbs
Title Co Rep Signature Randy Davis
Date 1-22-04 Title Supervisor Date 1-22-04
OIL CONSERVATION DIVISION Approved By Thela Williams Title Mentillean Date 1-22-04
DISTRIBUTION BY OCD
A COPY OF THIS FORM MUST BE ON LOCATION DURING TANK CLEANING, REMOVAL OF SEDIMENT OIL OR Santa Fe
MISCELLANEOUS HYDROCARBONS, AND MUST BE PRESENTED WITH TANK BOTTOMS, SEDIMENT OIL OR MISCELLANEOUS HYDROCARBONS AT THE TREATING PLANT TO WHICH IT IS DELIVERED.

- Submit 5 copies to Appropriate District Office **DISTRICT I**

P.O.Box 1980, Hobbs, NM 88241-1980

DISTRICT II

P.O. Drawer DD, Artesia, NM 88211-0719

DISTRICT III 1000 Rio Brazos Rd, Aztec, NM 87410

State of New Mexico Energy, Minerals and Natural Resources Department

OIL CONSERVATION DIVISION

P.O. Box 2088

Form C-117 A Revised 4-1-91

File

Operator Transporter (2)

Santa Fe, New Mexico 87504-2088 PERMIT NO TANK CLEANING, SEDIMENT OIL REMOVAL, TRANSPORTATION OF MISCELLANEOUS HYDROCARBONS AND DISPOSAL PERMIT Address 1240. 74460k HOBBS, D. N. 68240 Operator or Owner RICE OPERATING Lease or Facility Name HOBBS SUD WEILE -15 OPERATION TO BE PERFORMED: Tank Cleaning Sediment Oil Removal Transportation of Miscellaneous Hydrocarbons Operator or Owner Representative authorizing work CRAIL MAXWELL Date Work to be Performed_____ TANK CLEANING DATA Tank Number_ Volume Tank Type RED WOOD Volume Below Load Line____ SEDIMENT OIL OR MISCELLANEOUS HYDROCARBON DATA Sediment Oil from: Pit Cellar Other MISCELLANEOUS OIL Tank Bottoms From: Other* Catchings From: Gasoline Plant Gathering Lines Salt Water Disposal System Other* Pipeline Break Oil or Spill *Other (Explain)___ Estimated Volume 400 Bbls. **VOLUME AND DESTINATION:** Field test volume of good oil Bbls. (Not required prior to Division approval) Destination (Name and Location of treating plant or other facility) Judiant /ARABO Swill. 5 Miles D. E. OF FUNICE D. MI **DESTRUCTION OF SEDIMENT OIL BY:** Burning Pit Disposal Use on Roads or firewalls Other (Explain)_ Location of Destruction _ Justification of Destruction_ **CERTIFICATION:** (APPLICATION MAY BE MADE BY EITHER OF THE FOLLOWING) I hereby certify that the infomation above is true and complete to the best of my knowledge and belief. Transporter MACHASKEYS DILFIELD SERVICE INC. By___ Date_ OIL CONSERYATION DIVISION DISTRIBUTION BY OCD Santa Fe A COPY OF THIS FORM MUST BE ON LOCATION DURING TANK CLEANING, REMOVAL OF SEDIMENT OIL OR

MISCELLANEOUS HYDROCARBONS, AND MUST BE PRESENTED WITH TANK BOTTOMS, SEDIMENT OIL

OR MISCELLANEOUS HYDROCARBONS AT THE TREATING PLANT TO WHICH IT IS DELIVERED.

District I 1625 N. French Dr., Hobbs, NM 88240

District II 1301 W. Grand Avenue, Artesia, NM 88210 District III

1220 S. St. Francis Dr., Sonta Fe. NM 87505

1000 Rio Brazus Road, Astes, NM \$7410

District IV



7-485 P.03/03 Job-526

State of New Mexico
Energy Minerals and Natural Resources

Form C-117 A Revised June 10, 2003

Submit 5 Copies to Appropriate District Office

Oil Conservation Division 1220 South St. Francis Dr. Santa Fe, NM 87505

PERMIT NO. H - 26731

TANK CLEANING, SEDIMENT OIL REMOVAL, TRANSPORTATION O OPERATOR OWNER OPERATOR OF OWNER	F MISCELLANEOUS HYDROCARBONS AN	id disposal permit
Lease or Pacility Name SYLVESTER JOHNSON TANK		NE 14 SEC 8 T.
OPERATION TO BE PERFORMED: Tank Cleaning Sediment Oil Removal		oc Twp Rgt. 5-R 3
Operator or Owner Representative authorizing work Dute Work to be Performed TANK CLEANING DATA Tank Number 1089	78 (WEST)	
Tank Type 500 K SEDIMENT OIL OR MISCELLANEOUS HYDROCAL	REON DATA Volume Helow Load Line REON DATA	. 20 BBLS
Sediment Oil from: Pr Cellar Other MISCELLANEOUS OIL Tank Bottoms From: Papeline Status Conde Term	nina) [] Rothery [Other a	· .
	Sult Water Disposal System Oxiter*	
——————————————————————————————————————	15 From OIL PRODUC	CTION
VOLUME AND DESTINATION: Estimated Volume	Bbis. Pield nest volume of good o	Bbis.
	Pit Disposal Use on Roads or firewa	EUNICE NA
Location of Destruction		
Justification of Destruction		
CERTIFICATION: (APPLICATION MAY BE MADE BY EITHER I hereby certify that the information above is true and complete to the best of n	R OF THE FOLLOWING) by knowledge and ballof.	
OWNER (ORFAT WESTERN	Transporter TFH	
BY RICHARD CHORTE	Address 2904 W. N.	PARLAND
THE KRODOCTION SUPERVISOR	Signature Olfa Fueu	EAR
F-mail Address	5-mail Address	
Date 1-14.03	Title SALESMAN	Date 1-14-03
OIL CONSERVATION DIVISION Approved By Finla Mulliarne Title M	gm and Da	
A COPY OF THIS FORM MUST BE ON LOCATION DURING TANK CLEANING MISCELLANEOUS HYDROCARBONS, AND MUST BE PRESENTED WITH TAN MISCELLANEOUS HYDROCARBONS AT THE TREATING PLANT TO WHICH	ik bottoms, sediment oil or	DISTRIBUTION BY OCD Santa Fe Hile Operator Transportor (2)

District I 1625 N. French Dr., Hobbs, NM 88240 District II 811 South First, Artesia, NM 88210 District III 1000 Rio Brazos Road, Aztec, NM 87410 District IV 2040 South Pacheco, Santa Fe, NM 87505

State of New Mexico Energy Minerals and Natural Resources

Form C-117 A Revised March 17, 1999

Oil Conservation Division 2040 South Pacheco Santa Fe, NM 87505 Submit 5 Copies to Appropriate District Office

Operator
Transporter (2)

PERMIT NO. H - 26684

TANK CLEANING, SEDIMENT OIL REMOVAL, TRANSPORTATION OF MISCELLANEOUS HYDROCARBONS AND DISPOSAL PERMIT
Operator or Owner Conoco / Phillips Address Maliamor N.M.
Lease or Facility Name James E upper Battery Location Sec 11 T225 - 230 E U.L SecTwp Rge.
OPERATION TO BE PERFORMED: Tank Cleaning Sediment Oil Removal Transportation of Miscellaneous Hydrocarbons
Operator or Owner Representative authorizing work work bishop
Date Work to be Performed 1-5-04 TANK CLEANING DATA Tank Number Heater Treater Volume
Tank Type Volume Below Load Line SEDIMENT OIL OR MISCELLANEOUS HYDROCARBON DATA
Sediment Oil from: Pit Cellar X Other
MISCELLANEOUS OIL Tank Bottoms From: Pipeline Station Crude Terminal Refinery Catchings From: Gasoline Plant Gathering Lines Salt Water Disposal System Other*
Pipeline Break Oil or Spill
*Other (Explain) Routine Heater Cleaning
VOLUME AND DESTINATION: Estimated VolumeBbls. Field test volume of good oilBbls. (Not required prior to Division approval)
Destination (Name and Location of treating plant or other facility) Sundance Disposal Eunice Dim.
DESTRUCTION OF SEDIMENT OIL BY: Burning Pit Disposal Use on Roads or firewalls Other
DESTRUCTION OF SEDIMENT OIL BY: Burning Pit Disposal Use on Roads or firewalls Other (Explain)
(Explain)
(Explain)
Location of Destruction Justification of Destruction CERTIFICATION: (APPLICATION MAY BE MADE BY EITHER OF THE FOLLOWING) I hereby certify that the information above is true and complete to the best of my knowledge and belief.
Location of Destruction Justification of Destruction CERTIFICATION: (APPLICATION MAY BE MADE BY EITHER OF THE FOLLOWING) I hereby certify that the information above is true and complete to the best of my knowledge and belief.
(Explain) Location of Destruction Justification of Destruction CERTIFICATION: (APPLICATION MAY BE MADE BY EITHER OF THE FOLLOWING) I hereby certify that the information above is true and complete to the best of my knowledge and belief. Owner Conceptifics Transporter Pool Trucking Co.
(Explain) Location of Destruction Justification of Destruction CERTIFICATION: (APPLICATION MAY BE MADE BY EITHER OF THE FOLLOWING) I hereby certify that the information above is true and complete to the best of my knowledge and belief. Owner Concerphillips Transporter Pool Trucking Co. By mark dishop Address 3221 west Co Rd Hobbs N.m.
(Explain) Location of Destruction Justification of Destruction CERTIFICATION: (APPLICATION MAY BE MADE BY EITHER OF THE FOLLOWING) I hereby certify that the information above is true and complete to the best of my knowledge and belief. Owner Conocophillips Transporter Pool Trucking Co. By mark Bishop Address 3221 west Co Rd Hobbs W.m. Title Company Rep. Signature Long May 201
(Explain) Location of Destruction Justification of Destruction CERTIFICATION: (APPLICATION MAY BE MADE BY EITHER OF THE FOLLOWING) I hereby certify that the information above is true and complete to the best of my knowledge and belief. Owner Conceophillips Transporter Pool Trucking Co. By mark Bishop Address 3221 west Co Rd Hobbs N.m. Title Company Rep. Signature John May BE MADE BY EITHER OF THE FOLLOWING) I hereby certify that the information above is true and complete to the best of my knowledge and belief. Signature John May BE MADE BY EITHER OF THE FOLLOWING) Transporter Pool Trucking Co. By mark Bishop Title Company Rep. Date 1-5-04
(Explain) Location of Destruction Justification of Destruction CERTIFICATION: (APPLICATION MAY BE MADE BY EITHER OF THE FOLLOWING) I hereby certify that the information above is true and complete to the best of my knowledge and belief. Owner Conocophillips Transporter Pool Trucking Co. By mark Bishop Address 3221 west Co Rd Hobbs A.m. Title Company Rep. Signature Loky Mouclas Date 1-5-04 OIL CONSERVATION DIVISION Approved By Mad Mulleum Title Mant Qual Date 1-5-04 DISTRIBUTION BY OCD
(Explain) Location of Destruction Justification of Destruction CERTIFICATION: (APPLICATION MAY BE MADE BY EITHER OF THE FOLLOWING) I hereby certify that the information above is true and complete to the best of my knowledge and belief. Owner Concerptillips Transporter Pool Trucking Co. By mark Bistop Address 3231 west Co Rd Hobbs N.m. Title Company Rep. Date 1-3-04 OIL CONSERVATION DIVISION Approved By Anda Mullian Title Man Qual Date 1-5-04

DISTRICT I

P.O.Box 1980, Hobbs, NM 88241-1980

DISTRICT II

P.O. Drawer DD, Antesia, NM 88211-0719

DISTRICT III
1000 Rio Brazos Rd, Aztec, NM 87410

State of New Mexico Energy, Minerals and Natural Resources Department

Form C-117 A Revised 4-1-91

OIL CONSERVATION DIVISION

P.O. Box 2088

Santa Fe, New Mexico 87504-2088

PERMIT NO. H-26700

U Operator

Transporter (2)

TANK CLE	ANING, SEDIMEN	Γ OIL REMOVAL, Τ	RANSPORTATION O	F MISCELLAN	NEOUS HYDRO	CARBONS	AND DISPOSAL P	ERMIT
Operator or Owner_	DEVON	ENERGY PR	OBUCTION	Address_	P.O. Box	250	ARTESIA, NI	M 8821
Lease or Facility Na		Dear Bus			Location Sec	3, T/6	L Scc Twp Rge	
OPERATION T	O BE PERFORM Tank Cl		nt Oil Removal	Transportation of	of Miscellaneous H	Iydrocarbons	500 1 wp 1 go.	•
	Operator or Owner l	Representative authoriz	ting work MERIC	Lewis			,	
	Date Work to be Peri	formed 7 JA	N,2004					
	TANK CLEAN	NG DATA Tank Nu	umber Steek		Volume	500	500 15	0
	SEDIMENT OI	Tank Ty L OR MISCELLA I	/pc NEOUS HYDROCAI	RBON DATA		low Load Line		<u></u> .
	Sediment Oil from	: Pit	Cellar Other	r				
	MISCELLANE Tank Bottoms From		: Station	minal 🗌 R	efinery [Other*		
	Catchings From:	Gasoline Plant	Gathering Lines	Salt Water D	Disposal System	Ot	her*	
	Pipeline Break Oil	or Spill						
	*Other (Explain)_							
VOLUME AN	DESTINATIO		ed Volume <u>300</u>) Sur	_ 1	olume of good (Not required prio	d oil r to Division approval)	Bbls.
DESTRUCTIO	ON OF SEDIME (Explain)	NT OIL BY:	☐ Burning	Pit I	Disposal [Use on Roads	or firewalls	Other
	Location of Destru	ction						····
	Justification of Des	truction						
			BY EITHER OF THE Fo		d belief.			
	Owner	<u></u>		Tran	sponer MACL	ASKEY	DINFIELD SO	FRUIC E
	Ву			Addı	ress P. D. Burk	580	HOBBS, NM	88241
	Tide			Sign	ature John	Tugl	on	
	Date			Title	Sules	Je -	Date	7-03
OIL CONSER Approved By	vation divis	<u>ION</u> Neile am	Title JA	gnt C	wol.	Date_	1-7-04	# BY OCD]
MISCELLANEOU:	S HYDROCARBONS	S, AND MUST BE PRE	G TANK CLEANING, R ESENTED WITH TANK ING PLANT TO WHICH	BOTTOMS, SE	EDIMENT OIL	OR	Santa Fc File	

Submit S copies to Appropriate District Office

DISTRICTI P.O.Box 1980, Hobbs, NM 88241-1980 State of New Mexico
Energy, Minerals and Natural Resources Department

Form C-117 A Revised 4-1-9:

DISTRICT II

P.O. Drawer DD, Artesia, NM 88211-0719

DISTRICT III 1000 Rio Brazos Rd, Azzec, NM 87410

OIL CONSERVATION DIVISION

P.O. Box 2088

Santa Fc. New Mexico 87504-2088

PERMIT NO. H-26719

TANK CLEA	NING, SEDIMEI	NT OIL REMOVA	al, transport	ATION OF MIS	SCELLANEOUS	HYDROCARBO	ONS AND DISP	OSAL PERMIT
Operator or Owner (Concro	Phillips	<u> </u>		Address	aliamor	NM	<u> </u>
Lease or Facility Name	21.7	/	'y 2		Locati	on <u>\$27-</u>	T175 -	R 33 E
OPERATION TO	BE PERFOR		z. diment Oil Removal	Trans	ponuion of Misce	llancous Hydroca	U.L Sec To	wp Rge.
	Operator or Owne	:Representative su	thorizing work	Mark	Bishop			
	Date Work to be Pe	nformed /-	13-04		· · · · · · · · · · · · · · · · · · ·			
	TANK CLEAN	VING DATA TE	nk Number <u>P/w</u>	Tank - T	est Tank v	olume <i>50</i>	O BBUS	210 BBL
	SEDIMENT O		nk Type <u>Weld</u> LLANEOUS HYI		N DATA	olume Below Loz	d Line33	15
•	Sediment Oil from	n: 🔲 Pir	Cellar [Other				
	MISCELLAN Tank Bonoms Fr		eline Station 🔲 (Crude Terminal	Relinery	Other	•	
	Catchings From:	Gasoline Plan	a Gathering L	ines 🔲 Sa	lı Water Disposal S	System Z	Other*	•
	Pipeline Break Oi	l or Spill 🔲						
	Other (Explain)_	Routi	ne Clea	aning	,			
VOLUME AND		e and Location of	timated Volume			•	ed print to Division app	Bbis.
DESTRUCTION	N OF SEDIME (Explain)	NT OIL BY:		Burning [Pit Disposal	Use on R	loads or firewalls	Other
,	Location of Destr	action					·	
	Justification of De	straction						
ERTIFICATIO			ADE BY EITHER C			· ·		
•		oco Y	hillips		Transponer	Tool	Co Tex	
	By //lar)	K Rish	op		Address	221 We	esT Co R	A Hobbs A
•	Title_ <u>Co</u>	Kep 2-04			Signature	Kandy	<u>Dav'</u>	1-12-04
	 		······································		Tide.	C/ 01301	D1	E_/
proved By	had in M	<u> </u>	,	Man	$\int \int \int \int d^3x dx$. 0	1 - 1	2-04
	THE PY	illiams	Titi	je	- Cura	<u> </u>	Date	<u> </u>

RINESCELLANEOUS HYDROCARBONS AT THE TREATING PLANT TO WHICH IT IS DELIVERED.

"District I"
1625 N. French Dr., Hobbs, NM 88240
District II
811 South First, Artesia, NM 88210
District III
1000 Rio Brazos Road, Aztec, NM 87410
District IV

2040 South Pacheco, Santa Fe, NM 87505

State of New Mexico Energy Minerals and Natural Resources

Form C-117 A Revised March 17, 1999

Oil Conservation Division 2040 South Pacheco Santa Fe, NM 87505 Submit 5 Copies to Appropriate District Office

Operator
Transporter (2)

PERMIT NO. H -2662

TANK CLEANING, SEDIMENT OIL REMOVAL, TRANSPORTATION OF MISCELLANEOUS HYDROCARBONS AND DISPOSAL PERMIT
Operator or Owner Conoco Phillips Address Maljamas NM
Lease or Facility Name MCA BTry #1 Location S.30-T175-R32E U.LSecTwp Rge.
OPERATION TO BE PERFORMED: Tank Cleaning Sediment Oil Removal Transportation of Miscellaneous Hydrocarbons
Operator or Owner Representative authorizing work Mark Bishop
Date Work to be Performed 12-11-83 TANK CLEANING DATA Tank Number 1001e Volume
Tank Type 10×30 Hostes Volume Below Load Line
Sediment Oil from: Pit Cellar V Other
MISCELLANEOUS OIL Tank Bottoms From: Pipeline Station Crude Terminal Refinery Other*
Catchings From: Gasoline Plant Gathering Lines Salt Water Disposal System Other*
Pipeline Break Oil or Spill
*Other (Explain) Koutine Cleaning
VOLUME AND DESTINATION: Estimated Volume 100 Bbls. Field test volume of good oil Bbls. (Not required prior to Division approval)
Destination (Name and Location of treating plant or other facility) Sundance SwD, Eunice
NM
DESTRUCTION OF SEDIMENT OIL BY: Burning Pit Disposal Use on Roads or firewalls Other
(Explain)
Location of Destruction
Justification of Destruction
CERTIFICATION: (APPLICATION MAY BE MADE BY EITHER OF THE FOLLOWING) I hereby certify that the information above is true and complete to the best of my knowledge and belief.
Owner Conoco Phillips Transporter Pool Co
By Mark Bishop Address 3221 West Co Rd - Hobbs A
Title Co Representative Signature Randy Davis
Date 12/11/03 Title Super V1501 Date 12/11/03
OIL CONSERVATION DIVISION
Approved By Mis Williams Title Desley Some Date 1415/03
DISTRIBUTION BY OCI
A COPY OF THIS FORM MUST BE ON LOCATION DURING TANK CLEANING, REMOVAL OF SEDIMENT OIL OR MISCELLANEOUS HYDROCARBONS, AND MUST BE PRESENTED WITH TANK BOTTOMS, SEDIMENT OIL OR MISCELLANEOUS HYDROCARBONS AT THE TREATING BY ANT TO WHICH IT IS DELIVEDED. File
MISCELLANFOLIS HYDROCARRONS AT THE TREATING PLANT TO WHICH IT IS DELIVEDED.

District I 1625 N. French Dr., Hobbs, NM 88240 District II 1301 W. Grand Avenue, Artesia, NM 88210 District III 1000 Rio Brazos Road, Aztec, NM 87410 District IV

1220 S. St. Francis Dr., Santa Fe, NM 87505

State of New Mexico Energy Minerals and Natural Resources

Form C-117 A Revised June 10, 2003

Submit 5 Copies to Appropriate District Office

Oil Conservation Division 1220 South St. Francis Dr. Santa Fe, NM 87505

PERMIT NO. H-24658

TANK CLEANING, SEDIMENT OIL REMOVAL	TRANSPORTATION OF MISCELLANEOUS	HYDROCARBONS AND DISPOSAL PERMIT

Operator or Owner Maxim Technologies (Phillips Pipeline)	Address_1703 W. Industrial Ave., Mi	dland TX 79701				
Lease or Facility NameNM_1-1 ConocoPhillips Remediation Site	Location Sec 9, T19S, R38E					
•	U.L Se	c Twp Rge.				
OPERATION TO BE PERFORMED: Tank Cleaning Sediment Oil Removal	☐ Transportation of Miscellaneous Hy	drocarbons				
Operator or Owner Representative authorizing work Greg,	W. Pope	NORMAN A CHI LE AND LE AND A AND AND AND AND AND AND AND AND A				
Date Work to be Performed December 30, 2003						
TANK CLEANING DATA Tank Number	Volume					
Tank Type_ SEDIMENT OIL OR MISCELLANEOUS HYDROCARBO	Volume Below Load Line N DATA					
Sediment Oil from: Pit Cellar Other						
MISCELLANEOUS OIL Tank Bottoms From: Pipeline Station Crude Terminal	☐ Refinery ☐ Other*					
Catchings From: Gasoline Plant Gathering Lines Salt	Water Disposal System 🔲 Other*					
□ Pipeline Break Oil or Spill	. ,	,				
- · · · ·						
*Other (Explain) Oil Spill Recovery Tank						
VOLUME AND DESTINATION: Estimated Volume 90	Bbls. Field test volume of good o	il Bbls.				
Destination (Name and Location of treating plant or other facility)	Sundance Services					
DESTRUCTION OF SEDIMENT OIL BY: Burning Pi	Disposal	ls Other				
(Explain)		••				
Location of Destruction						
Justification of Destruction						
CERTIFICATION: (APPLICATION MAY BE MADE BY EITHER OF		THE MANAGEMENT OF THE SECRET S				
I hereby certify that the information above is true and complete to the best of my kn						
Owner ConocoPhillips, Inc.	Transporter Key Energy Services					
By Greg W. Pope (Maxim Technologies D)	Address 418 S. Grimes, Hobbs, NM 88240					
Title Project Manager	Signature					
E-mail Address gpope@maximusa.com FAX 432-686-8085	E-mail Address					
Date December 29, 2003	Title	Date				
OIL CONSERVATION DIVISION						
Approved By Faida Williams Title Mg	ms Clare. Dat	c 12-29-03				
		DISTRIBUTION BY OCD				
A COPY OF THIS FORM MUST BE ON LOCATION DURING TANK CLEANING, REM		V Santa Fe				
MISCELLANEOUS HYDROCARBONS, AND MUST BE PRESENTED WITH TANK BO MISCELLANEOUS HYDROCARBONS AT THE TREATING PLANT TO WHICH IT IS		File				
		Operator				
		Transporter (2)				

State of New Mexico Energy, Minerals and Natural Resources Department

Form C-117 A Revised 4-1-91

: Transporter (2)

DISTRICT I P.O.Box 1980, Hobbs, NM 88241-1980

DISTRICT II P.O. Drawer DD, Artesia, NM 88211-0719

DISTRICT III 1000 Rio Brazos Rd, Aztec, NM 87410

OIL CONSERVATION DIVISION

P.O. Box 2088

Santa Fe, New Mexico 87504-2088

PERMIT NO. H-26520

Operator or Owner	Changral Services	Address	4.O.	Box	1769 Eur	vice, N.M.
Lease or Facility Nam	Lea #1 SWA			17-23:		1 88 <i>83</i>
•				· /	U.L Sec Tw	p Rge.
OPERATION TO	O BE PERFORMED: Tank Cleaning Sediment Oil Removal	Transportation	of Miscellane	ons Hydrocari	hons	
	r	PRATI		11,0100		
	Operator or Owner Representative authorizing work 1 Date Work to be Performed 9-10-03	AUT T KAIT				
	TANK CLEANING DATA Tank Number		Volum	ne		
	Tank Type(SEDIMENT OIL OR MISCELLANEOUS HYD	Run barrel ROCARBON DATA		ne Below Load	Line 7341	16 17 18 1 _{9 2}
	Sediment Oil from: Pit Cellar	Other			0717	03,5000
	MISCELLANEOUS OIL Tank Bottoms From: Pipeline Station Co	ude Terminal 🔲 F	Refinery	X Other⁴	1 40	
	Catchings From: Gasoline Plant Gathering Lin	nes 🔽 Salt Water	Disposal Syst	em 🗌	Other	
	Pipeline Break Oil or Spill				6,51	~ 12 05 65 31 m
	*Other (Explain)		···	·		
	·					
VOLUME AND	DESTINATION: Estimated Volume /	480 Bbls.	Field	test volume of	and oil	Bbls.
			_	(Not require	ed prior to Division appr	
	Po Box 1737 Eunice	facility) SUNGA L, NM 88		394·		o lacility
DESTRUCTIO	N OF SEDIMENT OIL BY: Bu (Explain)	orning Pit	Disposal [Use on R	loads or firewalls	Other
	Location of Destruction					
	Justification of Destruction					
	ON: (APPLICATION MAY BE MADE BY EITHER OF certify that the infomation above is true and complete to the l		nd belief.	•	•	
	Owner	Trac	nsporter <u>C</u>	haparra	/ Service	es
	Ву	Add	iress Po	30x 170	69 EUNI	ice NM
	Title	Sign	ature Ko	AW	Shule	88837
	Date	Tid	Pisa	atcher	Date	11-14-03
OU CONSEDA	ATION DIVISION	·				
OIL CONSERV		Megmo		0.	1 -	2-07
Approved By	fusa Milliams Till	. I reg mos	una	<u>~</u> 1	Date 12	DITION BY OCC.
A CODY OF THIS E		MING DEMOVAL OF	SEDIMENT	מס זור	ļ	Santa Fo
MISCELLANEOUS	ORM MUST BE ON LOCATION DURING TANK CLEA! HYDROCARBONS, AND MUST BE PRESENTED WITH	TANK BOTTOMS, S	EDIMENT O		 	File
OK MISCELLANEO	OUS HYDROCARBONS AT THE TREATING PLANT TO	WHICH IT IS DELIVE	ERED.		 	Operator

State of New Mexico Energy, Minerals and Natural Resources Department

OIL CONSERVATION DIVISION

Form C-117 A Revised 4-1-91

DISTRICT II

P.O. Drawer DD, Artesia, NM 88211-0719

DISTRICT III 1000 Rio Brazos Rd, Aztec, NM 87410

P.O. Box 2088 Santa Fe, New Mexico 87504-2088

Operato: Transporter (2)

	-	ENT OIL REMOVA						_
Operator or Owner	SAGA	1 Francis	- NEWY		Address Like	INNIT R	Sea 26-1	198-1286
Lease or Facility Nam	e <u></u>	A WAKEY I	URNEUX		Locatio	on	U.L Sec T	
OPERATION TO			liment Oil Remova	al Trans	portation of Miscel	laneous Hydrocart	oons	
	~	ner Representative aut		<u> </u>				
	Date Work to be	- 11	_	BER, 2				
		ANING DATA Tar)		olume_360		
			ık Type <u> <i>STEE</i></u>	EL WELL	ed v	olume Below Load	Line	
	Sediment Oil f	rom: Dit	Cellar	Other				
	MISCELLA Tank Bottoms	NEOUS OIL From: Pip	eline Station	Crude Terminal	Refinery	Other*		
	Catchings From	n: Gasoline Plant	Gathering	Lines Sa	lt Water Disposal S	System	Other*	
	Pipeline Break	Oil or Spill						
	*Other (Explain	n)						
VOLUME AND	DESTINA	TION: Est	imated Volume	200	Bbls. Fi	eld test volume of	good oil	Bbls.
	Destination (N	fame and Location of (treating plant or ot	her facility) 5		(Not require	d prior to Division a	
		s N.E. OF	_					
DESTRUCTIO		MENT OIL BY:		Burning [Pit Disposal	Use on R	oads or firewall	s Other
	Location of De	struction						
	Justification of	Destruction						
		CATION MAY BE M formation above is true			wledge and belief.		_	_
	Owner				Transporter_/	M ACLASHE	y DILFIE	ILD SERVICES
	Ву	 			Address R	D. Box 580	Hoga	5 NM 88241
	Title			·	Signature	fola	fig to	
	Date				Title_	lo fre	D	ate 12-4-0
OIL CONSERY	ATION DIV	<u> ISION</u>		7,	. 0	2		
Approved By	fula 7	Ellians		Title May	W Clas	<u></u>	Date /2-	4-03
		ON LOCATION DU					DIST	RIBUTION BY OCD

OR MISCELLANEOUS HYDROCARBONS AT THE TREATING PLANT TO WHICH IT IS DELIVERED.

DISTRICT I P.O.Box 1980, Hobbs, NM 88241-1980

DISTRICT II

P.O. Drawer DD, Anesia, NM 88211-0719

DISTRICT III 1000 Rio Brazos Rd, Aztec, NM 87410

State of New Mexico Energy, Minerals and Natural Resources Department

Form C-117 A Revised 4-1-91

Transporter (2)

OIL CONSERVATION DIVISION

P.O. Box 2088

Santa Fe, New Mexico 87504-2088

TANK CLE	ANING, SEDIMENT OIL REMOVAL, TRANSPORTATION OF MI	SCELLANEOUS HYDROCARBONS AND DISPOSAL PERMIT
Operator or Owner_	RICE OPERATION	Address 138 40. TAYLOA, 46885, N.M. 88840
Lease or Facility Nar	me EMESWA WELL Cor- 8	Location SEC 8 TAOS & 36 E
OPERATION T	O BE PERFORMED:	U.L Sec Twp Rge.
012141110(11		sportation of Miscellaneous Hydrocarbons
	Operator or Owner Representative authorizing work <u>CPAIL</u>	AXWELL
	Date Work to be Performed 12-1-03	
	TANK CLEANING DATA Tank Number NA	Volume 500
	Tank Type <u>FBERALASS</u> SEDIMENT OIL OR MISCELLANEOUS HYDROCARBO	N DATA Volume Below Load Line
	Sediment Oil from: Pit Cellar Other	
	MISCELLANEOUS OIL Tank Bottoms From: Pipeline Station Crude Terminal	Refinery Duher*
	Catchings From: Gasoline Plant Gathering Lines S	alt Water Disposal System Other*
	Pipeline Break Oil or Spill	
	*Other (Explain)	
	2.50	
VOLUME AND	D DESTINATION: Estimated Volume 350	Bbls. Field test volume of good oil Bbls. (Not required prior to Division approval)
	Destination (Name and Location of treating plant or other facility)	
	5 miles D. E. OF EUNICE, D.M.	
DESTRUCTIO	ON OF SEDIMENT OIL BY: Burning (Explain)	Pit Disposal Use on Roads or firewalls Other
	Location of Destruction	·
	Justification of Destruction	
	ION: (APPLICATION MAY BE MADE BY EITHER OF THE FOLL) certify that the information above is true and complete to the best of my kn	
	Owner	Transporter MACLESTERY'S OIL FIELD SEEV. TIK.
	Ву	Address ADDOX580 HODAS, N. 14, 8824/
	Title	Signature House S. Lee
	Date	Title Field Rep. Date 13/2/03
OIL CONSERY	Mation Division Malliams Tile Ma	mt Cival, Date 12-2-03
	θ	DISTRIBUTION BY OCD
MISCELLANEOUS	FORM MUST BE ON LOCATION DURING TANK CLEANING, REMO S HYDROCARBONS, AND MUST BE PRESENTED WITH TANK BOT OUS HYDROCARBONS AT THE TREATING PLANT TO WHICH IT I	TOMS, SEDIMENT OIL

District 1
1625 N. French Dr., Hobbs, NM 88240
District II
1301 W. Grand Avenue, Artesia, NM 88210
District III
1000 Rio Brazos Road, Astee, NM 87410

District IV

State of New Mexico Energy Minerals and Natural Resources

15053929758

Form C-117 A Revised June 10, 2003

Transporter (2)

Oil Conservation Division 1220 South St. Francis Dr. Santa Fe, NM 87505 Submit 5 Copies to Appropriate District Office

1220 S. St. Francis Dr., Santa Fe, NM 87505 PERMIT NO TANK CLEANING, SEDIMENT OIL REMOVAL, TRANSPORTATION OF MISCELLANEOUS HYDROCARBONS AND DISPOSAL P. Operator or Owner Lease or Facility Name OPERATION TO BE PERFORMED: ☐ Tank Cleaning Transportation of Miscellaneous Hydrocarbons Sediment Oil Removal Operator or Owner Representative authorizing work Date Work to be Performed TANK CLEANING DATA Tank Number Volume Tank Type Low 500 Volume Below Load Line SEDIMENT OIL OR MISCELLANEOUS HYDROCARBON Sediment Oil from: D Pit Cellar Other **MISCEL**LANEOUS OII Pipeline Station Tank Bottoms From: Crude Terminal Refinery Salt Water Disposal System Catchings From: Gasoline Plant Gathering Lines Pincline Break Oil or Spill *Other (Explain) **VOLUME AND DESTINATION:** Estimated Volume Bbls. Field test volume of good oil Bbis. (Not required prior to Division approval) N.M. Destination (Name and Location of treating plant or other facility) DESTRUCTION OF SEDIMENT OIL BY: ■ Burning Pit Disposal Use on Roads or firewalls Other (Explain) Location of Destruction Justification of Destruction **CERTIFICATION: (APPLICATION MAY BE MADE BY EITHER OF THE FOLLOWING)** I hereby certify that the information above is true and complete to the best of my knowledge and belief. Owner F-mail Address OIL CONSERV Approved By Date DISTRIBUTION BY OCD A COPY OF THIS FORM MUST BE ON LOCATION DURING TANK CLEANING, REMOVAL OF SEDIMENT OIL OR Santa Fe MISCELLANEOUS HYDROCARBONS, AND MUST BE PRESENTED WITH TANK BOTTOMS, SEDIMENT OIL OR MISCELLANEOUS HYDROCARBONS AT THE TREATING PLANT TO WHICH IT IS DELIVERED. File Operator

DISTRICT II

P.O. Drawer DD, Anesia, NM 88211-0719

DISTRICT III
1000 Rio Brazos Rd, Aziec, NM 87410

OIL CONSERVATION DIVISION P.O. Box 2088

Santa Fe, New Mexico 87504-2088

PERMIT NO. <u>A 139 / 2</u>

TANK CLEANING, SEDIMENT OIL REMOVAL, TRANSPORTATION OF MISCELLANEOUS HYDROCARDONS AND DISPOSAL PERMIT

IANK CLEA	ddig geninell of using Art than scotty lot of mor	CELANICOO III BIIOOMIBOII SA	to bidi oone i ciimii
Operator or Owner	OXYUSA FRE	address PoBox 300 Tulsa	OK 74102-0300
Lease or Facility Nan	ENGLEBERT		T185 R 25 E
OPERATION TO	O BE PERFORMED: Tank Cleaning Sediment Oil Removal Transpo	U.L.,	· Sec. · Twp. · Rge.
	Operator or Owner Representative authorizing work RICHAR	<u>D</u>	
	Date Work to be Performed 8-8-03		
	TANK CLEANING DATA Tank Number W/T		
	SEDIMENT OIL OR MISCELLANEOUS HYDROCARBON	Volume Below Load Line DATA	14 15 16 77 -
	Sediment Oil from: Pit Cellar Other		121314
	MISCELLANEOUS OIL Tank Bottoms From: Pipeline Station Crude Terminal Catchings From: Gasoline Plant Gathering Lines Salt		20121314151677787030 20121314151677787030 201214151677787030 201214151677787030
	Pipeline Break Oil or Spill		1 och - 20
•	*Other (Explain) Serve GS TRASPORTER	FOR TANK CLEWING	1505 62 00 1 100 1
	ENTERTANK		
KULUMEAND	DESTINATION: Estimated Volume 280	Bbls. Reld test volume of good oil (Not required prior to	
	Destination (Name and Location of treating plant or other facility)	DANCE SERVICES	POBOX 1737
	EUNICE 88231 SOUTHEAST OF EU	NICE ENHUY 18	
	OF SEDIMENT OIL BY: Buming [Pit Disposal Use on Roads or	lirewalls Other
	Location of Destruction		
	Justification of Destruction	PROPERTY SECTION AND ADMINISTRATION OF THE PROPERTY OF THE PRO	
ERTIFICATIO	N: (APPLICATION MAY BE MADE BY EITHER OF THE FOLLOW) relly that the information above is true and complete to the best of my knowle	NG) age and belief.	
	Owner	Transporter Key ENERG	y Services INC
	Dy	Transporter Key ENERG	PARLS BADMA
•	Tide	Signature RR	
	Date	Tiule	Date
IL CONSERY	CHORDIVISION GEOLOGICAL	NELSON _ / PETROLEUM	NOV 2 2 2003
pproved By	TideTEC	-iNICIAN Date	
			DISTRIBUTION BY OCD
COPY OF THIS FO	RM MUST BE ON LOCATION DURING TANK CLEANING, REMOVA LYDROCARBONS, AND MUST BE PRESENTED WITH TANK BOTTOM	l of sediment oil or MS, sediment oil	Sonta Fe
R MISCELLANEOU	IS HYDROCARBONS AT THE TREATING PLANT TO WHICH IT IS D	ALIVERED.	Operator
			Transporter (3)

P.O. Drawer DD, Artesia, NM 88211-0719

DISTRICT II

DISTRICTIII

State of New Mexico Energy, Minerals and Natural Resources Department

Form C-117 A Revised 4-1-91

Santa Po

Operator Transporter (

File

OIL CONSERVATION DIVISION

2040 Pacheco St.

1000 Rio Brazos Rd, Azzec, NM 87410 Sa	enta Fe, N	м 87505	PERMIT NO. <u>H - 2655/</u>
TANK CLEANING, SEDIMENT OIL REMOVAL, TRANSI	PORTATION OF M	ISCELLANEOUS H	YDROCARBONS AND DISPOSAL PERMIT
Operator or Owner RICE OPERATING		Address 111 w	TAYLOR HOBBS, D.M. 88240
Lease or Facility Name FME SWD WELL L-2	/	Location	15EC 21 T2/5 R 36E U.L Sec Twp Rge.
OPERATION TO BE PERFORMED: Tank Cleaning Sediment Oil Re	_	nsportation of Miscell	meous Hydrocarbons
Operator or Owner Representative authorizing wor	K_CRAIGN	7XWE//	
Date Work to be Performed 1/- 24-0	3		
TANK CLEANING DATA Tank Number 4	WIDADING.		
Tank Type	SHYDROCARBO	ON DATA	turne Below Load Line 14 BBL3
Sediment Oil from: Pit Ce	llar 🗌 Other		
MISCELL'ANEOUS OIL Tank Bottoms From: Pipeline Station	Crude Termina	ai 🗌 Refinery	Other*
Catchings From: Gasoline Plant Gath	nering Lines 🔲	Salt Water Disposal S	ystem Other*
Pipeline Break Oil or Spill			
*Other (Explain)			
·			
VOLUME AND DESTINATION: Estimated Volu- Destination (Name and Location of treating plan	me <u>50</u>		Cld test volume of good oil Bbls. (Not required prior to Division approval)
5 miles D. E. DE EUUICE II		MODINALE I	
DESTRUCTION OF SEDIMENT OIL BY: (Explain)	☐ Burning	Pit Disposal	Use on Roads or firewalls Od
Location of Destruction			
Justification of Destruction			
CERTIFICATION: (APPLICATION MAY BE MADE BY E I hereby certify that the infomation above is true and complete.)		•	
Owner		Transporter_/	MICHASKEY'S OUFIELD SE LUKEI
Ву		Address P. Z	BOUSSO HOBBS D.M. 88241
Title		Signature	Ham D. Keel
Date		Title Fie	1/ Rep Date 11/94/16
OIL CONSERVATION DIVISION		\bigcirc	, ,
Approved By Land Williams	Title MG	mothing	Pare 11/24/23

A COPY OF THIS FORM MUST BE ON LOCATION DURING TANK CLEANING, REMOVAL OF SEDIMENT OIL OR MISCELLANEOUS HYDROCARBONS, AND MUST BE PRESENTED WITH TANK BOTTOMS, SEDIMENT OIL

OR MISCELLANEOUS HYDROCARBONS AT THE TREATING PLANT TO WHICH IT IS DELIVERED.

- Submit 5 copies to Appropriate District Office

DISTRICT! *P.O.Box 1980, Hoobs, NGA *25241-1980

State of New Mexico Energy, Minerals and Natural Resources Department

Form C-117 A
Revised 4-1-9

| Transporter (2)

DISTRICT II

P.O. Drawer DD, Anesia, NM 88211-0719

DISTRICT III
1000 Rio Brazos Rd, Azzec, NM 87410

OIL CONSERVATION DIVISION

P.O. Box 2088

Santa Fe, New Mexico 87504-2088

PERMIT NO. 4-2652

TANK CLEANING, SEDIMENT OIL REMOVAL, TRANSPORTATIO	N OF MISCELLANEOUS HYDROCARBONS AND DISPOSAL FERMIT
Operator or Owner Che URDA- 1EXACO	Address 2401 QUE O EUNICE N.M.
Lesse or Facility Name New Mexico E. STARLE NCT	Location Unit F, Sec 33, T-195, R-36E U.L Sec Twp Rgc.
OPERATION TO BE PERFORMED: Tank Cleaning Sediment Oil Removal	Transportation of Miscellaneous Hydrocarbons
Operator or Owner Representative authorizing work Rodine	y McWilliams
Date Work to be Performed November 18,03	
TANK CLEANING DATA Tank Number 0 3987	701 Volume 500 H. TANK
Tank Type Flat B SEDIMENT OIL OR MISCELLANEOUS HYDRO	
Sediment Oil from: Pit Cellar	Öther
MISCELLANEOUS OIL. Tank Bolloms From: Pipeline Station Crude	Terminal Refinery Other
Catchings From: Gasoline Plant Gathering Lines	Salt Water Disposal System Other
Pipeline Break Off or Spill	
*Other (Explain) Stock Tank	
VOLUME AND DESTINATION: Estimated Volume 130 Destination (Name and Location of treating plant or other faci	(Not required prior to Division approval)
DESTRUCTION OF SEDIMENT OIL BY: Burnin (Explain)	g Pit Disposal Use on Roads or firewalls Other
Location of Destruction	
Justification of Destruction	
I hereby certify that the information above is true and complete to the best	
OWNER CHEURON-TEXACO	Transponer tool Trucking Co.
By Kodney McWilliams	Address 3221 West County Road.
Tide Company Kep.	Signature Souther Coly 1 MON Of
Date Alovember 18,03	Tille Field, Supervisor Date 11/18/03
DEPROVED BY MILE OF STATE OF THE GE	MARIE PETERSON EOLOGICAL / PETROLEUM Date
COPY OF THIS FORM MUST BE ON LOCATION DURING TANK CLEANING ISCELLANEOUS HYDROCARBONS, AND MUST BE PRESENTED WITH TAR MISCELLANEOUS HYDROCARBONS AT THE TREATING PLANT TO WH	TECHNICIAN DISTRIBUTION BY OCD REMOVAL OF SEDIMENT OIL OR NK BOTTOMS, SEDIMENT OIL 1 File

Submit 5 copies to Appropriate District Off DISTRICTI P.O.Box 1980, Hobbs, NM 88241-1980

State of New Mexico Energy, Minerals and Natural Resources Department

Form C-117 A Revised 4-1-9:

OIL CONSERVATION DIVISION

DISTRICT II P.O. Drawer DD, Ariesia, NM 88211-0719

2040 Pacheco St.

File

Operator

DISTRICT III Santa Fe. NM 87505 1000 Rio Brazos Rd, Aziec, NM 87410 TANK CLEANING, SEDIMENT OIL REMOVAL, TRANSPORTATION OF MISCELLANEOUS HYDROCARBONS AND DISPOSAL PERMIT Operator or Owner BASIN ALLIANCE, C.L.C Address P.O. Box 1378 HOBBS, NM8824 Sec 33- 7/8 -R36 U.L.-Sec. - Twp. - Rgc. Lease of Facility Name STATE AJ SWD OPERATION TO BE PERFORMED: Transportation of Miscellaneous Hydrocarbons Tank Cleaning Sediment Oil Removal HOBERT LAYION Operator or Owner Representative authorizing work____ Date Work to be Performed 19 Mov, 2003 Volume 750 86/ TANK CLEANING DATA Tank Number_ Volume Below Load Line Tank Type SEDIMENT OIL OR MISCELLANEOUS HYDROCARBON DATA Sediment Oil from: Pit Cellar Other MISCELLANEOUS OIL Tank Bouoms From: Other* Catchings From: Gasoline Plant Gathering Lines Salt Water Disposal System Other* Pipeline Break Oil or Spill *Other (Explain)_ **YOLUME AND DESTINATION:** Estimated Volume Bbls. Field test volume of good oil Bbls. (Not required prior to Division approval) Destination (Name and Location of treating plant or other facility) **DESTRUCTION OF SEDIMENT OIL BY:** Burning Pit Disposal Use on Roads or firewalls Oth (Explain) Location of Destruction Justification of Destruction CERTIFICATION: (APPLICATION MAY BE MADE BY EITHER OF THE FOLLOWING) I hereby certify that the infomation above is true and complete to the best of my knowledge and belief. Owner By___ Title MARIE PETERSON OIL CONSERVATION DIVISION NOV 19 200 GEOLOGICAL / PETROLEUM Approved By DISTRIBUTION BY OCD Santa Po A COPY OF THIS FORM MUST BE ON LOCATION DURING TANK CLEANING, REMOVAL OF SEDIMENT OIL OR MISCELLANEOUS HYDROCARBONS, AND MUST BE PRESENTED WITH TANK BOTTOMS, SEDIMENT OIL

OR MISCELLANEOUS HYDROCARBONS AT THE TREATING PLANT TO WHICH IT IS DELIVERED.

DISTRICTI P.O.Box 1980, Hobbs, NM 88241-1980

DISTRICT II P.O. Drawer DD, Ameria, NM 88211-0719

DISTRICTI

State of New Mexico Energy, Minerals and Natural Resources Department

Form C-117. Revised 4-1-!

OIL CONSERVATION DIVISION

P.O. Box 2088

1/

1 Operator

| Transporter (2)

1000 Rio Brazos Rd	l, Aziec, NM 87410	Santa Fa, New Me	xico 87504-2088	PERM	OT NO. 17-265	_
TANK CLEA	NING, SEDIMENT OIL REMOVAL	, TRANSPORTATION C	of Miscellaneo	DUS HYDROCARBONS	S AND DISPOSAL PERMIT	٢
Operator of Owner	Conoro Philly	05	Address	Maljamar 1	alm	_
Lease or Facility Name	Hawkeye 30			ocationS_30 -	T 175 - R34	Ë.
OPÉRATION TO) be performed:			ા 	J.L Scz Twp Rgz.	
		ment Oil Removal		lisellaneous Hydroearbon	រេ	
	Operator or Owner Representative author		rk Bish	op		
	Date Work to be Performed	19-03				
	TANK CLEANING DATA Tank	•	·	Volume 500		
	Tank SEDIMENT OIL OR MISCELL	Ty <u>r Welded F</u> ANFOUS HYDROCA		Volume Below Load Lis	ne	
•	Sediment Oil from: Pit	Cellar Othe	ir ·			
	MISCELLANEOUS OIL Tank Bottoms From: Pipel	line Station 🔲 Crude Te:	minal 🗀 Refine	ery 🛭 Other		
	Catchings From: Gasquine Plant	Gathering Lines	Salt Water Dispo	osal System 🔀 C	Drhe:-	
	Pipeline Break Oil or Spill		•			
	Other (Explain) / 10 10 to	ne Clean	ing			
						
VOLUME AND	DESTINATION: Estim	nated Volume 50	Bbls.	Field test volume of goo	od oil Bbls.	
,	Descination (Name and Location of tre	ating plant or other facility	Sunda		• • • • • • • • • • • • • • • • • • • •	
	Eunice NA	n				
	OF SEDIMENT OIL BY: (Explain)	Burning	Pit Dispo	eşal 🔲 Üse on Road	s or firewalls Oth	s:
3	Location of Destruction			<u></u>	· · · · · · · · · · · · · · · · · · ·	
1	Instification of Destruction					
	N; (APPLICATION MAY BE MAI			1 · 4		
I nereby cer	rify that the information above is true ar	nd complete to the best of m	iy knowledge and bel Transpon	01-	uckine	
	Av Mark Rishe	00	Address	3221 11/10	st Co Road	
7	Title Co Red	<i>Y.</i>	Signature	Pand	Dave	
Ţ	Date 11-19-03		Title Si	voecuisoc	Date //- 19-	رو
II. CONSERVA	אסואנעומ אחוד.			7		
Tr	Toxio Loto.	OF	MARIE PETER		NOV 19 2003	
pproved By	Juni Fransis	inte UE	TECHNICIA		DISTRIBUTION BY CCO	
	RM MUST BE ON LOCATION DURI				Sapin Fe	

R MISCELLANEOUS HYDROCARBONS AT THE TREATING PLANT TO WHICH IT IS DELIVERED.

Submit 5 copies to Appropriate District Offices

DISTRICTI P.O.Box 1980, Hopos, NM 88241-1980

State of New Mexico Energy, Minerals and Natural Resources Department

OIL CONSERVATION DIVISION

Form C-117 # Revised 4-1-9

DISTRICTE P.O. Drawer DD, Anasia, NM 88211-0719

P.O. Box 2088

I File

I Operator

| Transporter (2)

DISTRICT III 1000 Rio Brazos Rd, Aziec, NM 87410	Sania Fe, New	Mexico 87504-2088	PERMIT	TNO. //-	2650
TANK CLEANING, SEDIMENT OIL RE	MOVAL, TRANSPORTATIO	on of Miscellaneous	HYDROCARBONS A	ND DISPOSA	L PERMIT
Operator Owner Conoco PI	rillips	Address Ma	aljamar x	Um_	
Lease or Facility Name Elliams Fe	d = 1 BTMY	Locati	on S33 - T1	75 - R.	
OPERATION TO BE PERFORMED:			U.L.	Sec Twp	Rga.
Tank Cleaning	Sediment Oil Removal	Transportation of Misce	Baricous Hydrocarbons		
Operator or Owner Representati	tive authorizing work Ma	irk Bishop		<u> </u>	····
Date Work to be Performed	11-19-03				
TANK CLEANING DAT	A Tank Number # 2	v	olume500		
SEDIMENT OIL OR MI	Tank Type Welded SCELLANEOUS HYDRO		olumė Below Load Line_	33	
Sectionent Oil from:	Pit Cellar 🛛	Öther			
MISCELLANEOUS OIL Tank Bonoms From:	Pipeline Station Crud	e Terminal Refinery	Other		
Catchings From: 🔲 Gasolin	e Plant 🔲 Gathering Lines	Salt Water Disposal S	System 🔀 Othe	:-^	
Pipeline Break Oil or Spill					
*Other (Explain)	utine Clear	719			
	<u> </u>				
VOLUME AND DESTINATION:	Estimated Volume		eld test volume of good o	Division approval)	Bbls.
Destination (Name and Locati	ion of treating plant or other fac	iiiy) Sundai	nce Swi	>	
Eunice	vm				
DESTRUCTION OF SEDIMENT OIL (Espisin)	BY: Burni	ing Pit Disposal	Use on Roads or	r firewalls	Other
Location of Destruction					
Justification of Destruction					
ERTIFICATION: (APPLICATION MAY I hereby certify that the information above			4		
Owner Conoco	Phillips	Transponer	Pool Co		
By Mark B	ishop	Address	221 West	r Co	Road
Tide Co Rep	···	Signature/	Randy I	Paris	
Date		Title Suf	pervisor	Dair//	1-19-03
IL CONSERVATION DIVISION	The same and the s	MARIE PETERSO GEOLOGICAL / PETRO	NI PELINA	NOV 1	9 2003
aproved By	ANDEM Title	TECHNICIAN	JLEUW Date	ודעמעדנום	ON BY DOD
COPY OF THIS FORM MUST BE ON LOCATIO	n during tank cléanin		TOIL OR	Same	Fe

ISCELLANEOUS HYDROCARBONS, AND MUST BE PRESENTED WITH TANK BOTTOMS, SEDIMENT OIL

R MESCELLANEOUS HYDROCARBONS AT THE TREATING PLANT TO WHICH IT IS DELIVERED.

Submit 5 copies to Appropriate District Office

DISTRICTI P.O.Box 1980, Hobos, NM 88241-1980

DISTRICT II P.O. Drawer DD, Ameria, NM 88211-0719

DISTRICTUI

State of New Mexico Energy, Minerals and Natural Resources Department

Form C-117. Revised 4-1-9

OIL CONSERVATION DIVISION

P.O. Box 2088

1000 Rio Brazos Rd, Azise, NM 87410 Santa Fe, New M	1exico 87504-2088 PERMIT NO. 4-2654
TANK CLEANING, SEDIMENT OIL REMOVAL, TRANSPORTATION	OF MISCELLANEOUS HYDROCARBONS AND DISPOSAL FERMIT
Operator or Owner Conoco Phillips	Address Maljanar Um
Lease or Facility Name_ James A BTry	Location Sec 11 - T225 - R30E
OPERATION TO BE PERFORMED: Tank Cleaning Sediment Oil Removal	U.L Sec Twp Rgc. Transportation of Miscellaneous Hydrocarbons
Operator or Owner Representative authorizing work	ack Bishop
Date Work to be Performed 11-20-03	
TANK CLEANING DATA Tank Number STOCK	Tank Volume 500 BBLS
Tank Type <u>Livelded</u> SEDIMENT OIL OR MISCELLANEOUS HYDROG	
Seciment Oil from: Pit Cellar 🛛 O	ther ·
MISCELLANEOUS OIL Tank Bonom: From: Pipeline Station Crude	Terminal Refinery Other
Catchings From: Gasoline Plant Gathering Lines	Salt Water Disposal System 🔯 Other
Pipeline Break Oil or Spill	
*Other (Explain) Routine Clean	ng
VOLUME AND DESTINATION: Estimated Volume 10	O Bbls. Field test volume of good oil Bbls.
Destination (Name and Location of treating plant or other facility	(Not required prim to Division approval) ity) Sundance SwD
Eunice um	
DESTRUCTION OF SEDIMENT OIL BY: Burning (Explain)	Pit Disposal Use on Roads or firewalls Other
Location of Destruction	
Justification of Destruction	
ERTIFICATION: (APPLICATION MAY BE MADE BY EITHER OF THE I hereby certify that the information above is true and complete to the best of	· · · · · · · · · · · · · · · · · · ·
Owner Conoco Phillips	Transporter Poul Trucking
By Mark Bishop	Address 3221 West Co Road
Tide Co Rep	Signature Randy Davis
Date 11-19-03	Tide Supervisor Date 11-19-03
IL CONSERVATION DIVISION	MARIE PETERSON EOLOGICAL / PETROLEUM Date NOV 19 2003
Title G	TECHNICIAN Date Date
COPY OF THIS FORMUST BE ON LOCATION BURDING TANK OF EARING	REMOVAL OF SEDDONTON OR 1 Sabia Fe

ISCELLANEOUS HYDROCARBONS, AND MUST BE PRESENTED WITH TANK ROTTOMS, SEDIMENT OIL R MISCELLANEOUS HYDROCARBONS AT THE TREATING PLANT TO WHICH IT IS DELIVERED.

1 File 1 Operato:

| Transporter (2)

11/14/2003 08:16 FAX 5053943308

Submit 5 copies to Appropriate District Office DISTRICT I P.O.Box 1980, Hobbs, NM 88241-1980

State of New Mexico Energy, Minerals and Natural Resources Department

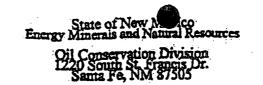
Form C-117 A Revised 4-1-91

DISTRICT II P.O. Drawer DD, Aricsia, NM 88211-0719

OIL CONSERVATION DIVISION P.O. Box 2088

perator of Owner page of Facility Name PERATION TO BE	SEDIMENT OIL REMOV	Securces	Address 4.0	Box 176	9 EUNICE, N.M.
perator of Owner page of Facility Name PERATION TO BE	Chapacial Lea #1. PERFORMED:	Services	Address 4.0	Box 176	9 EUNICE, N.M.
PERATION TO BE	Leo. #1.			1 1 2 2 7 2 2	@ Q Q.
PERATION TO BE	PERFORMED:	<u> </u>	Tooma	45.7 1 CM CALL	1 1 2 2 1
		*			- Sec Twp Rgs.
		ediment Oil Romoval	Temportation of Miscell	sneons Hudmosubons	
Oper	<i>*</i>	\mathfrak{D}^{-}	1 5 1/2		
	uor or Owner Representatives	7-10-03	i janinei		
	NOTE OF SELECTION				
TAN	K CLEANING DATA			hime	
sen	MENT OH, ÓR MISCI	Tank Type URLIANEOUS HYDROGA	barrel vo	nume Below Load Line_	
		Pit Cellar 🗀 Oth			
,	CELLANEOUS OIL	<u>۔ بے سب بی د</u>			
	Bottoms From:	Pipeline Station 🔲 Crode Te	minal Refinery	Cuher"	
Catel	ungs From: 🔲 Gasoline Pi	ant 🔲 Gathering Lines: (Salt Water Disposal S	ystem Duhe	π*
#Pîpel	ine Break Oil or Spill 🔲				
≠Oth	ar (Explain)				
		in the state of th			
OLUME AND DES	STENATION.	Extensied Volume 148	O Bbls. Fir	ald test volume of good o	oll Bbls.
# 10 10 10 GREET				(Not required prior to	Division approval
Denti		of treating plant or other facility			PARAKA TACPILA
	OBOX 1737	EUNICE, A	UM 8823/	<u> 394-39</u>	80 2 \ &5 a
	SEDIMENT OIL BY	☐ Burning	Pr. Disposal	Use on Roads o	w firewalls Other
(Expi				(0)	1,000
	tion of Destruction			/5	0,08/95451
	ication of Destruction				0,
		MADE BY EITHER OF THE run and complete to the best of		# # #	08/994567
Owner		the man outspiece to any over the	Тимпропет (Champal 3	Services
			Addmen Pa	1 Rox 1769	Eurice NM
By Tide			Signature of	K. A(1) 11	88237
				anteha	Date 11-14-03
Datc_				yearson	Date
L CONSERVATU	ON DIVISION		MARIE PETER	SON	MAN 4 7 2000
<i>-</i> 1.	1 1 / / /		OLOGICAL / PET	ROLEUM -	TANKER 1 L CUR
proved By M	ru + lun	Tick UE	OLUGIOAL! ILI	Data_	
proved By	na filler	DURING TANK CLEANING.	TECHNICIA	N	DISTRIBUTION BY OCD

Operator | Transporter. (2) District !
[625 N. French, Dr., Hobbs, NM 88240
Phistoct II.
811 South First, Artesia, NM 88210
Phistoct III.
1000 Rio Brazos Road, Artos, NM 87410
District IV.
[220 S. St. Francis Dr., Sants Fz., NM 87505



Form C-117B Revised March 17, 1999

Submit one copy to Santa Fe One copy to appropriate District Office by 15th Of succeeding month.

MONTHLY SEDIMENT OIL DISPOSAL STATEMENT

Company Name	RAL TREATING PLA	NT E, NM 8823	OCTOBER 2003 Month & Year
Tank or Pit Cleaning Permit No.	Date of	Volume Sediment Oil	Disposal method or Name and Location of Reclamation Plant
н-26520	O9-09-03	Recovered	SUNDANCE SERVICES, INC. P. O. BOX 1737 EUNICE, NM 88231

I hereby certify that the information above is true and compl	ete to the best of my knowledge and price
INSTRUCTIONS:	Signature law live now
To be filed by 15th of succeeding month by any operator,	Printed Name PAUL PRATHER
contractor, or party other than a treating plant operator which cleans any tank sediment oil and removes such oil	Tatle PARTNER
from a lease as required by Rule 311(d) and Rule 1117 (b).	Date 11-11-03 Phone # 394 2545

District I 1625 N. French Dr., Hobbs, NM 88240 District II 811 South First, Artesia, NM 88210 District III 1000 Rio Brazos Road, Aztec, NM 87410 District IV 2040 South Pacheco, Santa Fe, NM 87505

State of New Mexico Energy Minerals and Natural Resources

Form C-117 A Revised March 17, 1999

Oil Conservation Division 2040 South Pacheco Santa Fe, NM 87505 Submit 5 Copies to
Appropriate District Office

PERMIT NO. # -3 6498

TANK CLEANING, SEDIMENT OIL REMOVAL, TRANSPORTATION OF MI	SCELLANEOUS HYDROCARBONS AND DISPOSAL PERMIT
	Address HCR 60 Box 423 Louington N.m.
Lease or Facility Name Central Tank Buttery	Location See 31 - 7175 - 235 E
OPERATION TO BE PERFORMED: Tank Cleaning Sediment Oil Removal	Transportation of Miscellaneous Hydrocarbons
Operator or Owner Representative authorizing work	Ridenour
TANK CLEANING DATA Tank Number Plw Tank	Volume 10,000 BB1
Tank Type_welded_Fk	The Hom Volume Below Load Line 420 RBS ON DATA
Sediment Oil from: Pit Cellar 🔀 Other	
MISCELLANEOUS OIL Tank Bottoms From: Pipeline Station Crude Terminal	Refinery (K) Other*
Catchings From: Gasoline Plant Gathering Lines Salt V	Water Disposal System
Pipeline Break Oil or Spill	
*Other (Explain) Produce water Tank	,
VOLUME AND DESTINATION: Estimated Volume	Bbls. Field test volume of good oilBbls.
Destination (Name and Location of treating plant or other facility)	(Not required prior to Division approval)
DESTRUCTION OF SEDIMENT OIL BY: Burning Pit	t Disposal Use on Roads or firewalls Other
(Explain)	
Location of Destruction	
Justification of Destruction	
<u>CERTIFICATION:</u> (APPLICATION MAY BE MADE BY EITHER OF I hereby certify that the information above is true and complete to the best of my kr	
Owner Cheuron TexAM	Transporter Pool Trucking Co
By Larry Lidewoor	Address 3221 west Co Rol
Title Facility Rep.	Signature Leky Mouclos
Date //- 10-03	Title Field Supervisoe Date 11-10-0
OIL CONSERVATION DIVISION	MARIE PETERSON NOV 10 20
Approved By / Graf fille GEOL	LOGICAL / PETROLEUM, Date Date
(DISTRIBUTION BY OCI
A COPY OF THIS FORM MUST BE ON LOCATION DURING TANK CLEANING, REM	TOTAL OF SERVICE OF SE
MISCELLANEOUS HYDROCARBONS, AND MUST BE PRESENTED WITH TANK BO	OTTOMS, SEDIMENT OIL OR
MISCELLANEOUS HYDROCARBONS, AND MUST BE PRESENTED WITH TANK BO MISCELLANEOUS HYDROCARBONS AT THE TREATING PLANT TO WHICH IT IS I	OTTOMS, SEDIMENT OIL OR

+ Submit 5 copies to Appropriate District Offi <u>DISTRICT I</u> P.O.Box 1980, Hobbs, NM 88241-1980

P.O. Drawer DD, Artesia, NM 88211-0719

DISTRICT II

State of New Mexico Energy, Minerals and Natural Resources Department

Form C-117 A Revised 4-1-9

OIL CONSERVATION DIVISION

2040 Pacheco St.

NM 87505

DEDICATION H & LA

1000 Rio Brazos Rd, Aztec, NM 8	7410	Santa re,	MM 0750	,,,	PERMIT I	NO. <u>/7 ~</u>	1 64
TANK CLEANING, SEDIM	MENT OIL REMOVAL,	TRANSPORTATION ()F MISCELLAN	EOUS HYDRO	CARBONS AN	D DIŚPOSA	L PERMIT
Operator or Owner <u>Devo</u>	n Energy	Productions	OAddress_	P.O BOX	250A	rtesix	Nm 882
Lease or Facility Name MOY	tin solid	24		_Location	4/	5 34	r
OPERATION TO BE PERFO		ent Oil Removal	Transponation o	f Miscellaneous H	U.L	Sec Twp	Rgc.
Operator or Ov	vnerRepresentative authori	izing work <u>Mar</u>	e Lewi	٢	·		
Date Work to b	e Performed //-	4-03					
TANK CLE	ANING DATA Tank ?	Number 1557		Volume	500		
SEDIMEN	Tank T	Type 5/eek ANEOUS HYDROCA	RBON DATA	Volume Bel	ow Load Line_		
Sediment Oil	from: Dit	Cellar Oth	er				
MISCELLA Tank Bottoms	ANEOUS OIL From: Pipelir	ne Station 🔲 Crude Te	rminal 🗌 Re	finery [Other*		
Catchings Fro	m: Gasoline Plant	Gathering Lines [Salt Water D	isposal System	Other	*	
Pipeline Brea	α Oil or Spill						
*Other (Expla	in)						
Destination (DESTRUCTION OF SEDI	Name and Location of tres MENT OIL BY:	ning plant or other facility		PANCE	Not required prior to		
(Explain)							
Location of I	Destruction				· · · · · · · · · · · · · · · · · · ·		
CERTIFICATION: (APPL	of Destruction	4	•	nd belief.			
Owner			Tran	isporter <u>MAC</u>	Box 5	oil Eich	2 Serv
Ву			Add	tress P.O	80x 5	76 Hoth	5 pm
Title			Sign	name John	t Lays	for	
Date	······································		Tide	Siels A	18	Date_	1-4-0
OIL CONSERVATION D		Ci	MARIE PI	ETERSON		NOV	0720
Approved By	ters	Title UI	OLOGICAL , TECHN	NCIAN	M Date_	DISTRIBL	ЛІОН ВУ ОСО
A COPY OF THIS FORM MUST MISCELLANEOUS HYDROCAR OR MISCELLANEOUS HYDROC	BONS, AND MUST BE	ING TANK CLEANING PRESENTED WITH TAX	, REMOVAL OF VK BOTTOMS, S	SEDIMENT OIL EDIMENT OIL			nta Pe

Form C-117 A

Revised March 17, 1999

POOL CO



District I
1625 N. French Dr., Hobbs, NM 88240
District II
811 South First, Artesia, NM 88210
District III
1000 Rio Brazos Road, Aztec, NM 87410
District IV
2040 South Pacheco, Santa Fe, NM 87505

State of New Mexico Energy Minerals and Natural Resources

n Division
Submit 5 Copies to
Appropriate District Office
acheco
PERMIT NO. H - 44 7 3

Oil Conservation Division 2040 South Pacheco Sauta Fe. NM 87505

Operator or Owner Chenron - Texaco	Address HCR 60 Box 423 Loving tow N.M. 88226
Lease or Facility Name VGSAU Control Tank Batter	Location Sec 2 - 7185 - 234 E U.L Sec Two Ree.
OPERATION TO BE PERFORMED:	U.L. SecTwp Rge,
☐ Tank Cleaning ☐ Sediment Oil R	Removal Transportation of Miscellaneous Hydrocarbons
Operator or Owner Representative authorizing work	arry Ride Nour
Date Work to be Performed Soptember 8 20	203
TANK CLEANING DATA Tank Number G	Volume 3000 8815
Tank Type L) ele SEDIMENT OIL OR MISCELLANEOUS HYI	Acd Flat Bottom Volume Below Load Line 40 BBIS DROCARBON DATA
Sediment Oil from: Pit Cellar X	Other
MISCELLANEOUS OIL	
	Crude Terminal Refinery Other*
Catchings From: Gasoline Plant Gathering L	ines Sait Water Disposal System X Other*
Pipeline Break Oil or Spill	
*Other (Explain) Tonk Cleaning Gon Box	real Tenk
VOLUME AND DESTINATION: Estimated Volume	Bbls. Field test volume of good oil Bbls.
	SOO 129 150 (Not required prior to Division approval)
Destination (Name and Location of treating plant or other facil DESTRUCTION OF SEDIMENT OIL BY: Burn	110) Sundance Disposal Funice D.M on Huy 18
	ning Pit Disposal Use on Roads or firewalls Other
DESTRUCTION OF SEDIMENT OIL BY: Burn	ning Pit Disposal Use on Roads or firewalls Other
DESTRUCTION OF SEDIMENT OIL BY: Burn (Explain)	ning Pit Disposal Use on Roads or firewalls Other
DESTRUCTION OF SEDIMENT OIL BY: Burn (Explain) Location of Destruction Justification of Destruction CERTIFICATION: (APPLICATION MAY BE MADE BY	TelTHER OF THE FOLLOWING)
DESTRUCTION OF SEDIMENT OIL BY: Burn (Explain) Location of Destruction Justification of Destruction CERTIFICATION: (APPLICATION MAY BE MADE BY	TelTHER OF THE FOLLOWING)
DESTRUCTION OF SEDIMENT OIL BY: Burn (Explain) Location of Destruction Justification of Destruction CERTIFICATION: (APPLICATION MAY BE MADE BY hereby certify that the information above is true and complete to the	TelTHER OF THE FOLLOWING) e best of my knowledge and belief.
(Explain) Location of Destruction Justification of Destruction CERTIFICATION: (APPLICATION MAY BE MADE BY hereby certify that the information above is true and complete to the Owner Cheucon - Coraco	Transporter Pool Trucking
DESTRUCTION OF SEDIMENT OIL BY: Burn (Explain) Location of Destruction Justification of Destruction CERTIFICATION: (APPLICATION MAY BE MADE BY hereby certify that the information above is true and complete to the Owner Chevron - Texaco. By Jacry Rideaner	Transporter Pool Trucking Address 3221 Less County 2d Middle 10.11.
DESTRUCTION OF SEDIMENT OIL BY: (Explain) Location of Destruction Justification of Destruction CERTIFICATION: (APPLICATION MAY BE MADE BY I hereby certify that the information above is true and complete to the Owner Chevron - Texaco By Narry Rideaner Title Facility Rep Date 9-4-03	Title Lield Special Date 9-4-03
DESTRUCTION OF SEDIMENT OIL BY: (Explain) Location of Destruction Justification of Destruction CERTIFICATION: (APPLICATION MAY BE MADE BY hereby certify that the information above is true and complete to the Owner Chevron - Texaco By Jacry Ride andr Title Facility Rep Date 9-4-0-3 OIL CONSERVATION DIVISION	TelTHER OF THE FOLLOWING) e best of my knowledge and belief. Transporter Pool Tracking Address 3221 west County Del Holds D. M. Signature Regions Funite D. Morieles
DESTRUCTION OF SEDIMENT OIL BY: (Explain) Location of Destruction Justification of Destruction CERTIFICATION: (APPLICATION MAY BE MADE BY I hereby certify that the information above is true and complete to the Owner Chevery Title Facility Rep Date 9-4-03 OIL CONSERVATION DIVISION Approved By Many Markets Approved By Many Markets ONE OF SEDIMENT OIL BY: Burn (Explain) Location of Destruction Location of Destruction Justification of Destruction Location of Destruction Distribution Distribution Approved By Many Location of Destruction Location of D	Title GEOLUGICAL / PETROLEUM Disposal Funite 12.m on Horth Funit
DESTRUCTION OF SEDIMENT OIL BY: (Explain) Location of Destruction Justification of Destruction CERTIFICATION: (APPLICATION MAY BE MADE BY I hereby certify that the information above is true and complete to the Owner Chevron - Texaco By Jacy Ride andr Title Facility Rep Date 9-4-0-3 OIL CONSERVATION DIVISION Approved By Julian - Julian Julian Julian Approved By Julian J	Title GEOLUGICAL / PETROLEUM GEOLUGICAL / PETROLEUM Title GEOLUGICAL / PETROLEUM Title GEOLUGICAL / PETROLEUM Date 9/4/03 TECHNICIAN DISTRIBUTION BY OCD (THAT TANK BOTTOMS SEDIMENT OIL OR
DESTRUCTION OF SEDIMENT OIL BY: (Explain) Location of Destruction Justification of Destruction CERTIFICATION: (APPLICATION MAY BE MADE BY hereby cartify that the information above is true and complete to the Owner Chevery Title Facility Rep Date 9-4-03 OII. CONSERVATION DIVISION Approved By Many Machinel	Title GEOLUGICAL / PETROLEUM GEOLUGICAL / PETROLEUM Title GEOLUGICAL / PETROLEUM TITLE GEOLUGICAL / PETROLEUM TECHNICIAN Distribution By OCD EANING, REMOVAL OF SEDIMENT OIL OR (ITH TANK BOTTOMS SEDIMENT OIL OR

- Submit 5 copies to Appropriate District Colline

DISTRICTI P.O.Box 1980, Hobbs, NM 88241-1980

DISTRICTE P.O. Drawer DD. Anesia, NM 88211-0719

DISTRICTI

State of New Mexico Energy, Minerals and Natural Resources Department

OIL CONSERVATION DIVISION

P.O. Box 2088

Revised 4-1-9

Form C-117,

Santa Fo. New Mexico 87504-2088 1000 Rio Brazos Rd, Azzec, NM 87410 TANK CLEANING. SEDIMENT OIL REMOVAL TRANSPORTATION OF MISCELLANEOUS HYDROCARBONS AND DISPOSAL PERMIT Address 1410 West Co Rd Lease or Facility Name U.L. - Sec. - Twp. - Rga OPERATION TO BE PERFORMED: ☐ Tank Cleaning ☐ Sediment Oil Removal Transportation of Miscellancous Hydrocarbons Dennis Operator or Owner Representative authorizing work_ Date Work to be Performed 10-27-03 TANK CLEANING DATA Tank Number P/W 400 BBLS Volume Flat Bottom Volume Below Load Line_ SEDIMENT OF OR MISCELLANEOUS HYDROCARBON DATA Seciment Oil from: Pit Cellar X Other MISCELLANEOUS OIL Pipeline Station Crude Terminal Refinery Tank Bozoms From: Other Catchings From: Gasoline Plant Gathering Lines Salt Water Disposal System X Other Pipeline Break Oil or Spill 🔲 lank **VOLUME AND DESTINATION:** Estimated Volume Bbis. Field test volume of good oil Bhis (Not required prior to Division approval) Destination (Name and Location of treating plant or other facility)_ DESTRUCTION OF SEDIMENT OIL BY: Burning Pit Disposal Use on Roads or firewalls Other: (مندادهها) Location of Destruction Justification of Destruction, <u>ERTIFICATION: (APPLICATION MAY BE MADE BY EITHER OF THE FOLLOWING)</u> I hereby certify that the information above is true and complete to the best of my knowledge and belief. Ho bbs 24-03 JL CONSERVATION DIVISION

COPY OF THIS FORM MUST BE ON LOCATION DURING TANK CLEANING, REMOVAL OF SEDIMENT OIL OR ISCELLANEOUS HYDROCARBONS, AND MUST BE PRESENTED WITH TANK BOTTOMS, SEDIMENT OIL R MESCELLANEOUS HYDROCARBONS AT THE TREATING PLANT TO WHICH IT IS DELIVERED.

DISTRIBUTION BY COD 1 Same Fe 1 File 1 Operator | Transporter (2) + Submit 5 copies to Appropriate District Offic P.O.Box 1980, Hobbs, NM 88241-1980 DISTRICT II P.O. Drawer DD, Anesia, NM 88211-0719

DISTRICT III

State of New Mexico Energy, Minerals and Natural Resources Department

Form C-117 A Revised 4-1-91

OIL CONSERVATION DIVISION

P.O. Box 2088

Santa Fe, New Mexico 87504-2088

PERMIT NO. 4-26435

Operator Transporter (2)

1000 Rio Brazos I	Rd, Aztec, NM 87410	Santa Fe, New Mexico 87	'504-2088	PERMIT NO. <u>H-26433</u>
TANK CLE	ANING, SEDIMENT OIL REMOVAL,	TRANSPORTATION OF MISC	ELLANEOUS HYDRO	CARBONS AND DISPOSAL PERMIT
	RICE OPERATIVELY CO			
Lease or Facility Na	me JUSTIS SWA WRI	1 4-2	Location SE	CATA65R34E
				U.L Sec Twp Rge.
OPERATION I	O BE PERFORMED: ☐ Tank Cleaning ☐ Sedim	ent Oil Removal Transpo	ortation of Miscellaneous H	ydrocarbons
	Operator or Owner Representative author	izing work <u>CAMA MAX</u>	Well	
	Date Work to be Performed	-24-03	· · · · · · · · · · · · · · · · · · ·	150 RRL
	TANK CLEANING DATA Tank !		Volume	500 BBL
	Tank T SEDIMENT OIL OR MISCELL	TYPE FIBELGIASS TYPE FIBELGIASS ANEOUS HYDROCARBON	Volume Belo	ow Load Line V/A
	Sediment Oil from: Pit	Cellar Other		
	MISCELLANEOUS OIL Tank Bottoms From: Pipelin	ne Station	Refinery	Other*
	Catchings From: Gasoline Plant	Gathering Lines Salt	Water Disposal System	Other*
	Pipeline Break Oil or Spill			
	*Other (Explain)			
VOLUME AN	Destination (Name and Location of trea		WANKE PARAGE	Diume of good oilBbls. Not required prior to Division approval)
	5 miles D.E. DE EUR	ICE, D.M. EN DEAT	EKOMI. TO	
DESTRUCTIO	ON OF SEDIMENT OIL BY: (Explain)	Burning	Pit Disposal	Use on Roads or firewalls Other
	Location of Destruction			
	Justification of Destruction			
	ION: (APPLICATION MAY BE MAI certify that the infomation above is true an			
	Owner		Transporter Mac LASK	LY'S DIEFIELD SEKUKE INC.
	Ву		Address P.D. Pox 53	80 HOBAS D.M. 8824/
	Title		Signature Store	gh. ked
	Date		Title Eio d Ru	Date 10/14/03
OIL CONSER	VATION DIVISION -	h	,	
Approved By	Guda J. Will	Lew Tile Ran	azemen (d	ind Date 10/24/03
			11 OF ORDER	DISTRIBUTION BY OCD Sapia Fe
MISCELLANEOU	FORM MUST BE ON LOCATION DURI S HYDROCARBONS, AND MUST BE P	RESENTED WITH TANK BOTTO	OMS, SEDIMENT OIL	File

+ Submit 5 copies to Appropriate District Of DISTRICTI P.O.Box 1980, Hobbs, NM 88241-1980

State of New Mexico Energy, Minerals and Natural Resources Department

Form C-117 A Revised 4-1-9

DISTRICT II P.O. Drawer DD, Artesia, NM 88211-0719

OIL CONSERVATION DIVISION 2040 Pacheco St.

NM 87505 Santa Fe,

PERMIT NO. H-2642

DISTRICT III 1000 Rio Brazos Rd, Aztec, NM 87410

	er RICE OPERATING	Address 131 (D. TAYLOR HOBBS, D.M. 88940
Lease or Facility	Name HOBBS EAST SWOOD VIER SWA) ALMA	574710W Location SEC 30 7/85 A 39E
	N TO BE PERFORMED:	U.L Sec Twp Rge.
	Tank Cleaning Sediment Oil Removal	Transportation of Miscellaneous Hydrocarbons
	Operator or Owner Representative authorizing work	la MAXWELL
	Date Work to be Performed 22 Oct, 2003	
	TANK CLEANING DATA Tank Number N/A	Volume 250B3L
	Tank Type <u>FIBELGA</u> SEDIMENT OIL OR MISCELLANEOUS HYDRO	
	Sediment Oil from: Pit Cellar [Other
	MISCELLANEOUS OIL Tank Bottoms From: Pipeline Station Crud	e Terminal 🗌 Refinery 🔲 Other*
	Catchings From: Gasoline Plant Gathering Lines	Salt Water Disposal System Other*
	Pipeline Break Oil or Spill	
	*Other (Explain)	
VOLUME A	AND DESTINATION: Estimated Volume	
YOLUME !	Destination (Name and Location of treating plant or other fa	(Not required prior to Division approval)
VOLUME A	Destination (Name and Location of treating plant or other fa	cility) SUNDANCE PARABO FACILITY 5 MILES
	Destination (Name and Location of treating plant or other fa N. E. OF EUNICE ON BITATE H. TION OF SEDIMENT OIL BY:	(Not required prior to Division approval) cility) SUNDANCE PARABO FACILITY 5 MILES WHY 18
	Destination (Name and Location of treating plant or other fa N. E. OF EUNICE ON BRATE H. TION OF SEDIMENT OIL BY: (Explain)	(Not required prior to Division approval) cility) SUNDANCE PARABO FACILITY 5 MILES WHY 18
	Destination (Name and Location of treating plant or other fa N. E. OF EUNICE ON BRATE H. TION OF SEDIMENT OIL BY: (Explain) Location of Destruction	cility) SUNDANCE PARABO FACILITY 5 MILES
DESTRUCT	Destination (Name and Location of treating plant or other fa N. E. OF EUNICE ON BITTE H. TION OF SEDIMENT OIL BY: (Explain) Location of Destruction Justification of Destruction	(Not required prior to Division approval) Cility) SUNDANCE PARABO FACILITY SMILES Luy 18 Ling Pit Disposal Use on Roads or firewalls Ot
DESTRUCT	Destination (Name and Location of treating plant or other fa N. E. OF EUNICE ON BRATE H. TION OF SEDIMENT OIL BY: (Explain) Location of Destruction	(Not required prior to Division approval) Cility) SUNDANCE PARABO FACILITY 5 MILES Luy 18 Ling Pit Disposal Use on Roads or firewalls Or THE FOLLOWING)
DESTRUCT	Destination (Name and Location of treating plant or other fa N. E. OF EUNICE ON BITATE HO ITON OF SEDIMENT OIL BY: Burn (Explain) Location of Destruction Justification of Destruction ATION: (APPLICATION MAY BE MADE BY EITHER OF	(Not required prior to Division approval) Cility) SUNDANCE PARABO FACILITY 5 MILES Long Bit Disposal Use on Roads or firewalls Other THE FOLLOWING) St of my knowledge and belief.
DESTRUCT	Destination (Name and Location of treating plant or other fa N. E. OF EUNICE ON BITTE HO TION OF SEDIMENT OIL BY: (Explain) Location of Destruction Justification of Destruction ATION: (APPLICATION MAY BE MADE BY EITHER OF reby certify that the information above is true and complete to the be	(Not required prior to Division approval) Cility) SUNDANCE PARABO FACILITY 5 MILES Long 8 The Following) St of my knowledge and belief. Transporter MACLASKEY DILFIELD SERVKE, IN
DESTRUCT	Destination (Name and Location of treating plant or other fa N. E. OF EUNICE ON BITTE H. ITON OF SEDIMENT OIL BY: (Explain) Location of Destruction Justification of Destruction ATION: (APPLICATION MAY BE MADE BY EITHER OF reby certify that the information above is true and complete to the becomes	(Not required prior to Division approval) Cility) SUNDANCE PARABO FACILITY 5 MILES Long 8 The Following) St of my knowledge and belief. Transporter MACLASKEY DILFIELD SERVKE, IN

GEOLOGICAL / PETROLEUM TECHNICIAN A COPY OF THIS FORM MUST BE ON LOCATION DURING TANK CLEANING, REMOVAL OF SEDIMENT OIL OR

Approved By

DISTRIBUTION BY OCD Santa Po File

Operator

MISCELLANEOUS HYDROCARBONS, AND MUST BE PRESENTED WITH TANK BOTTOMS, SEDIMENT OIL OR MISCELLANEOUS HYDROCARBONS AT THE TREATING PLANT TO WHICH IT IS DELIVERED.

+ Submit 5 copies to Appropriate District Offi DISTRICT I
P.O.Box 1980, Hobbs, NM 88241-1980 **DISTRICT II**

P.O. Drawer DD, Artesia, NM 88211-0719

State of New Mexico Energy, Minerals and Natural Resources Department

Form C-117 A

OIL CONSERVATION DIVISION

2040 Pacheco St.

Revised 4-1-9

1000 Rio Brazos Rd, Azzec, NM 87410	Santa Fe,	NM 87505	PERMIT NO.	-2646
TANK CLEANING, SEDIMENT OIL REMOVAL, TR	RANSPORTATION OF	F MISCELLANEOUS HYDRO	CARBONS AND DISPOS	SAL PERMIT
Operator or Owner SAGA PETROLEUM LLC		Address 2121 FREN	ICH DRIVE HOBE	5 NM 8824
Lease or Facility Name State AE		Location	36 J U.L Sec Twp	16 36
OPERATION TO BE PERFORMED:			•	Kgc.
7		Transportation of Miscellaneous		
Operator or Owner Representative authorizing		•		
Date Work to be Performed OCTOR			50n	
TANK CLEANING DATA Tank Nu	1.	Volume	elow Load Line 33	***************************************
Tank Typ SEDIMENT OIL OR MISCELLAN		RBON DATA	How Load Line	<u> </u>
Sediment Oil from: Pit	Cellar Other			
MISCELL'ANEOUS OIL Tank Bottoms From: Pipeline	Station	ninal Refinery 🗌	Other*	
Catchings From: Gasoline Plant	Gathering Lines	Salt Water Disposal System	Other*	
Pipeline Break Oil or Spill				
*Other (Explain)				
VOLUME AND DESTINATION: Estimate Destination (Name and Location of treating)	d Volume 3015	, ,	volume of good oil	Bbls.
DESTRUCTION OF SEDIMENT OIL BY: (Explain)	Burning	Pit Disposal	Use on Roads or firewalls	Othe
Location of Destruction				
Justification of Destruction				
CERTIFICATION: (APPLICATION MAY BE MADE I hereby certify that the infomation above is true and				
Owner		Transporter Mixe	ASKEY DILFLELD S	ERUICE IA
Ву		Address P. O. B	0x 580 HOBBS, N	M 88241
Title		Signature	e Lazh	
Date		Title Sels	Rog Date	10-20-
OIL CONSERVATION DIVISION		MADIC DETERMAN	OOT	A 2002
Approved By Marie Letters	Title GEO	MARIE PETERSON LOGICAL / PETROLEU	IM: Date	2003
		TECHNICIAN	DISTRI	BUTION BY OCD
A COPY OF THIS FORM MUST BE ON LOCATION DURING MISCELLANEOUS HYDROCARBONS, AND MUST BE PRE OR MISCELLANEOUS HYDROCARBONS AT THE TREAT	ESENTED WITH TANK	BOTTOMS, SEDIMENT OIL	· · · · · · · · · · · · · · · · · · ·	Santa Po File

District 1
1625 N. French Dr., Hobbs, NM 88240
District II
1301 W. Grand Avenue, Artesia, NM 88210
District III
1000 Rio Brazos Road, Aztec, NM 87410
District IV

State of New Mexico Energy Minerals and Natural Resources

Form C-117 A
Revised June 10, 2003

Oil Conservation Division 1220 South St. Francis Dr. Santa Fe, NM 87505 Submit 5 Copies to Appropriate District Office

DISTRIBUTION BY OCD

Santa Fc

Operator
Transporter (2)

File

1220 S. St. Francis Dr., Santa Fc, NM 87505 PERMIT NO. TANK CLEANING, SEDIMENT OIL REMOVAL, TRANSPORTATION OF MISCELLANEOUS HYDROCARBONS AND DISPOSAL PERMIT Operator or Owner Lease or Facility Name OPERATION TO BE PERFORMED: M Tank Cleaning Sediment Oil Removal Transportation of Miscellaneous Hydrocarbons Operator or Owner Representative authorizing work_ Date Work to be Performed TANK CLEANING DATA Tank Number Frequel Florter Volume Below Load Line SEDIMENT OIL OR MISCELLANEOUS HYDROCARBON DATA Sediment Oil from: Cellar Pit Pit MISCELLANEOUS OH Pipeline Station ☐ Other* ☐ Crude Terminal ☐ Refinery Tank Bottoms From: Gasoline Plant Gathering Lines Salt Water Disposal System Other* Catchings From: Pipeline Break Oil or Spill *Other (Explain) Bbls. Field test volume of good oil **VOLUME AND DESTINATION:** Estimated Volume Bbls. (Not required prior to Division approval) Destination (Name and Location of treating plant or other facility) DESTRUCTION OF SEDIMENT OIL BY: Pit Disposal Use on Roads or firewalls ☐ Other ☐ Burning (Explain) Location of Destruction Justification of Destruction **CERTIFICATION: (APPLICATION MAY BE MADE BY EITHER OF THE FOLLOWING)** I hereby certify that the information above is true and complete to the best of my knowledge and belief Addresi Supervisor Signature INV SMITH @ LINKENSAGY. COM E-mail At OIL CONSERV **GEOLOGICA** Approved By

TECHNICIAN

A COPY OF THIS FORM MUST BE ON LOCATION DURING TANK CLEANING, REMOVAL OF SEDIMENT OIL OR

MISCELLANEOUS HYDROCARBONS, AND MUST BE PRESENTED WITH TANK BOTTOMS, SEDIMENT OIL OR

MISCELLANEOUS HYDROCARBONS AT THE TREATING PLANT TO WHICH IT IS DELIVERED.

P.O.Box 1980, Hobbs, NM 88241-1980

DISTRICT II

P.O. Drawer DD, Anesia, NM 88211-0719

DISTRICT III
1000 Rio Brazos Rd. Aztec. NM. 87410

State of New Mexico
Energy, Minerals and Natural Resources Department

Form C-117 A Revised 4-1-91

Transporter (2)

OIL CONSERVATION DIVISION

P.O. Box 2088

Santa Fe, New Mexico 87504-2088

1000 Kio Brazos Kd,	Aziec, NM 8/410 Salita Fe, New Mexico 8/304-2088 PERMIT NO. // - & 5 JEO
TANK CLEAN	ING, SEDIMENT OIL REMOVAL, TRANSPORTATION OF MISCELLANEOUS HYDROCARBONS AND DISPOSAL PERMIT
Operator or Owner	KELLY ACCUSKEY DILFIELD SELVICES Address P.O. BOX 580 HOBBS, NM 8824/
	MACLASKEY MONUMENT PLANT (BANDERA) Location SEC 16-T205-R 37E U.L Sec Twp Rge.
OPERATION TO	BE PERFORMED: Tank Cleaning Sediment Oil Removal Transportation of Miscellaneous Hydrocarbons
(Operator or Owner Representative authorizing work KELLY MACLASKEY
I	Date Work to be Performed 30 SEPT 2003
, r	FANK CLEANING DATA Tank Number 7-1 Volume 500 Bbl
<u>.</u>	Tank Type_WELDE O FLAT Volume Below Load Line_50 Bb1 SEDIMENT OIL OR MISCELLANEOUS HYDROCARBON DATA
\$	Sediment Oil from: Pit Cellar Other
-	MISCELLANEOUS OIL. Tank Bottoms From: Pipeline Station Crude Terminal Refinery Other*
(Catchings From: Gasoline Plant Gathering Lines Salt Water Disposal System Other*
	Pipeline Break Oil or Spill
:	*Other(Explain)
	Destination (Name and Location of treating plant or other facility) SUNDANCE PARABO FACILITY 5 mile N. E. OF EUNICE ON STATE Hwy 18.
	OF SEDIMENT OIL BY: Burning Pit Disposal Use on Roads or firewalls Other (Explain)
· * * .,	Location of Destruction
,	Justification of Destruction
	N: (APPLICATION MAY BE MADE BY EITHER OF THE FOLLOWING) rify that the infomation above is true and complete to the best of my knowledge and belief.
•	OwnerTransporter_MACLASKEY OUF IELD SERVICE
j	By Address P.O. Box 580 HobBS, NM 88
•	Title Signature
Ţ	Date
OIL CONSERVA	MARIE PETERSON DOTA A COOR
Approved By 1	Title GEOLOGICAL / PETROLEUM Date OCT 0 1 2003
MISCELLANEOUS H	RM MUST BE ON LOCATION DURING TANK CLEANING, REMOVAL OF SEDIMENT OIL OR IYOROCARBONS, AND MUST BE PRESENTED WITH TANK BOTTOMS, SEDIMENT OIL US HYDROCARBONS AT THE TREATING PLANT TO WHICH IT IS DELIVERED.

- Submit 5 copies to Appropriate District Office DISTRICT I

P.O.Box 1980, Hobbs, NM 88241-1980

DISTRICT II

P.O. Drawer DD, Anesia, NM 88211-0719

DISTRICT III
1000 Rio Brazos Rd, Aztec, NM 87410

State of New Mexico Energy, Minerals and Natural Resources Department

Form C-117 A Revised 4-1-91

OIL CONSERVATION DIVISION

P.O. Box 2088 Santa Fe. New Mexico 87504-2088 PERMIT NO H-2/36/

Operator Transporter (2)

1000 140 214501	PERIVIT NO.
TANK CLE	NNING, SEDIMENT OIL REMOVAL, TRANSPORTATION OF MISCELLANEOUS HYDROCARBONS AND DISPOSAL PERMIT
Operator or Owner_	MACIASKEY OILFIELD SERVICES Address P.O. BOX 580 HOBBS, NM 88241
Lease or Facility Nar	DE MACLASKEY MONUMENT PLANT (BANDERA) LOCATION SEC/16-T205-R37E U.L Sec Twp Rge.
OPERATION T	O BE PERFORMED: [X] Tank Cleaning Sediment Oil Removal Transportation of Miscellaneous Hydrocarbons
	Operator or Owner Representative authorizing work KELLY MACLASKEY
	DateWork to be Performed 10-1-03
	TANK CLEANING DATA Tank Number Volume SOO
	Tank Type 5 FC C Volume Below Load Line SEDIMENT OIL OR MISCELLANEOUS HYDROCARBON DATA
	Sediment Oil from: Pit Cellar Other
	MISCELLANEOUS OIL Tank Bottoms From: Pipeline Station Crude Terminal Refinery Other*
	Catchings From: Gasoline Plant Gathering Lines Salt Water Disposal System Other*
	Pipeline Break Oil or Spill
	*Other (Explain)
<u>VOLUME AN</u>	DESTINATION: Estimated Volume 50 Bbls. Field test volume of good oil Bbls. (Not required prior to Division approval) Destination (Name and Location of treating plant or other facility) SUNDANCE PARABO FACILITY & MILES N.F. OF EUNICE DN STATE Hwy 18
DESTRUCTIO	N OF SEDIMENT OIL BY: Burning Pit Disposal Use on Roads or firewalls Other (Explain)
	Location of Destruction
	Justification of Destruction
	ON: (APPLICATION MAY BE MADE BY EITHER OF THE FOLLOWING) certify that the information above is true and complete to the best of my knowledge and belief.
	Owner Transporter MACLASKEY OILFIELD SERVICES
	ByAddress P.O. Box 580 Hobbs, NM 882
	TitleSignature
	Date Title_ Suls figs Date 10-1-03
OIL CONSER	MARIE PETERSON OCT 0 1 200
Approved By	Title GEOLOGICAL / PETROLEUM Date TECHNICIAN DISTRIBUTION BY OCD
A COPY OF THIS I	ORM MUST BE ON LOCATION DURING TANK CLEANING, REMOVAL OF SEDIMENT OIL OR
	DUS HYDROCARBONS AT THE TREATING PLANT TO WHICH IT IS DELIVERED

Submit 5 copies to Appropriate District Offices

DISTRICTI

DISTRICTI P.O.Box 1980, Hobbs, NM 88241-1980

P.O. Drawer DD, Ameria, NM 88211-6719

State of New Mexico Energy, Minerals and Natural Resources Department

Form C-117. Revised 4-1-!

OIL CONSERVATION DIVISION

P.O. Box 2088

11

/ Operator

1000 Rio Brazos Rd, Azise, NM 87410	Santa Fe, New Mexico	87504-2088 PERM	MIT NO. $H - 263$
TANK CLEANING, SEDIMENT OIL REMOV	/AĹ, TRANSPORTATION OF L	IISCELLANEOUS HYDROCARBON	S AND DISPOSAL PERMIT
Operator of Owner CONOCO Phi	llips	Address West Co Ro	1 Hobbs NI
Lease or Facility Name_ <u>SEMU_RM</u>	T' BTCY	<u> Location S 20 - 7</u>	
OPERATION TO BE PERFORMED:		nsponation of Miscellaneous Hydrocarbo	U.L Scc Twp Rgc. ns
	nuthorizing work <u>Stan</u>	Moran	
Date Work to be Performed 16	0-1-03		
TANK CLEANING DATA	Sank Number 5x20 Hea	ter Volume_	·····
	Fank Type Welded ELLANEOUS HYDROCARRO	Volume Below Load L	ine
Seciment Oil from:	ii 🔲 Cellar 🗹 Other		
MISCELLANEOUS OIL. Tank Bozoms From:	Pipeline Sussion 🔲 Crude Termina	al Refinery V Other	
Catchings From: 🔲 Gasoline Pla	unt Gathering Lines .	Salt Water Disposal System 🛛 (Other*
Pipeline Break Oil or Spill 🔲		,	·
*Other (Explain) Rout	ine Cleaning		
	J		
VOLUME AND DESTINATION:	istimated Volume	Bbls. Field test volume of go	od oil Bbis.
•		(Not required pr	nor to Division approval)
,	f treating plant or other facility)	Strudince Sup	· · · · · · · · · · · · · · · · · · ·
Eunice Nr			
DESTRUCTION OF SEDIMENT OIL BY: (Explain)	Burning	Pit Disposal Use on Rose	is or firewalls Y Other
Location of Destruction			
Justilication of Destruction			
TERTIFICATION: (APPLICATION MAY BE A	AADE BY EITHER OF THE FOLL	OWING)	
I hereby certify that the information above is tr	ie and complete to the best of my kno	~	
Owner Conoco F	hellips	Transponer FOOL C	0
By Stan Mor	an	Address 3221 Wes	T Co Rd
Tide Lease Open	TO C	Signature Randy	Davis
Date 9-30-03		Tide Supervisor	Date 9-30-03
IL CONSERVATION DIVISION		RIE PETERSON	SEP 3 0 2003
aproved By / Well feller	Title GEOLOG	ICAL / PETROLEUM Date FECHNICIAN	DISTRIBUTION BY CCD
COPY OF THIS FORM MUST BE ON LOCATION D	•	·	Samue Fe
ISCELLANEOUS HYDROCARBONS, AND MUST B	E PRESENTED WITH TANK BOT	TOMS, SEDIMENT OIL	1 File

R MISCELLANEOUS HYDROCARBONS AT THE TREATING PLANT TO WINCH IT IS DELIVERED.

P.O.Box 1980, Hobbs, NM 88241-1980

DISTRICT II

P.O. Drawer DD, Anesia, NM 88211-0719

DISTRICT III
1000 Rio Brazos Rd, Aziec, NM 87410

State of New Mexico Energy, Minerals and Natural Resources Department

Form C-117 A Revised 4-1-91

OIL CONSERVATION DIVISION

P.O. Box 2088 Santa Fe, New Mexico 87504-2088 PERMIT NO. 4-26354

Operator
Transporter (2)

TANK CLEA	ANING, SEDIMENT OIL REMOVAL, TRANSPORTATION C	F MISCELLANEOUS HYD	ROCARBON	NS AND DISPOSAL PERMIT
Operator or Owner	AVEA	Address P.O. Box	2 3193	MIOLANS, TX 79702
ease or Facility Nam	ne AMERADA HARDIN	Location_U	INIT B	24-7775-R386
OPERATION TO	O BE PERFORMED:			U.L Sec Twp Rge.
	Tank Cleaning Sediment Oil Removal	Transponation of Miscellaneo	ous Hydrocarb	ons
	Operator or Owner Representative authorizing work CLAY	TIPTON		
	Date Work to be Performed 30 SEPT, 2003			
	TANK CLEANING DATA Tank Number 51066-6	1-1519 Volume	500	
	Tank Type WELDED SEDIMENT OIL OR MISCELLANEOUS HYDROCA		e Below Load	Line 33
	Sediment Oil from: Pit Cellar Oth	er		
	MISCELLANEOUS OIL Tank Bottoms From: Pipeline Station Crude Te	rminal Refinery [Other*	
	Catchings From: Gasoline Plant Gathering Lines [Salt Water Disposal Syste	m 🗀	Other*
	Pipeline Break Oil or Spill			
	*Other (Explain)			
VOLUME ANI	DESTINATION: Estimated Volume 60 Destination (Name and Location of treating plant or other facility 5 miles N.E. of Eunice, 1		est volume of (Not required) ARABO	good oilBbls. B prior to Division approval) FACILITY
DESTRUCTIO	ON OF SEDIMENT OIL BY: Buming (Explain)	Pit Disposal	Use on Ro	oads or firewalls Other
	Location of Destruction	<i>:</i> .		
•	Justification of Destruction			
	ION: (APPLICATION MAY BE MADE BY EITHER OF THE certify that the information above is true and complete to the best of			
	Owner	Transponer	claskey	Durieus Seevice D. Hoges, NM 88241
	Ву		_	. // /
	Title	Signature	ough . K	See St.
	Date	Title Eight	Ref_	Date
OIL CONSERV	VATION DIVISION,	MARIE PETERSO	N	SEP 3 0 2003
Approved By	Marie Letterson Title	GEOLOGICAL / PETRO	N ELINA	Oate
(TECHNICIAN		DISTRIBUTION BY OCD
	FORM MUST BE ON LOCATION DURING TANK CLEANING, S HYDROCARBONS, AND MUST BE PRESENTED WITH TAN			Santa Fe

OR MISCELLANEOUS HYDROCARBONS AT THE TREATING PLANT TO WHICH IT IS DELIVERED.

+ Submit 5 copies to Appropriate District Office DISTRICTI

P.O.Box 1980, Hobbs, NM 88241-1980

State of New Mexico Energy, Minerals and Natural Resources Department

Form C-117 A Revised 4-1-91

DISTRICTI P.O. Drawer DD, Artesia, NM 88211-0719

P.O. Box 2088

OIL CONSERVATION DIVISION

DISTRICT III

Santa Fe. New Mexico 87504-2088 1000 Rio Brazos Rd, Aztec, NM 87410 TANK CLEANING, SEDIMENT OIL REMOVAL, TRANSPORTATION OF MISCELLANEOUS HYDROCARBONS AND DISPOSAL PERMIT Operator or Owner RICE OPERATING Address 1340 TAYLOR HOP Lease or Facility Name EME Sun (1) ELL K-33 OPERATION TO BE PERFORMED: Tank Cleaning Sediment Oil Removal Transportation of Miscellaneous Hydrocarbons Operator or Owner Representative authorizing work Date Work to be Performed_ TANK CLEANING DATA Tank Number 1)/A A STORBAL Volume Below Load Line_ Tank Type FIREKELASS SEDIMENT OIL OR MISCELLANEOUS HYDROCARBON DATA Sediment Oil from: Pit Cellar Other MISCELLANEOUS OIL Pipeline Station Crude Terminal Refinery Tank Bottoms From: Other* Catchings From: Gasoline Plant Gathering Lines Salt Water Disposal System Other* Pipeline Break Oil or Spill *Other (Explain)_ **YOLUME AND DESTINATION:** Estimated Volume Field test volume of good oil Bbls. (Not required prior to Division approval) Destination (Name and Location of treating plant or other facility) SUNDANCE DE OF EUNICE DU DU STATE DESTRUCTION OF SEDIMENT OIL BY: Burning Pit Disposal Use on Roads or firewalls . Other (Explain)_ Location of Destruction Justification of Destruction **CERTIFICATION:** (APPLICATION MAY BE MADE BY EITHER OF THE FOLLOWING) I hereby certify that the infomation above is true and complete to the best of my knowledge and belief. OIL CONSERVATION DIVISION MARIE PETERSON SEP Title GEOLOGICAL / PETROLEUM Approved By

A COPY OF THIS FORM MUST BE ON LOCATION DURING TANK CLEANING, REMOVAL OF SEDIMENT OIL OR MISCELLANEOUS HYDROCARBONS, AND MUST BE PRESENTED WITH TANK BOTTOMS, SEDIMENT OIL OR MISCELLANEOUS HYDROCARBONS AT THE TREATING PLANT TO WHICH IT IS DELIVERED.

DISTRIBUTION BY OCD Santa Fe File Operator Transporter (2) + Submit 5 copies to Appropriate District Office DISTRICTI

P.O.Box 1980, Hobbs, NM 88241-1980

DISTRICT II

P.O. Drawer DD, Artesia, NM 88211-0719

DISTRICT III 1000 Rio Brazos Rd, Aztec, NM 87410

State of New Mexico Energy, Minerals and Natural Resources Department

Form C-117 A Revised 4-1-91

OIL CONSERVATION DIVISION

P.O. Box 2088

Santa Fe, New Mexico 87504-2088

<i>i.</i> 1	
7 - 2	631
PERMIT NO. 77	01

TANK CLEANING, SEDIMENT OIL REMOVAL, TRANSPORTATION OF	F MISCELLANEOUS HYDROCARBONS AND DISPOSAL PERMIT
Operator or Owner CROWN RUEST	Address/05EAUE, Kom. T. TX 78745
Lease or Facility Name CARRIE O. DAUIS	LocationLocation
OPERATION TO BE PERFORMED:	U.L Sec Twp Rge.
	Transportation of Miscellaneous Hydrocarbons
Operator or Owner Representative authorizing work	Y COWAN
Date Work to be Performed 9-17-03	
TANK CLEANING DATA Tank Number WA	VolumeVO BBL
Tank Type	Volume Below Load Line /4/BEL RBON DATA
Sediment Oil from: Pit Cellar Cother	
MISCELLANEOUS OIL Tank Bottoms From: Pipeline Station Crude Term	ninal Refinery Duher*
Catchings From: Gasoline Plant Gathering Lines	Salt Water Disposal System Other*
Pipeline Break Oil or Spill	
*Other (Explain)	<u> </u>
Destination (Name and Location of treating plant or other facility) SMIPS W.E. DE EUNKE, N.M. BD DESTRUCTION OF SEDIMENT OIL BY: (Explain) Burning	
Location of Destruction	
Justification of Destruction	
CERTIFICATION: (APPLICATION MAY BE MADE BY EITHER OF THE FO	y knowledge and belief.
Owner	Transporter Mar Klaskey's ON FIRM SEAD. Tak
Ву	Address <u>P. O. Bo X 580 Ho BBS, D. M. 88241</u>
Title	Signature Alexand N. Karol
Date	Title Freld Reft. Date 9/17/03
A COPY OF THIS FORM MUST BE ON LOCATION DURING TANK CLEANING, R MISCELLANEOUS HYDROCARBONS, AND MUST BE PRESENTED WITH TANK	MARIE PETERSON OLOGICAL / PETROLEUM Date TECHNICIAN EMOVAL OF SEDIMENT OIL OR BOTTOMS, SEDIMENT OIL
OR MISCELLANEOUS HYDROCARBONS AT THE TREATING PLANT TO WHICH	ITIS DELIVERED. Operator Transporter (2)

District I 1625 N. French Dr., Hobbs, NM 88240 District II 811 South First, Artesia, NM 88210 District III 1000 Rio Brazos Road, Aztec, NM 87410 District IV 2040 South Pacheco, Santa Fe, NM 87505

State of New Mexico Energy Minerals and Natural Resources

Form C-117 A Revised March 17, 1999

Oil Conservation Division 2040 South Pacheco Santa Fe. NM 87505 Submit 5 Copies to Appropriate District Office

TANK CLEANING, SEDIMENT OIL REMOVAL, TRANSPORTATION OF MISCELLANEOUS HYDROCARBONS AND DISPOSAL PERMIT

Trator or Owner Phillips Petroleum Address HC to Box to Louing from N.M. 88220

Operator or Owner Phillips Petroleum	Address HClan Box lds Lovington N.M 88211
Lease or Facility Name Santa Fe 133 Tank Battery	Location <u>Sec 31 7/75 - R 35E</u> UL - Sec -Twn - Rge
OPERATION TO BE PERFORMED: Tank Cleaning Sediment Oil Remove	G.B. See. Cup. Tige.
Operator or Owner Representative authorizing work Tom	Taylor
Date Work to be Performed 9-18-03	
TANK CLEANING DATA Tank Number /	Volume 500 BBI
Tank Type Welgled SEDIMENT OIL OR MISCELLANEOUS HYDROG	
Sediment Oil from: Pit Cellar 🗶 Other	·
MISCELLANEOUS OIL Tank Bottoms From: Pipeline Station Crude	Terminal Refinery Other*
Catchings From: Gasoline Plant Gathering Lines Pipeline Break Oil or Spill	Salt Water Disposal System
*Other (Explain) Tank Cleaning	
Destination (Name and Location of treating plant or other facility) DESTRUCTION OF SEDIMENT OIL BY: Burning	(Not required prior to Division approval)
(Explain)	The Disposal Cost of Roads of Intewalls Country
Location of Destruction	
Justification of Destruction	
CERTIFICATION: (APPLICATION MAY BE MADE BY EITH I hereby certify that the information above is true and complete to the best of	
Owner Conoco Phillips	Transporter Pool Company
By Iom Taylor	Address 3221 west County Rd Hobbs N.M. 88240
Title Hojert beader	Signature Roy Marches
Date 9-17-03	Title Field Sepervisor Date 9.17.03
OIL CONSERVATION DIVISION	MADIE DETERMAN
Approved By Mari Ellers on Title	MARIE PETERSON GEOLOGICAL / PETROLEUM TECHNICIAN SEP 18 2003
A COPY OF THIS FORM MUST BE ON LOCATION DURING TANK CLEANIN MISCELLANEOUS HYDROCARBONS, AND MUST BE PRESENTED WITH TO MISCELLANEOUS HYDROCARBONS AT THE TREATING PLANT TO WHIC	IG, REMOVAL OF SEDIMENT OIL OR ANK BOTTOMS, SEDIMENT OIL OR

Submit 5 copies to Appropriate District Office

<u>DISTRICT I</u>

P.O.Box 1980, Hobbs, NM 88241-1980

DISTRICT II

P.O. Drawer DD, Antesia, NM 88211-0719

DISTRICT III

1000 Rio Brazos Rd, Aztec, NM 87410

State of New Mexico Energy, Minerals and Natural Resources Department

Form C-117 A Revised 4-1-91

OIL CONSERVATION DIVISION

P.O. Box 2088 Santa Fe, New Mexico 87504-2088

PERMIT NO. <u>H-2635</u>2

Operator

	EANING, SEDIMENT OIL REMOVAL, TRANSPORTATION OF MI				_	Juin	850
•	B+ W Southern		,				
ease or Facility N	iame MCNeil #/	Loc	ation UNI	TA	<i>Sec 27-11</i> U.L Sec Tw	95-R	38E
PERATION	TO BE PERFORMED:				U.L Sec 1w	р кде.	
	Tank Cleaning Sediment Oil Removal Tran	sportation of Mis	cellaneous Hy	/drocarbo	ons		
	Operator or Owner Representative authorizing work	CC.US				-	
	Date Work to be Performed 18 SEPT, 2003						
	TANK CLEANING DATA Tank Number 60905		Volume	210			
	Tank Type STEEL WELDO SEDIMENT OIL OR MISCELLANEOUS HYDROCARBO		Volume Belo	ow Load I	ine		
	Sediment Oil from: Pit Cellar Other	9.4				<u>A</u>	
	MISCELLANEOUS OIL Tank Bottoms From: Pipeline Station Crude Termina	l Refiner	у 🗆	Other*			
	Catchings From: Gasoline Plant Gathering Lines S	Salt Water Dispos	al System		Other*		
	Pipeline Break Oil or Spill						
	*Other (Explain)						
VOLUME A	ND DESTINATION: Estimated Volume 160		1)	Not required	prior to Division appr		Bbls.
	Destination (Name and Location of treating plant or other facility) Smiles N. E. OF EUNICE, NM ON ST	ATE HWY	PACA 80 #18.	Not required	prior to Division appr		
	Destination (Name and Location of treating plant or other facility)	UNDANCE	PACA 80 #18.	Not required	prior to Division appr		Bbls. Other
	Destination (Name and Location of treating plant or other facility) Somiles N.E. OF EUNICE, NM ON ST	ATE HWY	PACA 80 #18.	Not required	prior to Division appr		
	Destination (Name and Location of treating plant or other facility) S Smiles N. E. OF EUNICE, NM ON ST ION OF SEDIMENT OIL BY: Burning (Explain)	ATE HWY	PACA 80 #18.	Not required	prior to Division appr		
DESTRUCTI	Destination (Name and Location of treating plant or other facility) S Smiles N. E. OF EUNICE, NM ON ST ION OF SEDIMENT OIL BY: Burning (Explain) Location of Destruction	OWING)	PARABO	Not required	prior to Division appr		
DESTRUCTI	Destination (Name and Location of treating plant or other facility) Smiles N. E. OF EUNICE, NM ON ST ION OF SEDIMENT OIL BY: [Explain] Location of Destruction Justification of Destruction TION: (APPLICATION MAY BE MADE BY EITHER OF THE FOLL	OWING)	PARABO #18. sal U	Not required SW Use on Ro	prior to Division appr		Other
DESTRUCTI	Destination (Name and Location of treating plant or other facility) Smiles N. E. OF EUNICE, NM ON ST ION OF SEDIMENT OIL BY: Burning (Explain) Location of Destruction Justification of Destruction TION: (APPLICATION MAY BE MADE BY EITHER OF THE FOLL by certify that the information above is true and complete to the best of my kn	OWING) Transport	PARABO #18. sal U	SW See on Ro	prior to Division appr C	Service	Other
DESTRUCTI	Destination (Name and Location of treating plant or other facility) Smiles N. E. OF EUNICE, NM ON ST ION OF SEDIMENT OIL BY: [Explain] Location of Destruction Justification of Destruction TION: (APPLICATION MAY BE MADE BY EITHER OF THE FOLL by certify that the information above is true and complete to the best of my kn Owner	OWING) Transport	PARABO #18. sal U	SW See on Ro	prior to Division appr Consider the prior of the prior o	Service	Other
DESTRUCTI	Destination (Name and Location of treating plant or other facility) Smiles N. E. OF EUNICE, NM ON ST ION OF SEDIMENT OIL BY: [Explain] Location of Destruction Justification of Destruction TION: (APPLICATION MAY BE MADE BY EITHER OF THE FOLL by certify that the information above is true and complete to the best of my kn Owner By	OWING) Transport Address_	PARABO #18. sal U	ASKE	prior to Division appr Consider the prior of the prior o	Savie 1 882	Other
DESTRUCTI CERTIFICA I hereb	Destination (Name and Location of treating plant or other facility) Smiles N. E. OF EUNICE, NM ON ST ION OF SEDIMENT OIL BY: [Explain] Location of Destruction Justification of Destruction TION: (APPLICATION MAY BE MADE BY EITHER OF THE FOLL by certify that the infomation above is true and complete to the best of my kn Owner By Title Date RVATION DIVISION	OWING) Transport Address Signature	PARABO PARABO PARABO PARABO PARABO TO BOX Sales RSON	ASKE	prior to Division approach ads or firewalls Hobbs, NA	Savie 1 882	Other
DESTRUCTI CERTIFICA I hereb	Destination (Name and Location of treating plant or other facility) Smiles N. E. OF EUNICE, NM ON ST ION OF SEDIMENT OIL BY: [Explain] Location of Destruction Justification of Destruction TION: (APPLICATION MAY BE MADE BY EITHER OF THE FOLL by certify that the information above is true and complete to the best of my kn Owner By Title Date RVATION DIVISION	OWING) Transport Address Signature	PARABO PARABO #18. sal U FRON ETROLEU	ASKE	prior to Division approach of Division approach of the Bas, NA	Sanvie 1 882	Other 63 78-a 200

OR MISCELLANEOUS HYDROCARBONS AT THE TREATING PLANT TO WHICH IT IS DELIVERED.

+ Submit 5 copies to Appropriate District Office
DISTRICT I

<u>DISTRICT 1</u> P.O.Box 1980, Hobbs, NM 88241-1980

District II

DISTRICT II
P.O. Drawer DD, Artesia, NM 88211-0719

DISTRICT III
1000 Rio Brazos Rd, Azzec, NM 87410

State of New Mexico Energy, Minerals and Natural Resources Department

Form C-117 A Revised 4-1-9

OIL CONSERVATION DIVISION

2040 Pacheco St.

Santa Fe, NM 87505

PERMIT NO. <u>H-2, 63/L</u>

TANK CLEANING, SEDIMENT OIL REMOVAL, TRANSPORTATION OF MISCELLANEOUS HYDROCARBONS AND DISPOSAL PERM	ΉT
Operator or Owner PUTE RESOURCES Address PO Box 604 Louing TON NI	<u>r</u>
Lease or Facility Name LovingTon Son Andres UniT Location Jec 1 17175 1 R36 E	
OPERATION TO BE PERFORMED: U.L Sec Twp Rge.	
Tank Cleaning Sediment Oil Removal Transportation of Miscellaneous Hydrocarbons	
Operator or Owner Representative authorizing work Bill Jarre T	
Date Work to be Performed 9-16-03	
TANK CLEANING DATA Tank Number NG-1 Volume 500 Bb/	
Tank Type Welded FB Volume Below Load Line SEDIMENT OIL OR MISCELLANEOUS HYDROCARBON DATA	
Sediment Oil from: Pit Cellar Other	
MISCELLANEOUS OIL Tank Bottoms From: Pipeline Station Crude Terminal Refinery Other*	
Catchings From: Gasoline Plant Gathering Lines Salt Water Disposal System Other*	
Pipeline Break Oil or Spill	
*Other (Explain)	
VOLUME AND DESTINATION: Estimated Volume 150 Bbls. Field test volume of good oil Bbls. Field test volu	bls.
DESTRUCTION OF SEDIMENT OIL BY: Burning Pit Disposal Use on Roads or firewalls (Explain)	Othe
Location of Destruction	
Justification of Destruction	
CERTIFICATION: (APPLICATION MAY BE MADE BY EITHER OF THE FOLLOWING) I hereby certify that the infomation above is true and complete to the best of my knowledge and belief.	
Owner Transporter Maclas Key (Dilfiel	J.
ByAddress POBOX 580 No DO	 5 l
TitleSignature Processing December 2	88
Date Title Sa 85 Date 9-10	, o -
OIL CONSERVATION DIVISION MARIE PETERSON GEOLOGICAL / PETPOLEUM)3
Approved By TECHNICIAN Date DISTRIBUTION BY CO.	=
A COPY OF THIS FORM MUST BE ON LOCATION DURING TANK CLEANING, REMOVAL OF SEDIMENT OIL OR MISCELLANEOUS HYDROCARBONS, AND MUST BE PRESENTED WITH TANK BOTTOMS, SEDIMENT OIL OR MISCELLANEOUS HYDROCARBONS AT THE TREATING PLANT TO WHICH IT IS DELIVERED.	

-+ Submit 5 copies to Appropriate District Office

DISTRICT I

DISTRICT II

DISTRICT III

P.O.Box 1980, Hobbs, NM 88241-1980

P.O. Drawer DD, Anesia, NM 88211-0719

Energ

State of New Mexico

Energy, Minerals and Natural Resources Department

Form C-117 A Revised 4-1-91

Operator

OIL CONSERVATION DIVISION

2040 Pacheco St.

anta Fe, NM

NM 87505

PERMIT NO. 4-2631

1000 Rio Brazos Rd, A	ziec, NM 8/410 Santa Fe, Mr 6/303 PERMIT NO. 17 - 16 52
TANK CLEANI	NG, SEDIMENT OIL REMOVAL, TRANSPORTATION OF MISCELLANEOUS HYDROCARBONS AND DISPOSAL PERMIT
Operator or Owner	ATES PETROLEUM Address 105 S. 4th STREET ARTESIA, NM 882
Lease or Facility Name_	- 1 - #1
OPERATION TO B	·
Oŗ	perator or Owner Representative authorizing work JASON
Da	ate Work to be Performed 15 SEAT, 2003
T	ANK CLEANING DATA Tank Number 66 Volume 500 Bbls
SI	Tank Type STEEL Volume Below Load Line 3.3 EDIMENT OIL OR MISCELLANEOUS HYDROCARBON DATA
Se	ediment Oil from: Pit Cellar Other
	IISCELLANEOUS OIL ank Bottoms From: Pipeline Station Crude Terminal Refinery Other*
Ca	atchings From: Gasoline Plant Gathering Lines Salt Water Disposal System Other*
Pi	peline Break Oil or Spill
. *(Other (Explain)
	ESTINATION: Estimated Volume 80 Bbls. Field test volume of good oil Bbls. (Not required prior to Division approval) estination (Name and Location of treating plant or other facility) SUNDANCE PARALO SWD 544, 105 N. E. DF ELLEG D. M. ON ST. R.J. #18
DESTRUCTION (OF SEDIMENT OIL BY: Burning Pit Disposal Use on Roads or firewalls Other Explain)
L	ocation of Destruction
Ju	ustification of Destruction
	N: (APPLICATION MAY BE MADE BY EITHER OF THE FOLLOWING) ify that the infomation above is true and complete to the best of my knowledge and belief.
C	OwnerTransporter MACHASKEY DILFIED SERVICE, IX
В	Address P.O. BOX 580 HOBBSIN 8824
Т	Title Signature Leggy & Rend
D	Date Date 9/5/03
OIL CONSERVA	MARIE PETERSON SEP 1 1 20
Approved By	Tay Illes on Title GEOLOGICAL / PETROLEUM Date
MISCELLANEOUS H	TECHNICIAN DISTRIBUTION BY OCD RM MUST BE ON LOCATION DURING TANK CLEANING, REMOVAL OF SEDIMENT OIL OR YDROCARBONS, AND MUST BE PRESENTED WITH TANK BOTTOMS, SEDIMENT OIL S HYDROCARBONS AT THE TREATING PLANT TO WHICH IT IS DELIVERED.

1 Submit 5 copies to Appropriate District Office **DISTRICT** I

P.O.Box 1980, Hobbs, NM 88241-1980

P.O. Drawer DD, Artesia, NM 88211-0719

DISTRICT III 1000 Rio Brazos Rd, Azzec, NM 87410

State of New Mexico Energy, Minerals and Natural Resources Department

Form C-117 A Revised 4-1-91

Operator T-----

OIL CONSERVATION DIVISION

2040 Pacheco St.

Santa Fe,

NM 87505

PERMIT NO. 4-2634

TANK CLEANING, SEDI	MENT OIL REMOVAL, TRANS	SPORTATION OF N	IISCELLANEOUS HYD	ROCARBONS :	AND DISPOSAL PE	RMIT
•	QUEST DPERATIL				KERNIT, TX 2	
_	.					
Lease or Facility Name	REESE T/B		Location		L Sec Twp Rge.	
OPERATION TO BE PERF	_					
⊠ T	ank Cleaning Sediment Oil 1	_	nsportation of Miscellaneo	ous Hydrocarbons		
Operator or C	wnerRepresentative authorizing wo	ork_ JERRY (OWAH			
Date Work to	be Performed 16 SEPT, 20	xx3		—		
TANK CL	EANING DATA Tank Number	3265	Volume	e_ 500 E	38 L	
SEDIMEN	Tank Type			e Below Load Line	33 BB1	
Sediment Oil	from: Pit C	Cellar Other				
MISCELL Tank Bottom	ANEOUS OIL s From: Pipeline Statio	on 🔲 Crude Termin	al Refinery [Other*		
Catchings Fr	om: Gasoline Plant Ga	thering Lines	Salt Water Disposal Syster	m 🗌 Oil	her*	
Pipeline Bre	ak Oil or Spill	,				
*Other (Expl	ain)					
VOLUME AND DESTINA	ATION: Estimated Vo	lume	Bbls. Field to	est volume of good	l ail	Bbls.
-				(Not required prior	r to Division approval)	DOB.
	(Name and Location of treating pla	*	/	9RABO Su	20	
<u>Smiles</u>	D.E. OF EUNICE, D.	M. DW STRI	#18			
DESTRUCTION OF SED (Explain)	IMENT OIL BY:	☐ Burning	Pit Disposal	Use on Roads	or firewalls	Othe
Location of	Destruction					
Justification	of Destruction					
	LICATION MAY BE MADE BY I infomation above is true and comp					•
Owner			Transporter M	ACLASKEY DI	ILFIELD SERVICE	G.I.
Ву				/	OBBS, NM 882	,
Title		•	Signature	Lund ,	e d	
Date			Title Field	Ken	Date 9/	16/6
OH CONCEDUATION D			 	7	7	
OIL CONSERVATION D	IVOION	0.50	MARIE PETERSON		SEP 16	200
Approved By Agree	' Telleson	Title GEO	LOGICAL / PETRO TECHNICIAN	LEUM Date		
				an an	DISTRIBUTION I	
MISCELLANEOUS HYDROCAF	BE ON LOCATION DURING TA BONS, AND MUST BE PRESEN CARBONS AT THE TREATING I	TED WITH TANK BO	OTTOMS, SEDIMENT OF		File	
MINICEPPENIEDO DI I DKO	-ALWOIN AT THE IMPAIRIO	CONTRACTOR TO TO TAKE TO THE TAKE TO THE TAKE TH	اللتكالثة المستندانة الدر			

+ Submit 5 copies to Appropriate District Office DISTRICT I

P.O.Box 1980, Hobbs, NM 88241-1980

State of New Mexico Energy, Minerals and Natural Resources Department

Form C-117 A Revised 4-1-91

Operator Transporter (2)

DISTRICT II P.O. Drawer DD, Artesia, NM 88211-0719

DISTRICT III

2040 Pacheco St.

OIL CONSERVATION DIVISION

1000 Rio Brazos Rd, Azzec, NM 87410	Santa re,	COC 10 MM	PERMIT NO. /7 / L. & d
TANK CLEANING, SEDIMENT	OIL REMOVAL, TRANSPORTATION	OF MISCELLANEOUS HYDROG	CARBONS AND DISPOSAL PERMIT
Operator or Owner SAGA		Address 2121 TRENCH	DRIVE HOBBS, NM 88240
Lease or Facility Name C. S. CAY	clor	Location (17237
OPERATION TO BE PERFORMI	ED: aning Sediment Oil Removal	Transportation of Miscellaneous H	U.L Sec Twp Rge.
Operator or Owner Re	presentative authorizing work b DA)	ey Dong	
Date Work to be Perfo	$\Delta H D$	3	
TANK CLEANIN	NG DATA Tank Number 935	Volume	500
SEDIMENT OIL	Tank Type_Welded FOR MISCELLANEOUS HYDROC	Volume Bei	ow Load Line35
Sediment Oil from:	Pit Cellar O	her	
MISCELL'ANEO Tank Bottoms From:		erminal Refinery	Other*
Catchings From:	Gasoline Plant Gathering Lines	Salt Water Disposal System	Other*
Pipeline Break Oil or	r Spill 🔲		
*Other (Explain)			
VOLUME AND DESTINATION Destination (Name a	Estimated Volume 75 and Location of treating plant or other facili		Dlume of good oilBbls. (Not required prior to Division approval)
DESTRUCTION OF SEDIMEN (Explain)	TOIL BY: Burning	Pit Disposal	Use on Roads or firewalls
Location of Destruct	ion		
Justification of Destr	uction		
	ON MAY BE MADE BY EITHER OF THI		
Owner		Transporter Mac	laskaj Ongials Seavices
Ву		Address P.O. Box	580 HOBBS NM 88240
Title		Signature	m Breudh
Date		Title	15 Date 9-11-0
OIL CONSERVATION DIVISI	ON ON	MARIE PETERSON	IM SEP 1 LABOR
Approved By	Turney Title	GEOLOGICAL / PETROLEU TECHNICIAN	Date DISTRIBUTION BY OCD
	LOCATION DURING TANK CLEANING AND MUST BE PRESENTED WITH TAI	G. REMOVAL OF SEDIMENT OIL (

OR MISCELLANEOUS HYDROCARBONS AT THE TREATING PLANT TO WHICH IT IS DELIVERED.

+ Submit 5 copies to Appropriate District Office DISTRICT I

P.O.Box 1980, Hobbs, NM 88241-1980

DISTRICT II

P.O. Drawer DD, Artesia, NM 88211-0719

DISTRICT III
1000 Rio Brazos Rd, Aztec, NM 87410

State of New Mexico Energy, Minerals and Natural Resources Department

Form C-117 A Revised 4-1-91

| Transporter (2)

OIL CONSERVATION DIVISION

P.O. Box 2088

Santa Fe. New Mexico 87504-2088

1000 100 118203 10	a, Azice, IMI 67410	Santa 10, 110W MICKIEU	07304-2000	PERMITIN	0.77 000
TANK CLE	ANING, SEDIMENT OIL REMOV	AL, TRANSPORTATION OF M	MISCELLANEOUS HY	DROCARBONS AND	DISPOSAL PERMIT
Operator or Owner_	SAGO		Address 242	French	Drive Hobbs NA
Lease or Facility Nan	ne C.S. Cay	01	Location_		SAR37E 882
OPERATION T	O BE PERFORMED:	ediment Oil Bernauel	and the second		Sec Twp Rge.
			ansportation of Miscellan		
	Operator or Owner Representative at Date Work to be Performed	9 22 -0 3	ne i ke	ng	
	TANK CLEANING DATA	ank Number 930	Volu	me 500 E	361
	SEDIMENT OIL OR MISCE	ank Type STUC LLANEOUS HYDROCARB	ONDATA	me Below Load Line	35 BW
	Sediment Oil from:	it Cellar Other			
	MISCELLANEOUS OIL Tank Bottoms From:	Pipeline Station	al Refinery	Other*	
	Catchings From: Gasoline Pla	ant Gathering Lines G	Salt Water Disposal Sys	stem Other*	
	Pipeline Break Oil or Spill				
	*Other (Explain)				
VOLUME AN	D DESTINATION: Destination (Name and Location of	Sstimated Volume	Suncanc	d test volume of good oil (Not required prior to E	livision approval)
DESTRUCTIO	ON OF SEDIMENT OIL BY (Explain)	: Burning	T. Pit Disposal	Use on Roads or f	irewalls
	Location of Destruction		<i>:</i>		
•	Justification of Destruction	·	•		
	ION: (APPLICATION MAY BE certify that the infomation above is t			00 (6	Mille
	Owner		Transporter/	Maclaskey	Wiltiek Jus
	Ву	·	Address }	0 Box 58	a, Nobbs WM
	Title		Signature	y lem Bre	wst
	Date		Title Sa	les	Date
$\overline{\gamma}$	VATION DIVISION		MARIE PETERSO OGICAL / PETRO		SEP 2 1 2003
Approved By /	Juni Janos	Inte_ULUL	TECHNICIAN	Date	DISTRIBUTION BY OCD
MISCELLANEOU	FORM MUST BE ON LOCATION S HYDROCARBONS, AND MUST BOUS HYDROCARBONS AT THE	BE PRESENTED WITH TANK B	OTTOMS, SEDIMENT	r oil or oil	Santa Fe File Operator

State of New Mexico Energy Minerals and Natural Resources

Form C-117 A Revised March 17, 1999

Transporter (2)

Oil Conservation Division 2040 South Pacheco Santa Fe, NM 87505

Submit 5 Copies to Appropriate District Office PERMIT NO.

TANK CLEANING, SEDIMENT OIL REMOVAL, TRANSPORTATION OF M	SCELLANEOUS HYDROCARBONS ANI	D DISPOSAL PERMIT
Operator or Owner Lines Phillips	Address HCLO Box LL Lovin	4 tow N.M 88260
Lease or Facility Name South le 133 Tonk Battery	Address <u>HCLO Boy LL Louis</u> Location <u>See 31-T173</u>	1- 235 E
OPERATION TO BE PERFORMED: Tank Cleaning Sediment Oil Removal	Transportation of Miscellaneous Hy	drocarbons
Operator or Owner Representative authorizing work Tom Tayk	ol.	
Date Work to be Performed 9. 23.03 TANK CLEANING DATA Tank Number 2, 3, 4	Volume	
Tank Type pelded Flat SEDIMENT OIL OR MISCELLANEOUS HYDROCARBO	Sollom Volume Below Load Lin ON DATA	e <u>33 2811</u>
Sediment Oil from: Pit Cellar 🗶 Other		
MISCELLANEOUS OIL Tank Bottoms From: Pipeline Station Crude Termina	l Refinery Other*	
Catchings From: Gasoline Plant Gathering Lines Salt	Water Disposal System Other*	
Pipeline Break Oil or Spill		
*Other (Explain) Tank Cleaning		
Destination (Name and Location of treating plant or other facility)		prior to Division approval)
DESTRUCTION OF SEDIMENT OIL BY: Burning Pi	t Disposal Use on Roads or firewal	lls Other
(Explain)	Market I	
Location of Destruction		
Justification of Destruction		
<u>CERTIFICATION:</u> (APPLICATION MAY BE MADE BY EITHER OF I hereby certify that the information above is true and complete to the best of my k		. ,
Owner Inoco Thillips	Transporter Pool Company	
By Tom Taylel	Address 3821 west to Rd	Holls N.M 88240
Title Project Leadel	Signature La Morrales	
Date 9-22-03	Title Tield Segurison	Date 9-22.03
OIL CONSERVATION DIVISION	•	
Approved By Marie / Ellerson Title GFO	MARIE PETERSON LOGICAL / PETROLEUM Dai	te SEP 2 1 200 3
4 5000 05 5000 5	TECHNICIAN	DISTRIBUTION BY OCD
A COPY OF THIS FORM MUST BE ON LOCATION DURING TANK CLEANING, REM MISCELLANEOUS HYDROCARBONS, AND MUST BE PRESENTED WITH TANK BO	OTTOMS, SEDIMENT OIL OR	Santa Fe File
MISCELLANEOUS HYDROCARBONS AT THE TREATING PLANT TO WHICH IT IS	DELIVERED.	Operator

Form C-117 A

5053939023

District I District II
1625 N. French Dr., Hobbs, NM 88240
District II
1301 W. Grand Avenue, Artesia, NM 88210
District III 1000 Rio Brazos Rond, Aztec, NM 87410 District IV 1220 S. St. Francis Dr., Santa Fc, NM 87505

State of New Mexico Energy Minerals and Natural Resources

Revised June 10, 2003 Submit 5 Copies to Appropriate District Office

Oil Conservation Division 1220 South St. Francis Dr. Santa Fe, NM 87505

PERMIT NO.

		SPOSAL PERMIT
perator or Owner Higgins & Associates Address 8200 5, A	Akron, Suite 117, Continental, CO 80	0112
ease or Facility NameHobbs East Conoco Phillips Remediation Site Locat	sion Sec8, T195, R39E_	Rsc.
PERATION TO BE PERFORMED: ☐ Tank Cleaning ☐ Sediment Oil Removal □	Transportation of Miscellaneous Hydrocarbon	_
Operator or Owner Representative authorizing workNick Fisher		
Date Work to be PerformedSeptember 11, 2003		
TANK CLEANING DATA Tank Number	Volume	
Tank Type SEDIMENT OIL OR MISCELLANEOUS HYDROCARBON D.	Volume Below Load Linc	
Sodiment Oil from: 🔲 Pit 🔲 Cellar 🔲 Other		
MISCELLANEOUS OIL Tank Bottoms From: Pipeline Station Crude Terminal	Refinery Dother*	
Catchings From: Gasoline Plant Gathering Lines Salt Water D	_	
Pipeline Break Oil or Spill	•	
*Other (Explain) Tank		
VOLUME AND DESTINATION: Estimated Volume100Bbls.		Bbls.
Destination (Name and Location of treating plant or other facility) Sundan	•	t (pprov al)
resument frame and recently of treatile bigg to third recitive.		
	ue od nes	
DESTRUCTION OF SEDIMENT OIL BY: Burning Pit Disp	osal Use on Roads or firewalls	Other
DESTRUCTION OF SEDIMENT OIL BY: Burning Pit Dispo	osal 🔲 Use on Roads or firewalls 🔲	
	osal 🔲 Use on Roads or firewalls 🔲	
(Explain)	osal 🔲 Use on Roads or firewalls 🔲	
(Explain)	osal Use on Roads or firewalls FOLLOWING)	
(Explain)	osal Use on Roads or firewalls FOLLOWING)	
Location of Destruction Justification of Destruction ERTIFICATION: (APPLICATION MAY BE MADE BY EITHER OF THE hereby certify that the information above is true and complete to the best of my knowled	osal Use on Roads or firewalls FOLLOWING) ge and belief.	
Location of Destruction Justification of Destruction Justification of Destruction CERTIFICATION: (APPLICATION MAY BE MADE BY EITHER OF THE hereby certify that the information above is true and complete to the best of my knowled Owner	Osal Use on Roads or firewalls FOLLOWING) ge and belief. Transporter Key Energy Services Address 418 S. Grimes, Hobbs, NM	88240
Location of Destruction Justification of Destruction ERTIFICATION: (APPLICATION MAY BE MADE BY EITHER OF THE hereby certify that the information above is true and complete to the best of my knowled Owner By	Osal Use on Roads or firewalls FOLLOWING) ge and belief. Transporter Key Energy Services Address 418 S. Grimes, Hobbs, NM	88240
Location of Destruction Justification of Destruction LERTIFICATION: (APPLICATION MAY BE MADE BY EITHER OF THE hereby certify that the information above is true and complete to the best of my knowled Owner By Title E-mail Address Date	osal Use on Roads or firewalls De FOLLOWING) ge and belief. Transporter Key Energy Services Address 418 S. Grimes, Hobbs, NM Signature Danie Comments E-mail Address dwade@keyenergy.com	88240
Location of Destruction Justification of Destruction ERTIFICATION: (APPLICATION MAY BE MADE BY EITHER OF THE hereby certify that the information above is true and complete to the best of my knowled Owner By Title E-mail Address Date	osal Use on Roads or firewalls FOLLOWING) ge and belief. Transporter Key Energy Services Address 418 S. Grimes, Hobbs, NM Signature Allow (Line) E-mail Address dwade@keyenergy.com Title Dispatcher	88240 Date 9/11/03
Location of Destruction Justification of Destruction ERTIFICATION: (APPLICATION MAY BE MADE BY EITHER OF THE hereby certify that the information above is true and complete to the best of my knowled Owner By Title E-mail Address Date	osal Use on Roads or firewalls De FOLLOWING) ge and belief. Transporter Key Energy Services Address 418 S. Grimes, Hobbs, NM Signature Dulle Use E-mail Address dwade@keyenergy.com Title Dispatcher ARIE PETERSON GICAL / PETROLEUM	88240 (/)
Location of Destruction Justification of Destruction ERTIFICATION: (APPLICATION MAY BE MADE BY EITHER OF THE hereby certify that the information above is true and complete to the best of my knowled Owner By Title B-mail Address Date Title Proved By Title GEOLO	Osal Use on Roads or firewalls E FOLLOWING) ge and belief. Transporter Key Energy Services Address 418 S. Grimes, Hobbs, NM Signature Author Union E-mail Address dwade@keyenergy.com Title Dispatcher ARIE PETERSON GICAL / PETROLEUM Date TECHNICIAN	88240 Date 9/11/03
Location of Destruction Justification of Destruction ERTIFICATION: (APPLICATION MAY BE MADE BY EITHER OF THE hereby certify that the information above is true and complete to the best of my knowled Owner By Title E-mail Address Date Title Date A COPY OF THIS FORM MUST BE ON LOCATION DURING TANK CLEANING, REMOVAL TYDROCARBONS, AND MUST BE PRESENTED WITH TANK BOTTOMS. SEDIMENT OIL	OSAL USE ON ROADS OF FIREWALLS FOLLOWING) ge and belief. Transporter Key Energy Services Address 418 S. Grimes, Hobbs, NM Signature Collaboration Title Dispatcher ARIE PETERSON GICAL / PETROLEUM Date OF SEDIMENT OIL OF MISCELL ANEGUS	B8240 Date 9/11/03 P 1 1 2003
Location of Destruction Justification of Destruction ERTIFICATION: (APPLICATION MAY BE MADE BY EITHER OF THE hereby certify that the information above is true and complete to the best of my knowled Owner By Title B-mail Address Date Title Proved By Title GEOLO	OSAL USE ON ROADS OF FIREWALLS FOLLOWING) ge and belief. Transporter Key Energy Services Address 418 S. Grimes, Hobbs, NM Signature Collaboration Title Dispatcher ARIE PETERSON GICAL / PETROLEUM Date OF SEDIMENT OIL OF MISCELL ANEGUS	B8240 Date 9/11/03 P 1 1 2003 DISTRIBUTION BY OCI

State of New Mexico Energy Minerals and Natural Resources

Form C-117 A Revised March 17, 1999

Oil Conservation Division 2040 South Pacheco Santa Fe, NM 87505 Submit 5 Copies to Appropriate District Office

Operator
Transporter (2)

PERMIT NO. H-26

TANK CLEANING, SEDIMENT OIL REMOVAL, TRANSPORTATION OF MISCELLANEOUS HYDROCARBONS AND DISPOSAL PERMIT
Operator or Owner Cheuron - Texaco Address HCR 60 Box 423 Louing tow N. m 886
Lease or Facility Name VGSAU Central Tank Battery Location Sec 2 - 7185 - 234E
OPERATION TO BE PERFORMED: Tank Cleaning Sediment Oil Removal Transportation of Miscellaneous Hydrocarbons
Operator or Owner Representative authorizing work darry Zidensor
Date Work to be Performed September 10 2003 TANK CLEANING DATA Tank Number Gue Barrel Volume 5000 3815
Tank Type Lize dock Flet Belom Volume Below Load Line 40 3815 SEDIMENT OIL OR MISCELLANEOUS HYDROCARBON DATA
Sediment Oil from: Pit Cellar X Other
MISCELLANEOUS OIL Tank Bottoms From:
Catchings From: Gasoline Plant Gathering Lines Salt Water Disposal System Other*
Pipeline Break Oil or Spill
*Other (Explain) Tank Cleaning Gow Barrel Tank
VOLUME AND DESTINATION: Estimated Volume 500 Bbls. Field test volume of good oil Bbls. (Not required prior to Division approval) Destination (Name and Location of treating plant or other facility) 5000 Bbls. Field test volume of good oil Bbls. (Not required prior to Division approval)
DESTRUCTION OF SEDIMENT OIL BY: Burning Pit Disposal Use on Roads or firewalls Other
(Explain)
Location of Destruction
Justification of Destruction
<u>CERTIFICATION:</u> (APPLICATION MAY BE MADE BY EITHER OF THE FOLLOWING) I hereby certify that the information above is true and complete to the best of my knowledge and belief.
Owner Cheuron Texaco Transporter Pool Trucking
By Sarry Riderrour Address 3221 west County Rd Hobbs N.M.
Title Facility Rep Signature Lety Monals
Date 9-10.03 Title Field Separaison Date 9-10.03
OIL CONSERVATION DIVISION MARIE PETERSON Approved By MARIE PETERSON Title GEOLOGICAL / PETROLEUM Date
TECHNICIAN DISTRIBUTION BY OCD
A COPY OF THIS FORM MUST BE ON LOCATION DURING TANK CLEANING, REMOVAL OF SEDIMENT OIL OR MISCELLANEOUS HYDROCARBONS, AND MUST BE PRESENTED WITH TANK BOTTOMS, SEDIMENT OIL OR MISCELLANEOUS HYDROCARBONS AT THE TREATING PLANT TO WHICH IT IS DELIVERED. File

+ Submit 5 copies to Appropriate District Office

DISTRICT I P.O.Box 1980, Hobbs, NM 88241-1980

DISTRICT II P.O. Drawer DD, Artesia, NM 88211-0719

DISTRICT III
1000 Rio Brazos Rd, Azzec, NM 87410

State of New Mexico Energy, Minerals and Natural Resources Department

Form C-117 A Revised 4-1-9

OIL CONSERVATION DIVISION

2040 Pacheco St.

NM 87505 Santa Fe.

DEDMIT NO H-7/7

PERMIT NO. 11 A.B.
TANK CLEANING, SEDIMENT OIL REMOVAL, TRANSPORTATION OF MISCELLANEOUS HYDROCARBONS AND DISPOSAL PERMI
Operator or Owner Jon Brown Inc Address PO Box 2608, Midlan T
Lease or Facility Name Laughlin #5 Location H Sec 4 - T205 - R 37E U.L Sec Twp Rge.
OPERATION TO BE PERFORMED: Tank Cleaning Sediment Oil Removal Transportation of Miscellaneous Hydrocarbons
Operator or Owner Representative authorizing work Augo Naegle
Date Work to be Performed 9 - 8 - 93
TANK CLEANING DATA Tank Number Volume
Tank Type Volume Below Load Line SEDIMENT OIL OR MISCELLANEOUS HYDROCARBON DATA
Sediment Oil from: Pit Cellar Other
MISCELLANEOUS OIL Tank Bottoms From: Pipeline Station Crude Terminal Refinery Other*
Catchings From: Gasoline Plant Gathering Lines Salt Water Disposal System Other*
Pipeline Break Oil or Spill
*Other (Explain)
VOLUME AND DESTINATION: Estimated Volume 60 Bbls. Field test volume of good oil Bbls. Destination (Name and Location of treating plant or other facility) 5 vndance 5 ervices 1 nc
DESTRUCTION OF SEDIMENT OIL BY: Burning Pit Disposal Use on Roads or firewalls O (Explain)
Location of Destruction
Justification of Destruction
CERTIFICATION: (APPLICATION MAY BE MADE BY EITHER OF THE FOLLOWING) I hereby certify that the infomation above is true and complete to the best of my knowledge and belief.
OwnerTransporterMaclasker Dilfield S
By Address Po Box 580, Nobbs N
TitleSignature_Wear Barriso
Date Title Date 9-8
OIL CONSERVATION DIVISION MARIE PETERSON MARIE PETERSON SEP 0 9 200
Approved By Ores Pellson Title GEOLOGICAL / PETROLEUM Date TECHNICIAN DISTRIBUTION BY OCT.
A COPY OF THIS FORM MUST BE ON LOCATION DURING TANK CLEANING, REMOVAL OF SEDIMENT OIL OR
MISCELLANEOUS HYDROCARBONS, AND MUST BE PRESENTED WITH TANK BOTTOMS, SEDIMENT OIL OR MISCELLANEOUS HYDROCARBONS AT THE TREATING PLANT TO WHICH IT IS DELIVERED. Operator

+ Submit 5 copies to Appropriate District Office **DISTRICT I**

P.O.Box 1980, Hobbs, NM 88241-1980

DISTRICT II

P.O. Drawer DD, Antesia, NM 88211-0719

DISTRICT III

State of New Mexico Energy, Minerals and Natural Resources Department

Form C-117 A Revised 4-1-91

OIL CONSERVATION DIVISION

P.O. Box 2088

4-76272

Operator Transporter (2)

1000 Rio Brazos Rd, Azte	c, NM 87410	Santa Fe, New Mexico	87504-208	38	PERMIT	NO. 7-24	22/
TANK CLEANING	, SEDIMENT OIL REMOVAL,	TRANSPORTATION OF MIS	CELLANE	OUS HYDRO	CARBONS AN	ID DISPOSAL PEF	?MIT
Operator or Owner	Not Bruton		Address	3500	Acond	Hobbs NM	88246
Lease or Facility Name	St 15 Botton	1		Location	15	1936	, ,
OPERATION TO BE	PERFORMED:				U.L.	- Sec Twp Rge.	
		ent Oil Removal Trans	sportation of	Miscellaneous	Hydrocarbons		
Oper	ator or Owner Representative author	rizing work_ <i>BuBBY</i>	BY	mond	<u></u>		
Date	Work to be Performed 2-	3-03					
TAN	K CLEANING DATA Tank	Number		Volume_	500		
SEL	Tank IMENT OIL OR MISCELL	_{Type} Steek ANEOUS HYDROCARBO	N DATA	Volume B	elow Load Line_		
Sedi	ment Oil from: Dit	Cellar Other					
	CELLANEOUS OIL Bottoms From: Pipeli	ne Station 🔲 Crude Terminal	☐ Refi	inery 🔲	Other*		
Cato	hings From: Gasoline Plant	Gathering Lines Sa	alt Water Dis	posal System	Othe	г*	
Pipe	line Break Oil or Spill						
*Otl	er (Explain)						
VOLUME AND DE	STINATION: Estimation (Name and Location of treatments)	ating plant or other facility)	Bbls.	Field test Dinc E	volume of good o (Not required prior to		Bbls.
	SEDIMENT OIL BY:	Buming [Pit Dis	sposal [Use on Roads or	firewalls	Other
Loca	tion of Destruction						
Justi	fication of Destruction						
	(APPLICATION MAY BE MAI		-			- A	
Own	er		Transp	oner 1	c/B5key	coil Field	Ser
Ву_			Addres		Dox 5	180	
Title	·		Signati	ure To	to Jan		
Date			Title_	Sala	THE -	Date	<u>₹</u>
OIL CONSERVATI			RIE PETI	ERSON ETROLEU	M	SEP 03:	2002
Approved By	ince juis	Title GEOLOG	TECHNIC	CIAN	Date	DISTRIBUTION BY	OCD
MISCELLANEOUS HYDI	MUST BE ON LOCATION DURI ROCARBONS, AND MUST BE P YDROCARBONS AT THE TREA	RESENTED WITH TANK BOT	TOMS, SED	IMENT OIL	OR	Santa Fe	

Submit 5 copies to Appropriate District Office
 DISTRICT I
 P.O.Box 1980, Hobbs, NM 88241-1980

P.O. Drawer DD, Artesia, NM 88211-0719

1000 Rio Brazos Rd, Aztec, NM 87410

DISTRICT II

DISTRICT III

State of New Mexico Energy, Minerals and Natural Resources Department

Form C-117 A Revised 4-1-91

Transporter (2)

OIL CONSERVATION DIVISION

2040 Pacheco St.

Santa Fe, NM 87505

PERMIT NO. H - 2625/

TANK CLEANING, SEDIMENT OIL REMOVAL, TRANSPORTATION OF MISCELLANEOUS HYDROCARBONS AND DISPOSAL PERMIT Address P. O. Box 609 LOUWG ton, NM Lease or Facility Name LOVINGTON DEEP UNIT OPERATION TO BE PERFORMED: Tank Cleaning Sediment Oil Removal Transportation of Miscellaneous Hydrocarbons Operator or Owner Representative authorizing work_ Date Work to be Performed TANK CLEANING DATA Tank Number Sediment Oil from: ☐ Pit Cellar Other MISCELLANEOUS OIL Pipeline Station Crude Terminal Refinery Tank Bottoms From: Other* Catchings From: Gasoline Plant Gathering Lines Salt Water Disposal System Other* Pipeline Break Oil or Spill *Other (Explain)_ /30 **VOLUME AND DESTINATION:** Estimated Volume Bbls. Field test volume of good oil Bbls. (Not required prior to Division approval) SUNBANCE SERVICES Destination (Name and Location of treating plant or other facility)_ DESTRUCTION OF SEDIMENT OIL BY: Burning Other Pit Disposal Use on Roads or firewalls П (Explain) Location of Destruction Justification of Destruction_ **CERTIFICATION:** (APPLICATION MAY BE MADE BY EITHER OF THE FOLLOWING) I hereby certify that the infomation above is true and complete to the best of my knowledge and belief. Transponer MACLASKEV DILFIELD SERVICES Owner_ By_ Title Date OIL CONSERVATION DIVISION Approved By Santa Po A COPY OF THIS FORM MUST BE ON LOCATION DURING TANK CLEANING, REMOVAL OF SEDIMENT OIL OR MISCELLANEOUS HYDROCARBONS, AND MUST BE PRESENTED WITH TANK BOTTOMS, SEDIMENT OIL Pile OR MISCELLANEOUS HYDROCARBONS AT THE TREATING PLANT TO WHICH IT IS DELIVERED. Operator

+ Submit 5 copies to Appropriate District Office **DISTRICT I** P.O.Box 1980, Hobbs, NM 88241-1980

P.O. Drawer DD, Artesia, NM 88211-0719

DISTRICT II

DISTRICT III

State of New Mexico Energy, Minerals and Natural Resources Department

Form C-117 A Revised 4-1-91

> Operator Transporter (2)

OIL CONSERVATION DIVISION

2040 Pacheco St.

NM 87505 Santa Fe,

PERMIT NO. H - 26256 1000 Rio Brazos Rd, Aztec, NM 87410 TANK CLEANING, SEDIMENT OIL REMOVAL, TRANSPORTATION OF MISCELLANEOUS HYDROCARBONS AND DISPOSAL PERMIT Address POBOX 3166 Operator or Owner MARATHON DIL CO. HOUSTON, TX2977253-3/4 BATTGRY OPERATION TO BE PERFORMED: Tank Cleaning Sediment Oil Removal Transportation of Miscellaneous Hydrocarbons Operator or Owner Representative authorizing work Date Work to be Performed 500 Bb1 TANK CLEANING DATA Tank Number Volume Tank Type WELDED Volume Below Load Line SEDIMENT OIL OR MISCELLANEOUS HYDROCARBON DATA Sediment Oil from: Pit Cellar Other MISCELLANEOUS OIL Tank Bottoms From: Pipeline Station Crude Terminal Refinery Other* Catchings From: Gasoline Plant Gathering Lines Salt Water Disposal System Other* Pipeline Break Oil or Spill *Other (Explain) **YOLUME AND DESTINATION:** Estimated Volume Bbls. Field test volume of good oil Bbls. (Not required prior to Division approval) 54n Destination (Name and Location of treating plant or other facility) DESTRUCTION OF SEDIMENT OIL BY: Burning Pit Disposal Use on Roads or firewalls Other (Explain) SUND ANCE Location of Destruction Justification of Destruction **CERTIFICATION:** (APPLICATION MAY BE MADE BY EITHER OF THE FOLLOWING) I hereby certify that the infomation above is true and complete to the best of my knowledge and belief. Transporter MACIASKEY DILFIELD SERVICE Owner By_ Title Date OIL CONSERVATION DIVISION DISTRIBUTION BY OCD Santa Po A COPY OF THIS FORM MUST BE ON LOCATION DURING TANK CLEANING, REMOVAL OF SEDIMENT OIL OR MISCELLANEOUS HYDROCARBONS, AND MUST BE PRESENTED WITH TANK BOTTOMS, SEDIMENT OIL Filo

OR MISCELLANEOUS HYDROCARBONS AT THE TREATING PLANT TO WHICH IT IS DELIVERED.

District I State of New Mexico Form C-117 A 1625 N. French Dr., Hobbs, NM 88240 Energy Minerals and Natural Resources Revised March 17, 1999 District II 811 South First, Artesia, NM 88210 14 a Submit 5 Copies to District III Oil Conservation Division 1000 Rio Brazos Road, Aztec, NM 874 Appropriate District Office 2040 South Pacheco District IV PERMIT NO. A-13 2040 South Pacheco, Santa Fe, NM 87 § Santa Fe, NM 87505 Charlaton Massacc TANK CLEANING, SEDIMENT OIL REMOVAL, TRANSPORTATION OF MISCELLANEOUS HYDROCARBONS AND DISPOSAL PERMIT Operator or Owner (Enero Address Maljamas NM Lease or Facility Name **OPERATION TO BE PERFORMED:** Tank Cleaning Sediment Oil Removal Transportation of Miscellaneous Hydrocarbons Operator or Owner Representative authorizing work Ruben Canava Date Work to be Performed Volume 500 RBLS TANK CLEANING DATA Tank Type Welded Cone Botton Volume Below Load Line 33 Cellar X Other Sediment Oil from: Pit MISCELLANEOUS OIL Tank Bottoms From: Pipeline Station Crude Terminal Catchings From: Gasoline Plant Gathering Lines Salt Water Disposal System Pipeline Break Oil or Spill 91914181 **VOLUME AND DESTINATION:** Estimated Volume Bbls. Field test volume of good oil (Not required prior to Division approval) Destination (Name and Location of treating plant or other facility)_____ DESTRUCTION OF SEDIMENT OIL BY: Burning Pit Disposal Use on Roads or firewalls (Explain) Location of Destruction Justification of Destruction **CERTIFICATION:** (APPLICATION MAY BE MADE BY EITHER OF THE FOLLOWING) I hereby certify that the information above is true and complete to the best of my knowledge and belief. Date **OIL CONSERVATION DIVISION** LINDA NELSON GEOLOGICAL / PETROLEUM Approved By DISTRIBUTION BY OCD A COPY OF THIS FORM MUST BE ON LOCATION DURING TANK CLEANING, REMOVAL OF SEDIMENT OIL OR Santa Fe MISCELLANEOUS HYDROCARBONS, AND MUST BE PRESENTED WITH TANK BOTTOMS, SEDIMENT OIL OR File MISCELLANEOUS HYDROCARBONS AT THE TREATING PLANT TO WHICH IT IS DELIVERED. Operator

Transporter (2)

- Submit 5 copies to Appropriate District Office DISTRICTI

P.O.Box 1980, Hobbs, NM 88241-1980

State of New Mexico Energy, Minerals and Natural Resources Department

Form C-117 A Revised 4-1-91

DISTRICT II P.O. Drawer DD, Artesia, NM 88211-0719

DISTRICTIO

OIL CONSERVATION DIVISION P.O. Box 2088

Santa Fe, New Mexico 87504-2088

PERMIT NO.

File

Operator | Transporter (2)

1000 Rio Brazos Rd, Aztec, NM 87410 TANK CLEANING, SEDIMENT OIL REMOVAL, TRANSPORTATION OF MISCELLANEOUS HYDROCARBONS AND DISPOSAL PERMIT Operator or Owner_ RICE OPERATIAL Lease or Facility Name EME SWD JET. M-10 OPERATION TO BE PERFORMED: Transportation of Miscellaneous Hydrocarbons Operator or Owner Representative authorizing work CRAIL MAX WELL Date Work to be Performed_ TANK CLEANING DATA Tank Number Tank Type FIBERIALASS Volume Below Load Line SEDIMENT OIL OR MISCELLANEOUS HYDROCARBON DATA Sediment Oil from: ☐ Pit Cellar Other MISCELLANEOUS OIL Tank Bottoms From: Other* Catchings From: Gasoline Plant Gathering Lines Salt Water Disposal System Other Pipeline Break Oil or Spill *Other (Explain) **YOLUME AND DESTINATION:** Estimated Volume 100 Field test volume of good oil Bbls. (Not required prior to Division approval) Destination (Name and Location of treating plant or other facility) Sun DANCE PARABO 500 D OF EUDICE, D.M. **DESTRUCTION OF SEDIMENT OIL BY:** Burning Pit Disposal Use on Roads or firewalls Other (Explain) Location of Destruction Justification of Destruction **CERTIFICATION:** (APPLICATION MAY BE MADE BY EITHER OF THE FOLLOWING) I hereby certify that the infomation above is true and complete to the best of my knowledge and belief. Transporter MACLASKEYS DILFIELD SARVICE OIL CONSERVATION DIVISION MARIE PETERSON **GEOLOGICAL / PETROLEUM** Approved By DISTRIBUTION BY OCD Santa Fo A COPY OF THIS FORM MUST BE ON LOCATION DURING TANK CLEANING, REMOVAL OF SEDIMENT OIL OR

MISCELLANEOUS HYDROCARBONS, AND MUST BE PRESENTED WITH TANK BOTTOMS, SEDIMENT OIL

OR MISCELLANEOUS HYDROCARBONS AT THE TREATING PLANT TO WHICH IT IS DELIVERED.

submit 5 copies to Appropriate District Office DISTRICT P.O.Box 1980, Hobbs, NM 83241-1980

State of New Mexico Energy, Minerals and Natural Resources Department

Form C-117 A Revised 4-1-91

| Transporter (2)

DISTRICTI P.O. Drawer DD, Artesia, NM 88211-0719

1000 Rio Brazos Rd, Azisc, NM 87410

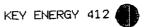
DISTRICTIII

OIL CONSERVATION DIVISION

P.O. Box 2088

Santa Fe, New Mexico 87504-2088

A STATE OF THE STA	
TANK CLEANING, SEDIMENT OIL REMOVAL, TRANSPORTATION OF M	
perzior or Owner Amerada Hess	Address 7000 S Hux 1322 Manumen
ease of Facility Name Monument ABO Batt.	LOCATION SW-50C 35-195-36E
PERATION TO BE PERFORMED:	U.L Sec Twp Rge.
	nsponation of Miscellaneous Hydrocarbons
Operator or Owner Representative authorizing work Hub Ferr	
Date Work to be Performed JII 4 1, 03	1
TANK CLEANING DATA Tank Number T- 4035	Volume 500 hs.
Tank Type Flat Botts SEDEMENT OIL OR MISCELLANEOUS HYDROCARD	
Sediment Oil from: Pit Cellar Pother	
MISCELLANEOUS OIL Tank Bonoms From: Pipeline Station Crude Termina	al Refinery B Other
Catchings From: Gasoline Plant Gathering Lines G	Salt Water Disposal System Other
Pipeline Break Oil or Spill	
Other (Explain) Stock Tank	·
Destination (Name and Location of treating plant or other (actility)	Bbls. Field test volume of good oilBbls. (Not required prior to Division approval) UNCONCE
TRUCTION OF SEDIMENT OIL BY: Buming (Explain)	Pit Disposal Use on Roads or firewalls Other
Location of Destruction	
Justification of Destruction	
IFICATION: (APPLICATION MAY BE MADE BY EITHER OF THE FOLL I hereby certify that the information above is true and complete to the best of my kn	
owner (Imerada Hess	Transporter Tool (O.
By Hub Terry	Address Sold West Co. Kd. Hobbs All
Date July 1,03	Tile Field Supervisor Dur July 1,03
	RIE PETERSON 7 / 3
March fellower Title GFOLOG	TECHNICIAN Date DISTRIBUTION BY OCD
HIS RORM-MUST BE ON LOCATION DURING TANK CLEANING, REMO EOUS HYDROCARBONS, AND MUST BE PRESENTED WITH TANK BOT ANEOUS HYDROCARBONS AT THE TREATING PLANT TO WHICH IT I	OVAL OF SEDIMENT OIL OR TOMS, SEDIMENT OIL 1 File



District I 1625 N. French Dr., Hobbs, NM 88240 District II 1301 W. Grand Avenue, Artesia, NM 88210 District III 1000 Rio Brazos Road, Aztec, NM 87410 District IV 1220 S. St. Francis Dr., Santa Fc, NM 87505

State of New Mexico Energy Minerals and Natural Resources

Oil Conservation Division 1220 South St. Francis Dr. Santa Fe, NM 87505 Form C-117 A Revised June 10, 2003

Submit 5 Copies to
Appropriate District Office

PERMIT NO. H-26153

perator or Owner Merit EnergyAddress_122	22 Merit Dr., Dallas, Texas 75251
caso or Facility NameWast Pearl 1	U.L Sec Twp Rge.
PERATION TO BE PERFORMED: Tank Cleaning	
Operator or Owner Representative authorizing work Bro	
Date Work to be PerformedJuly 16, 2003	
TANK CLEANING DATA Tank Number	
Tank Type	Volume Below Load Line CARBON DATA
Sediment Oil from:	
MISCELLANEOUS OIL Tank Bottoms From: Pipeline Station Crude Ten	
Catchings Prom: Gasoline Plant Gathering Lines C	☐ Salt Water Disposal System ☐ Other*
Pipeline Break Oil or Spill	
"Other (Explain)	
VOLUME AND DESTINATION: Estimated Volume20	(Not todatica busis to praision abbited to
Destination (Name and Location of treating plant or other facility)	Sundance Services
DESTRUCTION OF SEDIMENT OIL BY: Burning	☐ Pit Disposal ☐ Usc on Roads or firewalls ☐ Other
(Explain)	
Location of Destruction	HER OF THE FOLLOWING)
Location of Destruction Justification of Destruction CERTIFICATION: (APPLICATION MAY BE MADE BY EITH	HER OF THE FOLLOWING)
Location of Destruction Justification of Destruction CERTIFICATION: (APPLICATION MAY BE MADE BY EITH I hereby certify that the information shove is true and complete to the best of	HER OF THE FOLLOWING) of my knowledge and belief.
Location of Destruction Justification of Destruction CERTIFICATION: (APPLICATION MAY BE MADE BY EITH I hereby certify that the information shove is true and complete to the best of Owner	HBR OF THE FOLLOWING) of my knowledge and belief. Transporter Key Energy Services
Location of Destruction Justification of Destruction CERTIFICATION: (APPLICATION MAY BE MADE BY EITH I hereby certify that the information shows is true and complete to the best of Owner By	HBR OF THE FOLLOWING) of my knowledge and belief. Transporter Key Energy Services Address 418/3. Grimes, Hobbs, NM 88240 Signature
Location of Destruction	HBR OF THE FOLLOWING) of my knowledge and belief. Transporter Key Energy Services Address 418,3. Grimes, Hobbs, NM 88240 Signature
Location of Destruction	HER OF THE FOLLOWING) of my knowledge and belief. Transporter Key Energy Services Address 41875. Grimes, Hobbs, NM 88240 Signature Allow Allow Allow E-mail Address dwade@keyenergy.com Title Dispatcher Date 7/16/03
Location of Destruction Justification of Destruction CERTIFICATION: (APPLICATION MAY BE MADE BY EITH I hereby certify that the information above is true and complete to the best of Owner By Title E-mail Address Date OIL CONSERVATION DIVISION	HER OF THE FOLLOWING) of my knowledge and belief. Transporter Key Energy Services Address 418,3. Grimes, Hobbs, NM 88240 Signature Allow (Allow) E-mail Address dwado@keyenergy.com Title Dispatcher Date 7/16/03 MARIE PETERSON GEOLOGICAL / PETROLEUM Date JUL 16 2003
Location of Destruction Justification of Destruction CERTIFICATION: (APPLICATION MAY BE MADE BY EITH I hereby certify that the information above is true and complete to the best of Owner By Title E-mail Address Date OIL CONSERVATION DIVISION	HER OF THE FOLLOWING) of my knowledge and belief. Transporter Key Energy Services Address 418,3. Grimes, Hobbs, NM 88240 Signature Signature Signature Date 7/16/03 MARIE PETERSON
Location of Destruction Justification of Destruction CERTIFICATION: (APPLICATION MAY BE MADE BY EITH I hereby certify that the information above is true and complete to the best of Owner By Title E-mail Address Date OIL CONSERVATION DIVISION Approved By A COPY OF THIS FORM MUST BE ON LOCATION DURING TANK CLEANING	HER OF THE FOLLOWING) of my knowledge and belief. Transporter Key Energy Services Address 418,3. Grimes, Hobbs, NM 88240 Signature Signature Date 7/16/03 MARIE PETERSON GEOLOGICAL / PETROLEUM Date 16 2003 TECHNICIAN DISTRIBUTION BY OCD NG, REMOVAL OF SEDIMENT OIL OR MISCELLANEOUS Santa Fc
Location of Destruction Justification of Destruction CERTIFICATION: (APPLICATION MAY BE MADE BY EITH I hereby certify that the information above is true and complete to the best of Owner By Title E-mail Address Date OIL CONSERVATION DIVISION Approved By Maril Lillian Title	HER OF THE FOLLOWING) of my knowledge and belief. Transporter Key Energy Services Address 418,3. Grimes, Hobbs, NM 88240 Signature Signature Date 7/16/03 MARIE PETERSON GEOLOGICAL / PETROLEUM Date 16 2003 TECHNICIAN DISTRIBUTION BY OCD NG, REMOVAL OF SEDIMENT OIL OR MISCELLANEOUS Santa Fc



From:	Wade, Debra [dwade@ke	yenergy.com]	
Sent: Tuesday, June 10, 2003 2:		::57 PM	•
To:	mpeterson@state.nm.us		
Subjec	t: c117a.rtf		
will fol	low with the original to yo	ou in the mail. Thank you!	
District II	ench Dr., Hobbs, NM 88240	State of New Mexico Energy Minerals and Natural Resources	Form C-117 A Revised June 10, 200
District III 1000 Rio Brazos Road, Aztec, NM 87410 District IV 1220 S. St. Francis Dr., Santa Fe, NM 87505		Oil Conservation Division 1220 South St. Francis Dr. Santa Fe, NM 87505	Submit 5 Copies to Appropriate District Office PERMIT NO. H-2 604
TANK OL	EANING, SEDIMENT OIL REMOVA	AL, TRANSPORTATION OF MISCELLANEOUS	HYDROCARBONS AND DISPOSAL PERMIT
IANK CL		AddressP O Box 1475,	Lovington, NM 88260
	Owner Exxon Mobil		
Operator or		Iorth Water StationLocationS	ec 24, Township 17S, Range 34E
Operator or Lease or Fac	cility NameNorth Vaccum Abo N	orth Water StationLocationS	ec 24, Township 17S, Range 34E U.L Sec Twp Rge.
Operator or Lease or Fac	ility NameNorth Vaccum Abo N ION TO BE PERFORMED:		
Decrator or Lease or Fac	ility NameNorth Vaccum Abo N ION TO BE PERFORMED:	Sediment Oil Removal Transportation of	U.L Sec Twp Rge.
Decrator or Lease or Fac	Operator or Owner Representative as	Sediment Oil Removal Transportation of	U.L Sec Twp Rge.

SEDIMENT OIL OR MISCELLANEOUS HYDROCARBON DATA Cellar

Tank Type_

Sediment Oil from:

MISCELLANEOUS OIL

Pit

Other

Crude Terminal Refinery

Other*

Volume Below Load

Tank Bottoms From: Catchings From:

Gasoline Plant

Gathering Lines

Salt Water Disposal System

Other*

Pipeline Break Oil or Spill

Pipeline Station

*Other (Explain) Water Station

VOLUME AND DESTINATION:

Bbls.

Estimated Volume

130 Bbls.

Field test volume of good oil

Destination (Name and Location of treating plant or other facility)

DESTRUCTION OF SEDIMENT OIL BY:

Burning

Pit Disposal

Use on Roads or firewalls

Other

(Not required prior to Division approval)

(Explain)

Line

Page 2 of 2

pproved By 1904 PLUSON Title GEULUGICAL / PETROLEUM Pate 6-10-03 TECHNICIAN	<u> </u>	
	DISTR	BUTION BY OCD
A COPY OF THIS FORM MUST BE ON LOCATION DURING TANK CLEANING, REMOVAL OF SEDIMENT OIL OR MISCELLANEOUS HYDROCARBONS, AND MUST BE PRESENTED WITH TANK BOTTOMS, SEDIMENT OIL		Santa Fe
OR MISCELLANEOUS HYDROCARBONS AT THE TREATING PLANT TO WHICH IT IS DELIVERED.		File
\cdot		Operator
,		Transporter (2)

Other*

District I 1625 N. French Dr., Hobbs, NM 88240 District II 1301 W. Grand Avenue, Artesia, NM 88210 District III 1000 Rio Brazos Road, Aztec, NM 87410 District IV 1220 S. St. Francis Dr., Santa Fe, NM 87505

State of New Mexico Energy Minerals and Natural Resources

Form C-117 A Revised June 10, 2003

Oil Conservation Division 1220 South St. Francis Dr. Santa Fe, NM 87505 Submit 5 Copies to Appropriate District Office

PERMIT NO. #-2605 8

TANK CLEANING, SEDIMENT OIL REMOVAL, TRANSPORTATION OF MISC	ELLANEOUS HYDROCARBONS AND DI	SPOSAL PERMIT
Operator or OwnerExxon MobilAddressP O Bo	x 1475, Lovington, NM 88260	
Lease or Facility NameNorth Vaccum Abo North Water StationLocation	onSec 24, Township 17S, Range 34E	D
OPERATION TO BE PERFORMED: ☐ Tank Cleaning	U.L Sec Twp.	
Operator or Owner Representative authorizing workMike Gomez		
Date Work to be Performed June 5, 2003	Volume	
Tank Type SEDIMENT OIL OR MISCELLANEOUS HYDROCARBON DA	Volume Below Load Line	13 14 15 16 77 70 70 10 10 10 10 10 10 10 10 10 10 10 10 10
Sediment Oil from:	Onn	
- •	ကြ	111 (C)
Catchings From: Gasoline Plant Gathering Lines Salt Water D	isposal System Other*	C . · · · · ·
Pipeline Break Oil or Spill		
*Other (Explain)Water Station		
VOLUME AND DESTINATION: Estimated Volume130 _ Bbls	(Not required prior to Division	on approval)
Destination (Name and Location of treating plant or other facility)Sundance Serv	ices	
DESTRUCTION OF SEDIMENT OIL BY: Burning Pit Dispo	osal Use on Roads or firewalls	Other
(Explain)		
Location of Destruction_		
Justification of Destruction		-
<u>CERTIFICATION</u> : (APPLICATION MAY BE MADE BY EITHER OF THE I hereby certify that the information above is true and complete to the best of my knowledges.)		
Owner	Transporter Key Energy Services	
Ву	Address 418 S. Grimes	
Title	Signature Duly Wa	de
E-mail Address	E-mail Address dwade@keyenergy.com	
Date	Title Dispatcher	Date 6/10/2003
OIL CONSERVATION DIVISION Approved By Marie Letterson Title GEOLOG	RIE PETERSON ICAL / PETROLEIJM Date JU	JN 12 2003
	ECHNICIAN J	DISTRIBUTION BY OCD
A COPY OF THIS FORM MUST BE ON LOCATION DURING TANK CLEANING, REMOVAL	OF SEDIMENT OIL OR MISCELLANEOUS	Santa Fe
HYDROCARBONS, AND MUST BE PRESENTED WITH TANK BOTTOMS, SEDIMENT OIL OF AT THE TREATING PLANT TO WHICH IT IS DELIVERED.	OR MISCELLANEOUS HYDROCARBONS	File
		Operator
		Transporter (2)

- Submit 5 copies to Appropriate Dismist Calice DISTRICT

P.O.Box 1980, Hobiss, NM 88241-1980

DISTRICTI P.O. Drawer DD, Anesia, NM 88211-0719

DISTRICT III Dis Berne Pd. Arres NM 87410

State of New Mexico Energy, Minerals and Natural Resources Department

Form C-117 / Revised 4-1-9

42.5

OIL CONSERVATION DIVISION

P.O. Box 2088

Santa Fe. New Mexico, 87504-2088

I Operator

Transporter (2)

too to birm.	PERMIT NO. 1 A DO
TANK CLE	EANING, SEDIMENT OIL REMOVAL, TRANSPORTATION OF MISCELLANEOUS HYDROCARBONS AND DISPOSAL FERMIT
Operator of Owner_	Cheyeon-TEXACO Address 2401 ANE. O Funice N.M.
Lease or Facility Na	Mew Mexico E State ACT & Tank Rattery Location Unit F, Sec. 23, 7795, R36E
	U.L Sca Twp Rga.
OPERATION T	IO BE PERFORMED: Transportation of Miscellaneous Hydrocarbons Transportation of Miscellaneous Hydrocarbons
	Operator or Owner Representative authorizing work Rodney McWilliams
	Date Work to be Performed June 14,03
	TANK CLEANING DATA Tank Number 03987702 Volume 500 bl. Tank
	Tank Type Flat Bottom Volume Below Load Line 33 bl 5 SEDIMENT OIL OR MISCELLANEOUS HYDROCARBON DATA
	Sesiment Oil from: Pit Cellar Other
	MISCELLANEOUS OIL. Tank Bonoms From: Pipeline Station Crude Terminal Refinery Other
	Catchings From: Gasoline Plant Gathering Lines Salt Water Disposal System Other
	Pipeline Brank Oil or Spill
	*Other (Explain) Stock Tank
S COLCOVIE AN	D DESTINATION: Estimated Volume 130 Bbls. Field test volume of good oil Bbls. (Not required prior to Division approval) Destination (Name and Location of treating plant or other facility) Sundance Services Tac.
DESTRUCTIO	ON OF SEDIMENT OIL BY: Burning Fit Disposal Use on Roads or firewalls Other (Explain)
•	Location of Destruction
	Justification of Destruction
	ICN: (APPLICATION MAY BE MADE BY EITHER OF THE FOLLOWING) certify that the information above is true and complete to the best of my knowledge and belief.
	Owner CHEURON- TEXACO Transponer Pool Trucking Co.
	By Rodney McWilliams Address 3221 West County Rd.
•	Tile Company Kep. Simonor
	Date Tune 110, 2003 Tille Field Supervisor Date 10-14-03
IL CONSERV	MARIE PETERSON MARIE PETERSON Date JUN 16 2003
OPY OF THIS F	FORMMUST BE ON LOCATION DURING TANK CLEANING, REMOVAL OF SEDIMENT OIL OR HYDROCARBONS, AND MUST BE PRESENTED WITH TANK BOTTOMS, SEDIMENT OIL DUS HYDROCARBONS AT THE TREATING PLANT TO WHICH IT IS DELIVERED.

State of New Mexico Energy Minerals and Natural Resources

Form C-117 A Revised March 17, 1999

Operator
Transporter (2)

Oil Conservation Division 2040 South Pacheco Santa Fe, NM 87505 Submit 5 Copies to Appropriate District Office

PERMIT NO. / ~ 2.605

()
TANK CLEANING, SEDIMENT OIL REMOVAL, TRANSPORTATION OF MISCELLANEOUS HYDROCARBONS AND DISPOSAL PERMIT
Operator or Owner Amerada Hess Address 7000 S Huye 322 MANUMEN
Lease or Facility Name Monument Abo Buttery Location Sw Sec. 35-195-36E U.L SecTwp Rge.
OPERATION TO BE PERFORMED: Tank Cleaning
Operator or Owner Representative authorizing work Hub Perry
TANK CLEANING DATA Tank Number 11500 Bis Middle 500 Bis.
Tank Type Cone Bolloms Volume Below Load Line 33 his SEDIMENT OIL OR MISCELLANEOUS HYDROCARBON DATA
Sediment Oil from: Pit Cellar X Other
MISCELLANEOUS OIL Tank Bottoms From: Pipeline Station Crude Terminal Refinery Other*
Catchings From: Gasoline Plant Gathering Lines Salt Water Disposal System Other* Pipeline Break Oil or Spill
*Other (Explain) Stock Tank.
VOLUME AND DESTINATION: Estimated Volume 30 Bbls. Field test volume of good oil Bbls.
(Not required prior to Division approval) Destination (Name and Location of treating plant or other facility) Sun Dusice
DESTRUCTION OF SEDIMENT OIL BY: Burning Pit Disposal Use on Roads or firewalls Other
(Explain)
Location of Destruction
Justification of Destruction
<u>CERTIFICATION:</u> (APPLICATION MAY BE MADE BY EITHER OF THE FOLLOWING) I hereby certify that the information above is true and complete to the best of my knowledge and belief.
Owner Amerada Hess Transporter Pool Company
By Hub Perry Address 3231 W. County Po. Box 5208
Title Coin Pany Ref Signature Freemen Your &
Date June 11Th 2003 Title offered ton Suffer visor Date la-11-03
OIL CONSERVATION DIVISION
Approved By Naw Little GEOLOGICAL / PETROLEUM Title GEOLOGICAN Date JUN 11 2003
DISTRIBUTION BY OCD
A COPY OF THIS FORM MUST BE ON LOCATION DURING TANK CLEANING, REMOVAL OF SEDIMENT OIL OR MISCELLANEOUS HYDROCARBONS, AND MUST BE PRESENTED WITH TANK BOTTOMS, SEDIMENT OIL OR MISCELLANEOUS HYDROCARBONS AT THE TREATING PLANT TO WHICH IT IS DELIVERED. Santa Fe

State of New Mexico Energy Minerals and Natural Resources

Form C-117 A Revised March 17, 1999

Oil Conservation Division 2040 South Pacheco Santa Fe, NM 87505 Submit 5 Copies to Appropriate District Office

PERMIT NO. $H \sim 2.4050$

Operator
Transporter (2)

TANK CLEANING, SEDIMENT OIL REMOVAL, TRANSPORTATION OF MISCELLANEOUS HYDROCARBONS AND DISPOSAL PERMIT Address HC 60 Box 66 Louington N. m 88260 Operator or Owner Phillips Lease or Facility Name VACOUM ABO Tank Battery # 3 OPERATION TO BE PERFORMED: Sediment Oil Removal ▼ Tank Cleaning Transportation of Miscellaneous Hydrocarbons Operator or Owner Representative authorizing work Daniel Date Work to be Performed TANK CLEANING DATA Tank Number traduced water Tank Volume 2000 3815 Pit Cellar Other Sediment Oil from: MISCELLANEOUS OIL Crude Terminal Refinery Pipeline Station Tank Bottoms From: Gasoline Plant Gathering Lines Salt Water Disposal System Catchings From: Pipeline Break Oil or Spill roduction water **YOLUME AND DESTINATION: Estimated Volume** Bbls. Field test volume of good oil Bbls. (Not required prior to Division approval) Destination (Name and Location of treating plant or other facility) Sundance **DESTRUCTION OF SEDIMENT OIL BY:** Pit Disposal Burning Use on Roads or firewalls (Explain) Location of Destruction Justification of Destruction_ **CERTIFICATION:** (APPLICATION MAY BE MADE BY EITHER OF THE FOLLOWING) I hereby certify that the information above is true and complete to the best of my knowledge and belief. Trucking Co Date OIL CONSERVATION DIVISION Approved By Date DISTRIBUTION BY OCD A COPY OF THIS FORM MUST BE ON LOCATION DURING TANK CLEANING, REMOVAL OF SEDIMENT OIL OR Santa Fe MISCELLANEOUS HYDROCARBONS, AND MUST BE PRESENTED WITH TANK BOTTOMS, SEDIMENT OIL OR File MISCELLANEOUS HYDROCARBONS AT THE TREATING PLANT TO WHICH IT IS DELIVERED.

State of New Mexico Energy, Minerals and Natural Resources Department

OIL CONSERVATION DIVISION

Form C-117 A Revised 4-1-91

P.O.Box 1980, Hobbs, NM 88241-1980 **DISTRICT II** P.O. Drawer DD, Artesia, NM 88211-0719

DISTRICT III

P.O. Box 2088 Santa Fe, New Mexico 87504-2088

1000 Rio Brazos Rd, Aztec, NM 87410 TANK CLEANING, SEDIMENT OIL REMOVAL, TRANSPORTATION OF MISCELLANEOUS HYDROCARBONS AND DISPOSAL PERMIT

Operator or Owner	RICE OPEKATING	Address 132 W. TAYLOR HOLA	5, D.M. 88240
Lease or Facility Nam	10 B-DOWN WELL W-18	Location SEC18 T 31:	
	O DE DEDEODACO.	U.L	Sec Twp Rge.
OPERATION TO	O BE PERFORMED: Tank Cleaning	Transportation of Miscellaneous Hydrocarbons	
	Operator or Owner Representative authorizing work	RAME MAJUXELL	
•	Date Work to be Performed 05-30-03		10 m
	TANK CLEANING DATA Tank Number N/A	Volume 500 B	82
	Tank Type <u>FISERGAL</u> SEDIMENT OIL OR MISCELLANEOUS HYDI		33 <u>A</u> BK_5
	Sediment Oil from: Pit Cellar	Other	
	MISCELLANEOUS OIL Tank Bottoms From: Pipeline Station Cr	ude Terminal Refinery Dther*	
	Catchings From: Gasoline Plant Gathering Lin	es Salt Water Disposal System Other	•
	Pipeline Break Oil or Spill		
	*Other (Explain)		
VOLUME AND	DESTINATION: Estimated Volume	Bbls. Field test volume of good oil	
	Destination (Name and Location of treating plant or other		
	5 MIESDE OF EUNIED. M. D	D57.20#18	
DESTRUCTIO	N OF SEDIMENT OIL BY: Bu	nming Pit Disposal Use on Roads or	firewalls Other
	Location of Destruction		
	Justification of Destruction		
	ON: (APPLICATION MAY BE MADE BY EITHER OF certify that the infomation above is true and complete to the b		
	Owner_	Transporter MACLA SKYLS OUL FILE	
	Ву	Address P.O. DOX 550 HOBB	5 D.M. 88A41
	Title	Signature Hauffl. R.	
	Date	Title Field Rop.	Date 5/28/0.3
OIL CONSERV	ATION DIVISION		
Approved By	1 . 1) 40	MARIE PETERSON GEOLOGICAL / PETROI FIIM Daie	MAY 2 9 2003
7		TECHNICIAN	DISTRIBUTION BY OCD
MISCELLANEOUS	ORM MUST BE ON LOCATION DURING TANK CLEAD HYDROCARBONS, AND MUST BE PRESENTED WITH DUS HYDROCARBONS AT THE TREATING PLANT TO	I TANK BOTTOMS, SEDIMENT OIL	Santa Fc File Operator Transporter (2)

Surmit S copies to Appropriate District Office

DISTRICTI P.O.Bex 1980, Hobbs, NN: 88241-1980

DISTRICT II

P.O. Drawer DD, Anesia, NM 88211-0719

State of New Mexico Energy, Minerals and Natural Resources Department

OIL CONSERVATION DIVISION

Form C-117 A Revised 4-1-91

P.O. Box 2088 DISTRICTIO Santa Fe, New Mexico 87504-2088 1000 Rio Brazo: Rd, Azisc, NM 87410 TANK CLEANING, SEDIMENT OIL REMOVAL, TRANSPORTATION OF MISCELLANEOUS HYDROCARBONS AND DISPOSAL PERMIT Address Eurice N.M. OPERATION TO BE PERFORMED: Tank Cleaning Sediment Oil Removal Transportation of Miscellaneous Hydrocarbons Operator or Owner Representative authorizing work 5-20-03 Date Work to be Performed TANK CLEANING DATA Tank Number Tank Type Volume Below Load Line SEPTMENT OIL OR MISCELLANEOUS HYDROCARBON DATA Sediment Oil Irom: Cellar W Other Pit MISCELLANEOUS OIL Pipeline Station D Crude Terminal Refinery Other Catchings From: Gasoline Plant Gathering Lines Salt Water Disposal System Other Pipeline Break Oil or Spill Tank Cleaning **VOLUME AND DESTINATION:** Estimated Volume Bbis. Field test volume of good oil Bbls. Cips restain nice Destination (Name and Location of treating plant or other facility)_ DESTRUCTION OF SEDIMENT OIL BY: Burning Pit Disposal Use on Roads or firewalls Other (Explain) Location of Destruction Justification of Destruction ERTIFICATION: (APPLICATION MAY BE MADE BY EITHER OF THE FOLLOWING) I hereby certify that the information above is true and complete to the best of my knowledge and belief, heuron-SORDIE. MARIE PETERSON IL CONSERVATION DIVISION MAY 20 2003 GEOLOGICAL / PETROLEUM Date

COPY OF THE FORM MUST BE ON LOCATION DURING TANK CLEANING, REMOVAL OF SEDIMENT OIL OR SCELLANEOUS HYDROCARBONS, AND MUST BE PRESENTED WITH TANK BOTTOMS, SEDIMENT OIL MISCELLANEOUS HYDROCARBONS AT THE TREATING PLANT TO WHICH IT IS DELIVERED.

DISTRIBUTION BY OCD 1 Sauss Fe 1 File I Operator | Transporter (2) + Submit 5 copies to Appropriate District Office DISTRICT I P.O.Box 1980, Hobbs, NM 88241-1980

State of New Mexico Energy, Minerals and Natural Resources Department

Form C-117 A Revised 4-1-91

Transporter (2)

DISTRICT II

P.O. Drawer DD, Artesia, NM 88211-0719

DISTRICT III
1000 Rio Brazos Rd, Aztec, NM 87410

OIL CONSERVATION DIVISION

2040 Pacheco St. Santa Fe,

NM 87505

1000 NO Blazz Na, Azec, 1441 67410	PERVIT NO.
TANK CLEANING, SEDIMENT OIL REMOVAL, TRANSPORTATION (OF MISCELLANEOUS HYDROCARBONS AND DISPOSAL PERMIT
Operator or Owner Porce & e Sources	Address PO Box 609 LouingTon UM 8826
Lease or Facility Name State "DC"	Location 24 ~ T215 ~ Blo E
	U.L Sec Twp Rge.
OPERATION TO BE PERFORMED: [A] Tank Cleaning [Sediment Oil Removal []	Transportation of Miscellaneous Hydrocarbons
Operator or Owner Representative authorizing work	le Mortacull
Date Work to be Performed 5-19-03	
TANK CLEANING DATA Tank Number (Q)	Volume 16 36/
Tank Type (A)C (CC) SEDIMENT OIL OR MISCELLANEOUS HYDROCA	CLB Volume Below Load Line 14 Bb
Sediment Oil from: Pit Cellar Coth	er
MISCELLANEOUS OIL Tank Bottoms From: Pipeline Station Crude Te	rminal
Catchings From: Gasoline Plant Gathering Lines	Salt Water Disposal System Other*
Pipeline Break Oil or Spill	
*Other (Explain)	
Destination (Name and Location of treating plant or other facility	Bbls. Field test volume of good oilBbls. (Not required prior to Division approval)
DESTRUCTION OF SEDIMENT OIL BY: Burning (Explain)	Pit Disposal Use on Roads or firewalls Other
Location of Destruction	
Justification of Destruction	
CERTIFICATION: (APPLICATION MAY BE MADE BY EITHER OF THE I hereby certify that the infomation above is true and complete to the best of	
Owner	Transporter / laclas Kcy / Field Ju
Ву	Address PO BOX 580, Na blos AIM
Title	Signature New Decitors
Date	Title
Approved By Maril Selfacion Title G	MARIE PETERSON MAY 1 9 2003 EOLOGICAL / PETROL FLIM Date
	TECHNICIAN. DISTRIBUTION BY OCD
A COPY OF THIS FORM-MUST BE ON LOCATION DURING TANK CLEANING, MISCELLANEOUS HYDROCARBONS, AND MUST BE PRESENTED WITH TANIOR MISCELLANEOUS HYDROCARBONS AT THE TREATING PLANT TO WHIC	K BOTTOMS, SEDIMENT OIL File

- Submit 5 copies to Appropriate District Office DISTRICTI

P.O.Box 1980, Hobbs, NM 88241-1980

State of New Mexico Energy, Minerals and Natural Resources Department

Form C-117 A Revised 4-1-91

Transporter (2)

DISTRICT II P.O. Drawer DD, Artesia, NM 88211-0719

OIL CONSERVATION DIVISION P.O. Box 2088

DISTRICT III 1000 Rio Brazos Rd, Aztec, NM 87410

Santa Fe, New Mexico 87504-2088

PERMIT NO. <u>H- 25954</u>

Operator or Owner	OXY PERMIAN		Address (017 W. STANOUWE	RS. HOLLS N. H. 88340
	ame NORTH HOBBS UNIT CENTR			,
		/		U.L Sec Twp Rge.
OPERATION	TO BE PERFORMED:	moval [Fransportation of Miscellaneous Hydrocar	bons
	Operator or Owner Representative authorizing work	ROBE	ET SHIPMAN)	
	Date Work to be Performed 05-20			
	TANK CLEANING DATA Tank Number 5	KIM TAN	Volume 150	ODBAL
	Tank Type (2) SEDIMENT OIL OR MISCELLANEOU		Volume Below Load	i Line 66 BBL
	Sediment Oil from: Pit Cel	llar 🗌 Other		
	MISCELLANEOUS OIL Tank Bottoms From: Pipeline Station	Crude Terra	inal Refinery Dither	•
	Catchings From: Gasoline Plant Gath	ering Lines 🗌	Salt Water Disposal System	Other*
	Pipeline Break Oil or Spill			
	*Other(Explain)			
DESTRUCTION	5 miles D.E. of EUDICE, DON OF SEDIMENT OIL BY:	Sur. Ox) -	<u>_</u>	Roads or firewalls
DESTRUCTION	(Explain)			coads or nrewalls U Other
	Location of Destruction	· · · · · · · · · · · · · · · · · · ·		
	Justification of Destruction			· · · · · · · · · · · · · · · · · · ·
	TION: (APPLICATION MAY BE MADE BY ETT y certify that the infomation above is true and complete			
	Owner		Transporter_HACLASKEY'S	OILFIELD SERVICE INC
	Ву		Address <u>P.D. ADV 580, H</u>	DAS, N.M. 88 241
	Title		_ Signature	1. Real
	Date	·	Title Field Rep.	Date 05/19/03
OIL CONSER	EVATION DIVISION		MARIE PETERSON	
Approved By/	Jani Letterson	Title GEO	OGICAL / PETROLEUM: TECHNICIAN	Date MAY 1 9 2003 DISTRIBUTION BY OCD
A COPY OF THIS MISCELLANEOU	FORM MUST BE ON LOCATION DURING TANK IS HYDROCARBONS, AND MUST BE PRESENTE	CLEANING, RID WITH TANK	MOVAL OF SEDIMENT OIL OR BOTTOMS, SEDIMENT OIL	Santa Fc
	EOUS HYDROCARBONS AT THE TREATING PL			Operator

" Submit S copies to Appropriate District Office

DISTRICTI

P.O.Box 1980, Hobbs, NM 85241-1980

DISTRICTI P.O. Drawer DD, Anesia, NM 88211-0719

DISTRICTIO

1000 Ric Brazos Rd, Amec, NM 87410

State of New Mexico Energy, Minerals and Natural Resources Department

Form C-117 A Revised 4-1-91

OIL CONSERVATION DIVISION

P.O. Box 2088

Santa Fe, New Mexico 87504-2088

PERMIT NO. H-25939

/ Operator

| Transporter (2)

Operatorer Owner	heuron Address Funice N.M.
Lease or Facility N	Monument 36 State BtRy Location Sec. 36-T185-R-36E
	U.L See Twp Rgc.
OPERATION	BE PERFORMED: Tank Clearing Sediment Oil Removal Transportation of Missellaneous Hydrocarbons
	A. T. O.
	E.O. N.2
	Date Worktook Chairman
	TANK CLEANING DATA Tank Number Volume OCC
	Tank Type Flat Bottom Volume Below Load Line 33 SEDIMENT OIL OR MISCELLANEOUS HYDROCARRON DATA
	Sediment Oil from: Pit Cellar Other
	MISCELLANEOUS OIL Tank Bottoms From: Pipeline Station Crude Terminal Refinery Other
	Catchings From: Gasoline Plant Gathering Lines Gall Water Disposal System Other
	Pipeline Break Oil or Spill
VOLUME AN	Pipeline Break Oil or Spill *Other (Explain) Routine Tank Cleaning DESTINATION: Estimated Volume 100 Bbis. Field test volume of good oil Bbis. (Not required print to Division approval)
OLUME AN	*Other (Explain) Routine Tank Cleaning DESTINATION: Estimated Volume 100 Bbls. Field test volume of good oil Bbls.
·	*Other (Explain) Routine Tank Cleaning DESTINATION: Estimated Volume 100 Bbls. Field test volume of good oil Bbls. (Not required print to Division approval)
·	*Other (Explain) Routine Tank Cleaning DESTINATION: Estimated Volume 100 Bbls. Field test volume of good oil Bbls. (Not required pring to Division approval) Destination (Name and Location of treating plant or other facility) Sundance Sud Eunice N.M. OF SEDIMENT OIL BY: Burning Pit Disposal Use on Roads or firewalls Other
·	*Other (Explain) Routine Tank Cleaning DESTINATION: Estimated Volume 100 Bbis. Field test volume of good oil Bbis. (Not required print to Division approval) Destination (Name and Location of treating plant or other facility) Sundance Sud Ellvice N.M. OF SEDIMENT OIL BY: Burning Pit Disposal Use on Roads or firewalls Other (Explain)
)ESTRUCTI	DESTINATION: Estimated Volume OD Bbls. Field test volume of good oil Bbls. (Not required prior to Division approval) Destination (Name and Location of treating plant or other facility) Standance Other Capital Use on Roads or firewalls Other Capital (Explain) Location of Destruction Justification of Destruction
ESTRUCTI	*Other (Explain) Routine Tank Cleaning DESTINATION: Estimated Volume 100 Bbls. Field test volume of good oil Bbls. (Not required print to Division approval) Destination (Name and Location of treating plant or other facility) Standance Sund Eurice N.M. OF SEDIMENT OIL BY: Burning Pit Disposal Use on Roads or firewalls Captain) Location of Destruction
ESTRUCTI	DESTINATION: Estimated Volume
ESTRUCTI	DESTINATION: Estimated Volume O Bbis. Field test volume of good oil Bbls. (Not required print to Division approval) Destination (Name and Location of treating plant or other facility). Standard
ESTRUCTI	*Other (Explain) ROUTINE TANK Cleaning DESTINATION: Estimated Volume 100 Bbls. Field test volume of good oil Bbls. One required prior to Division approval) Destination (Name and Location of treating plant or other facility) Standance (Mad. Lunice N.M. OF SEDIMENT OIL BY: Burning Pit Disposal Use on Roads or firewalls Othe (Explain) Location of Destruction ON: (APPLICATION MAY BE MADE BY ETTHER OF THE FOLLOWING) rily that the information above is true and complete to the best of my knowledge and belief Owner Med Roa Med Roa Hobbs Address 3221 Last O. Rod Hobbs A. File OMMANY Rep. Signature travally Name of Signature travally N
ESTRUCTI	DESTINATION: Estimated Volume 100
ERTIFICATION	**Other (Explain) ROUTINE TANK Cleaning DESTINATION: Estimated Volume
ERTIFICATION OF THE PROPERTY O	DESTINATION: Estimated Volume

A MISCELLANEOUS HYDROCARBONS AT THE TREATING PLANT TO WHICH IT IS DELIVERED.

State of New Mexico Energy Minerals and Natural Resources

Form C-117 A Revised March 17, 1999

Transporter (2)

Oil Conservation Division 2040 South Pacheco Santa Fe, NM 87505 Submit 5 Copies to Appropriate District Office

	II	A -1	0.4	G
PERMIT NO.	\square	25	イス	./

TANK CLEANING, SEDIMENT OIL REMOVAL, TRANSPORTATION OF	MISCELLANEOUS HYDR	OCARBONS	AND DISPOSAL PERMIT
Operator or Owner Chevron Texaco	Address 2401	Ave O	Eunice NM
Lease or Facility Name Maryment 36 Bry	Location_	536-7	T185-R36E
OPERATION TO BE PERFORMED: Tank Cleaning Sediment Oil Removal Operator or Owner Representative authorizing work Lodney	Transportation of	Miscellaneou	
Date Work to be Performed TANK CLEANING DATA Tank Number 8メンロ 4x	24 heater Volume		
Tank Type welded SEDIMENT OIL OR MISCELLANEOUS HYDROCAR		e Below Load	Line
Sediment Oil from: Pit Cellar Other MISCELLANEOUS OIL Tank Bottoms From: Pipeline Station Crude Termin Catchings From: Gasoline Plant Gathering Lines Sa Pipeline Break Oil or Spill Other (Explain)		Other	r*
VOLUME AND DESTINATION: Estimated Volume 150 Destination (Name and Location of treating plant or other facility)	,	, ,	nired prior to Division approval)
(Explain)		n Roads or fire	ewalls Other
Justification of Destruction CERTIFICATION: (APPLICATION MAY BE MADE BY EITHER Of I hereby certify that the information above is true and complete to the best of my Owner Chevron Texaco By Rodney Me Williams	knowledge and belief. Transporter <u>foo</u>	1 Co West Co	o Rd Hobbs NM
Title Co Representative Date 5-8-03	Signature Kan Title Supervio	dy I	Date 5-8-03
Approved By Marie Fellower Title GEO	MARIE PETERSON DLOGICAL / PETROLI TECHNICIAN	EUM	Date DISTRIBUTION BY OCD
A COPY OF THIS FORM MUST BE ON LOCATION DURING TANK CLEANING, REMISCELLANEOUS HYDROCARBONS, AND MUST BE PRESENTED WITH TANK I MISCELLANEOUS HYDROCARBONS AT THE TREATING PLANT TO WHICH IT I	BOTTOMS, SEDIMENT OIL	L OR OR	Santa Fe File

State of New Mexico Energy Minerals and Natural Resources

Form C-117 A Revised March 17, 1999

Oil Conservation Division 2040 South Pacheco Santa Fe, NM 87505 Submit 5 Copies to Appropriate District Office

Operator
Transporter (2)

PERMIT NO. H-2592

TANK CLEANING, SEDIMENT OIL REMOVAL, TRANSPORTATION OF MISCELLANEOUS HYDROCARBONS AND DISPOSAL PERMIT
Operator or Owner Pool Company Address 3221 west Co RD
Lease or Facility Name STATE AB SWD well # Location Sec 3-T195-R37 E U.L SecTwo Rge.
OPERATION TO BE PERFORMED: Tank Cleaning Sediment Oil Removal Transportation of Miscellaneous Hydrocarbons
Operator or Owner Representative authorizing work Freeman Young
Date Work to be Performed
Tank Type Fiberains Volume Below Load Line 46 BBLS SEDIMENT OIL OR MISCELLANEOUS HYDROCARBON DATA
Sediment Oil from: Pit Cellar Other
MISCELLANEOUS OIL Tank Bottoms From: Pipeline Station Crude Terminal Refinery Other*
Catchings From: Gasoline Plant Gathering Lines Salt Water Disposal System Other*
Pipeline Break Oil or Spill
*Other (Explain) WATER TANK
VOLUME AND DESTINATION: Estimated Volume 400 Bbls. Field test volume of good oil Bbls. (Not required prior to Division approval) Destination (Name and Location of treating plant or other facility) Sundance Disposal Eurice NM
DESTRUCTION OF SEDIMENT OIL BY: Burning Pit Disposal Use on Roads or firewalls Other
(Explain)
Location of Destruction
Justification of Destruction
CERTIFICATION: (APPLICATION MAY BE MADE BY EITHER OF THE FOLLOWING) I hereby certify that the information above is true and complete to the best of my knowledge and belief.
Owner Pool Company Transporter 4001 Trucking CO
By Freeman young Address 3221 w County KD
Title Operation Superintendent Signature Drug Ball
Date 5-6-03 Title Frmial manager Date 5-6-03
OIL CONSERVATION DIVISION MAY 0 6 200
Approved By Mary Letterson Title GEOLOGICAL / PETROLEUM Date
DISTRIBUTION BY OCD
A COPY OF THIS FORM MUST BE ON LOCATION DURING TANK CLEANING, REMOVAL OF SEDIMENT OIL OR MISCELLANEOUS HYDROCARBONS, AND MUST BE PRESENTED WITH TANK BOTTOMS, SEDIMENT OIL OR File File

MISCELLANEOUS HYDROCARBONS AT THE TREATING PLANT TO WHICH IT IS DELIVERED.

-1- Submit 5 copies to Appropriate District Office

DISTRICTI P.O.Box 1980, Hobbs, NM 88241-1980

DISTRICTI

P.O. Drawer DD, Artesia, NM 88211-0719

DISTRICT III
1000 Rio Brazos Rd, Azzec, NM 57410

State of New Mexico

Energy, Minerals and Natural Resources Department

OIL CONSERVATION DIVISION P.O. Box 2088

Santa Fe, New Mexico 87504-2088

Form C-117 A Revised 4-1-91

1 Oberate:

| Transporter (2)

TANK CLE	EANING, SEDIMENT OIL REMOVAL, TRANSPORTATION OF MISCELLANEOUS HYDROCARBONS AND DISPOSAL PERMIT
Operator or Owner_	Cheuron Address Eunice N.M.
Lease or Facility Na	Central Drinkard Unit-Tract-3 Location Unit F- Sec. 33-Ta15-R37
OPERATION :	IO BE PERFORMED:
	Tank Chaning Sediment Oil Removal Transponation of Miscellaneous Hydrocarbons
	Operator or Owner Representative authorizing work John Hatterson
	Date Work to be Performed Upril 30,03
	TANK CLEANING DATA Tank Number EAST, Middle, West, p/w volume all tanks 500 bls.
	Tank Type Flat Volume Below Load Line 33 SEDIMENT OIL OR MISCELLANEOUS HYDROCARBON DATA
,	Sediment Oil from: Pit Cellar Other
	MISCELLANEOUS OIL Tank Bozoms From: Pipeline Station Crude Terminal Refinery Other
	Catchings From: Gasoline Plant Gathering Lines Salt Water Disposal System Other
	Pipeline Break Oil or Spill
	*Other (Explain) Routine Tank Cleaning
	0
VOLUME AN	D DESTINATION: Estimated Volume _ 300 Bbls. Field test volume of good oilBbls.
	Destination (Name and Location of treating plant or other facility) Sundance Swd. Funice, N.M.
DESTRUCTIO	ON OF SEDIMENT OIL BY: Burning Pit Disposal Use on Roads or firewalls Other (Explain)
	Location of Destruction
	Justification of Destruction
	ICN: (APPLICATION MAY BE MADE BY EITHER OF THE FOLLOWING) certify that the information above is true and complete to the best of my knowledge and belief.
	Owner Cheuron-TEXACO Transponer Tool
•	By John Patterson Address 3221 West Co. Rd. Hobbs N.M.
	Tile Company Rep. Signant Manuel Cimonos
	Date april 30,03 True Field Supervisor Date 4-30-03
IL CONSERT	MARIE PETERSON : ADD CO
poroved By	Tous fellown Title GEOLOGICAL / PETROLEUM Date APR 30 2003
/	TECHNICIAN DISTRIBUTION BY OCD
COPY OF THIS	FORM MUST BE ON LOCATION DURING TANK CLEANING, REMOVAL OF SEDIMENT OIL OR I SABIA FE HYDROCARBONS, AND MUST BE PRESENTED WITH TANK BOTTOMS, SEDIMENT OIL I File
	DUS HYDROCARBONS AT THE TREATING PLANT TO WINCH IT IS DELIVERED.

State of New Mexico Energy Minerals and Natural Resources

Form C-117 A Revised March 17, 1999

Oil Conservation Division 2040 South Pacheco Santa Fe, NM 87505 Submit 5 Copies to Appropriate District Office

Operator
Transporter (2)

PERMIT NO. <u>H-25888</u>

TANK CLEANING, SEDIMENT OIL REMOVAL, TRANSPORTATION OF MISCELLANEOUS HYDROCARBONS AND DISPOSAL PERMIT
Operator or Owner Phillips Petro Address HC 60 Box 66 Loving tow N. m. 88260
Lease or Facility Name UCCUOM ABO Tank Battery # 3 Location Sec. 34 TIT . R 35 E
OPERATION TO BE PERFORMED: Tank Cleaning Sediment Oil Removal Transportation of Miscellaneous Hydrocarbons
Operator or Owner Representative authorizing work Ponic Rosa
Date Work to be Performed April 22 - 03 TANK CLEANING DATA Tank Number welded Cone Bollom Volume 500 BBI
Tank Type Stock Tank Volume Below Load Line 33 BBIS SEDIMENT OIL OR MISCELLANEOUS HYDROCARBON DATA
Sediment Oil from: Pit Cellar V Other
MISCELLANEOUS OIL Tank Bottoms From: Pipeline Station Crude Terminal Refinery Other*
Catchings From: Gasoline Plant Gathering Lines Salt Water Disposal System Other*
Pipeline Break Oil or Spill
*Other (Explain) Stock Tank
VOLUME AND DESTINATION: Estimated Volume 100 Bbls. Field test volume of good oil Bbls. (Not required prior to Division approval)
Destination (Name and Location of treating plant or other facility) Sundance Disposal Eunice N.m.
DESTRUCTION OF SEDIMENT OIL BY:
(Explain)
Location of Destruction
Justification of Destruction
CERTIFICATION: (APPLICATION MAY BE MADE BY EITHER OF THE FOLLOWING) I hereby certify that the information above is true and complete to the best of my knowledge and belief.
Owner Phillips Retro Transporter Pool Tracking Co
By Daniel Rosa Address 3221 West Co Rd Hobbs N.m
Title Project Leader Signature Signature Marales
Date April 22 -2003 Title Field Supervisor Date 4-22-03
OIL CONSERVATION DIVISION
Approved By Marie Peterson APR 2 2 2003 Title GEOLOGICAL / PETROLEUM Date
TECHNICIAN DISTRIBUTION BY OCD
A COPY OF THIS FORM MUST BE ON LOCATION DURING TANK CLEANING, REMOVAL OF SEDIMENT OIL OR MISCELLANEOUS HYDROCARBONS, AND MUST BE PRESENTED WITH TANK BOTTOMS, SEDIMENT OIL OR MISCELLANEOUS HYDROCARBONS AT THE TREATING PLANT TO WHICH IT IS DELIVERED. File

 Submit 5 copies to Appropriate District Office DISTRICT I
 P.O.Box 1980, Hobbs, NM 88241-1980

P.O. Drawer DD, Anesia, NM 88211-0719

1000 Rio Brazos Rd, Aztec, NM 87410

DISTRICT II

State of New Mexico Energy, Minerals and Natural Resources Department

Form C-117 A Revised 4-1-91

OIL CONSERVATION DIVISION

P.O. Box 2088

Santa Fe, New Mexico 87504-2088

PERMIT NO. H -25869

Operator
Transporter (2)

TANK CLEANING, SEDIMENT OIL REMOVAL, TRANSPORTATION OF MISCELLANEOUS HYDROCARBONS AND DISPOSAL PERMIT Operator or Owner_RICE DPERATING Lease or Facility Name OPERATION TO BE PERFORMED: Tank Cleaning Sediment Oil Removal Transportation of Miscellaneous Hydrocarbons Operator or Owner Representative authorizing work CRAIG MAYWELL Date Work to be Performed_ TANK CLEANING DATA Tank Number Tank Type FIBERGALASS Volume Below Load Line_ SEDIMENT OIL OR MISCELLANEOUS HYDROCARBON DATA Cellar Sediment Oil from: ☐ Pit MISCELLANEOUS OIL Tank Bottoms From: Other* Catchings From: Gasoline Plant Gathering Lines Salt Water Disposal System Other* Pipeline Break Oil or Spill *Other (Explain)_ **YOLUME AND DESTINATION:** Estimated Volume Bbls. Field test volume of good oil (Not required prior to Division approval) Destination (Name and Location of treating plant or other facility) Sundance Parago Supp OF EUNICE ON HIGHWAY DESTRUCTION OF SEDIMENT OIL BY: Burning Pit Disposal Use on Roads or firewalls Other (Explain) Location of Destruction Justification of Destruction **CERTIFICATION:** (APPLICATION MAY BE MADE BY EITHER OF THE FOLLOWING) I hereby certify that the infomation above is true and complete to the best of my knowledge and belief. 3 DILFIELD SERVICE DISTRIBUTION BY OCD Santa Fo A COPY OF THIS FORM MUST BE ON LOCATION DURING TANK CLEANING, REMOVAL OF SEDIMENT OIL OR MISCELLANEOUS HYDROCARBONS, AND MUST BE PRESENTED WITH TANK BOTTOMS, SEDIMENT OIL File OR MISCELLANEOUS HYDROCARBONS AT THE TREATING PLANT TO WHICH IT IS DELIVERED.

State of New Mexico Energy Minerals and Natural Resources

Form C-117 A Revised March 17, 1999

Transporter (2)

Oil Conservation Division 2040 South Pacheco Santa Fe, NM 87505 Submit 5 Copies to Appropriate District Office

PERMIT NO. 17-2586/

	IN OF MISCELLANEOUS HYDROCARBONS AND DISPOSAL PERMIT
Operator or Owner Phillips Petros	Address HCLO Box Gle Lovington DM 88260
Lease or Facility Name <u>vacuum</u> ABO Tonk Butte	ry # 3 Location 500 34. T17 - R35 E
OPERATION TO BE PERFORMED: Tank Cleaning Sediment Oil Remove	
Operator or Owner Representative authorizing work	Viel Rosa
Date Work to be Performed 4-14-03	
TANK CLEANING DATA Tank Number Dence	ert Tank Volume 300 381
Tank Type welded	
Sediment Oil from: Pit Cellar Othe	r
MISCELLANEOUS OIL	
	e Terminal Refinery Other*
Catchings From: Gasoline Plant Gathering Lines	Salt Water Disposal System
Pipeline Break Oil or Spill	
*Other (Explain) Devert Tank	
VOLUME AND DESTINATION: Estimated Volume 15	Bbls. Field test volume of good oil Bbls.
Destination (Name and Location of treating plant or other facility) DESTRUCTION OF SEDIMENT OIL BY: Burning	(Not required prior to Division approval) Sundance Disposal Eenice W.m Pit Disposal Use on Roads or firewalls Other
(Explain)	
Location of Destruction	
Justification of Destruction	
CERTIFICATION: (APPLICATION MAY BE MADE BY EIT. I hereby certify that the information above is true and complete to the best	of my knowledge and belief.
Owner Phillips Tetro	Transporter tool Trucking Co
By Daniel Kosa	Address 3221 west Co Rd Hobbs N.M.
Title trajeat Leader	Signature John Moralis
Date 4-14-03	Title Field Supervisor Date 4-14-03
OIL CONSERVATION DIVISION	MADIE DETERONN
Approved By Main Allerson Title	
	TECHNICIAN DISTRIBUTION BY OCD
A COPY OF THIS FORM MUST BE ON LOCATION DURING TANK CLEANI MISCELLANEOUS HYDROCARBONS, AND MUST BE PRESENTED WITH T	ING, REMOVAL OF SEDIMENT OIL OR Santa Fe
MISCELLANEOUS HYDROCARBONS AT THE TREATING PLANT TO WHIC	CH IT IS DELIVERED.
	Operator



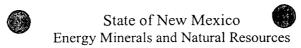
State of New Mexico Energy Minerals and Natural Resources

Form C-117 A Revised March 17, 1999

Oil Conservation Division 2040 South Pacheco Santa Fe, NM 87505 Submit 5 Copies to Appropriate District Office

PERMIT NO. # - 25825

	Address 3221 West Co Rd
Lease or Facility Name State AB SWD Well #1	
OPERATION TO BE PERFORMED: Tank Cleaning Sediment Oil Remova	О.Е Зес. – 1 wp кgc.
Operator or Owner Representative authorizing work Fre	eman Young
Date Work to be Performed 4-1-03 TANK CLEANING DATA Tank Number GON	Barrel Volume 750 BBI
Tank Type Fiber Ck SEDIMENT OIL OR MISCELLANEOUS HYDROC	
Sediment Oil from: Pit Cellar Other	
MISCELLANEOUS OIL Tank Bottoms From: Pipeline Station Crude 7	Ferminal Refinery Other*
Catchings From: Gasoline Plant Gathering Lines	Salt Water Disposal System Other*
Pipeline Break Oil or Spill	(D) 1/11+/1
*Other (Explain) water Tank	(lease loid his
VOLUME AND DESTINATION: Estimated Volume	Bbls. Field test volume of good (Limitable) (Not required prior to Division approval)
Destination (Name and Location of treating plant or other facility)	Sundance Disposal Eunice N.m.
DESTRUCTION OF SEDIMENT OIL BY: Burning	Pit Disposal Use on Roads or firewalls Other
(Explain)	
Location of Destruction	
Justification of Destruction	
CERTIFICATION: (APPLICATION MAY BE MADE BY EITH I hereby certify that the information above is true and complete to the best of	· · · · · · · · · · · · · · · · · · ·
Owner Pool Company	Transporter Pool Trucking Co
By Freeman Young	Address 3221 w County Rd
Title OPERATION Superintendant	Signature Leky Monales
Date 4-1-03	Title Field Supervisor Date 4-1-03
OIL CONSERVATION DIVISION	, , , , , , , , , , , , , , , , , , ,
Approved By Naul fellersone Title	MARIE PETERSON GEOLOGICAL / PETROLEUM Date APR 0 1 20
	TECHNICIAN DISTRIBUTION BY OCD
A COPY OF THIS FORM MUST BE ON LOCATION DURING TANK CLEANIN MISCELLANEOUS HYDROCARBONS, AND MUST BE PRESENTED WITH T.	ANK BOTTOMS SEDIMENT OIL OR
MISCELLANEOUS HYDROCARBONS AT THE TREATING PLANT TO WHIC	
	Transporter (2)



Form C-117 A Revised March 17, 1999

Oil Conservation Division 2040 South Pacheco Santa Fe, NM 87505 Submit 5 Copies to Appropriate District Office

Transporter (2)

PERMIT NO. 4-25825

TANK CLEANING, SEDIMENT OIL REMOVAL, TRANSPORTATION O	F MISCELLANEOUS HYDROCARBONS AND DISPOSAL PERMIT
Operator or Owner Yool Company	Address 3221 west Co Rd
Lease or Facility Name State AB SWD Well #1	Location Sec 3 - TI95 - R37 E
OPERATION TO BE PERFORMED: Tank Cleaning Sediment Oil Removal	Transportation of Miscellaneous Hydrocarbons
Operator or Owner Representative authorizing work Free	man Young
Date Work to be Performed 4 - 1 - 03	•
TANK CLEANING DATA Tank Number Gon Bo	rrel Volume 730 BBI
Tank Type Fiber Gless SEDIMENT OIL OR MISCELLANEOUS HYDROCA	
Sediment Oil from: Pit Cellar 🗹 Other	
MISCELLANEOUS OIL	
Tank Bottoms From: Pipeline Station Crude Ten	
Catchings From: Gasoline Plant Gathering Lines	Salt Water Disposal System Other*
Pipeline Break Oil or Spill	
*Other (Explain) water Tourk	
VOLUME AND DESTINATION: Estimated Volume 100	Bbls. Field test volume of good oil Bbls.
	Sundance Disposal Funice N.m.
DESTRUCTION OF SEDIMENT OIL BY: Burning (Explain)	Pit Disposal Use on Roads or firewalls Other
Location of Destruction	
Justification of Destruction	
CERTIFICATION: (APPLICATION MAY BE MADE BY EITHER I hereby certify that the information above is true and complete to the best of respectively.)	
Owner Pool Company	Transporter Pool Trucking Co
By Freeman Young	Address 3221 w County Rd
Title Operation Superintendant	Signature Leky Moralis
Date 4-1-03	Title Field Sipervisor Date 4-1-03
OIL CONSERVATION DIVISION	,
Approved By Marie Letters one Title G	MARIE PETERSON EOLOGICAL / PETROLEUM Date APR 0 1 200.
	TECHNICIAN DISTRIBUTION BY OCD
A COPY OF THIS FORM MUST BE ON LOCATION DURING TANK CLEANING,	
MISCELLANEOUS HYDROCARBONS, AND MUST BE PRESENTED WITH TAN MISCELLANEOUS HYDROCARBONS AT THE TREATING PLANT TO WHICH I	
	Operator

State of New Mexico

ergy, Minerals and Natural Resources Department

Form C-117 A Revised 4-1-91

Transporter (2)

DISTRICT II

P.O. Drawer DD, Artesia, NM 88211-0719

DISTRICT III 1000 Rio Brazos Rd, Aztec, NM 87410 OIL CONSERVATION DIVISION
P.O. Box 2088
Santa Fe, New Mexico 87504-2088

PERMIT NO. 4-25 8/9

TANK CLEANING, SEDIMENT OIL REMOVAL, TRANSPORTATION	N OF MISCELLANEOUS HYD	PROCARBONS AND DISPOSAL PERMIT
Operator or Owner BASIN ALLIANCE	Address P.O I	30x 1378 Hobbs Nmx 882
	Location_	33-18.36
OPERATION TO BE PERFORMED:		U.L Sec Twp Rge.
Tank Cleaning Sediment Oil Removal	Transportation of Miscellane	ous Hydrocarbons
Operator or Owner Representative authorizing work <u>Robe</u>	of Layton	
Date Work to be Performed 3-31-03	· · · · · · · · · · · · · · · · · · ·	
TANK CLEANING DATA Tank Number	Volum	e 750
Tank Type <u>Stock</u> SEDIMENT OIL OR MISCELLANEOUS HYDROG		ne Below Load Line
Sediment Oil from: Pit Cellar C	Other	
MISCELLANEOUS OIL Tank Bottoms From: Pipeline Station Crude	Terminal Refinery	Other*
Catchings From: Gasoline Plant Gathering Lines	Salt Water Disposal Syste	m Other*
Pipeline Break Oil or Spill		
*Other (Explain)	· · · · · · · · · · · · · · · · · · ·	
Destination (Name and Location of treating plant or other facil	lity) Sun PANCE	
DESTRUCTION OF SEDIMENT OIL BY: Burnin (Explain)		Use on Roads or firewalls Other
Location of Destruction		
Justification of Destruction		
CERTIFICATION: (APPLICATION MAY BE MADE BY EITHER OF TH I hereby certify that the information above is true and complete to the best of the certification.)	•	
Owner	Transporter	niclosk ey wilsiuld sen
By	Address	Bux 580
Title	Signature	oht Lugh
Date	Title Sals	Rup. Date 3-31-03
OIL CONSERVATION DIVISION	MARIE PETERSON	MAR 3 1 2003
approved By / / WW / LWW OT Title G	<u>EOLOGICAL / PETROLE</u> TECHNICIAN	Date DISTRIBUTION BY OCD
COPY OF THIS FORM MUST BE ON LOCATION DURING TANK CLEANING ISCELLANEOUS HYDROCARBONS, AND MUST BE PRESENTED WITH TA OR MISCELLANEOUS HYDROCARBONS AT THE TREATING PLANT TO WH	G, REMOVAL OF SEDIMENT O	DIL OR Santa Fe

P.O. Drawer DD, Artesia, NM 88211-0719

1000 Rio Brazos Rd, Aztec, NM 87410

DISTRICT II

DISTRICT III

Form C-117 A Revised 4-1-91

Transporter (2)

OIL CONSERVATION DIVISION

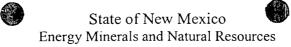
P.O. Box 2088

Santa Fe, New Mexico 87504-2088

PERMIT NO. 4-25806

TANK CLEA	ANING, SEDIMENT OIL REMOVAL, TRANSPORTATION OF MISCELLANEOUS HYDROCARBONS AND DISPOSAL PERMIT
Operator or Owner	South west Roy Hiss Address P.C. Box SOBI Hobbs Nm 88241
ease or Facility Nam	South west Roy Hiss Address P. O Box SOBI Hobbs Nm 88241
	U.L Sec Twp Rge. O BE PERFORMED: Transportation of Miscellaneous Hydrocarbons
	Operator or Owner Representative authorizing work Al Perry
	Date Work to be Performed 3-25-03
	TANK CLEANING DATA Tank Number Volume 210
	Tank Type_5fo.eh Volume Below Load Line
	Sediment Oil from: Pit Cellar Other
	MISCELLANEOUS OIL Tank Bottoms From: Pipeline Station Crude Terminal Refinery Other*
	Catchings From: Gasoline Plant Gathering Lines Salt Water Disposal System Other*
	Pipeline Break Oil or Spill
	*Other (Explain)
VOLUME AND	DESTINATION: Estimated VolumeBbls. Field test volume of good oilBbls. (Not required prior to Division approval) Destination (Name and Location of treating plant or other facility)Sun Division CE
DESTRUCTIO	N OF SEDIMENT OIL BY: Burning Pit Disposal Use on Roads or firewalls Other (Explain)
	Location of Destruction
	Justification of Destruction
	ON: (APPLICATION MAY BE MADE BY EITHER OF THE FOLLOWING) certify that the information above is true and complete to the best of my knowledge and belief.
	Owner Transporter maelaskey 0:15; eld Ser By Address PO Box 580
	By Address PO Box 580
	Title Signature Robert Loughton
	Date Title Sels Reg Date 3:25-03
W	MARIE PETERSON MARIE PETERSON MAR 2 5 2003 Date Date
Approved By	Title GEOLOGIOTE Date DISTRIBUTION BY OCD
MISCELLANEOUS	ORM MUST BE ON LOCATION DURING TANK CLEANING, REMOVAL OF SEDIMENT OIL OR HYDROCARBONS, AND MUST BE PRESENTED WITH TANK BOTTOMS, SEDIMENT OIL DUS HYDROCARBONS AT THE TREATING PLANT TO WHICH IT IS DELIVERED. Operator

District I 1625 N. French Dr., Hobbs, NM 88240 District II 811 South First, Artesia, NM 88210 District III 1000 Rio Brazos Road, Aztec, NM 87410 District IV 2040 South Pacheco, Santa Fe, NM 87505



Form C-117 A Revised March 17, 1999

Oil Conservation Division 2040 South Pacheco Santa Fe, NM 87505 Submit 5 Copies to
Appropriate District Office

File

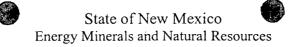
Operator
Transporter (2)

PERMIT NO. # -2580C

TANK CLEANING, SEDIMENT OIL REMOVAL, TRANSPORTATION OF MISCELLANEOUS HYDROCARBONS AND DISPOSAL PERMIT
Operator or Owner Phillips Petro Address HC60 Box 66 Loving tow Nim
Lease or Facility Name VACUUM ABO UNIT BAHery # 1 Location See 5 - T-185 - R35 /= U.L SecTwp Rgc.
OPERATION TO BE PERFORMED: Tank Cleaning Scdiment Oil Removal Transportation of Miscellaneous Hydrocarbons
Operator or Owner Representative authorizing work Daniel Rosa
Date Work to be Performed 3-25-03 TANK CLEANING DATA Tank Number Tank # 1 Volume 500 BBI
Tank Type Cone Bottom Welded Volume Below Load Line 33 3815 SEDIMENT OIL OR MISCELLANEOUS HYDROCARBON DATA
SEDIMENT OIL OR MISCELLANEOUS HYDROCARBON DATA Sediment Oil from: Pit Cellar Other
MISCELLANEOUS OIL
Tank Bottoms From: Pipeline Station Crude Terminal Refinery Catchings From: Gasoline Plant Gathering Lines Salt Water Disposal System Pipeline Break Oil or Spill
*Other (Explain) Sales Tank
VOLUME AND DESTINATION: Estimated Volume 300 Bbls. Field test volume of good oil Bbls
(Not required prior to Division approval) Destination (Name and Location of treating plant or other facility) Sundance Disposal Funce 19 m.
DESTRUCTION OF SEDIMENT OIL BY: Burning Pit Disposal Use on Roads or firewalls Other
(Explain)
Location of Destruction
Justification of Destruction
<u>CERTIFICATION:</u> (APPLICATION MAY BE MADE BY EITHER OF THE FOLLOWING) I hereby certify that the information above is true and complete to the best of my knowledge and belief.
Owner Phillips Petro Transporter Pool Trucking Co
By Daniel Rosia Address 3221 west County Rd 1/0 bbs N.M
Title Project Leader Signature Self Maralis
Date 3 24-03 Title Field Superviser Date 3 24-0
OIL CONSERVATION DIVISION
Approved By Marie Feterson Title GEOLOGICAL / PETROLEUM Date MAR 2 4 20
TECHNICIAN DISTRIBUTION BY OC
A COPY OF THIS FORM MUST BE ON LOCATION DURING TANK CLEANING, REMOVAL OF SEDIMENT OIL OR MISCELLANEOUS HYDROCARBONS, AND MUST BE PRESENTED WITH TANK BOTTOMS, SEDIMENT OIL OR

MISCELLANEOUS HYDROCARBONS AT THE TREATING PLANT TO WHICH IT IS DELIVERED.

District I 1625 N. French Dr., Hobbs, NM 88240 District II 811 South First, Artesia, NM 88210 District III 1000 Rio Brazos Road, Aztec, NM 87410 District IV 2040 South Pacheco, Santa Fe, NM 87505



Form C-117 A Revised March 17, 1999

Oil Conservation Division 2040 South Pacheco Santa Fe, NM 87505 Submit 5 Copies to Appropriate District Office

Transporter (2)

PERMIT NO. / - 25799

TANK CLEANING, SEDIMENT OIL REMOVAL, TRANSPORTATION OF	MISCELLANEOUS HYDR	OCARBONS AND	D DISPOSAL PERMIT
Operator or Owner Phillips Petro	Address HC 40	Box 66 Lo	ington 10.1 88260
Operator or Owner Phillips Petro Lease or Facility Name <u>Vacuum</u> ABO UNIT Betlery	H/ Location	Sec. 5.	T185- R35E
OPERATION TO BE PERFORMED: Tank Cleaning Sediment Oil Removal	Transportation of		. •
Operator or Owner Representative authorizing work	l'EOSA		····
Date Work to be Performed 3 24-03 TANK CLEANING DATA Tank Number Tank 1	Volume	: 500 BB1	
Tank Type Cone Bottom SEDIMENT OIL OR MISCELLANEOUS HYDROCAR	Welded Volum BON DATA	e Below Load Line	33 38K 324 25 26 27 20 20 20 20 20 20 20 20 20 20 20 20 20
Sediment Oil from: Pit Cellar 🔀 Other		2222	321-2027202
MISCELLANEOUS OIL Tank Bottoms From: Pipeline Station Crude Term		X Cother*	MAR 2003
Catchings From: Gasoline Plant Gathering Lines S	alt Water Disposal System	∑ Cther*	FL Hobbs N
Pipeline Break Oil or Spill *Other (Explain) Tank Bolloms From Soles	5 Toul #1	TSI ALCO	OCD CO
VOLUME AND DESTINATION: Estimated Volume	Bbls. Field test	t volume of good o	oilBbls.
Destination (Name and Location of treating plant or other facility)	undance Disposa		orior to Division approval)
DESTRUCTION OF SEDIMENT OIL BY: Burning	Pit Disposal Use o	n Roads or firewal	ls Other
(Explain)			Annual Control of Variables
Location of Destruction			
Justification of Destruction			
<u>CERTIFICATION:</u> (APPLICATION MAY BE MADE BY EITHER I hereby certify that the information above is true and complete to the best of my))	
Owner Phillips Patro	Transporter /00/	Co TIVER	ling
By Daniel RosA	Address 3221	west to	Rd Hobbs N.M.
Title Project Leadel	Signature Sek	, Marales	
Date 3.24.03	Title Field 3	upervisul	Date 5.24-63
Approved By Maril Litter Title GE	MARIE PETERSON OLOGICAL / PETROL	FILLE Dat	MAR 24 2003
The part of the other	TECHNICIAN	-EUW Da	DISTRIBUTION BY OCD
A COPY OF THIS FORM-MUST BE ON LOCATION DURING TANK CLEANING, R	EMOVAL OF SEDIMENT O	IL OR	Santa Fe
MISCELLANEOUS HYDROCARBONS, AND MUST BE PRESENTED WITH TANK MISCELLANEOUS HYDROCARBONS AT THE TREATING PLANT TO WHICH IT		JOK	File
			I I I I I I I I I I I I I I I I I I I


Submit 5 copies to Appropriate District Office
 <u>DISTRICT I</u>

P.O.Box 1980, Hobbs, NM 88241-1980

DISTRICT II

P.O. Drawer DD, Artesia, NM 88211-0719

DISTRICT III 1000 Rio Brazos Rd, Aztec, NM 87410



Form C-117 A Revised 4-1-91

OIL CONSERVATION DIVISION

P.O. Box 2088 Santa Fe, New Mexico 87504-2088 DEDMIT NO H-25779

TANK CLEA	ANING, SEDIMEN	ΓOIL REMOVAL, Τ	TRANSPORTATION	OF MISCELLA	NEOUS HYDRO	CARBONS AND	DISPOSAL PERMIT	
Operator or Owner	5outh	west Ro	TAKIES ROYA	よりで Address_	P.O.B.	0x 508	1 /6/65 Nm 88	2
		1/1 feel#				J	9 18 37	
OPERATION TO				J			Sec Twp Rge.	
		eaning Sedimen			of Miscellaneous F	•		
		<u> </u>	_	Jerry .				
	Date Work to be Per	formed	9-03					
	TANK CLEAN	NG DATA Tank N	umber		Volume	216		
	SEDIMENT OF		ype Stock NEOUS HYDROC	ARBON DATA		low Load Line		
	Sediment Oil from	: Pit [Cellar O	ther				
	MISCELLANE Tank Bottoms From		e Station 🔲 Crude T	ſerminal ☐ R	efinery [Other*		
	Catchings From:	Gasoline Plant	Gathering Lines	Salt Water I	Disposal System	Other*		
	Pipeline Break Oil	or Spill						
	*Other (Explain)_	-						
					7-ma 41-in-12-			
	Destination (Name	and Location of treati	ing plant or other facili	ity) <u>50 no</u>		(Not required prior to D	ivision approval)	_
DESTRUCTIO	N OF SEDIME (Explain)	NT OIL BY:	Burning	g Pit I	Disposal 🔲	Use on Roads or fi	irewalls Other	
	•	ction						
	Justification of Des	truction						
			E BY EITHER OF THE complete to the best of		d belief.			
	Owner			Tran	sporter	elastoy.	oil Field Serv	
	Ву			Add	ress <u> </u>	POX 580)	_
	Title			Sign	ature Sortin	Light		
	Date			Title	Solo Fi	P	Date	<u>A</u>
OIL CONSERV	ATION DIVIS	ION/		MARIE PE	ETERSON	6.A	MAR 19 200	J.
Approved By	1 ory	Jellesi	Title G	EOLOGICAL ,	PETROLEU	V Date		
MISCELLANEOUS	HYDROCARBONS	, AND MUST BE PR	IG TANK CLEANING ESENTED WITH TAN ING PLANT TO WHI	, REMOVAL OF S	SEDIMENT OIL C	PR	Santa Fe File Operator	
							Transporter (2)	

Submit 5 copies to Appropriate District Office DISTRICT P.O.Box 1980, Hobbs, NM 88241-1980

State of New Mexico mergy, Minerals and Natural Resources Department

DISTRICT II P.O. Drawer DD, Ariesia, NM 88211-0719

P.O. Box 2088

OIL CONSERVATION DIVISION

Form C-117 A Revised 4-1-91

1 Operator | Transporter (2)

PERMIT NO.

DISTRICT III Santa Fo, New Mexico 87504-2088 1000 Rio Brazos Rd, Azisc, NM 87410 TANK CLEANING, SEDIMENT OIL REMOVAL, TRANSPORTATION OF MISCELLANEOUS HYDROCARBONS AND DISPOSAL PERMIT

, , , , , , , , , , , , , , , , , , , ,	
Operator or Owner_	'a
Lease or Facility Nat	
OPERATION I	U.L Sec Twp Rge. TO BE PERFORMED:
	Tank Cleaning
	Operator or Owner Representative authorizing work Mile Aminda
	Date Work to be Performed 3117 03
	TANK CLEANING DATA Tank Number Plw Tank Volume 10,000
	Tank Type <u>Flat Bollom</u> Volume Below Load Line <u>94 BBIS</u> SEDIMENT OIL OR MISCELLANEOUS HYDROCARBON DATA
•	Sediment Oil from: Pit Cellar 🔀 Other
4.71	MISCELLANEOUS OIL Tank Bottoms From: Pipeline Station Crude Terminal Refinery X Other
	Catchings From: 🔲 Gasoline Plant 📋 Gathering Lines 📋 Salt Water Disposal System 💢 Other
	Pipeline Break Oil or Spill
	*Other (Explain) Plus Tank
VOLUME AND	D DESTINATION: Estimated Volume 600 Bbls. Field test volume of good oil Bbls.
•	One required prior to Divulous approval) Descination (Name and Location of treating plant or other facility) Sundance Disposal Eunice D. m.
DESTRUCTIO	NOF SEDIMENT OIL BY: Burning Fit Disposal Use on Roads or firewalls Other
	(Expiain)
	Location of Destruction
	Justification of Destruction
<u> LERTIFICATI</u>	ON: (APPLICATION MAY BE MADE BY EITHER OF THE FOLLOWING)
I hereby e	certify that the infomation above is true and complete to the best of my knowledge and belief.
	Owner Phillips Petro Transponer Fool Tracking Co.
	By Mike Aranda Address 3421 west Co Kd Hobbs Dim
	Date 3/19/03 Signature Sel. Marches Title Co Ken Signature Sel. Marches Date 3/19/03
	Date 3/14/03 Title Field Supervisor Date 3/17/03
IL CONSERV	MARIE PETERSON MARIE PETERSON AAD 17 2003
oproved By	MARIE PETENSON Title GEOLOGICAL / PETROLEUM TECHNICIAN Date MAR 1 7 2003
CORV OF THE T	DISTRIBUTION BY COD OPEN MUST BE ON LOCATION DURING TANK CLEANING, REMOVAL OF SEDIMENT OIL OR 1 Sapin Fe
ISCELLANEOUS !	HYDROCARBONS, AND MUST BE PRESENTED WITH TANK BOTTOMS, SEDIMENT OIL 1 File
A MACELLANIED	DUS HYDROCARBONS AT THE TREATING PLANT TO WHICH IT IS DELIVERED.

- Submit 5 copies to Appropriate District Office

DISTRICT I

P.O.Box 1980, Hobbs, NM 88241-1980

DISTRICT II

P.O. Drawer DD, Artesia, NM 88211-0719

DISTRICT III

1000 Rio Brazos Rd, Aztec, NM 87410

State of New Mexico nergy, Minerals and Natural Resources Department

Form C-117 A Revised 4-1-91

Transporter (2)

OIL CONSERVATION DIVISION

P.O. Box 2088

Santa Fe, New Mexico 87504-2088

PERMIT NO. 4-25757

TANK CLEANING, SEDIMENT OIL REMOVAL, TRANSPOR	TATION OF MISCELLANEOUS HYDROCARBONS AND DISPOSAL PERMIT
Operator or Owner RICE DAERATING	Address /21 W. TAY LOK, 1/0825 D. H. 88840
Lease or Facility Name <u>EME SWO</u> (4-8	Location SEC 8T 205 R 37E
OPERATION TO BE PERFORMED: Tank Cleaning Sediment Oil Remove	U.L Sec Twp Rge. al Transportation of Miscellaneous Hydrocarbons
Operator or Owner Representative authorizing work	CRAIGH MAXWELL
Date Work to be Performed 3-12-03	
TANK CLEANING DATA Tank Number	O/A Volume
Tank Type FARE SEDIMENT OIL OR MISCELLANEOUS HY	
Sediment Oil from: Pit Cellar	Other
MISCELLANEOUS OIL Tank Bottoms From: Pipeline Station	Crude Terminal Refinery Other*
Catchings From: Gasoline Plant Gathering	Lines Salt Water Disposal System Other*
Pipeline Break Oil or Spill	
*Other (Explain)	
/	(Not required prior to Division approval) ther facility) SynBanes Parabo SunD
5 Miles D.E. OF EUNICE, D.M.	
DESTRUCTION OF SEDIMENT OIL BY: (Explain)	Burning Pit Disposal Use on Roads or firewalls Other
Location of Destruction	
Justification of Destruction	
CERTIFICATION: (APPLICATION MAY BE MADE BY EITHER I hereby certify that the infomation above is true and complete to t	·
Owner	Transporter MK LASKEY'S OLFIELD SERVICE TWO
Ву	Address A.D. BOX 580, HOBB 1.M. 88 24/
Tide	Signature Hann 2. Re
Date	Title Field Rep. Date 3/12/03
OIL CONSERVATION DIVISION Approved By Mary Lellowson	MARIE PETERSON MARIE PETERSON Date MAR 12 2003
Approved By / WW / WWW	TECHNICIAN DISTRIBUTION BY OCD
A COPY OF THIS FORM MUST BE ON LOCATION DURING TANK CLI MISCELLANEOUS HYDROCARBONS, AND MUST BE PRESENTED W OR MISCELLANEOUS HYDROCARBONS AT THE TREATING PLANT	ITH TANK BOTTOMS, SEDIMENT OIL File

+ Submit 5 copies to Appropriate District Office

<u>DISTRICT I</u>

P.O.Box 1980, Hobbs, NM 88241-1980

<u>DISTRICT II</u>

DISTRICT III

State of New Mexico
hergy, Minerals and Natural Resources Department

Form C-117 A Revised 4-1-91

OIL CONSERVATION DIVISION

P.O. Box 2088 Santa Fe, New Mexico 87504-2088

PERMIT NO. 4-25723

1000 Rio Brazos Rd, Aztec, NM 87410

P.O. Drawer DD, Artesia, NM 88211-0719

TANK CLEANING, SEDIMENT OIL REMOVAL, TRANSPORTATION OF MISCELLANEOUS HYDROCARBONS AND DISPOSAL PERMIT Operator or Owner RICE OPERATING Address 122 W. TAYLOR HORRS D.M. 98241 Lease or Facility Name B-D SWD WELL-C-2 Location SEC 2 T125 OPERATION TO BE PERFORMED: Tank Cleaning Sediment Oil Removal Transportation of Miscellaneous Hydrocarbons Operator or Owner Representative authorizing work CRAIL MAXWEII Date Work to be Performed 03-05-03 TANK CLEANING DATA Tank Number Volume 500 AAL Tank Type FIBERGIASS Volume Below Load Line SEDIMENT OIL OR MISCELLANEOUS HYDROCARBON DATA ☐ Pit Cellar Other Sediment Oil from: MISCELLANEOUS OIL Pipeline Station Crude Terminal Refinery Tank Bottoms From: Other* Catchings From: Gasoline Plant Gathering Lines Salt Water Disposal System Other* Pipeline Break Oil or Spill *Other (Explain) Estimated Volume 300 Bbls. **VOLUME AND DESTINATION:** Field test volume of good oil Bbls. (Not required prior to Division approval) Destination (Name and Location of treating plant or other facility) SUNDANCE PARABO 5000 5 miles D.E. OF EUNICE D.M. **DESTRUCTION OF SEDIMENT OIL BY:** Burning Pit Disposal Use on Roads or firewalls Other (Explain) Location of Destruction _ Justification of Destruction_ **CERTIFICATION:** (APPLICATION MAY BE MADE BY EITHER OF THE FOLLOWING) I hereby certify that the infomation above is true and complete to the best of my knowledge and belief. Owner Address A.D. 20458D. HORRS, W.M. 88241 OIL CONSERVATION DIVISION MARIE PETERSON MAR 04 2003 Title GEOLOGICAL / PETROLEUM Approved By

A COPY OF THIS FORM MUST BE ON LOCATION DURING TANK CLEANING, REMOVAL OF SEDIMENT OIL OR MISCELLANEOUS HYDROCARBONS, AND MUST BE PRESENTED WITH TANK BOTTOMS, SEDIMENT OIL OR MISCELLANEOUS HYDROCARBONS AT THE TREATING PLANT TO WHICH IT IS DELIVERED.

| DISTRIBUTION BY OCD |
| Santa Fe |
| File |
| Operator |
| Transporter (2)

DISTRICT III

P.O. Drawer DD, Artesia, NM 88211-0719

1000 Rio Brazos Rd, Aztec, NM 87410

Form C-117 A Revised 4-1-91

OIL CONSERVATION DIVISION

P.O. Box 2088 Santa Fe, New Mexico 87504-2088 PERMIT NO. 4-25705

TANK CLEANING, SEDIMENT OIL REMOVAL, TRANSPORTATION OF MISCELLANEOUS HYDROCARBONS AND DISPOSAL PERMIT

TAIN OLL	RIVING, SEDIMENT OIL REMOVAL, TRANSFORTATION		IND DIO! COAL! EITH!!
Operator or Owner	RICE OPERATING	Address / 12 Co). TAY LOR, He	BB5, N.M. 88240
Lease or Facility Nam	ne ABOSWA WELL C-2	Location SEC 1 T/7	5 R36E
	O BE PERFORMED:	U.L.	- Sec Twp Rge.
	Tank Cleaning Sediment Oil Removal	Transportation of Miscellaneous Hydrocarbons	·
	Operator or Owner Representative authorizing work <u>CRA/L</u>	& MAXWELL	
	Date Work to be Performed 1-17-03		
	TANK CLEANING DATA Tank Number VA	Volume <i>500 BB</i>	_
	Tank Type FIBERGALASS SEDIMENT OIL OR MISCELLANEOUS HYDROCA		33 BBL
	Sediment Oil from: Pit Cellar Oth	ner	
	MISCELLANEOUS OIL Tank Bottoms From: Pipeline Station Crude Te	erminal Refinery Dther*	
	Catchings From: Gasoline Plant Gathering Lines	Salt Water Disposal System Othe	er*
	Pipeline Break Oil or Spill		
	*Other (Explain)		· · · · · · · · · · · · · · · · · · ·
VOLUME AND	DESTINATION: Estimated Volume / O C Destination (Name and Location of treating plant or other facility Smiles W.E. OF EUDICE, W. M.		o Division approval)
DESTRUCTION	N OF SEDIMENT OIL BY: Burning	Pit Disposal Use on Roads or	r firewalls Other
	(Explain)		
	Location of Destruction		
	Justification of Destruction		
	ON: (APPLICATION MAY BE MADE BY EITHER OF THE entify that the infomation above is true and complete to the best of	,	
	Owner	Transponer MACLASKEY'S OULF!	•
	Ву	Address L.D.BOX 58D, HOBB	5, D.M. 8824/
	Title	Signature August & K.	J.,
	Date	Title Field Lap.	Date <u>1/1//23</u>
7/	ATION DIVISION	MARIE PETERSON FOLOGICAL / PETROLEUM	FEB 2 7 2003
Approved By	Title Title	EOLOGICAL / PETROLEUM TECHNICIAN Date	DISTRIBUTION BY OCD
MISCELLANEOUS I	DRM MUST BE ON LOCATION DURING TANK CLEANING, HYDROCARBONS, AND MUST BE PRESENTED WITH TANI US HYDROCARBONS AT THE TREATING PLANT TO WHIC	REMOVAL OF SEDIMENT OIL OR K BOTTOMS, SEDIMENT OIL	Santa Fc File

+ Submit 5 copies to Appropriate District Office
DISTRICT I
P.O.Box 1980, Hobbs, NM 88241-1980

P.O. Drawer DD, Artesia, NM 88211-0719

DISTRICT II

DISTRICT III

State of New Mexico
hergy, Minerals and Natural Resources Department

Form C-117 A Revised 4-1-91

Transporter (2)

OIL CONSERVATION DIVISION

P.O. Box 2088 Santa Fe, New Mexico 87504-2088

1/ 2-10	
PERMIT NO. 7-25692	

1000 Rio Brazos Rd, Aztec, NM 87410 Santa Fe, New Mexico 87504-2088 PERMI

Operator or Owner_	RICE OFERATION	Address 121 w. TAYLOK HOBBS, J. M. 8824D
Lease or Facility Nar	me EME SWA WILL K-33	Location 3EC-337193 R37E
OPERATION T	O BE PERFORMED: Tank Cleaning Sediment Oil Removal	U.L Sec Twp Rge. Transportation of Miscellaneous Hydrocarbons
	Operator or Owner Representative authorizing work	Alla MAXINELL
	Date Work to be Performed 2 - 25-03	
	TANK CLEANING DATA Tank Number 19/A	Volume500 BBA
	Tank Type <u>F184 Vol. 1</u> SEDIMENT OIL OR MISCELLANEOUS HYDR	
	Sediment Oil from: Pit Cellar	Other
	MISCELLANEOUS OIL Tank Bottoms From: Pipeline Station Cru	de Terminal Refinery Diher*
	Catchings From: Gasoline Plant Gathering Line	s Salt Water Disposal System Other*
	Pipeline Break Oil or Spill	
	*Other(Explain)	
VOLUME ANI	DESTINATION: Estimated Volume Destination (Name and Location of treating plant or other f	(Not required prior to Division approval) acility) SUNANCE PARABO SUD
DESTRUCTIO	, , , , , , , , , , , , , , , , , , ,	ning Pit Disposal Use on Roads or firewalls Other
DOUTROCITO	(Explain)	
	Location of Destruction	
	Justification of Destruction	
	ION: (APPLICATION MAY BE MADE BY EITHER OF certify that the infomation above is true and complete to the be	
	Owner	Transporter MALASSELL'S OVERHEND SERVICE TAIL
	Ву	Address A.O. BOX580 HOBBS, D.M. 88341
	Title	Signature Harry Low
	Date	Title Field Kell Date 02/25/03
OIL CONSERV	VATION DIVISION	MARIE PETERSON
Approved By 70	Janie Felleson Title	DESCRIPTION FILE D SP OCCO
MISCELLANEOUS	FORM MUST BE ON LOCATION DURING TANK CLEAN HYDROCARBONS, AND MUST BE PRESENTED WITH DUS HYDROCARBONS AT THE TREATING PLANT TO V	ING, REMOVAL OF SEDIMENT OIL OR TANK BOTTOMS, SEDIMENT OIL File

P.O.Bex 1980, Hobbs, NM 88241-1980

P.O. Drawer DD, Artesia, NM 88211-0719

DISTRICT III 1000 Rio Brazos Rd, Azuse, NM 87410

State of New Mexico Energy, Minerals and Natural Resources Department

Form C-117 A Revised 4-1-91

OIL CONSERVATION DIVISION

P.O. Box 2088

Santa Fe, New Mexico 87504-2088

: Operator 1 Transporter (2)

TANK CL	EANING, SEDIMENT OIL REMOVAL, TRANSPORTATION OF MISCEL	LANEOUS HYDROCARBONS AND DISPOSAL PERMIT
Operator or Owner	TEXACO Addi-	Eunice n.m.
Lease or Facility No	L- Van Etten 13 Batt.	Location SEC. 9, T205, R37E
OFERATION '	TO BE PERFORMED:	U.L Sec Twp Rge.
	Tank Cleaning Sediment Oil Removal Transportat	tion of Miscellaneous Hydrocarbons
	Operator or Owner Representative authorizing work USNIE BACZ	<u> </u>
	Date Work to be Performed <u>Tan. 23, 03</u>	
•	TANK CLEANING DATA Tank Number Gun-barrel	Volume
	Tank TypeCORE SEDIMENT OIL OR MISCELLANEOUS HYDROCARBON DA	Volume Below Load Line 33
	Sediment Oil from: Pit Cellar Other	15 To
	MISCELLANEOUS OIL Tank Bonoms From: Dipeline Station Crude Terminal	Refinery Diher
	Catchings From: Gasoline Plant Gathering Lines Salt Wa	ter Disposal System Other Of Co
	Pipeline Break Oil or Spill	E. E
	*Other (Explain) Routine Tank Cleaning	153458
	7	
VOLUME AN	D DESTINATION: Estimated Volume 300 Bb	ols. Field test volume of good oilBbls. (Not required prior to Division approval)
	Destination (Name and Location of treating plant or other facility) 5110	dance sud, Eurice N.M.
DESTRUCTIO	ON OF SEDIMENT OIL BY: Burning	Pit Disposal Use on Roads or firewalls Other
	Location of Destruction	
	Justification of Destruction	
	ICN: (APPLICATION MAY BE MADE BY EITHER OF THE FOLLOWING certify that the infomation above is true and complete to the best of my knowledge	
	^ _	Transporter +001
:	By CIRNIE BAEZA	Address 3221 West Co. Rd, Hobbs N.M.
		imanus manual rimanas
	Date JAN. 23.03	Field Superlison Date 1-23-03
7	CEDI OGICAL	PETERSON L/PETROLEUM JAN 2003
oproved By	TECH T MOUSENE THE GEOLOGICAL TECH	HNICIAN Date
SCELLANEOUS	FORM MÚST BE ON LOCATION DURING TANK CLEANING, REMOVAL C S HYDROCARBONS, AND MUST BE PRESENTED WITH TANK BOTTOMS OUS HYDROCARBONS AT THE TREATING PLANT TO WHICH IT IS DELI	. SEDIMENT OIL I File

+ Submit 5 copies to Appropriate District Office

<u>DISTRICT I</u> P.O.Box 1980, Hobbs, NM 88241-1980

DISTRICT II P.O. Drawer DD, Artesia, NM 88211-0719

DISTRICT III 1000 Rio Brazos Rd, Aztec, NM 87410

State of New Mexico energy, Minerals and Natural Resources Department

Form C-117 A Revised 4-1-91

Transporter (2)

OIL CONSERVATION DIVISION

P.O. Box 2088

Santa Fe, New Mexico 87504-2088

TANK CLEA	NING, SEDIMENT OIL REMOVAL, TRANSPORTATION	N OF MISCELLANEOUS HYDROCARBO	NS AND DISPOSAL PERMIT
Operator or Owner_	ICE OPERATING	Address 112 W. TAYLOR HO	BB5, N.M. 88240
Lease or Facility Nam	. B-D 5WD Well-40-18	Location SEC 18 T	115R36E
OPERATION TO	D BE PERFORMED:		U.L Sec Twp Rge.
	Tank Cleaning Sediment Oil Removal	Transportation of Miscellaneous Hydrocart	ons
	Operator or Owner Representative authorizing work	& MAXWELL	
	Date Work to be Performed /-14-03		
	TANK CLEANING DATA Tank Number		BBL
	Tank Type FIBELGIA. SEDIMENT OIL OR MISCELLANEOUS HYDROG	Volume Below Load	Line 33815
	Sediment Oil from: Pit Cellar C	Other	
	MISCELLANEOUS OIL Tank Bottoms From: Pipeline Station Crude	Terminal Refinery Dither*	
	Catchings From: Gasoline Plant Gathering Lines	Salt Water Disposal System	Other*
	Pipeline Break Oil or Spill		
	*Other (Explain)		
VOLUME AND	DESTINATION: Estimated Volume 40 Destination (Name and Location of treating plant or other facil 5 m; los D. E. DE Ellas CE, J. M.	(Not required	prior to Division approval)
DESTRUCTION	N OF SEDIMENT OIL BY: Burnin (Explain)	g Pit Disposal Use on Ro	pads or firewalls
	Location of Destruction		
	Justification of Destruction		
	ON: (APPLICATION MAY BE MADE BY EITHER OF THe critify that the infomation above is true and complete to the best of		
	Owner	Transporter MACLASKY'S E	ULFIELD SERVICE IAC.
	Ву	Address P.D. Box 580 /	BBBS, D.M. 88241
	Title	Signature Harry	Red
	Date	Title Field Rep.	Date
OIL CONSERY Approved By	ATION DIVISION Title G	MARIE PETERSON EOLOGICAL / PETROLEUM	a. JAN 14 2003
/		TECHNICIAN	DISTRIBUTION BY OCD
MISCELLANEOUS I	DRM MUST BE ON LOCATION DURING TANK CLEANING HYDROCARBONS, AND MUST BE PRESENTED WITH TA US HYDROCARBONS AT THE TREATING PLANT TO WH	NK BOTTOMS, SEDIMENT OIL	Santa Fe File Operator

+ Submit 5 copies to Appropriate District Office

<u>DISTRICT I</u> P.O.Box 1980, Hobbs, NM 88241-1980

DISTRICT II P.O. Drawer DD, Artesia, NM 88211-0719

DISTRICT III 1000 Rio Brazos Rd, Aztec, NM 87410

State of New Mexico Energy, Minerals and Natural Resources Department

Form C-117 A Revised 4-1-91

Transporter (2)

OIL CONSERVATION DIVISION

P.O. Box 2088

Santa Fe, New Mexico 87504-2088

PERMIT NO. <u>H-2553</u>0

	•	OF MISCELLANEOUS HYDROCARBONS AND DISPOSAL PERMIT
Operator or Owner	RICE OPERATEDA.	Address 111 W. TAY 10 R. HOBBS, N.M. 88240 Location SECAL TAYS R37E
Lease or Facility N	Jame B-D5WD Well A-12	Location SECAL TALS R37E
OPERATION	TO BE PERFORMED: Tank Cleaning Sediment Oil Removal Operator of Owner Representative authorizing work	U.L Sec Twp Rge. Transportation of Miscellaneous Hydrocarbons
4	Date Work to be Performed /-/0-03	
	TANK CLEANING DATA Tank Number 2/4	VolumeSOO BBL
	Tank Type FIBER SEDIMENT OIL OR MISCELLANEOUS HYDROCA	
	Sediment Oil from: Pit Cellar Oth	er
	MISCELLANEOUS OIL Tank Bottoms From: Pipeline Station Crude Te	rminal Refinery Dther*
	Catchings From: Gasoline Plant Gathering Lines	Salt Water Disposal System Other*
	Pipeline Break Oil or Spill	
	*Other (Explain)	
DECTOLICAT	Destination (Name and Location of treating plant or other facility 5m., D.E. DE EUDICE D.M.	
<u>vestructi</u>	ON OF SEDIMENT OIL BY: Burning (Explain)	Pit Disposal Use on Roads or firewalls Other
	Location of Destruction	
	Justification of Destruction	
	TION: (APPLICATION MAY BE MADE BY EITHER OF THE 3 y certify that the infomation above is true and complete to the best of the second	
	Owner	Transporter MACHASKEY'S DILFIELD SERVICE JAK.
	By	Transporter MALASKEY'S OILFIELD SERVICE INC. Address A.D. BOX580 HOBBS N. 4. 88241
	Title	Signature Harry S. Reed
	Date	Title Froll Ref. Date 1-10-03
TIL CONSEE	RVATION DIVISION	/
Approved By 7	7 7 -4	MARIE PETERSON DAIS AN 1 0 2003.
1	/	TECHNICIAN DISTRIBUTION BY OCD
COPY OF THIS	FORM MUST BE ON LOCATION DURING TANK CLEANING, US HYDROCARBONS, AND MUST BE PRESENTED WITH TANK	REMOVAL OF SEDIMENT OIL OR SANTA FO
OR MISCELLAN	EOUS HYDROCARBONS AT THE TREATING PLANT TO WHIC	HIT IS DELIVERED.

State of New Mexico
Energy, Minerals and Natural Resources Department

Form C-117 A Revised 4-1-91

DISTRICT II
P.O. Drawer DD, Artesia, NM 88211-0719
DISTRICT III

1000 Rio Brazos Rd, Aztec, NM 87410

OIL CONSERVATION DIVISION
P.O. Box 2088
Santa Fe, New Mexico 87504-2088

PERMIT NO. #-25491

Santa Fe

Operator
Transporter (2)

File

TANK CLEA	ANING, SEDIMENT OIL REMOVAL, TRANSPORTATION	OF MISCELLANEOUS HYD	DROCARBO	NS AND DISPOSAL I	PERMIT
•	Samson	Address 200 N	LOTAINZ	1170 mielkan	£ 7970.
Lease or Facility Nan	ne C.S. Chylon #3	Location		<u>6</u> /75 U.L Sec Twp Rgo	372
OPERATION T	O BE PERFORMED: Tank Cleaning Sediment Oil Removal	Transportation of Miscellane	ous Hydrocarb	, ,	.
	Operator or Owner Representative authorizing work 5/0	ed steed			
	Date Work to be Performed 12-30-02				
	TANK CLEANING DATA Tank Number)	
	Tank Type		ne Below Load	Line_ <i>33</i>	
	Sediment Oil from: Pit Cellar Oth	er			
	MISCELLANEOUS OIL Tank Bottoms From: Pipeline Station Crude Te	erminal Refinery	Other*		
	Catchings From: Gasoline Plant Gathering Lines	Salt Water Disposal Syste	em 🔲	Other*	
	Pipeline Break Oil or Spill				
	*Other (Explain)				
VOLUME ANI	DESTINATION: Estimated Volume 360 Destination (Name and Location of treating plant or other facility)	_	(Not require	good oil	
DESTRUCTIO	DN OF SEDIMENT OIL BY: Burning (Explain)	Pit Disposal	Use on R	oads or firewalls	Other
	Location of Destruction	W. S. S. S.			
	Justification of Destruction				
	ION: (APPLICATION MAY BE MADE BY EITHER OF THE certify that the infomation above is true and complete to the best of				
	Owner	Transporter	DICIASA	tey oil Field	lserv
	Ву	Address	O Box	580	
	Title	Signature // S	fit to	englis	
	Date	Title Salo	A-y	Date 12	-30-02
OIL CONSERV	VATION DIVISION	MADIE DETER		,	
Approved By 7	Maris Kellingon Title GE	MARIE PETERSON EOLOGICAL / PETROL TECHNICIAN	•	Date 12/30 DISTRIBUTION	BY OCD

A COPY OF THIS FORM MUST BE ON LOCATION DURING TANK CLEANING, REMOVAL OF SEDIMENT OIL OR MISCELLANEOUS HYDROCARBONS, AND MUST BE PRESENTED WITH TANK BOTTOMS, SEDIMENT OIL

OR MISCELLANEOUS HYDROCARBONS AT THE TREATING PLANT TO WHICH IT IS DELIVERED.

+ Submit 5 copies to Appropriate District Office DISTRICT I P.O.Box 1980, Hobbs, NM 88241-1980 DISTRICT II

P.O. Drawer DD, Artesia, NM 88211-0719

State of New Mexico Energy, Minerals and Natural Resources Department

Form C-117 A Revised 4-1-91

Transporter (2)

OIL CONSERVATION DIVISION

2040 Pacheco St.

DISTRICT III 1000 Rio Brazos Rd, Aztec, NM 87410	2040 Pache Santa Fe,	co St. NM 87505	PERMIT NO. 4-254 74
TANK CLEANING, SEDIMENT OIL RE	MOVAL, TRANSPORTATION (OF MISCELLANEOUS HYDRO	<i>'</i>
Operator or Owner 5 A 9 CA			reneH Dr. Holobs 88200
Lease or Facility Name STate LAND	32#9		32-T185-R38E
OPERATION TO BE PERFORMED:			U.L Sec Twp Rge.
Tank Cleaning	Sediment Oil Removal	Transportation of Miscellaneous I	lydrocarbons
	ative authorizing work KOCY	rey Long	
Date Work to be Performed	12-18-62		• 7 .
,	TA Tank Number 10 Gr-1 Tank Type 10 e loge ISCELLANEOUS HYDROCA	F/B Volume Bei	300
Sediment Oil from:	Pit Cellar Othe		
MISCELL'ANEOUS OF Tank Bottoms From:	L Pipeline Station Crude Ter	minal Refinery	Other*
Catchings From: Gasoli	ne Plant Gathering Lines	Salt Water Disposal System	Other*
Pipeline Break Oil or Spill		<i><</i>	
*Other (Explain)	Sundance (Jervices	<u> </u>
VOLUME AND DESTINATION: Destination (Name and Loca	Estimated Volume / OO		olume of good oilBbls. (Not required prior to Division approval)
DESTRUCTION OF SEDIMENT OIL (Explain)	Buming	Pit Disposal	Use on Roads or firewalls
Location of Destruction			
Justification of Destruction_			
CERTIFICATION: (APPLICATION MAY I hereby certify that the infomation above			1 0.0
Owner		Transponer Mae	laskey Ciltiel Sus
Ву		Address P.O.J	Box 580 Naples NM
Title		Signature / Com	- Dhuss 0824
Date		Title <u>Oa</u>	LS Date 12-18-02
OIL CONSERVATION DIVISION	0	MARIE PETERSON	DEC 19 2002
Approved By / AUL / L	Title GE	OLOGICAL / PETROLEUM TECHNICIAN	Date
A COPY OF THIS FORM MUST BE ON LOCAT. MISCELLANEOUS HYDROCARBONS, AND M OR MISCELLANEOUS HYDROCARBONS AT T	UST BE PRESENTED WITH TAN	REMOVAL OF SEDIMENT OIL K BOTTOMS, SEDIMENT OIL	OR Santa Fe File Operator

- Submit 5 copies to Azyropriste District Office DISTRICTI P.O.Box 1980, Hobbs, NM 88241-1980

DISTRICTI

State of New Mexico eray, Minerals and Natural Resources Der

OIL CONSERVATION DIVISION

Form C-117 A Revised 4-1-91

P.O. Drawer DD, Artesia, NM 88211-0719 1000 Rio Brazos Rd, Azisc, NM 87410

P.O. Box 2088 Santa Fe. New Mexico 87504-2088

PERMIT NO.

TANK CLEANING, SEDIMENT OIL REMOVAL, TRANSPORTATION OF MISCELLANEOUS HYDROCARBONS AND DISPOSAL PERMIT 2000CO Address West Co Operator of Owner 36 State U.L. - Sec. - Twp. - Rge OPERATION TO BE PERFORMED: X Tank Cleaning Sediment Oil Removal Transponation of Miscellaneous Hydrocarbons Brent Washington Operator or Owner Representative authorizing work Date Work to be Performed 12-3-02 TANK CLEANING DATA Tank Number_ Tank Type 5 X 30 Heater Volume Below Load Line SEDIMENT OIL OR MISCELLANEOUS HYDROCARBON DATA Pit Callar X Other Sediment Oil from: MISCELLANEOUS OIL Pipeline Station Crude Terminal Refinery Tank Bodoms From: Other Catchings From: Gasoline Plant Gathering Lines Galt Water Disposal System X Other Pipeline Break Oil or Spill VOLUME AND DESTINATION: Estimated Volume Bbls. Bbls. Field test volume of good oil (Not required print to Division approval) Destination (Name and Location of treating plant or other facility)_ DESTRUCTION OF SEDIMENT OIL BY: Other Burning Pit Disposal Use on Roads or firewalls (Expiain)_ Location of Destruction_ Justification of Destruction <u>**TERTIFICATION:**</u> (APPLICATION MAY BE MADE BY EITHER OF THE FOLLOWING) I hereby carrify that the infomation above is true and complete to the best of my knowledge and belief. Washington

IL CONSERVATION DIVISION

MARIE PETERSON GEOLOGICAL / PETROLEUM

CULJOR

DISTRIBUTION BY CO A Samia Fe 1 File

1 Operator

DEC 03 2002

COPY OF THIS FORMMUST BE ON LOCATION DURING TANK CLEANING, REMOVAL OF SEDIMENT OIL OR ISCELLANEOUS HYDROCARBONS, AND MUST BE PRESENTED WITH TANK BOTTOMS, SEDIMENT OIL R MISCELLANEOUS HYDROCARBONS AT THE TREATING PLANT TO WHICH IT IS DELIVERED.

1 Transporter (2)

DISTRICT 1 P.O.Box 1980, Hobbs, NM 88241-1980 State of New Mexico
Energy, Minerals and Natural Resources Department

Form C-117 A Revised 4-1-91

P.O. Drawer DD, Ariesia, NM 88211-0719

DISTRICT III 1000 Rio Brazos Rd, Aziec, NM 87410

OIL CONSERVATION DIVISION

P.O. Box 2088

Santa Fc, New Mexico 87504-2088

PERMIT NO. 4-25342

) Operator | Transporter (2)

Operator or Owner	Oxy	Address 1017 W. Stanolind Rd, Hobbs NM
Lease or Facility Nan	Federal "AB" Btry	Location Sec. 11 - T185 - R33 E
	O BE PERFORMED:	U.L Scc Twp Rgc.
CLERCATION	Tank Gezning Sediment Oil Removal	Transportation of Miscellaneous Hydrocarbons
	Operator or Owner Representative authorizing work	Kevin Ross
	Date Work to be Performed 1/- 7-02	
	TANK CLEANING DATA Tank Number 142.	583 Volume500
	Tank Type Welder SEDIMENT OIL OR MISCELLANEOUS HYD	d Cone Bottom Volume Below Load Line 33 DROCARRON DATA
•	Sediment Oil from: Pit Cellar	Ciher -
	MISCELLANEOUS OIL Tank Bottoms From: Pipeline Station C	Crude Terminal Refinery 🗷 Other
	Catchings From: Gasoline Plant Gathering Li	ines 🔲 Salt Water Disposal System 🕱 Other
	Pipeline Break Oil or Spill	
	*Other (Explain) Routine Tank	Cleaning
7/0/ ID / D	DESTINATION: Estimated Volume	75
VICTORE AND	DESTINATION: Estimated Volume Destination (Name and Location of treating plant or other	(Not required prior to Division approval)
	3	
DESTRUCTION	N OF SEDIMENT OIL BY: Be (Explain)	turning Pit Disposal Use on Roads or firewalls Other
	Location of Destruction	
	Justification of Destruction	
	ON: (APPLICATION MAY BE MADE BY EITHER OF criffy that the information above is true and complete to the b	
I hereby ca		
I hereby ca	Owner Oxy	Transponer Pool
l hereby ca	Owner Dxy By Kevin Ross	Transponer Pool Address 3221 W. Co. Rd., Hobbs N.M.
I hereby ca	Owner Dxy By Kevin Ross Tiuc Co. Representative	Address 3221 W. Co Rd, Hobbs NM Signature Randy Davis
	Owner Dxy By Kevin Ross Tiuc Co. Representative Date 11-6-02	
UL CONSERV	ATION DIVISION	Address 3221 W. Co Rd, Hobbs NM Signature Randy Davis Title Supervisor Date 11-6-02 MARIE PETERSON NOV 06 2002
	ATION DIVISION	Address 3221 W. Co Rd. Hobbs NM Signature Randy Davis Title Supervisor Date 11-6-02

Submit 5 copies to Appropriate District Office

DISTRICTI

P.O.Box 1980, Hobbs, NM 88241-1980

DISTRICT III

State of New Mexico
Pergy, Minerals and Natural Resources Department

Form C-117 A Revised 4-1-91

DISTRICT II
P.O. Drawer DD, Anesia, NM 85211-0719
OIL CONSERVATION DIVISION

P.O. Box 2088

1000 Pio Brazos Rd, Azise, NM 87410 Santa Fe, New Mexico 87504-2088

R MISCELLANEOUS HYDROCARBONS AT THE TREATING PLANT TO WHICH IT IS DELIVERED.

PERMIT NO. 4-25399

1 Operator

TANK CLEANING, SEDIMENT OIL REMOVAL, TRANSPORTATION OF MISCELLANEOUS HYDROCARBONS AND DISPOSAL PERMIT Address 1017 W. Stainolind Rd. Hobbs NM Operator of Owner Lease or Facility Name U.L. - See - Two. - Ree OPERATION TO BE PERFORMED: Tank Cleaning Sediment Oil Removal Transportation of Miscellaneous Hydrocarbons Operator or Owner Representative authorizing work_ Date Work to be Performed 11-21- D2 TANK CLEANING DATA Tank Number Heater Volume Tank Type 4x 20' Volume Below Load Line SEDIMENT OF OR MISCELLANEOUS HYDROCARBON DATA Cellar X Other Sediment Cil from: Pit MISCELLANEOUS OF Pipeline Station Crude Terminal Refinery Other Catchings From: Gasoline Flant Gathering Lines Salt Water Disposal System Other Pizeline Break Oil or Spill cleanin *Other (Explain)_ VOLUME AND DESTINATION: 100 Estimated Volume ____ Bbls. Field test volume of good oil. Bbls. (Not required prior to Division approval) SWD Sundance Destination (Name and Location of treating plant or other facility)_ DESTRUCTION OF SEDIMENT OIL BY: Burning Other Pit Disposal Use on Roads or firewalls (Explain)_ Location of Destruction Justification of Destruction_ <u>TERTIFICATION:</u> (APPLICATION MAY BE MADE BY EITHER OF THE FOLLOWING) I hereby certify that the information above is true and complete to the best of my knowledge and belief. West Co Rd Hobbs NM Kepresentative 11-20-0. IIL CONSERVATION DIVISION MARIE PETERSON Title GEOLOGICAL / PETROLEUM Date / | Samia Fe COPY OF THIS FORM MUST BE ON LOCATION DURING TANK CLEANING, REMOVAL OF SEDIMENT OIL OR ISCELLANEOUS HYDROCARBONS, AND MUST BE PRESENTED WITH TANK BOTTOMS, SEDIMENT OIL Affile

+ Submit 5 copies to Appropriate District Office **DISTRICT I** P.O.Box 1980, Hobbs, NM 88241-1980

State of New Mexico ergy, Minerals and Natural Resources Depar

Form C-117 A Revised 4-1-91

OIL CONSERVATION DIVISION

P.O. Drawer DD, Artesia, NM 88211-0719 DISTRICT III

DISTRICT II

2040 Pacheco St. Santa Fe, NM 87505 PERMIT NO.

Operator Transporter (2)

1000 Rio Brazos Rd, Aztec, NM 87410 TANK CLEANING, SEDIMENT OIL REMOVAL, TRANSPORTATION OF MISCELLANEOUS HYDROCARBONS AND DISPOSAL PERMIT Address PO Bne 10549 Midland Tx 79702 Lease or Facility Name OPERATION TO BE PERFORMED: Tank Cleaning Sediment Oil Removal Transportation of Miscellaneous Hydrocarbons Date Work to be Performed TANK CLEANING DATA Tank Number 360 RS1 Volume Tank Type Volume Below Load Line SEDIMENT OIL OR MISCELLANEOUS HYDROCARBON D. Sediment Oil from: Pit Cellar Other MISCELLANEOUS OIL Tank Bottoms From: Pipeline Station Crude Terminal Refinery Other* Catchings From: Gasoline Plant Gathering Lines Salt Water Disposal System Other* Pipeline Break Oil or Spill *Other (Explain)_ 30 **VOLUME AND DESTINATION:** Estimated Volume Bbls. Field test volume of good oil Bbls. (Not required prior to Division approval) Destination (Name and Location of treating plant or other facility)_ **DESTRUCTION OF SEDIMENT OIL BY:** Burning Pit Disposal Use on Roads or firewalls Other (Explain) Location of Destruction Justification of Destruction <u>CERTIFICATION</u>: (APPLICATION MAY BE MADE BY EITHER OF THE FOLLOWING) I hereby certify that the infomation above is true and complete to the best of my knowledge and belief. By. Title Date_ MARIE PETERSON OIL CONSERVATION DIVISION Title GEOLOGICAL / PETROLEUM NOV 14 2002 Approved By Date DISTRIBUTION BY OCD Santa Fe A COPY OF THIS FORM MUST BE ON LOCATION DURING TANK CLEANING, REMOVAL OF SEDIMENT OIL OR

MISCELLANEOUS HYDROCARBONS, AND MUST BE PRESENTED WITH TANK BOTTOMS, SEDIMENT OIL OR MISCELLANEOUS HYDROCARBONS AT THE TREATING PLANT TO WHICH IT IS DELIVERED.

P.O. Drawer DD, Artesia, NM 88211-0719

DISTRICT II

State of New Mexico Energy, Minerals and Natural Resources Department

Form C-117 A Revised 4-1-91

OIL CONSERVATION DIVISION

2040 Pacheco St.

Operator Transporter (2)

DISTRICT III	2040 Pacheco		•	1/
1000 Rio Brazos Rd, Aztec, NM 87410	Santa Fe,	NM 87505	PERMIT N	10. <i>[/-253]</i> 4
TANK CLEANING, SEDIMENT OIL REM	OVAL, TRANSPORTATION OF	MISCELLANEOUS HY	DROCARBONS AND	DISPOSAL PERMIT
Operator or Owner Capataz	Operatine	Address PO Bo	x 10549 M	ridland Tx 79702
Lease or Facility Name Mar bord	¥ 1'	Location_		205 R 38 E Sec Twp Rge.
OPERATION TO BE PERFORMED:				, and a second
🐧 Tank Cleaning 🗌	1	Transportation of Miscellane	·	
Operator or Owner Representativ	صاطهان	n lurner	<u> </u>	
Date Work to be Performed	11-13-02		~~~	<i></i>
TANK CLEANING DATA	Tank Number C	DoiTS Volum	ne 500	Bb
SEDIMENT OIL OR MIS	Tank TypeCELLANEOUS HYDROCAR		ne Below Load Line	
Sediment Oil from:	Pit Cellar Other			
MISCELLANEOUS OIL Tank Bottoms From:	Pipeline Station	inal Refinery	Other*	
Catchings From: Gasoline	Plant Gathering Lines	Salt Water Disposal Syste	m Other*	
Pipeline Break Oil or Spill]			
*Other (Explain)				
VOLUME AND DESTINATION: Destination (Name and Location)	Estimated Volume	Bbls. Field to Sundance	est volume of good oil Not required prior to D OCTUTORS	livision approval)
DESTRUCTION OF SEDIMENT OIL B (Explain)	Burning	Pit Disposal	Use on Roads or f	irewalls Other
Location of Destruction		· · · · · · · · · · · · · · · · · · ·		
Justification of Destruction				
<u>CERTIFICATION</u> : (APPLICATION MAY E I hereby certify that the infomation above i				4 2
Owner		Transporter	laclaskey (Villield Sus
Ву		Address Po	Bay 580	Hobbs NM88241
Tide		Signature	line 13	reust
Date		Title	alcs	Date 11-13-03
OIL CONSERVATION DIVISION		MARIE PETERSON	M	DV 1 4 2002
Approved By Marie Feller	Title GEO	_OGICAL / PETROLI	EUM Date	~
		TECHNICIAN		DISTRIBUTION BY OCD
A COPY OF THIS FORM MUST BE ON LOCATION MISCELLANEOUS HYDROCARBONS, AND MUS OR MISCELLANEOUS HYDROCARBONS AT THI	T BE PRESENTED WITH TANK	BOTTOMS, SEDIMENT O	OIL OR IL	Santa Fo

Submit S copies to Appropriate District Office DISTRICTI P.O.Box 1980, Hobbs, NM 88241-1980

State of New Mexico ergy, Minerals and Natural Resources Department

OIL CONSERVATION DIVISION

Form C-117 A Revised 4-1-91

DISTRICT II P.O. Drawer DD, Artesia, NM 88211-0719

1000 Rio Brazos Rd, Azzec, NM 87410

DISTRICTIII

P.O. Box 2088 Santa Fe, New Mexico 87504-2088

1 Operator | Transporter (2)

Defended of Description Color (Explain) Col			MISCELLANEOUS HYDROCARBONS AND DISPOSAL PERMIT
DEFRATION TO SE PERFORMED: Turk Gleating Sediment Oil Removal Transportation of Mistellamous Hydroarthoras Operator of Owner Regressmentative authorizing work Redney President	•		
Operace on Owner Representative authentising work. Operace on Owner Representative authentising work. Date Work to be Performent. Date Date Date Date Date Date Date Date	sase or Facility Nam	ic_ MANMEN 12 STELL BTRY	
Date Works to be Performed TANK CLEANING DATA Tank Number	PERATION TO		insportation of Miscellaneous Hydrocarbons
TANK CLEANING DATA Tank Number		Operator or Owner Representative authorizing work <u>Rodney</u>	McWilliams
Tank Type Moded Flat Bottom Volume Below Lead Line 33 SEDIMENT OF OR MISCELLANEOUS MYDROGARRON DATA Sediment Cil from: PR: Cellar Other MISCELLANEOUS OIL Tank Bedome From: Septime Station Crude Terminal Refinery Other Catchings From: Sealine Flat Gathering Lines Salt Water Disposal System Other Fipeline Break Oil or Spill Cherry Tank Cleaners Other Capitain Routing Flat Tank Cleaners Other Gapiain Routing Tank Cleaners Other Gapiain Routing Flat or other facility Sendance Study Eventse My ESTRUCTION OF SEDIMENT OIL RY: Buming Pit Disposal Use on Reeds or firewalls Cother (Expiain) Location of Destruction Justification of Destruction By Radney MeWilliams Title Company Rep Signamy Rep Signamy Market Petroleum Date 1-11-02 LCONSERVATION DIVISION MARIE PETERSON NOV 12 2002 TITLE GEOLOGICAL / PETROLEUM TITLE GEOLOGICAL / PETROLEUM TECHNICIAN EXPENDENT RECORDS		Date Work to be Performed 11-11-02	
SEPTIMENT OF LOR MISCELLANEOUS HYDROGARRON DATA Sediment CH from: PR: Cellar Other MISCELLANEOUS OF PRINCIPLE Station Crude Terminal Refinery Other Catchings From: Gaseline Flant Gathering Lines Sah Water Disposal System Other Fipeline Break Off or Spill Gathering Lines Bah Water Disposal System Other Fipeline Break Off or Spill Descination of Catching Lines Bah Bah. Field test volume of good off Descination (Name and Location of Catching Plant or other facility) Sundance Stup Europe UM Descination (Name and Location of Catching Plant or other facility) Sundance Stup Europe UM DESTRUCTION OF SEDIMENT OIL RY: Burning Pit Disposal Use on Roads or firewalls Other (Expiain) Location of Destruction Justification of Destruction ERTIFICATION: (APPLICATION MAY BE MADE BY ETTIER OF THE FOLLOWING) I hereby certify that the information above is true and complete to the best of my knowledge and belief. Owner Chevren By Rodney Mewilliams Address 322 west Co Rd., Hobbst Title Company Rep Signature Total Supervisor Date 11-11-0: MARIE PETERSON NOV 12 2002 proved By Main Figure Total Colline Date Tale-GEOLOGICAL / PETROLEUM		TANK CLEANING DATA Tank Number 2	Volume 500
MISCELLANFOLS OIL Tank Bottoms From: Pipeline Station Crude Terminal Refinery Other Catchings From: Gasetime Flant Gathering Lines Sah Water Disposal System Other Pipeline Break Oil or Spill *Cher (Explain)			
Tank Bosoms From:		Sediment Oil from: Pit Cellar 😿 Other	
Pipeline Braak Oil or Spill *Cher (Explain) **Routine Tank Cleaning *OLIME AND DESTINATION: Estimated Volume **80			al Refinery 🛭 Other
**Cther (Explain) Routine Tank Cleaning **Collime And Destination: Estimated Volume 80 Bbis. Field test volume of good oil		Catchings From: Gasoline Flant Gathering Lines	Salt Water Disposal System 🔃 Other
Destination (Name and Location of treating plant or other facility) Destination (Name and Location of treating plant or other facility) Destination (Name and Location of treating plant or other facility) Destination (Name and Location of treating plant or other facility) Destination (Name and Location of treating plant or other facility) Destination (Name and Location of treating plant or other facility) Destination (Name and Location of treating plant or other facility) Destination (Name and Location of treating plant or other facility) Destination (Name and Location of treating plant or other facility) Destination (Name and Location of treating plant or other facility) Destination (Name and Location of treating plant or other facility) Destination (Name and Location of treating plant or other facility) Destination (Name and Location of treating plant or other facility) Destination (Name and Location of treating plant or other facility) Destination (Name and Location of treating plant or other facility) Destination (Name and Location of treating plant or other facility) Destination (Name and Location of treating plant or other facility) Destination (Name and Location of treating plant or other facility) Destination (Name and Location of treating plant or other facility) Destination (Name and Location of treating plant or other facility) Destination (Name and Location of treating plant or other facility) Destination (Name and Location of treating plant or other facility) Destination (Name and Location of treating plant or other facility) Destination (Name and Location of treating plant or other facility) Destination (Name and Location of treating plant or other facility) Destination (Name and Location of treating plant or other facility) Destination (Name and Location of treating plant or other facility) Destination (Name and Location of treating plant or other facility) Destination (Name and Location of treating plant or other facility) Destination (Name and Location of treating pl		Pipeline Break Oil or Spill	
Description (Name and Location of treating plant or other facility) Description (Name and Location of treating plant or other facility) Description (Name and Location of treating plant or other facility) Description (Name and Location of treating plant or other facility) Description (Name and Location of treating plant or other facility) Description (Name and Location of treating plant or other facility) Description (Name and Location of treating plant or other facility) Description (Name and Location of treating plant or other facility) Description (Name and Location of treating plant or other facility) Description (Name and Location of treating plant or other facility) Description (Name and Location of treating plant or other facility) Description (Name and Location of treating plant or other facility) Description (Name and Location of treating plant or other facility) Description (Name and Location of treating plant or other facility) Description (Name and Location of treating plant or other facility) Description (Name and Location of treating) Description (Name and		*Other (Explain) Routine Tank Cle	ening
Destination (Name and Location of treating plant or other facility). Destination (Name and Location of treating plant or other facility). Destination (Name and Location of treating plant or other facility). Destination (Name and Location of treating plant or other facility). Destination (Name and Location of treating plant or other facility). Destination (Name and Location of treating plant or other facility). Destination (Name and Location of treating plant or other facility). Destination (Name and Location of treating plant or other facility). Destination (Name and Location of treating plant or other facility). Destination (Name and Location of treating plant or other facility). Destination (Name and Location of treating plant or other facility). Destination (Name and Location of treating plant or other facility). Destination (Name and Location of treating plant or other facility). Destination (Name and Location of treating plant or other facility). Destination (Name and Location of treating plant or other facility). Destination (Name and Location of treating plant or other facility). Destination (Name and Location of the facility). Destination (Name and Location of treating plant or other facility). Destination (Name and Location of the facility). Destin		2.3	
DESTRUCTION OF SEDIMENT OIL RY: Burning	•		(Not required print to Division spendral)
(Explain) Location of Destruction Justification of Destruction ERTIFICATION: (APPLICATION MAY BE MADE BY EITHER OF THE FOLLOWING) Thereby certify that the information above is true and complete to the best of my knowledge and belief. Owner Chevron Transponer Too By Rodney McWilliams Address 3221 west, Co Rd, Hobbs Title Company Rep Signature Contained Trimbully Date 1/-1/-02 Title Field Supervisor Date 1/-1/-03 MARIE PETERSON NOV 12 2002 Petroved By Many Library Title GEOLOGICAL / PETROLEUM Date DESTRIBUTION BY OCD		Destination (Name and Location of treating plant or other facility)	Sundance SWP, Eunice NM
(Expisin) Location of Destruction Justification of Destruction Justification of Destruction ERTIFICATION: (APPLICATION MAY BE MADE BY EITHER OF THE FOLLOWING) Thereby certify that the information above is true and complete to the best of my knowledge and belief. Owner Chevron Transponer Too By Rodney McWilliams Address 3221 west, Co Rd, Hobbs Title Company Rep Signature Consumpt Trimbully Date 1/-1/-02 Title Field Supervisor Date 1/-1/-03 MARIE PETERSON NOV 12 2002 Peroved By Many Library Title GEOLOGICAL / PETROLEUM Date DESTRIBUTION BY OCD		:	
Justification of Destruction ERTIFICATION: (APPLICATION MAY BE MADE BY EITHER OF THE FOLLOWING) Thereby certify that the information above is true and complete to the best of my knowledge and belief. Owner Cheuren Transponer Too By Rodney MeWilliams Address 3221 West Co Rd, Hobbs Title Company Rep Signature Smalling Simunols Title Field Supervisor Date 11-11-03 MARIE PETERSON NOV 12 2002 Peroved By Mail Peterson Title GEOLOGICAL / PETROLEUM Date Distribution BY 000			Pit Disposal Use on Roads or firewalls Other
ERTIFICATION: (APPLICATION MAY BE MADE BY EITHER OF THE FOLLOWING) 1 harreby certify that the information above is true and complete to the best of my knowledge and belief. Owner Chevron By Rodney McWilliams Address 3221 west Co Rd, Hobbs Title Company Rep Date 1/- 1/- 02 Title Field Supervisor Date 1/- 1/- 03 MARIE PETERSON NOV 12 2002 proved By May Library Title GEOLOGICAL / PETROLEUM Date TITLE FIELD SUPERVISOR DATE DATE DESTRUMENTION BY CED		Location of Destruction	
Transporter Too By Rodney McWilliams Address 3221 west. Co Rd, Hobbs Title Company Rep Date 11-11-02 Title Field Supervisor Date 11-11-03 MARIE PETERSON MARIE PETERSON Title GEOLOGICAL / PETROLEUM Title GEOLOGICAL / PETROLEUM Date 11-11-03		Justification of Destruction	
Transporter Too By Rodney McWilliams Address 3221 west. Co Rd, Hobbs Title Company Rep Date 11-11-02 IL CONSERVATION DIVISION Sproved By Main Sullarge Title GEOLOGICAL / PETROLEUM Title GEOLOGICAL / PETROLEUM TECHNICIAN Date TOO MARIE PETERSON TITLE FIELD SUPER V 1.500 Date TITLE FOR SUPER V 1.500 Date TITLE FOR SUPER V 1.500 Date TITLE FOR SUPER V 1.500 Date TOO DESTRIBUTION BY 000	ERTIFICATIO	ON: (APPLICATION MAY BE MADE BY EITHER OF THE FOLL	OWING)
By Rodney McWilliams Title Company Rep Date 11-11-02 Title Field Supervisor Date 11-11-03 MARIE PETERSON Title GEOLOGICAL / PETROLEUM TECHNICIAN Date DISTRIBUTION BY OCD			
Title Company Rep Date 11-11-02 Title Field Supervisor Date 11-11-03 MARIE PETERSON Title GEOLOGICAL / PETROLEUM TECHNICIAN Date DISTRIBUTION BY COD		Owner Cheuron	Transponer
Date 11-11-02 Title Field Supervisor Date 11-11-03 MARIE PETERSON Title GEOLOGICAL / PETROLEUM TECHNICIAN Date Distribution BY OCD	,	By Rodney McWilliams	Address 3221 West Co Rd, Hobbs.
MARIE PETERSON Froved By Marie PETERSON Title GEOLOGICAL / PETROLEUM TECHNICIAN Date Distribution BY OCO Distribution BY OCO	•	Title Company Rep	Signature Trimonol
Title GEOLOGICAL / PETROLLOW Title GEOLOGICAL / PETROLLOW Date DISTRIBLTION BY CO		Date //- //- 0 2	Tide Field Supervisor Date 11-11-02
TitleGEOLOGIONE Date DISTRIBUTION BY OCD	IL CONSERVA	MAR MAR	RIE PETERSON NOV 12 2002
	proved By	Jum July Till-GEULUGI	TCUNICIAN Date
		· · ·	

R MISCELLANEOUS HYDROCARBONS AT THE TREATING PLANT TO WHICH IT IS DELIVERED.

- Submit 5 copies to Appropriate District Offices DISTRICTI P.O.Box 1980, Hobbs, NM 88241-1980

State of New Mexico ergy. Minerals and Natural Resources Department

Form C-117 A Revised 4-1-91

DISTRICT II P.O. Drawer DD, Artesia, NM 88211-0719

OIL CONSERVATION DIVISION P.O. Box 2088 Santa Fe, New Mexico 87504-2088

DISTRICTION 1000 Rio Brazos Rd, Azisc, NM 87410

TANK CLEANING, SEDIMENT OIL REMOVAL, TRANSPORTATION OF MISCELLANEOUS HYDROCARBONS AND DISPOSAL PERMIT Cheuron Eunice. CONUMENT 36 STATE OPERATION TO BE PERFORMED: Transportation of Miscellaneous Hydrocarbons Kodney Operator or Owner Representative authorizing work____ Date Work to be Performed____ 500 TANK CLEANING DATA Tank Number_ Volume Tank Type Welded Flat Bottom Volume Below Load Line 33 SEDIMENT OIL OR MISCELLANEOUS HYDROCARBON DATA ☐ Pit ☐ Cellar 🔀 Other Sediment Cil from: Catchings From: Gasoline Flant Gathering Lines Galt Water Disposal System Other Pipeline Break Oil or Spill Tank Cleaning タロ VOLUME AND DESTINATION: Estimated Volume_ Bbls. Bbis. Field test volume of good oil (Not required prior to Division approval) SWI Destination (Name and Location of treating plant or other facility)_ LUNICE DESTRUCTION OF SEDIMENT OIL BY: Burning Other Pit Disposal Use on Roads or firewalls (Explain) Location of Destruction Justification of Destruction_ <u>TERTIFICATION: (APPLICATION MAY BE MADE BY EITHER OF THE FOLLOWING)</u> I hereby certify that the infomation above is true and complete to the best of my knowledge and belief. Me Williams Hobbs NM Date_

UL CONSERVATION DIVISION

MARIE PETERSON Title GEOLOGICAL / PETROLEUM

Date

COPY OF THIS FORM MUST BE ON LOCATION DURING TANK CLEANING, REMOVAL OF SEDIMENT OIL OR ISCELLANEOUS HYDROCARBONS, AND MUST BE PRESENTED WITH TANK BOTTOMS, SEDIMENT OIL R MISCELLANEOUS HYDROCARBONS AT THE TREATING PLANT TO WHICH IT IS DELIVERED.

DISTRIBUTION BY OCT - I Same Fe 1 File . Onerate: 1 Transporter (2)

NOV 12 200

Submit 5 copies to Appropriate District Office **DISTRICT I**

P.O.Box 1980, Hobbs, NM 88241-1980

P.O. Drawer DD, Artesia, NM 88211-0719

DISTRICT III 1000 Rio Brazos Rd, Aztec, NM 87410

State of New Mexico Energy, Minerals and Natural Resources Departmen

Form C-117 A Revised 4-1-91

Transporter (2)

OIL CONSERVATION DIVISION

P.O. Box 2088 Santa Fe, New Mexico 87504-2088

Address 22 W TAY for Hobbs Nm 8624 Location 33 9 37 U.L Sec Twp Rge. Transportation of Miscellaneous Hydrocarbons Volume 500 Volume Below Load Line ARBON DATA er minal Refinery Other* Salt Water Disposal System Other* Ohnce Swo Not required prior to Division approval)
Transportation of Miscellaneous Hydrocarbons 19 MAXWe// Volume
Volume SOO SS Volume Below Load Line ARBON DATA er rminal Refinery Other* Salt Water Disposal System Other* Ohnce SLO Bbls. Field test volume of good oil Bbls. (Not required prior to Division approval)
Volume SOO S5 Volume Below Load Line
Volume 500 S5 Volume Below Load Line
Volume Below Load Line
er rminal Refinery Other* Salt Water Disposal System Other* Obne Sud Bbls. Field test volume of good oil Bbls. (Not required prior to Division approval)
To the solution of good oil Bbls. Salt Water Disposal System Other*
Salt Water Disposal System Other* Ohnce Sud Bbls. Field test volume of good oilBbls. (Not required prior to Division approval)
Dhace SWD Bbls. Field test volume of good oilBbls. (Not required prior to Division approval)
Bbls. Field test volume of good oilBbls. (Not required prior to Division approval)
Bbls. Field test volume of good oilBbls. (Not required prior to Division approval)
(Not required prior to Division approval)
Pit Disposal Use on Roads or firewalls Other
E SWD
FOLLOWING) ny knowledge and belief.
Transporter MAC/ASKEY OIL FIELD SERVICE Address P.O BOX 580 H6655 NM Signature Fold Layter
Address 10 130 X 580 16665 NM
Title Sals Any Date 10-31-02
MARIF PETERSON
MARIE PETERSON OLOGICAL / PETROLEUM TECHNICIAN Date OCT 3 1 2002

OR MISCELLANEOUS HYDROCARBONS AT THE TREATING PLANT TO WHICH IT IS DELIVERED.

Submit 5 copies to Appropriate District Office

<u>DISTRICT I</u>

P.O.Box 1980, Hobbs, NM 88241-1980

State of New Mexico
Ettergy, Minerals and Natural Resources Department

Form C-117 A Revised 4-1-91

Transporter (2)

DISTRICT II
P.O. Drawer DD, Anesia, NM 88211-0719
DISTRICT III

OIL CONSERVATION DIVISION
P.O. Box 2088
Santa Fe, New Mexico 87504-2088

PERMIT NO. #-25329

1000 Rio Brazos Rd, Aztec, NM 87410


TANK CLEA	ANING, SEDIMENT OIL REMOVAL, TRANSF	PORTATION OF MISC	ELLAN	EOUS HYDRO	CARBONS AI	ND DISPOSAL P	ERMIT
Operator or Owner	Pure	A	ddress	P.O BO.	x 609	Louingto	~
Lease or Facility Nam	Pure ne west Louington unit	Water InTed	stit.	Location	T T T	5 17 3	16
	O BE PERFORMED: Tank Cleaning Sediment Oil Re			f Misœllaneous F	U.L.	- Sec Twp Rge.	
	Operator or Owner Representative authorizing work	Te Juy SI	mpso	m			
	Date Work to be Performed 10-3/-	02-11-1	-0	2			
	TANK CLEANING DATA Tank Number_			Volume	5000		
	Tank Type	teel SHYDROCARBON	_ DATA	Volume Be	low Load Line_		
	Sediment Oil from: Pit Ce	llar Other					
	MISCELLANEOUS OIL Tank Bottoms From: Pipeline Station	Crude Terminal	☐ Re	finery 🗌	Other*		
	Catchings From: Gasoline Plant Gath	ering Lines Salt	Water Di	isposal System	Othe	τ*	
	Pipeline Break Oil or Spill						
	*Other (Explain)	***************************************					
VOLOME AND	DESTINATION: Estimated Volume Destination (Name and Location of treating plant	or other facility) 5			(Not required prior to	oil o Division approval)	_Bbls.
DESTRUCTIO	N OF SEDIMENT OIL BY: (Explain)	Burning	Pit D	isposal [Use on Roads o	r firewalls	Other
	Location of Destruction	SUNDANCE	54	כאת			
	Justification of Destruction	<u> </u>					
	ON: (APPLICATION MAY BE MADE BY EITherify that the infomation above is true and complete			l belief.			4
	Owner		Trans	sporter	0/pske	201/fiel	d
	By		Addre	ess P.O J.	POX 58	O Hobbs	NM
	Title		Signa	iture 7501	THO	ylon	
	Date		Title_	State	Fig.	Date	-71-02
7	Maria Leters on	MAF Title GEOLOG	RIE PE ICAL /	TERSON PETROLEU	M 5	OCT 31	2002
Approved By	July Travelle	Time aroroa	TECHN	IICIAN	Date	DISTRIBUTION E	BY OCD
MISCELLANEOUS	ORM MUST BE ON LOCATION DURING TANK HYDROCARBONS, AND MUST BE PRESENTE DUS HYDROCARBONS AT THE TREATING PL	ED WITH TANK BOTTO	MS, SEI	DIMENT OIL)R	Santa Fe File Operator	

P.O.Box 1980, Hobbs, NM 88241-1980

DISTRICT II

P.O. Drawer DD, Artesia, NM 88211-0719

DISTRICT III 1000 Rio Brazos Rd, Aztec, NM 87410



Form C-117 A Revised 4-1-91

Transporter (2)

OIL CONSERVATION DIVISION

P.O. Box 2088 Santa Fe, New Mexico 87504-2088

PERMIT NO. 4-25303

TANK CLE	ANING, SEDIMENT OIL REMOVAL, TRANSPORTAT	ION OF MISCELLA	NEOUS HYDROC	CARBONS AN	ND DISPOSAL PERMIT
Operator or Owner_	PurE	Address	P.OBOX	609	Louington 8826
	me E.O. Carson #18		Location	33	<u> 21 37</u>
	O BE PERFORMED:			U.L.	- Sec Twp Rge.
OI ERATION I	Tank Cleaning Sediment Oil Removal	Transportation	of Miscellaneous H	ydrocarbons	
	Operator or Owner Representative authorizing work	[Arance			
	Date Work to be Performed 10-22-02	7			
	TANK CLEANING DATA Tank Number		Volume	210	
	Tank Type\$ /e & SEDIMENT OIL OR MISCELLANEOUS HYDR		Volume Belo		
	Sediment Oil from: Pit Cellar	Other			
	MISCELLANEOUS OIL Tank Bottoms From: Pipeline Station Cr	ude Terminal	Refinery 🔲	Other*	
	Catchings From: Gasoline Plant Gathering Line	es Salt Water	Disposal System	Othe	т*
	Pipeline Break Oil or Spill				
	*Other(Explain) Sun Dance	E SWD			
VOLUME AN	DESTINATION: Estimated Volume 5 Destination (Name and Location of treating plant or other states)	. (Field test vo	lume of good o Not required prior to	ilBbls. Division approval)
DESTRUCTIO	ON OF SEDIMENT OIL BY: Bu (Explain)	ıming 🗍 Pit	Disposal U	Jse on Roads or	r firewalls Other
	Location of Destruction				
	Justification of Destruction			· · · · · · · · · · · · · · · · · · ·	
	ION: (APPLICATION MAY BE MADE BY EITHER OF certify that the infomation above is true and complete to the b				
	Owner	Tra	ansporter MAC	Insky.	oilfield Service
	Ву		dress POL	30x 58	0
	Title	Sig	mature Nol	Lusto	~
	Date	Tit	le Suls St	eg .	Date 10-2202
OIL CONSER	VATION DIVISION	MANDIE D	ETERSON		
Approved By	Marie Letterson Title	GEOLOGICAL	/ PETROLEUM NICIAN	1 Date	10/22/02 DISTRIBUTION BY OCD
	FORM MUST BE ON LOCATION DURING TANK CLEAN	NING, REMOVAL OF	SEDIMENT OIL O	R	Santa Fc
	S HYDROCARBONS, AND MUST BE PRESENTED WITH OUS HYDROCARBONS AT THE TREATING PLANT TO				File Operator
					1 - 1 - 1 - 1 - 1

Submit 5 copies to Appropriate District Office

DISTRICT I

P.O.Box 1980, Hobbs, NM 88241-1980

DISTRICT II

P.O. Drawer DD, Artesia, NM 88211-0719

1000 Rio Brazos Rd, Aztec, NM 87410

DISTRICT III

State of New Mexico
hergy, Minerals and Natural Resources Department

Form C-117 A Revised 4-1-91

Transporter (2)

OIL CONSERVATION DIVISION

P.O. Box 2088

Santa Fe, New Mexico 87504-2088

PERMIT NO. #_25300

TANK CLEA	ANING, SEDIMENT OIL REMOVAL, TRANSPORTATION OF	MISCELLANEOUS HYDROCARBONS AI	ND DISPOSAL PERMIT
Operator or Owner	RICE OFERATION	Address 1940, TAYLOR HOSES	D. A. 88240
Lease or Facility Nam	me B-D SwD (D)e11 H-35	Address 134W TAYLOR WORDS	5R378
	O BE PERFORMED:	U.L.	- Sec Twp Rge.
OLDIGITATION TO		ransportation of Miscellaneous Hydrocarbons	
	Operator or Owner Representative authorizing work C. P. Alla M.	MAXWEIL	
	Date Work to be Performed 10 - 22 - 02		
	TANK CLEANING DATA Tank Number N/A		21
	Tank Type <u>FARKINASS</u> SEDIMENT OIL OR MISCELLANEOUS HYDROCARI	Volume Below Load Line	33
	Sediment Oil from: Pit Cellar Other		
	MISCELLANEOUS OIL Tank Bottoms From: Pipeline Station Crude Termi	inal 🗌 Refinery 🔲 Other*	
	Catchings From: Gasoline Plant Gathering Lines	Salt Water Disposal System Othe	*
	Pipeline Break Oil or Spill		
	*Other (Explain)		
VOLUME AND	DESTINATION: Estimated Volume	Bbls. Field test volume of good o (Not required prior to	
	5 miles D. E. DF EUNICE, D. M.		
DESTRUCTIO	ON OF SEDIMENT OIL BY: Burning (Explain)	Pit Disposal Use on Roads or	firewalls Other
	Location of Destruction	tu .	
	Justification of Destruction		
	ION: (APPLICATION MAY BE MADE BY EITHER OF THE FOR certify that the infomation above is true and complete to the best of my		
	Owner	Transporter MACARIKEY'S DILL	1920 SERD. INC.
	Ву	Address Down X590 His Ag-	N.4. 88241
	Title	Signature Access S. K.	
	Date	Title E. S. A. Rep.	Date_10/14/02
OIL CONSERV	VATION DIVISION,	MADIE DETEROON	100-
Approved By 72	Jary Ellerson Title GEOL	MARIE PETERSON <u>OGICAL / PETROLFUM</u> Date TECHNICIAN	DISTRIBUTION BY OCD
MISCELLANEOUS	/ FORM MUST BE ON LOCATION DURING TANK CLEANING, RE HYDROCARBONS, AND MUST BE PRESENTED WITH TANK B DUS HYDROCARBONS AT THE TREATING PLANT TO WHICH I	MOVAL OF SEDIMENT OIL OR OTTOMS, SEDIMENT OIL	Santa Fc Filc Operator

P.O. Drawer DD, Artesia, NM 88211-0719

1000 Rio Brazos Rd, Aztec, NM 87410

DISTRICT II

DISTRICT III

Form C-117 A Revised 4-1-91

Transporter (2)

OIL CONSERVATION DIVISION

2040 Pacheco St.

Santa Fe, NM 87505 , PERMIT NO. 4-25288

TANK CLEANING	G, SEDIMENT OIL REMOVAL, TRANSPORTATION OF MISCELLANEOUS HYDROCARBONS AND DISPOSAL PERMIT
Operator or Owner	ure Resources Address PO Box 609 LouingTox NM
Lease or Facility Name	Nest Louington Unit Location Sect 1 Tits & R36 E
OPERATION TO BE	U.L Sec Twp Rge.
	Tank Cleaning Sediment Oil Removal Transportation of Miscellaneous Hydrocarbons
Оре	erator or Owner Representative authorizing work le lay Dimp. 500
Date	e Work to be Performed 10-17-02
TA	NK CLEANING DATA Tank Number South Toerriess Volume 500
SEI	Tank Type FIDCYGICS Volume Below Load Line DIMENT OIL OR MISCELLANEOUS HYDROCARBON DATA
Sedi	iment Oil from: Pit Cellar Other
	SCELLANEOUS OIL k Bottoms From: Pipeline Station Crude Terminal Refinery Cother*
Cato	chings From: Gasoline Plant Gathering Lines Salt Water Disposal System Other*
Pipe	eline Break Oil or Spill
*Oti	her (Explain)
VOLUME AND DE Desi	STINATION: Estimated Volume O Bbls. Field test volume of good oil Bbls. (Not required prior to Division approval) tination (Name and Location of treating plant or other facility) O O O C Service S
	F SEDIMENT OIL BY: Burning Pit Disposal Use on Roads or firewalls Other
Loc	ation of Destruction
Just	ification of Destruction
	(APPLICATION MAY BE MADE BY EITHER OF THE FOLLOWING) that the infomation above is true and complete to the best of my knowledge and belief.
Own	ner Transporter Maclaskey Wilfield Sus
Ву_	Address PO Box 580, He lobs UM 88241
Tide	
Date	Title SA 189 Date 10-17-02
OIL CONSERVAT	
Approved By	MARIE PETERSON MARIE PETERSON Date OCT 17 2002
1111	TECHNICIAN DISTRIBUTION BY OCD
MISCELLANEOUS HYD	MUST BE ON LOCATION DURING TANK CLEANING, REMOVAL OF SEDIMENT OIL OR PROCARBONS, AND MUST BE PRESENTED WITH TANK BOTTOMS, SEDIMENT OIL STILL FILE STATES PLANT TO WHICH IT IS DELIVERED.

+ Submit 5 copies to Appropriate District Office

DISTRICT P.O.Box 1980, Hobbs, NM 88241-1980

DISTRICT II

P.O. Drawer DD, Artesia, NM 88211-0719

DISTRICT III 1000 Rio Brazos Rd, Aziec, NM 87410

State of New Mexico Energy, Minerals and Natural Resources Department

Form C-117 A Revised 4-1-91

(Transporter (2)

OIL CONSERVATION DIVISION

P.O. Box 2088

Santa Fe, New Mexico 87504-2088

PERMIT NO 4-25255

TANK CLE	ANING, SEDIMENT OIL REMOVAL,	TRANSPORTATION OF MISS	CELLANEOUS HYDROCA	* /	AL PERMIT
Operator or Owner_	Conoco	,	Address Maliano	ar NM	
ease or Facility Nar	ne MCA Stati		Location_Sec		R32E
OPERATION T	O BE PERFORMED: Tank Cleaning Sedim	nent Oil Removal 🔲 Transp	onation of Miscellaneous Hyd	•	
	Operator or Owner Representative author		aylor		
	Date Work to be Performed / C - TANK CLEANING DATA Tank 1	7-02 Number <i>51 udge Ta</i>	Luk Volume_	500	
	Tank SEDIMENT OIL OR MISCELL	Type Welded Cone ANEOUS HYDROCARBON	Bottom Volume Below	Load Line33	
	Sediment Oil from: Pit	Celliar 🛛 Other			,
	MISCELLANEOUS OIL Tank Bottoms From: Pipelin	ne Station	Refinery 🛭 O)ther*	
	Catchings From: Gasoline Plant	Gathering Lines Salt	Water Disposal System	Other*	
	Pipeline Break Oil or Spill	· · · · · · · · · · · · · · · · · · ·	•		
	*Other (Explain) Koutine	Tank Cle	aning		
	DESTINATION: Estima Destination (Name and Location of treat N OF SEDIMENT OIL BY:	ting plant or other facility) So	undance s	on Roads or firewalls	Bbls. Other
	(Explain)				
	Location of Destruction Justification of Destruction				
ERTIFICATION 1 hereby c	CN: (APPLICATION MAY BE MAD:	E BY EITHER OF THE FOLLOW	TNG) ledge and belief.		
	Owner CONOCO		Transponer Fool	Co	
•	By Tom Taylor		Address 3221 W	Jest Co Rd,	Hobbs NM
•	Till Company Kep	<u></u>	Signature Kand	y laws	
	Date 10 - 7 - 0 Z		Tide Supervise	Date /	0-7-02
IL CONSERV	Marie Dete	כרטוטפ	RIE PETERSON ICAL / PETROLEUM	OGT 0	4 2002
COPY OF THIS FO	DRM MUST BE ON LOCATION DURIN HYDROCARBONS, AND MUST BE PR US HYDROCARBONS AT THE TREAT	NG TANK CLEANING, REMOVA	ECHNICIAN AL OF SEDIMENT OIL OR DMS, SEDIMENT OIL		ION BY OCD

DISTRICT I

P.O.Box 1980, Hobbs, NM 88241-1980

DISTRICT II
P.O. Drawer DD, Artesia, NM 88211-0719

DISTRICT III 1000 Rio Brazos Rd, Aztec, NM 87410 State of New Mexico ergy, Minerals and Natural Resources Department

Form C-117 A Revised 4-1-91

Transporter (2)

OIL CONSERVATION DIVISION

P.O. Box 2088

Santa Fe, New Mexico 87504-2088

PERMIT NO. 4-25190

TANK CLEAN	NING, SEDIMENT OIL REMOVAL, TRANSPORTATIO	ON OF MISCELLANEOUS HYDR	ROCARBONS AND D	DISPOSAL PER	RMIT
Operator or Owner_R	ICE OPERATING,	Address 120. TA	VIOR HOBESU	4-8824	0
Lease or Facility Name	CICE OPERATING, LEO F-29 SWD	Location_SE	C19T185 K	388	
	BE PERFORMED: Tank Cleaning Sediment Oil Removal	 Transportation of Miscellaneou 	U.L Sec	c Twp Rge.	
,	Operator or Owner Representative authorizing work <u>CAA</u>		-		
	Date Work to be Performed 9-11-02	the company of the co			
	TANK CLEANING DATA Tank Number 1)/A	. Volume_	500		,
3	Tank Type LL DE LABEL SEDIMENT OIL OR MISCELLANEOUS HYDRO	Volume I CARBON DATA	Below Load Line	<u>\$ </u>	
;	Sediment Oil from: Pit Cellar	Other			
	MISCELLANEOUS OIL Tank Bottoms From: Pipeline Station Crude	Terminal Refinery	Other*		
(Catchings From: Gasoline Plant Gathering Lines	Salt Water Disposal System	Other*		
1	Pipeline Break Oil or Spill				
;	*Other(Explain)	· · · · · · · · · · · · · · · · · · ·			
-					
VOLUME AND 1	DESTINATION: Estimated Volume	DBbls. Field test	volume of good oil		Bbls.
	Destination (Name and Location of treating plant or other fac	iliry Sundance Para	(Not required prior to Divisi	ion approval)	
	5 miles D.E. OF EUNICE, D.M.				
	OF SEDIMENT OIL BY: Burni	ng Pit Disposal	Use on Roads or firev	valls 🗌	Other
I	Location of Destruction				
1	Justification of Destruction				
	N: (APPLICATION MAY BE MADE BY EITHER OF THE				
•	tify that the infomation above is true and complete to the best	or my knowledge and belief. Transporter MALLA	adv. it ou rue.	1-1-1-	7-1
	Owner	001	BOHOBBS N.M.	ISGRUKE.	Al.
	3y	Address Ff S	AMBO VIM.	0//	
	Title	Signature Salak	Kan	2. Chill	10
		Time File K		_Date_ <i>9/1/1/</i>	
Approved By	Tari Illeson Title	MARIE PETERSON GEOLOGICAL / PETROLEI	UM Date	H 11 20	
ippiored by	Tide_	TECHNICIAN		DISTRIBUTION BY O) D
ISCELLANEOUS H	RM MUST BE ON LOCATION DURING TANK CLEANIN YDROCARBONS, AND MUST BE PRESENTED WITH TA S HYDROCARBONS AT THE TREATING PLANT TO WE	NK BOTTOMS, SEDIMENT OIL	OR	Santa Fc File Operator	

District I 1625 N. French Dr., Hobbs, NM 88240 District II 811 South First, Artesia, NM 88210 District III 1000 Rio Brazos Road, Aztec, NM 87410 District IV 2040 South Pacheco, Santa Fe, NM 87505

State of New Mexico Energy Minerals and Natural Resources

Form C-117 A Revised March 17, 1999

Operator Transporter (2)

File

Submit 5 Copies to

Oil Conservation Division 2040 South Pacheco Santa Fe, NM 87505

Appropriate District Office PERMIT NO

TANK CLEANING, SEDIMENT OIL REMOVAL, TRANSPORTATION OF MISCELLANEOUS HYD	ROCARBONS AND	D DISPOSAL PERMIT
Operator or Owner Phillips Petro Address HC La	OBOX 66,	Louington NM.
Lease or Facility Name UAC - ABO #2 BAH Location	on Sec4-7	185 - R35 E
OPERATION TO BE PERFORMED:	0.L S of Miscellaneous Hy	
Operator or Owner Representative authorizing work Dane: Ros A		
Date Work to be Performed Soptember 4. 2002 TANK CLEANING DATA Tank Number # .398 Volu	me <u>500BB</u> 1	1
Tank Type Welded Flat Bottom Volu SEDIMENT OIL OR MISCELLANEOUS HYDROCARBON DATA	me Below Load Lin	e/2 "
Sediment Oil from: Pit Cellar V Other		
MISCELLANEOUS OIL Tank Bottoms From: Pipeline Station Crude Terminal Refinery	Other*	
Catchings From: Gasoline Plant Gathering Lines Salt Water Disposal System	Other*	
Pipeline Break Oil or Spill *Other (Explain) Stock Tonk		
Destination (Name and Location of treating plant or other facility) Destination (Name and Location of treating plant or other facility) Sincource		Bbls. prior to Division approval)
DESTRUCTION OF SEDIMENT OIL BY: Burning Pit Disposal Use	on Roads or firewal	lls Other
(Explain)	Walter Married Control of Control	
Location of Destruction		
Ustification of Destruction CERTIFICATION: (APPLICATION MAY BE MADE BY EITHER OF THE FOLLOWING I hereby certify that the information above is true and complete to the best of my knowledge and belief.	\	
	od Trucking	(
By Dane 1 Rosia Address 3221 Title Co. Re O. Signature Xe.	Rest Co R	2. Hobbs rim.
Date 9-2 Title Field	Sipervisor	Date 9 - 2 - 03
OIL CONSERVATION DIVISION MARIE PETERS GEOLOGICAL / PET	SON ROLEUM	SEP 03 2002
TECHNICIAN TECHNICIAN	1	DISTRIBUTION BY OCD
A COPY OF THIS FORM MUST BE ON LOCATION DURING TANK CLEANING; REMOVAL OF SEDIMENT	OILOR	Santa Fe

MISCELLANEOUS HYDROCARBONS, AND MUST BE PRESENTED WITH TANK BOTTOMS, SEDIMENT OIL OR

MISCELLANEOUS HYDROCARBONS AT THE TREATING PLANT TO WHICH IT IS DELIVERED.

P.O.Box 1980, Hobbs, NM 88241-1980

DISTRICTI

P.O. Drawer DD, Artesia, NM 88211-0719

DISTRICT III 1000 Rio Brazos Rd, Azize, NM 87410

State of New Mexico energy, Minerals and Natural Resources Department

Form C-117 A Revised 4-1-91

| Transporter (2)

OIL CONSERVATION DIVISION

P.O. Box 2088

Santa Fe, New Mexico 87504-2088

PERMIT NO. 25179

TANK CLEA	NING, SEDIMENT OIL REMO	VAL, TRANSPORTATION O	F MISCELLANEOUS H	YDROCARBONS AN	D DISPOSAI	PERMIT
Operator or Owner_C	Conoco		Address West	Co Rd H	obbs	um
Lease or Facility Name	Stevens B#4		Location	512-T235		
OPERATION TO	<i>,</i>		Transportation of Miscellar		Scc - Twp F	₹ge.
	Operator or Owner Representative:	authorizing work <u>Dean</u>	is Ross			
	Date Work to be Performed 9-	-5-02				
	TANK CLEANING DATA	Tank Number Plw To	ank volu	ıme210		
	SEDIMENT OIL OR MISC	Tank Type Welded Fla		me Below Load Line	14	
	Sediment Oil from:	Pit 🗌 Cellar 🔯 Othe	r			
	MISCELLANEOUS OIL Tank Bottoms From:	Pipeline Station 🔲 Crude Ten	ninal Refinery	Other Other		
	Catchings From: Gasoline Pl	ant Gathering Lines [Salt Water Disposal Sys	tem 🔀 Other	•	
	Pipeline Break Oil or Spill					
	Other (Explain) Rout)	ne Tank C	leaning			
	Descination (Name and Location of			(Not required prior to I		
	OF SEDIMENT OIL BY (Explain)	: U Burning	Pit Disposal	Use on Roads or i	irewalls [Other
;	Location of Destruction				·	
:	Justification of Destruction					
IERTIFICATIO 1 hereby cer	ON: (APPLICATION MAY BE In the information above is the Conoco By Pennis Ros Title Co Rep	ue and complete to the best of m	OLLOWING) y knowledge and belief. Transponer Address 322 Signature	Bol Co L West Candy Da	o Rd 1	Hobbs Nr
·	Date 9-5-02		Tide Field	Supervisor	Date 9-	-5-02
PPROVED BY	La William	2 Title M	gn analy	Date_C	7 - (a - (
ISCELLANEOUS H	RM MUST BE ON LOCATION D YDROCARBONS, AND MUST B S HYDROCARBONS AT THE TI	BE PRESENTED WITH TANK I	BOTTOMS, SEDIMENT O		1 Sama F	

<u>DISTRICT I</u> P.O.Box 1980, Hobbs, NM 88241-1980

DISTRICTII P.O. Drawer DD, Arnesia, NM 88211-0719

DISTRICT III 1000 Rio Brazos Rd, Aziec, NM 87410

State of New Mexico Energy, Minerals and Natural Resources Department

Form C-117 A Revised 4-1-91

| Transporter (2)

OIL CONSERVATION DIVISION

P.O. Box 2088

Santa Fe, New Mexico 87504-2088

PERMIT NO. H-25178

TANK CLE	ANING, SEDIMENT OIL RE	MOVAL, TRANSPOR	TATION OF MISCE	LLANEOUS HYD	PROCARBONS AN	ND DISPOSAL	PERMIT
Operator or Owner_	Conoco		Ad-	dress West	Co Rd	Hobbs	um
Lease or Facility Nar	St J-2 #	17		Location_5			
OPERATION T	O BE PERFORMED: Tank Cleaning	Sediment Oil Remov	al Transpon	ation of Miscellane		- Scc Twp R	ge.
	Operator or Owner Represents	uive suthorizing work		-			
	Date Work to be Performed						
	TANK CLEANING DA	[A Tank Number_ <i>P[</i>	w Tank	_ Volum	<u> 210</u>		
	SEDIMENT OIL OR M		ed Flat B		e Below Load Line_	14	
•	Sediment Oil from:	Pit Cellar	Other				
	MISCELLANEOUS OF Tank Bottoms From:		Crude Terminal	Refinery	X Other•		
	Catchings From: Gasoli	ne Plant 🔲 Gathering	Lines Salt W	ater Disposal System	n 🛭 Other	-	
	Pipeline Break Oil or Spill						
	*Other (Explain) Rov	tine Tan	k clean	ING			
DESTRUCTION	Destination (Name and Located Property of Loca		Burning	Pit Disposal	SWD Use on Roads or	firewalls [Other
,	(Explain)						
	Location of Destruction						
	Justification of Destruction						
	ON: (APPLICATION MAY entity that the information above	is true and complete to the	ie best of my knowled;	ge and belief.	2 1 4		
•	Owner Conocco By Dennis K	2016		Transponer 7	West Co	01 H.	obbs un
:	Tiule Co Rep			Signature	and Do	Ra 110	<u> </u>
	Date 9-5-02			Tide Field So	pervisor	Date 9-	5-02
IL CONSERV	ATION DIVISION.			,	7		
pproved By		éams) T	ide Mans	1 Anale	Date_	9-6-5	BY 000
SCELLANEOUS F	ORM MUST BE ON LOCATIC IYDROCARBONS, AND MU US HYDROCARBONS AT TI	ST BE PRESENTED WI	TH TANK BOTTOMS	S. SEDIMENT OIL	LOR	1 Sauta Fe	
/ wascattwistof	25 HIDROCARBOAS AT TI	E TREATING PLANT	0 4111011 11 12 DEL	LIVEKED.		Operato:	

+ Submit 5 copies to Appropriate District Office **DISTRICT I** P.O.Box 1980, Hobbs, NM 88241-1980

P.O. Drawer DD, Artesia, NM 88211-0719

1000 Rio Brazos Rd, Aztec, NM 87410

DISTRICT II

DISTRICT III

State of New Mexico Energy, Minerals and Natural Resources Department

Form C-117 A Revised 4-1-91

Transporter (2)

OIL CONSERVATION DIVISION

2040 Pacheco St.

Santa Fe, NM 87505 PERMIT NO. 4-25/68

	ANING, SEDIMENT OIL REI				2	DBB5, D, M. EES.4
Operator or Owner	Bruy Petro		Ad			
Lease or Facility Nam	ne	<u>``</u>		Location		<u> </u>
OPERATION TO	O BE PERFORMED:					Soci. Timp. Tigo.
	Tank Cleaning	~		tation of Miscellaneo	as Hydrocarbons	
	Operator or Owner Representat		Dennis He			
	Date Work to be Performed	7-3-02	. 1	N		
	TANK CLEANING DAT		V/A	_ Volume		
	SEDIMENT OIL OR MI	Tank Type F/A SCELLANEOUS H	ier 9/155 IYDRÓCARBON D	Volume PATA	Below Load Line	<u>33</u>
	Sediment Oil from:	Pit Cellar	Other			
	MISCELLANEOUS OIL Tank Bottoms From:		Crude Terminal	Refinery] Other*	
	Catchings From: Gasolin	e Plant 🔲 Gatherin	g Lines Salt W	/ater Disposal System	Other	*
	Pipeline Break Oil or Spill					
	*Other (Explain)					
VOLUME AND	DESTINATION: Destination (Name and Locat	Estimated Volume			st volume of good oil (Not required prior to 1 Not PARAL) Sca	Division approval)
	5 miles D.E.C.	FEGDICE,	D.u.			
<u>DESTRUCTION</u>	N OF SEDIMENT OIL (Explain)	BY:	Burning [Pit Disposal	Use on Roads or	firewalls Other
	Location of Destruction	·				
	Justification of Destruction				······································	
	ON: (APPLICATION MAY certify that the infomation above					
	Owner				11	nilfield Ser
	Ву			Address P.O	Box 58	70
	Title			Signature 10	ht Korp	<u> </u>
	Date			Title Sala	Rip	Date 9-3-02
OIL CONSERV	VATION DIVISION 1)		/F DETEROOM	v	
	20 10 1	to	MARI Title GEOLOGIC	IE PETERSON	11 1 R A	SEP 03 2002
	1000 70	/ V/ / ^ *DO *			111111	A (m) A A - AA -
Approved By	Jary Tl	Wising		CHNICIAN	UIVI Date	DISTRIBUTION BY OCD
A COPY OF THIS F	ORM MUST BE ON LOCATION HYDROCARBONS, AND MU	ON DURING TANK C	TE LEANING, REMOVA	CHNICIAN L OF SEDIMENT O	LOR	

Sizic of New Mexico ergy, Minerals and Natural Resources Depa

Form C-117 A Revised 4-1-91

DISTRICT P.O. Drawer DD, Arnesia, NM 88211-0719

P.O. Box 2088

DISTRICT III 1000 Rio Brazos Rd, Azzec, NM 87410

Santa Fc, New Mexico 87504-2088

OIL CONSERVATION DIVISION

1 Operator

TANK CLEANING, SEDIMENT OIL REMOVAL, TRANSPORTATION OF MISCELLANEOUS HYDROCARBONS AND DISPOSAL FERMIT
Operator Owner amerada Hess Address 7000 S. Hwy 322 Monument
-350 OF Facility Name Monument ABO Batt. Location 5110-Sec. 35-195-310 E
U.L Sec Twp Rge. OPERATION TO BE PERFORMED:
Tank Gearing Sediment Oil Removal Transportation of Miscellaneous Hydrocarbons
Operator or Owner Representative authorizing work Hub Perry
Date Work to be Performed August 15, 2003
TANK CLEANING DATA Tank Number T- 4034 Volume 500 bl:
Tank Type CONE BOHOM Volume Below Load Line 33bls SEDIMENT OIL OR MISCELLANEOUS HYDROCARBON DATA
Sediment Oil from: Pit Cellar Other
Sediment Oil from: Pit Cellar Other MISCELLANEOUS OIL Tank Bottoms From: Pipeline Station Crude Terminal Refinery Catchings From: Gasoline Flant Gathering Lines Salt Water Disposal System Pipeline Break Oil or Spill
Catchings From: Gasoline Flant Gathering Lines Galt Water Disposal System Our Court
Pipeline Break Oil or Spill OCD AND OCD AND OCD
*Other (Explain) Stock Tank
VOLUME AND DESTINATION: Estimated Volume 130 Bbis. Field test volume of good oil Bbis.
Destination (Name and Location of treating plant or other facility) Sundance
ESTRUCTION OF SEDIMENT OIL BY: Burning Pit Disposal Use on Roads or firewalls Other (Expiain)
Location of Destruction
Justification of Destruction
ERTIFICATION: (APPLICATION MAY BE MADE BY EITHER OF THE FOLLOWING)
I hereby certify that the information above is true and complete to the best of my knowledge and belief
Owner Amerada Hess Transporer Tool Trucking Co.
By Hub terry Address 3221 West Bunty, Ka.
Date MURUST 15, 2002 True Field Supervisor Date 8-15:02
MARIE PETERSON Title GEOLOGICAL / PETROLEUM Date AUG 15 2002
TECHNICIAN TECHNICIAN DISTRIBUTION BY OCD
10PY OF THIS FORM MUST BE ON LOCATION DURING TANK CLEANING, REMOVAL OF SEDIMENT OIL OR 5CELLANEOUS HYDROCARBONS, AND MUST BE PRESENTED WITH TANK BOTTOMS, SEDIMENT OIL 1 File
MISCELLANEOUS HYDROCARBONS AT THE TREATING PLANT TO WHICH IT IS DELIVERED.

P.O. Drawer DD, Ameria, NM 88211-0719

DISTRICT III 1000 Rio Brazos Rd, Azzec, NM 87410

RD -

State of New Mexico Lergy, Minerals and Natural Resources Department

Form C-117 A Revised 4-1-91

OIL CONSERVATION DIVISION

P.O. Box 2088

Santa Fe, New Mexico 87504-2088

PERMIT NO. 11-25107

TANK CLEANING, SEDIMENT OIL REMOVAL, TRANSPORTATION OF E	MISCELLANEOUS HYDROCARBONS AND DISPOSAL PERMIT
Persion of Owner tool Company	Address 3221 W. County Road
ease or Facility Name STOCKE "AB" Swd	Location Sec 3 T195 R37E
PERATION TO BE PERFORMED:	U.L Scz Twp Rge.
	ansportation of Miscellaneous Hydrocarbons
Operator or Owner Representative authorizing work Type MC	ed Yourico
Date Work to be Performed 8 - 14 - 02	(
TANK CLEANING DATA Tank Number 4. 750 BY	S Volume 750 BUS.
Tank Type Fiber Glass FI SEDEMENT OIL OR MISCELLANEOUS HYDROCARB	ON DATA Volume Below Load Line 33 BLS
Sediment Oil from: Pit Callar Other	7A15161718792
MISCELLANEOUS OIL Tank Bolloms From: Pipeline Sustion Crude Termin	al Refinery Other AUG 2003 Salt Water Disposal System Och Refinery Other AUG 2003 CO
Catchings From: Gasoline Plant Gathering Lines	Salt Water Disposal System Control Control
Pipeline Break Oil or Spill	Lo Hopping You
*Other (Explain) WATER Tank	- 1E 0E 65 85 70
	160805
OLUME AND DESTINATION: Estimated Volume 400	Bbis. Field test volume of good oil Bbis. (Not required prior to Division approval)
Destination (Name and Location of treating plant or other facility)	
ESTRUCTION OF SEDIMENT OIL BY: Buming	Pit Disposal Use on Roads or firewalls Other
(Explain)	
Location of Destruction	
Justification of Destruction	
ERTIFICATION: (APPLICATION MAY BE MADE BY EITHER OF THE FOLL	LOWING)
I hereby certify that the infomation above is true and complete to the best of my kr	nowledge and belief.
owner tool Company	Transporter Pool Trucking
By Freeman Young	Address 3221 W. County Road
Tide Offeration Sufer interdent	Signature Treeman Young
Date 8-14-02	Till-Ofenation Suferintendent Dais 8-15-08
L CONSERVATION DIVISION	AUG 15 2002
	MARIE PETERSON AUG 15 ZUUZ DGICAL / PETROLEUM Date
Shower By A THE GEORGE	TECHNICIAN DATE OCC
OPY OF THIS FORM MUST BE ON LOCATION DURING TANK CLEANING, REM	
SCELLANEOUS HYDROCARBONS, AND MUST BE PRESENTED WITH TANK BOT AUSCELLANEOUS HYDROCARBONS AT THE TREATING PLANT TO WHICH IT.	

+ Submit 5 copies to Appropriate District Office DISTRICTI P.O.Box 1980, Hobbs, NM 88241-1980

P.O. Drawer DD, Artesia, NM 88211-0719

DISTRICT II

DISTRICT III

State of New Mexico nergy, Minerals and Natural Resources Depa

Form C-117 A Revised 4-1-91

OIL CONSERVATION DIVISION

P.O. Box 2088

Santa Fe, New Mexico 87504-2088

://	1 - 10
PERMIT NO.	-25043

1000 Rio Brazos Rd, Aztec, NM 87410

TANK CLEANING, SEDIMENT OIL REMOVAL, TRANSPORTATION OF MISCELLANEOUS HYDROCARBONS AND DISPOSAL PERMIT Operator or Owner RICE OFERATION. Address 1224). TAYLOR HORDS, D.M. 88240 Lease or Facility Name EME SWO WELL L-21 Location SECRITAIS R36E U.L. - Sec. - Twp. - Rge. OPERATION TO BE PERFORMED: Tank Cleaning Sediment Oil Removal Transportation of Miscellaneous Hydrocarbons Date Work to be Performed Volume 2-500BBL - 1-210BBL TANK CLEANING DATA Tank Number Tank Type FIBERGALASS Volume Below Load Line____ SEDIMENT OIL OR MISCELLANEOUS HYDROCARBON DATA Sediment Oil from: Pit Cellar Other MISCELLANEOUS OIL Tank Bottoms From: Other* Catchings From: Gasoline Plant Gathering Lines Salt Water Disposal System Other* Pipeline Break Oil or Spill *Other (Explain)_ Estimated Volume 460 Bbls. **VOLUME AND DESTINATION:** Field test volume of good oil _ (Not required prior to Division approval) Destination (Name and Location of treating plant or other facility) Swa Hare Ankabo Swa / SWIPS DE DE EUDICE D.M. **DESTRUCTION OF SEDIMENT OIL BY:** Burning Pit Disposal Use on Roads or firewalls Other (Explain) Location of Destruction Justification of Destruction_ **CERTIFICATION:** (APPLICATION MAY BE MADE BY EITHER OF THE FOLLOWING) I hereby certify that the infomation above is true and complete to the best of my knowledge and belief. Transporter MACIASKEY'S DILFIELD SERVICE JUC. Owner Address P.O. BOX 580, HDB\$ 5 D. M. 88241 Title

Approved By

MARIE PETERSON Title GEOLOGICAL / PETROLEUM

A COPY OF THIS FORM MUST BE ON LOCATION DURING TANK CLEANING, REMOVAL OF SEDIMENT OIL OR ... MISCELLANEOUS HYDROCARBONS, AND MUST BE PRESENTED WITH TANK BOTTOMS, SEDIMENT OIL OR MISCELLANEOUS HYDROCARBONS AT THE TREATING PLANT TO WHICH IT IS DELIVERED.

Santa Fe File Operator Transporter (2)

DISTRIBUTION BY OCD

P.O.Box 1980, Hobbs, NM 88241-1980

DISTRICT II
P.O. Drawer DD, Artesia, NM 88211-0719

P.O. Drawer DD, Artesia, NM 88211-0719 DISTRICT III

1000 Rio Brazos Rd, Aztec, NM 87410

State of New Mexico
Energy, Minerals and Natural Resources Department

Form C-117 A Revised 4-1-91

Transporter (2)

OIL CONSERVATION DIVISION

P.O. Box 2088 Santa Fe, New Mexico 87504-2088 PERMIT NO. #-25085

	OF MISCELLANEOUS HYDROCARBONS AND DISPOSAL PERMIT
Operator or Owner EHL RESOURCIS	Address P.O BOX 10886 Milland Jen 7970
Lease or Facility Name Areo St #2 SwD	Location 16 18 3.5
OPERATION TO BE PERFORMED:	U.L Sec Twp Rge.
	Transportation of Miscellaneous Hydrocarbons
Operator or Owner Representative authorizing work	rin Printz
Date Work to be Performed 8-2-02	
TANK CLEANING DATA Tank Number	Volume 500
Tank Type Fiber 9 SEDIMENT OIL OR MISCELLANEOUS HYDROG	
Sediment Oil from: Pit Cellar C	Other
MISCELLANEOUS OIL Tank Bottoms From: Pipeline Station Crude	Terminal Refinery Other*
Catchings From: Gasoline Plant Gathering Lines	Salt Water Disposal System Other*
Pipeline Break Oil or Spill	
*Other(Explain)	
VOLUME AND DESTINATION: Estimated Volume 25 Destination (Name and Location of treating plant or other facilities)	(Not required prior to Division approval)
DESTRUCTION OF SEDIMENT OIL BY: (Explain) Burnin	g Pit Disposal Use on Roads or firewalls Other
Location of Destruction	
Justification of Destruction	
CERTIFICATION: (APPLICATION MAY BE MADE BY EITHER OF TH I hereby certify that the information above is true and complete to the best of	of my knowledge and belief.
Owner	Transporter MACLASKy oilfield Service
Ву	Address P.O.Box 580
Title	Signature John Light
Date	Title Sels Ryp Date 8-5-02
OIL CONSERVATION DIVISION,	MARIE PETERSON
Approved By Mail Attended Title	GEOLOGICAL / PETROLEUM TECHNICIAN Date AUG 0 5 2002
	DISTRIBUTION BY OCD
A COPY OF THIS FORM MUST BE ON LOCATION DURING TANK CLEANING MISCELLANEOUS HYDROCARBONS, AND MUST BE PRESENTED WITH TA DR MISCELLANEOUS HYDROCARBONS AT THE TREATING PLANT TO WH	NK BOTTOMS, SEDIMENT OIL File

Verbal Per John E Robinson

T Submit S copies to Appropriate District Office

DISTRICT P.O.Box 1980, Hodos, NM 88241-1980

DISTRICT II P.O. Drawer DD, Artesia, NM 88211-0719

DISTRICT III 1000 Rio Brazos Rd, Aziec, NM 87410

State of New Mexico energy, Minerals and Natural Resources Department

Form C-117 A Revised 4-1-91

1 Transporter (2)

OIL CONSERVATION DIVISION

P.O. Box 2088

Santa Fe, New Mexico 87504-2088

TANK CL		OIL REMOVAL, TRANS					RMIT
Operator or Owner				Address Malja	_		
Lease or Facility N	ame_MCA	tation 2		Location	Sec 21 - TI	75 - R32 Sca - Twp Rga.	E
OPERATION	TO BE PERFORM	ED:			U.L. + 3	102 - 1 Wp Kgc.	
	▼ Tank Class	ning 🔲 Sediment Oil F	Removal Transp	onsion of Miscellaneou	s Hydrocarbons	•	
	Operator or Owner Re	presentative authorizing wo	ork Stan /	Moran		·	
	Date Work to be Perfo	med 7-31-1	02	·			
	TANK CLEANIN	G DATA Tank Number	<i>•</i>			7	O BBU
	SEDIMENT OIL	Tank Type OR MISCELLANEOU	Flat Bottom / Co US HYDROCARBON	ne Bottom Volume I DATA	ielow Load Line	20/ 33	
•	Sediment Oil from:	Pit C	ellar 🛭 Other				
•	MISCELLANEO Tank Bottoms From:		n Crude Terminal	Refinery 🔀	Other*		
	Catchings From:	Gasoline Plant 🔲 Gat	thering Lines Salt	Water Disposal System	Other -		
	Pipeline Break Oil or	Spill			e e		
	*Other (Explain)	Routine	Tank Cle	aning			
	····						
ESTRUCTIO	Destination (Name at	CIL DV		•	(Not required prior to Dr		01
2753 I R C/C 1 J C	(Explain)	OIL BII	Burning	Pit Disposal	Use on Roads or fir	=walls 🔀	Other
	Location of Destruction	mn				<u>.</u>	
	Justification of Destru	zion					
	certify that the infomation	N MAY BE MADE BY EF in above is true and comple		ledge and belief.	,		
,	<u> </u>	000			201		. 4.
4	By Stan	Moran		Address West	Co Rd	Hobbs	LIYM
•	Title CO Re	presentat	Tive	Signature Ka	udy c	aus_	
	Date 7-31	-02		Title Field Sc	pervisor	Date_ <u></u>	-02
IL CONSER	MATION DIVISION	7 / 4-	MAR GEOLOGI	IE PETERSON CAL / PETROLEUN	/I	AUG 01	200 2
sproved By	() will	Lellyson	1 me	ECHNICIAN		DISTRIBUTION BY C	<u> </u>
SCELLANEOUS	HYDROCARBONS, A	DCATION DURING TAM ND MUST BE PRESENTE S AT THE TREATING PL		MS, SEDIMENT OIL	r OK	l File	

Submit 5 copies to Appropriate Director Office DISTRICT I
P.O.Box 1980, Hobbs, NM 88241-1980

Energy

State of New Mexico
Energy, Minerals and Natural Resources Department

OIL CONSERVATION DIVISION

Form C-117 A Revised 4-1-91

DISTRICT II
P.O. Drawer DD, Ariesia, NM 88211-0719

P.O. Box 2088

1/ 2000

: Operator

! Transporter (2)

DISTRICT III
1000 Rio Brazos Rd, Azzec, NM 87410

Santa Fe, New Mexico 87504-2088

Operator or Owner_	Conoc	.0			A	daress <u>Wes</u>	T Co	ed Ho	bbs	NM	<u>.</u>
Lease or Facility Nam	. State	A-3	BTry	·	····	Loca	nion	- T20.	5 - R.	37 E	
OPERATION TO	O RE PERFO	RMED.	l					U.L	Scc Tw	р Rge.	
0.2.0.110.0	<u></u>		Sediment C	Dil Removal	☐ Transpo	mation of Miss	≕llaneous H	ydrocarbons			
	Operator or Ow	ne:Represen	ative authorizing	work Dew	ayne	Thack	es				
	Date Work to be	:Psnformed_	7-23-	02							
	TANK CLE	aning da	<u>TA</u> Tank Numi	cer_0373	7002		Volume	400			
	SEDIMENT	OTL OR V		welded			Volume Bel	ow Load Line_	20	·	
	Sediment Oil fr	rom:	Pit 🗌	Cellar 🔀	Other						
	MISCELLA Tank Bonoms			ation 🔲 Crude	e Terminal	Refinery	×	Other*			
	Catchings From	n: 🔲 Gasol	ine Plant 🔲	Gathering Lines	Salt '	Water Disposal	System	Ø Ozh:	:-*		
	Pipeline Break	Oil or Spill									
	*Other (Explain	Rol	itine	Tank	clea	aning					<u> </u>
DESTRUCTION	OF SEDIM			olant or other fac		undano Pit Disposal		S W D	r firewalls	K	Other
•	(Explain)		-				 _				
	Location of Des								· · · · · · · · · · · · · · · · · · ·		
	Justification of I	_									
I hereby co	nify that the info		e is true and com	ETHER OF TI			Poc	1 Co			
	By Den	vayne	: Tha	cker		Address	Jest C	o Rd	Hok	obs	um
•	Title <u>Co</u>	Refre	sentat	ive		Signature	Rou	dy 1	Davis	2	
	Date <u>7- 2</u>	23-02				Tide Feile	d Sup	perviso	Date_	7-2	3-02
FPTOVED BY	Jaris	Del	mor	G	EOLOGICA	PETERSON	N LEUM	Date	JUL		
COPY OF THIS FO	YDROCARBO	NS, AND MI	ST BE PRESE	NTED WITH TA	G REMOVA NK BOTTON	MS, SEDIMEN				CTION BY	00

Submit 5 copies to Appropriate District Office
DISTRICT I
P.O.Box 1980, Hobbs, NM 88241-1980
DISTRICT II

DISTRICT III

P.O. Drawer DD, Artesia, NM 88211-0719

1000 Rio Brazos Rd, Aztec, NM 87410

State of New Mexico
ergy, Minerals and Natural Resources Depar

Form C-117 A Revised 4-1-91

OIL CONSERVATION DIVISION

P.O. Box 2088

Santa Fe, New Mexico 87504-2088

PERMIT NO. 4-25035

Operator

TANK CLEANING, SEDIMENT OIL REMOVAL, TRANSPORTATION OF MISCELLANEOUS HYDROCARBONS AND DISPOSAL PERMIT Address 11 Lie THYLOR HOBBS U.M. 88241 Operator or Owner RICE OPERATION Lease or Facility Name EMESIND WELL #17-8 OPERATION TO BE PERFORMED: Tank Cleaning Sediment Oil Removal Transportation of Miscellaneous Hydrocarbons Operator or Owner Representative authorizing work_ Date Work to be Performed____ TANK CLEANING DATA Tank Number Tank Type HBERGILASS Volume Below Load Line SEDIMENT OIL OR MISCELLANEOUS HYDROCARBON DATA Sediment Oil from: Pit Cellar Other MISCELLANEOUS OIL Tank Bottoms From: Pipeline Station Crude Terminal Refinery Other Catchings From: Gasoline Plant Gathering Lines Salt Water Disposal System Other* Pipeline Break Oil or Spill *Other (Explain) Estimated Volume <u>/50</u> Bbls. **VOLUME AND DESTINATION:** Field test volume of good oil (Not required prior to Division approval) Destination (Name and Location of treating plant or other facility) 5 miles D. E. OF EUDICE UM **DESTRUCTION OF SEDIMENT OIL BY:** Pit Disposal Use on Roads or firewalls Burning Other (Explain)_ Location of Destruction Justification of Destruction <u>CERTIFICATION</u>: (APPLICATION MAY BE MADE BY EITHER OF THE FOLLOWING) I hereby certify that the infomation above is true and complete to the best of my knowledge and belief. Transporter MACLASKYYS ONFIELD SERVICE TUC. EXSXD HABS N.M. 88241 MARIE PETERSON OIL CONSERVATION DIVISIO GEOLOGICAL / PETROLEUM Date TECHNICIAN DISTRIBUTION BY OCD Santa Fc A COPY OF THIS FORM MUST BE ON LOCATION DURING TANK CLEANING, REMOVAL OF SEDIMENT OIL OR MISCELLANEOUS HYDROCARBONS, AND MUST BE PRESENTED WITH TANK BOTTOMS, SEDIMENT OIL File OR MISCELLANEOUS HYDROCARBONS AT THE TREATING PLANT TO WHICH IT IS DELIVERED.

State of New Mexico Energy, Minerals and Natural Resources Department

Form C-117 A Revised 4-1-91

Transporter (2)

P.O.Box 1980, Hobbs, NM 88241-1980 DISTRICT II

1000 Rio Brazos Rd, Aztec, NM 87410

DISTRICT III

P.O. Drawer DD, Artesia, NM 88211-0719

OIL CONSERVATION DIVISION P.O. Box 2088

Santa Fe, New Mexico 87504-2088

PERMIT NO. 4-250/

Operator or Owner_	EANING, SEDIMENT OIL REMOVAL, TRANSPORTATION		
Lease or Facility Na	Parz me Louington Sin Anchres	injectica Location SEC 25	7/65 K36E
OPERATION T	TO BE PERFORMED:	U	U.L Sec Twp Rge.
OI ZIUIIIOI I	Tank Cleaning Sediment Oil Removal	Transportation of Miscellaneous Hydroca	rbons
	Operator or Owner Representative authorizing work	e Tay	
	Date Work to be Performed 7-12-02		
	TANK CLEANING DATA Tank Number	/A Volume_/50	20
	Tank Type 5 Foct SEDIMENT OIL OR MISCELLANEOUS HYDRO	Volume Below Loa DCARBON DATA	d Line W/A
	Sediment Oil from: Pit Cellar	Other	
	MISCELLANEOUS OIL Tank Bottoms From: Pipeline Station Cruc	e Terminal Refinery Dther	*
	Catchings From: Gasoline Plant Gathering Lines	Salt Water Disposal System	Other*
	Pipeline Break Oil or Spill		
	*Other (Explain) 542 DANCE	E PARABO SWO	
	5 miles p. E. OF Funice A	.m,	
VOLUME AN	D DESTINATION: Estimated Volume	Bbls. Field test volume o	f good oil Bbls.
_	Destination (Name and Location of treating plant or other fa	(Not require	red prior to Division approval)
	Desimation (Ivalic and Deathor of Iteating plant of Other 1a	cinty)	
DESTRICTIO	ON OF SEDIMENT OIL BY: Burn		
DESTRUCTION	(Explain) Burn	ing Pit Disposal Use on I	Roads or firewalls Other
	Location of Destruction		
	Justification of Destruction		
CERTIFICAT	ION : (APPLICATION MAY BE MADE BY EITHER OF T	HE FOLLOWING)	
I hereby	certify that the information above is true and complete to the bes		1 10:00
	Owner	Transporter MAC/A	sky oilfield ser
	Ву	Address <u> </u>	- 580
	Title	Signature Moto	type
	Date	Title St. C.	Date 7-12-02
OIL CONSER	VATION DIVISION.	MAADIT DETEDOOM	ARRI A II COCO
7	, ,	MARIE PETERSON GEOLOGICAL / PETROLEUM	JUL 12 2002
Approved By	Title_	TECHNICIAN	Distribution by ocd
A COPY OF THIS	FØRM MUST BE ON LOCATION DURING TANK CLEANS	NG. REMOVAL OF SEDIMENT OIL OR	Santa Fe
MISCELLANEOUS	S HYDROCARBONS, AND MUST BE PRESENTED WITH T	ANK BOTTOMS, SEDIMENT OIL	File
JK MISCELLANE	OUS HYDROCARBONS AT THE TREATING PLANT TO W	MCH II IS DELIVERED.	Operator

FEB-20-01 TUE 06:53 PM

District I
1625 N. French Dr., Hobbs, NM 882
District II
811 South First, Artesia, NM 88210
District III
1000 Rio Bruzus Road, Artee, NM 87410
District IV
1220 S. St. Francis Dr., Santa Fe, NM 27505

5 94 2 .

State of New Mexico Energy Minerals and Nantral Reserves

P. 03 Form C-117 A Revised March 17, 1999

Oil Conservation Division 1220 South St. Francis Dr. Santa Fe, NM 87505

Appropriate District Office

Transporter (2)

Submit 5 Copies to

PERMIT NO. H-25016

Operator or Owner CH	APARRAL SERVICES.	INC	Address	P. O.				
Lease or Facility Name_	CHAPARRAL SWD			Location_	B		23 3 Twp Rge.	
OPERATION TO BI		diment Oll Removal	Transpo	ortation of N	discellaneous			
Operator or C	waar Representative authorizi	ng work <u>KENT</u>						
	be Performed 6-30-0	2						
TANK CLE	ANING DATA Tank	Number #1		Volume_	1363 BB	LS.		
SEDIMENT	Tank OIL OR MISCELLANE	TypeOUS HYDROCARBO	ON DATA	Volume !	Below Load	Line	031 - 7	
Sedimem Oil f	rom: Pit [C	Cellar Other	-		(A)	5 *	'-2	3 R 5 6 7 8 9 70 77
MISCELLA	NEOUS OIL	. 	. = .		15 T	<u> </u>		567
Tank Dottoms		ion Crude Termina	_				Se Oo	68
Catchings From		Gathering Lines X Salt	Water Disposal S	System:	Other			70]
	Pipeline Break Oil or	Spill			(2)		است	73/
Other (Explain)				/c3			
	NATION: Estimated me and Lucation of treating plant		DANCE SER	VICES	INC.	ed prior so	Division eppro	Bbls.
Destination (Na	THE AND LOCATION OF Treating plant	or other facility) SUND P. O	DANCE SER D. BOX 17 Disposai	VICES 37 EU Use on Ru	CNOC requirE INC NICE N pads or tirew	24 prior 33		
Destination (Na ESTRUCTION OF SI (Explain)	THE AND LUCATION OF Treating plant	or other facility) SUNI P. 0 Burning Pit	DANCE SER D. BOX 17 Disposal	VICES 37 EU 1 Use on R	(Not require INC NICE N pads or tirew	M 88	8231 Other	
Destination (Na ESTRUCTION OF SI (Explain) Location of Dis	EDIMENT OIL BY:	or other facility) SUNI P. O Burning Pit	DANCE SER D. BOX 17 Disposai	VICES 37 EU 1 Use on Ru	(Not require INC NICE N pads or firew	M 88	8231 Other	
Destination (Na ESTRUCTION OF SI (Explain) Location of Dis Justification of I	THE AND LUCATION OF Treating plant	or other facility) SUND P. O Burning Pit ADE BY EITHER OF	DANCE SER D. BOX 17 Disposai	VICES 37 EU Use on R	(Not require INC NICE N pads or firew	M 88	8231 Other	
Destination (Na ESTRUCTION OF SI (Explain) Location of Dis Justification of I ERTIFICATION: (A)	EDIMENT OIL BY: Fuction Destruction PPLICATION MAY BE M	or other facility) SUND P. O Burning Pit ADE BY EITHER OF plete to the bost of my kn	DANCE SER D. BOX 17 Disposal THE FOLLO owledge and be	VICES 37 EU 1 Use on Ru WING)	(Not require INC NICE N pads or firew	M 8.0 alls	8221 Other	vai)
Destination (Na ESTRUCTION OF SI (Explain) Location of Dis Justification of I ERTIFICATION: (A) Greby certify that the info	EDIMENT OIL BY: Fuction Perfection PPLICATION MAY BE M THATION above is true and com	or other facility) SUND P. O Burning Pit ADE BY EITHER OF plete to the bost of my kn	DANCE SER D. BOX 17 Disposal THE FOLLO towledge and be	VICES 37 EU 1 Use on Ru WING) Slief. SUNDA	Coorecum INC NICE N pads or firew	M 88 ails	8221 Other	val)
Destination (Na ESTRUCTION OF SI (Explain) Location of Dis Justification of I ERTIFICATION: (A) Treby certify that the info	EDIMENT OIL BY: Fuction Perfection PPLICATION MAY BE M THATION above is true and com	or other facility) SUND P. O Burning Pit ADE BY EITHER OF plete to the bost of my kn	DANCE SER D. BOX 17 Disposal THE FOLLO towledge and be	VICES 37 EU 1 Use on Ru WING) Slief. SUNDA	CVOL require INC NICE N NICE N NAME OF THE N ANCE SEE	M 88 ails	S INC	val)
Destination (Na ESTRUCTION OF SI (Explain) Location of Dis Justification of II ERTIFICATION: (All Treby certify that the info	EDIMENT OIL BY: Fuction Destruction PPLICATION MAY BE M maxion above is true and coun	or other facility) SUND P. O Burning Pit ADE BY EITHER OF plete to the bost of my kn	DANCE SER D. BOX 17 Disposal THE FOLLO towledge and be Transporter Address	VICES 37 EU 1 Use on Ru WING) Slief. SUNDA	CVOL require INC NICE N NICE N NAME OF THE N ANCE SEE	M 88 alis	S INC	val)
Destination (Na ESTRUCTION OF SI (Explain) Location of Dis Justification of I ERTIFICATION: (A) Treby certify that the info Owner By Title Date L CONSERVATION	EDIMENT OIL BY: Fuction Destruction PPLICATION MAY BE M maxion above is true and comp	or other facility) SUND P. O Burning Pit ADE BY EITHER OF plete to the best of my kn	DANCE SER D. BOX 17 Disposal THE FOLLO owledge and be Transporter Address Signature Tride	VICES 37 EU 1 Use on Ro WING) blief. SUNDA P. O.	Contrequent INC NICE N pads or firew ANCE SEE BOX 17	M 88 ails	S INC EUNICE	val)
Destination (Na ESTRUCTION OF SI (Explain) Location of Dis Justification of I ERTIFICATION: (A) Treby certify that the info Owner By Title Date L CONSERVATION	EDIMENT OIL BY: Fuction Destruction PPLICATION MAY BE M maxion above is true and comp	or other facility) SUNI P. O Burning Pit ADE BY EITHER OF plete to the bost of my kn	DANCE SER D. BOX 17 Disposal THE FOLLO owledge and be Transporter Address Signature Tride	VICES 37 EU 1 Use on R WING) blief. SUNDA P. O.	Contrequent LNC NICE N Decis or firew ANCE SER BOX 17	M 88 ails	S_INC_EUNICE	2002
ESTRUCTION OF SI (Explain) Location of Dis Justification of I ERTIFICATION: (A) Creby certify that the information Owner By Title Date L CONSERVATION OPPY OF THIS FORM MUS	EDIMENT OIL BY: Fuction Destruction PPLICATION MAY BE M maxion above is true and comp	Title GEOL	DANCE SER D. BOX 17 Disposal THE FOLLO THE FOLLO Transporter Address Signature Tride MARIE PET OGICAL / F TECHNIC	WICES 37 EU 1 Use on R WING) Silief. SUNDA P. O. ERSON ERSON ETROL CIAN	CVOL require LNC NICE N Deds or firew ANCE SEE BOX 17	M 88 ails	S INC EUNICE	2002

District !
1625 N. French, Dr., Hobbs, NM 88240
District II.
811 South First, Artesia, N.
100 District III.
1000 Rio Brazos Road, Astro. NM 87410
District IV.
1220 S. St. Francis Dr., Santa Fa, NM 87500

State of New Mexico Energy Minerals and Natural Resources Oil Conservation Ston 1220 South St. Fra. S. Dr. Santa Fe, NM 87505

Form C-117B Revised March 17, 1999

Submit one copy to Santa Fe
One copy to appropriate
District Office by 15th
Of succeeding month.

MONTHLY SEDIMENT OIL DISPOSAL STATEMENT

CHAPARRAL	TREATING PLANT	ı	06-02
Company Name			Month & Year
P. O. BOX	1769 EUNICE,	NM 88231	
Address			
Tank or Pit Cleaning Permit No.	Date of Cleaning	Volume Sediment Oil Recovered	Disposal method or Name and Location of Reciamation Plant to which Sediment Oil was Delivered.
н-25016	6-30-02	573	SUNDANCE 604 AVE. I P. O. BOX 1737 EUNICE, NM 88231

Thereby certify that the information above is true and complete to the best of my knowledge and belief.

INSTRUCTIONS:

To be filed by 15th of succeeding month by any operator, contractor, or party other than a treating plant operator which cleans any tank sediment oil and removes such oil from a lease as required by Rule 311(d) and Rule 1117 (b).

Signature	Jane Martin
Printed No	ame PAUL PRATHER
Title	PARTNER
Date 7-1	2-02 Phone # 394 2545

+ Submit 5 copies to Appropriate District Office

<u>DISTRICT I</u> P.O.Box 1980, Hobbs, NM 88241-1980

DISTRICT II

P.O. Drawer DD, Artesia, NM 88211-0719 DISTRICT III 1000 Rio Brazos Rd, Aztec, NM 87410

State of New Mexico Energy, Minerals and Natural Resources Dep.

Form C-117 A Revised 4-1-91

Transporter (2)

OIL CONSERVATION DIVISION

P.O. Box 2088

Santa Fe, New Mexico 87504-2088

PERMIT NO. 17 \ \SO(\sqrt{5})

		TATION OF MISCELLANEOUS HYDROCARBONS AND DISPOSAL F	
Operator or Owner_	RICE OBERATING	Address 12200. TAYKOR, HOBBS W. 8	8240
ease or Facility Na	me EMESION WELL GO- 8	Location SEC 8 T20 3 R 37 E U.L Sec Twp Rgs	
OPERATION T	ΓΟ BE PERFORMED: ☑ Tank Cleaning ☐ Sediment Oil Remova		2.
	Operator or Owner Representative authorizing work	CRAIG MAXIOZAL	
•	Date Work to be Performed 7-11-02		
	TANK CLEANING DATA Tank Number_w/	A Volume 500 BBL	
	Tank Type <u>FIBER</u> SEDIMENT OIL OR MISCELLANEOUS HY		
	Sediment Oil from: Pit Cellar	Other	
	MISCELLANEOUS OIL Tank Bottoms From: Pipeline Station	Crude Terminal Refinery Dther*	
	Catchings From: Gasoline Plant Gathering	Lines Salt Water Disposal System Other*	
	Pipeline Break Oil or Spill	·	
	*Other (Explain)		
DESTRUCTIO	5 miles D. E. OF ELLICE,	ner facility) <u> ろにいりみいCE PARAB</u> の ろいり い、ハ・、 Burning Pit Disposal Use on Roads or firewalls	Other
	Location of Destruction		
	Justification of Destruction		
CERTIFICATI	ION: (APPLICATION MAY BE MADE BY EITHER	OF THE FOLLOWING)	
	certify that the infomation above is true and complete to the		
	Owner	Transporter MALLA SKEY'S OILF I ELD SE	
	Ву	Address P.D. BOX 580, HOBAS, D. 4, 882	24/
	Title	Signature Lang 2 . Rend	
	Date	Title Field Righ. Date 7/	11/02
DIL CONSER	VATION DIVISION,	MARDIE DETERSON	
Approved By	7 / / .	MARIE PETERSON GEOLOGICAL / PETROLEUM TECHNICIAN Date TECHNICIAN	
COPY OF THIS I	FORM MUST BE ON LOCATION DURING TANK CLE	EANING, REMOVAL OF SEDIMENT OIL OR Santa Fe	
/ISCELLANEOUS	S HYDROCARBONS, AND MUST BE PRESENTED WI OUS HYDROCARBONS AT THE TREATING PLANT	ITH TANK BOTTOMS, SEDIMENT OIL File	
-v *4110つたけいいれんじ(OUS ITEMOCRATIONS AT THE INEATHOUGHT.	Operator	,

+ Submit 5 copies to Appropriate District Office DISTRICT I

State of New Mexico
Energy, Minerals and Natural Resources Depart

Form C-117 A Revised 4-1-91

P.O.Box 1980, Hobbs, NM 88241-1980 <u>DISTRICT II</u>

P.O. Drawer DD, Artesia, NM 88211-0719

OIL CONSERVATION DIVISION
P.O. Box 2088

DISTRICT III 1000 Rio Brazos Rd, Aztec, NM 87410

Santa Fe, New Mexico 87504-2088

PERMIT NO. 4-2501

Operator
Transporter (2)

TANK CLEANING, SEDIMENT OIL REMOVAL, TRANSPORTATION OF MISCELLANEOUS HYDROCARBONS AND DISPOSAL PERMIT Operator or Owner RICE OPERATION Address 121 W. TAYLOR HOBBS N. 4. 88265 Lease or Facility Name ENE SWI Well I-/ Location SECITIOSESSE OPERATION TO BE PERFORMED: Tank Cleaning Sediment Oil Removal Transportation of Miscellaneous Hydrocarbons Operator or Owner Representative authorizing work _____ 5 TAN BARK Date Work to be Performed_ TANK CLEANING DATA Tank Number Tank Type RED WOOD Volume Below Load Line SEDIMENT OIL OR MISCELLANEOUS HYDROCARBON DATA Pit Cellar Other Sediment Oil from: MISCELLANEOUS OIL Pipeline Station Crude Terminal Refinery Tank Bottoms From: Other* Catchings From: Gasoline Plant Gathering Lines Salt Water Disposal System Other Pipeline Break Oil or Spill *Other (Explain)_ Estimated Volume 230 Bbls. **VOLUME AND DESTINATION:** Field test volume of good oil (Not required prior to Division approval) Destination (Name and Location of treating plant or other facility) Sunhous Alkabo Sul 5 Miles D. E. DF EUNCE J.M. DESTRUCTION OF SEDIMENT OIL BY: Burning Pit Disposal Use on Roads or firewalls Other (Explain)_ Location of Destruction Justification of Destruction **CERTIFICATION:** (APPLICATION MAY BE MADE BY EITHER OF THE FOLLOWING) I hereby certify that the infomation above is true and complete to the best of my knowledge and belief. Transporter MACAASILLY S OIL FIFTA SERVICE JUC. Address P.D. Box 580, Hosbs, Du. 8824/ OIL CONSERVATION DIVISION MARIE PETERSON GEOLOGICAL / PETROLEUM Approved By DISTRIBUTION BY OCD Santa Fo A COPY OF THIS FORM MUST BE ON LOCATION DURING TANK CLEANING, REMOVAL OF SEDIMENT OIL OR MISCELLANEOUS HYDROCARBONS, AND MUST BE PRESENTED WITH TANK BOTTOMS, SEDIMENT OIL File OR MISCELLANEOUS HYDROCARBONS AT THE TREATING PLANT TO WHICH IT IS DELIVERED.

+ Submit 5 copies to Appropriate District Office **DISTRICT I**

P.O.Box 1980, Hobbs, NM 88241-1980

DISTRICT II P.O. Drawer DD, Artesia, NM 88211-0719

1000 Rio Brazos Rd, Aztec, NM 87410

State of New Mexico Energy, Minerals and Natural Resources Department

Form C-117 A Revised 4-1-91

Transporter (2)

OIL CONSERVATION DIVISION

P.O. Box 2088 Santa Fe, New Mexico 87504-2088

Operator or Owner_	Henry	Petro		Address_ <u>352</u> _	5 Andrew	5 Huy Su	11200 min
Lease or Facility Na	me Atno	TH RAMS-	2 NC+-F	Location	36	25	92
OPERATION T			,		U.L.	- Sec Twp Rg	ge.
01211110111			t Oil Removal	Transportation of Miscellaneo	₹' I		
	Operator or Owne	er Representative authorizi	ng work	ank Sch	<u>elby </u>		
	Date Work to be Po	erformed 7-8	-02		· · · · · · · · · · · · · · · · · · ·		
	TANK CLEA	NING DATA Tank Nu	mber ///67	5 Volume	300 4	celded	
	SEDIMENT O	Tank Typ DIL OR MISCELLAN	pe NEOUS HYDROCAR	Volume RBON DATA	e Below Load Line_		
	Sediment Oil from	m: Dit	Cellar Other				
	MISCELLAN Tank Bottoms Fr		Station Crude Term	ninal Refinery [Other*		
	Catchings From:	Gasoline Plant] Gathering Lines	Salt Water Disposal System	m Other	*	
	Pipeline Break O	il or Spill					
	*Other (Explain)						
					188.4		
		ne and Location of treatin	g plant or other facility)_	SUR DANG	(Not required prior to		
DESTRUCTION	ON OF SEDIM (Explain)	ENT OIL BY:	Burning	Pit Disposal	Use on Roads or	firewalls	Other
	Location of Desti	ruction					
	Justification of D	estruction					
			BY EITHER OF THE FO				•
	Owner		· van s	Transporter	aclasky	Oilfia	rel .
	Ву			Address	J BOX S	5801	0665 NI
	Title	District 11 and 100		Signature	Cenn 5,	remote	
	Date			Title	<u> </u>	Date	-8-02
OIL CONSER	VATION DIVI	SHON		MARIE PETERSON	me 18 A	MIL O	
Approved By	Maru	Telesson	Title GEO	LOGICAL / PETROL TECHNICIAN	EUM Date	TOUL U	O ZUUS .
A CODY OF THE	FORM MIST BE C		TANK CLEANDIC DE	EMOVAL OF SEDIMENT O	II OD	DISTRIBUTION Santa F	
MISCELLANEOUS	HYDROCARBON	IS, AND MUST BE PRES BONS AT THE TREATIN	SENTED WITH TANK I	BOTTOMS, SEDIMENT OIL	L OK	File	

+ Submit 5 copies to Appropriate District Office

DISTRICT I P.O.Box 1980, Hobbs, NM 88241-1980

DISTRICT II

P.O. Drawer DD, Artesia, NM 88211-0719

State of New Mexico Energy, Minerals and Natural Resources Department

Form C-117 A Revised 4-1-91

Santa Pe File

OIL CONSERVATION DIVISION

DISTRICT III		P.O. Box		1	1/ 2/10/10
1000 Rio Brazos Ro	I, Azec, NM 87410	Santa Fe, New Mexic	co 87504-2088	PERMIT NO.	-24769
TANK CLEA	NING, SEDIMENT OIL REMO	VAL, TRANSPORTATION OF	MISCELLANEOUS HYD	PROCARBONS AND DISPO	SAL PERMIT
Operator or Owner	Mewbourne Ope	/ & Company	Address_P.O.B	Cox 5270 Hob	bs Nm 88241
Lease or Facility Nam	. State F' Co	im #2	Location	29-195-	37 <i>€</i>
OPERATION TO) BE PERFORMED:			U.L. • Sec. • Tw	p Rgc.
	Tank Cleaning		ransportation of Miscellaneo	,	
	Operator or Owner Representative	authorizing work Mewbov	me of Compan	ny-Danny	
	Date Work to be Performed	6-27-02			
	TANK CLEANING DATA	Tank Number 3776	Volum	· 15-20 be	3/5
		Tank Type <u>200 Weld</u> ELLANEOUS HYDROCAR	BON DATA Volum	e 15-20 bl	-20 66/5
	Sediment Oil from:	Pit Cellar Dther			
	MISCELLANEOUS OIL Tank Bottoms From:	Pipeline Station	inal Refinery [Other*	•
·	Catchings From: Gasoline F	lant Gathering Lines G	Salt Water Disposal System	m 🗌 Other*	
	Pipeline Break Oil or Spill				
	Other (Explain)				
VOLUME AND	DESTINATION: Destination (Name and Location	Estimated Volume		est volume of good oil (Not required prior to Division apprior apprior to Division ap	Bbls.
DESTRUCTION	N OF SEDIMENT OIL B'	Z: Buming	Pit Disposal	Use on Roads or firewalls	Other
	Location of Destruction				
	Justification of Destruction				
		MADE BY EITHER OF THE FO	· ·		
	Owner		Transporter	19 Transports	, Inc.
	Ву		Address PC	1 Box 5/3 H	2665 Nm 880
	Tide		Signature	Kallare	
	Date		Title Mana	Date Date	6-27-02
OIL CONSERY	ATION DIVISION		MADIE DETEROOM	FAR ac	1 9 7 anna
Approved By	Taris Veter	DOM Title GEO	MARIE PETERSON LOGICAL / PETROL		N 2 7 2002
	' ' '	-	TECHNICIAN	מרצום	BUTION BY OCD

A COPY OF THIS FORM MUST BE ON LOCATION DURING TANK CLEANING, REMOVAL OF SEDIMENT OIL OR MISCELLANEOUS HYDROCARBONS, AND MUST BE PRESENTED WITH TANK BOTTOMS, SEDIMENT OIL

- Submit 5 copies to Appropriate District Office DISTRICT

P.O.Box 1980, Hobbs, NM 88241-1980

DISTRICTI P.O. Drawer DD, Artesia, NM 85211-0719

DISTRICT III 1000 Rio Brazos Rd, Aziec, NM 87410

State of New Mexico Energy, Münerals and Natural Resources Department

Form C-117 A Revised 4-1-91

OIL CONSERVATION DIVISION

P.O. Box 2088

Santa Fe. New Mexico 87504-2088

/ Operator | Transporter (2)

1200 100 1125 110, 1125 110 110 110 110 110 110 110 110 110 11	
TANK CLEANING, SEDIMENT OIL REMOVAL, TRANSPORTATION OF MISCELLANEOUS HYDROCARBONS AND DISPOSAL PERMIT	
Operation of Owner CHEVRON- TEXACO Address 2401 AVE. 30, Eunice	
Lasse of Facility Name CH. Wier A Battery Location Sec. 12 T205 R37E	
U.L Sec Twp Rge.	
OPERATION TO BE PERFORMED:	
Tank Cleaning	
Operator or Owner Representative authorizing work <u>ARNIE BAEZO</u>	
Date Work to be Performed TUNE 25, 2002	_
TANK CLEANING DATA Tank Number 100-943 Volume 750	
Tank Type Flat Bottom Volume Below Load Line 33-6/30111273	7
SEDIMENT OIL OR MISCELLANEOUS HYDROCARBON DATA Sediment Oil from: Pit Cellar Other Output O	
MISCELLANEOUS OIL Tank Bonoms From: Pipeline Station Crude Terminal Refinery Other Other	
Catchines From: Gasoline Plant Gatherine Lines G Salt Water Disposal System 🗷 Other 🛇	1,
Pipelline Break Oil or Spill Stroky Look	"
*Other (Explain) Stock Tonk	
VOLUME AND DESTINATION: Estimated Volume 130 Bbls. Field test volume of good oil Bbls.	
VOLUME AND DESTINATION: Estimated Volume / JO Bbis. Field test volume of good oilBbis. (Not prequired prior to Division approval)	
Destination (Name and Location of treating plant or other facility) Sundance Services INC.	
•	_
DESTRUCTION OF SEDIMENT OIL BY: Burning Pit Disposal Use on Roads or firewalls Other (Expiain)	
Location of Destruction	
Justification of Destruction	
<u>ERTIFICATION</u> : (APPLICATION MAY BE MADE BY EITHER OF THE FOLLOWING)	
I hereby certify that the information above is true and complete to the best of my knowledge and belief.	
OWNER CHEURON-TEXACO Transporer POOL TRUCKING CO.	_
By arnie Baeza Address 3221 West County Rd.	_
Tille COMPANY Rep. Signature France Finance	_
Date June 24, 2002 Tille Field Supervisor Date 10-24-02	٧.
MARIE PETERSON JUN 2 4 2002	
GEOLOGICAL/ PETHOLLOW	
TECHNICIAN DISTRUBUTION BY OCD	
COPY OF THIS FORM MUST BE ON LOCATION DURING TANK CLEANING, REMOVAL OF SEDIMENT OIL OR	
ISCELLANEOUS HYDROCARBONS, AND MUST BE PRESENTED WITH TANK BOTTOMS, SEDIMENT OIL R MISCELLANEOUS HYDROCARBONS AT THE TREATING PLANT TO WHICH IT IS DELIVERED.	

+ Submit 5 copies to Appropriate District Office

<u>DISTRICT I</u> P.O.Box 1980, Hobbs, NM 88241-1980

DISTRICT II

P.O. Drawer DD, Artesia, NM 88211-0719

DISTRICT III 1000 Rio Brazos Rd, Aztec, NM 87410

State of New Mexico Energy, Minerals and Natural Resources Dep

Form C-117 A Revised 4-1-91

OIL CONSERVATION DIVISION

P.O. Box 2088

Santa Fe, New Mexico 87504-2088

PERMIT NO. 1/ -2494

Operator Transporter (2)

	CICE OF ERATING	Address 121w. TAYLOR, HoBBS D.M. 88240
Lease or Facility Name		Location 5EC 33 T 10 3 R 3 6 E
OPERATION TO	BE PERFORMED:	U.L Sec Twp Rge.
01,=101,10	Tank Cleaning Sediment Oil Removal	Transportation of Miscellaneous Hydrocarbons
	Operator or Owner Representative authorizing work	COMAXWELL
	Date Work to be Performed 6-19-02	
	TANK CLEANING DATA Tank Number	Volume
	Tank Type LILANEOUS HYDROC	Volume Below Load Line
	Sediment Oil from: Pit Cellar Ot	ther
	MISCELLANEOUS OIL Tank Bottoms From: Pipeline Station Crude T	Ferminal Refinery Dther*
	Catchings From: Gasoline Plant Gathering Lines	Salt Water Disposal System Other*
	Pipeline Break Oil or Spill	
	*Other (Explain)	
	Destination (Name and Location of treating plant or other facility builts 1). E. OF Eurice AM.	ity) SUNDANCE PARABO SUND
DESTRUCTION	OF SEDIMENT OIL BY: Burning	Pit Disposal Use on Roads or firewalls Othe
	OF SEDIMENT OIL BY: Burning (Explain)	g Pit Disposal Use on Roads or firewalls Othe
	(Explain)	
CERTIFICATIO	(Explain) Location of Destruction Justification of Destruction N: (APPLICATION MAY BE MADE BY EITHER OF THE	E FOLLOWING)
CERTIFICATIO I hereby cer	(Explain) Location of Destruction Justification of Destruction N: (APPLICATION MAY BE MADE BY EITHER OF THE rufy that the infomation above is true and complete to the best of	E FOLLOWING) f my knowledge and belief.
CERTIFICATIO I hereby cer	(Explain) Location of Destruction Justification of Destruction N: (APPLICATION MAY BE MADE BY EITHER OF THE rtify that the infomation above is true and complete to the best of Owner	E FOLLOWING) f my knowledge and belief. Transporter MACLASKRY'S OILFIELD SERWEE I
CERTIFICATIO I hereby cer	(Explain) Location of Destruction Justification of Destruction N: (APPLICATION MAY BE MADE BY EITHER OF THE rtify that the infomation above is true and complete to the best of Owner By	E FOLLOWING) f my knowledge and belief. Transporter MALLASKEY'S OILFIELD SERWEE J. Address AD. AOXSBO, HORBS D. H. & B. B. B. C.
CERTIFICATIO I hereby cer	(Explain) Location of Destruction Justification of Destruction N: (APPLICATION MAY BE MADE BY EITHER OF THE ruify that the infomation above is true and complete to the best of Owner By Title	E FOLLOWING) If my knowledge and belief. Transporter MALLASKEY'S OILFIELD SERWEE TO Address A.D. BOX580, HORBS D.M. & B.24/ Signature Lagran J. R. L.
CERTIFICATIO I hereby cer	(Explain) Location of Destruction Justification of Destruction N: (APPLICATION MAY BE MADE BY EITHER OF THE ruify that the infomation above is true and complete to the best of Owner By Title Date	E FOLLOWING) If my knowledge and belief. Transporter MALLASKEY'S OILFIELD SERWEE J. Address AD. AOXSBO, HORBS D. H. & B. B. B. J.
CERTIFICATIO I hereby cer	Location of Destruction Justification of Destruction N: (APPLICATION MAY BE MADE BY EITHER OF THE rufy that the infomation above is true and complete to the best of Owner By Title Date	E FOLLOWING) If my knowledge and belief. Transporter MALASKEY'S OLLIELD SERVEE I Address AD. AOX580, April S. J. M. & B. 24/ Signature Lange J. R. 2002 MARIE PETERSON MARIE PETERSON
CERTIFICATIO I hereby cer	Location of Destruction Justification of Destruction N: (APPLICATION MAY BE MADE BY EITHER OF THE rufy that the infomation above is true and complete to the best of Owner By Title Date	E FOLLOWING) If my knowledge and belief. Transporter MALIASKEY'S OLLEGED SERVEE I Address AD. AOX580, Horass D. H. BERNINGE I Signature Lange A. R. D Title Field R. Date 6/19/02 MARIE PETERSON EOLOGICAL / PETROLEUM Date
CERTIFICATIO I hereby cer OIL CONSERVA	Location of Destruction Justification of Destruction N: (APPLICATION MAY BE MADE BY EITHER OF THE rufy that the infomation above is true and complete to the best of Owner By Title Date	E FOLLOWING) If my knowledge and belief. Transporter MALIASKRY'S OLLHAND SERVEE I Address AD. AOX580, Hp. B.S. J. H. B.S. J. Signature Land A. R. D. Title Field L. D. MARIE PETERSON EOLOGICAL / PETROLEUM Date TECHNICIAN DISTRIBUTION BY OCD

1000 Rio Brazos Rd, Aztec, NM 87410

DISTRICT III

Form C-117 A Revised 4-1-91

Transporter (2)

OIL CONSERVATION DIVISION

P.O. Box 2088

Santa Fe, New Mexico 87504-2088

PERMIT NO. # 24895

Operator or Owner RICE OPERATING	Address 1224, TAYLOR, HO BBS, N.M. 8824/
Lease or Facility Name EME SWO Well R-33	Location 5EC 33 7195 & 37 E
OPERATION TO BE PERFORMED:	U.L Sec Twp Rge.
Tank Cleaning	Transportation of Miscellaneous Hydrocarbons
Operator or Owner Representative authorizing work	PAIL MAYWE!
Date Work to be Performed 5-30-02	
TANK CLEANING DATA Tank Number 1/A	Volume / 400 BBL - 2500 BBL
Tank Type <u>FIBIRGA</u> SEDIMENT OIL OR MISCELLANEOUS HYDE	
Sediment Oil from: Pit Cellar	Other
MISCELLANEOUS OIL Tank Bottoms From: Pipeline Station Cr.	ude Terminal 🔲 Refinery 🔲 Other*
Catchings From: Gasoline Plant Gathering Line	es Salt Water Disposal System Other*
Pipeline Break Oil or Spill	
*Other(Explain)	•
Destination (Name and Location of treating plant or other for the state of the stat	(Not required prior to Division approval) facility) SUNDAWE PARABO SUND
DESTRUCTION OF SEDIMENT OIL BY: Bur (Explain)	ming Pit Disposal Use on Roads or firewalls Other
Location of Destruction	
Justification of Destruction	
CERTIFICATION: (APPLICATION MAY BE MADE BY EITHER OF	
CERTIFICATION: (APPLICATION MAY BE MADE BY EITHER OF I hereby certify that the infomation above is true and complete to the be	est of my knowledge and belief.
CERTIFICATION: (APPLICATION MAY BE MADE BY EITHER OF I hereby certify that the infomation above is true and complete to the be	est of my knowledge and belief.
CERTIFICATION: (APPLICATION MAY BE MADE BY EITHER OF I hereby certify that the infomation above is true and complete to the be Owner	est of my knowledge and belief. Transporter MACLA SKEY'S OILFIELD SERVICE IN Address R.O. BOX 580, HOBBS D.M. 88241
CERTIFICATION: (APPLICATION MAY BE MADE BY EITHER OF I hereby certify that the infomation above is true and complete to the be Owner	Transporter MACLASKEY'S OILFIELD SERVICE IN Address P.O. BOX 580, HOBBS, D.M. 8824/ Signature Hand D. Rand
CERTIFICATION: (APPLICATION MAY BE MADE BY EITHER OF I hereby certify that the infomation above is true and complete to the be Owner	Transporter MACLASKEY'S OILFIELD SERVICE IN Address P.D. BOY 580, HDBAS, J. 4. 88241 Signature Harry D. Rand
CERTIFICATION: (APPLICATION MAY BE MADE BY EITHER OF I hereby certify that the infomation above is true and complete to the be Owner	Transporter MALASKEY'S OILFIELD SERVICE TO Address P. Box 580, Hobbs J. M. 8824/ Signature Hours Date 5/29/02 MARIE PETERSON CEOLOGICAL A PETERSON CEOLOGICAL A PETERSON
CERTIFICATION: (APPLICATION MAY BE MADE BY EITHER OF I hereby certify that the infomation above is true and complete to the be Owner	Transporter MALASKEY'S OILFIELD SERVICE TO Address R.O. BOX 580, HOBBS, J.M. 8824/ Signature Harry D. Roy Date 5/39/01 MARIE PETERSON GEOLOGICAL / PETROLEUM
CERTIFICATION: (APPLICATION MAY BE MADE BY EITHER OF I hereby certify that the infomation above is true and complete to the be Owner	Transporter MULASKEY'S OLF IELD SERVICE TO Address PO BOX 580, HOBBS J.M. 989.41 Signature Title Field P. Date 5/39/01 MARIE PETERSON GEOLOGICAL / PETROLEUM TECHNICIAN DISTRIBUTION BY OCD Santa Fe

DISTRICT I

P.O.Box 1980, Hobbs, NM 88241-1980

DISTRICT II

P.O. Drawer DD, Artesia, NM 88211-0719

DISTRICT III 1000 Rio Brazos Rd, Aztec, NM 87410

State of New Mexico Tgy, Minerals and Natural Resources Department

Form C-117 A Revised 4-1-91

Transporter (2)

OIL CONSERVATION DIVISION

P.O. Box 2088

Santa Fe, New Mexico 87504-2088

PERMIT NO. 4-24874

Operator or Owner_	RICE OFERATING	Address 181W. TAYLOR	BBS N.M. 88 140
Lease or Facility Na	ame ABO SWA Well F-31		
OPERATION 1	TO BE PERFORMED:		U.L Sec Twp Rge.
	💢 Tank Cleaning 🗌 Sediment Oil Removal	Transportation of Miscellaneous Hydrocarbo	ons
	Operator or Owner Representative authorizing work		
	Date Work to be Performed 5-28-0		
	TANK CLEANING DATA Tank Number 20/A	Volume <i>500</i>	BBL
	Tank Type FIBIRIAL SEDIMENT OIL OR MISCELLANEOUS HYDRO		ine 33<i>BBL\$</i>
	Sediment Oil from: Pit Cellar	Other	
	MISCELLANEOUS OIL Tank Bottoms From: Pipeline Station Crud	le Terminal 🔲 Refinery 🔲 Other*	
	Catchings From: Gasoline Plant Gathering Lines	Salt Water Disposal System	Other*
	Pipeline Break Oil or Spill		
	*Other (Explain)		
DECERTION	Destination (Name and Location of treating plant or other fa	ч.	
DESTRUCTIO	ON OF SEDIMENT OIL BY: Burn (Explain)		ads or firewalls Other
	Location of Destruction		
	Justification of Destruction		
	TION: (APPLICATION MAY BE MADE BY EITHER OF T certify that the infomation above is true and complete to the bes	•	
	Owner	Transporter MACLASKLY'S C	OLLHELD SERVICE INC.
	Ву	Address P.O. BOX 580, 1	40 ABS, D. M. 8824/
	Title	Signature 1	. Red
	Date	Title Field Rep.	Date 5/29/02
	VATION DIVISION	MARIE PETERSON	MAY 28 20015
Approved By	Title_	GEOLOGICAL / PETROLEUM Da TECHNICIAN	ue
		TECHNICIAN	DISTRIBUTION BY OCD

+ Submit 5 copies to Appropriate District Office **DISTRICT I**

P.O.Box 1980, Hobbs, NM 88241-1980

DISTRICT II P.O. Drawer DD, Artesia, NM 88211-0719

DISTRICT III 1000 Rio Brazos Rd, Aztec, NM 87410

State of New Mexico Energy, Minerals and Natural Resources Department

Form C-117 A Revised 4-1-91

Transporter (2)

OIL CONSERVATION DIVISION

2040 Pacheco St.

Santa Fe, NM 87505 PERMIT NO. H-24822

TANK CLE	EANING, SEDIMENT OIL REMOVAL, TRANSPORTATION OF MISCELLANEOUS HYDROCARBONS AND DISPOSAL PERMIT
Operator or Owner_	Capataz Operatina Address PO Box 10549 Midland Tx 797
Lease or Facility Nat	S W Tan 2 22
-	U.L Sec Twp Rge.
OPERATION 1	「O BE PERFORMED: ☐ Tank Cleaning ☐ Sediment Oil Removal ☐ Transportation of Miscellaneous Hydrocarbons
	Operator or Owner Representative authorizing work SCOTT DOUIS
	5 - 7 2 2
	TANK CLEANING DATA Tank Number Welled Volume 300 BW
	Tank Type F/a Volume Below Load Line SEDIMENT OIL OR MISCELLÁNEOUS HYDROCARBON DATA
	Sediment Oil from: Pit Cellar Other
	MISCELLANEOUS OIL Tank Bottoms From: Pipeline Station Crude Terminal Refinery Other*
	Catchings From: Gasoline Plant Gathering Lines Salt Water Disposal System Other*
	Pipeline Break Oil or Spill
	*Other (Explain)
VOLUME ANI	DESTINATION: Estimated Volume Bbls. Field test volume of good oil Bbls. (Not required prior to Division approval) Destination (Name and Location of treating plant or other facility) Sun Direct
DESTRUCTIO	ON OF SEDIMENT OIL BY: Burning Pit Disposal Use on Roads or firewalls Other (Explain)
	Location of Destruction
	Justification of Destruction
	TON: (APPLICATION MAY BE MADE BY EITHER OF THE FOLLOWING) Owner
OH GONGER	
OIL CONSER	WATION DIVISION MARIE PETERSON MAY 0 7 2002
Approved By	Title GEOLOGICAL / PETROLEUM Date TECHNICIAN DISTRIBUTION BY OCD
A CODY OF THE	FORM MUST BE ON LOCATION DURING TANK CLEANING, REMOVAL OF SEDIMENT OIL OR
MISCELLANEOUS	S HYDROCARBONS, AND MUST BE PRESENTED WITH TANK BOTTOMS, SEDIMENT OIL OUS HYDROCARBONS AT THE TREATING PLANT TO WHICH IT IS DELIVERED.

+ Submit 5 copies to Appropriate District Office

<u>DISTRICT I</u>

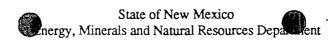
P.O.Box 1980, Hobbs, NM 88241-1980

<u>DISTRICT II</u>

P.O. Drawer DD, Artesia, NM 88211-0719

1000 Rio Brazos Rd, Aztec, NM 87410

DISTRICT III



Form C-117 A Revised 4-1-91

OIL CONSERVATION DIVISION

2040 Pacheco St.

Santa Fe, NM 87505

File

Operator
Transporter (2)

TANK CLE	ANING, SEDIMENT OIL REMOVAL, TRANSPORTATI	ION OF MISCELLANEOU	JS HYDROCARBONS AND	DISPOSAL PERMIT
Operator or Owner_	Saga	Address 2	121 French Dr. b	Jobbs um 88240
Lease or Facility Nan	\wedge \vee \vee \wedge \wedge	Loo	cation Scc 1 ~ T175	
ODED ATION TO	O BE PERFORMED:		U.L 8	Sec Twp Rge.
OFERATION I	Tank Cleaning Sediment Oil Removal	Transportation of Mis	sœllaneous Hydrocarbons	
	Operator or Owner Representative authorizing work	dney hone	· \	
	Date Work to be Performed 4-11-02	J)	
	TANK CLEANING DATA Tank Number A1 C-	1	Volume 750 B	ld
	Tank Type fi berc		Volume Below Load Line	
	SEDIMENT OIL OR MISCELLANEOUS HYDR	OCARBON DATA	0	
	Sediment Oil from: Pit Cellar	Other		·
	MISCELLANEOUS OIL Tank Bottoms From: Pipeline Station Crue	de Terminal 🔲 Refiner	y	
	Catchings From: Gasoline Plant Gathering Line	s Salt Water Dispos	al System 🔲 Other*	
	Pipeline Break Oil or Spill			
	*Other (Explain)		·	
<u>VOLUME ANI</u>	DESTINATION: Estimated Volume 20 Destination (Name and Location of treating plant or other fa	8 1	Field test volume of good oil (Not required prior to D	
DESTRUCTIO	N OF SEDIMENT OIL BY: Bur (Explain)	ning Pit Dispos	sal Use on Roads or f	irewalls
	Location of Destruction			
	Justification of Destruction			
	ION: (APPLICATION MAY BE MADE BY EITHER OF certify that the infomation above is true and complete to the be		ief.	
	Owner	Transporte	er Maclaskey O	ilfield Service
	Ву	Address_	PO Box 580	14583 MU 2019 b
	Title	Signature	Menn Brows	b
	Date	Title_5	wles Rep	Date <u>\\-11-02</u>
OIL CONSERV	VATION DIVISION		,	
	Anda hilliams Title	mgno anal	Date	4/11/02
11 J 12 - 3.				DISTRIBUTION BY OCD
A COPY OF THIS F	FORM MUST BE ON LOCATION DURING TANK CLEAN	ING. REMOVAL OF SEDI	MENT OIL OR	Santa Fe

MISCELLANEOUS HYDROCARBONS, AND MUST BE PRESENTED WITH TANK BOTTOMS, SEDIMENT OIL

OR MISCELLANEOUS HYDROCARBONS AT THE TREATING PLANT TO WHICH IT IS DELIVERED.

+ Submit 5 copies to Appropriate District Office **DISTRICT I**

P.O.Box 1980, Hobbs, NM 88241-1980

DISTRICT II P.O. Drawer DD, Artesia, NM 88211-0719

DISTRICT III 1000 Rio Brazos Rd, Aztec, NM 87410

State of New Mexico hergy, Minerals and Natural Resources Depal

Form C-117 A Revised 4-1-91

Transporter (2)

OIL CONSERVATION DIVISION

2040 Pacheco St.

Santa Fe, NM 87505 PERMIT NO 1/24686

Date	TANK CLE	ANING, SEDIMENT OIL REMOVAL, TRANSPORTATION OF MISCELLANEOUS HYDROCARBONS AND DISPOSAL PERMIT
Location 33 18 36 UL - Sec Twp - Rgc.	Operator or Owner	Bosin Alliance Address PO Box 1378, Hobbs NA
COPERATION TO BE PERFORMED: Sediment Oil Removal Transportation of Miscellaneous Hydrocarbons	•	5 = 0 #1
Tank Cleaning Sodiment Oil Removal Transportation of Miscellancous Hydrocarbons	OPERATION T	,
Date Work to be Performed	OI LIGHTION I	<i>1</i>
TANK CLEANING DATA Tank Number Volume Volume Volume Below Load Line SEDIMENT OIL OR MISCELLANEOUS HYDROCARBON DATA Sediment Oil from: Pit Ceilar Other MISCELLANEOUS OIL Tank Bottoms From: Pipeline Station Crude Terminal Refinery Other* Catchings From: Gastoline Plant Gathering Lines Salt Water Disposal System Other* Pipeline Break Oil or Spill **Other (Explain) Other		Operator or Owner Representative authorizing work Augo Daegle
Tank Type SEDIMENT OIL OR MISCELLANEOUS HYDROCARBON DATA Sediment Oil from: Pit Callar Other MISCELLANEOUS OIL Tank Bottoms From: Pipcline Station Crude Terminal Refinery Other* Catchings From: Gasoline Plant Gathering Lines Salt Water Disposal System Other* Pipcline Break Oil or Spill *Other (Explain) POLIUME AND DESTINATION: Estimated Volume 30 Bbls. Field test volume of good oil (Name and Location of treating plant or other facility) Destination (Name and Location of treating plant or other facility) DESTRUCTION OF SEDIMENT OIL BY: Burning Pit Disposal Use on Roads or firewalls Other (Explain) Location of Destruction Justification of Destruction CERTIFICATION: (APPLICATION MAY BE MADE BY EITHER OF THE FOLLOWING) Thereby certify that the infomation above is true and complete to the best of my knowledge and belief. Owner Transporter Machalane Date Da		Date Work to be Performed 3-21-02
SEDIMENT OIL OR MISCELLANEOUS HYDROCARBON DATA Sediment Oil from:		TANK CLEANING DATA Tank Number
MISCELLANEOUS OIL Tank Bottoms From: Pipeline Station Crude Terminal Refinery Other* Catchings From: Gasoline Plant Gathering Lines Salt Water Disposal System Other* Pipeline Break Oil or Spill *Other (Explain) *Other (Explain) *OULUME AND DESTINATION: Estimated Volume 30		
Tank Bottoms From: Pipeline Station Crude Terminal Refinery Other* Catchings From: Gasoline Plant Gathering Lines Salt Water Disposal System Other* Pipeline Break Oil or Spill **Other(Explain) **Other(Explain) **Other(Explain) Destination (Name and Location of treating plant or other facility) Destination (Name and Location of treating plant or other facility) Destination (Name and Location of treating plant or other facility) Destination (Name and Location of treating plant or other facility) Destination Of SEDIMENT OIL BY: Burning Pit Disposal Use on Roads or firewalls Other (Explain) Location of Destruction Justification of Destruction CERTIFICATION: (APPLICATION MAY BE MADE BY EITHER OF THE FOLLOWING) Thereby certify that the infomation above is true and complete to the best of my knowledge and belief. Owner Transponter Machine Date		Sediment Oil from: Pit Cellar Other
Pipeline Break Oil or Spill *Other (Explain) *Other (Explain) Destination (Name and Location of treating plant or other facility) Destination (Name and Location of treating plant or other facility) Destination (Name and Location of treating plant or other facility) Destination (Name and Location of treating plant or other facility) Destination (Name and Location of treating plant or other facility) Destination (Name and Location of treating plant or other facility) Destination (Name and Location of treating plant or other facility) Destination (Name and Location of treating plant or other facility) Destination (Name and Location of treating plant or other facility) Destination (Name and Location of treating plant or other facility) Destination (Name and Location of treating plant or other facility) Destination (Name and Location of treating plant or other facility) Destination (Name and Location of treating plant or other facility) Destination (Name and Location of treating plant or other facility) Destination (Name and Location of treating plant or other facility) Destination (Name and Location of treating plant or other facility) Destination (Name and Location of treating plant or other facility) Destination (Name and Location of treating plant or other facility) Destination (Name and Location of treating plant or other facility) Destination (Name and Location of treating plant or other facility) Destination (Name and Location of treating plant or other facility) Destination (Name and Location of treating plant or other facility) Destination (Name and Location of treating plant or other facility) Destination (Name and Location of treating plant or other facility) Destination (Name and Location of treating plant or other facility) Destination (Name and Location of treating plant or other facility) Destination (Name and Location of treating plant or other facility) Destination (Name and Location of treating plant or other facility) Destination (Name and Location of treating plant		
Other (Explain) Destination (Name and Location of treating plant or other facility) Destination (Name and Location of treating plant or other facility) Destination (Name and Location of treating plant or other facility) Destination (Name and Location of treating plant or other facility) Destination (Name and Location of treating plant or other facility) Destination (Name and Location of treating plant or other facility) Destination (Name and Location of treating plant or other facility) Destination (Name and Location of treating plant or other facility) Destination (Name and Location of treating plant or other facility) Destination (Name and Location of treating plant or other facility) Destination (Name and Location of treating plant or other facility) Destination (Name and Location of treating plant or other facility) Destination (Name and Location of treating plant or other facility) Destination (Name and Location of treating plant or other facility) Destination (Name and Location of treating plant or other facility) Destination (Name and Location of treating plant or other facility) Destination (Name and Location of treating plant or other facility) Destination (Name and Location of treating plant or other facility) Destination (Name and Location of treating plant or other facility) Destination (Name and Location of treating plant or other facility) Destination (Name and Location of treating plant or other facility) Destination (Name and Location of treating plant or other facility) Destination (Name and Location of treating plant or other facility) Destination (Name and Location of treating plant or other facility) Destination (Name and Location of treating plant or other facility) Destination (Name and Location of treating plant or other facility) Destination (Name and Location of treating plant or other facility) Destination (Name and Location of treating plant or other facility) Destination (Name and Location of treating plant or other facility) Destination (Name and Locat		Catchings From: Gasoline Plant Gathering Lines Salt Water Disposal System Other
Destination (Name and Location of treating plant or other facility) Destination (Name and Location of treating plant or other facility) Destination (Name and Location of treating plant or other facility) Destination (Name and Location of treating plant or other facility) Destination (Name and Location of treating plant or other facility) Destination (Name and Location of treating plant or other facility) Destination (Name and Location of treating plant or other facility) Destination (Name and Location of treating plant or other facility) Destination (Name and Location of treating plant or other facility) Destination (Name and Location of treating plant or other facility) Destination (Name and Location plant or other facility) Destination plant or other facility) Destination of Destruction Note of Destination plant or other facility) Destination plant or other facility Destination of Destruction Note on Roads or firewalls Other (Explain) Location of Destruction Destination of Destruction Destination plant or other facility) Destination of Destruction plant or other facility Destination of Destruction plant or other facility Destination provided plant or other facility Destination of Destruction plant or other facility Destination of Destruction plant or other facility Destination of Destruction Note of Destination plant or other facility Destination plant or other facility Destination plant or other plant or other plant or other plant or other plan		Pipeline Break Oil or Spill
DESTRUCTION OF SEDIMENT OIL BY: Burning		*Other(Explain)
DESTRUCTION OF SEDIMENT OIL BY: Burning		
(Explain) Location of Destruction Justification of Destruction CERTIFICATION: (APPLICATION MAY BE MADE BY EITHER OF THE FOLLOWING) I hereby certify that the infomation above is true and complete to the best of my knowledge and belief. Owner Transporter Address Date Title Signature MARIE PETERSON TITLE MARIE PETERSON TECHNICIAN Date Distribution by OCD Septa Fe Distribution by OCD Septa Fe Distribution by OCD Septa Fe Septa Fe Septa Fe Distribution by OCD Septa Fe	DESTRUCTIO	Destination (Name and Location of treating plant or other facility) Sundance Services
Justification of Destruction CERTIFICATION: (APPLICATION MAY BE MADE BY EITHER OF THE FOLLOWING) Thereby certify that the infomation above is true and complete to the best of my knowledge and belief. Owner By Address Transporter By Address Signature Date Date Date Date Title GEOLOGICAL / PETROLEUM TECHNICIAN Date DISTRIBUTION BY OCD Santa Fe	·	
Transporter Owner Transporter By Address Title Date Title Date Title GEOLOGICAL / PETROLEUM Title Title Title GEOLOGICAL / PETROLEUM TECHNICIAN Date Distribution by ocd Sable Fe Significant Date Title Distribution by ocd Sable Fe Sable Fe		Location of Destruction
Transporter Maria the infomation above is true and complete to the best of my knowledge and belief. Owner Transporter Maria Collicia Coll		Justification of Destruction
Owner Transporter Maclasker Office of Address PO Box 580, Nablas MM 8829 Title Signature Branch Date Date 3-21-00 MARIE PETERSON GEOLOGICAL / PETROLEUM Title GEOLOGICAL / PETROLEUM TECHNICIAN A COPY OF THIS FORM MUST BE ON LOCATION DURING TANK CLEANING, REMOVAL OF SEDIMENT OIL: OR TO THE SALTA FE		
Address PO Box 580, Nabbs MRE29 Title Signature Brack Date Title Date 3-21-02 MARIE PETERSON Approved By Title GEOLOGICAL / PETROLEUM TECHNICIAN A COPY OF THIS FORM MUST BE ON LOCATION DURING TANK CLEANING, REMOVAL OF SEDIMENT OIL: OR SADIA FE	I hereby	10.00
Date Date Title Date Title Date Title Date Dat		
Date		
Approved By MARIE PETERSON Approved By Title GEOLOGICAL / PETROLEUM TECHNICIAN A COPY OF THIS FORM MUST BE ON LOCATION DURING TANK CLEANING, REMOVAL OF SEDIMENT OIL OR Santa Fe		
Approved By Title GEULOGICAL / ETHOLLOW Date TECHNICIAN Date DISTRIBUTION BY OCD A COPY OF THIS FORM MUST BE ON LOCATION DURING TANK CLEANING, REMOVAL OF SEDIMENT OIL OR Santa Fe		
Approved By Title GEULOGICAL / ETHOLLOW Date TECHNICIAN Distribution by OCD A COPY OF THIS FORM MUST BE ON LOCATION DURING TANK CLEANING, REMOVAL OF SEDIMENT OIL OR Santa Fe	OIL CONSERV	MARIE PETERSON IMAR 2 1 2002
A COPY OF THIS FORM MUST BE ON LOCATION DURING TANK CLEANING, REMOVAL OF SEDIMENT OIL OR Santa Fe	Approved By	THE DEVELOPMENT THE DEVELOPMEN
COPT OF THIS FURNITIONS BE ON LOCATION DOMING TAINA CLEANING, REMOVAL OF SEDIMENT OF OR	•	
MISCELLANEOUS HYDROCARBONS, AND MUST BE PRESENTED WITH TANK BOTTOMS, SEDIMENT OIL OR MISCELLANEOUS HYDROCARBONS AT THE TREATING PLANT TO WHICH IT IS DELIVERED.	MISCELLANEOUS	HYDROCARBONS, AND MUST BE PRESENTED WITH TANK BOTTOMS, SEDIMENT OIL DUS HYDROCARBONS AT THE TREATING PLANT TO WHICH IT IS DELIVERED.

DISTRICT II

P.O. Drawer DD, Anesia, NM 88211-0719
DISTRICT III
1000 Rio Brazos Rd, Aziec, NM 87410

OIL CONSERVATION DIVISION P.O. Box 2088 Santa Fe, New Mexico 87504-2088

PERMIT NO. A - 13408

TANK CLEANING, SEDIMENT OIL REMOVAL, TRANSPORTATION OF MISCELLANEOUS HYDROCARBONS AND DISPOSAL PERMIT

	Conaca	44- 921 W. 59ng	er, Hobbs IVM 882
Operator or Owner_	PCA Junction	Location Sec 11	T205 R30E
			U.L Sec Twp Rge.
OPERATION T		portation of Miscellaneous Hydrocar	bons -
	Operator or Owner Representative authorizing work 500th	pecler	
	Date Work to be Performed 5-1-02		
•	TANK CLEANING DATA Tank Number #14076 & # 171	95 Volume 2 10	bbl Each
	Tank Type Steel - welded.	Volume Below Load	11.ine 32343678970
	Sediment Oil from: Pit Cellar Other		(Se MA 5005
		4	Hine 12345678970 RECEIVED ARTESIA CON OCD - ARTESIA
		Water Disposal System	Other Co.
	Pipeline Break Oil or Spill	ve Kolooviaa Da	SZZZZZZZZZZZZZZZZZZZZZZZZZZZZZZZZZZZZZ
	*Other (Rixplain) Serve as gransport FOT DID not Enter Tank	TANK CIETHING, HAL	H Tank Darress,
DEFINITION TO BE PERFORMED: Tank Cleaning Sediment Oil Removal Transportation			
	Destination (Name and Location of treating plant or other facility) 5 4 H	Montes Services INC	d folion has Divisions algorated) C. FO FOX 1737
DESTRUCTION		Pit Disposal [] Use on Re	oads or firewalls 📋 Other
	Location of Destruction		
	Justification of Destruction		
	** *	lades and bellef	
	Owner	Transporter Key Eners	y services, INC
	Dy	Address PO BOX 127	carlshad, IVM 88220
	Tide	Signature Sta D	carlshed, IVM 88220
•	Date	Tide	Date 5-2-02
IL CONSERY			
pproved By	Me Sion Title Cl	ok sidec.	Jale
V	(U	טוג ואופעדוטוו פין טכט
	ORM MUST BE ON LOCATION DURING TANK CLEANING, REMOV		Souta Fe
	HYDROCARBONS, AND MUST BE PRESENTED WITH TANK BOTTO US HYDROCARBONS AT THE TREATING PLANT TO WHICH IT IS I		File Operator
			Transporter (2)

DISTRICT

DISTRICT III

PAGE 02/02 FAUL

Oct 23 01 11:46a

T Substit I septes to Appropriate District Calico DISTRICT | P.O.Bux 1980, Hubbs, NM \$8241-1980

P.Q. Drewer DD. Artesia. NM 85211-0719

Company Of Texas

SIZE Of New Mexico Energy, Minerals and Natural Resources Department

OIL CONSERVATION DIVISION

P.O. Box 2088

Rovised 4-1-91

/ File 1 Opere 181 Fransporter (21

Form C-117 A

1000 Rie Brazze R. d. Azier, NM 87410	Sand Fe, New Mexico 87504-2088 FERMIT NO.#-13207	
TANK CLEANING, BEDIMENT OIL REMOV	AL TRANSPORTATION OF MISCELLANEOUS HYDROCARBONS AND DISPOSAL PERMIT	
Cremoror Owner Phillips Det		
Lasse or Feetly Name LIVINGTON Ride	Battery Location Sec. 1-T225 R308	
OPERATION TO BE PERFORMED:	U.L Sez Twp Ago.	
Operator or Owner Representatives	nhorizing work January law	
Date Wark to be Purplement		
TANK CLEANING BATA T	ank Number H-134 4 Volume	
SEDEMENT OIL OR MISCE	LIANEOUS HYDROCARRONDATA Volume Helow Lood Line Look Line	
Sediment Oil from:	L Cellor M Other	
Tank Bonson, From: P	poline Station 🔲 Coude Termina) 🛄 Relinary 🍱 Other	
Cauchings From: 🔲 Graphina Pla	u 🔲 Gauhoring Lines 🤲 Sali Water Dispesal System 🔣 Other	
Pipaline Brack Oil or Spill 🔲		
*Other (Explain)	ROUTINE Cleaning	
Destination (Nume and Location of	reased Volume 130 Bhis. Field test volume of good of Bbis. Receiving plant or other (soffiny) State Dates	
DESTRUCTION OF SEDIMENT OIL BY:	Burning : Pie Disposal : Use an Reads or firewells : Other	~
Location of Description		_
lusuification of Destroyation		<u>.</u>
I hereby coreity that the information above it that	ADEBY ETHICK OF THE POLLOWING)	
Owner Phillips Potro		÷
Tile Donathay Rel	Address 322 10 County Box S	-
Dair 10/23/01	Tide Field Se Regular Day 10/23	-
IL CONSERVATION BIVISION proved By Velson	Tide Cluk Apec. Doin 4-8-09	-
COPY OF THIS FORM MUST BE ON LOCATION DU SCELLANEOUS RYDROCARBONS, AND MUST BE MESCELLANEOUS HYDROCARDONS AT THE TR	RING TANK CLEANING, REMOVAL OF SEDMENT OF OR PRESENTED WITH TANK HOTTOMS, SEDMENT OIL A TING PLANT TO WINCH IT IS DELIVERED.	

District I , 1625 Nt French Dt., Hobbs, NM 88240 District II 811 South First, Artesia, NM 88210 District III 1000 Rio Brazos Road, Aztec, NM 87410 District IV 2040 South Pacheco, Santa Fe, NM 87505

State of New Mexico Energy Minerals and Natural Resources

Oil Conservation Division 2040 South Pacheco Santa Fe, NM 87505

Submit 5 Copies to opriate District Office

Transporter (2)

TANK CLEANING, SEDIMENT OIL REMOVAL, TRANSPORTATION OF MISCELLANEOUS HYDROCARBONS AND DISPOSAL PERMIT
Operator or Owner Phillips Petroleum Co Address HO. 60 Box 66 Lavington Nm
Lease or Facility Name Livingston Ridge BATT Location Sec 1- T225. R 30 E
OPERATION TO BE PERFORMED: Tank Cleaning Sediment Oil Removal Transportation of Miscellaneous Hydrocarbons
Operator or Owner Representative authorizing work Done: Rosp
TANK CLEANING DATA Tank Number H 1347 Volume 300 BBI TOOK
Tank Type Flat Bottom Welded Volume Below Load Line W" SEDIMENT OIL OR MISCELLANEOUS HYDROCARBON DATA O30 31 - 12.3
Sediment Oil from: Pit Cellar Other
Tank Type Flat Bottom Welcod SEDIMENT OIL OR MISCELLANEOUS HYDROCARBON DATA Sediment Oil from: Pit Cellar Other MISCELLANEOUS OIL Tank Bottoms From: Pipeline Station Crude Terminal Refinery Other Catchings From: Gasoline Plant Gathering Lines Salt Water Disposal System Other Pipeline Break Oil or Spill *Other (Explain)
Catchings From: Gasoline Plant Gathering Lines Salt Water Disposal System Other
Pipeline Break Oil or Spill
*Other (Explain) VOLUME AND DESTINATION: Estimated Volume 1.24 Phile Field and the Property of the Property o
VOLUME AND DESTINATION: Estimated Volume 125 Bbls. Field test volume of good oil Bbls.
Destination (Name and Location of treating plant or other facility) Sundance Disposal DESTRUCTION OF SEDIMENT OIL BY: Burning Pit Disposal Use on Roads or firewalls Other
(Explain)
Location of Destruction
Justification of Destruction
CERTIFICATION: (APPLICATION MAY BE MADE BY BITHER OF THE FOLLOWING) hereby certify that the information above is true and complete to the best of my knowledge and belief.
Owner Phillips Petroleum Co Transporter Pool Company
By Dane: 1 Rosa . Address 3221 west on Rd Hobbs Non
Title Company Rep Signature Sola Mara Ocs
Date 10.22.01 Tide Supervisor Date 10.22.01
Approved By Title PES Date Date
DISTRIBUTION BY OCD
COPY OF THIS FORM MUST BE ON LOCATION DURING TANK CLEANING, REMOVAL OF SEDIMENT OIL OR IISCELLANEOUS HYDROCARBONS, AND MUST BE PRESENTED WITH TANK BOTTOMS, SEDIMENT OIL OR IISCELLANEOUS HYDROCARBONS AT THE TREATING PLANT TO WHICH IT IS DELIVERED. Operator

P.O. Drawer DD, Anesia, NM 88211-0719

DISTRICT II

DISTRICT III

State of New Mexico Engy, Minerals and Natural Resources Department

Form C-117 A Revised 4-1-91

Transporter (2)

OIL CONSERVATION DIVISION

P.O. Box 2088

PERMIT NO. # _ 24669

1000 Rio Brazos F	Rd, Aztec, NM 87410)	Santa Fe, New 1	Mexico 87504-208	38	PERMIT	`NO. <u>//_</u>	-24	667
TANK CLE		_		N OF MISCELLANE					IT /
Operator or Owner_	Yntes,	Petrolon		Address/	05 50	with 4	A 88	210	
Lease or Facility Nar	ne_SWA	5WD			Location			33	Lea
OPERATION T	O BE PERFORM	ÆD:				U.L.	Sec Twp	Rge.	
	Tank C	_	•	Transportation of		Hydrocarbons			
	_	_		KE BAR.	rett				
	Date Work to be Per	formed $3-/6$	2-02						
	TANK CLEAN	ING DATA Tank N	lumber		Volume	750			
	SEDIMENT O	Tank T I L OR MISCELLA	Type <u>Fiber</u> NEOUS HYDRÓ		Volume Be	clow Load Line_	66		
	Sediment Oil from	: Dit	Cellar C	Other					
	MISCELLANE Tank Bottoms Fro		ne Station 🔲 Crude	Terminal Refi	inery 🗌	Other*			
	Catchings From:	Gasoline Plant	Gathering Lines	Salt Water Dis	posal System	Othe	er*		
	Pipeline Break Oil	or Spill							
	*Other (Explain)_								
VOLUME AN	DESTINATION Destination (Name	Estima e and Location of treat	ited Volume		Field test v	olume of good ((Not required prior t		Bb	ls.
	<u></u>								
DESTRUCTIO	ON OF SEDIME (Explain)	NT OIL BY:	Burni	ng Pit Dis	sposal [Use on Roads o	or firewalls	o	Other
	Location of Destru	ction							
	Justification of Des	struction							
		TON MAY BE MADE ation above is true and		HE FOLLOWING) of my knowledge and b			_		
	Owner			Transp	orter_MA	Claske		fields	<u>sev</u>
	Ву			Addres	s <u> </u>	BOX	580		
	Title			Signati	ire for	I Juy	tor		
	Date			Title	Sales	- dep	Date_	3-12-	02
N	VATION DIVIS	ION Determina	Tino	MARIE PETE EOLOGICAL / PI		1 Dave	MAF	<i>3-/2-</i> 12 2	002
Approved By /	/ www /	-WK)UVL	THIC MI	TECHNIC		Date	DISTRIB	UTION BY OCE)
MISCELLANEOUS	HYDROCARBONS	S, AND MUST BE PR	ESENTED WITH TA	IG, REMOVAL OF SE ANK BOTTOMS, SED HICH IT IS DELIVERI	IMENT OIL	QR_{ig}	ļ	anta Fe	

+ Submit 5 copies to Appropriate District Office

<u>DISTRICT I</u>

P.O.Box 1980, Hobbs, NM 88241-1980

P.O. Drawer DD, Artesia, NM 88211-0719

1000 Rio Brazos Rd, Aztec, NM 87410

DISTRICT II

<u>DISTRICT III</u>

State of New Mexico
Lergy, Minerals and Natural Resources Department

Form C-117 A Revised 4-1-91

Transporter (2)

OIL CONSERVATION DIVISION

P.O. Box 2088

Santa Fe, New Mexico 87504-2088

	<u>:</u>	
PERMIT NO.		

Operator or Owner	RICE OPERATING		Address/32\2.74\	KOK HOBBS NA	1.88240
	ame B-DSWD Well H-		Location SE	c35T415 k3	7E
	-			U.L Sec	
JPERATION .	TO BE PERFORMED: Tank Cleaning Sediment (Dil Removal 🔲 T	ransportation of Miscellaneous	Hydrocarbons	•
	Operator or Owner Representative authorizing		•	•	
	2.4	_	O C C C C C C C C C C C C C C C C C C C		
		. 14			
	TANK CLEANING DATA Tank Num	,		500 BBL	. 1 1 .
	Tank Type SEDIMENT OIL OR MISCELLANE	<i>EIBERGLASS</i> COUS HYDROCAR		elow Load Line 33	BBL
	Sediment Oil from: Pit	Cellar 📋 Other			
	MISCELLANEOUS OIL Tank Bottoms From: Pipeline St.	ation Crude Term	nal Refinery 🔲	Other*	
	Catchings From: Gasoline Plant	Gathering Lines	Salt Water Disposal System	Other*	
	Pipeline Break Oil or Spill			-	
	*Other(Explain)				
/OLUME AN	D DESTINATION: Estimated Destination (Name and Location of treating)	Volume 3.6.0		volume of good oil (Not required prior to Division a	Bbls.
	Destination (Name and Location of treating)	plant or other facility)_	sudadce Aaka.	(Not required prior to Division a	pproval)
	Destination (Name and Location of treating)	plant or other facility)	SUDMACE PARA	(Not required prior to Division a	pproval)
	Destination (Name and Location of treating) 5 miles DONTHERST OF ON OF SEDIMENT OIL BY:	plant or other facility)_	sudadce Aaka.	(Not required prior to Division a	pproval)
	Destination (Name and Location of treating) 5 miles DONTHERST OF ON OF SEDIMENT OIL BY: (Explain)	plant or other facility)_	sudadce Aaka.	(Not required prior to Division a	pproval)
DESTRUCTIO	Destination (Name and Location of treating 5 miles DONTHEAST OF ON OF SEDIMENT OIL BY: (Explain) Location of Destruction	Diant or other facility) Burning EITHER OF THE FOR	SUNDING)	(Not required prior to Division a	pproval)
DESTRUCTIO	Destination (Name and Location of treating 5 miles DONTHEAST OF ON OF SEDIMENT OIL BY: (Explain) Location of Destruction Justification of Destruction ION: (APPLICATION MAY BE MADE BY)	Diant or other facility) Burning EITHER OF THE FOR	SUNDING) knowledge and belief.	(Not required prior to Division a	s Other
DESTRUCTIO	Destination (Name and Location of treating of Smiles DONTHEAST OF ON OF SEDIMENT OIL BY: (Explain) Location of Destruction Justification of Destruction ION: (APPLICATION MAY BE MADE BY certify that the information above is true and continuous description of the series of the se	Burning CEITHER OF THE FOI	Pit Disposal LOWING) knowledge and belief. Transporter	(Not required prior to Division and BO Sup) Use on Roads or firewall SKIYS OILFIELD	s Other
DESTRUCTIO	Destination (Name and Location of treating 5 miles DONTHEAST OF ON OF SEDIMENT OIL BY: (Explain) Location of Destruction Justification of Destruction ION: (APPLICATION MAY BE MADE BY certify that the infomation above is true and cor	Burning CEITHER OF THE FOI	Pit Disposal LOWING) knowledge and belief. Transporter MACLA Address ADJANA	(Not required prior to Division a	s Other
DESTRUCTIO	Destination (Name and Location of treating Smiles DONTHERS OF ON OF SEDIMENT OIL BY: (Explain) Location of Destruction Justification of Destruction ION: (APPLICATION MAY BE MADE BY certify that the infomation above is true and cor Owner By	Burning CEITHER OF THE FOI	Pit Disposal LOWING) knowledge and belief. Transporter MACLA Address ADJANA	(Not required prior to Division and BO SLO) Use on Roads or firewall SKEYS OILFIELD 180, HOADS, M.M.	s Other
DESTRUCTION CERTIFICAT I hereby	Destination (Name and Location of treating Smiles DONTHERST OF ON OF SEDIMENT OIL BY: (Explain) Location of Destruction Justification of Destruction ION: (APPLICATION MAY BE MADE BY certify that the infomation above is true and cor Owner By Title	Burning CEITHER OF THE FOI	Pit Disposal LOWING) knowledge and belief. Transporter MALA Address ADAOX Signature Title Lielal	(Not required prior to Division and BO SLD) Use on Roads or firewall (80, Holds A.M.	Sekvice In Other
DESTRUCTIO CERTIFICAT I hereby OIL CONSER	Destination (Name and Location of treating Smiles DONTHERS OF ON OF SEDIMENT OIL BY: (Explain) Location of Destruction Justification of Destruction ION: (APPLICATION MAY BE MADE BY certify that the infomation above is true and cor Owner By Title Date	Burning CEITHER OF THE FOI Inplete to the best of my	Pit Disposal Disposal LOWING) knowledge and belief. Transporter MACIA Address ADIANA Signature Title Field M MARIE PETERSON	(Not required prior to Division and BO SLE) Use on Roads or firewall (80, Hoads A.M. D. A.A.	Sekvice In
DESTRUCTION CERTIFICAT I hereby	Destination (Name and Location of treating Smiles DONTHERS OF ON OF SEDIMENT OIL BY: (Explain) Location of Destruction Justification of Destruction ION: (APPLICATION MAY BE MADE BY certify that the infomation above is true and cor Owner By Title Date	Burning CEITHER OF THE FOI Inplete to the best of my	Pit Disposal LOWING) knowledge and belief. Transporter MALA Address ADAOX Signature Title Lielal	We on Roads or firewall SEO, HOADS, AM. D. D	Sekvice In Other 1824/
DESTRUCTION CERTIFICAT I hereby DIL CONSER Approved By COPY OF THIS	Destination (Name and Location of treating Smiles DONTHERS OF ON OF SEDIMENT OIL BY: (Explain) Location of Destruction Justification of Destruction ION: (APPLICATION MAY BE MADE BY certify that the infomation above is true and cor Owner By Title Date	Burning CEITHER OF THE FOI Inplete to the best of my Title GEO	Pit Disposal LOWING) knowledge and belief. Transporter MALIA Address POLOGICAL MARIE PETERSON LOGICAL / PETROLEU TECHNICIAN MOVAL OF SEDIMENT OIL	Use on Roads or firewall SEO, HOADS, J.M. Dist. Dist. Dist.	Sekvice In Other 88241 ate 3-8-01

+ Submit 5 copies to Appropriate District Office <u>DISTRICT I</u> P.O.Box 1980, Hobbs, NM 88241-1980

State of New Mexico Energy, Minerals and Natural Resources Department

Form C-117 A

DISTRICT II P.O. Drawer DD, Artesia, NM 88211-0719

2040 Pacheco St. NM 87505 Santa Fe,

OIL CONSERVATION DIVISION

PERMIT NO H-24632

Revised 4-1-91

DISTRICT III 1000 Rio Brazos Rd, Aztec, NM 87410

FERWII NO. 1 7 10 3
TANK CLEANING, SEDIMENT OIL REMOVAL, TRANSPORTATION OF MISCELLANEOUS HYDROCARBONS AND DISPOSAL PERMIT
Operator or Owner Southwest Royallies Address PO Box 5081, Hobbs UM 8829
Lease or Facility Name Bell - 17 Location Sec 17 165 1833E
U.L Sec Twp Rge.
OPERATION TO BE PERFORMED: Tank Cleaning Sediment Oil Removal Transportation of Miscellaneous Hydrocarbons
Operator or Owner Representative authorizing work 17 Perry
Date Work to be Performed 3-1-02
TANK CLEANING DATA Tank Number NG 1 2NG-2 Volume 500 \$ 750 BW
Tank Type Volume Below Load Line SEDIMENT OIL OR MISCELLANEOUS HYDROCARBON DATA
Sediment Oil from: Pit Cellar Other
MISCELLANEOUS OIL Tank Bottoms From: Pipeline Station Crude Terminal Refinery Cother*
Catchings From: Gasoline Plant Gathering Lines Salt Water Disposal System Other*
Pipeline Break Oil or Spill
*Other (Explain)
VOLUME AND DESTINATION: Estimated Volume 30 Bbls. Field test volume of good oil Bbls. (Not required prior to Division approval) Destination (Name and Location of treating plant or other facility) 5000000000000000000000000000000000000
DESTRUCTION OF SEDIMENT OIL BY: Burning Pit Disposal Use on Roads or firewalls Other (Explain)
Location of Destruction
Justification of Destruction
CERTIFICATION: (APPLICATION MAY BE MADE BY EITHER OF THE FOLLOWING) I hereby certify that the information above is true and complete to the best of my knowledge and belief.
Owner Transporter Maclaskey (Viltield Ser
By Address Po Box 580, Hololos NM 8829
TideSignature Norm Bretust
Date
OIL CONSERVATION DIVISION MARIE PETERSON

Approved By

GEOLOGICAL / PETROLEUM.

MAR 0 4 2002

A COPY OF THIS FORM MUST BE ON LOCATION DURING TANK CLEANING, REMOVAL OF SEDIMENT OIL OR MISCELLANEOUS HYDROCARBONS, AND MUST BE PRESENTED WITH TANK BOTTOMS, SEDIMENT OIL OR MISCELLANEOUS HYDROCARBONS AT THE TREATING PLANT TO WHICH IT IS DELIVERED.

DIST	RIBUTION BY OCD	
/	Santa Pc	
	File	
	Operator	
	Transporter (2)	ĺ

Submit 5 copies to Appropriate District Office DISTRICT I
 P.O.Box 1980, Hobbs, NM 88241-1980
 DISTRICT II
 P.O. Drawer DD, Artesia, NM 88211-0719

1000 Rio Brazos Rd, Aztec, NM 87410

DISTRICT III

State of New Mexico
Energy, Minerals and Natural Resources Department

Form C-117 A Revised 4-1-91

OIL CONSERVATION DIVISION

P.O. Box 2088 Santa Fe, New Mexico 87504-2088

PERMIT NO. H-24582

Operator
Transporter (2)

TANK CLEANING, SEDIMENT OIL REMOVAL, TRANSPORTATION OF MISCELLANEOUS HYDROCARBONS AND DISPOSAL PERMIT

Operator or Owner RICE OPERATION Address 132 W. TAYLOR, HOBBS D.M. 88240

Lease or Facility Name (TUSTISSI) D. 438.11 D. - 26

Location SELAG 7265 P37E

Lease or Facility Name TUS71S SWD Well D-26 Location SECRET 7265	A37E
U.L S OPERATION TO BE PERFORMED:	ec Twp Rge.
Tank Cleaning Sediment Oil Removal Transportation of Miscellaneous Hydrocarbons	
Operator or Owner Representative authorizing work <u>CRAIL MAY WE</u>	
Date Work to be Performed 2-19-02	
TANK CLEANING DATA Tank Number N/A Volume 500 832	
Tank Type FIBERG LASS Volume Below Load Line SEDIMENT OIL OR MISCELLANEOUS HYDROCARBON DATA	N/A
Sediment Oil from: Pit Cellar Other	
MISCELLANEOUS OIL Tank Bottoms From: Pipeline Station Crude Terminal Refinery Other*	
Catchings From: Gasoline Plant Gathering Lines Salt Water Disposal System Other*	
Pipeline Break Oil or Spill	
*Other (Explain)	
VOLUME AND DESTINATION: Estimated Volume 160 Bbls. Field test volume of good oil	Bbls.
(Not required prior to Div Destination (Name and Location of treating plant or other facility) <u>ろいんれんだ アタネス あ</u> の ろいり	vision approval)
5 miles North 845T OF EUNICE, D.M.	
,	
DESTRUCTION OF SEDIMENT OIL BY: Burning Pit Disposal Use on Roads or fir (Explain).	rewalls Other
Location of Destruction	
Justification of Destruction	
CERTIFICATION: (APPLICATION MAY BE MADE BY EITHER OF THE FOLLOWING) I hereby certify that the infomation above is true and complete to the best of my knowledge and belief.	
OwnerTransporter MACIASKEY'S OILHEL	DSERVICE INC.
By Address Po. Box 580 Hobbs, No.	4.88241
Title Signature Land R. A.	<u> </u>
DateTitle Field Rep.	Date 2/19/02
OIL CONSERVATION DIVISION	, ,
MARIE PETERSON Approved By Marie Telesson Title GEOLOGICAL / PETROL FILM Date	FEB 1 9 2002
TECHNICIAN	DISTRIBUTION BY OCD
A COPY OF THIS FORM MUST BE ON LOCATION DURING TANK CLEANING, REMOVAL OF SEDIMENT OIL OR MISCELLANEOUS HYDROCARBONS, AND MUST BE PRESENTED WITH TANK BOTTOMS, SEDIMENT OIL OR MISCELLANEOUS HYDROCARBONS AT THE TREATING PLANT TO WHICH IT IS DELIVERED.	Santa Fc File

+ Submit 5 copies to Appropriate District Office DISTRICT P.O.Box 1980, Hobbs, NM 88241-1980 DISTRICT II
P.O. Drawer DD, Antesia, NM 88211-0719

DISTRICT III

State of New Mexico hergy, Minerals and Natural Resources Depart.

Form C-117 A Revised 4-1-91

Transporter (2)

OIL CONSERVATION DIVISION

P.O. Box 2088

Santa Fe, New Mexico 87504-2088

1000 Rio Brazos R	d, Aztec, NM 87410	Santa Fe, New Mexico 8	37504-2088	PERMIT	NO. 17-145/
TANK CLEA	ANING, SEDIMENT OIL REMOVA	AL, TRANSPORTATION OF MIS	CELLANEOUS HYD	ROCARBONS AN	ND DISPOSAL PERMIT
Operator or Owner	RICE OPERATING		Address 122W, 71	TYLOR HOBB	5 N.M. 88240
Lease or Facility Narr	ne VACCION SURA WE		Location	SEC 35 T/1	75 A 35 E
•	O BE PERFORMED:			U.L	- Sec Twp Rge.
OI ERATION IN	17	liment Oil Removal 🔲 Trans	portation of Miscellaneo	us Hydrocarbons	
	Operator or Owner Representative aut	horizing work <u>CRAILS MA</u>	XWELL		
	Date Work to be Performed 2	-14.02			
	TANK CLEANING DATA Tar	nk Number N/A	Volume	e5_00/. e Below Load Line	382
	Tar SEDIMENT OIL OR MISCEL	nk Type <i>FIBERGIA 3</i> 5 LANEOUS HYDROCARBON	Volume V DATA	: Below Load Line	N/A
	Sediment Oil from: Pit	Cellar Other			
	MISCELLANEOUS OIL Tank Bottoms From: Pip	eline Station	Refinery	Other*	
	Catchings From: Gasoline Plant	Gathering Lines Sal	lt Water Disposal System	n 🗌 Other	r*
	Pipeline Break Oil or Spill			÷	
	*Other (Explain)				·
VOLUME AND	DESTINATION: Est	imated Volume <u>80</u>	_ Bbls. Field te	st volume of good oi (Not required prior to	
	Destination (Name and Location of t	reating plant or other facility)			
	SUNDANCE PARABOS	Fred 5m. D. E D.	Eunice N.	n.	
DESTRUCTION	N OF SEDIMENT OIL BY: (Explain)	Burning	Pit Disposal	Use on Roads or	firewalls Other
	Location of Destruction				
	Justification of Destruction				
	ON: (APPLICATION MAY BE M. ertify that the infomation above is true				
	Owner		Transporter MAC	KASKEY'S DIL	FIELD SERVICE INC.
	Ву		Address A.O. B.	0x580, HOBI	BS, D.M. 88241
	Title		Signature Hez	Jest les	
	Date		Title Field	Rep.	Date <u>2/14/04</u>
OIL CONSERY	ATION DIVISION	ΔΛΛ	RIE PETERSON	•	, , , , , , , , , , , , , , , , , , , ,
Approved By	Marie Seter	Title GEOLOG	ICAL / PETROLE TECHNICIAN	EUM Date	FEB 1 \$\frac{4}{7} 2002
A CODY OF TUTE FA	ORM MUST BE ON LOCATION DU	•		T OR	Santa Fc
MISCELLANEOUS :	HYDROCARBONS, AND MUST BE	PRESENTED WITH TANK BOTT	OMS, SEDIMENT OIL	,	File
JK MISCELLANEO	US HYDROCARBONS AT THE TRI	CATURO PLANT TO WHICH IT IS	DELLY EKED.		Operator

+ Submit 5 copies to Appropriate District Office <u>DISTRICT I</u> P.O.Box 1980, Hobbs, NM 88241-1980

State of New Mexico
Lergy, Minerals and Natural Resources Departs

Form C-117 A Revised 4-1-91

Transporter (2)

DISTRICT II
P.O. Drawer DD, Artesia, NM 88211-0719

OIL CONSERVATION DIVISION P.O. Box 2088

DISTRICT III 1000 Rio Brazos Rd, Aztec, NM 87410

Santa Fe, New Mexico 87504-2088

PERMIT NO. 4-245/9

TANK CLEA	ANING, SEDIMENT OIL REMOVAL, TRANSPORTA	TION OF MISCELLANEOU	IS HYDROCARBONS AN	D DISPOSAL PERMIT
Operator or Owner	RICE OFERATION	Address/2	LW. TAYLOR, HOAR	5, D.H. 88240
Lease or Facility Nam	ne EME SUD WOLL M-9	Loc	ation <u>SEL 9 T 20 S</u>	RBTE
OPERATION TO	O BE PERFORMED: Tank Cleaning	Transportation of Mis	U.L	Sec Twp Rge.
	Operator or Owner Representative authorizing work	RAIG MAXWELL		
	Date Work to be Performed / - 30-0		17. 10.	
	TANK CLEANING DATA Tank Number ALORT		Volume 500 BBL	
	Tank Type <i>FIBSEG</i> SEDIMENT OIL OR MISCELLANEOUS HYD	ROCARBON DATA	Volume Below Load Line	N/A
	Sediment Oil from: Pit Cellar	Other		
	MISCELLANEOUS OIL Tank Bottoms From: Pipeline Station Cr	ude Terminal 🔲 Refinery	y Diher*	
	Catchings From: Gasoline Plant Gathering Lir	es Salt Water Disposa	al System Other*	r
	Pipeline Break Oil or Spill			
	*Other (Explain)	· · · · · · · · · · · · · · · · · · ·		
				,
VOLUME AND	DESTINATION: Estimated Volume	· · · · · · · · · · · · · · · · · ·	Field test volume of good oil (Not required prior to E	
	Destination (Name and Location of treating plant or other		PHENDO SWI)	
	5 miles D.E. OF EUDICE, D.M.			
DESTRUCTION	N OF SEDIMENT OIL BY: Bu (Explain)	ming Pit Disposa	al Use on Roads or f	Tirewalls Other
	Location of Destruction			
	Justification of Destruction			
	ON: (APPLICATION MAY BE MADE BY EITHER OF ertify that the information above is true and complete to the b		f.	
	Owner	Transporter	MACLASKEY'S DILE	IELD SERVICE INC.
	Ву	Address_/	P.O.BOX580 HOBBS	N.M. 88241
	Title	Signature_	Harry R. Re	9
	Date	Title K.	eld Rep.	Date 1-18-01
OIL CONSERV	ATION DIVISION	MARIE PETERS	SON ROLEUM	JAN 2 8 2002
Approved By	July July Title	GFOLOGICAL / PET TECHNICIAI	. Date	DISTRIBUTION BY OCD
MISCELLANEOUS-I	ORM MUST BE ON LOCATION DURING TANK CLEAN HYDROCARBONS, AND MUST BE PRESENTED WITH US HYDROCARBONS AT THE TREATING PLANT TO	NING, REMOVAL OF SEDIM TANK BOTTOMS, SEDIME	ENT OIL OR	Santa Fc File Operator

Submit 5 copies to Appropriate District Office
DISTRICT I
P.O.Box 1980, Hobbs, NM 88241-1980
DISTRICT II

P.O. Drawer DD, Artesia, NM 88211-0719

1000 Rio Brazos Rd, Aztec, NM 87410

DISTRICT III

State of New Mexico

Perergy, Minerals and Natural Resources Department

Form C-117 A Revised 4-1-91

OIL CONSERVATION DIVISION

P.O. Box 2088

Santa Fe, New Mexico 87504-2088

PERMIT NO. # - 245/8

Operator
Transporter (2)

TANK CLEANING, SEDIMENT OIL REMOVAL, TRANSPORTATION OF MISCELLANEOUS HYDROCARBONS AND DISPOSAL PERMIT Operator or Owner RICE OPERATING Address /12 W.TAYLOR HOBBS J.M. 88240 Lease or Facility Name EME SWN WELL K-33 Location SEC33 T195 R37E OPERATION TO BE PERFORMED: Tank Cleaning Sediment Oil Removal Transportation of Miscellaneous Hydrocarbons Operator or Owner Representative authorizing work CRAIL MAXUELL Date Work to be Performed____ TANK CLEANING DATA Tank Number_ Tank Type RESWOOD Volume Below Load Line SEDIMENT OIL OR MISCELLANEOUS HYDROCARBON DATA Pit Cellar Other Sediment Oil from: MISCELLANEOUS OIL Pipeline Station Crude Terminal Refinery Tank Bottoms From: Other* Catchings From: Gasoline Plant Gathering Lines Salt Water Disposal System Other Pipeline Break Oil or Spill *Other (Explain)_ Estimated Volume 300 Bbls. **VOLUME AND DESTINATION:** Field test volume of good oil _ (Not required prior to Division approval) Destination (Name and Location of treating plant or other facility) Supparce PARABO Supp 5 miles N.E. OF EUNICE, N.M. **DESTRUCTION OF SEDIMENT OIL BY:** Burning Pit Disposal Use on Roads or firewalls Other (Explain) Location of Destruction Justification of Destruction_ **CERTIFICATION:** (APPLICATION MAY BE MADE BY EITHER OF THE FOLLOWING) I hereby certify that the infomation above is true and complete to the best of my knowledge and belief. Transporter NW 143K443 OILF1410 54KVICE INC. Owner Address P.O. BOX 580, HOBBS 1), 4, 88241 OIL CONSERVATION DIVISION Title GEOLOGICAL / PETROLEUM DISTRIBUTION BY OCD Santa Fo A COPY OF THIS FORM MUST BE ON LOCATION DURING TANK CLEANING, REMOVAL OF SEDIMENT OIL OR MISCELLANEOUS HYDROCARBONS, AND MUST BE PRESENTED WITH TANK BOTTOMS, SEDIMENT OIL File OR MISCELLANEOUS HYDROCARBONS AT THE TREATING PLANT TO WHICH IT IS DELIVERED.

State of New Mexico
Lergy, Minerals and Natural Resources Department

Form C-117 A Revised 4-1-91

Transporter (2)

DISTRICT II
P.O. Drawer DD, Artesia, NM 88211-0719
DISTRICT III

1000 Rio Brazos Rd, Aztec, NM 87410

OIL CONSERVATION DIVISION
P.O. Box 2088
Santa Fe, New Mexico 87504-2088

PERMIT NO. 4-24489

TANK CLEA	NING, SEDIMENT OIL REMOVAL, TRANSPORTATION OF MISCELLANEOUS HYDROCARBONS AND DISPOSAL PERMIT
Operator or Owner	MACLASKEY OILFIELD SERV. Address 5900 W. CARLSBAD HWY.
Lease or Facility Name	, , , , , , , , , , , , , , , , , , ,
OPERATION TO	DEE PERFORMED: Tank Cleaning Sediment Oil Removal Transportation of Miscellaneous Hydrocarbons U.L Sec Twp Rge. 536-T185-R368
	Operator or Owner Representative authorizing workGLEN_BREWSTER_
	Date Work to be Performed 1-21-02
	TANK CLEANING DATA Tank Number N/A Volume 250
	Tank Type LOE LOED Volume Below Load Line VA SEDIMENT OIL OR MISCELLANEOUS HYDROCARBON DATA
	Sediment Oil from: Pit Cellar Other
	MISCELLANEOUS OIL Tank Bottoms From: Pipeline Station Crude Terminal Refinery Other*
	Catchings From: Gasoline Plant Gathering Lines Salt Water Disposal System Other*
	Pipeline Break Oil or Spill
	*Other (Explain)
	DESTINATION: Estimated Volume 260 Bbls. Field test volume of good oil Bbls. (Not required prior to Division approval) Destination (Name and Location of treating plant or other facility) SUNDANCE DISPOSAL FACILITY
	OF SEDIMENT OIL BY: Burning Pit Disposal Use on Roads or firewalls Other (Explain)
	Location of Destruction
	Justification of Destruction
	(APPLICATION MAY BE MADE BY EITHER OF THE FOLLOWING) Trify that the infomation above is true and complete to the best of my knowledge and belief.
•	OwnerTransporter
	By Address 5900 W. CARLSBAD HWY.
	Title Signature Merry Presentes
	Date
OH CONCEDU	
OIL CONSERVA	WARIE PETERSON GAN & & 2002
Approved By	Title GEOLOGICAL / PETROLEUM Date DISTRIBUTION BY OCD
MISCELLANEOUS H	ORM MUST BE ON LOCATION DURING TANK CLEANING, REMOVAL OF SEDIMENT OIL OR STATE FOR STATE OF SEDIMENT OIL OR SEDIMEN

- Submit 5 copies to Appropriate District Office DISTRICT P.O.Box 1980, Hobbs, NM 88241-1980

State of New Mexico energy, Minerals and Natural Resources Department

DISTRICTI P.O. Drawer DD, Ariesia, NM 88211-0719

P.O. Box 2088

Form C-117 A Revised 4-1-91

1000 Rio Brazos Rd, Ames, NM 87410

OIL CONSERVATION DIVISION Santa Fe, New Mexico 87504-2088

1 Operato: 1 Transporter (2)

TANK CLEA	NING, SEDIMENT OIL REMOVAL, TRANSPORTATION OF MISCELLANEOUS HYDROCARBONS AND DISPOSAL PERMIT
Operator or Owner	Conoco Address West Co. Rd Hobbs NM
Lease or Facility Name	eSEMU BMT Water Gathering System Location \$20 \$7205 R 38 E
OPERATION TO	D BE PERFORMED: U.L Sec Twp Rgc.
	Tank Cleaning Sediment Oil Removal Transportation of Miscellaneous Hydrocarbons
•	Operator or Owner Representative authorizing work <u>Stan Moran</u>
	Date Work to be Performed 1-17-02
	TANK CLEANING DATA Tank Number North West Tank Volume 400
	Tank Type Welded Cone Bottom Volume Below Load Line 20 SEDIMENT OIL OR MISCELLANEOUS HYDROCARBON DATA
	Sediment Oil from: Pit Cellar X Other
	MISCELLANEOUS OIL Tank Bottoms From: Pipeline Station Crude Terminal Refinery Other
	Catchings From: Gasoline Plant Gathering Lines Salt Water Disposal System Other
	Pipeline Break Oil or Spill
	*Other (Explain) Routine Tank eleaning
-	(Not required prior to Division approval) Descination (Name and Location of treating plant or other facility) Sundance SWD
	OF SEDIMENT OIL BY: Burning Pit Disposal Use on Roads or firewalls Other (Explain)
1	Location of Destruction
1	Justification of Destruction
	N: (APPLICATION MAY BE MADE BY EITHER OF THE FOLLOWING) rify that the infomation above is true and complete to the best of my knowledge and belief.
	Owner CONOCO Transponer POOl Co of Texas
. E	By Stan Moran Address 3221 West Co Rd Hobby
T I	Date 1-17-02 Signature Koundy David Title Foeld Supervisor Date 1-17-02
IL CONSERVA	TION DIVISION LARGE DETERSON LARGE OF 2002
aproved By N	MARIE PETERSON MARIE PETERSON JAN 17 2002 Title GEOLOGICAL / PETROLEUM Date
SCELLANEOUS H	TECHNICIAN DISTRIBUTION BY OCC WMMUST BE ON LOCATION DURING TANK CLEANING, REMOVAL OF SEDIMENT OIL OR YDROCARBONS, AND MUST BE PRESENTED WITH TANK BOTTOMS, SEDIMENT OIL S HYDROCARBONS AT THE TREATING PLANT TO WHICH IT IS DELIVERED.

DISTRICT III

P.O. Drawer DD, Artesia, NM 88211-0719

1000 Rio Brazos Rd, Aztec, NM 87410

State of New Mexico
Energy, Minerals and Natural Resources Department

Form C-117 A Revised 4-1-91

Transporter (2)

OIL CONSERVATION DIVISION

P.O. Box 2088 Santa Fe, New Mexico 87504-2088

PERMIT NO. H-24462

TANK CLEANING, SEDIMENT OIL REMOVAL, TRANSPORTATION OF MISCELLANEOUS HYDROCARBONS AND DISPOSAL PERMIT

Address (JAL), TAY 402-40881 June, 88340

Operator or Owner RICE OPERATING	Address 122 W. TAY LOK-HOBBY N.M. 88240
Lease or Facility Name <u>VACUUM SWD</u> WELL 6-35	Location 5EC 35 T175 & 35 E
OPERATION TO BE PERFORMED: Tank Cleaning Sediment Oil Removal Tr	U.L Sec Twp Rge.
Operator or Owner Representative authorizing work	MYWYLL
Date Work to be Performed	
TANK CLEANING DATA Tank Number WA	Volume 920 BBL
Tank Type <u>Reduce 0</u> SEDIMENT OIL OR MISCELLANEOUS HYDROCARE	Volume Below Load Line NATA
Sediment Oil from: Pit Cellar Other	
MISCELLANEOUS OIL Tank Bottoms From: Pipeline Station Crude Termin	nal Refinery Other*
Catchings From: Gasoline Plant Gathering Lines	Salt Water Disposal System Other*
Pipeline Break Oil or Spill	
*Other (Explain)	
VOLUME AND DESTINATION: Estimated Volume 400	Bbls. Field test volume of good oilBbls. (Not required prior to Division approval)
Destination (Name and Location of treating plant or other facility)	SUNDANCE PARABO SOON
5 Mi. D. JE. OF EUNICE, D.M.	
DESTRUCTION OF SEDIMENT OIL BY: Burning (Explain)	Pit Disposal Use on Roads or firewalls Other
Location of Destruction	
Justification of Destruction	
CERTIFICATION: (APPLICATION MAY BE MADE BY EITHER OF THE FOL I hereby certify that the infomation above is true and complete to the best of my keeps to the best of the best o	
Owner	Transporter MACHASKEY'S OIL FIELD SERVICE IX
Ву	Address 1.0.Box 580 HOBBS, N.M. 8824
Title	Signature Harry S. Res
Date	Title Field Rep Date 1-14-01
n da i Detra	MARIE PETERSON OGICAL / PETROLEUM Date
Approved By / Way / Way Title GEUL	TECHNICIAN Date DISTRIBUTION BY OCD
A COPY OF THIS CORMMUST BE ON LOCATION DURING TANK CLEANING, REM MISCELLANEOUS HYDROCARBONS, AND MUST BE PRESENTED WITH TANK BO OR MISCELLANEOUS HYDROCARBONS AT THE TREATING PLANT TO WHICH IT	OTTOMS, SEDIMENT OIL File

P.O.Box 1980, Hobbs, NM 88241-1980

DISTRICT II P.O. Drawer DD, Artesia, NM 88211-0719

DISTRICT III 1000 Rio Brazos Rd, Azzec, NM 87410

State of New Mexico ergy. Minerals and Natural Resources Department

Form C-117 A Revised 4-1-91

OIL CONSERVATION DIVISION

P.O. Box 2088

Santa Fe, New Mexico 87504-2088

PERMIT NO. # -24452

I Operator 1 Transporter (2)

TANK CLE	ANING, SEDIMENT OIL REMOVAL, TRANSPORTATIO	N OF MISCELLANEOUS	HYDROCARBONS A	AND DISPOSAL PI	ERMIT
Coerator of Owner	7001 Co Texas LTD	Address 32	21 Wes7	Co Ro	ad
Lease or Facility Nar	K = 11		•		<i></i>
י די זאסדד א מחמט די	TO BE PERFORMED:		U.L	Sca Twp Rga.	
OPERATION I	Tank Cleaning Sediment Oil Removal	Transportation of Miscel	·		
	Operator or Owner Representative authorizing workFor	eeman You	<u>19</u>		
	Date Work to be Performed 1- 10- 02				
	TANK CLEANING DATA Tank Number P/W	Tanks vo	olume750_		
	Tank Type <u>Fibera las</u> SEDIMENT OIL OR MISCELLANEOUS HYDRO	<u>S Flat</u> Bottom vo	olume Below Load Line	. 33	
	Sediment Oil from: Pit Cellar 🛚 C	Other			
	MISCELLANEOUS OIL Tank Bozoms From: Pipeline Station Crude	Terminal Refinery	Other Other		
	Catchings From: Gasoline Plant Gathering Lines	Salt Water Disposel S	ystem 🔲 Oth	er*	
	Pipeline Break Oil or Spill				
	*Other (Explain) Emptying P/W	Tanks.		·	
ALTERNATION IN THE STATE	DESTINATION: Estimated Volume 20 Destination (Name and Location of treating plant or other faci			OII	_Bbls.
ESTRUCTION .	N OF SEDIMENT OIL BY: Burnin	g Pit Disposal	Use on Roads o	or firewalls 🔲	Other
	Location of Description				
	Justification of Destruction				
	ON: (APPLICATION MAY BE MADE BY EITHER OF THE certify that the infomation above is true and complete to the best of				
	Owner Pool Co Texas LTD	Transporter	Pool Co		
	By Freeman Young	Address <u> </u>	221 W. Co	Road, Hob	obs, un
	Tide Operations Supervisor	Signature	Landy 1	Davis	
	Date	Title Supe	ervisor	Date /- /	0-02
(L CONSERV	ATION DIVISION	MARIE PETERSON		JAN 102	.002
proved By	Tary flterson Title GE	OLOGICAL / PETROLE TECHNICIAN	Date	צפ אסגדטפטדונום	· · · · · · · · · · · · · · · · · · ·
SCELLANEOUS Ì	DRM MUST BE ON LOCATION DURING TANK CLEANING HYDROCARBONS, AND MUST BE PRESENTED WITH TA US HYDROCARBONS AT THE TREATING PLANT TO WH	NK BOTTOMS, SEDIMENT	TOIL OR Olt	I File	

District I 1625 N. French Dr., Hobbs, NM 88240 District II 811 South First, Artesia, NM 88210 District III 1000 Rio Brazos Road, Aztec, NM 87410 District IV 2040 South Pacheco, Santa Fe, NM 87505

State of New Mexico Energy Minerals and Natural Resources

Form C-117 A Revised March 17, 1999

Oil Conservation Division 2040 South Pacheco Santa Fe, NM 87505

Submit 5 Copies to Appropriate District Office

> Santa Fe File

Operator Transporter (2)

PERMIT NO

TANK CLEANING, SEDIMENT OIL REMOVAL, TRANSPORTATION OF MISCELLANEOUS HYDROCARBONS AND DISPOSAL PERMIT
Operator or Owner Phillips Petroleum Company Address HO 60 Box 66 Lovinston NM 8826
Operator or Owner Phillips Petroleum Company Address HC 60 Box 66 Lovington NM. 88262 Lease or Facility Name Central Tank Battery Location Sec 33 - 7175 - 235 E U.L Sec Twp Rge.
OPERATION TO BE PERFORMED: Tank Cleaning Sediment Oil Removal Transportation of Miscellaneous Hydrocarbons
Operator or Owner Representative authorizing work Danny Palmer
Date Work to be Performed December 27 2001 TANK CLEANING DATA Tank Number Volume 10,000 BB1 Tank
Tank Type <u>Welded Flat Botlom</u> Volume Below Load Line 14" SEDIMENT OIL OR MISCELLANEOUS HYDROCARBON DATA
Sediment Oil from: Pit Cellar X Other
MISCELLANEOUS OIL Tank Bottoms From: Pipeline Station Crude Terminal Refinery Catchings From: Gasoline Plant Gathering Lines Salt Water Disposal System Other*
Pipeline Break Oil or Spill
*Other (Explain)_
VOLUME AND DESTINATION: Estimated Volume 1000 Bbls. Field test volume of good oil Bbls (Not required prior to Division approval) Destination (Name and Location of treating plant or other facility) 50000000 Disposed.
DESTRUCTION OF SEDIMENT OIL BY: Burning Pit Disposal Use on Roads or firewalls Other
(Explain) Location of Destruction
Justification of Destruction
CERTIFICATION: (APPLICATION MAY BE MADE BY EITHER OF THE FOLLOWING) I hereby certify that the information above is true and complete to the best of my knowledge and belief. Owner Phillips Petioleum Company Transporter Paol Company
By Danny Palmer Address 3221 West & Rd Hobbs N.
Title Lompany Kep Signature Lokay Marales
Date 12-26-01 Title Supervisor Date 12/2/1
Approved By Marie Library Title GEOLOGICAL / PETROLEUM Date Distribution by oc
A COPY OF THIS FORM MUST BE ON LOCATION DURING TANK CLEANING, REMOVAL OF SEDIMENT OIL OR MISCELLANEOUS HYDROCARBONS, AND MUST BE PRESENTED WITH TANK BOTTOMS, SEDIMENT OIL OR Santa Fe Size Siz

MISCELLANEOUS HYDROCARBONS AT THE TREATING PLANT TO WHICH IT IS DELIVERED.


Submit 5 copies to Appropriate District Office

DISTRICT I
P.O.Box 1980, Hobbs, NM 88241-1980

DISTRICT II
P.O. Drawer DD, Artesia, NM 88211-0719

1000 Rio Brazos Rd, Aztec, NM 87410

DISTRICT III



Form C-117 A Revised 4-1-91

Transporter (2)

OIL CONSERVATION DIVISION

P.O. Box 2088

Santa Fe, New Mexico 87504-2088

PERMIT NO. H-24261

	RICE OPERATING		•
Lease or Facility Nam	ne B-D5WD WELL N-18	Location Sec 18TA	15 P36.5
			.L Sec Twp Rge.
OPERATION TO	O BE PERFORMED: Tank Cleaning Sediment Oil Removal	Transportation of Miscellaneous Hydrocarbons	;
	Operator or Owner Representative authorizing work	Alla MAXWELL	·
	Date Work to be Performed 12-21-01		
	TANK CLEANING DATA Tank Number Ale	A Volume 500 A	BL
	Tank Type FREKERSEDIMENT OIL OR MISCELLANEOUS HYDE	Volume Below Load Lin	e <u>3.3 BBLS</u>
	Sediment Oil from: Pit Cellar	Other	
	MISCELLANEOUS OIL Tank Bottoms From: Pipeline Station Cn	ude Terminal Refinery Dther*	•
	Catchings From: Gasoline Plant Gathering Lin	es Salt Water Disposal System O	ther*
	Pipeline Break Oil or Spill		
	*Other(Explain)		
VOLUME AND	DESTINATION: Estimated Volume Destination (Name and Location of treating plant or other in the control of the contro	(Not required pric	r to Division approval)
	5 miles EOF Engine, D.M.		
DESTRUCTION		rning Pit Disposal Use on Roads	s or firewalls
	Location of Destruction		
	Justification of Destruction		
	ON: (APPLICATION MAY BE MADE BY EITHER OF ertify that the infomation above is true and complete to the b	THE FOLLOWING)	
	Owner	Transporter MAC FASKEY'S OIL	MINDSERVICE INC.
	Ву	1 1 1 1 1 1 1 1 1 1 1 1 1 1 1 1 1 1 1 1	5 D.M. 88241
	Title	Signature Hand . Ke	9
	Date	Title Field Rep.	Date /2/4/0/
OH COMEEDY	ATION DIVISION		<i>77575</i>
Approved By K		MARIE PETERSON GEOLOGICAL / PETROLEUM Date	DEC 21 2001
-Phio.og DJ	in jawan in	TECHNICIAN	DISTRIBUTION BY OCD
MISCELLANEOUS I	ORM MUST BE ON LOCATION DURING TANK CLEAN HYDROCARBONS, AND MUST BE PRESENTED WITH US HYDROCARBONS AT THE TREATING PLANT TO	TANK BOTTOMS, SEDIMENT OIL	Santa Fe File Operator

- Submit 5 copies to Appropriate District Office **DISTRICT I** P.O.Box 1980, Hobbs, NM 88241-1980 DISTRICT II

P.O. Drawer DD, Artesia, NM 88211-0719

DISTRICT III

State of New Mexico Energy, Minerals and Natural Resources Department

Form C-117 A Revised 4-1-91

OIL CONSERVATION DIVISION

2040 Pacheco St.

File

Operator Transporter (2)

1000 Rio Brazos Rd, Aztec, NM 87410	Santa Fe,	NM 87505	PERMI	TNO. H-24	118
TANK CLEANING, SEDIMENT OIL REMOVA	L, TRANSPORTATION (OF MISCELLANEOUS	HYDROCARBONS	AND DISPOSAL PI	ERMIT
Operator or Owner Rice Operating		Address_122	W. Taylor		
Lease or Facility Name 5-8 hell		Locati	ion See-8 R	-37.6 T L Sec Twp Rge.	-205
OPERATION TO BE PERFORMED:			0.	2 Sec Twp Rge.	1
	iment Oil Removal	Transportation of Misce	•		
Operator or Owner Representative auth			<i>[</i>		
Date Work to be Personmed 12 - 11	7-01				
TANK CLEANING DATA Tani	k Number	v	olume		
Tani SEDIMENT OIL OR MISCEL	k Type LANEOUS HYDROCA	RBON DATA	olume Below Load Line	28293037	
Sediment Oil from: Pit	Cellar Othc	г		ς, '	اد
MISCELLANEOUS OIL Tank Bouoms From: Pipe	line Station 🔲 Crude Ten	minal Refinery	olume Below Load Line		24567
Catchings From: Gasoline Plant	Gathering Lines	Salt Water Disposal S	System 154 Ot	8. O. J.	8) 9)
Pipeline Break Oil or Spill			COLON	291 GLAVEL STAN) 3 ^m
*Other(Explain)				191816161	
VOLUME AND DESTINATION: Estin	mated Volume // O		eld test volume of good (Not required prior	oil to Division approval) Luch Euse	_Bbls.
DESTRUCTION OF SEDIMENT OIL BY: (Explain)	☐ Burning	Pit Disposal	Use on Roads	or firewalls	Other
Location of Destruction					
Justification of Destruction					
CERTIFICATION: (APPLICATION MAY BE MA	DE BY FITHER OF THE F	OLLOWING)			
I hereby certify that the infomation above is true			Λ	. 0 .	
Owner Kall () peral	ing	Transporter_	Let was	es Service	2 Alns.
By Clair Mufeur	lf	Address	J. Bw 430	2 Holder, M. W	1-88240
Tide foremen		Signature	en Hide) —————————	
Date 12 - 10 - 61		Title Sely	lennin	Date /2/	10-01
OIL CONSERVATION DIVISION		MADIE DETER		DEC 10	1004
Approved By Mari Allers o	7 " Title GE	MARIE PETERS OLOGICAL / PETI	SON ROLFILMADate	DEC 10	2001
approved by	11110	TECHNICIAN		DISTRIBUTION B	Year
A CORV OF THIS FORM MUST BE ON LOCATION DUI	DING TANK CLEANING F	REMOVAL OF SEDIME	NT OIL OR	Santa Pe	

MISCELLANEOUS HYDROCARBONS, AND MUST BE PRESENTED WITH TANK BOTTOMS, SEDIMENT OIL

OR MISCELLANEOUS HYDROCARBONS AT THE TREATING PLANT TO WHICH IT IS DELIVERED.

DISTRICT III

P.O. Drawer DD. Artesia, NM 88211-0719

1000 Rio Brazos Rd, Aztec, NM 87410

State of New Mexico
Lergy, Minerals and Natural Resources Department

Form C-117 A Revised 4-1-91

Transporter (2)

OIL CONSERVATION DIVISION

P.O. Box 2088

Santa Fe, New Mexico 87504-2088

PERMIT NO. # _ 24/1/7

TANK CLEANING, SEDIMENT OIL REMOVAL, TRANSPORTATION OF MISCELLANEOUS HYDROCARBONS AND DISPOSAL PERMIT Operator or Owner RICE OPERATING CO. Address 132 W. TAY NOG HOBBS, N. N. 88340 Lease or Facility Name EME SWD Webl #69-8 Location SEC 8 7203 OPERATION TO BE PERFORMED: Tank Cleaning Sediment Oil Removal Transportation of Miscellaneous Hydrocarbons Operator or Owner Representative authorizing work CRAIL MAYWELL Date Work to be Performed TANK CLEANING DATA Tank Number_ Volume Tank Type FIBERIALASS Volume Below Load Line SEDIMENT OIL OR MISCELLANEOUS HYDROCARBON DATA ☐ Pit Cellar Sediment Oil from: MISCELLANEOUS OIL Tank Bottoms From: Other* Catchings From: Gasoline Plant Gathering Lines Salt Water Disposal System Other* Pipeline Break Oil or Spill *Other (Explain)_ Estimated Volume 260 Bbls. **VOLUME AND DESTINATION:** Field test volume of good oil_ Bbls. (Not required prior to Division approval) Destination (Name and Location of treating plant or other facility) SUNTAICE PARTIES SUNT. SM. 183 D. E. OF EUDICE, D.M. **DESTRUCTION OF SEDIMENT OIL BY:** Burning Pit Disposal Use on Roads or firewalls Other (Explain)_ Location of Destruction Justification of Destruction_ **CERTIFICATION:** (APPLICATION MAY BE MADE BY EITHER OF THE FOLLOWING) I hereby certify that the infomation above is true and complete to the best of my knowledge and belief. Transporter MACLASKEY'S OILEVELD SERVE TIKE Address P.D. AQX580, HASBS N.M. 88241 Βv OIL CONSERVATION DIVISION GEOLOGICAL / PETROLFUM Approved By DISTRIBUTION BY OCD Santa Fe A COPY OF THIS FORM MUST BE ON LOCATION DURING TANK CLEANING, REMOVAL OF SEDIMENT OIL OR MISCELLANEOUS HYDROCARBONS, AND MUST BE PRESENTED WITH TANK BOTTOMS, SEDIMENT OIL | File OR MISCELLANEOUS HYDROCARBONS AT THE TREATING PLANT TO WHICH IT IS DELIVERED. Operator

Submit S copies to Appropriate District Calice

DISTRICT I P.O.Box 1980, Hobbs, NM 88241-1980

DISTRICT II P.O. Drawer DD, Amesia, NM 88211-0719

DISTRICT III
1000 Rio Brazos Rd, Azzec, NM 87410

State of New Mexico Egy. Minerals and Natural Resources Department

Form C-117 A Revised 4-1-91

OIL CONSERVATION DIVISION

P.O. Box 2088

Santa Fe, New Mexico 87504-2088

PERMIT NO. <u>H 24107</u>

I Operator

1 Transporter (2)

TANK CLEANING, SEDIMENT OIL REMOVAL, TRANSPORTATION OF MISCELLANEOUS HYDROCARBONS AND DISPOSAL FERMIT
Operator or Owner Phillips Actroleum Address HC 60 Box 66 Louington NM 88200
Location Sec 24 Township 17 south RANGE 17 GA
U.L Sec Twp Rgc. DPERATION TO BE PERFORMED:
Tank Cleaning Sediment Oil Removal Transportation of Miscellaneous Hydrocarbons
Operator or Owner Representative authorizing work DAN McCArty
Date Work to be Performed 12-4-2001
TANK CLEANING DATA Tank Number Volume 500 bb
Tank Type Welded First bottom Volume Below Load Line 14" SEDIMENT OIL OR MISCELLANEOUS HYDROCARBON DATA
Sediment Cil from: Pit Cellar Other
MISCELLANEOUS OIL Tank Bozoms From: Pipeline Station Crude Terminal Refinery Definer Other
Catchings From: 🔲 Gasoline Flant 🔲 Gathering Lines 🔲 Salt Water Disposal System 🔎 Other
Pipeline Break Oil or Spill 🔲
*Cther (Explain)
Destination (Name and Location of treating plant or other facility) Sundance
ESTRUCTION OF SEDIMENT OIL BY: Burning Pit Disposal Use on Roads or firewalls Other (Expiain)
Location of Destruction
Justification of Destruction
ERTIFICATION: (APPLICATION MAY BE MADE BY ETHER OF THE FOLLOWING) Thereby certify that the information above is true and complete to the best of my knowledge and belief. Owner Phillips Petro Co. Transporter POO Company Texas LTD
By DAN MCCANY Address 3221 W County RD Hobbs NM
Tiuc Company Representive Signature Signature
Date 12-4-2001 Tille Terminal MANAGER Date 10-4-2001
DISTRIBUTION DIVISION Title MANUFACTORY DATE DISTRIBUTION BY OCO LOPY OF THIS FORM MUST BE ON LOCATION DURING TANK CLEANING, REMOVAL OF SEDIMENT OIL OR 1 Sable Fe
SCELLANEOUS HYDROCARBONS, AND MUST BE PRESENTED WITH TANK BOTTOMS, SEDIMENT OIL 1 File

MESCELLANEOUS HYDROCARBONS AT THE TREATING PLANT TO WHICH IT IS DELIVERED.

DISTRICT

P.O.Box 1980, Hobbs, NM 88241-1980

DISTRICT II P.O. Drawer DD, Ameria, NM 88211-0719

DISTRICTIII 1000 Rio Brazos Rd, Azzes, NM 87410

State of New Mexico ray, Minerals and Natural Resources Department

Form C-117 A Revised 4-1-91

| Transporter (2)

OIL CONSERVATION DIVISION

P.O. Box 2088

Santa Fe, New Mexico 87504-2088

PERMIT NO. #24100

Operator or Owner	Cenero	A	diessobor 180 MAJIAMAN N.	m 88264
	men Batley		Location Sec. 21 Towns	Lip 1750 of Pange 32 E
OPERATION '	TO BE PERFORMED:		U. <u>L</u>	- See - Twp Rge
	🔀 Tank Cleaning 🗍 Sedime		ontation of Miscellaneous Hydrocarbons	•
	Operator or Owner Representative authoric Date Work to be Performed 11-36		EMM.	
	TANK CLEANING DATA Tank N		Volume 4000 bb	
		= Welded Cone D		
	Sediment Oil from: Pit	Cellar Dther		•
	MISCELLANEOUS OIL Tank Bozoms From: Pipeline	e Station 🔲 Crude Terminal		
	Catchings From: Gasoline Plant [Gathering Lines X Salt	Water Disposal System 🔲 Othe	·**
	Pipeline Break Oil or Spill 🔲			
	Other (Explain)	, ————————————————————————————————————	·	
<u>)ESTRUCTIO</u>	Destination (Name and Location of treation	ing plant or other facility) St	Pit Disposal Use on Roads or	
	(Explain)			
	Location of Destruction	· · · · · · · · · · · · · · · · · · ·		
	Justification of Destruction			
	ICN: (APPLICATION MAY BE MADE certify that the information above is true and		edge and belief.	· ·
•	By LArry DEAN		Address 3001 W Courty	~ \\\
•	Tide Company Represent	tive	Signaum Confolk	
	Date 11-30-01		THE JOYMINAL MANAGE	Date 11-30-01
IL CONSERY	VATION DIVISION	N . N	/) ^ •	
proved By	eld Morga	Till= Healagic	A Petroleun Doice	12-3-01 DISTRIBUTION BY 000
COPY OF THIS F	FORM MUST BE ON LOCATION DURING	U TANK CLEANING, REMOVA	L OF SEDIMENT OIL OR	Sansa Fe
	HYDROCARBONS, AND MUST BE PRE DUS HYDROCARBONS AT THE TREATI			! File

Submit S copies to Appropriate District Office DISTRICTI

P.O.Box 1980, Hobos, NM 88241-1980

DISTRICT II P.O. Drawer DD. Ameria, NM 88211-0719

DISTRICT III 1000 Rio Brazos Rd, Azzac, NM 57410

State of New Mexico Energy, Minerals and Natural Resources Department

Form C-117 A Revised 4-1-91

OIL CONSERVATION DIVISION

P.O. Box 2088 Santa Fe, New Mexico 87504-2088

1 Overale: Transporter (2)

TANK CLEA	NING, SEDIMENT OIL REMOVAL, TRANSPORTATION O	F MISCELLANEOUS HY	DROCARBONS AND	DISPOSAL PERMIT
Operator or Owner	Conoco	Address_WesT	Co Road	Hobbs NN
Lease or Facility Name	: State J-2 #17	Location_		5-R36 E
OPERATION TO		Transportation of Miscelland	eous Hydrocarbons	icz - Twp Rze.
	Operator or Owner Representative authorizing work Robe	rt Brigal	ba	
	Date Work to be Performed 1/- 5- 01			
	TANK CLEANING DATA Tank Number Plw To	ank Volum	nt 300	
	Tank Type Welded SEDIMENT OIL OR MISCELLANEOUS HYDROCAL		ne Below Load Line	15
	Sediment Oil from: Pit Cellar 🛣 Other	r ·		
	MISCELLANEOUS OIL Tank Bosoms From: Pipeline Station Crude Terr	minal 🔲 Refinery 🗅	Other*	
	Catchings From: Gasoline Flant Gathering Lines	Salt Water Disposal Syste	en 🛭 Other	
	Pipeline Break Oil or Spill			
	*Other (Explain) Routine Clear	ning		·
ESTRUCTION	Destination (Name and Location of treating plant or other facility)	Sundance . Pit Disposal	(Not required prior to Dr	
•	(Explain)			
	Location of Destruction			
	Justification of Destruction			
	N: (APPLICATION MAY BE MADE BY SITTIER OF THE FO			
	Owner_CONOCO	Transponer	Pool Co)
. B	Robert Brigalba	Address 32	21 West	Co Road
T	THE CO Representative	_ Signature_Ka	udy Da	
I	Date //5- 0/	_ Tile Superi	VISOR	Date 11-5-01
CL CONSERVA proved By P		MARIE PETERSON LOGICAL / PETROLEI		OV 0 6 2001
STOYED BY	The Tay of the India	TECHNICIAN	Date	DISTRIBUTION BY OC
SCELLANEOUS H	RM MUST BE ON LOCATION DURING TANK CLEANING, RE YDROCARBONS, AND MUST BE PRESENTED WITH TANK I S HYDROCARBONS AT THE TREATING PLANT TO WHIICH	ROTTOMS, SEDIMENT OIL		Santa Fe

DISTRICTI P.O.Box 1980, Hobbs, NM 88241-1980

DISTRICT II P.O. Drawer DD, Ameria, NM 88211-0719

DISTRICT III
1000 Rio Brazos Rd, Azzec, NM 87410

State of New Mexico Energy, Minerals and Natural Resources Department

Form C-117 A Revised 4-1-91

OIL CONSERVATION DIVISION

P.O. Box 2088

Santa Fe, New Mexico 87504-2088

PERMIT NO. H-24056

1 Operator

TANK CLEA	ANING, SEDIMENT OIL REMOVAL, TRANSPORTATION OF MIS	CELLANEOUS HYDROCARBONS AND DISPOSAL FERMIT
perator or Owner	Conoco	Address West Co Rd Hobbs NM
sase or Facility Nar		·
יד אחרד ביביו	O BE PERFORMED:	U.L Sca - Twp Rge.
		portation of Miscellaneous Hydrocarbons
	Operator or Owner Representative authorizing work Len N	lajors
	Date Work to be Performed //- 5-01	
	TANK CLEANING DATA Tank Number 5 x 20 Hea	ater Volume
	Tank Type SEDIMENT OIL OR MISCELLANEOUS HYDROCARBOY	Volume Below Load Line
	Sediment Oil from: Pit Cellar 🔀 Other	
	MISCELLANEOUS OIL	
	Tank Bozoms From: Pipeline Susion Crude Terminal	
	Catchings From: Gasoline Flant Gathering Lines Gas	lt Water Disposal System 🔀 Other
	Pipeline Break Oil or Spill	
	*Other (Explain) Routine Cleaning	
<u>OLUME AND</u>	DESTINATION: Estimated Volume / O O Destination (Name and Location of treating plant or other facility)	Bbis. Field test volume of good oil Bbis. (Not required prior to Division approval) Evndance SWD
ESTRUCTION	N OF SEDIMENT OIL BY: Burning Capiain)	Pit Disposal Use on Roads or firewalls Cother
	Location of Destruction	
	Justification of Destruction	
	ON: (APPLICATION MAY BE MADE BY EITHER OF THE FOLLOW Entity that the information above is true and complete to the best of my known	
	Owner Conoco	Transport Pool Trucking
	By Len Majors	Address 3221 West Co Road
	Tide Co. Representative	Signature Roudy Davis
	Date	Tide Supervisor Date 11-5-01
L CONSERV	ATION DIVISION MAR	IE PETERSON NOV A 6 2001
proved By	Varie teleson Tile GEOLOGIC	
	TE	CHNICIAN DISTRIBUTION BY OCD
SCELLANEOUS F	DIMMUST BE ON LOCATION DURING TANK CLEANING, REMOV HYDROCARBONS, AND MUST BE PRESENTED WITH TANK BOTT	AL OF SEDIMENT OIL OR ONS, SEDIMENT OIL OF
MESCELLANEOU	US HYDROCARBONS AT THE TREATING PLANT TO WITICH IT IS	DELIVERED.

Submit S copies to Appropriate District Office
DISTRICTI

P.O.Box 1980, Hobbs, NM 88241-1980

DISTRICT II
P.O. Drawer DD, Arnesia, NM 88211-0719

DISTRICT III
1000 Rio Brazos Rd, Azzac, NM 87410

State of New Mexico Energy, Minerals and Natural Resources Department

Form C-117 A Revised 4-1-91

OIL CONSERVATION DIVISION

P.O. Box 2088

Santa Fe. New Mexico 87504-2088

PERMIT NO. H-24038

1 Transporter (2)

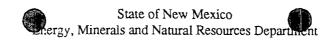
TANK CLEA	EANING, SEDIMENT OIL REMOVAL, TRANSPORTATION OF MISCELLANE	OUS HYD	OCARBONS.	AND DISPOSAL	
Operator or Owner	Phillips Petro. Address H	1060	B0x:66	Louing to-	NM
Lease or Facility Nam	- Philnex 3 Batt	Location P	MEGOD	Scc 36 Tow	nsh.11750ut
OPERATION TO	TO BE PERFORMED: Tank Cleaning Sediment Oil Removal Transportation of A	Miscellanco		Sec - Twp R	.ge. KAME33 EA)
	Operator or Owner Representative authorizing work DANIEL ROSE	수			
	Date Work to be Performed 10/29/0		····	·	
	TANK CLEANING DATA Tank Number H 1492	Volume	500 bbl		
,	Tank Type welled Flot Bother SEDEMENT OIL OR MISCELLANEOUS HYDROCARRON DATA	Volume	Below Load Line	14B15	
•	Sediment Oil from: Pit 🔲 Cellar 🔀 Other				
	MISCELLANEOUS OIL Tank Bonoms From: Pipeline Station Crude Terminal Refin	nery 🄀	Other 3	A 252627282	9303
	Catchings From: Gasoline Plant Gathering Lines Salt Water Disp	oosal System	Ø /Nort	or Opr	
	Pipeline Break Oil or Spill		202		23
	*Other (Explain) RoutinE Tank Clearne	9	<u> </u>	1000 ED	4/ 57/
			/E		م ^ر \
VOLUME AND	D DESTINATION: Estimated Volume 30 Bbis. Descination (Name and Location of treating plant or other facility) Sch	Field test	•	Olypical abbroard)	Bbls.
				······································	
DESTRUCTION	ON OF SEDIMENT OIL BY: Burning Pit Dispo	xxszl []	Use on Roads	or firewalls	Other
	Location of Destruction				
	Justification of Destruction				
I hereby ce	CON: (APPLICATION MAY BE MADE BY EITHER OF THE FOLLOWING) certify that the information above is true and complete to the best of my knowledge and be		o L Con	n PANY	
•	Owner Phillip Texto Transpor	4004	10.000	- 40	Road
	Tile 10060 Prater Signature		4	1-15	1
	Date 10/29/0/ Tide_5	Suffer	via	Date /D	129/01
IL CONSERVA	VATION DIVISION MARIE PETERS Jarie GEOLOGICAL / PET	SON TROLEUN	Λ	OCT 25	9 2001
pproved By	Tarus Peterson Tille GEOLOGICAL / TECHNICIA	<i>M</i>	Date_	ולאפואלדום	BYOCD
COPY OF THIS FO	ORM MUST BE ON LOCATION DURING TANK CLEANING, REMOVAL OF SEDI HYDROCARBONS, AND MUST BE PRESENTED WITH TANK BOTTOMS, SEDIM	MENT OIL	OR	1 Senia F	•

+ Submit 5 copies to Appropriate District Office DISTRICT I P.O.Box 1980, Hobbs, NM 88241-1980 DISTRICT II

DISTRICT III

P.O. Drawer DD, Artesia, NM 88211-0719

1000 Rio Brazos Rd, Aztec, NM 87410



Form C-117 A Revised 4-1-91

OIL CONSERVATION DIVISION

P.O. Box 2088 Santa Fe, New Mexico 87504-2088

Operator Transporter (2)

	TRANSPORTATION OF MISCELLANEOUS HYDROCARBONS AND DISPOSAL PERMIT
Operator or Owner RICE OFERATION	Address 144W, 74YWK HOLBS, D.M. 88140 H-J Location <u>SEC & 7265R37E</u>
Lease or Facility Name <u>IUSTIS</u> SWA WOLL	H-J Location <u>XCJ T363 R3 7 E</u> U.L Sec Twp Rge.
OPERATION TO BE PERFORMED:	
Tank Cleaning 🗌 Sedim	nent Oil Removal Transportation of Miscellaneous Hydrocarbons
Operator or Owner Representative author	rizing work <u>CRAILA MAX WELL</u>
Date Work to be Performed	-29-01
TANK CLEANING DATA Tank	Number N/A Volume 920 BBL
	Type Red woo) Volume Below Load Line N/K ANEOUS HYDROCARBON DATA
Sediment Oil from: Pit	Cellar Other
MISCELLANEOUS OIL Tank Bottoms From: Pipeli	ne Station Crude Terminal Refinery Other*
Catchings From: Gasoline Plant	Gathering Lines Salt Water Disposal System Other*
Pipeline Break Oil or Spill	
*Other (Explain)	
	ated VolumeBbls. Field test volume of good oilBbls. (Not required prior to Division approval) ting plant or other facility)Bbls. Field test volume of good oilBbls.
5 miles & on Enrice	
DESTRUCTION OF SEDIMENT OIL BY: (Explain)	Burning Pit Disposal Use on Roads or firewalls Other
Location of Destruction	
Justification of Destruction	
<u>CERTIFICATION</u> : (APPLICATION MAY BE MAD I hereby certify that the infomation above is true an	
Owner	Address Ap LOX 580 HOLF D.M. 8824/
Ву	Address 10 20x 580 HD 50.4. 8824/
Title	Signature Hours St. Lead
Date	Title Field Rep. Date 10/86/01
OIL CONSERVATION DIVISION	OCT 26 2001
Approved By hus Illians	TitleDate
A COPY OF THIS FORM MUST BE ON LOCATION DURI MISCELLANEOUS HYDROCARBONS, AND MUST BE PF OR MISCELLANEOUS HYDROCARBONS AT THE TREA'	

- Submit 5 copies to Appropriate District Office DISTRICTI P.O.Box 1980, Hobbs, NM 88241-1980

P.O. Drawer DD, Artesia, NM 88211-0719

DISTRICTI 1000 Rio Brazos Rd, Azzec, NM 87410

State of New Mexico ergy. Minerals and Natural Resources Department

Form C-117 A Revised 4-1-91

OIL CONSERVATION DIVISION

P.O. Box 2088

Santa Fe, New Mexico 87504-2088

1 Operato: 1 Transporter (2)

TANK CLEA	ANING, SEDIMENT OIL REMOVAL, TRANSPORTATION OF MISCEL	LANEOUS HYDROCARBONS AND DISPOSAL PERMIT
Operator or Owner	Amerada Hess Addin	=== 7000 5. Hury 322 Monument
Lease or Facility Nam	Monument aro Battery	Location 3N-38C. 35-19F-36 E
OPERATION TO	O BE PERFORMED:	U.L Scc Twp Rgc.
		ion of Miscellaneous Hydrocarbons
	Operator or Owner Representative authorizing work Hub Feerly	
	Date Work to be Performed 10 = 25 01	
,	TANK CLEANING DATA Tank Number T- 4035	Volume_500 h.
	TENKTOPE Flat Bottom SEDIMENT OIL OR MISCELLANEOUS HYDROCARBON DA	Volume Below Load Line 33 hls.
•	Sediment Oil from: Pit Cellar 🔀 Other	
	MISCELLANEOUS OIL Tank Bonoms From: Pipeline Station Crude Terminal	Refinery Other 1819202722222
	Catchings From: Gasoline Flant Gathering Lines Salt Wat	er Disposal System
	Pipeline Break Oil or Spill	er Disposal System
,	*Other (Explain) Routine Cleaning	15 89 15 88
		66 C.
•	DESTINATION: Estimated Volume 100 Bbi Destination (Name and Location of treating plant or other facility) Sund	(Not required prior to Division approval)
	Description (Name and Location of treating plant of other facility). ACTUS	ance Dervices
7 E E E E E E E E E E E E E E E E E E E	NOT SERVICENT ON THE	
	N OF SEDIMENT OIL BY: Burning P (Explain)	it Disposal Use on Roads or firewalls Other
	Location of Destruction <u>Sundance</u> <u>Services</u>	
	Justification of Destruction	
	ON: (APPLICATION MAY BE MADE BY EITHER OF THE FOLLOWING emify that the infomation above is true and complete to the best of my knowledge	
	Owner Amerada Hess	ransport Tool Company TEXAS NTD
	By Hub Perry	daress 3221 West Country RD. Hohos N.M.
	Tile Lease Operator	Ensure Maneral Gamona
I	Date Oct. 25,01	ile Supervisor Date Oct. 25.01
7	MARIE P Marie Vellerson Title GEOLOGICAL	ETERSON OCT 25 2001
oproved By	TECH TECH	NICIAN Date DISTRIBUTION BY OCD
	ORM MUST BE ON LOCATION DURING TANK CLEANING, REMOVAL O	

R MESCELLANEOUS HYDROCARBONS AT THE TREATING PLANT TO WHICH IT IS DELIVERED.

Submit 5 copies to Appropriate Discrict Office
DISTRICT 1

DISTRICT II

DISTRICT I P.O.Box 1980, Hobbs, NM 88241-1980

P.O. Drawer DD, Amesia, NM 88211-0719 <u>DISTRICT III</u> 1000 Rio Brazos Rd, Azzec, NM 87410

State of New Mexico Thergy, Minerals and Natural Resources Department

Form C-117 A Revised 4-1-91

l Transporter (2)

OIL CONSERVATION DIVISION

P.O. Box 2088

Santa Fe, New Mexico 87504-2088

PERMIT NO. H-24025

	Phillips	PET	ATATION OF MISCE				
Lease or Facility Na	me Philmex	BTry # 2				,	
•	TO BE PERFORME	(uion of Miscellaneous	U.L Sec.	- Twp Rge.	
	•	resentative authorizing work_	Tom To	ylor			
		7 DATA Tank Number H	·1515 H·15	74 Volume_			
	SEDIMENT OIL O	Tank Type2/ DR MISCELLANEOUS F	O HYDROCARBON D.	Volume Be	elow Load Line	14	
	Sediment Oil from:	Pit Cellar	○ Other				
	Tank Bonoms From:		Crude Terminal	, ,	Other*		
	Pipeline Break Oil or S	_)		,,, 01.6.		
<u>VOLUME ANI</u>	Destination (Name and	Estimated Volume			olume of good oil Now required print to Division SUO		bls.
DESTRUCTIO	N OF SEDIMENT (Explain)	OIL BY:	Burning	Pit Disposal	Use on Roads or firewa	uliz 💟	Other
	Location of Destruction						
ERTIFICATI	ION · (APPLICATION	MAY BE MADE BY EITHE	R OF THE FOLLOWIN	G)			
		above is true and complete to	the best of my knowledg		1 Co	·	
	Title Compa	ny Rep		Address <u>3221</u> Signature <u>Ran</u>	West Co dy Dan	Rd	
	Date 10-24-	<u>01</u>		Tide Supervi-	50/)ate	14-01
IL CONSERV	ATTON DIVISION		MARIE F	PETERSON / PETROLEUM	OCT	2 4 200	1
pproved By	- June 7	silvoir-	* * * * * * * * * * * * * * * * * * * *	NICIAN	<u></u>	TRIBUTION BY OC	Đ
SCELLANEOUS:	HYDROCARBONS, AN	CATION DURING TANK CL TO MUST BE PRESENTED W AT THE TREATING PLANT	VITH TANK BOTTOMS	, SEDIMENT OIL	R	1 Santa Fe 1 File 1 Operator	_

District I 1625 N. French Dr., Hobbs, NM 88240 District II 811 South First, Artesia, NM 88210 District III 1000 Rio Brazos Road, Aztec, NM 87410 District IV 2040 South Pacheco, Santa Fe, NM 87505

State of New Mexico Energy Minerals and Natural Resources

Form C-117 A Revised March 17, 1999

Oil Conservation Division 2040 South Pacheco Santa Fe, NM 87505 Submit 5 Copies to Appropriate District Office

PERMIT NO. H24015

TANK CLEANING, SE	Verbal : Marie DIMENT OIL REMOVAL, TRANSPORTATION OF MISCELLANEOUS HYDROCARBONS AND DISPOSAL PERMIT
	Permian Resources, Inc. Address P.O. Box 590, Midland, TX 79702
Lease or Facility Name	7 Rivers Queen Unit #1 Location Sec. 34 T-24-S, R-36-E U.LSecTwpRge.
OPERATION TO BE	, •
Operator or Ow	ner Representative authorizing work Juan Dominguez
Date Work to b	e Performed 10-23-01 7 Days Permit NING DATA Tank Number Volume 90 BBLS
SEDIMENT	Tank Type Volume Below Load Line OIL OR MISCELLANEOUS HYDROCARBON DATA
Sediment Oil fro	m: Pit Cellar Other
MISCELLA! Tank Bottoms F	_
Catchings From	Gasoline Plant Gathering Lines Salt Water Disposal System Other*
	Pipeline Break Oil or Spill
*Other (Explain	
VOLUME AND DESTI	NATION: Estimated Volume 90 Bbls. Field test volume of good oil Bbls. (Not required prior to Division approval) are and Location of treating plant or other facility) Sundance
DESTRUCTION OF SE	
(Explain)	
•	ruction
	estruction
	PPLICATION MAY BE MADE BY EITHER OF THE FOLLOWING) mation above is true and complete to the best of my knowledge and belief
	andy Bruno Pesources
Ву	andy Will Address P.O. Box 590
TitleP	resident Signature Midland Tex 79702
Date1	0-22-01 915-685-0113 Title
OIL CONSERVATION	DIVISION 00212223242530 0001
Approved By Mar	MARIE PETERSON Title GEOLOGICAL / PETROLEUM Date Date
7	TECHNICIAN DISTRIBUTION BY OCD
MISCELLANEOUS HYDROC	TECHNICIAN TECHNICIAN TECHNICIAN DISTRIBUTION BY OCD ARBONS, AND MUST BE PRESENTED WITH TANK BOTTOMS, SEDIMENT OIL OR ARBONS AT THE TREATING PLANT TO WHICH IT IS DELIVERED.

Form C-117 A Revised 4-1-91

OIL CONSERVATION DIVISION

2040 Pacheco St. Santa Fe, NM 87505

PERMIT NO. 4 _ 24005

Operator
Transporter (2)

DISTRICT III
1000 Rio Brazos Rd, Aztec, NM 87410

P.O. Drawer DD, Artesia, NM 88211-0719

TANK CLEA	ANING, SEDIMENT OIL REMOVAL, TRANSPORTATION OF MIS	CELLANEOUS HYDROCARBONS AND DISPOSAL PERMIT
Operator or Owner_	Southwest Royalties	Address P.O. Box 5081 Hobbs, NM 88241
Lease or Facility Nam	e Mescalero Ridge #l	Location S17 T19S R35E
OPERATION TO	O BE PERFORMED: X Tank Cleaning Sediment Oil Removal Transp	U.L Sec Twp Rge.
	Operator or Owner Representative authorizing work Mr. Al P	erry
	Date Work to be Performed October 18, 2001	
	TANK CLEANING DATA Tank Number T-1, 2, 3	Volume300 bbls each
	Tank Type Steel Welded SEDIMENT OIL OR MISCELLANEOUS HYDROCARBON	
	Sediment Oil from: Pit Cellar Other	
	MISCELLANEOUS OIL Tank Bottoms From: Pipeline Station Crude Terminal	Refinery Dther*
	Catchings From: Gasoline Plant Gathering Lines Sal	t Water Disposal System Other*
	Pipeline Break Oil or Spill	
	*Other (Explain)	
YOLUME AND	DESTINATION: Estimated Volume 200 Destination (Name and Location of treating plant or other facility)	Bbls. Field test volume of good oil Bbls. (Not required prior to Division approval) Sundance Services
DESTRUCTION	N OF SEDIMENT OIL BY: Burning (Explain)	Pit Disposal Use on Roads or firewalls Other
	Location of Destruction	
	Justification of Destruction ON: (APPLICATION MAY BE MADE BY EITHER OF THE FOLLOwerlify that the information above is true and complete to the best of my known	· ·
	Owner	Transporter Maclaskey Oilfield Svcs.
	Ву	Address P.O. Box 580 Hobbs, NM 8824
	Title	Signature John Try
	Date	Title Sales Rep Date 10/18/01
7		RIE PETERSON BICAL / PETROLEUM BICAL / PETROLEUM
Approved By/	Jaris fetenon Title GEOLOG	TECHNICIAN Date DISTRIBUTION BY OCD
MISCELLANEOUS	DRM MUST BE ON LOCATION DURING TANK CLEANING, REMOV HYDROCARBONS, AND MUST BE PRESENTED WITH TANK BOTT US HYDROCARBONS AT THE TREATING PLANT TO WHICH IT IS	OMS, SEDIMENT OIL File

District I 1625 N. French Dr., Hobbs, NM 88240 District II 811 South First, Artesia, NM 88210 District III 1000 Rio Brazos Road, Aztec, NM 87410 District IV 2040 South Pacheco, Santa Fe, NM 87505

State of New Mexico Energy Minerals and Natural Resources

Revised March 17, 1999

Submit 5 Copies to

Oil Conservation Division 2040 South Pacheco

Appropriate District Office

Santa Fe, NM 8/505
TANK CLEANING, SEDIMENT OIL REMOVAL, TRANSPORTATION OF MISCELLANEOUS HYDROCARBONS AND DISPOSAL PERMIT
Operator or Owner Phillips Petroleum Co Address HC 60 Box 66 Loving for NM 8826
Lease or Facility Name Living stow Ridge BATT Location Sec 1 - T225 - R30 E U.L SecTwp Rgc.
OPERATION TO BE PERFORMED: Tank Cleaning Sediment Oil Removal Transportation of Miscellaneous Hydrocarbons
Operator or Owner Representative authorizing work Dane: / RosA
Date Work to be Performed OCTOBER 17 2001
TANK CLEANING DATA Tank Number # H 1345 Volume 500 BB15
Tank Type welded Flat Bottom Volume Below Load Line 14" SEDIMENT OIL OR MISCELLANEOUS HYDROCARBON DATA
Sediment Oil from: Pit Cellar Other
MISCELLANEOUS OIL Tank Bottoms From: Pipeline Station Crude Terminal Refinery Other*
Catchings From: Gasoline Plant Gathering Lines Salt Water Disposal System Other* Pipeline Break Oil or Spill
*Other (Explain)
VOLUME AND DESTINATION: Estimated Volume
DESTRUCTION OF SEDIMENT OIL BY: Burning Pit Disposal Use on Roads or firewalls Other
(Explain)
Location of Destruction
Justification of Destruction
CERTIFICATION: (APPLICATION MAY BE MADE BY EITHER OF THE FOLLOWING)

I hereby certify that the information above is true and complete to the best of my knowledge and belief.

Title Company

Owner Phillips Petroleum Co

OIL CONSERVATION DIVISION

Approved By

Supervisor

A COPY OF THIS FORM MUST BE ON LOCATION DURING TANK CLEANING, REMOVAL OF SEDIMENT OIL OR MISCELLANEOUS HYDROCARBONS, AND MUST BE PRESENTED WITH TANK BOTTOMS, SEDIMENT OIL OR MISCELLANEOUS HYDROCARBONS AT THE TREATING PLANT TO WHICH IT IS DELIVERED.

Date

DISTRIBUTION BY OCD Santa Fe File Operator Transporter (2)

Date 10-16-01

Submit 5 copies to Appropriate Directic Office

DISTRICTI

P.O.Box 1980, Hobbs, NM 88241-1980

DISTRICTIII

State of New Mexico

Lagy, Minerals and Natural Resources Department

Form C-117 A Revised 4-1-91

1 Transporter (2)

DISTRICT II P.O. Drawer DD, Ameria, NM 88211-0719

1000 Rio Brazos Rd, Azzec, NM 87410

P.O. Box 2088

Santa Fe, New Mexico 87504-2088

OIL CONSERVATION DIVISION

PERMIT NO. H-24009

TANK CLEA	ANING, SEDIMENT OIL REMOVAL, TRANSPORTATION OF MISC	CELLANEOUS HYDROCARBONS AND DISPOSAL PERMIT
Operator or Owner	Amerada	diress 7000 S HW 1 322 MONUMENT
•	: Monument Abo Bakery	Location SW - SEC 35-19 F - 36 E
	O BE PERFORMED:	U.L Scc Twp Rgc.
0. 210.1101. 1.		onation of Miscellaneous Hydrocarbons
	Operator or Owner Representative authorizing work Hub Pe	rry
	Date Work to be Performed 10-19-01	
•	TANK CLEANING DATA Tank Number 7-4034	Volume_ 500 bbl
	Tank Type Con e BoHom SEDIMENT OIL OR MISCELLANEOUS HYDROCARRON	Volume Below Load Line 33661
•	Sediment Oil from: Pit Cellar Other	
	MISCELLANEOUS OIL Tank Bottoms From: Pipeline Station	Refinery Other
	Catchings From: Gasoline Plant Gathering Lines Galt	Water Disposal System 🔀 Other
	Pipeline Break Oil or Spill	
	*Other (Explain) Routine Clean	ire
	DESTINATION: Estimated Volume 100 Destination (Name and Location of treating plant or other facility)	Bbls. Field test volume of good oilBbls. (Not required prior to Division sporoval)
<u>DESTRUCTION</u>	J OF SEDIMENT OIL BY: Burning (Explain)	Pit Disposal Use on Roads or firewalls 🔀 Other
	Location of Destruction Sundance	
	Justification of Destruction	
	N: (APPLICATION MAY BE MADE BY EITHER OF THE FOLLOW nify that the infomation above is true and complete to the best of my knowledge.	edge and belief.
	Owner Amerada Hess	Transponer tool Company Texas LTD
÷	By Hub terry	Address 3221 west County RD Habbe DM
	Tide boase operator	Signature Treeman your
:	Date 10-19-01	Title Oferation Supt. Date 10-19-01
Sproved By		PETERSON OCT 19 2001
/		CHNICIAN DISTRIBUTION BY OCD
SCETTVNEORS H	RM MUST BE ON LOCATION DURING TANK CLEANING, REMOVA YDROCARBONS, AND MUST BE PRESENTED WITH TANK BOTTO IS HYDROCARBONS AT THE TREATING PLANT TO WHICH IT IS D	MS, SEDIMENT OIL I File

District I 1625 N. French Dr., Hobbs, NM 88240 District II 811 South First, Artesia, NM 88210 District III 1000 Rio Brazos Road, Aztec, NM 87410 District IV 2040 South Pacheco, Santa Fe, NM 87505

State of New Mexico Energy Minerals and Natural Resources

Form C-117 A Revised March 17, 1999

Oil Conservation Division 2040 South Pacheco Santa Fe, NM 87505 Submit 5 Copies to Appropriate District Office

File

Operator
Transporter (2)

PERMIT NO. / 2 3 98

perator or Owner <u>EONOCO</u>	Address ! 1406 N¶West COUNTY
ease or Facility Name Semu BMT Battery	
DPERATION TO BE PERFORMED: Tank Cleaning Sediment Oil Remove	U.L SecTwp Rge. val Transportation of Miscellaneous Hydrocarbons
Operator or Owner Representative authorizing work	Crowford Adams
Date Work to be Performed 10-9-01 TANK CLEANING DATA Tank Number 86	581 Volume 400
Tank TypeCONE SEDIMENT OIL OR MISCELLANEOUS HYDRO	BOTTOM Volume Below Load Line 33 bbls CARBON DATA
Sediment Oil from: Pit Cellar X Other	ध
MISCELLANEOUS OIL Tank Bottoms From: Pipeline Station Crude	e Terminal Refinery X Other*
Catchings From: Gasoline Plant Gathering Lines Pipeline Break Oil or Spill	Salt Water Disposal System Other*
*Other (Explain) ROUTINE T	ANK CLEANING
Destination (Name and Location of treating plant or other facility) DESTRUCTION OF SEDIMENT OIL BY: Burning	(Not required prior to Division approval)
(Explain)	
Location of Destruction	
Justification of Destruction	
EERTIFICATION: (APPLICATION MAY BE MADE BY EIT hereby certify that the information above is true and complete to the best	
Owner CONOCO INC	Transporter POOL COMPANY OF TEXAS
By Crawford Adams	Address 3221 wCounty road
Title REPRESENTATIVE	Signature
	Title TRUCK SUPERVISOR Date 10-9-01
Date Oct 9 th 2001	
DIL CONSERVATION DIVISION	MARIE PETERSON OCT 0 9 20
DIL CONSERVATION DIVISION	MARIE PETERSON OCT 0 9 20 GEOLOGICAL / PETROLEUM Date TECHNICIAN DISTRIBUTION BY OC

MISCELLANEOUS HYDROCARBONS AT THE TREATING PLANT TO WHICH IT IS DELIVERED.

District I 1625 N. French Dr., Hobbs, NM 88240 District II 811 South First, Artesia, NM 88210 District III 1000 Rio Brazos Road, Aztec, NM 87410 District IV 2040 South Pacheco, Santa Fe, NM 87505

State of New Mexico Energy Minerals and Natural Resources

Form C-117 A Revised March 17, 1999

Submit 5 Copies to Appropriate District Office

Oil Conservation Division 2040 South Pacheco Santa Fe, NM 87505

PERMIT NO. #_2398:

TANK CLEANING, S	EDIMENT OIL REMOVAL, TRANSPORTATION	OF MISCELLANEOUS HYDROCA	ARBONS AND I	DISPOSAL PERMIT
Operator or Owner <u>Cor</u>	1000	Address 1406 N	West COUI	NTY RD¶
Lease or Facility Name	Hardy 36 St Battery	LocationS	ec 20 ft 20	S_R37E
OPERATION TO BE	PERFORMED: Tank Cleaning Sediment Oil Remova	Transportation of Mis		-Twp Rge.
Operator or O	wner Representative authorizing workBr	ent_Washington		
Date Work to TANK CLE	be Performed 10-9-01 ANING DATA Tank Number 4725 -	4743 Volume	400	
<u>SEDIMENT</u>	Tank Type <u>F1at_Bot</u> OIL OR MISCELLANEOUS HYDROC		low Load Line_	33bbls
Sediment Oil f	rom: Pit Cellar x Other			
MISCELLA Tank Bottoms Catchings From	n: Gasoline Plant Gathering Lines			
*Other (Explai	Pipeline Break Oil or Spill n) Rot	ıtine Tank Cleaning		
DESTRUCTION OF S (Explain)		Pit Disposal Use on Ro	pads or firewalls	
	estruction			
CERTIFICATION: (Destruction APPLICATION MAY BE MADE BY EITH formation above is true and complete to the best of	ER OF THE FOLLOWING)		
OwnerC	PROCO Inc	Transporter POO	1 Company	Of Texas
By <u>Cra</u>	wford Adams	Address 3221 W	County R	oad
Title <u>Re</u> r	resentative	Signature		
	t9th 2001	Title Truck Sup	pervisor	Date 10-9-01
Approved By	Aris Ellerson Title	MARIE PETERSON GEOLOGICAL / PETROLEI	UM Date	OCT 0 9 2001
MISCELLANEOUS HYDRO	UST BE ON LOCATION DURING TANK CLEANIN OCARBONS, AND MUST BE PRESENTED WITH TA OCARBONS AT THE TREATING PLANT TO WHICH	NK BOTTOMS, SEDIMENT OIL OF	OR *	DISTRIBUTION BY OCD Santa Fe File Operator Transporter (2)

Submit 5 copies to Appropriate District Office

DISTRICT I
P.O.Box 1980, Hobbs, NM 88241-1980

State of New Mexico
Energy, Minerals and Natural Resources Department

Form C-117 A Revised 4-1-91

DISTRICT II
P.O. Drawer DD, Artesia, NM 88211-0719
DISTRICT III

P.O. Box 2088 Santa Fe, New Mexico 87504-2088

OIL CONSERVATION DIVISION

PERMIT NO. H-23965

Operator
Transporter (2)

1000 Rio Brazos Rd, Aztec, NM 87410

TANK CLEANING, SEDIMENT OIL REMOVAL, TRANSPORTATION OF I	MISCELLANEOUS HYDROCARBONS AND DISPOSAL PERMIT
Operator or Owner. RICE OFERATING	Address 121 W. TAYLOR HOBBS, D.M. 88240
Lease or Facility Name B-05w0 Well N-18	Location SEC 18 TAQS A 37E
OPERATION TO BE PERFORMED:	U.L Sec Twp Rge.
4 -	ansportation of Miscellaneous Hydrocarbons
Operator or Owner Representative authorizing work 300 KA	MADNE
Date Work to be Performed 9-28-01	
TANK CLEANING DATA Tank Number W/A	Volume 450 BBL
Tank Type <u>FIPER BLASS</u> SEDIMENT OIL OR MISCELLANEOUS HYDROCARE	Volume Below Load Line V/A
Sediment Oil from: Pit Cellar Other	
MISCELLANEOUS OIL Tank Bottoms From: Pipeline Station Crude Termin	nal Refinery Diher*
Catchings From: Gasoline Plant Gathering Lines	Salt Water Disposal System Other*
Pipeline Break Oil or Spill	
*Other (Explain)_	
VOLUME AND DESTINATION: Estimated Volume 200	Bbls. Field test volume of good oilBbls.
Destination (Name and Location of treating plant or other facility)	(Not required prior to Division approval) SUMMANCE PARABO SUD.
5 miles E. OF Eurice D. M. ON STATE A	f A .
DECEMBLICATION OF CERTIFICATION ON DA	_
(Explain)Burning	Pit Disposal Use on Roads or firewalls Other
Location of Destruction	
Justification of Destruction_	
CERTIFICATION: (APPLICATION MAY BE MADE BY EITHER OF THE FOL. I hereby certify that the infomation above is true and complete to the best of my k	
Owner	Transporter AMCLASKIY 3 ON FIFED Servica Inc.
Ву	Address P.D. BOX 5 80, Moles N. M. 88241
Title	Signature Hand Kell
Date	Title 5/145 / Date 9/2401
OIL CONSERVATION DIVISION	in the second of
Approved By Hay W. Wink Title X	all 11101R. Date 4/28/01
A COPY OF THIS FORM MUST BE ON LOCATION DURING TANK CLEANING, REM	DISTRIBUTION BY OCD Santa Fe
MISCELLANEOUS HYDROCARBONS, AND MUST BE PRESENTED WITH TANK BC OR MISCELLANEOUS HYDROCARBONS AT THE TREATING PLANT TO WHICH IT	OTTOMS, SEDIMENT OIL File

- Submit 5 copies to Appropriate District Office

<u>DISTRICT I</u>

P.O.Box 1980, Hobbs, NM 88241-1980

<u>DISTRICT II</u>

P.O. Drawer DD, Artesia, NM 88211-0719

1000 Rio Brazos Rd, Aztec, NM 87410

DISTRICT III

State of New Mexico
Lergy, Minerals and Natural Resources Department

Form C-117 A Revised 4-1-91

OIL CONSERVATION DIVISION

P.O. Box 2088 Santa Fe, New Mexico 87504-2088

PERMIT NO. H-23966

TANK CLEANING, SEDIMENT OIL REMOVAL, TRANSPORTATION OF MISCELLANEOUS HYDROCARBONS AND DISPOSAL PERMIT

Operator or Owner <u> </u>	E OPEKATIANY Ad	dress 1210. TAYLOR HOBBSDH. 88240
Lease or Facility Name	E OPERATING Ad	Location SECA T2/5R37E
OPERATION TO B		U.L Sec Twp Rge.
Ор	erator or Owner Representative authorizing work TON RAMPON	٤
	e Work to be Performed 10-1-01	
	NK CLEANING DATA Tank Number VA	Volume <i>500 BBL</i>
	Tank Type <u>FIBEY (* 1455</u> DIMENT OIL OR MISCELLANEOUS HYDROCARBON D	Volume Below Load Line N/A
Sed	iment Oil from: Pit Cellar Other	
	SCELLANEOUS OIL k Bottoms From: Pipeline Station Crude Terminal	Refinery Other*
Cat	chings From: Gasoline Plant Gathering Lines Salt W	ater Disposal System Other*
Pip	eline Break Oil or Spill	
*Ot	her (Explain)	
<u>త</u> DESTRUCTION O	tination (Name and Location of treating plant or other facility) SUMP SUMPLE SUBSTITUTE SUBSTITUTE AND STATE AS F SEDIMENT OIL BY: Burning	Pit Disposal Use on Roads or firewalls Other
Loc	ation of Destruction	
Just	ification of Destruction	
	: (APPLICATION MAY BE MADE BY EITHER OF THE FOLLOWIN that the infomation above is true and complete to the best of my knowled	
Own	ner	Transporter MA hARRY 3 ON FIRED Jewise Inc.
By_		Address P. D. BOX 5 10 110 185 D. 4 , 8824/
Title		Signature American Least
Date		Title 3115/20. Date 9/29/01
	MUST BE ON LOCATION DURING TANK CLEANING, REMOVAL	
IISCELLANEOUS HYD PR MISCELLANEOUS H	ROCARBONS, AND MUST BE PRESENTED WITH TANK BOTTOM YDROCARBONS AT THE TREATING PLANT TO WHICH IT IS DE	IS, SEDIMENT OIL LIVERED. File Operator Transporter (2)

+ Submit 5 copies to Appropriate District Office

<u>DISTRICT I</u>

P.O.Box 1980, Hobbs, NM 88241-1980

<u>DISTRICT II</u>

DISTRICT III

State of New Mexico
Lergy, Minerals and Natural Resources Department

Form C-117 A Revised 4-1-91

OIL CONSERVATION DIVISION

P.O. Box 2088 Santa Fe, New Mexico 87504-2088

PERMIT NO. <u>H-23923</u>

Operator
| Transporter (2)

1000 Rio Brazos Rd, Aztec, NM 87410

P.O. Drawer DD, Artesia, NM 88211-0719

Operator or Owner RICE OF THE ATURE	Address 1294), TRYLOK HOBBS, W.M. 88240
Lease or Facility Name B-1 3WD Well N-18	Address 1214), TAYLOK HOBBS, N.M. 88240 Location SEC18 T 225 R36 E
OPERATION TO BE PERFORMED: Tank Cleaning	U.L Sec Twp Rge. Transportation of Miscellaneous Hydrocarbons
Operator or Owner Representative authorizing work	DAMBADE
Date Work to be Performed 9-6-01	
TANK CLEANING DATA Tank Number V	A Volume YOO BBL
Tank Type LIBER SEDIMENT OIL OR MISCELLANEOUS HY	
Sediment Oil from: Pit Cellar	Other
MISCELLANEOUS OIL	_
Tank Bottoms From: Pipeline Station	Crude Terminal Refinery Other*
Catchings From: Gasoline Plant Gathering I	ines Salt Water Disposal System Other*
Pipeline Break Oil or Spill	
*Other (Explain)	
(Explain)	
Justification of Destruction	
CERTIFICATION: (APPLICATION MAY BE MADE BY EITHER OF I hereby certify that the infomation above is true and complete to the	
Owner	Transporter MACAMINEY'S OILFIELD SOF J. INC.
Ву	Transporter MACAMINEY'S OILFWLD SOND. Inc. Address P. D. DOKSCO, MOBBS, D.M., 9824/
Title	Signature Hans St. Lead
Date	Title Field Rep. Date 9/11/01
OIL CONSERYATION DIVISION	
Flands TAVI Ileans	manus a gol -1 -21
Approved By / William Statement Tit	le Distribution by OCD
A COPY OF THIS FORM MUST BE ON LOCATION DURING TANK CLEA	
MISCELLANEOUS HYDROCARBONS, AND MUST BE PRESENTED WIT	H TANK BOTTOMS, SEDIMENT OIL File

DISTRICT I

P.O.Box 1980, Hobbs, NM 88241-1980

DISTRICT II

P.O. Drawer DD, Artesia, NM 88211-0719

DISTRICT III 1000 Rio Brazos Rd, Aztec, NM 87410

State of New Mexico Er. y, Minerals and Natural Resources Department

Form C-117 A Revised 4-1-91

OIL CONSERVATION DIVISION

P.O. Box 2088 Santa Fe, New Mexico 87504-2088

PERMIT NO. <u>H 2392</u>

TANK CLEANING, SEDIMENT OIL REMOVAL, TRANSPORTATION OF MISCELLANEOUS HYDROCARBONS AND DISPOSAL PERMIT

perator or Owner RICE OPERATION	Address 122 W. TAY 40 & HOBBS V. U. 88240
case or Facility Name EME SWO Well M-9	Address 122 W, TAY 40 R, HOBBS V.U. 88240 Location 5EC 9 T 205 R 36 E
PERATION TO BE PERFORMED:	U.L Sec Twp Rge.
Tank Cleaning 🗌 Sediment Oil Ren	
Operator or Owner Representative authorizing work_	JON RAMADNE
Date Work to be Performed 9-6-01	
TANK CLEANING DATA Tank Number_	N/A Volume_ 900 BB1.
Tank Type Res SEDIMENT OIL OR MISCELLANEOUS	
Sediment Oil from: Pit Cell	ar Other
MISCELLANEOUS OIL Tank Bottoms From: Pipeline Station	Crude Terminal Refinery Other*
Catchings From: Gasoline Plant Gathe	ring Lines Salt Water Disposal System Other*
Pipeline Break Oil or Spill	
*Other (Explain)	
Smiles & of Endice, D.M. DESTRUCTION OF SEDIMENT OIL BY:	or other facility) SUNDANCE PARABO SUD Burning Pit Disposal Use on Roads or firewalls Othe
(Explain)	
Location of Destruction	
Justification of Destruction	
ERTIFICATION: (APPLICATION MAY BE MADE BY EITH I hereby certify that the infomation above is true and complete	•
Owner	Transporter MAC MSKERS Dilfiold Sav. Inc.
Ву	Address Box 540, HOBBS, D.H. 88241
Title	Signature Hany S. Res
Date	Title Field Ref. Date 9/0/01
OIL CONSERVATION DIVISION	
pproved By Linda Williams	
COPY OF THIS FORM MUST BE ON LOCATION DURING TANK IISCELLANEOUS HYDROCARBONS, AND MUST BE PRESENTEI R MISCELLANEOUS HYDROCARBONS AT THE TREATING PLA	D WITH TANK BOTTOMS, SEDIMENT OIL

DISTRICT II

Form C-117 A Revised 4-1-91

Santa Po

Operator
Transporter (2)

File

OIL CONSERVATION DIVISION

2040 Pacheco St. Santa Fe, NM 87505

PERMIT NO. H-23877

DISTRICT III 1000 Rio Brazos Rd, Aztec, NM 87410

P.O. Drawer DD, Artesia, NM 88211-0719

TANK CLEANING, SEDIMENT OIL REMOVAL, TRANSPORTATION OF MISCELLANEOUS HYDROCARBONS AND DISPOSAL PERMIT Saga Petroleum Corp., L.L.C. Address Z121 French Drive, Hobbs, NM 88240 State CL #1,3 Btry Location_ Lease or Facility Name U.L. - Sec. - Twp. - Rge. OPERATION TO BE PERFORMED: ▼ Tank Cleaning Sediment Oil Removal Transportation of Miscellaneous Hydrocarbons Alvin Wilks Operator or Owner Representative authorizing work_ Date Work to be Performed 500 bbls TANK CLEANING DATA Tank Number 16396-33 bb/s Tank Type Steel Bolted Volume Below Load Line SEDIMENT OIL OR MISCELLANEOUS HYDROCARBON DATA Sediment Oil from: Pit Cellar MISCELLANEOUS OIL Pipeline Station V Crude Terminal Refinery Tank Bottoms From: Other* Catchings From: Gasoline Plant Gathering Lines Salt Water Disposal System Other* Pipeline Break Oil or Spill *Other (Explain)_ 40 **VOLUME AND DESTINATION:** Estimated Volume Bbls. Field test volume of good oil Rhis. (Not required prior to Division approval) Destination (Name and Location of treating plant or other facility) **DESTRUCTION OF SEDIMENT OIL BY:** Burning Pit Disposal Other Use on Roads or firewalls (Explain) Location of Destruction Justification of Destruction_ <u>CERTIFICATION</u>: (APPLICATION MAY BE MADE BY EITHER OF THE FOLLOWING) I hereby certify that the infomation above is true and complete to the best of my knowledge and belief. Transporter Maclaskey Oilfield Sycs Owner Address P.O. Box 580 Hobbs NM 8824 By_ Title Date 8-10-0 Date OIL CONSERVATION DIVISION AUG 13 2000 Title CLERK SPECIALIST Approved By_ DISTRIBUTION BY OCD

A COPY OF THIS FORM MUST BE ON LOCATION DURING TANK CLEANING, REMOVAL OF SEDIMENT OIL OR MISCELLANEOUS HYDROCARBONS, AND MUST BE PRESENTED WITH TANK BOTTOMS, SEDIMENT OIL

OR MISCELLANEOUS HYDROCARBONS AT THE TREATING PLANT TO WHICH IT IS DELIVERED.

Submit 5 copies to Appropriate Discrete Calice
DISTRICTI
P.O.Box 1980, Hobbs, NM 85241-1980

State of New Mexico

Ergy, Minerals and Natural Resources Department

Form C-117 A Revised 4-1-91

DISTRICT II
P.O. Drawer DD, Arnesia, NM 88211-0719
DISTRICT III
1000 Rio Brazos Rd, Amee, NM 87410

aproved By

OIL CONSERVATION DIVISION
P.O. Box 2088
Santa Fe, New Mexico 87504-2088

PERMIT NO. 4 23860

TANK CLEANING, SEDIMENT OIL REMOVAL, TRANSPORTATION OF MISCELLANEOUS HYDROCARBONS AND DISPOSAL PERMIT Address HC 60 BOX Glo LOUINGION NM 88260 U.L. - Scz. - Twp. - Rgz. OPERATION TO BE PERFORMED: ▼ Tank Cleaning Sediment Oil Removal Transponation of Miscellaneous Hydrocarbons Date Work to be Performed_ Volume 500 BBI Tank TANK CLEANING DATA Tank Number_ Tank Type welded Flat Bottom Volume Below Load Line SEDIMENT OIL OR MISCELLANEOUS HYDROCARBON DATA Sediment Oil from: Pit Cellar N Other MISCELLANEOUS OIL Tank Bozoms From: Other Catchings From: Gasoline Flant Gathering Lines Salt Water Disposal System X Orher Piceline Break Oil or Spill Routine *Other(Explain)_ 80 VOLUME AND DESTINATION: Estimated Volume Bbis. Bbls. Field test volume of good oil (Not required prior to Division approval) Destination (Name and Location of treating plant or other facility). DESTRUCTION OF SEDIMENT OIL BY: Other Burning Pit Disposal Use on Roads or firewalls \Box (Expisin) Location of Destruction_ Justification of Destruction <u>TERTIFICATION</u>: (APPLICATION MAY BE MADE BY EITHER OF THE FOLLOWING) I hereby earlify that the infomation above is true and complete to the best of my knowledge and belief. Owner Phillips 88241 3208 Hobbs Communic Super U. SOR 7-3-2001 Date_ IL CONSERVATION DIVISION CLERK SPECIALIST

COPY OF THIS FORMMUST BE ON LOCATION DURING TANK CLEANING, REMOVAL OF SEDIMENT OIL OR (SCELLANEOUS HYDROCARBONS, AND MUST BE PRESENTED WITH TANK BOTTOMS, SEDIMENT OIL MISCELLANEOUS HYDROCARBONS AT THE TREATING PLANT TO WINCH IT IS DELIVERED.

I Sable Fe

I File


Operator

I Transporter (2)

P.O.Box 1980, Hobbs, NM 88241-1980

DISTRICT II
P.O. Drawer DD, Artesia, NM 88211-0719

DISTRICT III 1000 Rio Brazos Rd, Aztec, NM 87410



Form C-117 A Revised 4-1-91

Transporter (2)

OIL CONSERVATION DIVISION

P.O. Box 2088 Santa Fe, New Mexico 87504-2088


PERMIT NO. 4-23831

TANK CLE	ANING, SEDIMENT OIL REMOVAL, TRANSPORTATION	N OF MISCELLANEOUS HYDROCARBO	NS AND DISPOSAL PERMIT
Operator or Owner_	RICE OF ELATING.	Address 134 W. TAYLOR - HO	BBS N.M. 88240
Lease or Facility Nar	RICE OF ERATING.	Location SECIAR	255R37E
	O BE PERFORMED: Tank Cleaning Sediment Oil Removal	Transportation of Miscellaneous Hydrocarb	U.L Sec Twp Rge.
	Operator or Owner Representative authorizing work_5010	PAMPONE	
	Date Work to be Performed 7-16-01		
	TANK CLEANING DATA Tank Number NA	Volume 3 <i>O</i>	0
	Tank Type <u>F/Bekkel</u> SEDIMENT OIL OR MISCELLANEOUS HYDRO		Line
	Sediment Oil from: Pit Cellar (Other	
	MISCELLANEOUS OIL Tank Bottoms From: Pipeline Station Crude	Terminal Refinery Dther*	
	Catchings From: Gasoline Plant Gathering Lines	Salt Water Disposal System	Other*
	Pipeline Break Oil or Spill		
	*Other (Explain)		
VOLUME ANI	DESTINATION: Estimated Volume 130 Destination (Name and Location of treating plant or other faci 5 wiles N i w of Euroce In. 00 57	(Not required) Itity) Sundance PARABO SWA	good oilBbls. d prior to Division approval)
DESTRUCTIO	ON OF SEDIMENT OIL BY: Burnin		oads or firewalls Other
	(Explain)	1	
	Location of Destruction		•
	Justification of Destruction		1881
	ION: (APPLICATION MAY BE MADE BY EITHER OF THe certify that the infomation above is true and complete to the best	•	
	Owner	Transporter MACLASKEY'S	OILFIELD SERVICE INC
	Ву	Address P.O. BOX580, A	DILFIGHD SERVICE INC DBBS, D.M. 88241
	Title	Signature Hans	Red
	Date	Title Field Kep	Date 7/16/01
	VATION DIVISION Marie Stew 194 Title	CLERK SPECIALIST	JUL 16 2001
Approved By/	July Janus Inne	L	DISTRIBUTION BY OCD
MISCELLANEOUS	FORM MUST BE ON LOCATION DURING TANK CLEANING HYDROCARBONS, AND MUST BE PRESENTED WITH TADUS HYDROCARBONS AT THE TREATING PLANT TO WH	NK BOTTOMS, SEDIMENT OIL	Santa Fc File Operator

+ Submit 5 copies to Appropriate District Office
DISTRICT I
P.O.Box 1980, Hobbs, NM 88241-1980

P.O. Drawer DD, Artesia, NM 88211-0719

1000 Rio Brazos Rd, Aztec, NM 87410



Form C-117 A Revised 4-1-91

OIL CONSERVATION DIVISION

2040 Pacheco St.

Santa Fe, NM 87505

PERMIT NO. 4-23805

File

Operator
Transporter (2)

TANK CLEANING, SEDIMENT OIL REMOVAL, TRANSPORTATION OF MISCELLANEOUS HYDROCARBONS AND DISPOSAL PERMIT Lynx Petroleum Address P.O. Box 1708 Hobbs, NM 88241 Operator or Owner Reed Sanderson Lease S 3 T 20S R 36E Lease or Facility Name Location U.L. - Sec. - Twp. - Rge. OPERATION TO BE PERFORMED: Tank Cleaning Sediment Oil Removal Transportation of Miscellaneous Hydrocarbons Operator or Owner Representative authorizing work Mr. Marc Wise Date Work to be Performed July 3, 2001 Volume 300 bbl tank TANK CLEANING DATA Tank Number 15039 Tank Type Steel Welded Volume Below Load Line SEDIMENT OIL OR MISCELLANEOUS HYDROCARBON DATA Sediment Oil from: Pit Cellar Other MISCELLANEOUS OIL Pipeline Station XX Crude Terminal Refinery Tank Bottoms From: Other* Catchings From: Gasoline Plant Gathering Lines Salt Water Disposal System Other* Pipeline Break Oil or Spill *Other (Explain) 60 **YOLUME AND DESTINATION:** Estimated Volume Bbls. Field test volume of good oil Bbls. (Not required prior to Division approval) Sundance Services Destination (Name and Location of treating plant or other facility) **DESTRUCTION OF SEDIMENT OIL BY:** Burning Pit Disposal Use on Roads or firewalls Other (Explain)_ Location of Destruction _ Justification of Destruction <u>CERTIFICATION</u>: (APPLICATION MAY BE MADE BY EITHER OF THE FOLLOWING) I hereby certify that the infomation above is true and complete to the best of my knowledge and belief. Transporter Maclaskey Oilfield Sycs. Address P.O. Box 580 Hobbs, NM 88241 Sales Rep $D_{ate} 7/3/01$ OIL CONSERVATION DIVISION Title CLERK SPECIALIST DISTRIBUTION BY OCD Santa Po A COPY OF THIS FORM MUST BE ON LOCATION DURING TANK CLEANING, REMOVAL OF SEDIMENT OIL OR

MISCELLANEOUS HYDROCARBONS, AND MUST BE PRESENTED WITH TANK BOTTOMS, SEDIMENT OIL


OR MISCELLANEOUS HYDROCARBONS AT THE TREATING PLANT TO WHICH IT IS DELIVERED.

+ Submit 5 copies to Appropriate District Office

DISTRICT I

P.O.Box 1980, Hobbs, NM 88241-1980

DISTRICT II



Form C-117 A Revised 4-1-91

OIL CONSERVATION DIVISION

2040 Pacheco St. Santa Fe, NM 87505

PERMIT NO. 1/- 23794

Operator
Transporter (2)

DISTRICT III 1000 Rio Brazos Rd, Aziec, NM 87410

P.O. Drawer DD, Artesia, NM 88211-0719

TANK CLEA	ANING, SEDIMENT OIL REMOVAL, TRA	INSPORTATION OF MISCE	LLANEOUS HYDROC	ARBONS AND DISPOSAL PERMIT
Operator or Owner	Lynx Petroleum Inc.	Ad	dress P.O. Box	1708 Hobbs, NM 88241
Lease or Facility Nam	State 20 #1		Location	20 175 35
OPERATION TO	O BE PERFORMED:			U.L Sec Twp Rge.
	Tank Cleaning Sediment C	il Removal Transport	ation of Miscellaneous Hy	drocarbons
	Operator or Owner Representative authorizing	work Mr. Marc	Wise	
	Date Work to be Performed June	e 28, 2001	 	
	TANK CLEANING DATA Tank Number	erS-1	Volume 5	00 BBL
	Tank Type_ SEDIMENT OIL OR MISCELLANE	Steel Welded OUSHYDROCARBOND	Volume Below	w Load Line 33 BBL
	Sediment Oil from: Pit	Cellar Other		
	MISCELLANEOUS OIL Tank Bottoms From: Pipeline Sta	ation XX Crude Terminal	Refinery	Other*
	Catchings From: Gasoline Plant G	Gathering Lines 🔲 Salt W	ater Disposal System	Other*
	Pipeline Break Oil or Spill			
	*Other (Explain)			
VOLUME AND	DESTINATION: Estimated \	Volume 100		ume of good oilBbls.
	Destination (Name and Location of treating p	lant or other facility)	JUN DANCE	ot required prior to Division approval)
DESTRUCTION	N OF SEDIMENT OIL BY: (Explain)	Buming	Pit Disposal U	se on Roads or firewalls Other
	Location of Destruction			
	Justification of Destruction	····	·	
	ON: (APPLICATION MAY BE MADE BY ertify that the information above is true and con			
	Owner		Transporter Macla	askey Oilfield Svcs.
	Ву		Address P.O. By	ox 580 Hobbs, NM 8824
	Title		Signature Sole	- 4
	Date		Tide Sales Re	ep. Date 6/28/01
OIL CONSERV Approved By	Taris teleson	CLERK	SPECIALIST	Date JUN 2 8 2001
				DISTRIBUTION BY OCD
MISCELLANEOUS!	DRM MUST BE ON LOCATION DURING T HYDROCARBONS, AND MUST BE PRESE US HYDROCARBONS AT THE TREATING	NTED WITH TANK BOTTOM	AS, SEDIMENT OIL	Santa Po Pile

- Submit 5 copies to Appropriate District Office

DISTRICTI P.O.Box 1980, Hobbs, NM 88241-1980

State of New Mexico Energy, Minerals and Natural Resources Department

Form C-117 A Revised 4-1-91

DISTRICTI

P.O. Drawer DD, Artesia, NM 88211-0719

DISTRICT III

1000 Rio Brazos Rd, Azzec, NM 87410

OIL CONSERVATION DIVISION

2040 Pacheco St.

Santa Fe, NM 87505

TANK CLEANING, SEDIMENT OIL REMOVAL, TRANSPORTATIO	ON OF MISCELLANEOUS HYDROCARBONS AND DISPOSAL PERMIT
Operator or Owner RICE ORELATIVE	Address 122 W. TAYLOR HOBBS, N.M. 88241
Lease or Facility Name EME SWD Well #la-8	Location <u>SEC 8 T 305 R 36 E</u>
OPERATION TO BE PERFORMED:	UL - Sec Twp Rge.
	Transportation of Miscellaneous Hydrocarbons
Operator or Owner Representative authorizing work DANI	EL ARMENAARE Z
Date Work to be Performed 6-20-01	
TANK CLEANING DATA Tank Number N/A	Volume 400BBL
Tank Type <u>FIBER G. I.A.</u> SEDIMENT OIL OR MISCELLANEOUS HYDRO	Volume Below Load Line N/A CARBON DATA
Sediment Oil from: Pit Cellar (Other
MISCELLANEOUS OIL Tark Bottoms From: Pipeline Station Crude	Terminal Refinery Cther*
Catchings From: Gasoline Plant Gathering Lines	Salt Water Disposal System Cther*
Pipeline Break Oil or Spill	
*Cther(Explain)	
VOLUME AND DESTINATION: Estimated Volume	(Not required prior to Division approval)
EUNICE, D.M.	
DESTRUCTION OF SEDIMENT OIL BY: Bumin (Expiain)	g Pit Disposal Use on Roads or firewalls Cther
Location of Destruction	
Justification of Destruction	
CERTIFICATION: (APPLICATION MAY BE MADE BY EITHER OF TH I hereby certify that the information above is true and complete to the best	
Owner	Transporte MALLASKEY'S CHEREAD SERVICE IN.
Ву	Address P.O.BOX580 HOABS N.N. 88141
Title	Signature House & Ress
Date	Title Light Rep. Date 16/30/01
OIL CONSERVATION DIVISION	7
	CLERK SPECIALIST Date 6/20/01
A COPY OF THIS FORM MUST BE ON LOCATION DURING TANK CLEANING MISCELLANEOUS HYDROCARBONS, AND MUST BE PRESENTED WITH TA	DISTRIBUTION BY OC. I, REMOVAL OF SEDIMENT OIL OR NK BOTTOMS, SEDIMENT OIL File

OR MISCELLANEOUS HYDROCARBONS AT THE TREATING PLANT TO WHICH IT IS DELIVERED.

District I 1625 N. French Dr., Hobbs, NM 88240 District II 811 South First, Artesia, NM 88210 District III 1000 Rio Brazos Road, Aztec, NM 87410 District IV 2040 South Pacheco, Santa Fe, NM 87505

State of New Mexico Energy Minerals and Natural Resources

Form C-117 A Revised March 17, 1999

Oil Conservation Division 2040 South Pacheco Santa Fe, NM 87505

Submit 5 Copies to Appropriate District Office PERMIT NO

> Operator Transporter (2)

TANK CLEANING, S	EDIMENT OIL RE	EMOVAL, TRANS	PORTATION OF M	ISCELLANEC	OUS HYDROCA	ARBONS AND D	ISPOSAL PERMIT
Operator or Owner	Phillips	Artroleun	1 Co.	Address	HC-60	130X 66	Lo Virgton NA
ease or Facility Name	Vacuuem	Abo Btry	, * 3		_Location	34 U.L Sec.	/7 35 -Twp Rge.
PERATION TO BE		D:	t Oil Removal			cellaneous Hydro	
Operator or O	wner Representat	ive authorizing wo	ork Dewial	Rosa			
Date Work to TANK CLE	be Performed ANING DATA	6-14-01 Tank Numl	perNW overflo	w towk	Volume	2000 461	
<u>sediment</u>	OIL OR MIS		HYDROCARB		Volume Be	elow Load Line_	140 66/
Sediment Oil f	rom:	Pit Cellar	Other				•
MISCELLA Tank Bottoms	ANEOUS OIL From:	Pipeline Station	Crude Termina	al 🗌 Re	efinery	Other*	
Catchings From	n: Gasolir	ne Plant Gath	ering Lines Salt	Water Disposa	l System	Other*	
*Other (Explai		ne Break Oil or Spill thre Towk	Cleaning		2.05		
OLUME AND DEST	INATION:	Estimated Vol	ume/80	Bbls.	Field test vol	ume of good oil	Bbls.
Destination (N	ame and Location o	f treating plant or oth	ner facility) - \sum_{i}	udavce	,	(Not required prior	r to Division approval)
ESTRUCTION OF S	SEDIMENT OF	L BY:	Burning P	it Disposal	Use on Ro	oads or firewalls	Other
(Explain)		······					
Location of De	struction					<u> </u>	
Justification of	Destruction						
ERTIFICATION: (A tereby certify that the inf					,		
Owner $\overline{\mathcal{J}}$	Hillips Peti	roteum		Transpor	ter Pasl	Company	
Ву	aviel Rosa			Address_	3221 W	· Causty	ld. Hobbs, NM.
Title	mosary Re	presentati	<u>u</u>	Signature	- Goed	arrae	
Date	-14-01			Title 7	Ruck Su	Selvison	Date 6-14-01
IL CONSERVATIO	N DIVISION				•		
pproved By	vii f	ettron	Title CLE	RK SPE	CIALIST	Date_	JUN 15 201
	(، م	,			DISTRIBUTION BY OCD
COPY OF THIS FORM M ISCELLANEOUS HYDRO							Santa Fe File

MISCELLANEOUS HYDROCARBONS AT THE TREATING PLANT TO WHICH IT IS DELIVERED.

+ Submit 5 copies to Appropriate District Office

DISTRICT

P.O.Box 1980, Hobbs, NM 88241-1980

DISTRICT II

P.O. Drawer DD, Artesia, NM 88211-0719

DISTRICT III

1000 Rio Brazos Rd, Azzec, NM 87410

State of New Mexico Energy, Minerals and Natural Resources Department

Form C-117 A Revised 4-1-91

OIL CONSERVATION DIVISION

P.O. Box 2088

Santa Fe, New Mexico 87504-2088

TANK CLEANING, SEDIMENT OIL REMOVAL, TRANSPORTATION OF MISC	CELLANEOUS HYDROCARBONS AND DISPOSAL PERMIT
Operator or Owner NAdel & Gussman (Attn Ernie Little)	Address 2400 Charleia Blvd., Hobbs, NM 88240
Lacse or Facility Name TONTO ST 15 BAttery	
OPERATION TO BE PERFORMED:	U.L Sec Twp Rge.
Tank Cleaning Sediment Oil Removal Transport	
Operator or Owner Representative authorizing work <u>Ervic Litt</u>	le
Date Work to be Performed 6-7-01	
TANK CLEANING DATA Tank Number 395012	Volume 60 BBS
Tank Type <u>Soo Welded</u> SEDIMENT OIL OR MISCELLANEOUS HYDROCARBON	Volume Below Load Line DATA
Sediment Oil from: Pit Cellar Other	
MISCELLANEOUS OIL Tank Bottoms From: Pipeline Station Crude Terminal	Refinery Other*
Catchings From: Gasoline Plant Gathering Lines Salt	Water Disposal System Other*
Pipeline Break Oil or Spill	
*Other(Explain)	
VOLUME AND DESTINATION: Estimated Volume 60 Destination (Name and Location of treating plant or other facility) 5	(Not required prior to Division approvel)
DESTRUCTION OF SEDIMENT OIL BY: Burning (Explain)	Pit Disposal Use on Roads or firewalls Other
Location of Destruction	
Justification of Destruction	
CERTIFICATION: (APPLICATION MAY BE MADE BY EITHER OF THE FOLLOW I hereby certify that the information above is true and complete to the best of my know	•
Owner	Transporter ZIA Transports. INC
Ву	Address P.O. Box 513 Hobbs N.M 88241
Tide	Signature Walter Buto
Date	Title ASST MANAger Date 6-7-01
OIL CONSERVATION DIVISION Approved By Lude Williams Title all Me	

A COPY OF THIS FORM MUST BE ON LOCATION DURING TANK CLEANING, REMOVAL OF SEDIMENT OIL OR MISCELLANEOUS HYDROCARBONS, AND MUST BE PRESENTED WITH TANK BOTTOMS, SEDIMENT OIL

+ Submit 5 copies to Appropriate District Office

DISTRICT I

P.O.Box 1980, Hobbs, NM 88241-1980

DISTRICT II

DISTRICT III

P.O. Drawer DD, Artesia, NM 88211-0719

1000 Rio Brazos Rd, Aztec, NM 87410

State of New Mexico
Energy, Minerals and Natural Resources Department

Form C-117 A Revised 4-1-91

OIL CONSERVATION DIVISION

2040 Pacheco St.

Santa Fe, NM

NM 87505

PERMIT NO. 4-23734

Operator
Transporter (2)

TANK CLEA	ANING, SEDIMENT OIL REMOVAL, TRANSPORTATION OF MISC	ELLANEOUS HYDRO	CARBONS AND DISPOSAL PERMIT
Operator or Owner	Apache Corporation A	idress P.O. Box	34 Goldsmith, TX 79741
Lease or Facility Nam	e_ Payday #2	Location	S24 T20S R38E
OPERATION TO	D BE PERFORMED: [X] Tank Cleaning	tation of Miscellaneous l	U.L Sec Twp Rge. Hydrocarbons
	Operator or Owner Representative authorizing work Mr. John	Mendez	
	Date Work to be Performed May 30, 2001		
	TANK CLEANING DATA Tank Number 31295	Volume	500 bbls
	Tank Type Steel Welded SEDIMENT OIL OR MISCELLANEOUS HYDROCARBON I		low Load Line 36 bbls
. •	Sediment Oil from: Pit Cellar Other		
	MISCELLANEOUS OIL Tank Bottoms From: Pipeline Station	Refinery	Other*
	Catchings From: Gasoline Plant Gathering Lines Salt V	Vater Disposal System	Other*
	Pipeline Break Oil or Spill		
	*Other (Explain)		
<u>VOLUME AND</u>	DESTINATION: Estimated Volume 25 Destination (Name and Location of treating plant or other facility) S	1	olume of good oilBbls. (Not required prior to Division approval)
DESTRUCTION	N OF SEDIMENT OIL BY: Burning [Pit Disposal	Use on Roads or firewalls
	Location of Destruction		
	Justification of Destruction		
	ON: (APPLICATION MAY BE MADE BY EITHER OF THE FOLLOW ertify that the information above is true and complete to the best of my knowle		
	Owner	Transporter Macl	askey Oilfield Svcs.
	Ву	Address PAOA F	30x 580 Hobbs NM 88241
	Title	Signature N U	u Brewsh
	Date	Tide Sales F	Rep
OIL CONSERV	ATION DIXTSION		
Approved By)	SPECIALIST	Date MAY 29 2001
A COPY OF THIS PO	DRM MUST BE ON LOCATION DURING TANK CLEANING, REMOVA HYDROCARBONS, AND MUST BE PRESENTED WITH TANK BOTTO	L OF SEDIMENT OIL O MS, SEDIMENT OIL	DISTRIBUTION BY OCD Santa Fo File

OR MISCELLANEOUS HYDROCARBONS AT THE TREATING PLANT TO WHICH IT IS DELIVERED.

+ Submit 5 copies to Appropriate District Office **DISTRICT I**

P.O.Box 1980, Hobbs, NM 88241-1980

DISTRICT II P.O. Drawer DD, Artesia, NM 88211-0719

DISTRICT III 1000 Rio Brazos Rd, Aztec, NM 87410

State of New Mexico Energy, Minerals and Natural Resources Department

Form C-117 A Revised 4-1-91

Transporter (2)

OIL CONSERVATION DIVISION

P.O. Box 2088 Santa Fe, New Mexico 87504-2088

PERMIT NO. #_23730

Operator or Owner_	South west Royalties	Address PORO	5081 Hobbs Nmex8827
Lease or Facility Nar	me Citic Feel 3+4	Location	20 22 368
	O BE PERFORMED:		U.L Sec Twp Rge.
OFERATION I	Tank Cleaning Sediment Oil Removal	Transportation of Miscellaneous Hyd	rocarbons
	Operator or Owner Representative authorizing work	1 Perry	
	Date Work to be Performed 5-29-01	/	
	TANK CLEANING DATA Tank Number	Volume5	00
	Tank Type S Le L'E SEDIMENT OIL OR MISCELLANEOUS HYDR	Volume Below	Load Line
	Sediment Oil from: Pit Cellar	Other	
	MISCELLANEOUS OIL Tank Bottoms From: Pipeline Station Cru	nde Terminal 🗌 Refinery 🗍 (Other*
	Catchings From: Gasoline Plant Gathering Line	es Salt Water Disposal System	Other*
	Pipeline Break Oil or Spill		
	*Other (Explain)		
VOLUME AN	D DESTINATION: Estimated Volume //	(Not	me of good oilBbls. required prior to Division approval)
	Destination (Name and Location of treating plant or other for the plant of the plan	facility) SunDANCE	
	Destination (Name and Location of treating plant or other for the plant of the plan	facility) SUNDANCE	required prior to Division approval)
	Destination (Name and Location of treating plant or other for the plant of the plan	facility) SunDANCE	required prior to Division approval)
	Destination (Name and Location of treating plant or other for the plant of the plan	facility) SUNDANCE	required prior to Division approval)
DESTRUCTIO CERTIFICAT	Destination (Name and Location of treating plant or other for the plant of the plan	facility) SunDANCE ming Pit Disposal Use THE FOLLOWING)	required prior to Division approval)
DESTRUCTIO CERTIFICAT	Destination (Name and Location of treating plant or other for the struction	facility) Sun Dance ming Pit Disposal Use THE FOLLOWING) est of my knowledge and belief.	required prior to Division approval)
DESTRUCTIO CERTIFICAT	Destination (Name and Location of treating plant or other for the struction of Destruction	racility) SunDANCE THE FOLLOWING) est of my knowledge and belief. Transporter	e on Roads or firewalls Other
DESTRUCTIO CERTIFICAT	Destination (Name and Location of treating plant or other for the state of the stat	racility) SunDANCE THE FOLLOWING) est of my knowledge and belief. Transporter	a on Roads or firewalls Other
DESTRUCTIO CERTIFICAT	Destination (Name and Location of treating plant or other for the struction of Destruction	facility) SUNDANCE The Following) est of my knowledge and belief. Transporter MACA Address POBO	a on Roads or firewalls Other
DESTRUCTION CERTIFICAT I hereby	Destination (Name and Location of treating plant or other for the struction of Destruction	racility) SUNDANCE THE FOLLOWING) est of my knowledge and belief. Transporter MAC/ Address POBO Signature	askey Oilfield Scr So Date 5-29-01
DESTRUCTION CERTIFICAT I hereby	Destination (Name and Location of treating plant or other for the struction	racility) SUNDANCE THE FOLLOWING) est of my knowledge and belief. Transporter MAC/ Address POBO Signature	an Roads or firewalls Other Askey Oilfield Ser
DESTRUCTION CERTIFICAT I hereby OIL CONSER	Destination (Name and Location of treating plant or other for the struction	THE FOLLOWING) est of my knowledge and belief. Transporter MAC/ Address POBO Signature Title Jaly F-	Askey Oilfield Scr Date 5290/

P.O. Drawer DD, Artesia, NM 88211-0719

DISTRICT II

DISTRICT III

State of New Mexico Energy, Minerals and Natural Resources Department

Form C-117 A Revised 4-1-91

OIL CONSERVATION DIVISION

P.O. Box 2088

PERMIT NO H- 2312 L

Santa Fe File

> Operator Transporter (2)

1000 Rio Brazos Rd, Aztec, NM 87410	Santa Fe, New Mexico 87504-20	88 PERM	IIT NO. 17- 63/26
TANK CLEANING, SEDIMENT OIL REMOV	AL, TRANSPORTATION OF MISCELLAN	EOUS HYDROCARBONS	AND DISPOSAL PERMIT
Operator or Owner Rice Oper	ating Address	Location SECS	5.N.M. 88240
ease or Facility Name + 00	<u> </u>	Location SEC3/	7165 £39E
	- •	·	J.L Sec Twp Rge.
OPERATION TO BE PERFORMED: Tank Cleaning S	ediment Oil Removal Transportation of	f Miscellaneous Hydrocarbon	s
Operator or Owner Representative a	uthorizing work <u>NAWIEL ARMEN</u>	_	
Date Work to be Performed	May 25, 2001		
TANK CLEANING DATA T	ank Number NA	Volume	BL
	ank Type <u>F/BBBGLA 3 S</u> ELLANEOUS HYDROCARBON DATA	Volume Below Load Lis	ne338665
Sediment Oil from:	rit Cellar Other		
MISCELLANEOUS OIL Tank Bottoms From:	Pipeline Station	fineryOther*	
Catchings From: Gasoline Pla	ant Gathering Lines Salt Water Di	sposal System (Other*
Pipeline Break Oil or Spill			
*Other (Explain)			
VOLUME AND DESTINATION: Destination (Name and Location of	Estimated Volume /30 Bbls. of treating plant or other facility) 5 u n	•	od oil Bbls. ior to Division approval)
DESTRUCTION OF SEDIMENT OIL BY (Explain)	Burning Pit Di	isposal Use on Road	ds or firewalls Other
Location of Destruction			
Justification of Destruction		***	
CERTIFICATION: (APPLICATION MAY BE! I hereby certify that the infomation above is tr	MADE BY EITHER OF THE FOLLOWING) ue and complete to the best of my knowledge and	belief.	. A.C.
Owner	Trans	porter Maclas	Key (Viltreld Sus
Ву	Addre	:50 Bax 581	0, No bbs NN 8824/
Title	Signa	ture Muni	Drewson
Date	Title_	ON ES_	Date 5-25-01
OIL CONSERVATION DIVISION			0.4.N.4. A = 000A
Approved By Wary Illy	CLERK SPE	CIALIST	MAY 25 2001
			DISTRIBUTION BY OCD

A COPY OF THIS FORM MUST BE ON LOCATION DURING TANK CLEANING, REMOVAL OF SEDIMENT OIL OR MISCELLANEOUS HYDROCARBONS, AND MUST BE PRESENTED WITH TANK BOTTOMS, SEDIMENT OIL

OR MISCELLANEOUS HYDROCARBONS AT THE TREATING PLANT TO WHICH IT IS DELIVERED.

OR MISCELLANEOUS HYDROCARBONS AT THE TREATING PLANT TO WHICH IT IS DELIVERED.

State of New Mexico Energy, Minerals and Natural Resources Department

OIL CONSERVATION DIVISION

Form C-117 A Revised 4-1-91

DISTRICT II
P.O. Drawer DD, Artesia, NM 88211-0719

1000 Rio Brazos Rd, Aztec, NM 87410

DISTRICT III

2040 Pacheco St.

Santa Fe,

NM 87505

PERMIT NO. H- 23719

Operator

Transporter (2)

TANK CLE	EANING, SEDIMENT OIL REMOVAL, TRANSPORTATION OF MISCELLAN	EOUS HY	DROCA	AA SNOBRA	ID DISPOSA	AL PERM	TIN
Operator or Owner_	LYNX PETROLEUM Address	P.O.	вох	1708,	Hobbs,	NM	8824
Lease or Facility Na	meSprinkle Federal #1	_Location_		9	19	<i>35 a</i>	£
OPERATION T	TO BE PERFORMED:	5) (Sec Twp	Rge.	
	Tank Cleaning Sediment Oil Removal Transportation of Character Courses Representative authorizing work Wes Shie		ous Hyd	rocarbons			
	Operator of Owner Representative audiorizing work						
	Date Work to be Performed May 24, 2001						
	TANK CLEANING DATA Tank Number	Volum	ne	3-500			
	Tank Type <u>Steel Welded</u> SEDIMENT OIL OR MISCELLANEOUS HYDROCARBON DATA	Volum	e Below	Load Line	N/a	1	
	Sediment Oil from: Pit Cellar Other						
	MISCELLIANEOUS OIL Tank Bottoms From: Pipeline Station Crude Terminal Ref	inery [c	Other*			
	Catchings From: Gasoline Plant Gathering Lines Salt Water Dis	sposal Syste	m [Other	•		
	Pipeline Break Oil or Spill						
	*Other (Explain)						
	DESTINATION: Estimated Volume 200 Bbls. Destination (Name and Location of treating plant or other facility) SRI	Field to	est volur (Nor	ne of good oil required prior to 1		Bb	
DESTRUCTIO	ON OF SEDIMENT OIL BY: Burning Pit Dis (Explain)	sposal [Use	on Roads or	firewalls)ther
	Location of Destruction						
	Justification of Destruction						
	ION: (APPLICATION MAY BE MADE BY EITHER OF THE FOLLOWING) certify that the infomation above is true and complete to the best of my knowledge and	belief.					
	Owner Transg	oonter		ACLASKI	EY OILI	TELL	SER.
	ByAddres	55 A	P	.O. BO	K 580 I	lobbs	MN ,
	TitleSignat		erm	BU	www.		
	DateTitle	Sa	ales	Rep	Date	5/24/	01
OIL CONSERV	VATION DIVISION						
Approved By	Lay Wink Title FIELD REP_	I		Date	5/24/0	/	
	U FORM MUST BE ON LOCATION DURING TANK CLEANING, REMOVAL OF SE HYDROCARBONS, AND MUST BE PRESENTED WITH TANK BOTTOMS, SED				DISTRIBUT Sant File		-

DISTRICT!
P.O.Bax 1980, Hobbs, NM 88241-1980

Scate of New Mexico

Eros, Mineral and Natural Resources Department



Porm C-117 A **
Revised 4-1-91

DISTRICTII P.O. Drawer DD, Ancels, NM \$8211-0719 DISTRICTIII 1000 Rio Bennus Rd, Antec, NM \$7410

OIL CONSERVATION DIVISION
P.O. Box 2088
Santa Fe, New Mexico 87504-2088

PERMIT NO. <u>H-23717</u>

TANK CLEANING, SEDIMENT OIL REMOVAL, TRANSPORTATION OF MISCELLANEOUS HYDROCARBONS AND DISPOSAL PERMIT

posserer Owner_	Sage Energy		Addres DR.	3068 Midla	ind.Tx. 70701
esse or Facility Nas	NVANU			S2 T17s	R34e
)PERATION T	O BE PERFORMED: Task Cleaning	Sodiosed Oil Removal	Treesportation of Mis-		L. · Soc Twp Rge.
	Operator or Owner Represe	maive authorising work Edd	dy Elliott		
	Date Work to be Performed	5-23-01			
	TANK CLEANING D	ATA Tenk Number		Valume	
	SEDIMENT OIL OR	Tark Typa MISCELLANEOUS HYDRO	CARBON DATA	Volume Below Load Line	
•	Sodiment Cil from:	Pi Celler [] C	Piler .		
·	MISCELLANEOUS O	II. Pipeline Station Crede	Terminal Refinery	Other*	
	Caschings From: Gaso	Und Plans Onlinering Since	Sals Water Dispusal	67**** () OA	•••
	Pipeline Break Oil or Spill				•
	*Other (Explain)				
ESTRUCTION	OF SEDIMENT OF	21s R38e	Pis Disposal	Use on Roads o	r firevells [] Other
					· · · · · · · · · · · · · · · · · · ·
	Jestification of Democrics				
I temby co	rily that the information above	Y BE MADE BY EITHER OF THE wir in in and complete to the best of PGY	my knowledge and belief.	Gandy Corn	oration
_	Br				,N.M. 88267
_	Tule		Signature (Lee Sour	Blutho
Į.)ate		Tide Fie	ld Supervis	or Due
DIL CONSERVA	TION DIVISION Waxie	CLI Elbisigni This	ERK SPECIAL		MAY 25 2001
,,,,,,,,,,,,,,,,,,,,,,,,,,,,,,,,,,,,,,	1				DUTTU BUTTON BY OCD
		IN DURING TANK CLEANING, IST BE PRESENTED WITH TANK			Japie Fr
		E TREATING PLANT TO WELC		- 	File Operator
,					Transporter (2)

P.O.Box 1980, Hobbs, NM 88241-1980

DISTRICT II

P.O. Drawer DD, Artesia, NM 88211-0719

DISTRICT III 1000 Rio Brazos Rd, Aztec, NM 87410

State of New Mexico ergy, Minerals and Natural Resources Department

Form C-117 A Revised 4-1-91

Transporter (2)

OIL CONSERVATION DIVISION

P.O. Box 2088

Santa Fe, New Mexico 87504-2088

PERMIT NO. 1 - 23659

Operator or Owner_	BASIN Appliance	Address_P.OBO	K 1378	Hobbs Nmy
Lease or Facility Na	ame_StAJ. #/	Location	33	18 34
OPERATION "	TO BE PERFORMED:		U.L Sec.	- Twp Rge.
OTERATION		Transportation of Miscellaneous Hyd	rocarbons	
	Operator or Owner Representative authorizing work <u>Robb</u>	ert Layton		
	Date Work to be Performed 5-8-01			
	TANK CLEANING DATA Tank Number 3	Volume	30 BBL	
	Tank Type_5feel	Volume Below CARBON DATA	Load Line_ <i>66</i>	2
	Sediment Oil from: Pit Cellar 🗹 Ot	ther		
	MISCELLANEOUS OIL Tank Bottoms From:	Terminal Refinery C	Nher*	
	Catchings From: Gasoline Plant Gathering Lines	Salt Water Disposal System	Other*	
	Pipeline Break Oil or Spill			
	*Other(Explain)			
VOLUME AN	ND DESTINATION: Estimated Volume 130		ne of good oil	
<u>VOLUME AN</u>	·	(Not	ne of good oil	
<u>VOLUME AN</u>	Destination (Name and Location of treating plant or other facility)	(Not		
	·	ity) SUNDANCE (Not		on approval)
	Destination (Name and Location of treating plant or other facility ON OF SEDIMENT OIL BY: Burning	ity) SUNDANCE (Not	required prior to Divisi	on approval)
	Destination (Name and Location of treating plant or other facility ON OF SEDIMENT OIL BY: (Explain) Burning	ity) SUNDANCE (Not	required prior to Divisi	on approval)
DESTRUCTION OF THE PROPERTY OF	Destination (Name and Location of treating plant or other facility ON OF SEDIMENT OIL BY: (Explain) Location of Destruction	(Not SUN DANCE) BY Pit Disposal Use E FOLLOWING)	required prior to Divisi	on approval)
DESTRUCTION OF THE PROPERTY OF	Destination (Name and Location of treating plant or other facility ON OF SEDIMENT OIL BY: (Explain) Location of Destruction Justification of Destruction ION: (APPLICATION MAY BE MADE BY EITHER OF THE	(Not SUN DANCE) BY Pit Disposal Use E FOLLOWING)	required prior to Divisi	on approval)
DESTRUCTION OF THE PROPERTY OF	Destination (Name and Location of treating plant or other facility ON OF SEDIMENT OIL BY: (Explain) Location of Destruction Justification of Destruction FION: (APPLICATION MAY BE MADE BY EITHER OF THE y certify that the infomation above is true and complete to the best of	ity) SUNDANCE Pit Disposal Use E FOLLOWING) f my knowledge and belief.	required prior to Divisi	on approval)
DESTRUCTION OF THE PROPERTY OF	Destination (Name and Location of treating plant or other facility ON OF SEDIMENT OIL BY: (Explain) Location of Destruction Justification of Destruction FION: (APPLICATION MAY BE MADE BY EITHER OF THE y certify that the infomation above is true and complete to the best of Owner.	E FOLLOWING) f my knowledge and belief. Transporter 1/1/4	required prior to Divisi	on approval)
DESTRUCTION OF THE PROPERTY OF	Destination (Name and Location of treating plant or other facility ON OF SEDIMENT OIL BY: (Explain) Location of Destruction Justification of Destruction FION: (APPLICATION MAY BE MADE BY EITHER OF THE y certify that the information above is true and complete to the best of Owner By	SUPDANCE Not	required prior to Divisi	on approval)
DESTRUCTION CERTIFICAT I hereby	Destination (Name and Location of treating plant or other facility ON OF SEDIMENT OIL BY: (Explain) Location of Destruction Justification of Destruction FION: (APPLICATION MAY BE MADE BY EITHER OF THE y certify that the information above is true and complete to the best of Owner By Title	SUPDANCE Not	on Roads or firew	valls Other Ley Date 5-8-01
DESTRUCTION CERTIFICAT I hereby	Destination (Name and Location of treating plant or other facility ON OF SEDIMENT OIL BY: (Explain) Location of Destruction Justification of Destruction FION: (APPLICATION MAY BE MADE BY EITHER OF THE y certify that the infomation above is true and complete to the best of Owner By Title Date RVATION DIVISION	SUPDANCE Not	on Roads or firew	valls Other
CERTIFICAT I hereby OIL CONSER Approved By	Destination (Name and Location of treating plant or other facility ON OF SEDIMENT OIL BY: (Explain) Location of Destruction Justification of Destruction FION: (APPLICATION MAY BE MADE BY EITHER OF THE y certify that the infomation above is true and complete to the best of Owner By Title Date RVATION DIVISION	B FOLLOWING) If my knowledge and belief. Transporter Kelly Address P.O. Bo Signature Address Signature Si	on Roads or firew	valls Other Ley Date 5-8-01

Submit 5 copies to Appropriate District Office **DISTRICT I** P.O.Box 1980, Hobbs, NM 88241-1980 **DISTRICT II**

State of New Mexico Energy, Minerals and Natural Resources Department

Form C-117 A Revised 4-1-91

OIL CONSERVATION DIVISION

2040 Pacheco St. Santa Fe, NM 87505

PERMIT NO. # -23643

DISTRICT III 1000 Rio Brazos Rd, Aztec, NM 87410

P.O. Drawer DD, Artesia, NM 88211-0719

Operator or Owner Representative authorizing work _Mr . Al Perry Date Work to be Performed 5/3/01 TANK CLEANING DATA Tank Number N/A Volume 1000 bbls Tank Type Steel Bolted Volume Below Load Line 555 SEDIMENT OIL OR MISCELLANEOUS HYDROCARBON DATA Sediment Oil from: Pri Cellar Other MISCELLANEOUS OIL Tank Bottoms From: Pipeline Station Crude Terminal Refinery Other* Catchings From: Gasoline Plant Gathering Lines Salt Water Disposal System Other* Pipeline Break Oil or Spill *Other (Explain) Destination (Name and Location of treating plant or other facility) Sundance Services DESTRUCTION OF SEDIMENT OIL BY: Burning Pit Disposal Use on Roads or firewalls Other (Explain) Justification of Destruction	Operator or Owner_	Southwest Royalties Add	ress P.O. Bo	x 5081 Hol	obs, NM 882	41
OPERATION TO BE PERFORMED: Tank Cleaning Sediment Oil Removal Transportation of Miscellameous Hydrocarbons Operator of Owner Representative authorizing work Mr Al Perry	Lease or Facility Nan	cities Fed #1 SWD	Location	S20 T22S	R 36E	
Operator or Owner Representative authorizing work Mr. Al Perry Date Work to be Performed 5/3/01 TANK CLEANING DATA Tank Number N/A Volume 1000 bbls Tank Type_Steel Bolted Volume Below Load Line 565 SEDIMENT OIL OR MISCELLANEOUS HYDROCARBON DATA Sediment Oil from: Pit Cellar Other MISCELLANEOUS OIL Tank Bottom From: Pipeline Station Crude Terminal Refinery Other* Catchings From: Gassoline Plant Gathering Lines Salt Water Disposal System Other* Pipeline Break Oil or Spill **Other (Explain) VOLUME AND DESTINATION: Estimated Volume 390 Bbls. Field test volume of good oil Oceangement of the state of the s				U.L S	ec Twp Rge.	
Date Work to be Performed 5/3/01 TANK CLEANING DATA Tank Number N/A	OPERATION TO		tion of Miscellaneou	ıs Hydrocarbons		
Date Work to be Performed 5/3/01 TANK CLEANING DATA Tank Number N/A		Operator or Owner Representative authorizing work Mr. Al Perr	V			
Tank Type Steel Bolted Volume Below Load Line 656		5/3/01				
SEDIMENT OIL OR MISCELLANEOUS HYDROCARBON DATA Sediment Oil from:		TANK CLEANING DATA Tank Number N/A	Volume	1000 bb	ls	
MISCELLANEOUS OIL Tank Bottoms From:				Below Load Line 6	55	
Tank Bottoms From:		Sediment Oil from: Pit Cellar Other				
Pipeline Break Oil or Spill *Other (Explain) *Other (Explain) *Other (Explain) *Other (Explain) Destination (Name and Location of treating plant or other facility) Destination (Name and Location of treating plant or other facility) DESTRUCTION OF SEDIMENT OIL BY: (Explain) Location of Destruction Justification of Destruction GERTIFICATION: (APPLICATION MAY BE MADE BY EITHER OF THE FOLLOWING) I hereby certify that the infomation above is true and complete to the best of my knowledge and belief. Owner Transporter Maclaskey Oilfield Sycs. By Address P.O. Box 580 Hobbs, NM 8824 Title Signature When the information of the structure of the signature			Refinery [Other*		
Other (Explain) VOLUME AND DESTINATION: Estimated Volume 390 Bbls. Field test volume of good oil Bbls. (Not required prior to Division approval) Destination (Name and Location of treating plant or other facility) Sundance Services DESTRUCTION OF SEDIMENT OIL BY: Burning Pit Disposal Use on Roads or firewalls Other (Explain) Location of Destruction Justification of Destruction CERTIFICATION: (APPLICATION MAY BE MADE BY EITHER OF THE FOLLOWING) I hereby certify that the information above is true and complete to the best of my knowledge and belief. Owner Transporter Maclaskey Oilfield Svcs. By Address P.O.: Box 580 Hobbs, NM 8824		Catchings From: Gasoline Plant Gathering Lines Salt Wa	ter Disposal System	Other		
VOLUME AND DESTINATION: Estimated Volume		Pipeline Break Oil or Spill				
DESTRUCTION OF SEDIMENT OIL BY: Burning		*Other (Explain)				/
DESTRUCTION OF SEDIMENT OIL BY: Burning	VOLUME AND	DESTINATION: Estimated Volume 390 B		(Not required prior to Di		i.
(Explain) Location of Destruction Justification of Destruction CERTIFICATION: (APPLICATION MAY BE MADE BY EITHER OF THE FOLLOWING) I hereby certify that the infomation above is true and complete to the best of my knowledge and belief. Owner Transporter Maclaskey Oilfield Svcs. By Address P.O. Box 580 Hobbs, NM 8824 Title Signature New York		Destination (Name and Location of treating plant or other facility)	Sundance	e Services		,
Justification of Destruction CERTIFICATION: (APPLICATION MAY BE MADE BY EITHER OF THE FOLLOWING) I hereby certify that the information above is true and complete to the best of my knowledge and belief. Owner	<u>DESTRUCTIO</u>		Pit Disposal	Use on Roads or fi	rewails Oti	her
CERTIFICATION: (APPLICATION MAY BE MADE BY EITHER OF THE FOLLOWING) I hereby certify that the information above is true and complete to the best of my knowledge and belief. Owner		Location of Destruction				
I hereby certify that the information above is true and complete to the best of my knowledge and belief. Owner		Justification of Destruction				
Title						
TitleSignature Milan Dillust		Owner	Transporter Mac	claskey Oil	field Svcs	<u>. </u>
		Ву	Address P.O.	Вох 580 Но	bbs, NM 8	824
Date		Title	Signature NUA	n Drew		
		Date	Tide Sales	Rep	Date 5/3/0	1

Date MAY 0 3 2001.

A COPY OF THIS FORM MUST BE ON LOCATION DURING TANK CLEANING, REMOVAL OF SEDIMENT OIL OR MISCELLANEOUS HYDROCARBONS, AND MUST BE PRESENTED WITH TANK BOTTOMS, SEDIMENT OIL OR MISCELLANEOUS HYDROCARBONS AT THE TREATING PLANT TO WHICH IT IS DELIVERED.

DISTRIBUTION BY OCD Santa Fe File Operator Transporter (2) + Submit 5 copies to Appropriate District Office DISTRICTI

State of New Mexico

Energy, Minerals and Natural Resources Department

Form C-117 A Revised 4-1-91

P.O.Box 1980, Hobbs, NM 83241-1980 **DISTRICT II** P.O. Drawer DD, Artesia, NM 88211-0719

1000 Rio Brazos Rd, Aztec, NM 87410

DISTRICT III

OIL CONSERVATION DIVISION

2040 Pacheco St.

NM 87505 Santa Fe,

PERMIT NO.

File

Operator

TANK CLEANING, SEDIMENT OIL REMOVAL, TRANSPORTATION OF MISCELLANEOUS HYDROCARBONS AND DISPOSAL PERMIT Address P.O. BOX 52 TO HOBBS N.M. 88240 Operator or Owner MEW BOURNE OIL CO. Lease or Facility Name WILSHIRE FENERAL #/ Location 3EL 30 T 205 R 39 E OPERATION TO BE PERFORMED: Tank Cleaning Sediment Oil Removal Transportation of Miscellaneous Hydrocarbons Operator or Owner Representative authorizing work TEREV BUEK Date Work to be Performed 5-3-0/ Volume 210 881 TANK CLEANING DATA Tank Number Volume Below Load Line 2/_ Tank Type FIBERIALASS SEDIMENT OIL OR MISCELLANEOUS HYDROCARBON DATA Sediment Oil from: Pit Cellar Other MISCELLANEOUS OIL Pipeline Station 🔲 Crude Terminal 🔲 Refinery 🔲 Cther Tank Betterns From: Catchings From: Gasoline Plant Gathering Lines Salt Water Disposal System Cther* Pipeline Break Oil or Spill *Cther (Explain)_ VOLUME AND DESTINATION: Estimated Volume 30 Bbls. Field test volume of good oil_ _೨ರಿಟ. (Not required prior to Division approval) Destination (Name and Location of treating plant or other facility) SUNDANCE PARABO SUND 5 miles N. & G. OF EUNICE NIM. DESTRUCTION OF SEDIMENT OIL BY: Burning Pit Disposal Use on Roads or firewalls Cther (Explain) _ Location of Destruction Justification of Destruction CERTIFICATION: (APPLICATION MAY BE MADE BY EITHER OF THE FOLLOWING) I hereby certify that the infomation above is true and complete to the best of my knowledge and belief. Transporter MACLASKEY'S OIL FIELD SERV. INC Owner Address P.D. BOX 580, 408 85 N.M. 88241 OIL CONSERVATION DIVISIO MAY 02 2001 DISTRIBUTION BY CC Santa Fe A COPY OF THIS FORM MUST BE ON LOCATION DURING TANK CLEANING, REMOVAL OF SEDIMENT OIL OR

MISCELLANEOUS HYDROCARBONS, AND MUST BE PRESENTED WITH TANK BOTTOMS, SEDIMENT OIL

OR MISCELLANEOUS HYDROCARBONS AT THE TREATING PLANT TO WHICH IT IS DELIVERED.

- Submit 5 copies to Appropriate District Office

DISTRICTI

P.O.Box 1980, Hobbs, NM 88241-1980

DISTRICT II
P.O. Drawer DD, Artesia, NM 88211-0719

DISTRICT III
1000 Rio Brazos Rd, Azzec, NM 87410

State of New Mexico Energy, Minerals and Natural Resources Department

OIL CONSERVATION DIVISION

2040 Pacheco St.

Santa Fe, NM 87505

Form C-117 A Revised 4-1-91

permit no.<u>H-23636</u>

File

Operator

TANK CL	LEANING, SEDIMENT OIL REMOVAL, TRANSPORTATION OF	MISCELLANEOUS HYDROCARBONS	AND DISPOSAL PERMIT
Operator or Owner	MEWBOULDE OIL CO.	Address P.O. Box 5270 Hol	BS D. 4. 88240
Lease or Facility N	Same WILSHIRE FEDERAL #/	Location SEC307	
OPERATION	TO BE PERFORMED:	U.	L Sec Twp Rge.
	Tank Cleaning Sediment Oil Removal Tr	ansportation of Miscellaneous Hydrocarbons	
7	Operator or Owner Representative authorizing work TEREY	Bukk	
* .	Date Work to be Performed 5-3-01		
	TANK CLEANING DATA Tank Number 1275-1	276 Volume 500 BB	L (FACH)
	Tank Type BOLTES SEDIMENT OIL OR MISCELLANEOUS HYDROCARB	Volume Below Load Line	33BBL 5
	Sediment Oil from: Pit Cellar Other		
	MISCELLANEOUS OIL Tank Bottoms From: Pipeline Station Crude Termina	al Refinery Cther*	
	Catchings From: Gasoline Plant Gathering Lines G	Salt Water Disposal System 🔲 Cth	c .*
	Pipeline Break Oil or Spill		
	*Other (Explain)_		
VOLUME AN	ID DESTINATION: Estimated Volume 60	Bbis. Field test volume of good	oilBbis.
	Destination (Name and Location of treating plant or other facility)	· · · · · · · · · · · · · · · · · · ·	
	5 miles No & OF EUNICE N.M.		
DESTRUCTIO	ON OF SEDIMENT OIL BY: Burning (Explain)	Pir Disposal Use on Roads o	n firewalls Cther
	Location of Destruction		
	Justification of Destruction		
CERTIFICAT	TON: (APPLICATION MAY BE MADE BY EITHER OF THE FOLL	OWING)	
	r certify that the infomation above is true and complete to the best of my kn		
	Owner	Transporter MACIASKEY'S OIL	
	By	Address P.O.BOY 580, Hold	S. N.M. 88241
	Title	Signature Joseph. R.	and the same of th
•	Date	Title Field Ref	Date 5-1-0/
OIL CONSER	VATION DIVISION	Sign of the second	MAY 0 2 2001
Approved By	Taxi Storom Title CLERA	SPECIALIST Date	MAI UZ ZUUI
··· -/ (- LIO	DISTRIBUTION BY OC
A COPY OF THIS I	FORM MUST BE ON LOCATION DURING TANK CLEANING, REMO	OVAL OF SEDIMENT OIL OR	Santa Fo

MISCELLANEOUS HYDROCARBONS, AND MUST BE PRESENTED WITH TANK BOTTOMS, SEDIMENT OIL

OR MISCELLANEOUS HYDROCARBONS AT THE TREATING PLANT TO WHICH IT IS DELIVERED.

+ Submit 5 copies to Appropriate District Office **DISTRICT I** P.O.Box 1980, Hobbs, NM 88241-1980 DISTRICT II

DISTRICT III

P.O. Drawer DD, Artesia, NM 88211-0719

1000 Rio Brazos Rd, Aztec, NM 87410

State of New Mexico Energy, Minerals and Natural Resources Department

Form C-117 A Revised 4-1-91

OIL CONSERVATION DIVISION

2040 Pacheco St. NM 87505 Santa Fe,

Operator Transporter (2)

Operator or Owner	Rice Operating	Address_122 W.	Taylor Hobbs, NM 88240
Lease or Facility Nam	e EME SWD L-21	Location	S21 T21S R36E
OPERATION TO		ansportation of Miscellaneou	·
	Operator or Owner Representative authorizing work Mr. Dan i	lel Armendarez	
	Date Work to be Performed 4/26/01		
	TANK CLEANING DATA Tank Number N/A	Volume_	210 bbls
	Tank Type Fiberglass SEDIMENT OIL OR MISCELLANEOUS HYDROCARB		Selow Load Line 5 bbls
	Sediment Oil from: Pit Cellar Other		
	MISCELLANEOUS OIL Tank Bottoms From: Pipeline Station Crude Termin	al Refinery 🗌	Other*
	Catchings From: Gasoline Plant Gathering Lines	Salt Water Disposal System	Other*
	Pipeline Break Oil or Spill		
	*Other (Explain)		
VOLUME AND	DESTINATION: Estimated Volume 200 Destination (Name and Location of treating plant or other facility)		volume of good oilBbls. (Not required prior to Division approval) YVICES
DESTRUCTION	N OF SEDIMENT OIL BY: Burning	Pit Disposal	Use on Roads or firewalls Other
	(Explain)		and the second of the second o
	Location of Destruction Justification of Destruction		
	ON: (APPLICATION MAY BE MADE BY EITHER OF THE FOL entify that the information above is true and complete to the best of my k	•	
	Owner	Transporter Mac	laskey Oilfield Svcs.
	Ву	Address P.O.	Box 580 Hobbs, NM 88241
	Title	Signature 4	eur st. k.
	Date	Title Sales	Rep Date 4/26/01
OIL CONSERV	ATION-DIVISION	("The (caiss)	ADD BE OMA
Approved By	July Kuly Title		Date APK & 0 ZUUT
MISCELLANEOUS :	ORM MUST BE ON LOCATION DURING TANK CLEANING, REN HYDROCARBONS, AND MUST BE PRESENTED WITH TANK BO US HYDROCARBONS AT THE TREATING PLANT TO WHICH IT	OTTOMS, SEDIMENT OIL	OR Santa Fe

OIL CONSERVATION DIVISION

Form C-117 A Revised 4-1-91

P.O.Box 1980, Hobbs, NM 88241-1980

P.O. Drawer DD, Artesia, NM 88211-0719 **DISTRICT III**

DISTRICT II

P.O. Box 2088 Santa Fe, New Mexico 87504-2088 1000 Rio Brazos Rd, Aztec, NM 87410

PERMIT NO. H-23596

Operator Transporter (2)

	ANING, SEDIMENT OIL REMOVAL, TRANSPORTATION (EOG Resources	Address P.O. BOX	426 Punto IX 79777
Operator or Owner_	J. J. 2. 4/2	Location_	21-185-228
Lease or Facility Nan	ne regerar a rija	Location	U.L Sec Twp Rge.
OPERATION TO	O BE PERFORMED: Tank Cleaning Sediment Oil Removal	Transportation of Miscellaneous Hy	rdrocarbons
	Operator or Owner Representative authorizing work Can G	1 0 1	
	Date Work to be Performed 4/19/0/	y squiiar	
	TANK CLEANING DATA Tank Number	Volume	
	Tank Type SEDIMENT OIL OR MISCELLANEOUS HYDROCA		w Load Line
	Sediment Oil from: Pit Cellar Oth	er	
	MISCELLANEOUS OIL Tank Bottoms From: Pipeline Station Crude Te	· · · · · · · · · · · · · · · · · · ·	Other*
	Catchings From: Gasoline Plant Gathering Lines [Salt Water Disposal System	1 Other Seperator
	Pipeline Break Oil or Spill		
. •	*Other (Explain)		
	DESTINATION: Estimated Volume Destination (Name and Location of treating plant or other facility NOF SEDIMENT OIL BY:	, Sundance 3	lume of good oilBbls. Other condition of provided prior to Division of Div
	(Explain)		
	Location of Destruction		
	Justification of Destruction		
	(APPLICATION MAY BE MADE BY EITHER OF THE certify that the information above is true and complete to the best of	my knowledge and belief.	
	Owner		Energy Services, Inc.
	Ву	Address 418 S.	Grimes, Hobbs, NM 8824
	Title	Signature	www wade
	Date	Title Nispati	CherDate
OIL CONSERY	Marie Literson Title	Plak Spanel	12 4/19/nl
л _г рлочей ву	Turke Time	way yearing	Date C///D/ DISTRIBUTION BY OCD
MISCELLANEOUS	FORM MUST BE ON LOCATION DURING TANK CLEANING, HYDROCARBONS, AND MUST BE PRESENTED WITH TAND DUS HYDROCARBONS AT THE TREATING PLANT TO WHIC	K BOTTOMS, SEDIMENT OIL	Santa Fe File

+ Submit 5 copies to Appropriate District Office

DISTRICT I P.O.Box 1980, Hobbs, NM 88241-1980

DISTRICT III 1000 Rio Brazos Rd, Azzec, NM 87410

DISTRICT II P.O. Drawer DD, Artesia, NM 88211-0719

State of New Mexico Energy, Minerals and Natural Resources Department

Form C-117 A Revised 4-1-91

OIL CONSERVATION DIVISION

2040 Pacheco St.

Santa Fe, NM 87505

A 12913 PERMIT NO.__

perator or Owner	Phillips Petroleum Co.	Address Buckeye, NM
case or Facility Na	ame James E Federal # 8	Location NW/4, SE/4, 11-22S-30E
OPERATION 1	TO BE PERFORMED:	Location U.L Sec Twp Rge.
·	Tank Cleaning Sodiment Oil Removal	Transponstion of Miscellaneous Hydrocarbons
	Operator or Owner Representative authorizing work Art H	illiker/ Lease operator
	Date Work to be Performed March 3, 2001	
	TANK CLEANING DATA Tank Number	Volume
	Tank Type	Volume Below Load Line
	SEDIMENT OIL OR MISCELLANEOUS HYDROCA	RBON DATA
	Sediment Oil from: Pit Cellar 📆 Othe	u
	MISCELL'ANEOUS OIL Tank Bottoms From: Pipeline Station Crude Ter	minal Refinery Duber*
	Catchings From: Gasoline Flant Gathering Lines	Salt Water Disposal System Other
	Pipeline Break Oil or Spill	
	*Other(Explain) Leak from wellhead	
OLUME AN	DESTINATION: Estimated Volume 4— Destination (Name and Location of treating plant or other facility)	(Not nequired palor to Division approved)
	Destination (Name and Location of treating plant or other facility ON OF SEDIMENT OIL BY: Burning	(Not nequired palor to Division approved)
	Destination (Name and Location of treating plant or other facility	(Not exquised polor to Division approval) Sundance Services, Parabo Facilit Pit Disposal Use on Roads or firewalls
	Destination (Name and Location of treating plant or other facility ON OF SEDIMENT OIL BY: Burning (Explain)	(Not exquised polor to Division approval) Sundance Services, Parabo Facilit Pit Disposal Use on Roads or firewalls
ESTRUCTIO	Destination (Name and Location of treating plant or other facility ON OF SEDIMENT OIL BY: (Explain) Location of Destruction Parabo Facility	(Not emphased polar to Division approved) Sundance Services, Parabo Facilit Pit Disposal Use on Roads or firewalls On Leannice, NM FOLLOWING)
ESTRUCTIO	Destination (Name and Location of treating plant or other facility ON OF SEDIMENT OIL BY: Burning (Explain) Location of Destruction Parabo Facility Justification of Destruction	(Not emphased polar to Division approved) Sundance Services, Parabo Facilit Pit Disposal Use on Roads or firewalls On Leannice, NM FOLLOWING)
ESTRUCTIO	Destination (Name and Location of treating plant or other facility ON OF SEDIMENT OIL BY: Burning (Explain) Location of Destruction Parabo Facility Justification of Destruction TION: (APPLICATION MAY BE MADE BY EITHER OF THE FOR COMPUTE AND COMPUTE AN	(Not sepated prior to Division approval) Sundance Services, Parabo Facilit Pit Disposal Use on Roads or firewalls Of Eunice, NM FOLLOWING) my knowledge and belief.
DESTRUCTION TO THE PROPERTY OF	Destination (Name and Location of treating plant or other facility ON OF SEDIMENT OIL BY: Burning	(Not sepated polar to Division approval) Sundance Services, Parabo Facilit Pit Disposal Use on Roads or firewalls Of Eunice, NM FOLLOWING) my knowledge and belief. Transporter Key Transportation
DESTRUCTION TO THE PROPERTY OF	Destination (Name and Location of treating plant or other facility ON OF SEDIMENT OIL BY: Destination (Explain) Location of Destruction Parabo Facility Justification of Destruction TION: (APPLICATION MAY BE MADE BY EITHER OF THE FORCE OF THE FORC	(Not expained polar to Division approval) Sundance Services, Parabo Facilit Pit Disposal Use on Roads or firewalls Or , Eunice, NM FOLLOWING) my knowledge and belief. Transporter Key Transportation Address Eunice, NM
DESTRUCTION CERTIFICAT I hereby	Destination (Name and Location of treating plant or other facility ON OF SEDIMENT OIL BY: Burning (Explain) Location of Destruction Parabo Facility Justification of Destruction ION: (APPLICATION MAY BE MADE BY EITHER OF THE F Cortify that the information above is true and complete to the best of r Owner Phillips Petroleum Co. By Art Hilliker Title Lease Operator	(Not expained polar to Division approval) Sundance Services, Parabo Facilit Pit Disposal Use on Roads or firewalls Or , Eunice, NM FOLLOWING) my knowledge and belief. Transporter Key Transportation Address Eunice, NM Signature
DESTRUCTION CERTIFICAT I hereby	Destination (Name and Location of treating plant or other facility ON OF SEDIMENT OIL BY: [Explain] Location of Destruction Parabo Facility Justification of Destruction TION: (APPLICATION MAY BE MADE BY EITHER OF THE F Certify that the infomation above is true and complete to the best of r Owner Phillips Petroleum Co. By Art Hilliker Title Lease Operator Date 3/4/2001	(Not expained polar to Division approval) Sundance Services, Parabo Facilit Pit Disposal Use on Roads or firewalls Or , Eunice, NM FOLLOWING) my knowledge and belief. Transporter Key Transportation Address Eunice, NM Signature
DESTRUCTION CERTIFICAT I hereby	Destination (Name and Location of treating plant or other facility ON OF SEDIMENT OIL BY: (Explain) Location of Destruction Parabo Facility Justification of Destruction ION: (APPLICATION MAY BE MADE BY EITHER OF THE F Cortify that the information above is true and complete to the best of r Owner Phillips Petroleum Co. By Art Hilliker Title Lease Operator Date 3/4/2001	(Not expained polar to Division approval) Sundance Services, Parabo Facilit Pit Disposal Use on Roads or firewalls Or , Eunice, NM FOLLOWING) my knowledge and belief. Transporter Key Transportation Address Eunice, NM Signature
DESTRUCTION CERTIFICAT I hereby DIL CONSER OPPROVED BY	Destination (Name and Location of treating plant or other facility ON OF SEDIMENT OIL BY: (Explain) Location of Destruction Parabo Facility Justification of Destruction TION: (APPLICATION MAY BE MADE BY EITHER OF THE FACE OF THE PARABLE OF	(Not expected poles to Division approval) Sundance Services, Parabo Facilit Pit Disposal Use on Roads or firewalls On Eunice, NM FOLLOWING) my knowledge and belief. Transporter Key Transportation Address Eunice, NM Signature Title Date Distribution By Occ REMOVAL OF SEDIMENT OIL OR
CERTIFICAT I hereby COPY OF THIS GISCELLANEOUS	Destination (Name and Location of treating plant or other facility ON OF SEDIMENT OIL BY: (Explain) Location of Destruction Parabo Facility Justification of Destruction TION: (APPLICATION MAY BE MADE BY EITHER OF THE BY COntriby that the information above is true and complete to the best of mover Phillips Petroleum Co. By Art Hilliker Tale Lease Operator Date 3/4/2001 EVATION DIVISION Title	(Not expected poles to Division approval) Sundance Services, Parabo Facilit Pit Disposal Use on Roads or firewalls On , Eunice, NM FOLLOWING) my knowledge and belief. Transporter Key Transportation Address Eunice, NM Signature Title Date DESTRIBUTION BY COD REMOVAL OF SEDIMENT OIL OR RESOURCE Parabo Facilit October October October DESTRIBUTION BY COD Santa Fe

State of New Mexico
Energy, Minerals and Natural Resources Department

Form C-117 A Revised 4-1-91

Transporter (2)

DISTRICT II
P.O. Drawer DD, Artesia, NM 88211-0719

OIL CONSERVATION DIVISION
2040 Pacheco St.
Santa Fe, NM 87505

PERMIT NO. <u>H-2354</u>9

DISTRICT III 1000 Rio Brazos Rd, Aztec, NM 87410

TANK CLEA	NING, SEDIMENT OIL REMOVAL, TRANSPORTATION OF I	MISCELLANEOUS HYD	DROCARBONS	AND DISPOSAL F	ERMIT
Operator or Owner	Rice Operating	Address_122 W.	Taylor	Hobbs, NM	88240
Lease or Facility Nam	e EME SWD Well M-33	Location_		T20S R37E	
OPERATION TO	D BE PERFORMED: Tank Cleaning Sediment Oil Removal X Tr	ansportation of Miscellane		.L Sec Twp Rgo s	; .
	Operator or Owner Representative authorizing work Mr. Da	niel Armenda	rez		
	Date Work to be Performed 3/30/01				
	TANK CLEANING DATA Tank Number	Volum	ne		
	Tank Type SEDIMENT OIL OR MISCELLANEOUS HYDROCARE		ne Below Load Lin	ne	
	Sediment Oil from: Pit Cellar Other				
	MISCELLANEOUS OIL Tank Bottoms From: Pipeline Station Crude Termin	nal Refinery	Other*		
	Catchings From: Gasoline Plant Gathering Lines	Salt Water Disposal Syste	m 🗌 O	Other*	
	Pipeline Break Oil or Spill	2			
	*Other(Explain)			- <u></u>	
	Destination (Name and Location of treating plant or other facility)	Sundance Se		or to Division approval)	
DESTRUCTIO	N OF SEDIMENT OIL BY: Burning (Explain)	Pit Disposal	Use on Road	ls or firewalls] Other
	Location of Destruction				
	Justification of Destruction	and the second s			
	ON: (APPLICATION MAY BE MADE BY EITHER OF THE FOI ertify that the infomation above is true and complete to the best of my				
	Owner	Transporter Ma	claskey	Oilfield :	Svcs.
	Ву	Address P O	Box 580	Hobbs, Ni	1 88241
	Title	Signature	em t	Deurste	<u> </u>
	Date	TitleSale	es Rep	Date3,	/30/01_
OIL CONSERV	ATION DIVISION			MAR	3 0 2DD
Approved By	Jarie Jeterson Tille CIE	RK SPECIALI	ST——Dat	•••	
MISCELLANEOUS	ORM MUST BE ON LOCATION DURING TANK CLEANING, REI HYDROCARBONS, AND MUST BE PRESENTED WITH TANK B OUS HYDROCARBONS AT THE TREATING PLANT TO WHICH I	OTTOMS, SEDIMENT O	OIL OR IL	Santa F	'a

P.O. Drawer DD, Artesia, NM 88211-0719

DISTRICT II

DISTRICT III

State of New Mexico Energy, Minerals and Natural Resources Department

Form C-117 A Revised 4-1-91

OIL CONSERVATION DIVISION

2040 Pacheco St.

Santa Fe, NM 87505

1000 Rio Brazos Rd, Aztec, NM 87410 TANK CLEANING, SEDIMENT OIL REMOVAL, TRANSPORTATION OF MISCELLANEOUS HYDROCARBONS AND DISPOSAL PERMIT Operator or Owner Armstrong Energy Corp. Moberly "A" Fed #1 H. G. S8 T26S R37E Lease or Facility Name Location U.L. - Sec. - Twp. - Rge. OPERATION TO BE PERFORMED: Tank Cleaning Sediment Oil Removal Transportation of Miscellaneous Hydrocarbons Operator or Owner Representative authorizing work Mr. Jerry Guy March 20, 2001 Date Work to be Performed T-1Volume 250 bbl Tank TANK CLEANING DATA Tank Number Steel Bolted Volume Below Load Line_NA Tank Type SEDIMENT OIL OR MISCELLANEOUS HYDROCARBON DATA Sediment Oil from: Pit Cellar Other MISCELLANEOUS OIL Pipeline Station X Crude Terminal Refinery Tank Bottoms From: Other* Catchings From: Gasoline Plant Gathering Lines Salt Water Disposal System Other* Pipeline Break Oil or Spill *Other (Explain)__ **VOLUME AND DESTINATION:** Estimated Volume 100 Bbls. Field test volume of good oil Bbls. (Not required prior to Division approval) Destination (Name and Location of treating plant or other facility) Sundance **DESTRUCTION OF SEDIMENT OIL BY:** Burning Pit Disposal Use on Roads or firewalls Other (Explain)_ Location of Destruction _ Justification of Destruction **CERTIFICATION:** (APPLICATION MAY BE MADE BY EITHER OF THE FOLLOWING) I hereby certify that the infomation above is true and complete to the best of my knowledge and belief. Transporter Maclaskey Oilfield Svcs. Owner Address PAO/ Box 580 Hobbs, NM 88241 LUS Title Signatule Sales Rep 3/20/01 Date Title OIL CONSERVATION DIVISION Title CLERK SPECIALIST MAR 20 20011 Approved By. DISTRIBUTION BY OCD

A COPY OF THIS FORM MUST BE ON LOCATION DURING TANK CLEANING, REMOVAL OF SEDIMENT OIL OR MISCELLANEOUS-HYDROCARBONS, AND MUST BE PRESENTED WITH TANK BOTTOMS, SEDIMENT OIL OR MISCELLANEOUS HYDROCARBONS AT THE TREATING PLANT TO WHICH IT IS DELIVERED.

Santa Fo Pile Operator Transporter (2)

State of New Mexico Energy Minerals and Natural Resources Department

Form C-117 A Revised 4-1-91

Transporter (2)

DISTRICT II

P.O. Drawer DD, Artesia, NM 88211-0719

DISTRICT III 1000 Rio Brazos Rd, Aztec, NM 87410

OIL CONSERVATION DIVISION

P.O. Box 2088

Santa Fe, New Mexico 87504-2088

PERMIT NO. # - 235/3

TANK CLEA	NING, SEDIMENT OIL REMOVAL, TRANSPORTAT	ION OF MISCELLAN	EOUS HYDROCA	ARBONS AND	DISPOSA	AL PERMIT
Operator or Owner	BASI'M ALLIANCE	Address	P.O Box	-1378	Hobbs	IVM
æase or Facility Nam						
OPERATION TO	D BE PERFORMED: Tank Cleaning Sediment Oil Removal		1		ec Twp	Rge.
	Operator or Owner Representative authorizing work	DOET MYT	orc			
	Date Work to be Performed 3-16-01			n		
	TANK CLEANING DATA Tank Number		Volume_//	100		
	Tank Type Stee! SEDIMENT OIL OR MISCELLANEOUS HYDR	OCARBON DATA	Volume Belov	V Load Line		
	Sediment Oil from: Pit Cellar	Other				
	MISCELLANEOUS OIL Tank Bottoms From: Pipeline Station Cru	de Terminal 🔲 Re	finery [] (Other*		
	Catchings From: Gasoline Plant Gathering Line	es 📜 Salt Water Di	isposal System [Other*		
	Pipeline Break Oil or Spill					
	*Other (Explain)					
VOLUME AND	DESTINATION: Estimated Volume Destination (Name and Location of treating plant or other for	•	(No	me of good oil _ t required prior to Di		Bbls.
		t defett of all and				
DESTRUCTIO	N OF SEDIMENT OIL BY: But (Explain)	ming Pit D	isposal Us	e on Roads or fin	ewalls	Other
	Location of Destruction			· · · · · · · · · · · · · · · · · · ·		
	Justification of Destruction					
	ON: (APPLICATION MAY BE MADE BY EITHER OF ertify that the infomation above is true and complete to the be					4
	Owner	Trans	porter MA	/sokey	oil £	riend
	By	Addr	ess <i>P.0 /</i>	POX 580	<u> </u>	
	Tide	Signa	ture /	Try		
	Date	Title	Sals Fre		Date	7-16-01
OIL CONSERV	ATION DIVISION	CLERK SPI	FCIALICE	M,	AR 16	2001
pproved By	May Illson Title		-OIALIOI	Date	DISTRUÉUT	TION BY OCD
MISCELLANEOUS	ORM MUST BE ON LOCATION DURING TANK CLEAN HYDROCARBONS, AND MUST BE PRESENTED WITH US HYDROCARBONS AT THE TREATING PLANT TO	TANK BOTTOMS, SEI	DIMENT OIL		Sant File	ta Fe

- Submits S require to Appropriate Display Office

DISTRICT!
P.O.Box 1980, Hobbs, NM 88241-1980

State of New Mexico
Energy, New Matter Resources Department



Porm C-117 A **
Revised 4-1-91

DISTRICTII
P.O. Drawer DO, Ancele, NM \$8211-0719
DISTRICTIII
1000 Rio Brazza Rd, Aziec, NM \$7410

OIL CONSERVATION DIVISION
P.O. Box 2088
Santa Fe, New Mexico 87504-2088

PERMIT NO. H-23481

Transporter (2)

	United Oil Servi	ces	Addres_ <u>_24</u>	21 W I-20) Odessa Tex.
or Facility Nam	Priest Battery	, ————————————————————————————————————		S1 F15	is R37e
RATION TO) BE PERFORMED:				U.L Sec Twp Rgs.
		rasma Cil Removal	Transportation of M	issallaneous Hydrocert	ean.
	Operator or Owner Representative author	oring work Joh	n		
	Date Work to be Performed 3-1	2 01			
	TANK CLEANING DATA Tenk	k Number		Volume	
	Tenk SEDIMENT OIL OF MISCELI	ANTOUS HYDROCA	PRON DATA	Volume Below Load	Line
			·		
	. —	Celler 🗋 Oth			
	MISCELLANEOUS OIL Tank Bottoms From: Pipel	line Station 🔲 Crede To	tminal - Refine	y 🗍 Other*	•
,	Catchings From: Gesolina Flans	Contracted Lines (Bab Water Dispes	ui Syeum 🔲	Others
	Pipeline Break Oil or Spill	-	·	-	•
	Other (Explain)				
		•			
•		· ·			
MEAND	DESTINATION: Enion	ated Volume 75	Bbls-	Field test volume of g	ood ail 100% BS& bibl
	Destination (Name and Location of ver-				
-	S29 T21s R				
RUCTTON	OF SEDIMENT OIL BY:	M B	D M. Bissis		A
	Explain)	Dambag		ul ∏ Uutom Ros	de or forevells Od
I	ocssion of Donnesion				
	ශ්රීපත්යා of Decreation		_		
•					
	Y: (APPLICATION MAY BE MADI Ly that the information above is and and			£.	
	United Oil Se		•	Gandy Co	rnoration
	,				um,N.M. 88267
a.				Jas Val IUL	um, 14.11. 00207
B)			•	1.20 Qn -	30 A.
Tu	de		Signature	Lex Bay	Blythe
•	de		Signature	fer Ray	isor Date
Tu De	de		Signature	Lex Ray eld Superv	\\\\\\\\\\\\\\\\\\\\\\\\\\\\\\\\\\\\\\
Tu Da DNSERVAT	TON DIVISION	on CLE	Signature Title Fi		13 ly the 1 sor Date 1 9 2001
Tu De	TON DIVISION	on the CLE	Signature Title Fi		\\\\\\\\\\\\\\\\\\\\\\\\\\\\\\\\\\\\\\

Submit 5 copies to Appropriate District Office

DISTRICT I

P.O.Box 1980, Hobbs, NM 88241-1980

DISTRICT II

State of New Mexico
Energy, Minerals and Natural Resources Department

Form C-117 A Revised 4-1-91

OIL CONSERVATION DIVISION

2040 Pacheco St. Santa Fe, NM 87505

PERMIT NO. #-23459

File

Operator
Transporter (2)

DISTRICT III
1000 Rio Brazos Rd, Aziec, NM 87410

P.O. Drawer DD, Artesia, NM 88211-0719

TANK CLE	ANING, SEDIMENT OIL REMOVAL, TRANSPORTATION C	OF MISCELLANEOUS HYDROCARBONS	AND DISPOSAL PERMIT
Operator or Owner_	Rice Operating	Address 122 W. Taylor	Hobbs, NM 88240
Lease or Facility Nan	neVacuum SWD F-35	Location	7S R35E
OPERATION T	O BE PERFORMED: Tank Cleaning Sediment Oil Removal	U. Transportation of Miscellaneous Hydrocarbons	L Sec Twp Rge.
	Operator or Owner Representative authorizing work Dan Date Work to be Performed 3/8/01	iel Armendarez	
	TANK CLEANING DATA Tank Number T-1	Volume 900 B	bl
	Tank Type Redwood SEDIMENT OIL OR MISCELLANEOUS HYDROCA	Volume Below Load Line RBON DATA	e N/A
	Sediment Oil from: Pit Cellar Other	er	
	MISCELLANEOUS OIL Tank Bottoms From: Pipeline Station Crude Ter	minal Refinery Dther*	
	Catchings From: Gasoline Plant Gathering Lines	Salt Water Disposal System O	ther*
	Pipeline Break Oil or Spill		
	*Other (Explain)		
VOLUME ANI	DESTINATION: Estimated Volume 130 Destination (Name and Location of treating plant or other facility	(Not required pric	d oilBbls. or to Division approval) Ces
DESTRUCTIO	DN OF SEDIMENT OIL BY: Burning (Explain)	Pit Disposal Use on Road	s or firewalls
	Location of Destruction		
	Justification of Destruction		
	ION: (APPLICATION MAY BE MADE BY EITHER OF THE Is certify that the information above is true and complete to the best of r	•	
	Owner	Transporter_Maclaskey	Oilfield Svcs.
	Ву	Address P.O. Box 58	0 Hobbs, NM 8824
	Title	Signature See S. C.	est 1
	Date	Title Sales Rep	Date3/6/01
OIL CONSER	VATION DIVISION		8
Approved By 7	Jain Peterson Title C	LERK SPECIALIST Date	
A CODY OF THE	ECOM MUST BE ON LOCATION DURING TANK CLEANING	DEMOVAL OF SEDIMENT OF OP	DISTRIBUTION BY OCD Santa Fe

MISCELLANEOUS HYDROCARBONS, AND MUST BE PRESENTED WITH TANK BOTTOMS, SEDIMENT OIL

District I 7625 N. French Dr., Hobbs, NM 86240 District II 811 South First, Artesia, NM 88210 District III 1000 Rio Bruzus Road, Axtoc, NM 87410 District IV

1220 S. St. Francis Dr., Santa Fe, NM 87505

State of New Mexico Energy Minerals and Natural Resources



P. 03 Form C-117 A Revised March 17, 1999

Submit 5 Copies to Appropriate District Office

Oil Conservation Division 1220 South St. Francis Dr. Santa Fe, NM 87505

PERMIT NO. #23443

TANK CLEANING, SEDIMENT OIL REMOVAL, TRANSPORTATION OF MISCELLANEOUS HYDROCARBONS AND DISPOSAL PERMIT
Operator or Owner John H. Hendrix Carpution Address P.O. Box 1769 Enice NM 88231
Lease or Facility Name Grize / Deep Btt, Location P-5-225-37E
OPERATION TO BE PERFORMED: Tank Cleaning Sediment Oil Removal Transportation of Miscellaneous Hydrocarbons
Operator or Owner Representative authorizing work Terry Contacth
Date Work to be Performed 3-7-01 TANK CLEANING DATA Tank Number #2 #3, #4 Volume Volume
Tank Type Volume Below Load Line SEDIMENT OIL OR MISCELLANEOUS HYDROCARBON DATA
Sediment Oil from: Pit Cellar Other
MISCELLANEOUS OIL Tank Bottoms From: Pipeline Station Crude Terminal Refinery Other
Catchings From: Gasolino Plant Gathering Lines Salt Water Disposal System Other*
Pipeline Break Oil or Spill *Other (Explain)
VOLUME AND DESTINATION: Estimated Volume 110 Bbls. Field test volume of good oil Bbls. (Not required prior to Division approval) Destination (Name and Location of treating plant or other facility) Sundance Services
DESTRUCTION OF SEDIMENT OIL BY: Burning Pit Disposal Use on Roads or firewalls Other
(Explain)
Location of Destruction
Justification of Destruction CERTIFICATION: (APPLICATION MAY BE MADE BY EITHER OF THE FOLLOWING) I hereby certify that the information above is true and complete to the best of my knowledge and belief.
Owner
By Address
Title Signature & Bretto Parker
Date
Approved By Marie Literson Title CLERK SPECIALIST Date MAR 15 200
A COPY OF THIS FORM MUST BE ON LOCATION DURING TANK CLEANING, REMOVAL OF SEDIMENT OIL OR MISCELLANEOUS HYDROCARBONS, AND MUST BE PRESENTED WITH TANK BOTTOMS, SEDIMENT OIL OR MISCELLANEOUS HYDROCARBONS AT THE TREATING PLANT TO WHICH IT IS DELIVERED. DISTRIBUTION BY OCD Same Fe File Operator Typesporter (2)

- Submit 5 copies to Appropriate District Office DISTRICTI P.O.Box 1980, Hobbs, NM 88241-1980

P.O. Drawer DD, Artesia, NM 88211-0719

DISTRICT II

DISTRICTIII

State of New Mexico Energy, Minerals and Natural Resources Department

Form C-117 A Revised 4-1-91

OIL CONSERVATION DIVISION

2040 Pacheco St.

Santa Fe, NM 87505

1000 Rio Brazos Rd, Aziec, NM 87410 TANK CLEANING, SEDIMENT OIL REMOVAL, TRANSPORTATION OF MISCELLANEOUS HYDROCARBONS AND DISPOSAL PERMIT Operator or Owner RICE OPERATION Address 122 UNITAYARE HOARS in M. 88841 Lease or Facility Name FINESWO PHINGSTATION K-6 Location SEC 6 T 143 R 36 E

UL. - Sec. - Twp. - Rge OPERATION TO BE PERFORMED: Tank Cleaning Sediment Oil Removal Transportation of Miscellaneous Hydrocarbons Operator or Owner Representative authorizing work DAWIEL ARMEN MIRE Z Date Work to be Performed 2-21-01 Volume 500 BBL TANK CLEANING DATA Tank Number NA Volume Below Load Line 33BBL Tank Type FIBERGIASS SEDIMENT OIL OR MISCELLANEOUS HYDROCARBON DATA Pir Cellar Cother Sediment Oil from: MISCELLANEOUS OIL Tank Bottoms From: Pipeline Station Crude Terminal Refinery Cther Catchings From: Gasoline Plant Gathering Lines Salt Water Disposal System Cthe:* Pipeline Break Oil or Spill 🔲 *Cther(Explain)_ VOLUME AND DESTINATION: Estimated Volume _ 200 ____ Bbis. Field test volume of good oil Bbis. (Not required prior to Division approval) Destination (Name and Location of treating plant or other facility) Suabladie SERVICES. 18miles SOUTH OF HOARS N.M. DI) STATE ROAD #18 DESTRUCTION OF SEDIMENT OIL BY: Burning Pit Disposal Use on Roads or firewalls Other (Explain) Location of Destruction Justification of Destruction CERTIFICATION: (APPLICATION MAY BE MADE BY EITHER OF THE FOLLOWING) I hereby certify that the infomation above is true and complete to the best of my knowledge and belief. Transporter MACh93KEVS OILFIELD SUKUICES TINC. Owner_____ MX32401B5 11.M. 8824/_ OIL CONSERVATION DIVISION Title CLERK SPECIALIST

A COPY OF THIS FORM MUST BE ON LOCATION DURING TANK CLEANING, REMOVAL OF SEDIMENT OIL OR MISCELLANEOUS HYDROCARBONS, AND MUST BE PRESENTED WITH TANK BOTTOMS, SEDIMENT OIL OR MISCELLANEOUS HYDROCARBONS AT THE TREATING PLANT TO WHICH IT IS DELIVERED.

DISTRIBUTION BY OC Santa Fe Pile Operator

+ Submit 5 copies to Appropriate District Office

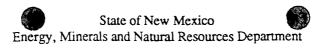
<u>DISTRICT I</u>

P.O.Box 1980, Hobbs, NM 88241-1980

<u>DISTRICT II</u>

P.O. Drawer DD, Artesia, NM 88211-0719

DISTRICT III



Form C-117 A Revised 4-1-91

OIL CONSERVATION DIVISION

2040 Pacheco St. Santa Fe, NM 87505

1000 Rio Brazos Rd, Aztec, NM 87410

	Rice Operating Address 122 W. Taylor Hobbs, NM 882
Lease or Facility Nan	Walker Each CWD Dump Station N 20 C20 M195 D20E
ODED A TON T	U.L Sec Twp Rge.
OPERATION I	O BE PERFORMED: Tank Cleaning Sediment Oil Removal Transportation of Miscellaneous Hydrocarbons
	Operator or Owner Representative authorizing work Mr. Daniel Armendarez
	Date Work to be Performed 2/20/01
	Tank Type Redwood Volume Below Load Line NA SEDIMENT OIL OR MISCELLANEOUS HYDROCARBON DATA
	Sediment Oil from: Pit Cellar Other
	MISCELLANEOUS OIL Tank Bottoms From: Pipeline Station Crude Terminal Refinery Other*
	Catchings From: Gasoline Plant Gathering Lines Salt Water Disposal System Other*
	Pipeline Break Oil or Spill
	*Other (Explain)
<u>VOLUME ANI</u>	DESTINATION: Estimated Volume 40 Bbls. Field test volume of good oil Bbls. (Not required prior to Division approval) Destination (Name and Location of treating plant or other facility) Sundance Services
<u>VOLUME ANI</u>	(Not required prior to Division approval)
	(Not required prior to Division approval)
	Destination (Name and Location of treating plant or other facility) Sundance Services NOF SEDIMENT OIL BY: Burning Pit Disposal Use on Roads or firewalls Other
	Destination (Name and Location of treating plant or other facility) Sundance Services NOF SEDIMENT OIL BY: Burning Pit Disposal Use on Roads or firewalls Other (Explain)
DESTRUCTIO CERTIFICATI	Destination (Name and Location of treating plant or other facility) Sundance Services NOF SEDIMENT OIL BY: Burning Pit Disposal Use on Roads or firewalls Captain) Location of Destruction
DESTRUCTIO CERTIFICATI	Destination (Name and Location of treating plant or other facility) NOF SEDIMENT OIL BY: Burning Pit Disposal Use on Roads or firewalls Other (Explain) Location of Destruction Justification of Destruction (APPLICATION MAY BE MADE BY EITHER OF THE FOLLOWING)
DESTRUCTIO CERTIFICATI	Destination (Name and Location of treating plant or other facility) NOF SEDIMENT OIL BY: Burning Pit Disposal Use on Roads or firewalls Other (Explain) Justification of Destruction ON: (APPLICATION MAY BE MADE BY EITHER OF THE FOLLOWING) Pertify that the infomation above is true and complete to the best of my knowledge and belief.
DESTRUCTIO CERTIFICATI	Destination (Name and Location of treating plant or other facility) NOF SEDIMENT OIL BY: Burning Pit Disposal Use on Roads or firewalls Other (Explain) Location of Destruction Justification of Destruction ON: (APPLICATION MAY BE MADE BY EITHER OF THE FOLLOWING) sertify that the information above is true and complete to the best of my knowledge and belief. Owner Transporter Maclaskey Oilfield Sycs. By Address P.O. Box 580 Hobbs, NM 882
DESTRUCTIO CERTIFICATI	Destination (Name and Location of treating plant or other facility) NOF SEDIMENT OIL BY: Burning Pit Disposal Use on Roads or firewalls Other (Explain) Location of Destruction Justification of Destruction ON: (APPLICATION MAY BE MADE BY EITHER OF THE FOLLOWING) sertify that the information above is true and complete to the best of my knowledge and belief. Owner Transporter Maclaskey Oilfield Sycs. By Address P.O. Box 580 Hobbs, NM 882

A COPY OF THIS FORM MUST BE ON LOCATION DURING TANK CLEANING, REMOVAL OF SEDIMENT OIL OR MISCELLANEOUS HYDROCARBONS, AND MUST BE PRESENTED WITH TANK BOTTOMS, SEDIMENT OIL OR MISCELLANEOUS HYDROCARBONS AT THE TREATING PLANT TO WHICH IT IS DELIVERED.

کس	0 0	
DIST	RIBUTION BY OCD	
	Santa Fo	
	File	
	Operator	
	Transporter (2)	

OIL CONSERVATION DIVISION

Form C-117 A Revised 4-1-91

DISTRICT II P.O. Drawer DD, Anesia, NM 88211-0719

2040 Pacheco St.

NM 87505 Santa Fe,

PERMIT NO. A 12913

DISTRICT III 1000 Rio Brazos Rd, Aztec, NM 87410

TANK CLEA	NNING, SEDIMENT OIL REMOVAL, TRANSPORTATION O	F MISCELLANEOUS HYDROCARBO	NS AND DISPOSAL PERMIT
Operator or Owner	Phillips Petroleum Co.	Address Buckeye, NM	
Lease or Facility Nam	e James E Federal # 8	Location NW/4,S	E/4,11-22S-30E
-	O BE PERFORMED:		U.L Sec Twp Rge.
JERATION TO		Transportation of Miscellaneous Hydrocarb	oons
	Operator or Owner Representative authorizing work Art Hi	illiker/ Lease opera	tor
	DateWorktobePerformed March 3, 2001		·
	TANK CLEANING DATA Tank Number	Volume	345678
	Tank Type		Line Con MAR 2001 CON RECEIVED CON CONTRACTOR OF CONTRACTO
	Sediment Oil from: Pit Cellar XX Other MISCELLANEOUS OIL Tank Bottoms From: Pipeline Station Crude Tem		Line RECEIVED STATESIA
	Catchings From: Gasoline Plant Gathering Lines	Salt Water Disposal System	Other Comments of the Comments
	Pipeline Break Oil or Spill		
	*Other(Explain) Leak from wellhead		
	DESTINATION: Estimated Volume 4-! Destination (Name and Location of treating plant or other facility)	(Not required Sundance Services,	d prior to Division approval) Parabo Facility
DESTRUCTION	N OF SEDIMENT OIL BY: Burning (Explain)	Pit Disposal Use on R	oads or firewalls Other
	Location of Destruction Parabo Facility	, Eunice, NM	
	Justification of Destruction		
	ON: (APPLICATION MAY BE MADE BY EITHER OF THE Fertify that the infomation above is true and complete to the best of m		
	Owner Phillips Petroleum Co.	Transporter Key Tra	nsportation
	ByArt Hilliker	AddressEunice,	NM
	Tide Lease Operator	Signature_Adam_T	hompson
	Date3/4/2001	Tide Driver	Date
OIL CONSERY Approved By	ATION DIVISION Title Cle	esk speadot	Date 3-26-01

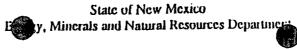
A COPY OF THIS FORM MUST BE ON LOCATION DURING TANK CLEANING, REMOVAL OF SEDIMENT OIL OR MISCELLANEOUS HYDROCARBONS, AND MUST BE PRESENTED WITH TANK BOTTOMS, SEDIMENT OIL OR MISCELLANEOUS HYDROCARBONS AT THE TREATING PLANT TO WHICH IT IS DELIVERED.

- Diez	DIDLETION DV CCD	
DISTRIBUTION BY OCD		
	Santa Fe	
	File	
	Operator	
	Transporter (2)	

- Submit 5 copies to Appropriate District Office
DISTRICTI
P.O.Box 1980, Hobbs, NM 88241-1980
DISTRICTII
P.O. Drawer DD, Artesia, NM 88211-0719

1000 Die Berne Dd. Aster, NM 87410

DISTRICTIII



Form C-117 A Revised 4-1-91

OIL CONSERVATION DIVISION

P.O. Box 2088

Santa Fc, New Mexico 87504-2088

Verbal	N	- 2	 _ 、
PERMIT NO	17-	15	 7

File

Operator Transmorter (2)

C. TOOLIGO DIEDO	Salita 1 C, 14CH MICAGO 0130 12000
TANK CL	EANING, SEDIMENT OIL REMOVAL, TRANSPORTATION OF MISCELLANEOUS HYDROCARBONS AND DISPOSAL PERMIT
Operator or Owner	Arco Pernian Address P.O. Bay 1610 Mindland Tx 79
Lease or Facility N	lame Washington By Location Sec 33 M 75 12 28 E
OPER ATTOM	Ú.L Sec Twj Rge.
OPERATION	TO BE PERFORMED: Tank Cleaning Sediment Oil Removal Transportation of Miscellaneous Hydrocarbons
	Operator or Owner Representative authorizing work
,	
!	TANK CLEANING DATA Tank Number Volume /50 bl
·	Tank Type
	Sediment Oil from: Pit Cellar Other
	Tank Type
	Catchings From: Gasoline Plant Gathering Lines Salt Water Disposal System Other OCD - ARTESIA
	Pipeline Break Oil or Spill Other (Explain)
	*Other (Explain)
······································	Destination (Name and Location of treating plant or other facility) Payabo Story VOF SEDIMENT OIL BY: Burning Pit Disposal Use on Roads or firewalls Other
4	Use on Roads or firewalls Other Captain Use on Roads or firewalls Other
,	Location of Destruction
	Justification of Destruction
ERTIFICATIO	2N: (APPLICATION MAY BE MADE BY EITHER OF THE FOLLOWING) artify that the information above is true and complete to the best of my knowledge and belief.
•	Owner Transporter L. W. To C
, 1	By, Address PO. Box 98 Loco Hills Mm 88253
1	Tille Signature Device Lednick
	Date
	RITOODIVISION
moved By	Wiss Tille feld Ref Date 1/12/21
. ()	DISTRIBUTION BY OCD
OPY OF TIUS FOR	RM MUST BE ON LOCATION DURING TANK CLEANING, REMOVAL OF SEDIMENT OIL OR

MISCELLANEOUS HYDROCARBONS, AND MUST BE PRESENTED WITH TANK BOTTOMS, SEDIMENT OIL

+ Submit 5 copies to Appropriate District Office DISTRICTI P.O.Box 1980, Hobbs, NM 88241-1980

State of New Mexico Energy, Minerals and Natural Resources Department

Form C-117 A Revised 4-1-91

P.O. Drawer DD, Artesia, NM 88211-0719

DISTRICT III 1000 Rio Brazos Rd, Azzec, NM 87410

OIL CONSERVATION DIVISION

2040 Pacheco St.

Santa Fe, NM 87505

PERMIT NO. H - 234 00

File

Operator

TANK CLE	ANING, SEDIMENT OIL REMOVAL, TRANSPORTATION OF	MISCELLANEOUS HYDROCARBONS AND DISPOSAL PERMIT
Operator or Owner_	RICE OPEKATING	Address 121 W. TAYLOK, 16085 D. M. 88240
Lease or Facility Nar	_	Location <u>SEC32 T 215 R 36 E</u>
OPERATION T	O BE PERFORMED:	U.L Sec Twp Rge.
		ansportation of Miscellaneous Hydrocarbons
	Operator or Owner Representative authorizing work DAN 18 2.	AKMENDAKEZ
	Date Work to be Performed 2-14-01	
	TANK CLEANING DATA Tank Number	Volume 250 BBL
	Tank Type REAWOOD SEDIMENT OIL OR MISCELLANEOUS HYDROCARB	ON DATA Volume Below Load Line N/A
	Sediment Oil from: Pit Ceilar Other	
	MISCELLIANEOUS OIL Tank Bottoms From: Pipeline Station Crude Termin.	al Refinery Cther*
	Catchings From: Gasoline Plant Gathering Lines	Salt Water Disposal System Cther*
	Pipeline Break Oil or Spill	
	*Cther(Explain)	
VOLUME AND	DESTINATION: Estimated Volume 150	Bbis. Field test volume of good oilBbis.
	Destination (Name and Location of treating plant or other facility)	(Not required prior to Division approval) WWANE PARABO Suppl
	1801/18 SOUTH OF HOBBS, N.M. D.D. STA	
DESTRUCTION	N OF SEDIMENT OIL BY: Burning	Pir Disposal Use on Roads or firewalls Cther
	(Explain)	
	Location of Destruction	
	Justification of Destruction	
	ON: (APPLICATION MAY BE MADE BY EITHER OF THE FOLL entity that the infomation above is true and complete to the best of my kn	owledge and belief.
	Owner	Transporter MACHASKIYS ON FIGUR SIL VICETUR
	Ву	Address 1. O. SX 580 HOADS, N. M. 88241
	Title	Signature House S. Less
	Date	Title Field Rep. Date 2/1/01
OIL CONSERV	ATION DIVISION	- 4 4 0004
n n	Taris Dollars - CLER	K SPECIALIST FEB 14 2001
Approved By /V/	Title Title	DISTRIBUTION BY OCC
A COPY OF THIS PO	ORM MUST BE ON LOCATION DURING TANK CLEANING, REMO	OVAL OF SEDIMENT OIL OR Santa Fe

MISCELLANEOUS HYDROCARBONS, AND MUST BE PRESENTED WITH TANK BOTTOMS, SEDIMENT OIL

+ Submit 5 copies to Appropriate District Office DISTRICT I



State of New Mexico Energy, Minerals and Natural Resources Department

F

Control of the Contro

Form C-117 A Revised 4-1-91

P.O.Box 1980, Hobbs, NM 88241-1980 DISTRICT II

P.O. Drawer DD, Artesia, NM 88211-0719 DISTRICT III

1000 Rio Brazos Rd, Azzec, NM 87410

OIL CONSERVATION DIVISION

2040 Pacheco St.

Santa Fe,

NM 87505

PERMIT NO. H-23377

File

Operator

TANK CL	EANING, SEDIMENT OIL REMOVAL, TRANSPORTATION OF	MISCELLANEOUS HYDROCARBONS	AND DISPOSAL PERMIT
Operator or Owner	RICE OFERTING	Address 12210. TAY NOR HOB	BS D. M. 88240
Lease or Facility Na		Location	133 19-37
	TO BE PERFORMED:	Ü.	L Sec Twp Rge.
OPERATION .	() · · · · ·	ransportation of Miscellaneous Hydrocarbons	
	Operator or Owner Representative authorizing work 5744	BARR	
	Date Work to be Performed 2 - 08-01		
	TANK CLEANING DATA Tank Number WA	Volume_ 300E	BL
	Tank Type <u>FIBERGLASS</u> SEDIMENT OIL OR MISCELLANEOUS HYDROCARE	Volume Below Load Line	19BBLS
•	Sediment Oil from: Pit Cellar Cother		
	MISCELLANEOUS OIL Tank Bontoms From: Pipeline Station Crude Termin	nal Refinery Cher	
	Catchings From: Gasoline Plant Gathering Lines	Salt Water Disposal System Cti	ner*
	Pipeline Break Oil or Spill		
	*Cther (Explain)		
VOLUME ANI	D DESTINATION: Estimated Volume 75	• •	n Division approval)
	Destination (Name and Location of treating plant or other facility)	SUNDANCE PARABO Sus.	0
	18 miles South DF HURBS D.M. STATE RO	AD #18	
DESTRUCTIO	ON OF SEDIMENT OIL BY: Burning (Explain)	Pit Disposal Use on Roads	or firewalls [Cther
	Location of Destruction		
	Justification of Destruction		
	ION: (APPLICATION MAY BE MADE BY EITHER OF THE FOLL certify that the infomation above is true and complete to the best of my k	·	
	Cwner	Transporter MACLASKEY'S DI	LFIELD SEAVICE INC.
	Ву	Address A.D. BOX 580 HOBA	
	Title	Signature Source D.	Rest
	Date	Title FIELD Rep.	Date <u> </u>
OIL CONSERT	VATION DIVISION	/	
	1/206/1	ye least .	2/8/01
Approved By	19 One 1 Rang Title 1	Teologist Dave_	DISTRIBUTION 3Y OCC
A COPY OF THIS F	FORM MUST BE ON LOCATION DURING TANK CLEANING, REM	OVAL OF SEDIMENT OIL OR	Santa Fe

MISCELLANEOUS HYDROCARBONS, AND MUST BE PRESENTED WITH TANK BOTTOMS, SEDIMENT OIL

State of New Mexico Energy, Minerals and Natural Resources Department

Form C-117 A Revised 4-1-91

DISTRICT II P.O. Drawer DD, Artesia, NM 88211-0719

NM 87505 Santa Fe,

OIL CONSERVATION DIVISION 2040 Pacheco St.

PERMIT NO. 4-23368

File

Operator Transporter (2)

DISTRICT III 1000 Rio Brazos Rd, Aztec, NM 87410

Operator or Owner_	Rice Operating Addres	s 122 W.	Taylor Hobbs, NM 88240
Lease or Facility Nar	ne EME SWD K-33	Location_	33 19S 37E
·			U.L Sec Twp Rge.
OPERATION T	O BE PERFORMED: Tank Cleaning Sediment Oil Removal Transportation	on of Miscellaneo	us Hydrocarbons
	Operator or Owner Representative authorizing work Stan Barr		,
	Date Work to be Performed 2/2/01		
	TANK CLEANING DATA Tank Number N/A (Two)	Volume	900 BBL
	Tank Type Redwood		
	SEDIMENT OIL OR MISCELLANEOUS HYDROCARBON DAT	A volume	Below Load Line
	Sediment Oil from: Pit Cellar Other		
	MISCELLANEOUS OIL	_	_
	-	Refinery	Other*
	Catchings From: Gasoline Plant Gathering Lines Salt Wate	r Disposal System	n Other*
	Pipeline Break Oil or Spill		
	*Other (Time Inin)		
	*Other (Explain)		
	Other (Explain)		
VOLUME ANI	D DESTINATION: Estimated Volume 300 Bbls		st volume of good oilBbls.
VOLUME ANI	D DESTINATION: Estimated Volume 300 Bbls	s. Field te	st volume of good oilBbls. (Not required prior to Division approval) Services
VOLUME ANI	D DESTINATION: Estimated Volume 300 Bbls	s. Field te	(Not required prior to Division approval)
	DESTINATION: Estimated Volume 300 Bbls Destination (Name and Location of treating plant or other facility)	s. Field te Sundance	(Not required prior to Division approval) Services
	DESTINATION: Estimated Volume 300 Bbls Destination (Name and Location of treating plant or other facility)	s. Field te	(Not required prior to Division approval)
	DESTINATION: Estimated Volume 300 Bbls Destination (Name and Location of treating plant or other facility) NOF SEDIMENT OIL BY: Burning P.	s. Field te Sundance	(Not required prior to Division approval) Services
	DESTINATION: Estimated Volume 300 Bbls Destination (Name and Location of treating plant or other facility) Solventry NOF SEDIMENT OIL BY: Burning Processing Proce	s. Field te Sundance	(Not required prior to Division approval) Services
DESTRUCTIO	DESTINATION: Estimated Volume 300 Bbls Destination (Name and Location of treating plant or other facility) Solution (Name and Location of treating plant or other facility) Property (Explain) Location of Destruction	s. Field te Sundance it Disposal	(Not required prior to Division approval) Services
DESTRUCTIO CERTIFICATI	DESTINATION: Estimated Volume 300 Bbls Destination (Name and Location of treating plant or other facility) NOF SEDIMENT OIL BY: Burning P. (Explain) Location of Destruction Justification of Destruction	s. Field te	(Not required prior to Division approval) Services Use on Roads or firewalls Other
DESTRUCTIO CERTIFICATI	DESTINATION: Estimated Volume 300 Bbls Destination (Name and Location of treating plant or other facility) NOF SEDIMENT OIL BY: Burning P. (Explain) Location of Destruction Justification of Destruction (ON: (APPLICATION MAY BE MADE BY EITHER OF THE FOLLOWING certify that the infomation above is true and complete to the best of my knowledge Owner	Field te	(Not required prior to Division approval) Services Use on Roads or firewalls Other aclaskey Oilfield Svcs.
DESTRUCTIO CERTIFICATI	DESTINATION: Estimated Volume 300 Bbls Destination (Name and Location of treating plant or other facility) NOF SEDIMENT OIL BY: Burning P. (Explain) Location of Destruction Justification of Destruction (ON: (APPLICATION MAY BE MADE BY EITHER OF THE FOLLOWING certify that the infomation above is true and complete to the best of my knowledge Owner	Field te	(Not required prior to Division approval) Services Use on Roads or firewalls Other
DESTRUCTIO CERTIFICATI	DESTINATION: Estimated Volume 300 Bbls Destination (Name and Location of treating plant or other facility) NOF SEDIMENT OIL BY: Burning P. (Explain) Location of Destruction Justification of Destruction GON: (APPLICATION MAY BE MADE BY EITHER OF THE FOLLOWING certify that the infomation above is true and complete to the best of my knowledge Owner	it Disposal and belief. transporter Mattheward Mat	(Not required prior to Division approval) Services Use on Roads or firewalls Other aclaskey Oilfield Svcs.
DESTRUCTIO CERTIFICATI	DESTINATION: Estimated Volume 300 Bbls Destination (Name and Location of treating plant or other facility) NOF SEDIMENT OIL BY: Burning P. (Explain) Location of Destruction Justification of Destruction [ON: (APPLICATION MAY BE MADE BY EITHER OF THE FOLLOWING certify that the infomation above is true and complete to the best of my knowledge Owner	it Disposal and belief. fransporter Maddress ignature	(Not required prior to Division approval) Services Use on Roads or firewalls Other aclaskey Oilfield Svcs. Box 580 Hobbs, NM 8824
DESTRUCTIO CERTIFICAT I hereby	DESTINATION: Estimated Volume 300 Bbls Destination (Name and Location of treating plant or other facility) NOF SEDIMENT OIL BY: Burning P. (Explain) Location of Destruction Justification of Destruction [ON: (APPLICATION MAY BE MADE BY EITHER OF THE FOLLOWING certify that the infomation above is true and complete to the best of my knowledge Owner The By A Title S. Date Total Date Total Date S.	it Disposal and belief. ransponer Maddress ignature	(Not required prior to Division approval) Services Use on Roads or firewalls Other aclaskey Oilfield Svcs. Box 580 Hobbs, NM 8824
DESTRUCTIO CERTIFICAT I hereby	DESTINATION: Estimated Volume 300 Bbls Destination (Name and Location of treating plant or other facility) NOF SEDIMENT OIL BY: Burning P. (Explain) Location of Destruction Justification of Destruction [ON: (APPLICATION MAY BE MADE BY EITHER OF THE FOLLOWING certify that the infomation above is true and complete to the best of my knowledge Owner	it Disposal and belief. ransponer ignature Sales	(Not required prior to Division approval) Services Use on Roads or firewalls Other aclaskey Oilfield Svcs. Box 580 Hobbs, NM 8824 Luc Division approval) Carried prior to Division approval)

MISCELLANEOUS HYDROCARBONS, AND MUST BE PRESENTED WITH TANK BOTTOMS, SEDIMENT OIL

District I 1625 N. French Dr., Hobbs, NM 88240 District II 811 South First, Artesia, NM 88210 District III 1000 Rio Brazos Road, Aztec, NM 87410 District IV

2040 South Pacheco, Santa Fe, NM 87505

State of New Mexico Energy Minerals and Natural Resources

Form C-117 A Revised March 17, 1999

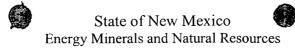
Transporter (2)

Oil Conservation Division 2040 South Pacheco Santa Fe, NM 87505 Submit 5 Copies to Appropriate District Office

PERMIT NO. #_2329

Operator or Owner Willips	
	Address HC 60 BOX 66
ease or Facility Name Green 3 Federal Batt	Location Sec 10 TITS R-29E
PERATION TO BE PERFORMED: Tank Cleaning Sediment Oil Removal	U.L Sec. – Iwp Rge. Transportation of Miscellaneous Hydrocarbons
Operator or Owner Representative authorizing work	+y lor
Date Work to be Performed 15101 TANK CLEANING DATA Tank Number 1740	Volume_ 3 00 BUS
Tank Type Flat SEDIMENT OIL OR MISCELLANEOUS HYDROCARBO	Volume Below Load Line 20 BLS ON DATA Volume Below Load Line 20 BLS
Sediment Oil from: Pit Cellar 📆 Other	ON DATA A 5678970
MISCELLANEOUS OIL Tank Bottoms From: Pipeline Station Crude Terminal Catchings From: Gasoline Plant Gathering Lines Salt V Pipeline Break Oil or Spill	☐ Refinery ☑ Other* (F) RECEIVED
*Other (Explain) RoutiNE C	leaning Person
Destination (Name and Location of treating plant or other facility) DESTRUCTION OF SEDIMENT OIL BY: Burning Pit	Disposal Use on Roads or firewalls Other
	Disposar Green Residence in the Marie
(Explain)	
(Explain)	
Location of Destruction Justification of Destruction CERTIFICATION: (APPLICATION MAY BE MADE BY EITHER OF hereby certify that the information above is true and complete to the best of my knowner Phillips By Tom Taylor Title Complete Parts and Fative	THE FOLLOWING) nowledge and belief. Transporter POOL COMPANY Address PO BOX 5208 88241 Signature Seeman Your
Location of Destruction Justification of Destruction ERRIFICATION: (APPLICATION MAY BE MADE BY EITHER OF thereby certify that the information above is true and complete to the best of my known of the second sec	FTHE FOLLOWING) nowledge and belief. Transporter POOL COMPANY Address PO BOX 5208 88241

District I 1625 N. French Dr., Hobbs, NM 88240 District II 811 South First, Artesia, NM 88210 District III 1000 Rio Brazos Road, Aztec, NM 87410 District IV 2040 South Pacheco, Santa Fe, NM 87505



Form C-117 A Revised March 17, 1999

Transporter (2)

Oil Conservation Division 2040 South Pacheco Santa Fe, NM 87505 Submit 5 Copies to Appropriate District Office

PERMIT NO. #_23295

TANK CLEANING, SEDIMENT OIL REMOVAL, TRANSPORTATION OF MISCELLANEOUS HYDROCARBONS AND	DISPOSAL PERMIT
Operator or Owner Phillips Address HC 60 Box	66
Lease or Facility Name Green B Federal Batt #10 Location Sec 10 T	175 R-29E
OPERATION TO BE PERFORMED: Tank Cleaning Sediment Oil Removal Transportation of Miscellaneous Hyd	r O
Operator or Owner Representative authorizing work Tom Taylor	
Date Work to be Performed 1/5/0/ TANK CLEANING DATA Tank Number 1/740 Volume 300 BUS	•
Tank Type — — Volume Below Load Line SEDIMENT OIL OR MISCELLANEOUS HYDROCARBON DATA	20815
Sediment Oil from: Pit Cellar The Other	
MISCELLANEOUS OIL Tank Bottoms From: Pipeline Station Crude Terminal Refinery Other* Catchings From: Gasoline Plant Gathering Lines Salt Water Disposal System Other*	
Pipeline Break Oil or Spill *Other (Explain) *Other (Explain)	· · · · · · · · · · · · · · · · · · ·
VOLUME AND DESTINATION: Estimated Volume 40 Bbls. Field test volume of good of (Not required properties) Destination (Name and Location of treating plant or other facility) Services DESTRUCTION OF SEDIMENT OIL BY: Burning Pit Disposal Use on Roads or firewalls	ior to Division approval)
(Explain)	
Location of Destruction	
Justification of Destruction	
CERTIFICATION: (APPLICATION MAY BE MADE BY EITHER OF THE FOLLOWING) I hereby certify that the information above is true and complete to the best of my knowledge and belief.	
Owner Phillips Transporter Pool Compa	1
Title Complant Refres entative Signature Incended you	
Date 1/5/01 Title Operation Suft.	Date //4/0/
OIL CONSERVATION DIVISION	
Approved By Mary Letterson Title CLERK SPECIALIST Date	JAN 0 4 200
	DISTRIBUTION BY OCD
A COPY OF THIS FORM MUST BE ON LOCATION DURING TANK CLEANING, REMOVAL OF SEDIMENT OIL OR MISCELLANEOUS HYDROCARBONS, AND MUST BE PRESENTED WITH TANK BOTTOMS, SEDIMENT OIL OR	Santa Fe
MISCELLANEOUS HYDROCARBONS AT THE TREATING PLANT TO WHICH IT IS DELIVERED.	Operator

+ Submit 5 copies to Appropriate District Office
DISTRICT I
P.O.Box 1980, Hobbs, NM 88241-1980
DISTRICT II

P.O. Drawer DD, Artesia, NM 88211-0719

1000 Rio Brazos Rd, Aztec, NM 87410

DISTRICT III

State of New Mexico ergy, Minerals and Natural Resources Department

Form C-117 A., Revised 4-1-91

Transporter (2)

OIL CONSERVATION DIVISION

P.O. Box 2088

Santa Fe, New Mexico 87504-2088

A STATE OF THE STA

PERMIT NO. 4-23258

TANK CLEA	ANING, SEDIMENT OIL REMOVAL, TRANSPORTATION OF MISCELLANEOUS HYDROCARBONS AND DISPOSAL PERMIT
Operator or Owner_	Dynergy Address Monument N.M
Lease or Facility Nam	
OPERATION TO	U.L Sec Twp Rge. D BE PERFORMED: Tank Cleaning Sediment Oil Removal Transportation of Miscellaneous Hydrocarbons O To Control Of The Control O
	Operator or Owner Representative authorizing work <u>Joe Greggs</u>
	Date Work to be Performed 12-18-00
	TANK CLEANING DATA Tank Number
· .	Tank Type Wolded Flot Bottom Volume Below Load Line 33 SEDIMENT OIL OR MISCELLANEOUS HYDROCARBON DATA
	Sediment Oil from: Pit Cellar X Other
	MISCELLANEOUS OIL Tank Bottoms From: Pipeline Station Crude Tenninal Refinery Other*
	Catchings From: Gasoline Plant Gathering Lines Salt Water Disposal System Other*
	Pipeline Break Oil or Spill
	*Other (Explain) Rortine Tank Cleaning
YOLOWE AND	DESTINATION: Estimated Volume 120 Bbls. Field test volume of good oil Bbls. (Not required prior to Division approval) Destination (Name and Location of treating plant or other facility) Sundance SwD
DESTRUCTION	NOF SEDIMENT OIL BY: Burning Pit Disposal Use on Roads or firewalls A Other (Explain)
	Location of Destruction
	Justification of Destruction
	ON: (APPLICATION MAY BE MADE BY EITHER OF THE FOLLOWING) ertify that the information above is true and complete to the best of my knowledge and belief.
	Owner Dynergy Transporter Pool Trucking
	By Joe Gregs Address 3221 West Co Rd. Hobb
	Title Co Representative Signature Same Trans
	Date 12-18-00 Title Supervisor Date 12-18-00
OIL CONSERV	ATION DIVISION
Approved By	Jain Lelevan Title CLERK SPECIALIST Date DEC 19 2000 DISTRIBUTION BY OCD
MISCELLANEOUS	ORNAMUST BE ON LOCATION DURING TANK CLEANING, REMOVAL OF SEDIMENT OIL OR HYDROCARBONS, AND MUST BE PRESENTED WITH TANK BOTTOMS, SEDIMENT OIL DUS HYDROCARBONS AT THE TREATING PLANT TO WHICH IT IS DELIVERED.

brait 3 cuples to Appropriate District Office /STRICT1 /O.Box 1980, Hobbs, NM 88241-1980 DISTRUCTI P.O. Drawer DD, Artesia, NM 88211-0719

DISTRICT III

State of New Mexico Energy Minerals and Natural Resources Department

Form C-117 A Revised 4-1-91

OIL CONSERVATION DIVISION

P.O. Box 2088

Santa Fe, New Mexico 87504-2088

1000 Rio Brazos Rd, Aztec, NM 87410 TANK CLEANING, SEDIMENT OIL REMOVAL, TRANSPORTATION OF MISCELLANEOUS HYDROCARBONS AND DISPOSAL PERMIT

· INIII VE		" OTTATION OF I		
Operator or Owner	7 11014		Address Location Sec.	36. TIZS R288
Lease or Facility N	lame) 10 bl		Location Sec.	U.L Sec Twp Rge.
OPERATION	TO DE PERFORMED: Tank Cleaning Sediment Oil R	emoval Trans	portation of Miscellaneous Hydi	ecarbons ocarbons
	Operator or Owner Representative authorizing wor		,	
	Date Work to be Performed \\\\\\\\\\\\\\\\\\\\\\\\\\\\\\\\\\\\	-00		
	TANK CLEANING DATA Tank Number_	D-40BT	Volume	1000 bbis
•	Tank Type SEDIMENT OIL OR MISCELLANEOUS	Teel Role	Volume Below L	and Line 1 20 15 16 17 78 70
	Sediment Oil from: Pit Cell	lar 🔲 Other	•	1213
	MISCELLANEOUS OIL Tank Bottoma From: Pipeline Station	Crude Tenninal	Relinery Du	ner* On NOV 2000 CONTESTA A
	Catchings From: Gasoline Plant Gathe	ring Lines 🔲 Salı	Water Disposal System	
	Pipeline Break Oil or Spill			1000 1000 1000 1000 1000 1000 1000 100
	*Other (Baplain)			150567877
ē.	Destination (Name and Location of treating plant or	other facility)	grabai SwiD	ulred paint to Ulvision approval)
DESTRUCTION	N OF SEDIMENT OIL BY: (Explain)] Durning [Roads or firewalls Other
	Location of Destruction			······································
	Justification of Destruction			
CERTIFICATIO I hereby cer	2N: (APPLICATION MAY BE MADE BY EITHE and complete to	ER OF THE FOLLOWI the best of my knowled	VG) Ige and belief.	
	Owner		Transporter	Sic
	By		Address P.O. Box	WHOSEL ST
· 1	Tide		Signature Dong Ze	lnis
. É	Date		Tide Poster	Date 1713-00
IL CONSERYA	ATION DIVISION	·		
pproved By Mac	Stilleholl	Tille Field Rep.	I	Date 11/17/2000
COPY OF THIS FOR	NAME OF THE NAME OF THE PRESENTED WAS TANKED WAS AND MUST BE PRESENTED WAS ATTHE TREATING PLANT	TTHE TANK BOTTOM	S, SEDIMENT OIL IVERED.	Senta Fe File Operator
, , , , , , , , , , , , , , , , , , ,			2 /2 AC	L transmitter (2)
)			4 (Ø-

Submit 5 copies to Appropriate District Office
DISTRICT!

P.O.Box 1980, Hobbs, NM 83241-1980

State of New Mexico Energy, Minerals and Natural Resources Department

.

Form C-117 A Revised 4-1-91

DISTRICT II
P.O. Drawer DD, Ariesia, NM 88211-0719

1000 Rio Brazos Rd, Azzec, NM 87410

DISTRICT III

OIL CONSERVATION DIVISION 2040 Pacheco St.

Santa Fe, NM 87505

PERMIT NO. H23195

File

Operator

TANK CLE	EANING, SEDIMENT OIL REMOVAL, TRANSPORTATION OF MIS	CELLANEOUS HYDROCARBONS AND DISPOSAL PERMIT
Operator or Owner_	RICE OFERATING INC.	Address 122 W. TAYLOR, HOBBS D.M. 88240
Lease or Facility Na	ame EME SWD WEIL # M-9	Location SELGTADS R368
OPERATION	TO BE PERFORMED:	U.L Sec Twp Rge.
		ortstion of Miscellaneous Hydrocarbons
	Operator or Owner Representative authorizing work DAW 14 L ARV	MENDAREZ
	Date Work to be Performed //- 2/-00	•
	TANK CLEANING DATA Tank Number N/A	
	Tank Type <u>REDWOOD</u> SEDIMENT OIL OR MISCELLANEOUS HYDROCARBON	DATA Volume Below Load Line N. M.
	Sediment Oil from: Pit Cellar Cother	
	MISCELLANEOUS OIL Tank Bottoms From: Pipeline Station Crude Terminal	Refinery Cther*
	Catchings From: Gasoline Plant Gathering Lines Sait	Water Disposal System Cther*
	Pipeline Break Oil or Spill	
	*Other (Explain)	
VOLUME AND	D DESTINATION: Estimated Volume 65	Bbis. Field test volume of good oilBbis.
	Destination (Name and Location of treating plant or other facility) <u>SUA</u>	
	18 miles South OF HOBBS, D.M. ONSTATE	
DESTRUCTIO	ON OF SEDIMENT OIL BY: Burning	Pit Disposal Use on Roads or firewalls Cther
	(Expiain)	
	Location of Destruction	
	Justification of Destruction	
	ION: (APPLICATION MAY BE MADE BY EITHER OF THE FOLLOW certify that the information above is true and complete to the best of my knowle	•
	Owner	Transporter MACLASKEYS DILLEGAD SEPURE INC.
	Ву	Address P. O. BOY 580 HOBBS, N.M. 88241
	Title	Signature Haves I. Reco
•	Date	Title Field Rep. Date 11/40/00
OII CONCERN		
Y Y	VATION DIVISION Color of the state of the s	11-20-02
Approved By Ol	Title_CON	Date Date Date
		Santa Fe

A COPY OF THIS FORM MUST BE ON LOCATION DURING TANK CLEANING, REMOVAL OF SEDIMENT OIL OR MISCELLANEOUS HYDROCARBONS, AND MUST BE PRESENTED WITH TANK BOTTOMS, SEDIMENT OIL

Submit 5 copies to /.ppropriate District Office

DISTRICT I

P.O.Box 1980, Hobbs, NM 88241-1980

State of New Mexico
Energy, Minerals and Natural Resources Department

DISTRICT II
P.O. Drawer DD, Artesia, NM 88211-0719

DISTRICT III 1000 Rio Brazos Rd, Azzec, NM 87410

OIL CONSERVATION DIVISION

2040 Pacheco St. Santa Fe, NM 87505

PERMIT NO. H-23/94

Santa Pe

Operator

File

Form C-117 A Revised 4-1-91

TANK CLEANING, SEDIMENT OIL REMOVAL, TRANSPORTATION OF MISCELLANEOUS HYDROCARBONS AND DISPOSAL PERMIT Operator or Owner <u>FICE OF ERATING</u> INC. Address 12 W. TAYLOR 140BBS, N.M. 88240 Lease or Facility Name EME SWA WOLL # 4-20 Location SECDO TAOS R 36 E U.L. - Sec. - Twp. - Rge. OPERATION TO BE PERFORMED: ☐ Tank Cleaning ☐ Sediment Oil Removal Transportation of Miscellaneous Hydrocarbons Operator or Owner Representative authorizing work DANIE / Almendate > Date Work to be Performed 1/-2/-00 Volume GOOBAL TANK CLEANING DATA Tank Number____ Tank Type REA WOOD Volume Below Load Line SEDIMENT OIL OR MISCELLANEOUS HYDROCARBON DATA Sediment Oil from: Pit Cellar Other MISCELLANEOUS OIL Pipeline Station Crude Terminal Refinery Cther Tank Bottoms From: Catchings From: Gasoline Plant Gathering Lines Salt Water Disposal System Cther* Pipeline Break Oil or Spill *Cther (Explain)_ **VOLUME AND DESTINATION:** ____ Bbis. Field test volume of good oil_ Bbis. Estimated Volume ____ (Not required prior to Division sporovsi) Destination (Name and Location of treating plant or other facility) Sundance MARBO 5000 18 miles SouTH OF HOBBS D.M. DD STATE RON #18 DESTRUCTION OF SEDIMENT OIL BY: Pir Disposal Use on Roads or firewalls Cther Burning (Explain) ___ Location of Destruction Justification of Destruction_ CERTIFICATION: (APPLICATION MAY BE MADE BY EITHER OF THE FOLLOWING) I hereby certify that the infomation above is true and complete to the best of my knowledge and belief. Transporter MACLASKEY'S OILFIELD SYRVICE INC. Owner___ BOV 580, HOBBS D.M. 88241 OIL CONSERVATION DIVISION DISTRIBUTION BY OC

A COPY OF THIS FORM MUST BE ON LOCATION DURING TANK CLEANING, REMOVAL OF SEDIMENT OIL OR MISCELLANEOUS HYDROCARBONS, AND MUST BE PRESENTED WITH TANK BOTTOMS, SEDIMENT OIL

Submit 5 copies to Appropriate District Office
 DISTRICT I

P.O.Box 1980, Hobbs, NM 88241-1980

DISTRICT II
P.O. Drawer DD, Artesia, NM 88211-0719

DISTRICT III 1000 Rio Brazos Rd, Azzec, NM 87410

State of New Mexico Energy, Minerals and Natural Resources Department

Form C-117 A Revised 4-1-91

OIL CONSERVATION DIVISION

2040 Pacheco St.

Santa Fe,

NM 87505

PERMIT NO. <u>//- 2319</u>/

Operator
Transporter (2)

TANK CLE	EANING, SEDIMENT OIL REMOVAL, TRANSPORTATION OF M	ISCELLANEOUS HYDROCARBONS AND DISPOSAL PERMIT
Operator or Owner_	RICE OPERATING	Address 12202. TAYLOR, HOBBS, N. 4. 88240
Lease or Facility Na		Location SECATISTASTE
OPERATION 7	TO BE PERFORMED:	U.L Sec Twp Rge.
	Tank Cleaning Sediment Oil Removal Trans	asportation of Miscellaneous Hydrocarbons
	Operator or Owner Representative authorizing work Jow AA	MADNE
	Date Work to be Performed //- /7-00	
	TANK CLEANING DATA Tank Number 1)/A	Volume 900 BBL
	Tank Type RED WOOD SEDIMENT OIL OR MISCELLANEOUS HYDROCARBO	Volume Below Load Line V/A
	Sediment Oil from: Pit Cellar Other	
	MISCELLANEOUS OIL Tank Bottoms From: Pipeline Station Crude Terminal	Refinery Cther*
	Catchings From: Gasoline Plant Gathering Lines S	alt Water Disposal System Other*
	Pipeline Break Oil or Spill	
	*Other (Explain)	
VOLUME ANI	DESTINATION: Estimated Volume 130 Destination (Name and Location of treating plant or other facility) 5	Bbls. Field test volume of good oil Bbls. (Not required prior to Division approval) (NOT required prior to Division approval)
	18 miles SOUTH OF HOBBS D.M. D.D STATE	
DESTRUCTIO	N OF SEDIMENT OIL BY: Burning [(Explain)	Pit Disposal Use on Roads or firewalls Cther
	Location of Destruction	
	Justification of Destruction	
	ON: (APPLICATION MAY BE MADE BY EITHER OF THE FOLLO	
•	Owner	Transporter MACLASKEY'S DILFIELD SERVICE INC.
	Ву	Address P.D. BOX580, HOBB3 D. M. 88241
	Title	Signature Show Reserved
•	Date	Title Field Rep. Date 1/1/1/00
OIL CONSERV	ATION DIVISION	
Approved By		SPECIALIST NOV 17 2000
(DISTRIBUTION BY OCC
	ORM MUST BE ON LOCATION DURING TANK CLEANING, REMO HYDROCARBONS, AND MUST BE PRESENTED WITH TANK BOT	VAL OF SEDIMENT OIL OR

P.O. Drawer DD, Artesia, NM 88211-0719

1000 Rio Brazos Rd, Aztec, NM 87410

DISTRICT II

DISTRICT III

Form C-117 A Revised 4-1-91

OIL CONSERVATION DIVISION

Santa Fe,

2040 Pacheco St. NM 87505

PERMIT NO. 423/25

File

Operator Transporter (2)

Operator or Owner_	ANING, SEDIMENT OIL REMOVAL, TRANSPORTATION	D O Don 1270 takka	ти оролі
Operator or Owner_		Address P.O. Box 1378 Hobbs,	NM 00241
Lease or Facility Na	_{me_} State AJ	Location S33 T18S R36E U.L Sec Twp.	D
OPERATION 1	O BE PERFORMED:	U.L Sec 1wp.	Kge.
	🕅 Tank Cleaning 🗌 Sediment Oil Removal	Transportation of Miscellaneous Hydrocarbons	
	Operator or Owner Representative authorizing work Mr.	Hugo Naegele	
	Date Work to be Performed November 14, 20	000	
	TANK CLEANING DATA Tank Number T-2	Volume 1000 BBLS	
	Tank Type <u>Steel Wo</u> SEDIMENT OIL OR MISCELLANEOUS HYDROC		·
	Sediment Oil from: Pit Cellar Ot	her	
	MISCELLANEOUS OIL Tank Bottoms From: Pipeline Station Crude T	erminal Refinery Dther*	
	Catchings From: Gasoline Plant Gathering Lines	Salt Water Disposal System Other*	
	Pipeline Break Oil or Spill		
	*Other (Explain)		
VOLUME AN	DESTINATION: Estimated Volume 160 Destination (Name and Location of treating plant or other facility)	(Not required prior to Division approv	Bbls.

DESTRUCTIO	ON OF SEDIMENT OIL BY: Burning	Pit Disposal Use on Roads or firewalls	Other
	(Explain)		
	Location of Destruction		
	Location of Destruction Justification of Destruction		
		•	
	Justification of Destruction ION: (APPLICATION MAY BE MADE BY EITHER OF THE	•	d Svcs.
	Justification of Destruction	f my knowledge and belief. Transporter Maclaskey Oilfiel	
	Justification of Destruction	f my knowledge and belief. Transporter Maclaskey Oilfiel Address P.O. Box 580 Hobbs	
	Justification of Destruction	f my knowledge and belief. Transporter Maclaskey Oilfiel Address P.O. Box 580 Hobbs Signature	, NM 8824
I hereby	Justification of Destruction	f my knowledge and belief. Transporter Maclaskey Oilfiel Address P.O. Box 580 Hobbs Signature	
I hereby	Justification of Destruction	f my knowledge and belief. Transporter Maclaskey Oilfiel Address P.O. Box 580 Hobbs Signature Title Sales Rep Date	, NM 8824
I hereby	Justification of Destruction	Transporter Maclaskey Oilfiel Address P.O. Box 580 Hobbs Signature Date CLERK SPECIALIST Date NOV	, NM 8824

MISCELLANEOUS HYDROCARBONS, AND MUST BE PRESENTED WITH TANK BOTTOMS, SEDIMENT OIL

1057911-71 P.O.Box 1980, Hobbs, NM 88241-1980

Scare of New Mexico
Energy Specials and Natural Resources Department



Porm C-117 A **
Revised 4-1-91

DISTRICTII
P.O. Drawer DD, Araceia, NIM \$8211-0719
DISTRICTIII
1000 Rio Benezii Rd, Aziec, NIM \$7410

OIL CONSERVATION DIVISION P.O. Box 2088 Sama Fe, New Mexico 87504-2088

PERMIT NO. H_23/84

Over	Devon_Energy		Ad4res	<u> 30x 250</u>	<u>Artesia</u>	,N.M.8821
edity Nam	Denton SWD	Station 1		Locular S1	3 T15s	R37e
ייי אחדו) BE PERFORMED:				U.L.	Soc Twp Rge.
11014 10	Tank Cleaning []	Sotiment Oil Removal	Tresportation of	Misoslleneous H	ydrocurbona	•
	Operator or Owner Representative	authorizing work B	illy Ruth			
	Date Work to be Performed	11-14-00				
	TANK CLEANING DATA	Tank Number		Valume		
	1	Tank Type		Volume Belo	w Lord Line	
	SEDIMENT OIL OR MISCI	ELLANEOUS HYDRO	CARBON DATA			
	Sediment Oil from:	Pit Celler []	Other			
	MISCELLANEOUS OIL Tank Bottoms From: P	Pipeline Station 🔲 Crude	a Tambal	<u> </u>	Other*	
	Tank notions Prom: T Gasolini Pia	_		-		
	Pipeline Break Oil or Spill					•
	demos page on or shirt [1]					
eand i	DESTINATION: E DESTINATION: S29 T21s	Entinescol Volume 240	Bbis-	Field lest volu	nue of good ail 1	
EAND I	DESTINATION: E	Entensed Volume 240 d vesting plant or cuber faci R38e Beamle	Bbis Sunda	Field lest volu	vices	
E AND I	DESTINATION: E Destination (Name and Lectrics of S29 T21s OF SEDIMENT OIL BY:	Criticinated Volume 240 (versiting place or cuber facility R38e	Bhis. Sunda	Field test volting	vices	rwalis [] (
E AND I	DESTINATION: E	Currented Volume 240 (unsting plant or cuber facilities R38e	Bhir. Sunda	Field test volting	vices	rwells [] (
EAND	DESTINATION: E. Destination (Name and Location of S29 T21s OF SEDIMENT OIL BY: Explain) Occasion of Downstion	Fundamental Volume 240 Curesting place or cuber facilities R38e	Bbls. Sunda	Field test volting	vices	rwells [] (
L DIA 3	DESTINATION: Experiment (Name and Lecution of S29 T21s OF SEDIMENT OIL BY: Experim of Description	Entimeted Volume 240 (vesting plant or cuber facilities R38e (Demberation of the Control of	Bhis. Sunda Pi Diag	Field test volunce Ince Serv	vices	rwells [] (
EAND I	DESTINATION: E DESTINATION: E S29 T21s OF SEDIMENT OIL BY: Explain) Occasion of Domestion SCIENTIAL OF SEDIMENT OIL BY: Explain of Domestion SCIENTIAL OF SEDIMENT OIL BY: CAPPLICATION MAY BE M	Entimeted Volume 240 (vesting plant or cuber facilities R38e (Demberation of the Control of	Bhis. Sunda Fix Diag Te POLLOWING) of my knowledge and to	Field test volting ince Services Field	vices	cation
CATION I	DESTINATION: EXPENDENT OIL BY: S29 T21s OF SEDIMENT OIL BY: Explain) occasion of Description N: (APPLICATION MAY BE Maily that the information above is the property of Devon Ene	Entimeted Volume 240 (vesting plant or cuber facilities R38e (Demberation of the Control of	Bhis. Sunda Fix Diag Te POLLOWING) of my knowledge and to	Field test volumes ince Service Servic	vices to Roots or fine Tatum, N	cation.
CATION CATION CATION B	DESTINATION: EXPENDENT OIL BY: S29 T21s OF SEDIMENT OIL BY: Explain) occasion of Description N: (APPLICATION MAY BE Maily that the information above is the property of Devon Ene	Entimeted Volume 240 (vesting plant or cuber facilities R38e (Demberation of the Control of	Bhis. Sunda Fix Diag Te POLLOWING) of my knowledge and to	Field test volumes ince Service Servic	vices	cation.
E AND	DESTINATION: E. Destination (Name and Location of S29 T21s OF SEDIMENT OIL BY: Explain) occurrent of Doscretion N: (APPLICATION MAY BE May that the information above it that the proper Devon Ene	Entimeted Volume 240 (vesting plant or cuber facilities R38e (Demberation of the Control of	Bbls. Sunda Pir Disp RE POLLOWING) of my knowledge and be Address Signame	Field test volumes ince Service Servic	Corpor	cation N.M. 8826
CATION CATION CATION O B	DESTINATION: EXPENSION (Name and Location of S29 T21s OF SEDIMENT OIL BY: Expirity) Consider of Description N: (APPLICATION MAY BE Maily that the information above is true Devon Ene	AADE BY EITHER OF THE erigy	Bbls. Sunda Fix Disp RE POLLOWING) of my knowledge and ba Transpo Address Signama Title F	Field test volumence Servings Duament	Corpor	cation N.M. 8826
CATION CATION CATION O B	DESTINATION: EXPENSION (Name and Location of S29 T21s OF SEDIMENT OIL BY: Expirity) Consider of Description N: (APPLICATION MAY BE Maily that the information above is true Devon Ene	AADE BY EITHER OF THE erigy	Bbls. Sunda Fix Disp RE POLLOWING) of my knowledge and ball Transpo Address Signama Title F	Field test volumence Servings Duament	V Corpor Tatum, N Cey Sly Dervisor	cation N.M. 8826
CATION CATION CATION O B	DESTINATION: EXPENSION (Name and Location of S29 T21s OF SEDIMENT OIL BY: Expirity) Consider of Description N: (APPLICATION MAY BE Maily that the information above is true Devon Ene	Entimeted Volume 240 (vesting plant or cuber facilities R38e (Demberation of the Control of	Bbls. Sunda Fix Disp RE POLLOWING) of my knowledge and ball Transpo Address Signama Title F	Field test volumence Servings Duament	V Corpor Tatum, N Cey Sly Dervisor	cation N.M. 8826
CATION CATION B CATION	DESTINATION: EXPENSION (Name and Location of S29 T21s OF SEDIMENT OIL BY: Expirity) Consider of Description N: (APPLICATION MAY BE Maily that the information above is true Devon Ene	Frienced Volume 240 (versing place or cabor facility R38e (Bbls. Slind a Fix Diag Transpo Address Signatur Titk_F	Field test voluments of the Service Se	V Corpor Tatum, N Cey Sly Dervisor	ration N.M. 8826

+ Submit 5 copies to Appropriate District Office DISTRICTI

P.O.Box 1980, Hobbs, NM 88241-1980

DISTRICT II P.O. Drawer DD, Anesia, NM 88211-0719

DISTRICT III 1000 Rio Brazos Rd, Azzec, NM 87410

State of New Mexico Energy, Minerals and Natural Resources Department

Form C-117 A Revised 4-1-91

OIL CONSERVATION DIVISION

2040 Pacheco St.

Santa Fe, NM 87505

PERMIT NO. 23178

File

Operator

TANK CLE	EANING, SEDIMENT OIL REMOVAL, TRANSPORTATION OF MISC	ELLANEOUS HYDROCARBONS AND DISPOSAL PERMIT
Operator or Owner_	PHILLIPS PIPELINE CO. AC	Idress 15/5W. MARIAND HOBBS N.M. 88240
Lease or Facility Na	ume ANDERSON RANCH TRUCK STATION	Location SEC 20 T165 R 34E
	IO BE PERFORMED:	U.L Sec Twp Rge.
Of Electricity		estion of Miscellsneous Hydrocarbons
	Operator or Owner Representative authorizing work KIRBY SHIPP	
	Date Work to be Performed 11-14-00	
	TANK CLEANING DATA Tank Number 017	Volume 1000 EB L
	Tank Type INELDED SEDIMENT OIL OR MISCELLANEOUS HYDROCARBON D	Volume Below Load Line lole BBL
	Sediment Oil from: Pit Cellar Dther	
	MISCELLANEOUS OIL Tank Bottoms From: Pipeline Station Crude Terminal	Refinery Cther
	Catchings From: Gasoline Plant Gathering Lines Salt W	ater Disposal System Cther*
	Pipeline Break Oil or Spill	
	*Other (Explain)	
VOLUME AND	D DESTINATION: Estimated VolumeB	bis. Field test volume of good oilBbis. (Not required rates to Division approval)
	Destination (Name and Location of treating plant or other facility) Suppa	NCE PARABO GWA
	18Miks SOUTH OF HOBBS, D.M. ON STATE ROADS	2/8
DESTRUCTIO	N OF SEDIMENT OIL BY: Burning [Pit Disposal Use on Roads or firewalls Cther
	Location of Destruction	
	Justification of Destruction	
	ON: (APPLICATION MAY BE MADE BY EITHER OF THE FOLLOWIN certify that the infomation above is true and complete to the best of my knowled	
	Owner	Transporter MACHASKEY'S OILFIELD SERVICE INC.
	Ву	Address P.O. BOX580, HOABS D.M. 8824/
	Title	Signature Strung R. Rest
•	Date	Title Field Rep Date 11-13-00
QIL CONSERV	ATION DIVISION	
L	indatilellianis Title admin	Date 11-13-00
Whhtoned RA	Title Carrar	Date Date OCTUBINITIES OF THE OCTUBINITIES OF
A COPY OF THIS FO	ORM MUST BE ON LOCATION DURING TANK CLEANING, REMOVAL	OF SEDIMENT OIL OR Santa Fe

MISCELLANEOUS HYDROCARBONS, AND MUST BE PRESENTED WITH TANK BOTTOMS, SEDIMENT OIL

Form C-117 A Revised 4-1-91

OIL CONSERVATION DIVISION

2040 Pacheco St. Santa Fe, NM 87505


PERMIT NO. 4-23144

DISTRICT III 1000 Rio Brazos Rd, Azzec, NM 87410

P.O. Drawer DD, Antesia, NM 88211-0719

	David H. Arrington Oil & Gas Address P.O. Box 2071 Midland, TX 7970
Lease or Facility Nar	Ralph Davis Tank Battery Location S29 T18S R39E
	U.L Sec Twp Rge.
OPERATION I	O BE PERFORMED: XX Tank Cleaning Sediment Oil Removal Transportation of Miscellaneous Hydrocarbons
	Operator or Owner Representative authorizing work Mr. John Gray
	Date Work to be Performed 10/30/00
	TANK CLEANING DATA Tank Number 43194 Volume 250 Bb1
	Tank Type Steel Bolted Volume Below Load Line 33 bbls SEDIMENT OIL OR MISCELLANEOUS HYDROCARBON DATA
	Sediment Oil from: Pit Cellar Other
	MISCELLANEOUS OIL Tank Bottoms From: Pipeline Station Crude Terminal Refinery Other*
	Catchings From: Gasoline Plant Gathering Lines Salt Water Disposal System Other*
	Pipeline Break Oil or Spill
	*Other (Explain)_
<u>VOLUME ANI</u>	DESTINATION: Estimated Volume 60 Bbls. Field test volume of good oil Bbls. (Not required prior to Division approval) Destination (Name and Location of treating plant or other facility) Sundance Services
DESTRUCTIO	N OF SEDIMENT OIL BY: Burning Pit Disposal Use on Roads or firewalls Other (Explain)
	Location of Destruction
	Justification of Destruction
	ON: (APPLICATION MAY BE MADE BY EITHER OF THE FOLLOWING) sertify that the infomation above is true and complete to the best of my knowledge and belief.
	Owner Transporter_Maclaskey_Oilfield_Sycs.
	By
	TitleSignature Louis of Recel
	Date
OIL CONSERV	ATION DIVISION
OIL CONSERY	

A COPY OF THIS FORM MUST BE ON LOCATION DURING TANK CLEANING, REMOVAL OF SEDIMENT OIL OR MISCELLANEOUS HYDROCARBONS, AND MUST BE PRESENTED WITH TANK BOTTOMS, SEDIMENT OIL OR MISCELLANEOUS HYDROCARBONS AT THE TREATING PLANT TO WHICH IT IS DELIVERED.



P.O. Drawer DD, Artesia, NM 88211-0719

1000 Rio Brazos Rd, Aztec, NM 87410

DISTRICT II

DISTRICT III

Form C-117 A Revised 4-1-91

OIL CONSERVATION DIVISION

2040 Pacheco St.

NM 87505 Santa Fe,

File

Operator Transporter (2)

TANK CLEA	ANING, SEDIMENT OIL REMOVAL, TRANSPORTATION OF MISCEL	LANEOUS H	YDROCAF	RBONS AN	D DISPOS	AL PE	RMIT
Operator or Owner	Southwest Royalties Addr	ress_P.O.	Вох	5081 H	obbs,	NM	88241
Lease or Facility Nam	cities Federal #1 SWD	Location	S20	T22S			
OPERATION TO		tion of Misœllan	neous Hydro		Sec Twp.	- Rge.	
	Operator or Owner Representative authorizing work 741 Term Date Work to be Performed 11200						
	TANK CLEANING DATA Tank Number 11916, 11914	Volu	ıme	Both	210 BI	ols	
	Tank Type Steel Welded SEDIMENT OIL OR MISCELLANEOUS HYDROCARBON DA	Volu					
	Sediment Oil from: Pit Cellar Other						
	MISCELLANEOUS OIL Tank Bottoms From: Pipeline Station Crude Terminal	Refinery	Ot	her*			
	Catchings From: Gasoline Plant Gathering Lines XX Salt Wa	ter Disposal Sys	tem _	Other	•		
	Pipeline Break Oil or Spill						
	*Other (Explain)						
VOLUME AND		ols. Field	(Not n		l Division approva		_Bbls.
DESTRUCTIO	N OF SEDIMENT OIL BY: Burning (Explain)	Pit Disposal	Use	on Roads or	firewalls		Other
	Location of Destruction				_		
	Justification of Destruction		·· · · · · · · · · · · · · · · · · · ·				
	ON: (APPLICATION MAY BE MADE BY EITHER OF THE FOLLOWIN tertify that the infomation above is true and complete to the best of my knowledge.						
		Transporter_M					
	Ву	Address P.C	Box	580 F	lobbs,	NM	88241
	Title	Signature //	enu p	DAM	W		
	Date	Title Sal	es Re	р	Date_	11	/1/00
OIL CONSERV	Jari Letterson Title CLERKS	PECIALI	sŢ	Date	MOA O	3 20	M
	DRAW OF THE ONLY OCATION DURING TANK CLEANING REMOVAL	or erpa et	ron on		DISTRUM	JTION B	Y OCD

A COPY OF THIS FORM MUST BE ON LOCATION DURING TANK CLEANING, REMOVAL OF SEDIMENT OIL OR MISCELLANEOUS HYDROCARBONS, AND MUST BE PRESENTED WITH TANK BOTTOMS, SEDIMENT OIL

+ Submit 5 copies to Appropriate District Office
DISTRICT I

P.O.Box 1980, Hobbs, NM 88241-1980

DISTRICT II
P.O. Drawer DD, Artesia, NM 88211-0719

DISTRICT III

1000 Rio Brazos Rd, Azzec, NM 87410

State of New Mexico Energy, Minerals and Natural Resources Department

OIL CONSERVATION DIVISION

2040 Pacheco St.

Santa Fe, NM 87505

Form C-117 A Revised 4-1-91

FRMIT NO H - 23/20

File

Operator

1010140 2111201		PERMIT IN	0.41-8.2120
TANK CLE	EANING, SEDIMENT OIL REMOVAL, TRANSPORTATION OF	MISCELLANEOUS HYDROCARBONS AND	DISPOSAL PERMIT
Operator or Owner_	PHINLIPS PIPELINE CO.	_Address 2400 W. 34 TH ONESSA, 7	× 79764
Lease or Facility Na	me BUCKEYE TRUCK STATION	Location 5£C 3/7/75	A 35E
OPERATION T	TO BE PERFORMED:	U.LSe	cc Twp Rge.
	Tank Cleaning 🔲 Sediment Oil Removal 📋 Ta	ansportation of Miscellaneous Hydrocarbons	
	Operator or Owner Representative authorizing work 544 cM		
	Date Work to be Performed 10-17-00 H2	750BB2	
	TANK CLEANING DATA Tank Number 1/A	Volume 1000 Bhl	
	Tank Type LATELNED SEDIMENT OIL OR MISCELLANEOUS HYDROCARE	Volume Below Load Line 6	CB\$13.
	Sediment Oil from: Pit Ceilar Cother	÷	
	MISCELLANEOUS OIL Tank Bottoms From: Pipeline Station Crude Termin	nal Refinery Cther*	
	Catchings From: Gasoline Plant Gathering Lines	Salt Water Disposal System Other*	
	Pipeline Break Oil or Spill		
	*Other (Explain)		
VOLUME AND	D DESTINATION: Estimated Volume		
	Destination (Name and Location of treating plant or other facility)	(Not required prior to Division to Divisio	ios sporovel)
•	18mles SOUTH OF HOEBS ON STATE A	041#18	
DESTRUCTIO	N OF SEDIMENT OIL BY: Burning	Pit Disposal Use on Roads or fire	walls Cuher
	(Explain)		
	Location of Destruction		
	Justification of Destruction		
	ON: (APPLICATION MAY BE MADE BY EITHER OF THE FOLICE trify that the infomation above is true and complete to the best of my k		
	Owner	Transporter MACLASHEY'S OILE	ELOSERVICE INC
	Ву	Transporter MACLASKEY'S OILKI	D.M. 8824/
	Title	Signature Harry & Le	
	Date	Title BEIELD REP.	_Date
OIL CONSERV	ATION DIVISION /		OCT 1 8 2000
Approved By	Marie Sterning Tile CLER	RK SPECIALIST Date	**** I 8 ZUW
pproved by	1 all of the		COO YE NOITUBISTZIG
A COPY OF THIS F	ORM MUST BE ON LOCATION DURING TANK CLEANING, REM	OVAL OF SEDIMENT OIL OR	Santa Fe

MISCELLANEOUS HYDROCARBONS, AND MUST BE PRESENTED WITH TANK BOTTOMS, SEDIMENT OIL

DISTRICT II

State of New Mexico
Energy, Minerals and Natural Resources Department

Form C-117 A Revised 4-1-91

OIL CONSERVATION DIVISION

2040 Pacheco St. Santa Fe, NM 87505

PERMIT NO. <u>H-23094</u>

Operator
Transporter (2)

DISTRICT III 1000 Rio Brazos Rd, Aztec, NM 87410

P.O. Drawer DD, Artesia, NM 88211-0719

Operator or Owner Su	bsurface Disposal, Inc.	Address P.O. Bo	x 1002 Hobbs, NM 88241
Lease or Facility Name	Government "E" #1	Location	S25 T19S R34E
OPERATION TO BE	PERFORMED: XX Tank Cleaning Sediment Oil Removal	Transportation of Miscellaneous	U.L Sec Twp Rge. Hydrocarbons
Оре	rator or Owner Representative authorizing work Mr.	Jerry Cowan	
Date	Worktobe Performed October 6,20	00	
TA	NK CLEANING DATA Tank Number T-1	Volume_	500 Bbl
SEI	Tank Type Steel W	elded Volume B	elow Load Line
Sedi	ment Oil from: Pit Cellar Ot	her	
	SCELLANEOUS OIL A Bottoms From: Pipeline Station Crude T	erminal Refinery	Other*
Cato	hings From: Gasoline Plant Gathering Lines	X Salt Water Disposal System	Other*
Pipe	line Break Oil or Spill		
*Otl	ner (Explain)		
Dest	ination (Name and Location of treating plant or other facilit	y)Sundance	(Not required prior to Division approval) Services
DESTRUCTION OI	F SEDIMENT OIL BY: Burning	Pit Disposal	Use on Roads or firewalls Other
Loca	ation of Destruction		
Justi	fication of Destruction		
	(APPLICATION MAY BE MADE BY EITHER OF THE that the infomation above is true and complete to the best of	/	
Own	ıer	Transporter Mac	laskey Oilfield Svcs.
Ву_		Address P.O.	Box 580 Hobbs, NM 8824
Title		Signature	rung & Reid
Date		Title_ Sales	Rep Date 10/6/00
OIL CONSERVATI	CI CI	LERK SPECIALIST	OCT 1 0 2000
Approved By	MU / MM MY Title		Date DISTRIBUTION BY OCD
MISCELLANEOUS HYD	MUST BE ON LOCATION DURING TANK CLEANING ROCARBONS, AND MUST BE PRESENTED WITH TAN YDROCARBONS AT THE TREATING PLANT TO WHI	NK BOTTOMS, SEDIMENT OIL	OR Santa Fe

P.O. Drawer DD, Artesia, NM 88211-0719

1000 Rio Brazos Rd, Aztec, NM 87410

Form C-117 A Revised 4-1-91

OIL CONSERVATION DIVISION

2040 Pacheco St.

Santa Fe, NM 87505

PERMIT NO. <u>H-230</u>79

File

Operator
Transporter (2)

TANK CLEA	ANING, SEDIMENT OIL REMOVAL, TRANSPORTA	TION OF MISCELLAN	IEOUS HY	DROCARBONS	AND DISPO	SAL PE	RMIT
Operator or Owner	Basin Alliance	Address	P.O.	Box 1378	Hobbs	, NM	88241
Lease or Facility Nam	neState AJ		_Location_	S33 T18	S R36E		
	O BE PERFORMED: XX Tank Cleaning Sediment Oil Removal	Transportation o	of Miscelland	C cous Hydrocarbon	J.L Sec Twp s	o Rge.	
	Operator or Owner Representative authorizing work	Mr. Hugo Na	aegele	!			
	Date Work to be Performed Septemb	er 29, 2000					
	TANK CLEANING DATA Tank Number Gun	bbl	Volur	ne 750 B	bl		
	Tank TypeStee	l Welded ROCARBON DATA	Volur	ne Below Load Lii	ne		
	Sediment Oil from: Pit Cellar	Other					
	MISCELLANEOUS OIL Tank Bottoms From: Pipeline Station Cr	ıde Terminal 🗌 Re	finery	Other*			
	Catchings From: Gasoline Plant Gathering Lin	es 🗌 Salt Water Di	isposal Syst	em 🗌 C	ther*		
	Pipeline Break Oil or Spill						
	*Other (Explain)	*	· · · · · · · · · · · · · · · · · · ·				
VOLUME AND	DESTINATION: Estimated Volume Destination (Name and Location of treating plant or other	390 Bbls. facility) Sur		(Not required pr	ior to Division appro	val)	_Bbls.
DESTRUCTIO	N OF SEDIMENT OIL BY: Bu (Explain)	ming Pit D	isposal [Use on Road	is or firewalls		Other
	Location of Destruction			** h			
	Justification of Destruction						,,-,,
	ON: (APPLICATION MAY BE MADE BY EITHER OF certify that the infomation above is true and complete to the b		i belief.				.,
	Owner	Trans	sporter Ma	claskey	Oilfiel	d Sv	cs.
	Ву	Addn	ess_P.C	. Box 58	O Hobbs	, NM	88241
	Tide	Signa	ittire	Dir.	Blak	<u>Uh</u>	1
	Date	Title	Sales	Rep	Date	9/2	9/00
OIL CONSERV	ATION DIVISION /						
Approved By	Way tellison Tile	CLERK SPE	ECIALI	ST Dat		P 29	2000
					DISTRU	SUTION BY	000
COPY OF THIS E	ORNAMIST RE ON LOCATION DURING TANK CLEAN	ITNIC DEMOVAL OF S	EDIMENT	OTI OR	/ s	anta Fo	

MISCELLANEOUS HYDROCARBONS, AND MUST BE PRESENTED WITH TANK BOTTOMS, SEDIMENT OIL

P.O.Box 1980, Hobbs, NM 88241-1980

DISTRICT II

P.O. Drawer DD, Antesia, NM 88211-0719

DISTRICT III
1000 Rio Brazos Rd, Aztec, NM 87410

DISTRICT III

State of New Mexico
Egy, Minerals and Natural Resources Department

Form C-117 A Revised 4-1-91

OIL CONSERVATION DIVISION

P.O. Box 2088 Santa Fe, New Mexico 87504-2088

PERMIT NO	4	-230	565
			

TANK CLEANING, SEDIMENT OIL REMOVAL, TRANSPORTATION	ON OF MISCELLANEOUS HYDROCARBONS AND DISPOSAL PERMIT
Operator or Owner_RICE OPERATING	Address 122 w. 74420 & HOBB 5, N.M. 88340
Lease or Facility Name HOBBS SWA WELL #E-15	Address 122 w. 74420 R. Hobbs, N.M. 88240 Location SEC 15 T/95 R38 E
•	U.L Sec Twp Rge.
OPERATION TO BE PERFORMED: Tank Cleaning Sediment Oil Removal	Transportation of Miscellaneous Hydrocarbons
Operator or Owner Representative authorizing work <u>AAU</u>	EL ARMEN MARE 2
Date Work to be Performed 9-25-00	
TANK CLEANING DATA Tank Number N/A	Volume300BBL
Tank Type HBL HALAS SEDIMENT OIL OR MISCELLANEOUS HYDRO	Volume Below Load Line 19882.
Sediment Oil from: Pit Cellar	Other
MISCELLANEOUS OIL Tank Bottoms From: Pipeline Station Crude	e Terminal 🗌 Refinery 🔲 Other*
Catchings From: Gasoline Plant Gathering Lines	Salt Water Disposal System Other*
Pipeline Break Oil or Spill	
*Other (Explain)	
VOLUME AND DESTINATION: Estimated Volume/3	Bbls. Field test volume of good oil Bbls.
Destination (Name and Location of treating plant or other face of the state of the	STATE ROAD #18
Location of Destruction	
Justification of Destruction	
CERTIFICATION: (APPLICATION MAY BE MADE BY EITHER OF T I hereby certify that the infomation above is true and complete to the best	
Owner	Transporter MAC LASKYY'S DILFIELD SEAVICE INC.
Ву	
Title	Signature Same & Resid
Date	Title Field Rep. Date 9/40/00
OIL CONSERVATION DIVISION Approved By Wall Fellowson Title	CLERK SPECIALIST SEP 2 0 2000
	DISTRIBUTION BY OCD
A COPY OF THIS FORM MUST BE ON LOCATION DURING TANK CLEANII MISCELLANEOUS HYDROCARBONS, AND MUST BE PRESENTED WITH T	ANK BOTTOMS, SEDIMENT OIL File
OR MISCELLANEOUS HYDROCARBONS AT THE TREATING PLANT TO W	HICH IT IS DELIVERED. Operator
	Transporter (2)

P.O.Box 1980, Hobbs, NM 88241-1980

DISTRICT II P.O. Drawer DD, Artesia, NM 88211-0719

DISTRICT III

1000 Rio Brazos Rd, Aztec, NM 87410

State of New Mexico gy, Minerals and Natural Resources Departme

Form C-117 A Revised 4-1-91

OIL CONSERVATION DIVISION

P.O. Box 2088 Santa Fe, New Mexico 87504-2088

Santa Fe File

Operator Transporter (2)

	DXY PERMIAN	Address P.O. DOX 22057, TOLK 34, OK 74121-2057
Lease or Facility Na	TENTRAL BATTERY #2 UNIT C me STATE A & B LEASES	Address P.O. BOX ADOS 7, TOLL SA, OK 74121-2057 Location 5EC 33 T185 & 38 E
	TO BE PERFORMED:	U.L Sec Twp Rge.
or Elwinor i	☐ Tank Cleaning ☐ Sediment Oil Removal	Transportation of Miscellaneous Hydrocarbons
	Operator or Owner Representative authorizing work	EET SHIPMAN)
	Date Work to be Performed 9-15-00	
	TANK CLEANING DATA Tank Number W/A	Volume_ 500 BBL5
	Tank Type SOLTES SEDIMENT OIL OR MISCELLANEOUS HYDRO	Volume Below Load Line33BBL5
	Sediment Oil from: Pit Cellar (Other
	MISCELLANEOUS OIL Tank Bottoms From: Pipeline Station Crude	Terminal Refinery Other*
	Catchings From: Gasoline Plant Gathering Lines	Salt Water Disposal System Other*
	Pipeline Break Oil or Spill	
	*Other (Explain)	
VOLUME AN	D DESTINATION: Estimated Volume 40	Bbls. Field test volume of good oilBbls.
VOLUME AN	-	Bbls. Field test volume of good oilBbls. (Not required prior to Division approval)
VOLUME AN	Destination (Name and Location of treating plant or other faci	DBbls. Field test volume of good oilBbls. (Not required prior to Division approval) ility) SUNDANCE PARABO SUDD
	Destination (Name and Location of treating plant or other facing p	Bbls. Field test volume of good oil Bbls. (Not required prior to Division approval) ility) SUNDANCE PARABO SUDD E ROAD 4/8
	Destination (Name and Location of treating plant or other faci	Bbls. Field test volume of good oil Bbls. (Not required prior to Division approval) ility) SUNDANCE PARABO SUDD E ROAD 4/8
	Destination (Name and Location of treating plant or other facing p	Bbls. Field test volume of good oil Bbls. (Not required prior to Division approval) ility) SUNDANCE PARABO SUDD E ROAD 4/8
	Destination (Name and Location of treating plant or other facing p	Bbls. Field test volume of good oilBbls. (Not required prior to Division approval) ility) SUNDANCE PARABO SUDD E ROAD 4/8
DESTRUCTIO	Destination (Name and Location of treating plant or other facing p	Bbls. Field test volume of good oilBbls. (Not required prior to Division approval) ility) SUNDANCE PARABO S.O.D E ROAD #18 Ing Pit Disposal Use on Roads or firewalls Other HE FOLLOWING)
DESTRUCTIO	Destination (Name and Location of treating plant or other facing p	Bbls. Field test volume of good oilBbls. (Not required prior to Division approval) Bbls. (Not required prior to Division approval) E ROAD #/8 Ing Pit Disposal Use on Roads or firewalls Other HE FOLLOWING) of my knowledge and belief.
DESTRUCTIO	Destination (Name and Location of treating plant or other facing p	Bbls. Field test volume of good oilBbls. (Not required prior to Division approval) ility) SUNDANCE PARABO S.O.D E ROAD #/8 Ing Pit Disposal Use on Roads or firewalls Other HE FOLLOWING) of my knowledge and belief.
DESTRUCTIO	Destination (Name and Location of treating plant or other facing p	Bbls. Field test volume of good oilBbls. (Not required prior to Division approval) Bbls. (Not required prior to Division approval) E AOAD #18 IN THE FOLLOWING) of my knowledge and belief.
DESTRUCTIO	Destination (Name and Location of treating plant or other facing blant of the state	Bbls. Field test volume of good oilBbls. (Not required prior to Division approval) E AOAD #/8 Ing Pit Disposal Use on Roads or firewalls Other HE FOLLOWING) of my knowledge and belief. Transporter Maciaskey's Ollelein Service in Address A.D. Box 580, Hobbs, N.M. 8824/1

A COPY OF THIS FORM MUST BE ON LOCATION DURING TANK CLEANING, REMOVAL OF SEDIMENT OIL OR MISCELLANEOUS HYDROCARBONS, AND MUST BE PRESENTED WITH TANK BOTTOMS, SEDIMENT OIL

DISTRICT III

P.O. Drawer DD, Anesia, NM 88211-0719

1000 Rio Brazos Rd, Aztec, NM 87410

Form C-117 A Revised 4-1-91

OIL CONSERVATION DIVISION


2040 Pacheco St.

Santa Fe, NM 87505

PERMIT NO. # -23046

TANK CLE	ANING, SEDIMENT OIL REMOVAL, TRANSPORTATION OF MIS	SCELLANEOUS HYDROCARBONS	AND DISPOSAL PERMIT
Operator or Owner	Lynx Petroleum, Inc.	Address P.O. Box 1708	Hobbs, NM 88241
Lease or Facility Nar	Considerate Designation 1 47	Location S9 T19	S R35E
			L Sec Twp Rge.
OPERATION 1	O BE PERFORMED: X Tank Cleaning Sediment Oil Removal Trans	sportation of Miscellaneous Hydrocarbons	:
	Operator or Owner Representative authorizing work Mr. Mar	c Wise	
	Date Work to be Performed September 11, 20	00	
	TANK CLEANING DATA Tank Number T-3	Volume 500 B	bl
	Tank Type Steel Welde SEDIMENT OIL OR MISCELLANEOUS HYDROCARBO		e
	Sediment Oil from: Pit Cellar Cther		
	MISCELLANEOUS OIL Tank Bottoms From: Pipeline Station X Crude Terminal	Refinery Other*	
	Catchings From: Gasoline Plant Gathering Lines Sa	ılt Water Disposal System 🔲 O	ther*
	Pipeline Break Oil or Spill		
	*Other(Explain)		
<u>VOLUME ANI</u>	DESTINATION: Estimated Volume 70 Destination (Name and Location of treating plant or other facility)	Bbls. Field test volume of goo (Not required print Sundance Services	d oilBbls. or to Division approval)
DESTRUCTIO	DN OF SEDIMENT OIL BY: Burning [(Explain)	Pit Disposal Use on Road	s or firewalls Other
	Location of Destruction		
	Justification of Destruction		
CERTIFICATI	: ION: (APPLICATION MAY BE MADE BY EITHER OF THE FOLICE)	DWING)	
	certify that the infomation above is true and complete to the best of my known		
	Owner	Transporter Maclaskey	Oilfield Svcs.
	Ву	Address P.O. Box 580	Hobbs, NM 88241
	Title	Signature A Club	Secus
	Date	Tide Sales	Date 9/11/00
7	- /// / / / / / / / / / / / / / / / / /	SPECIALIST	SEP 1 1 2000
Approved By	Title	Date	DISTRIBUTION BY OCD
. CODY OF THE	/	WAL OF SERRED STATE OF OR	Santa Po

A COPY OF THIS FORM MUST BE ON LOCATION DURING TANK CLEANING, REMOVAL OF SEDIMENT OIL OR MISCELLANEOUS HYDROCARBONS, AND MUST BE PRESENTED WITH TANK BOTTOMS, SEDIMENT OIL OR MISCELLANEOUS HYDROCARBONS AT THE TREATING PLANT TO WHICH IT IS DELIVERED.



Hadrin Surpin to Appropriate Director Office DISTRUCTI P.O.Box 1980, Hobbs, NM \$8241-1980

Scare of New Mexico Minemia and Natural Resources Department



Porm C-117 A " Revised 4-1-91

DISTRICT II P.O. Drawer DD, Ancels, NM \$8211-0719

OIL CONSERVATION DIVISION P.O. Box 2088

PERMIT NO. H-23026

DESTRICT III 1000 Rio Benzus Rd, Aziec, NDA \$7410

Santa Fe, New Mexico 87504-2088

PERATION TO	Cooper SWD BE PERFORMED: K Tank Classing Country or Own: Representative	Sotiasen Qii Remov		[.cossige		
	Tank Cleaning					
	Tank Cleaning				U.I	L · Soc Twp Rgz.
	•	z aechonizina Work	ni 🔲 Transpo	rution of Misoslane	out Hydrocurbons	
1			Jimmy C	ooper	·	
	Date World as he Performed	8-30-31-0	0			
3	ANK CLEANING DATA	Tenk Number		_ Valuin		
		Tank Type	mhoga nhoù i	Volum	Below Load Line,	
	EDIMENT OIL OR MISC			ZALA		
•	_	Pit Celler	Other			
	AISCELLANEOUS OIL ank Bonnons From:	Pipeline Station	Crude Terminal	Refinery [Other*	
c	etchings From: Gesoline FL	· —				هيو
	ipelins Becak Oil or Spill			. •	- ·	•
	•			.:		
	• •					
	OF SEDIMENT OIL BY:		Baming [Pit Disposal 📋	Use on Roads or	firevalls [] Ou
	·					
	cation of Destruction			· · · · · · · · · · · · · · · · · · ·		
	cuion of Descriction					
Je:	tification of Descriction					
Ja: TIFICATION		MADE BY EITHER O	OF THE POLLOWIN	(G)		
Jes TIFICATION I hereby certify	rification of Descriction	MADE BY EITHER O	OF THE POLLOWIN best of my knowled	(G)		oration
Jes TIFICATION I hereby certify	: (APPLICATION MAY BE Not that the information above is and the cooper SWD	MADE BY EITHER O	OF THE POLLOWIN	G) present belief. Treesporter Gar	ndy Corp	oration ,N.M. 88267
Just Cartion I hereby curify Out	(APPLICATION MAY BE MAY	MADE BY EITHER O	OF THE POLLOWING best of any knowledge	G) pr and belief. Transporter Ga: Address Box 8	ndy Corp 27 Tatum	N.M. 88267
TIFICATION I haveby certify Out	(APPLICATION MAY BE MAY	MADE BY EITHER O	OF THE POLLOWIN	G) pr and belief. Transporter Ga: Address Box 8	ndy Corp 27 Tatum Roy	N.M. 88267
TIFICATION I hereby certify Out By, Tule	(APPLICATION MAY BE My that the information shows is and compact of the compact o	MADE BY EITHER O	OF THE POLLOWIN	G) pr and belief. Transporter Ga: Address Box 8 Signamore Ce (ndy Corp 27 Tatum Roy	N.M. 88267
TIFICATION Thereby constr By, Tuth Conservati	(APPLICATION MAY BE MAY	MADE BY EITHER O	OF THE POLLOWIN	G) present belief. Trensporter GA: Address Box 8 Signamure Sec. (Title Field	ndy Corp 27 Tatum Roy S Supervis	N.M. 88267
TIFICATION I hereby certify Out By, Tule	(APPLICATION MAY BE My that the information shows is and compact of the compact o	MADE BY EITHER O	OF THE POLLOWIN	G) pr and belief. Transporter Ga: Address Box 8 Signamore Ce (ndy Corp 27 Tatum Roy S Supervis	N.M. 88267
TIFICATION I hereby certif Out Tul CONSERVAT Ed By OF THIS FORM	COOPER SWD	MADE BY EITHER OF THE COMPLETE TO THE COMPLETE	CLERK	G) pr and belief. TrensporterGa: Address Box 8 Signamic See (Title_Field: SPECIALIS OF SEDDMENT OIL	ndy Corp 27 Tatum Rey / Supervis	N.M. 88267
TIPICATION I hereby certify Out CONSERVATI ed By COF THIS FORM LANGOUS HYDE	(APPLICATION MAY BE My that the information above is and the information above is an analysis of the information above in the information and	MADE BY EITHER OF THE COMPLETE TO THE COMPLETE TO THE COMPLETE TO THE COMPLETE PRESENTED WITH	CLERK:	G) presed belief. Trensponer_GA Address Box 8 Signamo e c Title_Field SPECIALIS OF SEDDMENT OIL SEDDMENT OIL	ndy Corp 27 Tatum Rey / Supervis	N.M. 88267 SEP 12 200

DISTRICTI P.O.Box 1980, Hobbs, NM 88241-1980

Scate of New Mexico Minemia and Natural Resources Department



Porm C-117 A * Revised 4-1-91

DISTRICTII
P.O. Drawer DD, America, NAM \$8211-0719 DISTRICTIO

OIL CONSERVATION DIVISION P.O. Box 2088 Santa Fe, New Mexico 87504-2088

PERMIT NO.H _ 23002

1000 Rio Berms Rd, Apres, NM \$7410 TANK CLEANING, SEDIMENT OIL REMOVAL, TRANSPORTATION OF MISCELLANEOUS HYDROCARBONS AND DISPOSAL PERMIT

passar or Owner_	Н & М	Disposal	A64ræ1_					
case or Feedby Na	Maime	Graham		_Loculos_	S9		R36e	
PERATION 7	TO BE PERFORMED:					U.L.	. · Soc. · Twp. · R	8e-
	Tank Cleaning	Sotiment Oil Removal		of Miscellan	өөш Нус	inocerpoins		
	Operator or Owner Represent	Lative sectionizing workD	on Herrod					
	Date Work to be Performed_	8-21-22-00						
	TANK CLEANING DA	TA Tank Number		Aojm	në			
	SEDIMENT OIL OR M	Tunk Type INCELLANEOUS HYDE	OCARBON DATA	Volum	nc Briov	Lord Line_		
•	Satiment Cil from:	Deir 📋 Celler 📋	Other					
	MISCELLANEOUS OF			ا بد	<u> </u>			
		Pipeline Station Co		_	_	ther ^e	_	
	-	ine Plank 📋 Onlinkring Line	ar ∏ 1949 MerciDi	Marrie Educati) 👊		
	Pipeling Break Oil or Spill							
	*Other (Explain)							
								
OLUME AND	DESTINATION:	Entensed Volume 1,	310 bbl Bbls	Field to			100% B	S&W.
	Destination (Name and Loca	tion of westing place or other to	Sunda	ance S		•	Dirisho openal I	
		1s_R38e	_,					
PSTOLICTO	N OF SEDIMENT OIL							
ZESTRUCTIO	(Expinin)		phag Pil Di	ibotri [) U4E	DE KOLOE OF	firewells] Other
	Location of Dostroction							
	Jastification of Destruction							
ERTIFICATION	ON: (APPLICATION MAY	RE MAINERY ETTHER OF T	THE POLLOWING					
	ereily that the information above			belief.				
	Owner H & M	Desposal	Тимер	orter_Gö	andy.	Corp	oration	
	Ву		Addres	Box E	327 '	<u> </u>	,N.M. 88	3267
	Tule		, Sign att	m Zee	Ray	-136	athe	
	Date		Tide	Field	Sup	ervis	OT Date	
r concert	- TON DEFENDE	`						
proved By	Mig I	Moon The	CLERK SPE	CIALIS	ST_	_ Dete	SEP 01	2000
/	/ ' '	~					DISTRIBUTION	IY QQD
COPY OF THIS PO	RM MUST BE ON LOCATION PUTEOCARBONS, AND MUS	N DURING TANK CLEANIN TY BE PRESENTED WITH T	IG, REMOVAL OF SED ANK BOTTOMS, SEDD	MENT OIL	OR		Pile	
MISCELLANEOU	IS HYDROCARBONS AT TH	E TREATING PLANT TO WI	EICH IT IS DELIVERED	D.			Operator	
							-	

P.O. Drawer DD, Artesia, NM 88211-0719

1000 Rio Brazos Rd, Aztec, NM 87410

DISTRICT II

DISTRICTIII

Form C-117 A Revised 4-1-91

Transporter (2)

OIL CONSERVATION DIVISION

P.O. Box 2088

Santa Fe, New Mexico 87504-2088

PERMIT NO # -1.301

TANK CLEA	ANING, SEDI	MENT OIL REM	OVAL, TRAN	SPORTATION (OF MISCEL	LANEOUS H	HYDROCA	RBONS A	ND DISPOSA	L RERMIT
Operator or Owner					Addr	ess_Bu	ckeye	· W	m. Lovi	0x 1475
Lease or Facility Nam		•	_	r Disp		Locatio	n <u>Sec</u>	27-	T185	- R35 E
OPERATION TO	D BE PERF	ORMED:		,					- Sec Twp I	
		ink Cleaning	Sediment Oil	_		ion of Miscell	Ť	rocarbons		
	Operator or O	wner Representativ	e authorizing w	ork <u>Dale</u>	Sch	ceffle	/			
	Date Work to b	be Performed	<u>8-25-6</u>	00	······································		j'			
	TANK CLI	EANING DATA	Tank Number	South		* Vo	, liume	500		
	SEDIMEN	T OIL OR MIS		<u>Welded</u> USHYDROCA			lume Below	Load Line_	<u> </u>	
	Sediment Oil	from:	Pit 📋 C	Cellar 😿 Otho	er .					
	MISCELL, Tank Bottom	ANEOUS OIL'	Pipeline Statio	on Crude Ter	nninal 🔲	Refinery	⊠).⊹ c	Other*		
	Catchings Fro	om: Gasoline	Plant 🔲 Ga	thefing Lines	Salt Wat	er Disposal Sy	ystem [Ճ, Օւհա	r*	
	Pipeline Brea	k Oil or Spill	3					1		
	*Other (Expla	in) 5 k i	nmed	35	off	top i	of 1	Plw	tank.	
DESTRUCTION	······································			nt or other facility		ndanc	e I	asp	,	ice NM
DESTRUCTION	(Explain)	MENT OIL B		☐ Buming		Pit Disposal	Usc	on Roads of	r lirewalls (Other
	Location of D	estruction								
	Justification o	of Destruction								
CERTIFICATION I hereby c	entify that the i	nfomation above i	true and comp	lete to the best of r	ny knowledg	e and belief.	0	1		
		exon /				Fransporter			./ / 1	
		e Schre							Hobbs	um 8829
	Title <u>Co</u>	Repres	entativ	₹	5	Signature	land	y De		
	Date	-25-00				Tide Supa	erviso			-25-00
OIL CONSERV	ATION DI	VISION	2	CI	ERK S	SPECIA	LIST		AUG 28	2000
Approved By	7 www	Tul	DON _	Title U	<u> </u>	J 11 (Date	DISTRIBUTIO	ON BY OCD
A COPY OF THIS F MISCELLANEOUS OR MISCELLANEO	HYDROCARI	BONS, AND MUS	T BE PRESEN	TED WITH TANK	C BOTTOMS	, SEDIMENT	TOILOR		Santa File	Fe

P.O.Box 1980, Hobbs, NM 88241-1980

DISTRICT II P.O. Drawer DD, Artesia, NM 88211-0719

DISTRICT III 1000 Rio Brazos Rd, Aztec, NM 87410

State of New Mexico gy, Minerals and Natural Resources Departm

Form C-117 A Revised 4-1-91

Transporter (2)

OIL CONSERVATION DIVISION

P.O. Box 2088 Santa Fe, New Mexico 87504-2088

PERMIT NO. 4-22983

Operator or Owner RICE OPERATING	Address 121 W. TAYNOC, HOBBS, D.M. 88240
Operator or Owner RICE OPERATING. Lease or Facility Name JUSTIS SWN WELL N-26	Location <u>SEC 26 + 255 & 378</u>
OPERATION TO BE PERFORMED:	Ü.L Sec Twp Rge.
Tank Cleaning Sediment Oil Removal	Transportation of Miscellaneous Hydrocarbons
Operator or Owner Representative authorizing work	LARMENDAREZ
Date Work to be Performed 8-15-00	
TANK CLEANING DATA Tank Number	Volume_Sood&L
Tank Type FIBER IAS SEDIMENT OIL OR MISCELLANEOUS HYDROG	
Sediment Oil from: Pit Cellar C	ther
MISCELLANEOUS OIL Tank Bottoms From: Pipeline Station Crude	Terminal Refinery Dther*
Catchings From: Gasoline Plant Gathering Lines	Salt Water Disposal System Other*
Pipeline Break Oil or Spill	
*Other (Explain)	
18milrs SOUTH OF HOBBS, W.M. ON S	TATE ROAD #18
DESTRUCTION OF SEDIMENT OIL BY: Burnin	
(Explain)	
Location of Destruction	
Justification of Destruction	
CERTIFICATION: (APPLICATION MAY BE MADE BY EITHER OF TH. I hereby certify that the infomation above is true and complete to the best of	•
Owner	444 . 4
Ву	0 - 4
Title	
Date	
OIL CONSERVATION DIVISION	CLERK SPECIALIST AUG 1 4 2000
Approved By Maig flesson Title	Date
	DISTRUCTION BY OCD
A COPY OF THIS FORM MUST BE ON LOCATION DURING TANK CLEANING MISCELLANEOUS HYDROCARBONS, AND MUST BE PRESENTED WITH TA	NK BOTTOMS, SEDIMENT OIL File
OR MISCELLANEOUS HYDROCARBONS AT THE TREATING PLANT TO WH	ICH IT IS DELIVERED.

+ Submit 5 copies to Appropriate District Office **DISTRICT I**

State of New Mexico energy, Minerals and Natural Resources Department All 2 4 2000

RECEIVED

· Form C-117 A Revised 4-1-91

P.O.Box 1980, Hobbs, NM 88241-1980 DISTRICT II P.O. Drawer DD, Artesia, NM 88211-0719 DISTRICT III

OIL CONSERVATION DIVISION Environmental Bureau 2040 Pacheco St.

Oil Conservation Division

<u>DISTRICT III</u> 1000 Rio Brazos R	d, Aztec, NM 87410	Santa Fe, N	M 87505	All Co.	PERMIT N	7/	22990
TANK CLE	ANING, SEDIMENT OIL REMOVAL, TR	RANSPORTATION OF N	IISCELLANEOU	S HYDROC	ARBONS AND	DISPOSAL	PERMIT
Operator or Owner_	Rice Operating Com	pany	Address12	2 W. T	aylor Ho	bbs, N	M 88240
Lease or Facility Nan	ne Justis SWD N-26	<u>,,</u>	Loc	ationS	26 T25S		
OPERATION TO	O BE PERFORMED: XX Tank Cleaning Sediment	t Oil Removal 📗 Tra	insportation of Mis	cellaneous H		ec Twp R	ge.
	Operator or Owner Representative authorizing	ngwork <u>Daniel</u>	Armendare	Z			
	Date Work to be Performed Aug	ust 15, 2000					
	TANK CLEANING DATA Tank Nu	mber T-1		Volume	500 BBL		
	Tank Tyr SEDIMENT OIL OR MISCELLAN			Volume Belo	w Load Line		
	Sediment Oil from: Pit	Cellar Other					
	MISCELLANEOUS OIL Tank Bottoms From: Pipeline	Station	al Refinery	, 🗆	Other*		
	Catchings From: Gasoline Plant	Gathering Lines XX	Salt Water Disposa	al System	Other*		
	Pipeline Break Oil or Spill						
	*Other (Explain)						
<u>VOLUME ANI</u>	DESTINATION: Estimate Destination (Name and Location of treatin	d Volume <u>260</u> g plant or other facility)	Bbis. Sundar	(1	lume of good oil _ Not required prior to Div		Bbls.
DESTRUCTIO	N OF SEDIMENT OIL BY: (Explain)	Burning	Pit Dispos	al 🗍 U	Jse on Roads or fin	rewalls [Other
	Location of Destruction						
	Justification of Destruction			· · · · · · · · · · · · · · · · · · ·			
	[ON: (APPLICATION MAY BE MADE certify that the infomation above is true and of the certify that the infomation above is true		•	ef.			
	Owner		Transporte	<u>Macla</u>	skey Oil	field	Services
	Ву		Address_	P. 0 -	30x 580 F	lobbs,	NM 8824]
	Title		Signature	Wen	- Brei	iexto	
	Date		Tide	Sales F	Rep	Date	8/15/00
OIL CONSERV	VATION DIVISION	CLE	RK SPEC	IALIST		AUG 1	1 5 2000
Approved By	yane fettro	Title			Date	DISTRIBUTE	
	1 /					DISTRIBIST	ON BI OCD

A COPY OF THIS FORM MUST BE ON LOCATION DURING TANK CLEANING, REMOVAL OF SEDIMENT OIL OR MISCELLANEOUS HYDROCARBONS, AND MUST BE PRESENTED WITH TANK BOTTOMS, SEDIMENT OIL OR MISCELLANEOUS HYDROCARBONS AT THE TREATING PLANT TO WHICH IT IS DELIVERED.

DISTRIBUTION BY OCD			
	Santa Fe		
	File		
	Operator		
	Transporter (2)		

State of New Mexico
ergy, Minerals and Natural Resources Department

Form C-117 A Revised 4-1-91

DISTRICT II
P.O. Drawer DD, Ariesia, NM 88211-0719
DISTRICT III

1000 Rio Brazos Rd, Aztec, NM 87410

OIL CONSERVATION DIVISION P.O. Box 2088 Santa Fe, New Mexico 87504-2088

PERMIT NO. H. 22954

TANK CLEANING, SEDIMENT OIL REMOVAL, TRANSPORTATION OF MISCELLANEOUS HYDROCARBONS AND DISPOSAL PERMIT

Operator or Owner_	RICE OFERATING	Address 1224), TAYLOR HOBBS J.M. 88265
Lease or Facility Nan	ne 545715 5wD Well B-12	Address 122W. TAYLOR, HOBBS, D.M. 88265 Location SECA6 T255 R37E
	O BE PERFORMED:	U.L Sec Twp Rge.
OI LIMITIO, VI	Tank Cleaning Sediment Oil Removal	Transportation of Miscellaneous Hydrocarbons
	Operator or Owner Representative authorizing work	IEL ARMENDAREZ
	Date Work to be Performed 8-9-00	
	TANK CLEANING DATA Tank Number 1/A	Volume 500 BB L
	Tank Type FIBERIAL SEDIMENT OIL OR MISCELLANEOUS HYDR	
	Sediment Oil from: Pit Cellar C	Other
	MISCELLANEOUS OIL Tank Bottoms From: Pipeline Station Cru	nde Terminal Refinery Dther*
	Catchings From: Gasoline Plant Gathering Line	es Salt Water Disposal System Other*
	Pipeline Break Oil or Spill	
	*Other (Explain)	
DESTRUCTIO	Destination (Name and Location of treating plant or other for the state of the stat	A
	Location of Destruction	
	Justification of Destruction	
	ION: (APPLICATION MAY BE MADE BY EITHER OF certify that the information above is true and complete to the be	
	Owner	Transporter MACLASKY'S OILFIELD SEAVICE INC
	Ву	Transporter MACLASKEY'S DILFIELD SEAVICE JUC Address P.O.BOX 580, HOBB 5, D.M., 8824/
	Title	Signature Lyng & . Les
	Date	Title Field Fel. Date 8/9/00
OIL CONSERY	VATION DIVISION	
Approved By	Lenda Williams Title	admin III Date 8-9-00
MISCELLANEOUS	FORM MUST BE ON LOCATION DURING TANK CLEAN S HYDROCARBONS, AND MUST BE PRESENTED WITH DUS HYDROCARBONS AT THE TREATING PLANT TO V	TANK BOTTOMS, SEDIMENT OIL File

T Submit 5 copies to Appropriate District Office **DISTRICT I**

P.O.Box 1980, Hobbs, NM 88241-1980

DISTRICT II P.O. Drawer DD, Anesia, NM 88211-0719

1000 Rio Brazos Rd, Aztec, NM 87410

State of New Mexico nergy, Minerals and Natural Resources Depart

Form C-117 A Revised 4-1-91

OIL CONSERVATION DIVISION

P.O. Box 2088 Santa Fe, New Mexico 87504-2088

Operator | Transporter (2)

Operator or Owner	PICE OPERATING	Address 128 W. TAYLOR HOBB.	5, DM. 88865
Lease or Facility Name	B-DSWD WELL N-18	Location <i>5EC18_T22</i>	5 R37E
OPERATION TO) BE PERFORMED:	U.L	- Sec Twp Rge.
	Tank Cleaning Sediment Oil Remo	oval Transportation of Miscellaneous Hydrocarbons	
	Operator or Owner Representative authorizing work	DANIEL ARMENDAREZ	
	Date Work to be Performed 8-3-00	·	
	TANK CLEANING DATA Tank Number	U/A Volume 500 BB.	۷
	Tank Type FIBE SEDIMENT OIL OR MISCELLANEOUS F		33 <i>BB15</i> .
	Sediment Oil from: Pit Cellar	Other	
	MISCELLANEOUS OIL Tank Bottoms From: Pipeline Station [Crude Terminal Refinery Dother*	
	Catchings From: Gasoline Plant Gatherin	ng Lines 🔲 Salt Water Disposal System 🔲 Other	*
	Pipeline Break Oil or Spill		
	*Other (Explain)		
DESTRUCTION	Destination (Name and Location of treating plant or 18 m;les South OF HoBAS, い.ハ(N OF SEDIMENT OIL BY:	other facility) SUNDANCE PARABO SUD ON STATE ROAD #18 Burning Pit Disposal Use on Roads or	firewalls Other
<u>DIOTRO DI</u>	(Explain)	Durining i rit Disposar See on Roads of	Thewaits Chief
. "	Location of Destruction	<u>, , , , , , , , , , , , , , , , , , , </u>	
•	Justification of Destruction		
	ON: (APPLICATION MAY BE MADE BY EITHI ertify that the information above is true and complete to		
	Owner	Transporter MACLASKEY'S OILE	TIELD SERVICE IN.
	By	Transporter MACLASKEY'S OIL F Address P. D. BOX 580, HOB	BS, D.M. 8824/
	Title	Signature House d. A	ed
* .	Date	Title Field Kep.	Date8/3/00
\mathcal{D}	ATION DIVISION	CLERK SPECIALIST	AUG 0 3 2000
Approved By /	your from	Title Date	DISTRIBUTION BY OCD
MISCELLANEOUS I	DRM MUST BE ON LOCATION DURING TANK O HYDROCARBONS, AND MUST BE PRESENTED US HYDROCARBONS AT THE TREATING PLAN	WITH TANK BOTTOMS, SEDIMENT OIL	Santa Fe

+ Submit 5 copies to /sppropriate District Office DISTRICTI P.O.Box 1980, Hobbs, NM 88241-1980

State of New Mexico nergy, Minerals and Natural Resources Depart

Form C-117 A Revised 4-1-91

DISTRICT II P.O. Drawer DD, Artesia, NM 88211-0719 DISTRICT III 1000 Rio Brazos Rd, Aztec, NM 87410

OIL CONSERVATION DIVISION

2040 Pacheco St.

Santa Fe, NM 87505

Operator Transporter (2)

TANK CLE	ANING, SEDIMENT OIL REMOVAL, TRANSPORTATION OF	MISCELLANEOUS HYDROCARBO	NS AND DISPOSAL PERMIT
Operator or Owner_	Southwest Royalties	Address_ P.O. Box 508	31 Hobbs, NM 88241
Lease or Facility Nan	ne Eilliams Fed #2	Location S34 T	17S R33E
OPERATION T	O BE PERFORMED: XX Tank Cleaning	Transportation of Miscellaneous Hydrocart	U.L Sec Twp Rge.
	Operator or Owner Representative authorizing work Mr.	Al Perry	
	Date Work to be Performed August 1, 2000		
	TANK CLEANING DATA Tank Number T-2	Volume210)
	Tank Type Steel Weld SEDIMENT OIL OR MISCELLANEOUS HYDROCAR		Line
	Sediment Oil from: Pit Cellar Other	•	
	MISCELLANEOUS OIL Tank Bottoms From: Pipeline Station Crude Term	inal Refinery Dther*	
	Catchings From: Gasoline Plant Gathering Lines	Salt Water Disposal System	Other*
	Pipeline Break Oil or Spill		
	*Other(Explain)	<u> </u>	
	Destination (Name and Location of treating plant or other facility)_	•	d prior to Division approval)
<u>DESTRUCTIO</u>	N OF SEDIMENT OIL BY: Burning (Explain)	Pit Disposal Use on R	oads or firewalls Other
	Location of Destruction		
	Justification of Destruction		
	ON: (APPLICATION MAY BE MADE BY EITHER OF THE FO	knowledge and belief.	
	Owner		y Oilfield Svcs.
	Ву	Address P.O. BOX	580 Hobbs, NM 88241
	Tide	Signature Coul	Offlutto
	Date	Title Sales Rep	Date8/1/00
OIL CONSERV	VATION DIVISION THE CLI	ERK SPECIALIST	AUG 0 1 2000
Apployed By	, was , savet inte		DISTRIBUTION BY OCD
MISCELLANEOUS	/ FORM MUST BE ON LOCATION DURING TANK CLEANING, RI HYDROCARBONS, AND MUST BE PRESENTED WITH TANK HUS HYDROCARBONS AT THE TREATING BLANT TO WHICH	BOTTOMS, SEDIMENT OIL	Santa Po File

DISTRICT I

P.O.Box 1980, Hobbs, NM 88241-1980

DISTRICT II

P.O. Drawer DD, Artesia, NM 88211-0719

DISTRICT III
1000 Rio Brazos Rd, Aztec, NM 87410

State of New Mexico ergy, Minerals and Natural Resources Deparement

Form C-117 A Revised 4-1-91

: Transporter (2)

OIL CONSERVATION DIVISION

P.O. Box 2088 Santa Fe, New Mexico 87504-2088

PERMIT NO. # 1913 3

I ANK CLE	ANING, SEDIMENT OIL REMOVAL, TRANSPORTATION	_ \	8824
•	me 3.0 SW2 WSII # 17-18	5	Holphs NM 7-225 Z-37 E Sec Twp Rge.
Lease or Facility Nan	me B B 2008 Will + Mill	Location U.L	Sec Twp Rge.
OPERATION T	TO BE PERFORMED:	/ .	, ,
	Tank Cleaning . Sediment Oil Removal	Transportation of Miscellaneous Hydrocarbons	
	Operator or Owner Representative authorizing work	ViRgil HAM	
	Date Work to be Performed 7-8-9	<u>C</u>	
	TANK CLEANING DATA Tank Number	Volume	
	Tank Type		
	Sediment Oil from: Pit Cellar Otl	her	
	MISCELLANEOUS OIL Tank Bottoms From: Pipeline Station Crude To	erminal Refinery Dther*	
	Catchings From: Gasoline Plant Gathering Lines	Salt Water Disposal System Other	•
	Pipeline Break Oil or Spill		
	*Other (Explain)		
DESTRUCTION	Destination (Name and Location of treating plant or other facility) South of Hold ON OF SEDIMENT OIL BY: Burning	obs. LIM OXI STATE +	302#18
	(Explain)		
	Location of Destruction		
	Justification of Destruction		
	YON: (APPLICATION MAY BE MADE BY EITHER OF THE certify that the infomation above is true and complete to the best of		_,
	Owner_	Transporter To TE IN	nekny lo. Inc
	Ву	Address 3 30x 100	8 Habbshim 88
	Title		21
	Date	Title Dapa Take	Date
OIL CONSER	EVATION DIVISION	·	
	Connie Prichard Title &	CD Tech Date_	JUL 0 8 1996
MISCELLANEOU:	FORM MUST BE ON LOCATION DURING TANK CLEANING IS HYDROCARBONS, AND MUST BE PRESENTED WITH TAN EOUS HYDROCARBONS AT THE TREATING PLANT TO WHI	NK BOTTOMS, SEDIMENT OIL	DISTRIBUTION BY OCD I Santa Fe I File Operator

+ Submit 5 copies to Appropriate District Office
DISTRICT I
P.O.Box 1980, Hobbs, NM 88241-1980
DISTRICT II

DISTRICT III

P.O. Drawer DD, Artesia, NM 88211-0719

1000 Rio Brazos Rd, Aztec, NM 87410

State of New Mexico
Energy, Minerals and Natural Resources Department

Form C-117 A Revised 4-1-91

OIL CONSERVATION DIVISION

P.O. Box 2088 Santa Fe, New Mexico 87504-2088

PERMIT NO. <u>H-19121</u>

TANK CLEANING, SEDIMENT OIL REMOVAL, TRANSPORTATION OF MISCELLANEOUS HYDROCARBONS AND DISPOSAL PERMIT

Operator or Owner	RICE ENGINEERING		Address 12	2 W. TA	AYLOR HOBBS,	N.M. 88240
Lease or Facility Nam	e HORRS E-15		L	ocation	15 T198	
OPERATION TO	D BE PERFORMED: Tank Cleaning Sediment Oil Removal Operator or Owner Representative authorizing work	Trans	-	⁄lisœllane	O.L	Sec Twp Rge.
	·	07/03/96	-			
	TANK CLEANING DATA Tank Number			Volum	ne	
	Tank Type	,	N DATA	Volun	ne Below Load Line_	
	MISCELLANEOUS OIL Tank Bottoms From: Pipeline Station Cruck	le Terminal	☐ Refin	ery	Other*	
	Catchings From: Gasoline Plant Gathering Lines	s 🗘 s	alt Water Disp	osal Syste	em 🗌 Other	*
	Pipeline Break Oil or Spill					
	*Other (Explain)					
						
VOLUME AND	DESTINATION: Estimated Volume Destination (Name and Location of treating plant or other fa		Bbls. SUNDANC	Field	test volume of good of Nice popular to VICES INC.	ilBbls. Division approval)
	Domination (Name and Domination of Bearing plant of Other 12		EAST OF E	UNICE	ON HWY 18	
DESTRUCTION	N OF SEDIMENT OIL BY: Burn (Explain)		Pit Disp	osal [Use on Roads or	firewalls Other
	Location of Destruction					
	Justification of Destruction					
	ON: (APPLICATION MAY BE MADE BY EITHER OF T ertify that the infomation above is true and complete to the best		•	alief.		
	Owner		Transpo	rter	SUNDANCE SE	RVICES INC.
	Ву		Address		O BOX 1737 E	UNICE NM 88231
	Title		Signatur	e W	mra_	
	Date	····	Title		OFFICE MGR.	DaQ7/02/96
OIL CONSERV Approved By Bb	ATION DIVISION Minie Prichard Tile	<u>Q</u> C.	0 Zo	ch	Date	JUL 0 8 1996
MISCELLANEOUS !	ORM MUST BE ON LOCATION DURING TANK CLEANI HYDROCARBONS, AND MUST BE PRESENTED WITH T US HYDROCARBONS AT THE TREATING PLANT TO W	TANK BOT	TOMS, SEDI	MENT OF	DIL OR L	DISTRIBUTION BY OCD Santa Fe File Operator Transporter (2)

DISTRICT I P.O.Box 1980, Hobbs, NM 88241-1980

DISTRICT II

P.O. Drawer DD, Artesia, NM 88211-0719

DISTRICT III 1000 Rio Brazos Rd, Aztec, NM 87410

State of New Mexico pergy, Minerals and Natural Resources Depart

Form C-117 A Revised 4-1-91

Transporter (2)

OIL CONSERVATION DIVISION

P.O. Box 2088

Santa Fe, New Mexico 87504-2088

PERMIT	NO.	19	12	3

TANK CLEA	NING, SEDIMENT OIL REMOVAL, TRANSPORTATION OF MIS	CELLANEOUS HYDROCARBON	NS AND DISPOSAL PERMIT
Operator or Owner	A.A. OILFIELD SERVICE, INC.	Address BOX 5208-HOB	BS, NM 88241
Lease or Facility Name	STATE "AB" SWD #1	Location	3 19S 37E
	BE PERFORMED: [X] Tank Cleaning . Sediment Oil Removal . Transport Transport Operator or Owner Representative authorizing work B BALDWIN	portation of Miscellaneous Hydrocarbo	U.L Sec Twp. Rge.
	Date Work to be Performed JULY 5, 1996 TANK CLEANING DATA Tank Number one-250 bb welded; flat Tank Type bolted; cone	L tank Volume bottom bottom Volume Below Load 1	Line
	SEDIMENT OIL OR MISCELLANEOUS HYDROCARBON	NDATA	
	Sediment Oil from: Pit Cellar XX Other		
	MISCELLANEOUS OIL Tank Bottoms From: Pipeline Station Crude Terminal	Refinery XX Other*	
	Catchings From: Gasoline Plant Gathering Lines Sal	t Water Disposal System	Other*
	Pipeline Break Oil or Spill		
	*Other (Explain) ROUTINE TA	ANK CLEANING	
VOLUME AND	DESTINATION: Estimated Volume 250 Destination (Name and Location of treating plant or other facility) SI	Bbls. Field test volume of g (Not required) JNDANCE SWD	good oilBbls. prior to Division approval)
DESTRUCTION	N OF SEDIMENT OIL BY: Burning (Explain)	Pit Disposal Use on Ro	ads or firewalls Other
	Location of Destruction		
	Justification of Destruction		
	ON: (APPLICATION MAY BE MADE BY EITHER OF THE FOLLOwerlify that the information above is true and complete to the best of my known		
	Owner A.A. OILFIELD SERVICE, INC.	Transporter A.A. OIL	FIELD SERV., INC.
	ByB BALDWIN	Address BOX 5208-H	OBB\$, NM \88241
	Title VICE-PRESIDENT	Signature	y Oal
	Date JULY 5, 1996	Title_VICE-PRESID	ENT Date 7-5-96
OIL CONSERV	ATION DIVISION		LUIL 0 5 1896
Approved By	Title	D	DISTRIBUTION BY OCD
MISCELLANEOUS I	ORM MUST BE ON LOCATION DURING TANK CLEANING, REMOV HYDROCARBONS, AND MUST BE PRESENTED WITH TANK BOTT US HYDROCARBONS AT THE TREATING PLANT TO WHICH IT IS	OMS, SEDIMENT OIL	Santa Fe File Operator

*P.O. Drawer DD, Antesia, NM 88211-0719

OIL CONSERVATION DIVISION

DISTRICT III 1000 Rio Brazos Rd, Aziec, NM 87410



P.O. Box 2088
Santa Fe, New Mexico 87504-2088



PERMIT NO. A-12036

TANK CLEANING, SEDIMENT OIL REMOVAL, TRANSPORTATION OF MISCELLANEOUS HYDROCARBONS AND DISPOSAL PERIMIT

IMIN OLLM	ind, ordinality of the individual times of the ordinality of the o
Operator or Owner	EXXON-MOB? Address HON #1, Box 236, Siminole TX 79360
Lease or Facility Name	AVAION DELAWARE CENTRAL BATTERY LOCATION SEC 31-T255-R 28E
OPERATION TO	U.L., · Sec. · Twp. · Rge. BE PERFORMED: Tank Cleaning Sediment Oil Removal Transportation of Miscellaneous Hydrocarbons
	Operator or Owner Representative authorizing work TOHN COSTFILA
	Date Work to be Performed 7-11-00
	TANK CLEANING DATA Tank Number N/A Volume 1000 BBL
S S S S S S S S S S S S S S S S S S S	Tank Type METAL - WEIDED Volume Below Load Line SEDIMENT OIL OR MISCELLANEOUS HYDROCARBON DATA Sediment Oil from: Pit Cellar Other MISCELLANEOUS OIL Tank Bottoms From: Pipeline Station Crude Terminal Refinery Other Catchings From: Gasoline Plant Gathering Lines Salt Water Disposal System Other Refinery Other (Explain)
(F	OF SEDIMENT OIL BY: Burning Pit Disposal Use on Roads or firewalls Other explain)
CERTIFICATION I hereby certi	(APPLICATION MAY BE MADE BY EITHER OF THE FOLLOWING) That the information above is true and complete to the best of my knowledge and belief. Transporter Key ENERGY
. B1	Address POBOX /27 Kim. 88220
	Signature (Least Teel
	Tille DISPATCHER Date 7-11-00
AISCELLANEOUS IIY	M MUST BE ON LOCATION DURING TANK CLEANING, REMOVAL OF SEDIMENT OIL OR DROCARBONS, AND MUST BE PRESENTED WITH TANK BOTTOMS, SEDIMENT OIL IIYDROCARBONS AT THE TREATING PLANT TO WHICH IT IS DELIVERED.
•	1 17

+ Submit 5 copies to Appropriate District Office

<u>DISTRICT I</u>

P.O.Box 1980, Hobbs, NM 88241-1980

DISTRICT II

State of New Mexico
Energy, Minerals and Natural Resources Department

Form C-117 A Revised 4-1-91

OIL CONSERVATION DIVISION

2040 Pacheco St. Santa Fe, NM 87505

PERMIT NO. <u>H-2284</u>9

File

Operator
Transporter (2)

DISTRICT III
1000 Rio Brazos Rd, Aztec, NM 87410

P.O. Drawer DD, Artesia, NM 88211-0719

	Rice Operating	Address_	122	W.	Taylor	Hobbs,	NM	88240
Lease or Facility Na	рмр и 22		_ Locatio	n		9S R37E		
OPER ATTON T	TO BE PERFORMED:				τ	J.L Sec Twi	p Rge	
Ó! EKATION I		Transportation	of Miscell	aneous	Hydrocarbon	s		
	Operator or Owner Representative authorizing work Mr.St	an Barr						
	Date Work to be Performed June 6, 7, 200	0						
	TANK CLEANING DATA Tank Number N/A (t	wo)	Vo	lume_	900	BBLS		
	Tank Type Redwood SEDIMENT OIL OR MISCELLANEOUS HYDROCAI	RBON DATA		lume F	Below Load Lir	ne		
	Sediment Oil from: Pit Cellar Other	r						
	MISCELLANEOUS OIL Tank Bottoms From: Pipeline Station Crude Terr	minal 🗌 R	efinery		Other*			
	Catchings From: Gasoline Plant Gathering Lines	Salt Water D	risposal Sy	ystem		ther*		
	Pipeline Break Oil or Spill							
	*Other (Explain)							
					·			
VOLUME ANI	D DESTINATION: Estimated Volume390	Bbls.	Fie	ld test	volume of go	od oil		_Bbls.
	Destination (Name and Location of treating plant or other facility).					ior to Division appro	ovai)	
	pestitization (tvaine and Execution of deading plant of other facility)	Dan	aarree	<u>. 0</u>	LVICED			· · · · · · · · · · · · · · · · · · ·
					· · · · · · · · · · · · · · · · · · ·	***		
necenticeto	NI OF CEDIMENT ON DV.	~					_	
DESTRUCTIO	DN OF SEDIMENT OIL BY: Burning (Explain)	Pit I	Disposal		Use on Road	is or firewalls		Other
DESTRUCTIO		Pit I	Disposal		Use on Road	is or firewalls		Other
DESTRUCTIO	(Explain)	Pit I	Disposal		Use on Road	is or firewalls		Other
	(Explain) Location of Destruction Justification of Destruction		Disposal		Use on Road	ds or firewalls		Other
CERTIFICAT	(Explain) Location of Destruction	OLLOWING)			Use on Road	ds or firewalls		Other
CERTIFICAT	(Explain) Location of Destruction Justification of Destruction ION: (APPLICATION MAY BE MADE BY EITHER OF THE FO	OLLOWING) ny knowledge an	d belief.	Mac		or firewalls	lds	
CERTIFICAT	(Explain) Location of Destruction Justification of Destruction ION: (APPLICATION MAY BE MADE BY EITHER OF THE Formation above is true and complete to the best of manual complete to th	OLLOWING) ny knowledge an	d belief.	-	claskey	***************************************		Svcs.
CERTIFICAT	(Explain) Location of Destruction Justification of Destruction ION: (APPLICATION MAY BE MADE BY EITHER OF THE Formation above is true and complete to the best of management of the dest of management of the destruction of	OLLOWING) ny knowledge an Tran	d belief. sporter ress	-	claskey	Oilfie		Svcs.
<u>CERTIFICAT</u>	(Explain) Location of Destruction Justification of Destruction ION: (APPLICATION MAY BE MADE BY EITHER OF THE Formation above is true and complete to the best of material of the Destruction of the Destruction of the Destruction above is true and complete to the Destruction of Destruction	OLLOWING) ny knowledge an Tran Add Sign	d belief. sporter ress	P.0	claskey D. Box	Oilfie 580 Hob	bsŋ	Svcs.
CERTIFICAT I hereby	(Explain) Location of Destruction Justification of Destruction ION: (APPLICATION MAY BE MADE BY EITHER OF THE Formation above is true and complete to the best of mover. By Title Date	OLLOWING) ny knowledge an Tran Add Sign	d belief. sporter ress ature	P.0	claskey D. Box	Oilfie 580 Hob	bs-7	Svcs. NM882
CERTIFICAT I hereby OIL CONSER	(Explain) Location of Destruction Justification of Destruction ION: (APPLICATION MAY BE MADE BY EITHER OF THE Formation above is true and complete to the best of mover Owner By Title Date VATION DIVISION	OLLOWING) Tran Add Sign Title	d belief. sporter ress amre :Sal	P.O	claskey). Box rung ke	Oilfie 580 Hob Date	bs-7	Svcs. NM882
CERTIFICAT I hereby	(Explain) Location of Destruction Justification of Destruction ION: (APPLICATION MAY BE MADE BY EITHER OF THE Forestify that the information above is true and complete to the best of movener By Title Date VATION DIVISION	OLLOWING) ny knowledge an Tran Add Sign	d belief. sporter ress amre :Sal	P.O	claskey). Box rung ke	Oilfie 580 Hob Date	bs-7	Svcs. NM8824 (6/00

MISCELLANEOUS HYDROCARBONS, AND MUST BE PRESENTED WITH TANK BOTTOMS, SEDIMENT OIL

OR MISCELLANEOUS HYDROCARBONS AT THE TREATING PLANT TO WHICH IT IS DELIVERED.

- Submit 5 copies to Appropriate District Office DISTRICT I
P.O.Box 1980, Hobbs, NM 88241-1980

Energy, Minerals and Natural Resources Department

OR MISCELLANEOUS HYDROCARBONS AT THE TREATING PLANT TO WHICH IT IS DELIVERED.

Form C-117 A Revised 4-1-91

DISTRICT II
P.O. Drawer DD, Artesia, NM 88211-0719

2040 Pacheco St.

DISTRICT III
1000 Rio Brazos Rd, Aztec, NM 87410

Santa Fe, NM 87505

State of New Mexico

OIL CONSERVATION DIVISION

PERMIT NO. 14-22807

Operator
Transporter (2)

TANK CLE	ANING, SEDI	MENT OIL REMOVAL, TRANS	SPORTATION OF MISC	CELLANEO	US HYDROCARE	BONS AND DISI	POSAL PERMIT
Operator or Owner_	fice	Operatina		Address	122 W To	eislos	
Lease or Facility Na	me	25		Lo		17	ec 29-T185- TwpRge.
OPERATION T		ORMED: nk Cleaning	Removal Transp		scellaneous Hydroca		rwp Rgc.
	Operator or O	wnerRepresentative authorizing wo	ork Scott	Curtu	7		
	Date Work tob	e Performed 5/9/	00				
	TANK CLE	ANING DATA Tank Number			Volume		
	SEDIMENT	Tank Type FOIL OR MISCELLANEOU	JS HYDROCARBON	DATA	Volume Below Los	nd Line	
	Sediment Oil	from: Pit C	ellar Other				
	MISCELLA Tank Bottoms	NEOUS OIL From: Pipeline Station	n Cnide Terminal	Refiner	y 🗌 Other	r*	
	Catchings From	m: Gasoline Plant Gall	hering Lines Salt	Water Dispos	al System	Other*	
,	Pipeline Break	: Oil or Spill					
	*Other(Explai	n)		~~~~~	·		
VOLUME ANI DESTRUCTIO	Destination (*) N OF SEDII	IION: Estimated Volu- Name and Location of treating plan MENT OIL BY:	it or other facility)	Bbls. Pit Dispos	e den	of good oil	φτον a l)
	(Explain)						
	Location of De						
	certify that the in	CATION MAY BE MADE BY FI			1 -21,	Jacks L	ence
· 1	Owner 196	of the factor	makir nasi	•	PD. Bin	<u> 1</u> 1 2/2	
,	By And	ana co		Address	<i>f</i> .		
	Title (101	G/pp		Signature Title		D ₁	ate
	Date	700		11116			3 0 2000
OIL CONSER	VATION DI	VISION	CLERK S	ODEC!	TOLL	วักเล	O A PAGE
Approved By	Tary	fettor	Tide CLERK S	2LEAN	ALIO1	Date	RIBUTION BY CCL
A COPY OF THIS Y	ORM MUST B	E ON LOCATION DURING TAN	NK CLEANING, REMOVATED WITH TANK BOTTO	AL OF SEDI	MENT OIL OR ENT OIL		Santa Pe

- Submit 5 copies to Appropriate District Office DISTRICT I P.O.Box 1980, Hobbs, NM 88241-1980 DISTRICT II

P.O. Drawer DD, Anesia, NM 88211-0719

1000 Rio Brazos Rd, Aztec, NM 87410

DISTRICT III

State of New Mexico Energy, Minerals and Natural Resources Department

Form C-117 A Revised 4-1-91

OIL CONSERVATION DIVISION

2040 Pacheco St.

Santa Fe,

NM 87505

PERMIT NO. H-22850

Operator Transporter (2)

TANK CLEA	ANING, SEDIMENT OIL REMOVAL, TRANSPORTATION OF MISCE	ELLANEOUS HYDROCARBONS AND	DISPOSAL PERMIT
Operator or Owner_	Rice Operating Ad	dress 122 W. Taylor	-
	ne K-33	· · · · · · · · · · · · · · · · · · ·	
	O BE PERFORMED:	U.L S tation of Miscellaneous Hydrocarbons	ec Twp Rge.
	Operator or Owner Representative authorizing work 5740 BA	411	·.
	Date Work to be Performed 6/6/00 - 6/7/00		
	TANK CLEANING DATA Tank Number	Volume	
	Tank Type SEDIMENT OIL OR MISCELLANEOUS HYDROCARBON D	Volume Below Load LineATA	
÷9 .	Sediment Oil from: Pit Cellar Other		
	MISCELLANEOUS OIL Tank Bottoms From: Pipeline Station Crude Terminal	Refinery Other*	
	Catchings From: Gasoline Plant Gathering Lines Salt W	ater Disposal System Other*	
	Pipeline Break Oil or Spill		Education of States
	*Other (Explain)		
· · · · · · · · · · · · · · · · · · ·	Destination (Name and Location of treating plant or other facility) 50	ndance services	Trc. Eunico Nim.
DESTRUCTION	NOF SEDIMENT OIL BY: Burning (Explain)	Pit Disposal Use on Roads or fir	ewalls Other
:	Location of Destruction		
	Justification of Destruction		
	ON: (APPLICATION MAY BE MADE BY EITHER OF THE FOLLOWING entity that the information above is true and complete to the best of my knowledge.)	ige and belief.	
	Owner BICE OPEYATING	Transporter DivT Works	Services INC,
	By STAN BARY	Address BOX 434	Lobbs 11 M 88240
	Tide Project MANAGEY	Signature AMMIL LIST	
	Date 6/6/00	Title Mesident	Date_ <i>6/6/0.0</i>
OIL CONSERV	ATION DIVISION		11191-10-3-3000
Approved By $\mathcal M$	Parie Stanson Tide CLERK	SPECIALIST Date	2011 0 0 7001
	1		DISTRIBUTION BY CL
A COMMENT A A STRANGE	DEM MUST BE ON LOCATION DURING TANK CLEANING, REMOVA HYDROCARBONS, AND MUST BE PRESENTED WITH TANK BOTTO DUS HYDROCARBONS, AT THE TREATING PLANT TO WHICH IT IS D	110,000111011	Pile Operator

P.O.Box 1980, Hobbs, NM 88241-1980

DISTRICT II

P.O. Drawer DD, Artesia, NM 88211-0719

DISTRICT III
1000 Rio Brazos Rd, Aztec, NM 87410

State of New Mexico Energy, Minerals and Natural Resources Department

Form C-117 A Revised 4-1-91

Transporter (2)

OIL CONSERVATION DIVISION

2040 Pacheco St.

Santa Fe, NM 87505 PERMIT NO H-29 579

		, -12.2		PERIVIT	NU. 11 20012	~
TANK CLI	EANING, SEDIMENT OIL REMOVAL, TRANSPORTATION	N OF MISCELLANE	OUS HY	DROCARBONS AN	ND DISPOSAL PERMIT	
Operator or Owner	Rice Operating	Address /	22	W Tox	lax	
case or Facility Na	111 111 4 20			Sec. 20-1	205-R372	<u></u>
PERATION '	TO BE PERFORMED: Tank Cleaning Sediment Oil Removal	Transportation of M	Misœllane		- Sec 1 wp k ge.	
	Operator or Owner Representative authorizing work	n Box	<u>/</u>			
	Date Work to be Performed 2-1/-2000					
	TANK CLEANING DATA Tank Number	· · · · · · · · · · · · · · · · · · ·	Volum	e		
	Tank TypeSEDIMENT OIL OR MISCELLANEOUS HYDROG	CARBON DATA	Volum	e Below Load Line	·	
	Sediment Oil from: Pit Cellar O	ther				
	MISCELLANEOUS OIL Tank Bottoms From: Pipeline Station Crude	Terminal 🗌 Refin	nery [Other*		
	Catchings From: Gasoline Plant Gathering Lines	Salt Water Disp	osal Syster	m 🗌 Other	*	
	Pipeline Break Oil or Spill			*		
	*Other(Explain)					
ESTRUCTIO	DN OF SEDIMENT OIL BY: Burning	g [] Pit Disp	osal	Use on Roads or	firewalls	
	(Explain)			, , , , , , , , , , , , , , , , , , ,		
	Location of Destruction					
	Justification of Destruction			J		—
	ION: (APPLICATION MAY BE MADE BY EITHER OF THI certify that the infomation above is true and complete to the best of		elief.			ب سم
	owner Rice Operating	Transpo	nter D	1 / Wi	rks Services	/
	By Stan Boxx	Address	PO.	BOX 430	J. Hobbs NM 8	182
	Tide LOREMON	Signatur	re <i>[[0,1,e</i>	n Cues		
	Date 2-11-2000	Title	Zy K	Driver	Date 2-11-20	\mathfrak{M}
IL CONSER	VATION DIVISION				JUN 3 0 2000	
oved By M	True Letterson Title	LERK SPE	CIAI I	ST Date	JUN 6 C acc	
y, 5, 2)					DISTRIBUTION BY OCD	
F THIS	FORM MUST BE ON LOCATION DURING TANK CLEANING SHYDROCARBONS, AND MUST BE PRESENTED WITH TAI	G, REMOVAL OF SED NK BOTTOMS, SEDI	DIMENT OF	OIL OR L	Santa Po	
ANE ANE	OUS HYDROCARBONS AT THE TREATING PLANT TO WH	ICH IT IS DELIVERE	D.	_	Operator	

-- Submit 5 copies to Appropriate District Office

<u>DISTRICT I</u>

P.O.Box 1980, Hobbs, NM 88241-1980

P.O. Drawer DD, Anesia, NM 88211-0719

1000 Rio Brazos Rd, Aztec, NM 87410

DISTRICT II

DISTRICT III

State of New Mexico Energy, Minerals and Natural Resources Department

Form C-117 A Revised 4-1-91

Transporter (2)

OIL CONSERVATION DIVISION

2040 Pacheco St.

Santa Fe, NM 87505

PERMIT NO. <u>H-22</u>685

	EANING, SEDIMENT OIL REMOVAL, TRANSPORTATION OF MISCELLANEOUS HYDROCARBONS AND DISPOSAL PERMIT
Operator or Ov	Rice Spero Ting Address 122 W. Joy Jox
Lease or Facili	
OPERATIC	TO BE PERFORMED: U.L Sec Twp Rge.
	☐ Tank Cleaning ☐ Sediment Oil Removal ☐ Transportation of Miscellaneous Hydrocarbons
	Operator or Owner Representative authorizing work 5/an Boxx
	Date Work to be Performed $3-28-06$
	TANK CLEANING DATA Tank Number Volume
	Tank Type Volume Below Load Line SEDIMENT OIL OR MISCELLANEOUS HYDROCARBON DATA
	Sediment Oil from: Pit Cellar Other
	MISCELLANEOUS OIL
	Tank Bottoms From: Pipeline Station Crude Terminal Refinery Other*
	Catchings From: Gasoline Plant Gathering Lines Salt Water Disposal System Other*
	Pipeline Break Oil or Spill
	*Other (Explain)
VOLUME	DESTINATION: Estimated Volume #50 Bbls. Field test volume of good oilBbls. [Not required prior to Division approval] Destination (Name and Location of treating plant or other facility) SUNDONCE SEVVICE: Inc. EUNICE MM
,	Destination (Name and Location of treating plant or other facility) SUNICONCE SEVIL CEC. IN C. LUNICE MM ON OF SEDIMENT OIL BY: Burning Pit Disposal Use on Roads or firewalls Other
,	Destination (Name and Location of treating plant or other facility) Sundance Services: Inc. Envice NM
,	Destination (Name and Location of treating plant or other facility) Sundant & Sevil Cec. In C. Eury (& NM) DN OF SEDIMENT OIL BY: Burning Pit Disposal Use on Roads or firewalls Other (Explain)
,	Destination (Name and Location of treating plant or other facility) SUNICON (S. SEV.V.) C. C. L.
DESTRUC	Destination (Name and Location of treating plant or other facility) Sundance Services. In C. Envice MM ON OF SEDIMENT OIL BY: Buming Pit Disposal Use on Roads or firewalls Other (Explain) Location of Destruction Justification of Destruction TON: (APPLICATION MAY BE MADE BY EITHER OF THE FOLLOWING)
DESTRUC	Destination (Name and Location of treating plant or other facility) Sundance Sevil Cec; In (Eury) PM DN OF SEDIMENT OIL BY: Burning Pit Disposal Use on Roads or firewalls Other (Explain) Location of Destruction Justification of Destruction ION: (APPLICATION MAY BE MADE BY EITHER OF THE FOLLOWING) certify that the infomation above is true and complete to the best of my knowledge and belief.
DESTRUC	Destination (Name and Location of treating plant or other facility) Sunce Sevis Cec. In C. Eury C. No. DN OF SEDIMENT OIL BY: Burning Pit Disposal Use on Roads or firewalls Other (Explain) Location of Destruction Justification of Destruction ION: (APPLICATION MAY BE MADE BY EITHER OF THE FOLLOWING) certify that the information above is true and complete to the best of my knowledge and belief. Owner Rice Operation Transporter Division approval) Other (Not required prior to Division approval) Other (Not required prior to Division approval) Other (Explain) Transporter Division approval) Other (Explain) Transporter Division approval) Other (Explain) Transporter Division approval)
DESTRUC	Destination (Name and Location of treating plant or other facility) Sundon (Service Firm to Division approval) DN OF SEDIMENT OIL BY: Burning Pit Disposal Use on Roads or firewalls Other (Explain) Location of Destruction Justification of Destruction ION: (APPLICATION MAY BE MADE BY EITHER OF THE FOLLOWING) certify that the infomation above is true and complete to the best of my knowledge and belief. Owner Rice Operation Transporter Dirt Works Services Address P. D. BOX 130, Hobbs, NM 88
DESTRUC	Destination (Name and Location of treating plant or other facility) Sundon (& Service Inc. Lungue Improved) DN OF SEDIMENT OIL BY: Buming Pit Disposal Use on Roads or firewalls Other (Explain) Location of Destruction Justification of Destruction ION: (APPLICATION MAY BE MADE BY EITHER OF THE FOLLOWING) certify that the infomation above is true and complete to the best of my knowledge and belief. Owner Rice Operation Transporter Dirt Works Services By Stan Barr Address D BOX 130 Hohbs MM 88 Signature Amen Lugar Title Forman
DESTRUC	Destination (Name and Location of treating plant or other facility) Sundon (Service Firm to Division approval) DN OF SEDIMENT OIL BY: Burning Pit Disposal Use on Roads or firewalls Other (Explain) Location of Destruction Justification of Destruction ION: (APPLICATION MAY BE MADE BY EITHER OF THE FOLLOWING) certify that the infomation above is true and complete to the best of my knowledge and belief. Owner Rice Operation Transporter Dirt Works Services Address P. D. BOX 130, Hobbs, NM 88
DESTRUC CERTIFIC I her	Destination (Name and Location of treating plant or other facility) Sundance Services. In c. Lunice MM DN OF SEDIMENT OIL BY: Buming
DESTRUC CERTIFIC I he	Destination (Name and Location of treating plant or other facility) Sundance Service: Inc. Lunice New Months (Not required prior to Division approval) DN OF SEDIMENT OIL BY: (Explain) Location of Destruction Justification of Destruction Justification of Destruction ION: (APPLICATION MAY BE MADE BY EITHER OF THE FOLLOWING) certify that the infomation above is true and complete to the best of my knowledge and belief. Owner Rice Operating Transporter Dirt Works Services By San Barr Addressed Box
DESTRUC CERTIFIC I her	Destination (Name and Location of treating plant or other facility) Sundance Services, Inc. Lungue MM DN OF SEDIMENT OIL BY: (Explain) Location of Destruction Justification of Destruction Justification of Destruction JUSE (APPLICATION MAY BE MADE BY EITHER OF THE FOLLOWING) certify that the infomation above is true and complete to the best of my knowledge and belief. Owner Rice Operation Transporter Dirt Works Services By Jan Barr Address of Box So Hobbs NM SS Title Forman Lug Date 3-28-05 VATION DIVISION Title CLERK SPECIALIST JUN 3 0 2000 Mail Plettons in the service of the section of treating plant or other facility) Supplied to the section of the secti

DISTRICT III

P.O. Drawer DD, Artesia, NM 88211-0719

1000 Rio Brazos Rd, Aztec, NM 87410

State of New Mexico Energy, Minerals and Natural Resources Department

Form C-117 A Revised 4-1-91

OIL CONSERVATION DIVISION

2040 Pacheco St.

Santa Fe, NM 87505

PERMIT NO. H22SS8

Operator
Transporter (2)

TANK CLEA	ANING, SEDIMENT OIL REMOVAL, TRANSPORTATION OF MISCELLANEOUS HYDROCARBONS AND DISPOSAL PERMIT
Operator or Owner	Rice Operating Address 122 W Taylor
Lease or Facility Nam	10/20 TO 00 1
OPERATION TO	U.L Sec Twp Rge.
OI EIGHTON TO	Tank Cleaning Sediment Oil Removal Transportation of Miscellaneous Hydrocarbons
	Operator or Owner Representative authorizing work 5 to 11 Boyv
	Date Work to be Performed 2-9-2000
	TANK CLEANING DATA Tank Number Volume Volume
	Tank Type
	Sediment Oil from: Pit Cellar Other
	MISCELLANEOUS OIL Tank Bottoms From: Pipeline Station Crude Terminal Refinery Other*
1	Catchings From: Gasoline Plant Gathering Lines Salt Water Disposal System Other*
Ĺ,	Pipeline Break Oil or Spill
	*Other(Explain)
VOLUME AND	DESTINATION: Estimated Volume 200 Bbls. Field test volume of good oilBbls.
	Destination (Name and Location of treating plant or other facility) Sundance Services, Inc., Eunice W
	The state of the s
DESTRUCTION	NOF SEDIMENT OIL BY: Burning Pit Disposal Use on Roads or firewalls Other
	OF SEDIMENT OIL BY: Burning Pit Disposal Use on Roads or firewalls Other (Explain)
	Location of Destruction
	Justification of Destruction
	<u>ON:</u> (APPLICATION MAY BE MADE BY EITHER OF THE FOLLOWING)
•	ertify that the infomation above is true and complete to the best of my knowledge and belief.
	Owner Rice Operating Transporter Dir/ Waylys, Dervices, 1
	By Stan Borr Address P.O. Box 130, 120 bbs NM 8
	Title Fore Man Signature Man Lung
	Date 2-9-2000 Title // UN Driver Date 2-9-0000
OIL CONSERV	ATTON DIVISION CLEDK SPECIALIST JUN 3 0 2000
Approved By M	Title CLERK SPECIALIST Date JUN 3 V 2000
	DISTRIBUTION BY OCD
A COPY OF THIS FE	PRM MUST BE ON LOCATION DURING TANK CLEANING, REMOVAL OF SEDIMENT OIL OR HYDROCARBONS, AND MUST BE PRESENTED WITH TANK BOTTOMS, SEDIMENT OIL File
OR MISCELLANEOUS	HYDROCARBONS, AND MUST BE PRESENTED WITH TANK BOTTOMS, SEDIMENT OIL US HYDROCARBONS AT THE TREATING PLANT TO WHICH IT IS DELIVERED.

+ Submit 5 copies to Appropriate District Office **DISTRICT I** P.O.Box 1980, Hobbs, NM 88241-1980 DISTRICT II

DISTRICT III

P.O. Drawer DD, Artesia, NM 88211-0719

1000 Rio Brazos Rd, Aztec, NM 87410

State of New Mexico Energy, Minerals and Natural Resources Department

Form C-117 A Revised 4-1-91

Transporter (2)

OIL CONSERVATION DIVISION

2040 Pacheco St.

Santa Fe,

NM 87505

PERMIT NO. 14-22570

TANK CLEANIN	NG, SEDIMENT OIL REMOVAL, TRANSPORTATION OF I	WISCELLANEOUS HYDROCARBONS ANI	D DISPOSAL PERMIT
Operator or Owner	ice Operating	Address 122 W Tayle	
Lease or Facility Name	11 0	(-, 95)	T205-R376
OPERATION TO B			Sec Twp Rge.
	erator or Owner Representative authorizing work	ansportation of Miscellaneous Hydrocarbons	
	te Work to be Performed 2-/0-2000	7)011	
	•	77 I	
1.8	NK CLEANING DATA Tank Number		,
SE	Tank Type DIMENT OIL OR MISCELLANEOUS HYDROCARB	Volume Below Load Line ON DATA	
Sed	liment Oil from: Pit Cellar Other		
	SCELLANEOUS OIL ak Bottoms From: Pipeline Station Crude Termin	al Refinery Dther*	
Cat	chings From: Gasoline Plant Gathering Lines	Salt Water Disposal System Other*	
Pip	eline Break Oil or Spill		
*Ot	ther (Explain)		
DESTRUCTION O	stination (Name and Location of treating plant or other facility) Street SEDIMENT OIL BY: Burning	(Not required prior to D	Eunice NM
	plain)		
•	ation of Destruction		
	ification of Destruction		
	: (APPLICATION MAY BE MADE BY EITHER OF THE FOLE that the information above is true and complete to the best of my k		
Own	ner Rice Operating	Transporter Divt Wa	rks Servicest
By_	Stan Borr	Address P.O. Box 43), Hob	bs, NM, 88740
Tid	Foreman	Signature Agren lun	
Dat	.2-10-2008	Title Tryk Priver	Date_2-/0-2000
OIL CONSERVAT	ION DIVISION	·	_
Approved By M_a		RK SPECIALIST Date	JUN 3 0 2000
			DISTRIBUTION BY OCD Santa Fe
MISCELLANEOUS HYD	I MUST BE ON LOCATION DURING TANK CLEANING, REN PROCARBONS, AND MUST BE PRESENTED WITH TANK BO	OTTOMS, SEDIMENT OIL	Pile Pile
OR MISCELLANEOUS I	HYDROCARBONS AT THE TREATING PLANT TO WHICH IT	IS DELIVERED.	Operator

Submit 5 copies to Appropriate District Office
DISTRICT I
P.O.Box 1980, Hobbs, NM 88241-1980

State of New Mexico
Energy, Minerals and Natural Resources Department

Form C-117 A Revised 4-1-91

Operator
Transporter (2)

DISTRICT II P.O. Drawer DD, Artesia, NM 88211-0719

1000 Rio Brazos Rd, Aztec, NM 87410

OIL CONSERVATION DIVISION 2040 Pacheco St. 1992

Santa Fe, NM

NM 87505

PERMITNO. HZZ8OÙ

TANK CLE	EANING, SEDIMENT OIL REMOVAL, TRA	ANSPORTATION OF MISCEL	LANEOUS HY	DROCARBONS AN	D DISPOSAL PE	ERMIT-
Operator or Owner_	Rise Compage	Addre	ess 122	W. Taylo	٠٠- ـــــــــــــــــــــــــــــــــــ	
Lease or Facility Na	me EME well I-1			,	E/4 50	c/ 720
OPERATION T	TO BE PERFORMED: Tank Cleaning Sediment C	Dil Removal 🔲 Transportat	ion of Miscellane	U.L	Sec Twp Rge.	
	Operator or Owner Representative authorizing	work STAN B	288	5/3/0	>0	
	Date Work to be Performed 5/3/64				·	
	TANK CLEANING DATA Tank Num	ber	Volum	ie		<u> </u>
	Tank Type SEDIMENT OIL OR MISCELLANE			ne Below Load Line		
	Sediment Oil from:	Cellar Other		. •		
	MISCELLANEOUS OIL Tank Bottoms From: Pipeline St	ation Crude Terminai	Refinery	Other*		•
	Catchings From: Gasoline Plant	Gathering Lines Salt Wat	ter Disposal Syste	em Other	k	
	Pipeline Break Oil or Spill			•		
	* Other (Explain)			· · · · · · · · · · · · · · · · · · ·	•	
	Destination (Name and Location of treating	Volume <u>/ BD</u> Bb		test volume of good of (Not required prior to P), S, P (VS 4.1)		Bbls.
DESTRUCTIO	ON OF SEDIMENT OIL BY: (Explain)	Burning [Pit Disposal	Use on Roads or	firewalls	Other
	Location of Destruction	·	1 1 1 1 1 1 1 1 1 1 1 1 1 1 1 1 1 1 1	3 .	:	<u> </u>
	Justification of Destruction				<u> </u>	
	TON: (APPLICATION MAY BE MADE B certify that the infomation above is true and co	mplete to the best of my knowledg		irT wor	K	
	BY STAN BAYY		Address 97	Buy 430	2	
	Title For man		Signature	nous (us		
	Date 5/3/60		Title Owne			100
n	VATION DIVISION	EL CLERK S	PECIALIS	ST .	JUN 3 0 2	2000
Approved By	July 7 subor	Title		Date	DISTRIBUTION I	BY OCD
	/ FORM MUST BE ON LOCATION DURING S HYDROCARBONS, AND MUST BE PRES				Santa Fe	

OR MISCELLANEOUS HYDROCARBONS AT THE TREATING PLANT TO WHICH IT IS DELIVERED.

Submit S copies to Appropriate District Office
DISTRICT I
P.O.Box 1980, Hobbs, NM 88241-1980

State of New Mexico
Energy, Minerals and Natural Resources Department

DISTRICT II P.O. Drawer DD, Artesia, NM 88211-0719

OIL CONSERVATION DIVISION
P.O. Box 2088

Form C-117 A Revised 4-1-91

DISTRICT III
1000 Rio Brazos Rd, Aziec, NM 87410

P.O. Box 2088 Santa Fe, New Mexico 87504-2088

PERMIT NO. Haz87a

| Operator | | Transporter (2)

•	ANING, SEDIMENT OIL F	REMOVAL, TRANSPO					_
Operator or Owner	_			dairess 1410 c		G G	
Lease or Facility Nam	10 St B Bease	B-2656		Location	UNITA		205-B37E
OPERATION TO	O BE PERFORMED:					U.L Sec Tv	vp Rge.
		Sediment Oil Rem		nation of Miscella	neous Hydrocar	pour	
	Operator or Owner Represe		william w	la Iden			
4	Date Work to be Performed_	6-18-00	· · · · · · · · · · · · · · · · · · ·		·		
	TANK CLEANING D.	ATA Tank Number <u>d</u>	9759	Volu	ume_400 /	3/3/s	
	SEDIMENT OIL OR		ed Flat Botto HYDROCARBONI		ume Below Load	Line <u>30</u>	
•	Sediment Oil from:	Pit Cella	r 🔲 Other				
	MISCELLANEOUS O		Crude Terminal	Relinery	Other		
	Catchings From: Gaso	iline Plant 🔲 Gatheri	ng Lines 🔲 Salt V	Vater Disposal Sys	srem 🗌	Other*	
	Pipeline Break Oil or Spill						
	*Other (Explain)					·	
VOLUME AND	DESTINATION:	Estimated Volume	40	Bbis. Field	i test volume of		Bbls.
•	Destination (Name and Loc	ation of treating plant or	other facility)	modence	(Not require	d primr to Division spor	ave)
<u>)ESTRUCTION</u>	N OF SEDIMENT OI (Explain)	LBY:	Burning	Pit Disposal	Use on R	oads or firewalls	Other
	Location of Destruction		·				
	Justification of Destruction_		·				
	ON: (APPLICATION MA						
	Owner CONSCO				ool Co r	^	LTD
4	By Willan C	ial don		Address 302	al w. Ca	ore Hobb	s NM
,	Tille Co. Rep.			Signature	and _	Dayres	
	Date			Tide Dope	rusor	Date	
IL CONSERVA	ATION DIVISION		al in	in) 777		10-11	· - 00
oproved By	no vuil	e just	Title	on the	D	בוב עי וע	BUTION BY OCD
SCELLANEOUS H	RM MUST BE ON LOCAT LYDROCARBONS, AND M US HYDROCARBONS AT	UST BE PRESENTED V	WITH TANK BOTTON	IS, SEDIMENT O			ile

- Submit 5 copies to Appropriate District Office DISTRICT

P.O.Box 1980, Hobbs, NM 88241-1980

P.O. Drawer DD, Artesia, NM 88211-0719

DISTRICT III 1000 Rio Brazos Rd, Azzac, NM 87410

State of New Mexico ergy, Minerals and Natural Resources Department

Form C-117 A Revised 4-1-91

OIL CONSERVATION DIVISION

P.O. Box 2088

Santa Fe, New Mexico 87504-2088

1 Operator 1 Transporter (2)

	CLEANING, SEDIMENT OIL REMOVAL, TRANSPORTATION	OF MISCELLANEOUS HYDROCARBONS AND DISPOSAL PERMIT
perstor or Owi	COPAO	Address 1410 West Co. RE
ease or Pacility		Location "L" Sec 14-T20S-R37E
	,	U.L Sec Twp Rgc.
)PERATIO	ON TO BE PERFORMED: Tank Cleaning Sediment Oil Removal	Transportation of Miscellaneous Hydrocarbons
	Operator or Owner Representative authorizing work	
	Date Work to be Performed	
	TANK CLEANING DATA Tank Number	Volume 150 BAG
	Tank Type Wellat Flor	ARBONDATA Volume Below Load Line 5896
	Sediment Oil from: Pit Cellar Oth	ner ·
	MISCELLANEOUS OIL Tank Bottoms From: Pipeline Station Crude To	erminal Refinery Duber
	Catchings From: Gasoline Plant Gathering Lines	Salt Water Disposal System Other*
	Pipeline Break Oil or Spill	
	*Other (Explain)	·
ESTRUCT	Destination (Name and Location of treating plant or other facility TION OF SEDIMENT OIL BY: Burning	Pit Disposal Use on Roads or firewalls Other
•	(Explain)	
	Location of Destruction	
	Justification of Destruction	
ERITIFICA I hem	ATION: (APPLICATION MAY BE MADE BY FITHER OF THE aby certify that the information above is true and complete to the best of	FOLLOWING) my knowledge and belief.
	OWNER CONOLO	Transporer Pool Co. of Texas LTD
•	By W:11:am Weldow	Address 3221 W. CO Add Holling NM
:	Tide Co, Rep.	Signature Thurl Days
	Date 6-20-60	Title Supervisor Date 6-20-00
		ERK SPECIALIST JUN 2 0 2000
IL CONSE		FKK OLECIATIO

R MISCELLANEOUS HYDROCARBONS AT THE TREATING PLANT TO WHICH IT IS DELIVERED.

+ Submit 5 copies to Appropriate District Office

<u>DISTRICT I</u>

P.O.Box 1980, Hobbs, NM 88241-1980

P.O. Drawer DD, Anesia, NM 88211-0719

1000 Rio Brazos Rd, Aztec, NM 87410

DISTRICT II

DISTRICT III

State of New Mexico
Energy, Minerals and Natural Resources Department

Form C-117 A Revised 4-1-91

OIL CONSERVATION DIVISION

2040 Pacheco St.

Santa Fe, NM 87505

PERMIT NO. 4-23842

Operator
Transporter (2)

		MISCELLANEOUS HYDROCARBONS AND DISPOSAL PERMIT
Operator or Owner_		Address 122 W. Taylor Hobbs, NM 8824
Lease or Facility Nam	_{le} EME System K-33	Location <u>S33 T19S R37B</u> U.L Sec Twp Rge.
OPERATION TO	O BE PERFORMED: X Tank Cleaning Sediment Oil Removal T	Fransportation of Miscellaneous Hydrocarbons
	Operator or Owner Representative authorizing work <u>Mr. St</u>	tan Barr
	Date Work to be Performed May 31, 2000	
	TANK CLEANING DATA Tank Number N/A	Volume
	Tank Type 500 BBL F: SEDIMENT OIL OR MISCELLANEOUS HYDROCARI	iberglass Volume Below Load Line 33
	Sediment Oil from: Pit Cellar Other	
	MISCELLANEOUS OIL Tank Bottoms From: Pipeline Station Crude Termi	inal Refinery Other*
	Catchings From: Gasoline Plant Gathering Lines	Salt Water Disposal System Other*
	Pipeline Break Oil or Spill	
	*Other (Explain)	
· • • • • • • • • • • • • • • • • • • •	DESTINATION: Estimated Volume 260 Destination (Name and Location of treating plant or other facility)	Bbls. Field test volume of good oilBbls. (Not required prior to Division approval) Sundance Services
DESTRUCTIO	N OF SEDIMENT OIL BY: Burning (Explain)	Pit Disposal Use on Roads or firewalls Other
	Location of Destruction	
	Justification of Destruction	
	ON: (APPLICATION MAY BE MADE BY EITHER OF THE FOR	
	Owner	Transporter Maclaskey Oilfield Svcs.
	Ву	Address P.O. Box 580 Hobbs, NM 882
	Title	Signature Merry Brunder
	Date	Title Sales Rep Date 5/31/00
OIL CONSERV	ATION DIVISION	
Approved By 2	Your Seterson Title CLE	ERK SPECIALIST Date
	ORM MUST BE ON LOCATION DURING TANK CLEANING, RE HYDROCARBONS, AND MUST BE PRESENTED WITH TANK B	

OR MISCELLANEOUS HYDROCARBONS AT THE TREATING PLANT TO WHICH IT IS DELIVERED.

Submit 5 copies to /sppropriate District Office
DISTRICT I
P.O.Box 1980, Hobbs, NM 88241-1980

DISTRICT II

State of New Mexico
Energy, Minerals and Natural Resources Department

Form C-117 A Revised 4-1-91

OIL CONSERVATION DIVISION

2040 Pacheco St. Santa Fe, NM 87505 PERMIT NO. 4-22798

DISTRICT III
1000 Rio Brazos Rd, Aztec, NM 87410

P.O. Drawer DD, Artesia, NM 88211-0719

TANK CLEANING, SEDIMENT OIL REMOVAL, TRANSPORTATION OF MISCELLANEOUS HYDROCARBONS AND DISPOSAL PERMIT Address 122 W. Taylor Hobbs, NM 88240 Operator or Owner Rice Operating S1 T20S R36E Lease or Facility Name EME System I-1 U.L. - Sec. - Twp. - Rge. OPERATION TO BE PERFORMED: X Tank Cleaning Sediment Oil Removal Transportation of Miscellaneous Hydrocarbons Operator or Owner Representative authorizing work <u>Mr. Stan Barr</u> May_3, 2000 Date Work to be Performed Volume GOOBAL TANK CLEANING DATA Tank Number N/A Tank Type REAWOON SEDIMENT OIL OR MISCELLANEOUS HYDROCARBON DATA Sediment Oil from: Pit Cellar Other MISCELLANEOUS OIL Pipeline Station Crude Terminal Refinery Tank Bottoms From: Other* Catchings From: Gasoline Plant Gathering Lines X Salt Water Disposal System Other* Pipeline Break Oil or Spill *Other (Explain)____ Estimated Volume _____260 Bbls. **VOLUME AND DESTINATION:** Field test volume of good oil ___ Bbls. (Not required prior to Division approval) Destination (Name and Location of treating plant or other facility) Sundance Services **DESTRUCTION OF SEDIMENT OIL BY:** Burning Pit Disposal Use on Roads or firewalls Other (Explain) Location of Destruction ___ Justification of Destruction **CERTIFICATION:** (APPLICATION MAY BE MADE BY EITHER OF THE FOLLOWING) I hereby certify that the infomation above is true and complete to the best of my knowledge and belief. Maclaskey Oilfield Svcs. Owner Transporter Address P.O. Box 580 Hobbs, NM 88241 By_____ Signature

OIL CONSERVATION DIVISION

Date

Approved By Warie Letterson

ettron Title CLERK SPECIALIST

Title Sales Rep

MAY 03 2000

A COPY OF THIS FORM MUST BE ON LOCATION DURING TANK CLEANING, REMOVAL OF SEDIMENT OIL OR MISCELLANEOUS HYDROCARBONS, AND MUST BE PRESENTED WITH TANK BOTTOMS, SEDIMENT OIL OR MISCELLANEOUS HYDROCARBONS AT THE TREATING PLANT TO WHICH IT IS DELIVERED.

DIST	RIBUTION BY OCD	Ī
	Santa Pe]
	Pile	1
	Operator	
	Transporter (2)	1

Date 5/3/00

P.O. Drawer DD, Artesia, NM 88211-0719

DISTRICT II

DISTRICT HI

Form C-117 A Revised 4-1-91

OIL CONSERVATION DIVISION

P.O. Box 2088

Santa Fe, New Mexico 87504-2088

PERMIT NO. 1/2280

1000 Rio Brazos Rd, Aztec, NM 87410 TANK CLEANING, SEDIMENT OIL REMOVAL, TRANSPORTATION OF MISCELLANEOUS HYDROCARBONS AND DISPOSAL PERMIT _____Address_3221 West Co Rd OPERATION TO BE PERFORMED: Tank Cleaning Sediment Oil Removal Transportation of Miscellaneous Hydrocarbons Operator or Owner Representative authorizing work <u>Freeman</u> Young Date Work to be Performed 5-7-2000 TANK CLEANING DATA Tank Number 3- Frac Tanks 1500 Volume Tank Type Frac Tank Volume Below Load Line SEDIMENT OIL OR MISCELLANEOUS HYDROCARBON DATA Sediment Oil from: Pit Cellar X Other MISCELLANEOUS OIL Pipeline Station Crude Tenninal Refinery Tank Bottoms From: X Other? Catchings From: Gasoline Plant Gathering Lines Salt Water Disposal System X Other* Pipeline Break Oil or Spill BS. from Disposal Estimated Volume / 1000 Bbls. **VOLUME AND DESTINATION:** Field test volume of good oil_ Bbls. (Not required prior to Division approval) Destination (Name and Location of treating plant or other facility) Sundance DESTRUCTION OF SEDIMENT OIL BY: Burning Pit Disposal Use on Roads or firewalls Other (Explain)_ Location of Destruction ___ Justification of Destruction___ CERTIFICATION: (APPLICATION MAY BE MADE BY EITHER OF THE FOLLOWING) I hereby certify that the infomation above is true and complete to the best of my knowledge and belief. West Co Rd

OIL CONSERVATION DIVISION

CLERK SPECIALIST

MAY 0.9 2000

DISTRIBLATION BY OCD Santa Fo

AUST BE ON LOCATION DURING TANK CLEANING, REMOVAL OF SEDIMENT OIL OR

File Operator Transporter (2)

MISCELLANEOUS HYDROCARBONS, AND MUST BE PRESENTED WITH TANK BOTTOMS, SEDIMENT OIL OR MISCELLANEOUS HYDROCARBONS AT THE TREATING PLANT TO WHICH IT IS DELIVERED.

+ Submit 5 copies to Appropriate District Office

DISTRICT

P.O.Box 1980, Hobbs, NM 88241-1980

DISTRICT II

P.O. Drawer DD, Artesia, NM 88211-0719

State of New Mexico Energy, Minerals and Natural Resources Department

Form C-117 A Revised 4-1-91

OIL CONSERVATION DIVISION

P.O. Box 2088

Fila

DISTRICT III 1000 Rio Brazos Ro	d, Aziec, NM 87410	Santa Fe, New Mer		PERMIT N	o. H-72799
		•			•
	NING, SEDIMENT OIL REMO				
Operator or Owner	Seely Dil		Address <i>8/5_0</i>	V. 10 - FT.	Worth Tx 1610
Lease or Facility Nam	EK OVERN CANT	ral Battery	Location_	9/85	: 34E Sec Twp Rge.
OPERATION TO		Sediment Oil Removal	Transportation of Miscellane	eous Hydrocarbons	ec 1 wp Kge.
	Operator or Owner Representativ	e authorizing work	5-00 Herb Spen	1COF	
	Date Work to be Performed	5-3-00			
		Tank Number 26/53		nc30	30
	SEDIMENT OIL OR MISO	Tank Type 210 We CELLANEOUS HYDROCA	RBON DATA Volum	ne Below Load Line	<u> </u>
	Sediment Oil from:	Pit Cellar Doth	er		
	MISCELLANEOUS OIL Tank Bottoms From:	Pipeline Station	rminal Refinery	Other*	
	Catchings From: Gasoline	Plant	Salt Water Disposal Syste	em 🗌 Other	
	Pipeline Break Oil or Spill)			
	Other (Explain)				
VOLUME AND	DESTINATION: Destination (Name and Location	Estimated Volume		test volume of good oil (Not required prior to D	
DESTRUCTION	N OF SEDIMENT OIL B (Explain)		Pit Disposal [Use on Roads or fi	irewalls Other
	Location of Destruction				
	Justification of Destruction	Tank Cheaning			
	ON: (APPLICATION MAY Berify that the infomation above is				
	Owner		Transporter	Zia Transpe	its, Inc.
	Ву		Address PiO	BOX 513 1	Hebbs Nin 8824
	Tide		Signature	Mellace	
	Date		Title Man	ozi	Date 5-2-00
OIL CONSERY	ATION DIVISION		ERK SPECIALI	ST	Ada
Approved By M	Tari Yete	Title		Date	MAY 03 2000
					DISTRIBUTION BY OCD
A COPY OF THIS H	ORM MUST BE ON LOCATION	DURING TANK CLEANING	REMOVAL OF SEDIMENT	OIL OR	Santa Pe

A COPY OF THIS FORM MUST BE ON LOCATION DURING TANK CLEANING, REMOVAL OF SEDIMENT OIL OR MISCELLANEOUS HYDROCARBONS, AND MUST BE PRESENTED WITH TANK BOTTOMS, SEDIMENT OIL

T Submit 5 copies to Appropriate District Office **DISTRICT I**

P.O.Box 1980, Hobbs, NM 88241-1980

DISTRICT II P.O. Drawer DD, Artesia, NM 88211-0719

DISTRICT III 1000 Rio Brazos Rd, Aztec, NM 87410

State of New Mexico Energy, Minerals and Natural Resources Department

Form C-117 A Revised 4-1-91

OIL CONSERVATION DIVISION

P.O. Box 2088 Santa Fe, New Mexico 87504-2088

File

Operator

TANK CLEANING, SEDIMENT OIL REMOVAL, TRANSPORTATION OF MISCELLANEOUS HYDROCARBONS AND DISPOSAL PERMIT
Operator or Owner Driple N - NCDonald OP, Address P.O. Box 10451 Michard Tt 79702
Lease or Facility Name TACK 26-1 Location N. 4405 1980W 26 24F 37
OPERATION TO BE PERFORMED: U.L Sec Twp Rge. API 30-025-11241
Tank Cleaning Sediment Oil Removal Transportation of Miscellaneous Hydrocarbons
Operator or Owner Representative authorizing work Thiple . Terry Hall man.
Date Work to be Performed 5-24-00,
TANK CLEANING DATA Tank Number
Tank TypeVolume Below Load Line SEDIMENT OIL OR MISCELLANEOUS HYDROCARBON DATA
Sediment Oil from: Pit Cellar Other
MISCELLANEOUS OIL Tank Bottoms From: Pipeline Station Crude Terminal Refinery Cother*
Catchings From: Gasoline Plant Gathering Lines Salt Water Disposal System Other*
Pipeline Break Oil or Spill
*Other (Explain)
VOLUME AND DESTINATION: Estimated Volume // D Bbls. Field test volume of good oilBbls. (Not required prior to Division approval)
Destination (Name and Location of treating plant or other facility) \ \ \ \ \ \ \ \ \ \ \ \ \ \ \ \ \ \ \
DESTRUCTION OF SEDIMENT OIL BY: Burning Pit Disposal Use on Roads or firewalls Other (Explain)
Location of Destruction
Justification of Destruction
CERTIFICATION: (APPLICATION MAY BE MADE BY EITHER OF THE FOLLOWING) I hereby certify that the infomation above is true and complete to the best of my knowledge and belief.
OwnerTransporter Rapid Transport
By Address P.O. Drawer I Kormit TX
Title Signature with France 79745
Date
OIL CONSERVATION DIVISION
Maria Data CLEDK CDECIALIOT 5 21/ 00
Approved By // UNU CLERN SPECIALIS Date DISTRIBUTION BY OCD.
A COPY OF THIS FORM MUST BE ON LOCATION DURING TANK CLEANING, REMOVAL OF SEDIMENT OIL OR

MISCELLANEOUS HYDROCARBONS, AND MUST BE PRESENTED WITH TANK BOTTOMS, SEDIMENT OIL

OR MISCELLANEOUS HYDROCARBONS AT THE TREATING PLANT TO WHICH IT IS DELIVERED.

Submit 5 copies to Appropriate District Office

DISTRICT 1

P.O.Box 1980, Hobbs, NM 88241-1980

DISTRICT II

P.O. Drawer DD, Artesia, NM 88211-0719

DISTRICT III 1000 Rio Brazos Rd, Aztec, NM 87410

State of New Mexico Energy, Minerals and Natural Resources Department

Form C-117 A Revised 4-1-91

OIL CONSERVATION DIVISION

P.O. Box 2088

Santa Fe, New Mexico 87504-2088

PERMIT NO. 11-22782

Operator

TANK CLEANING, SEDIMENT OIL REMOVAL, TRANSPORTATION OF MISCELLANEOUS HYDROCARBONS AND DISPOSAL PERMIT
Operator or Owner Dale Hoopes Address Box 863 Kermit TX
Lease or Facility Name Elma Hunt #1 Langlie Mattix (Oncew) Location N 26 26 33.5 37-E
U.L Sec Twp Rge.
OPERATION TO BE PERFORMED: Tank Cleaning Sediment Oil Removal Transportation of Miscellaneous Hydrocarbons
Operator or Owner Representative authorizing work Dale Hoopes
Date Work to be Performed 64 /31/00 4/38/60
TANK CLEANING DATA Tank Number Volume 80 665
Tank TypeVolume Below Load Line
SEDIMENT OIL OR MISCELLANEOUS HYDROCARBON DATA
Sediment Oil from: Pit Cellar Other
MISCELLANEOUS OIL Tank Bottoms From: Pipeline Station Crude Terminal Refinery Other*
Catchings From: Gasoline Plant Gathering Lines Salt Water Disposal System Other*
Pipeline Break Oil or Spill
*Other (Explain)
VOLUME AND DESTINATION: Estimated Volume SOLIS Bbls. Field test volume of good oilBbls.
Destination (Name and Location of treating plant or other facility) Parabo (Not required prior to Division approval)
DESTRUCTION OF SEDIMENT OIL BY: Burning Pit Disposal Use on Roads or firewalls Other (Explain)
Location of Destruction
Justification of Destruction
CERTIFICATION: (APPLICATION MAY BE MADE BY EITHER OF THE FOLLOWING) I hereby certify that the information above is true and complete to the best of my knowledge and belief.
Owner Transporter Rapid Transport
By Address AW18 Kermit TX 79745
TitleSignature Cindy Translo
Date Title Safety Coordinates Date 04/24/00
DIL CONSERVATION DIVISION
Approved By Marie Peterson Title CLERK SPECIALIST Date
DISTRIBUTION BY CD.
COPY OF THIS FORM MUST BE ON LOCATION DURING TANK CLEANING, REMOVAL OF SEDIMENT OIL OR IISCELLANEOUS HYDROCARBONS, AND MUST BE PRESENTED WITH TANK BOTTOMS, SEDIMENT OIL R MISCELLANEOUS HYDROCARBONS AT THE TREATING PLANT TO WHICH IT IS DELIVERED.

<u>DISTRICT I</u> P.O.Box 1980, Hobbs, NM 88241-1980

DISTRICT II P.O. Drawer DD, Artesia, NM 88211-0719

DISTRICT III 1000 Rio Brazos Rd, Aztec, NM 87410

State of New Mexico Energy, Minerals and Natural Resources Department

Form C-117 A Revised 4-1-91

Transporter (2)

OIL CONSERVATION DIVISION

P.O. Box 2088

Santa Fe, New Mexico 87504-2088

PERMIT NO. 11-228 44

TANK CLEA	NING, SEDIMENT OIL	REMOVAL, TRANSPO	DRTATION OF MIS	CELLANEOUS HYD	ROCARBONS AND	DISPOSAL P	ERMIT
Operator or Owner	Phillips	Pet		Address <u>Buck</u>	eue NY	n	
Lease or Facility Nam	· Elliams	Btry		Location N	M 9418 4 T-	175 - R3	3 E
OPER ATION TO	D BE PERFORMED:	,			U.L S	cc Twp Rgc.	
OFERATION TO	Tank Cleaning	Sediment Oil Rem	ioval [] Transp	ortation of Miscellanco	us Hydrocarbons		
	Operator or Owner Represe	ntative authorizing work_	Don T	horp			
	Date Work to be Performed_	5-31-00		· · · · · · · · · · · · · · · · · · ·			
	TANK CLEANING D	ATA Tank Number	1	Volume	500		
	SEDIMENT OIL OR	Tank Type <u>500</u> MISCELLANEOUS	welded HYDROCARBON	Ekt BottoAndiume DATA	Below Load Line	35	
	Sediment Oil from:	Pit Cella	r 🔀 Other				
	MISCELLANEOUS (Tank Bottoms From:		Crude Tenninal	Refinery	∛ Other*		
	Catchings From: Gas	oline Plant 🔲 Gather	ing Lines 🔲 Salt	Water Disposal System	Other*		
	Pipeline Break Oil or Spill						
	*Other (Explain)	outine to	ant Clea	ening			
VOLUME AND	DESTINATION: Destination (Name and Lo	Estimated Volume		_Bbls. Field tes vndance	st volume of good oil_ (Not required prior to Div	laica ajpmval)	_Bbis.
DESTRUCTION	OF SEDIMENT O	LBY:	Burning [Pit Disposal	Use on Roads or fin	ewalls 🔀	Other
	Location of Destruction _						
	Justification of Destruction						
	ON: (APPLICATION Mertify that the infomation ab	ove is true and complete			Pol Truc	, Lins	
	By Don Th	ero		Address 3221	MeSTO Co	RS 1	tobbs Ni
	Title Forema	И		Signature	Jane		
	Date 5-31-0	2		Title Super	visor	Date 5 -	31-00
OIL CONSERV	ATION DIVISION	oe 🚝				, ,	
Approved By X	ayw.w	\\\\\\\\\\\\\\\\\\\\\\\\\\\\\\\\\\\\\\	Title FIELD	EP.II	Date 5/ .	31/Zcoc	\ \ \ \ \ \ \ \ \ \ \ \ \ \ \ \ \ \ \
MISCELLANEOUS I	ORM MUST BE ON LOCA HYDROCARBONS, AND US HYDROCARBONS A	MUST BE PRESENTED	WITH TANK BOTT	OMS, SEDIMENT OIL	LOR	Sente Fo File	

P.O.Box 1980, Hobbs, NM 88241-1980

DISTRICT II P.O. Drawer DD, Artesia, NM 88211-0719

DISTRICTIII 1000 Rio Brazos Rd, Aztec, NM 87410

State of New Mexico ergy, Minerals and Natural Resources Department

Form C-117 A Revised 4-1-91

Fransporter (2)

OIL CONSERVATION DIVISION

P.O. Box 2088

Santa Fe, New Mexico 87504-2088

PERMIT NO. 4-2283

TANK CLE	EANING, SEDIMENT OIL REMOVAL, TRANSPORTATION	OF MISCELLANEOUS HYDROCARBONS	S AND DISPOSAL PERMIT
	Conoco	Address West CoRd	Hobbs NM
Lease or Facility Na	me Warren Unit Drinkard Brry	/ #2 Location 535 · 7	205- R38E
OPERATION T	TO BE PERFORMED: Tank Cleaning Sediment Oil Removal	Transportation of Miscellaneous Hydrocarbon	J.L Sec Twp Rge.
	Operator or Owner Representative authorizing work	nis Ross	
	Date Work to be Performed 5 · 23 - 00	00036	
	TANK CLEANING DATA Tank Number Plw	79438 Tank. Volume 4003	<u> </u>
	Tank Type Welded SEDIMENT OIL OR MISCELLANEOUS HYDROCA	Flat Bottom Volume Below Load Lin ARBON DATA	nc 20 BBUS
	Sediment Oil from: Pit Cellar 🔀 Oth	ner	
	MISCELLANEOUS OIL Tank Bottoms From: Pipeline Station Crude Te	enninal 🗌 Refinery 🛣 Other	
	Catchings From: Gasoline Plant Gathering Lines [Salt Water Disposal System 🛣 C	Other*
	Pipeline Break Oil or Spill		
	*Other (Explain) Routine Tank	cleaning	
	DESTINATION: Estimated Volume	(Not required pri	od oil Bbls. or to Division appeaval)
DESTRUCTIO	ON OF SEDIMENT OIL BY: Burning (Explain)	Pit Disposal Use on Road	s or firewalls Other
	Location of Destruction		
	Justification of Destruction		
	ION: (APPLICATION MAY BE MADE BY EITHER OF THE certify that the information above is true and complete to the best of		
	Owner Conoco	Transporter Pool	
	By Dennis Ross	Address 3221 West	Co Rd - Hobb NM
	Title Co Representative	Signature Randy	Davis
	Date 5-23-00	Tide Supervisor	Date 5-23-00
OIL CONSER	VATION DIVISION POR	ERK SPECIALIST	MAY 23 2000
Approved By	Title (Stander) Title	Date	מוג דרוווות ווטא מין טכד
MISCELL ANEOUS	FORM MUST BE ON LOCATION DURING TANK CLEANING, S HYDROCARBONS, AND MUST BE PRESENTED WITH TANK OUS HYDROCARBONS AT THE TREATING PLANT TO WHIC	K BOTTOMS, SEDIMENT OIL	Santa Fe File

Submit 5 copies to Appropriate District Office **DISTRICT I** P.O.Box 1980, Hobbs, NM 88241-1980

P.O. Drawer DD, Artesia, NM 88211-0719

DISTRICT II

State of New Mexico Energy, Minerals and Natural Resources Department

Form C-117 A Revised 4-1-91

File

Operator Transporter (2)

OIL CONSERVATION DIVISION

2040 Pacheco St.

DISTRICT III 1000 Rio Brazos Rd, Aztec, NM 87410 Santa Fe, NM 87505 TANK CLEANING, SEDIMENT OIL REMOVAL, TRANSPORTATION OF MISCELLANEOUS HYDROCARBONS AND DISPOSAL PERMIT Royalties Address PU Ray 50131 U.L. - Sec. - Twp. - Rge. OPERATION TO BE PERFORMED: Transportation of Miscellaneous Hydrocarbons X Tank Cleaning Sediment Oil Removal Operator or Owner Representative authorizing work Date Work to be Performed TANK CLEANING DATA Tank Number Volume Volume Below Load Line Pit Cellar Other Sediment Oil from: MISCELLANEOUS OIL Pipeline Station Crude Terminal Refinery Tank Bottoms From: Other* Catchings From: Gasoline Plant Gathering Lines Salt Water Disposal System Other* Pipeline Break Oil or Spill *Other (Explain)_ Estimated Volume 285 **VOLUME AND DESTINATION:** Bbls. Field test volume of good oil _ Bbls. (Not required prior to Division approval) Destination (Name and Location of treating plant or other facility) **DESTRUCTION OF SEDIMENT OIL BY:** Burning Pit Disposal Use on Roads or firewalls Other (Explain) Location of Destruction Justification of Destruction CERTIFICATION: (APPLICATION MAY BE MADE BY EITHER OF THE FOLLOWING) I hereby certify that the infomation above is true and complete to the best of my knowledge and belief. Owner Title Date OIL CONSERVATION DIVISION APR 1 0 2000 Approved By DISTRIBUTION BY OCD Santa Fe A COPY OF THIS FORM MUST BE ON LOCATION DURING TANK CLEANING, REMOVAL OF SEDIMENT OIL OR

MISCELLANEOUS HYDROCARBONS, AND MUST BE PRESENTED WITH TANK BOTTOMS, SEDIMENT OIL

OR MISCELLANEOUS HYDROCARBONS AT THE TREATING PLANT TO WHICH IT IS DELIVERED.

→ Submit 5 copies to Appropriate District Office <u>DISTRICT I</u>

P.O.Box 1980, Hobbs, NM 88241-1980

DISTRICT II

P.O. Drawer DD, Artesia, NM 88211-0719

DISTRICT III
1000 Rio Brazos Rd, Aztec, NM 87410

State of New Mexico Energy, Minerals and Natural Resources Department

Form C-117 A Revised 4-1-91

Transporter (2)

OIL CONSERVATION DIVISION

2040 Pacheco St.

Santa Fe, NM 87505

PERMIT NO. 4-227/3

TANK CLEANING, SEDIMENT OIL REMOVAL, TRANSPORTATION OF MISCELLANEOUS HYDROCARBONS AND DISPOSAL PERMIT
Operator or Owner South West Royalties Address PO Bux 5081 Hobbs um 8824
Lease or Facility Name Cities Federal SWD #1 Location 5 20 ~ 7 205 ~ 17 36 E
U.L Sec Twp Rge.
OPERATION TO BE PERFORMED: Tank Cleaning Sediment Oil Removal Transportation of Miscellaneous Hydrocarbons
Λ $\overline{\Omega}$
Operator or Owner Representative authorizing work
Date Work to be Performed 410200
TANK CLEANING DATA Tank Number LOW - 500 Bbl. Volume 500
Tank Type Volume Below Load Line SEDIMENT OIL OR MISCELLANEOUS HYDROCARBON DATA
Sediment Oil from: Pit Cellar Other
MISCELLANEOUS OIL Tank Bottoms From: Pipeline Station Crude Terminal Refinery Cother*
Catchings From: Gasoline Plant Gathering Lines Salt Water Disposal System Other*
Pipeline Break Oil or Spill
*Other (Explain)
Destination (Name and Location of treating plant or other facility) Sundance Securces
DESTRUCTION OF SEDIMENT OIL BY: Burning Pit Disposal Use on Roads or firewalls Other (Explain)
Location of Destruction
Justification of Destruction
CERTIFICATION: (APPLICATION MAY BE MADE BY EITHER OF THE FOLLOWING) I hereby certify that the information above is true and complete to the best of my knowledge and belief.
Owner Transporter Maclaskey Wiltield
By Address PO Box 580, Holds 11 M 88.
Title Signature Signature Signature
Date Title Sales Rep Date 110100
OIL CONSERVATION DIVISION Approved By Jan Jan Stenson Title CLERK SPECIALIST Date Date
A COPY OF THIS FORM MUST BE ON LOCATION DURING TANK CLEANING, REMOVAL OF SEDIMENT OIL OR MISCELLANEOUS HYDROCARBONS, AND MUST BE PRESENTED WITH TANK BOTTOMS, SEDIMENT OIL OR MISCELLANEOUS HYDROCARBONS AT THE TREATING PLANT TO WHICH IT IS DELIVERED.

DISTRICT

P.O.Box 1980, Hobbs, NM 88241-1980

DISTRICT II

P.O. Drawer DD, Artesia, NM 88211-0719

DISTRICT III

State of New Mexico Energy, Minerals and Natural Resources Department

Form C-117 A Revised 4-1-91

OIL CONSERVATION DIVISION

P.O. Box 2088

1000 Rio Brazos Rd,	Azzec, NM 87410	Santa Fe, New Mexic	co 87504-2088	PERMIT N	10/7-12/09
TANK CLEAR	NING, SEDIMENT OIL REMOVA	· ·			
Operator or Owner	Seely Oil		Address 8/5 W. /	oth Ft. Wort	h, Tx 76/02
Lease or Facility Name	EK Queen Centra	1 Battery	Location	9 -	/89 - 34 E Sec Twp Rge.
	BE PERFORMED:	·· , ·································		U.L :	Sec Twp Rge.
OPERATION TO	Tank Cleaning Sec	diment Oil Removal 🔲 T	ransportation of Miscellaneou	us Hydrocarbons	
	Operator or Owner Representative aut	horizing work			
	Date Work to be Performed 4-	8-2,000			
	TANK CLEANING DATA TA	nk Number 20134	Volume	35 6	6/5
	Tu SEDIMENT OIL OR MISCEI	nk Type <u>400 Bolfed</u> LANEOUS HYDROCAR	Volume BON DATA	Below Load Line	35 bb/s
	Sediment Oil from:	Cellar Other			•
	MISCELLANEOUS OIL Tank Bottoms From: Pip	peline Station 🔲 Crude Term	inal Refinery	Other*	
	Catchings From: Gasoline Plan	t 🔲 Gathering Lines 🔲	Salt Water Disposal System	n 🗍 Other*	
	Pipeline Break Oil or Spill				
	Other (Explain)			······································	
VOLUME AND	DESTINATION: Est	imated Volume 35	Bbls. Field ter	st volume of good oil	Bbls.
and the same of th	Destination (Name and Location of t	treating plant or other facility)_	Sundance	(Not required prior to E	ivisian approval)
	OF SEDIMENT OIL BY: (Explain)	☐ Burning	Pit Disposal	Use on Roads or f	irewalls Other
	Location of Destruction				
	Justification of Destruction				
	N: (APPLICATION MAY BE M. rufy that the infomation above is true				
(Owner		Transporter Zio	Transpor	ts, Inc.
1	Ву		Address P.O	Box 5/3	140665 Nm 8824
•	Tide		_ Signature	Wallare	
i	Date		Tille Monag	<u>~</u>	Date 4-7-00
OIL CONSERVA	ATION DIVISION				
71		Title CLE	RK SPECIALIS	ST.	APR 0 7 2000
Approved By	/ was park	Title		Date	DISTRIBUTION BY OCD
	M MUST BE ON LOCATION DU YDROCARBONS, AND MUST BE				Santa Pe

P.O.Box 1980, Hobbs, NM 88241-1980

DISTRICT P.O. Drawer DD, Artesia, NM 88211-0719

DISTRICT III 1000 Rio Brazos Rd, Aztec, NM 87410

State of New Mexico ergy, Minerals and Natural Resources Depart

Form C-117 A Revised 4-1-91

OIL CONSERVATION DIVISION

P.O. Box 2088

Santa Fe, New Mexico 87504-2088

PERMIT NO. H= 22791

File

Operator fransporter (2)

TANK CLE	ANING, SEDIMENT OIL REMOVAL, TRANSPORTATION OF MIS	CELLANEOUS HYDROCARBON	NS AND DISPOSAL PERMIT
Operator or Owner_	- 1211	Address Buckeye A	JM
Lease or Facility Nar	a:1	Location <u>S 25 - 7</u>	175 - R34E
OPERATION T	O BE PERFORMED: Tank Cleaning Sediment Oil Removal Trans	portation of Miscellaneous Hydrocarbo	U.L Sec Twp Rgc.
	Operator or Owner Representative authorizing work Robert	Swain	
	Date Work to be Performed 4-28-80	·	
	TANK CLEANING DATA Tank Number 4	Volume 50	उ छिष्ठा
	Tank Type Welded Cone SEDIMENT OIL OR MISCELLANEOUS HYDROCARBON		ine
	Sediment Oil from: Pit Cellar Other		
	MISCELLANEOUS OIL Tank Bottoms From: Pipeline Station Crude Tenninal	Refinery X Other	
	Catchings From: Gasoline Plant Gathering Lines Sal	t Water Disposal System 🛮 🛣	Other*
	Pipeline Break Oil or Spill		
	*Other (Explain) Loutine tank Clean	ing.	
VOLUME ANI	DESTINATION: Estimated Volume 50 Destination (Name and Location of treating plant or other facility)	_Bbls. Field test volume of ge (Not required p	ood oilBbls.
DESTRUCTIO	N OF SEDIMENT OIL BY: Burning [] Pit Disposal [] Use on Roa	ds or firewalls [Other
	Location of Destruction	- /	
	Justification of Destruction		
	ON: (APPLICATION MAY BE MADE BY EITHER OF THE FOLLOwerlify that the information above is true and complete to the best of my known		
	Owner Exxon / Mobil	Transporter <u>2001</u> Co	of Texas
	By Robert Swain	Address 3221 West	Co Rd Habbs NM
	Title Pumper	Signature Kandy	Davis
	Date 4-28-00	Tide Supervisor	Date 4-28-00
	WATION DIVISION CLER	K SPECIALIST	APR 28 2000
Approved By	- July Turse Ture	Dat	DISTRIBUTION BY OCD
A COPY OF THIS I	FOR MUST BE ON LOCATION DURING TANK CLEANING, REMOV	AL OF SEDIMENT OIL OR	Sente Fo

MISCELLANEOUS HYDROCARBONS, AND MUST BE PRESENTED WITH TANK BOTTOMS, SEDIMENT OIL

OR MISCELLANEOUS HYDROCARBONS AT THE TREATING PLANT TO WHICH IT IS DELIVERED.

Submit 5 copies to Appropriate District Office
DISTRICTI

<u>DISTRICTI</u> P.O.Box 1980, Hobbs, NM 88241-1980

DISTRICT II
P.O. Drawer DD, Artesia, NM 88211-0719

DISTRICT III 1000 Rio Brazza Rd, Azzac, NM 67410

State of New Mexico mergy, Minerals and Natural Resources Department

Form C-117 A Revised 4-1-91

| Transporter (2)

OIL CONSERVATION DIVISION

P.O. Box 2088

Santa Fe, New Mexico 87504-2088.

PERMIT NO. 4-22628

TANK CLE	ANING, SEDIMENT OIL REMOVAL, TRANSPORTATION	of Miscellan	NEOUS HYDROCAR	BONS AND DISPOSAL P	ERMIT
Operator or Owner_	Cherron	Address_	Eunice	· um	
Lease or Facility Nar	State A-26 Btry		Location 520		
OPERATION T	TO BE PERFORMED: Tank Gezning Sediment Oil Removal		of Miscellaneous Hydro	U.L Sec Twp Rge	
	· _	ney Me	Williams		
	Date Work to be Performed 3-3-2000		· · · · · · · · · · · · · · · · · · ·		
	TANK CLEANING DATA Tank Number EasT	Tank	Volume5	OO BBLS	
	Tank Type Welded I		Nolume Below L	oad Line <u>33</u>	. ~.
	Sediment Oil from: Pit Cellar 🔀 O	ther	•		
	MISCELLANEOUS OIL Tank Bonoms From: Pipeline Station Crude 7	Terminal Re	efinery 🏿 Oth	c.**	
	Catchings From: Gasoline Plant Gathering Lines	Salt Water D	risposal System 🛛 🗶	Other	
	Pipeline Brank Oil or Spill				
	*Other (Explain) Routine C.	leaning			
					·
	Destination (Name and Location of treating plant or other facility NOF SEDIMENT OIL BY:		ence	Roads or firewalls	Bbis.
	(Explain)	•		·	
	Location of Destruction				
	ON: (APPLICATION MAY BE MADE BY EITHER OF THE seriefy that the information above is true and complete to the best of	my knowledge and	2 1	0	
	Owner Chevron	Trans		0 01 4011	MU 2d
.	Tide Lease Operator	Addr	" West	Co Rd Hobb	<u>3 2///</u>
	Date 3-3-2000	Signa Tide_	Supervisor	Date 3-2	2-2000
IL CONSERV	Marie Planon Title	LERK SPE	CIALIST	MAR 022	000
				DISTRIBUTION BY	re@
SCELLANEOUS !	DIAMMEST BE ON LOCATION DURING TANK CLEANING HYDROCARBONS, AND MUST BE PRESENTED WITH TAN ILY HYDROCARBONS AT THE TREATING PLANT TO WHE	K BOTTOMS, SEI	DIMENT OIL	I File	

P.O.Box 1980, Hobbs, NM 88241-1980

DISTRICT II

P.O. Drawer DD, Artesia, NM 88211-0719

DISTRICT III

State of New Mexico Energy, Minerals and Natural Resources Department

Form C-117 A Revised 4-1-91

OIL CONSERVATION DIVISION

2040 Pacheco St.

1/ 14/17

Operator Transporter (2)

1000 Rio Brazos F	Rd, Azzec, NM 87410 Santa Fe, NM	8/505	PERMIT NO.	- 25 bb
	EANING, SEDIMENT OIL REMOVAL, TRANSPORTATION OF MISC	1660 Linc	oln, Suite	
Operator or Owner_		Address <u>Denver</u> (
Lease or Facility Nar	_{ame} Lottie York	Location S1	4 T17S R37E	
OPERATION T	TO BE PERFORMED: Tank Cleaning Sediment Oil Removal Transp	ortation of Miscellaneous Hyd	U.L Sec Tw	/p Rge.
	Operator or Owner Representative authorizing work Mr. Ricky	/ Anguiano		
	Date Work to be Performed March 1, 2000			
	TANK CLEANING DATA Tank Number T-1RT, T-2RT			
	Tank Type <u>Steel Welded</u> SEDIMENT OIL OR MISCELLANEOUS HYDROCARBON		v Load Line	
	Sediment Oil from: Pit Cellar Other			
	MISCELLANEOUS OIL Tank Bottoms From: Pipeline Station X Crude Terminal	Refinery :	Other*	
	Catchings From: Gasoline Plant Gathering Lines Salt	Water Disposal System [Other*	
4	Pipeline Break Oil or Spill			
<u>.</u>	*Other (Explain)			
VOLUME ANI	DESTINATION: Estimated Volume 65 Destination (Name and Location of treating plant or other facility)	(No	ume of good oil e required prior to Division app	
DESTRUCTIO	ON OF SEDIMENT OIL BY: Burning X (Explain)	Pit Disposal Us	e on Roads or firewalls	Other
	Location of Destruction	· · · · · · · · · · · · · · · · · · ·		
	Justification of Destruction			
	CION: (APPLICATION MAY BE MADE BY EITHER OF THE FOLLOW certify that the infomation above is true and complete to the best of my know			
	Owner	Transporter Macla	skey Oilfie	eld Svcs.
	Ву	Address P 10. Bo	x 580 Hobbs	s, NM 88241
	Title	Signature Mona	~ Dleve	
	Date	Tide Sales Re	pDai	<u>3/1/00</u>
OIL CONSER	EVATION DIVISION CLERK	SPECIALIST	. MAR	₀ 1 2000
Approved By	Jane Tellerson Title	- 37 LOW LION		UBUTION BY OCD
A CODY OF THE	VEORM MUST BE ON LOCATION DURING TANK CLEANING, REMOV	AT OF SEDIMENT OF OP	 -	Santa Fe
MISCELLANEOUS	IS HYDROCARBONS, AND MUST BE PRESENTED WITH TANK BOTTO	OMS, SEDIMENT OIL		File

OR MISCELLANEOUS HYDROCARBONS AT THE TREATING PLANT TO WHICH IT IS DELIVERED.

State of New Mexico Lergy, Minerals and Natural Resources Department

Form C-117 A Revised 4-1-91

Operator

Transporter (2)

P.O.Box 1980, Hobbs, NM 88241-1980

P.O. Drawer DD, Artesia, NM 88211-0719

DISTRICT III 1000 Rio Brazos Rd, Aztec, NM 87410

OIL CONSERVATION DIVISION

P.O. Box 2088

Santa Fe, New Mexico 87504-2088

PERMITINO. H-22684

TANK CLEA	ANING, SEDIMENT OIL REMOVAL, TRANSPORTATION OF MISCELLANEOUS HYDROCARBONS AND DISPOSAL PERMIT
Operator or Owner_	PHILLIPS Postro Co. Address He 6 Box 66 Loving ton MP8260
Lease or Facility Nam	10 EILLIAMS FED # 1 Location SEC 34 175 33E
OPERATION TO	U.L Sec Twp Rgc.
	Tank Cleaning Sediment Oil Removal Transportation of Miscellaneous Hydrocarbons
	Operator or Owner Representative authorizing work Rowere Took Cleaning
	Date Work to be Performed 3-27-00
	TANK CLEANING DATA Tank Number Volume 500
	Tank Type CONE WELDED Volume Below Load Line SEDIMENT OIL OR MISCELLANEOUS HYDROCARBON DATA
	Sediment Oil from: Pit Cellar Other
	MISCELLANEOUS OIL Tank Bottoms From: Pipeline Station Crude Tenninal Refinery Other
	Catchings From: Gasoline Plant Gathering Lines Salt Water Disposal System Disposal System
	Pipetine Break Oil or Spill
	*Other (Explain)
VOLUME AND	DESTINATION: Estimated Volume 95 Bbls. Field test volume of good oil Bbls. (Not required prior to Division approval) Destination (Name and Location of treating plant or other facility)
DESTRUCTION	NOF SEDIMENT OIL BY: Burning Pit Disposal Use on Roads or firewalls Other (Explain)
	Location of Destruction
	Justification of Destruction
	ON: (APPLICATION MAY BE MADE BY EITHER OF THE FOLLOWING) ertify that the infomation above is true and complete to the best of my knowledge and belief.
	Owner PHILLIPS PETER CO Transporter POOL CO
	By Don THOLA Address 323 y M. CT V 22-
	Title COMPANY REPEYSEMATIVE Signature June
	Date 3-27-00 Title Supervision Date 3-27-00
OIL CONSERV	ATION DIVISION
Approved By	uda Williams Title Cluk Specialist Date 3-27-00
,,	ORM MUST BE ON LOCATION DURING TANK CLEANING, REMOVAL OF SEDIMENT OIL OR
MISCELLANEOUS	HYDROCARBONS, AND MUST BE PRESENTED WITH TANK BOTTOMS, SEDIMENT OIL File BUS HYDROCARBONS AT THE TREATING PLANT TO WHICH IT IS DELIVERED.

OIL CONSERVATION DIVISION

P.O. Box 2088

1 Operator | Transporter (2)

IOO KIO BINK	os Kd, Aziec, Nm 6/4/0	Sama Pc, New McXi	07304-2000	PERMIT NO. H - X 2 4 2 3
TANK CI	LEANING, SEDIMENT OIL REMO	VAL, TRANSPORTATION OF	MISCELLANEOUS HYDR	OCARBONS AND DISPOSAL PERMIT
Operator or Owne	. Charles Gil	lespie	Address Po Box	8 500 W. Tex, STE 890
•	lame_WL5U#11		Location Se	8 500 W, Tex, STE 890 79702 c 33 TISS R 35E
•	e e			U.L Sec Twp Rge.
OPERATION	TO BE PERFORMED:	Sediment Oil Removal T	ransportation of Miscellaneous	llydrocarbons
	Operator or Owner Representative a	4-	4	
	Date Work to be Performed	3/1/80		
	TANK CLEANING DATA	ank Number	Volume_	
	T SEDIMENT OIL OR MISCH	Fank TypeELLANEOUS HYDROCARI		elow Load Line
	Sediment Oil from:	it Cellar Other	·	
· · · · · · · · · · · · · · · · · · ·	MISCELLANEOUS OIL Tank Bottoms From: P	ipeline Station 🔲 Crude Termir	nal Refinery	Other*
	Catchings From: Gasoline Pla	nt Gathering Lines 🗓	Salt Water Disposal System	Other*
**	Pipeline Break Oil or Spill			
	*Other (Explain)	·		
YOLUME AN	D DESTINATION: E	stimated Volume		olume of good oilBbls.
,	Destination (Name and Location of	treating plant or other facility)	,	Not required prior to Division approval)
and the Victoria		-		
DESTRUCTIO	ON OF SEDIMENT OIL BY: (Explain)		Pit Disposal U	Jse on Roads or firewalls Other
• .	Location of Destruction			
	Justification of Destruction			
	ON: (APPLICATION MAY BE M. certify that the information above is true			
•	Owner Charles &	illespie	Transporter I/W	INC
in the second	By Albert Ho	obbs'	Address Po. B	TOX 98 LOCOHILLS NM
	Tille SupT,		Signature 4	earl Parchin
• 1	Date 31100		Tide_MCR	Date 3/1/00
OIL CONSERY	ATION DIVISION		J	MAD A C MAN
Approved By 1	Tario Leter	JON Title CLER	K SPECIALIST	MAR 0 8 2000
· · · · · · · · · · · · · · · · · · ·				DISTRIBUTION BY OCD
A COPY OF THIS P	ORM MUST BE ON LOCATION DU	RING TANK CLEANING, REMO	OVAL OF SEDIMENT OIL OF	
OR MISCELLANEOUS	HYDROCARBONS, AND MUST BE US HYDROCARBONS AT THE TRE	FRESENTED WITH TANK BOT EATING PLANT TO WILICIT IT I	S DELIVERED.	Pile

+ Submit 5 capita to Appropriate District Office DISTRICT

P.O.Box 1980, Hobbs, NM 88241-1980

DISTRICT II P.O. Drawer DD, Amesia, NM 88211-0719

DISTRICT III 1000 Rio Brazos Rd, Aziec, NM 87410

State of New Mexico gy, Minerals and Natural Resources Departm

Form C-117 A ~ Revised 4-1-91

Transporter (2)

OIL CONSERVATION DIVISION

P.O. Box 2088

Santa Fe, New Mexico 87504-2088

H_22623

stor or Owner	The Wiser Oil Co	DUX 6300 RUDUS-IN III 00/41
or Facility Nam	c CMU B Battery	Location S19 T17s R33e
R ATTON TY	D BE PERFORMED:	U.L Sec Twp Rge.
20011011 10	X Tank Cleaning Sediment Oil Remove	al Transportation of Miscellaneous Hydrocarbons
	Operator or Owner Representative authorizing work	Newt Painter
	Date Work to be Performed 2-29-00	
	TANK CLEANING DATA Tank Number	Volume
	Tank Type	Volume Below Load Line
	SEDIMENT OIL OR MISCELLANEOUS HY	YDROCARBON DATA
	Sediment Oil from: Pit Cellar	Other
	MISCELLANEOUS OIL	
		Crude Terminal Refinery Duber*
	Catchings From: Gasoline Plant Gathering	Lines San Water Disposal System Other*
	Pipeline Break Oil or Spill	
	*Other(Explain)	
,		
LUME AND	DESTINATION: Estimated Volume Destination (Name and Location of treating plant or ot	(Not required prior to Division approval)
		(Not required prior to Division approval)
	Destination (Name and Location of treating plant or of S29 T21s R38e NOF SEDIMENT OIL BY: (Explain)	her facility) Parabo Inc. Burning Pit Disposal Use on Roads or firewalls O
	Destination (Name and Location of treating plant or of S29 T21s R38e N OF SEDIMENT OIL BY: (Explain) Location of Destruction	her facility) Parabo Inc. Burning Pit Disposal Use on Roads or firewalls O
TRUCTION	Destination (Name and Location of treating plant or of S29 T21s R38e N OF SEDIMENT OIL BY: (Explain) Location of Destruction Justification of Destruction	her facility) Parabo Inc. Burning Pis Disposal Use on Roads or firewalls O
TRUCTION	Destination (Name and Location of treating plant or of S29 T21s R38e N OF SEDIMENT OIL BY: (Explain) Location of Destruction	Parabo Inc. Burning Pit Disposal Use on Roads or firewalls O
TRUCTION TIFICATION I hereby on	Destination (Name and Location of treating plant or of S29 T21s R38e N OF SEDIMENT OIL BY: (Explain) Location of Destruction Justification of Destruction ON: (APPLICATION MAY BE MADE BY EITHER	Parabo Inc. Burning Pit Disposal Use on Roads or firewalls O COFTHE FOLLOWING) he best of my knowledge and belief.
TRUCTION	Destination (Name and Location of treating plant or of \$29 T21s R38e N OF SEDIMENT OIL BY: (Explain) Location of Destruction Justification of Destruction ON: (APPLICATION MAY BE MADE BY EITHER prity that the infomation above is true and complete to the owner. The Wiser Oil Co.	Parabo Inc. Burning Pit Disposal Use on Roads or firewalls O COF THE POLLOWING) he best of my knowledge and belief. Transporter Gandy Corporation
TRUCTION	Destination (Name and Location of treating plant or of \$29 T21s R38e N OF SEDIMENT OIL BY: (Explain) Location of Destruction Justification of Destruction ON: (APPLICATION MAY BE MADE BY EITHER trify that the infomation above is true and complete to the other of the Wiser Oil Co. By	Parabo Inc. Burning Pit Disposal Use on Roads or firewalls O COF THE FOLLOWING) he best of my knowledge and belief. Transporter Gandy Corporation Address Box 827 Tatum, N.M. 88267
TRUCTION CTIFICATION I hereby on	Destination (Name and Location of treating plant or of S29 T21s R38e N OF SEDIMENT OIL BY: (Explain) Location of Destruction Justification of Destruction ON: (APPLICATION MAY BE MADE BY EITHER artify that the information above is true and complete to the Council Co. By Title	Parabo Inc. Burning Pit Disposal Use on Roads or firewalls O COF THE POLLOWING) he best of my knowledge and belief. Transporter Gandy Corporation Address Box 827 Tatum, N.M. 88267 Signamre Acre Rug Blythe
TRUCTION	Destination (Name and Location of treating plant or of S29 T21s R38e NOF SEDIMENT OIL BY: (Explain) Location of Destruction Justification of Destruction ON: (APPLICATION MAY BE MADE BY EITHER truly that the infomation above is true and complete to the Council of Destruction of Destruction above is true and complete to the Council of Destruction of Destruction above is true and complete to the Council of Destruction of Destruction above is true and complete to the Council of Destruction of Des	Parabo Inc. Burning Pit Disposal Use on Roads or firewalls O COF THE FOLLOWING) he best of my knowledge and belief. Transporter Gandy Corporation Address Box 827 Tatum, N.M. 88267
TRUCTION TIFICATION I hereby on	Destination (Name and Location of treating plant or of S29 T21s R38e NOF SEDIMENT OIL BY: (Explain) Location of Destruction Justification of Destruction ON: (APPLICATION MAY BE MADE BY EITHER prily that the infomation above is true and complete to the complete to th	Parabo Inc. Burning Pit Disposal Use on Roads or firewalls O COF THE FOLLOWING) he best of my knowledge and belief. Transporter Gandy Corporation Address Box 827 Tatum, N.M. 88267 Signamre Reg Reg Blytte Title Field Supervisor Date
TRUCTION TIFICATION I hereby on	Destination (Name and Location of treating plant or of S29 T21s R38e NOF SEDIMENT OIL BY: (Explain) Location of Destruction Justification of Destruction ON: (APPLICATION MAY BE MADE BY EITHER prily that the infomation above is true and complete to the complete to th	Parabo Inc. Burning Pit Disposal Use on Roads or firewalls O COF THE POLLOWING) he best of my knowledge and belief. Transporter Gandy Corporation Address Box 827 Tatum, N.M. 88267 Signamre Acre Rug Blythe
TRUCTION TIFICATION I hereby on CONSERV. red By	Destination (Name and Location of treating plant or of S29 T21s R38e NOF SEDIMENT OIL BY: (Explain) Location of Destruction Justification of Destruction ON: (APPLICATION MAY BE MADE BY EITHER prily that the infomation above is true and complete to the complete to th	Parabo Inc. Burning Pit Disposal Use on Roads or firewalls O COF THE POLLOWING) has best of my knowledge and belief. Transporter Gandy Corporation Address Box 827 Tatum, N.M. 88267 Signature Coe Road Blytho Title Field Supervisor Date Distribution by coc EANING, REMOVAL OF SEDIMENT OIL OR Santa Fe

- Submit 5 copies to Appropriate District Office

DISTRICT I

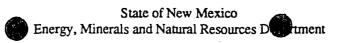
P.O.Box 1980, Hobbs, NM 88241-1980

DISTRICT II

P.O. Drawer DD, Artesia, NM 88211-0719

1000 Rio Brazos Rd, Aztec, NM 87410

DISTRICT III



Form C-117 A Revised 4-1-91

OIL CONSERVATION DIVISION

2040 Pacheco St.

Santa Fe,

NM 87505

PERMIT NO. 14-22686

Operator
Transporter (2)

TANK CLE	ANING, SEDIMENT OIL REMOVAL, TRANSPORTATION OF M	ISCELLANEOUS HYDROCARBONS	AND DISPOSAL PERMIT
Operator or Owner_	Rice Operating	Address 122 W. Taylor F	Hobbs, NM 88240
Lease or Facility Nan	neEME_M-9	Location S9 T20S	
OPERATION T	O BE PERFORMED:	U.I	Sec Twp Rge.
	Tank Cleaning Sediment Oil Removal	sportation of Miscellaneous Hydrocarbons	
	Operator or Owner Representative authorizing work Mr. Sta	n Barr	
	Date Work to be Performed 3/29/00		
	TANK CLEANING DATA Tank Number N/A	Volume 900 BE	BL
	Tank Type Redwood SEDIMENT OIL OR MISCELLANEOUS HYDROCARBO	Volume Below Load Line	N/A
	Sediment Oil from: Pit Cellar Other		
	MISCELLANEOUS OIL Tank Bottoms From: Pipeline Station Crude Terminal	Refinery Other*	
	Catchings From: Gasoline Plant Gathering Lines XX S.	alt Water Disposal System 🔲 Oth	er*
	Pipeline Break Oil or Spill		
	*Other(Explain)		
	Destination (Name and Location of treating plant or other facility)		to Division approval)
DESTRUCTION	NOF SEDIMENT OIL BY: Burning [(Explain)	Pit Disposal Use on Roads	or firewalls Other
	Location of Destruction		
	Justification of Destruction	·	
	ON: (APPLICATION MAY BE MADE BY EITHER OF THE FOLLO	•	· · · · · · · · · · · · · · · · · · ·
	Owner	Transporter Maclaskey C	Dilfield Svcs.
	Ву	Address P.O. Box 580	Hobbs, NM_88241
	Title	Signature Hours	Rend
	Date	Tide Sales Rep	Date3/29/00
OIL CONSERV	ATION DIVISION	N CDECIALIST	MAR 29 2000
Approved By	Jai tellesson Title CLER	K SPECIALIST Date	DISTRIBUTION BY OCD
MISCELLANEOUS F	RM MUST BE ON LOCATION DURING TANK CLEANING, REMO HYDROCARBONS, AND MUST BE PRESENTED WITH TANK BOT US HYDROCARBONS AT THE TREATING PLANT TO WHICH IT IS	TOMS, SEDIMENT OIL	Santa Fe File

+ Submit 5 espire to Appropriate District Office

DISTRICTI P.O.Box 1980, Hobbs, NM 88241-1980

DISTRICT II

P.O. Drawer DD, Anesia, NM 88211-0719

DISTRICT III 1000 Rio Brazos Rd. Aziec, NM 87410

State of New Mexico ry, Minerals and Natural Resources Departm

Porm C-117 A " Revised 4-1-91

Transporter (2)

OIL CONSERVATION DIVISION

P.O. Box 2088 Santa Fe, New Mexico 87504-2088

PERMIT NO.

TANK CLEANING, SEDIMENT OIL REMOVAL. TRANSPORTATION OF MISCELLANEOUS HYDROCARBONS AND DISPOSAL PERMIT Address Box 1708 Hobbs N. M. 88241 Operator or Owner Lynx Petroleum Location S15 T17s R32e Lease or Facility Name Fed. # 1 U.L. - Sec. - Twp. - Rge. OPERATION TO BE PERFORMED: Tank Cleaning Sediment Oil Removal Transportation of Miscellaneous Hydrocarbons Operator or Owner Representative authorizing work Ken 2 - 16 - 00Date Work to be Performed TANK CLEANING DATA Tank Number_ Volume Volume Below Load Line____ Tank Type, SEDIMENT OIL OR MISCELLANEOUS HYDROCARBON DATA Cellar Other Sediment Oil from: ∏ Più MISCELLANEOUS OIL Pipeline Station Crude Terminal Refinery Other* Tank Bottoms From: Catchings From: Gasoline Plant Gasoline Plant Sah Water Disposal System Pipeline Break Oil or Spill *Other (Explain) **VOLUME AND DESTINATION:** Field test volume of good oil 100% BS & Bbls. Estimated Volume __60 Bbls. (Not required prior to Division approvel) Parabo Inc. Destination (Name and Location of treating plant or other facility) S29 T21s R38e DESTRUCTION OF SEDIMENT OIL BY: Burning Pit Disposal Use on Roads or firewalls Other (Explain)_ Location of Destruction Justification of Destruction verbal- Chris CERTIFICATION: (APPLICATION MAY BE MADE BY EITHER OF THE FOLLOWING) I hereby carrify that the information above is true and complete to the best of my knowledge and belief. Transporter Gandy Corporation Owner Lynx Petroleum Box 827 Tatum, N.M. 88267 Tide Field Supervisor OIL CONSERVATION DIVISION Sable Fe A COPY OF THIS FORM MUST BE ON LOCATION DURING TANK CLEANING, REMOVAL OF SEDIMENT OIL OR MISCELLANEOUS HYDROCARBONS, AND MUST BE PRESENTED WITH TANK BOTTOMS, SEDIMENT OIL File OR MISCELLANEOUS HYDROCARBONS AT THE TREATING PLANT TO WHICH IT IS DELIVERED. Operator

Ø 01

Districti DISTRICTI P.O.Box 1980, Hobbs, NM \$8241-1980

P.O. Drawer DD, Areceia, NM \$8211-0719

1000 Rie Berms Rd, Asser, NM 87410

DISTRICTIII

Er.

State of New Mexico
Minerals and Natural Resources Department



Porm C-117 A ~ Revised 4-1-91

OIL CONSERVATION DIVISION

P.O. Box 2088

Santa Pe, New Mexico 87504-2088

PERMIT NO. 4-22640

Transporter (2)

TANK CLEANING, SEDIMENT OIL REMOVAL, TRANSPORTATION OF MISCELLANEOUS HYDROCARBONS AND DISPOSAL PERMIT Teex.79701 Address 3300 N A Bld.2 St.104 Midland case or Facility Name St. 23-26 Battery Location S26 S14s_R32e U.L . Sec. - Twp. . Rge. PERATION TO BE PERFORMED: Tesk Cleaning Sottlesens Oil Removal Street on Miscellaneous Hydrocurbens Operator or Owner Representative authorizing work Danny Date Work to be Performed 3-2-00 TANK CLEANING DATA Tenk Number Tank Type Volume Below Load Line SEDIMENT OIL OR MISCELLANEOUS HYDROCARBON DATA Sodiment Oil Iron: Pit Celler Doher MISCELLANEOUS OIL Pepelian Seguina Crade Terrahyal Religiony Tank Bottoms From: Other* Cotchings From: Gasoline Flam C Outhering Lines G Sale Water Disputal System G Ohane Ohane Pineline Break Oil or Spill *Other (Explain)_ **OLUME AND DESTINATION:** Field test volume of good ail 809 RSEWADLE Estimated Volume 7.0 Bbls. Distanced wire to Division on Destination (Name and Location of vesting plant or other facility). Sundance Services S29 T21s R38e **LESTRUCTION OF SEDIMENT OIL BY:** Bumba Disposal Use on Roads or firewalls Other (Pretain) Locaion of Description_ Justification of Descriction ERTIFICATION: (APPLICATION MAY BE MADE BY EITHER OF THE POLLOWING) yerbal Johnnie I havely certify that the information above is true and complies to the best of my knowledge and belief. Trasporer Gandy Corporation Ome Midland Opr. Address Box 827 Tatum, N.M. 88267 Title Field Supervisor Date IL CONSERVATION DIVISION MAR 0 9 2000 TLE CLERK SPECIALIST DISTRUMUTION BY CICD Senie Fe COPY OF THIS PORM MUST BE ON LOCATION DURING TANK CLEANING, REMOVAL OF SEDIMENT OIL OR ESCELLANEOUS HYDROCARBONS, AND MUST BE PRESENTED WITH TANK BOTTOMS, SEDDMENT OIL W11-R MISCELLANEOUS HYDROCARBONS AT THE TREATING PLANT TO WHICH IT IS DELIVERED.

Submit 5 copies to Appropriate District Office
DISTRICT I
P.O.Box 1980, Hobbs, NM 88241-1980
DISTRICT II
P.O. Drawer DD, Ariesia, NM 88211-0719

DISTRICT III 1000 Rio Brazos Rd, Azizc, NM 87410 State of New Mexico
Energy, Minerals and Natural Resources Department

Form C-117 A Revised 4-1-91

1 Transporter (2)

OIL CONSERVATION DIVISION

P.O. Box 2088

Santa Fc, New Mexico 87504-2088

PERMIT NO. # 22/55

	CONOCO INC	Address PO				
	= SOUTH EUNICH (WIT				,	
			2001 <u>-</u>	U.L - :	Sca - Twp Rga	
OPERATION :	IO BE PERFORMED: Tank Cleaning Sediment Oil Removal	Transponation of Mis	cellaneous Hyd	ದಾದಾರ್ಥ		
	Operator or Owner Representative authorizing work Lobe	-+ BryaLl	40			
	Date Work to be Performed 3-9-00			·		
	TANK CLEANING DATA Tank Number 8542	-	Volume 50	0	,	
	Tank Type WELDED F SEDIMENT OIL OR MISCELLANEOUS HYDROCA		Volume Below	Load Line		
	Sediment Oil from: Pit Cellar Oth	ier				
	MISCELLANEOUS OIL Tank Bottoms From: Pipeline Station Crude Te	erminal 🔲 Refinery	. 🗆 c)ther•		
	Catchings From: Gasoline Plant Gathering Lines	Salt Water Disposal	1 System	Other		
	Pipeline Break Oil or Spill					
	*Other (Explain)					
	Descination (Name and Location of treating plant or other facility	, Sundan		required prior to Di	vision approval)	
DESTRUCTIO	ON OF SEDIMENT OIL BY: Burning	Pit Disposal	I Use	on Roads or fis	rewalls 🗍	Other
	(Explain)					• • •
	Location of Destruction			· · · · · · · · · · · · · · · · · ·		
	Justification of Destruction					
	ION: (APPLICATION MAY BE MADE BY EITHER OF THE F certify that the information above is true and complete to the best of n		•			
	Owner CONOCO INC	Transponer_	100/C	MAGMC	<u> </u>	
į	By Robert RRITALBA	Address ?	0, 52	208,1	topps N.W.	8824
•	Tide COMPANY Rep.	Signature	<u> Zieen</u>	ar y		
	Date 3-9-00	Tide Fiel	1d Suler	100-	_Date 3/9/200	10
IL CONSERV	VATION DIVISION,					
sproved By	Jail tellision Title CLI	ERK SPECIAL	IST	Date	MAR 1 3 200	
:SCELLANEOUS	ORM MUST BE ON LOCATION DURING TANK CLEANING, F HYDROCARBONS, AND MUST BE PRESENTED WITH TANK OUS HYDROCARBONS AT THE TREATING PLANT TO WHICH	BOTTOMS, SEDIMEN			Sama Fe	

Submit 5 copies to Appropriate District Office
DISTRICTI

P.O.Box 1980, Hobbs, NM 88241-1980

DISTRICT II
P.O. Drawer DD, Ameria, NM 88211-0719

DISTRICT III 1000 Rio Brazos Rd, Azzec, NM 57410

State of New Mexico Energy, Minerals and Natural Resources Department

Form C-117 A Revised 4-1-91

OIL CONSERVATION DIVISION

P.O. Box 2088

Santa Fe, New Mexico 87504-2088

PERMIT NO. 4-22657

1 Transporter (2)

	NING, SEDIMENT		VAL, TRANS	PORTATION O						
Operator or Owner Lease or Facility Nam	CONOC State		NO B	Try			Co. Rd 517-T2		665 NI 36E	<u>n</u>
OPERATION TO	BE PERFORM	ED:	Sediment Oil R			of Miscellancous	U.L.	- Scz Twp.		
	Operator or Owner R	.ಫಾಣವಾಡುಬ್ಬ್	authorizing wo	* Robe	ert BI	ijalba				
	Date Work to be Perf	omed	3-15-a	2000						
	TANK CLEAN	NG DATA	Tank Number_	East and	WesT	Volume_	500 B	BU		
	SEDIMENT OF			leided F		ten Volume B	elow Load Line_	33		
	Sediment Oil from:		Pit 🗌 C	ellar 🛛 Other	•					
	MISCELLANEO Tank Bozoms From		Pipeline Scation	n 🔲 Crude Terr	ninal = R	elinery 🔀	Other*			
	Catchings From: [Gasoline Pl	iant 🗌 Gati	hering Lines [] Salt Water I	Disposal System	Othe:	<u>,</u>		
	Pipeline Break Oil o	or Spill 🔲		a .						
	*Other (Explain)	<u></u>		Koutine	Clear	ring				
DESTRUCTION			·	Burning		Disposal [Service: Use on Roads or		Other	
• .	(Explain) Location of Destruct	·								
·	Justification of Destr									
ERTIFICATIO	ON: (APPLICATION OF THE CONTROL OF T	ON MAY BE	rue and comple		knowledge and	! belief. rponer_ <i>Poo</i>	/ Co o	of Tex	cas Hobbs 1	
	Tide Compo	-200C	ep.		Signs	Supervis	dy Da	ris	3-15-00	
IL CONSERVA	Jane L	elen	gu	Title CLEF	RK SPEC	IALIST	Date	MAR 1		
COPY OF THIS FO	YDROCARBONS.	AND MUST	BE PRESENTE	ED WITH TANK I	BOTTOMS, SE	DIMENTOIL	OR	I Same		

Submit 5 copies to Appropriate District Office

DISTRICT I

P.O.Box 1980, Hobbs, NM 88241-1980

DISTRICT II

P.O. Drawer DD, Artesia, NM 88211-0719

DISTRICT III 1000 Rio Brazos Rd, Aziec, NM 87410

State of New Mexico Energy, Minerals and Natural Resources Department

Form C-117 A Revised 4-1-91

Operator

OIL CONSERVATION DIVISION

P.O. Box 2088 Santa Fe, New Mexico 87504-2088

87504-2088 PERMIT NO. #- 22605

TANK CLEA	NING, SEDIMENT OIL REMOVAL, TRANSPORTA	TION OF MISCELLANEOU	JS HYDROCARBONS A	ND DISPOSAL PERMIT
Operator or Owner_	Conoco	Address / 0	Desta Drive	Suite 1000 Midlar
Lease or Facility Name	~ ~ ^ ~ .		cation 7375 20	SR 38 E 1300 SNL 1150 Sec Twp Rge.
OPERATION TO	BE PERFORMED: Tank Cleaning Sediment Oil Removal	Transportation of Mis		Sec Twp Rge.
	Operator or Owner Representative authorizing work			
6	Date Work to be Performed 02/24/00			
;	TANK CLEANING DATA Tank Number		Volume	
2	Tank Type SEDIMENT OIL OR MISCELLANEOUS HYDI	ROCARBON DATA	Volume Below Load Line_	
S	Sediment Oil from: Pit 🗌 Cellar	Other		
	MISCELLANEOUS OIL 'ank Bottoms From: Pipeline Station Cre	ide Terminal 🔲 Refinery	Other*	
C	atchings From: Gasoline Plant Gathering Lin	es 🔲 Salt Water Disposa	d System 🕱 Othe	r*
р	ipeline Break Oil or Spill			
•	Other (Explain) Water base Mu	1- wooko	ut - 4ti	rucks
VOLUME AND D	ESTINATION: Estimated Volume Line estination (Name and Location of treating plant or other f	\sim 1	Field test volume of good o (Not required prior to	
	OF SEDIMENT OIL BY: Bur	ning Pit Disposa	Use on Roads or	firewalls Other
L	ocation of Destruction			
Ju	stification of Destruction	·		
	(APPLICATION MAY BE MADE BY EITHER OF fy that the infomation above is true and complete to the be		f. ()	
0	wner	Transporter	Kapid Ivan	isport
B	7	Address	P.O. Drawer	H
Ti	de	Signature_	Chanado	
Da	ale van Oracial Bill	Tide Se	forty Coordinal	on Date 02/24/00
IL CONSERVAT				MAD on gons
pproved By Man	ie Peterson Tile	CLERK SPECIA	LIST Date	MAR 02 2000
ISCELLANEOUS HY	M MUST BE ON LOCATION DURING TANK CLEAN DROCARBONS, AND MUST BE PRESENTED WITH HYDROCARBONS AT THE TREATING PLANT TO V	rank bottom <mark>s,</mark> sedimei		Santa Fe File

- Submit 5 copies to Appropriate District Office

DISTRICT

P.O.Box 1980, Hobbs, NM 88241-1980

DISTRICT II

P.O. Drawer DD, Artesia, NM 88211-0719

DISTRICT III
1000 Rio Brazos Rd, Azzec, NM 87410

State of New Mexico Energy, Minerals and Natural Resources Department

Form C-117 A Revised 4-1-91

OIL CONSERVATION DIVISION

P.O. Box 2088

Santa Fe. New Mexico 87504-2088

DEPART NO H-22594

1000100010001100	,,,,,,,,,,,,,,,,,,,,,,,,,,,,,,,,,,,,,,,			i tott ivionio	0,30 , 2000	PERO	инт NO. <u></u>	
TANK CLEA	NING, SEDIMEN	IT OIL REMOVA	L, TRANSPOR	RTATION OF A	AISCELLANEOUS !	HYDROCARBON	S AND DISPOSA	AL PERMIT
Operator or Owner	Texland Pe	troloum Inc.	50 The	ten ton	Address_500 7/	brockmorton	50/t = 3100	Ft. Worth 7610
Lease or Facility Name	Hobbs La	1c 5 k	Holt &	Btry	Location	on	2-175-	- 37E
OP ERATION TO	Tank (Icaning Sca		val 🔲 Tra	ansportation of Miscel	laneous Hydrocarbo	ns	
		-			Tackson			
	Date Work to be Pe	rformed	7-15-00)			· · · · · · · · · · · · · · · · · · ·	
	TANK CLEAN	ING DATA TA	nk Number 7	14005/2	126 v	olume		
	SEDIMENT O	TA IL OR MISCEI	nk Type LANEOUS H	YDROCARB	ON DATA	olume Below Load L	ine <u>25</u>	
	Sediment Oil from	n: 📋 Pit	Cellar	Other				
	MISCELLANE Tank Bottoms Fro		celine Station	Crude Termin	al Refinery	Other*		,
	Catchings From:	Gasoline Plan	t 🗌 Gatherin	g Lines 🔲	Salt Water Disposal S	System 🗌	Other*	
	Pipeline Break Oi	l or Spill 🔲						
	Other (Explain)_							
YOLUME AND		ne and Location of	timated Volume		Sundance	eld test volume of go (Not required p	prior to Division approval	
DESTRUCTION		NT OIL BY:		Burning	Pit Disposal	Use on Ros	ids or firewalls	Other
	Location of Destru	ration						
	Justification of De	struction				·	****	
CERTIFICATIO					LOWING) nowledge and belief.			
	Owner			 	Transporter_	Zia Transf	ports, Ine	
1	Ву				Address	P.O. Box	5/3 Hos	lls NM 8824
•	Tide				Signature Z	- Wallace	<u> </u>	
	Date				Title Mo	nager	Date_	1-15-00
OIL CONSERYA	ATION DIVIS	ION			• • • • • • • • • • • • • • • • • • • •			
Amenived By Hala	4 W.W.	int		Title		Da	FEB 15%	<i>ַטטט</i>
THE TOTAL BY ALCOHOL	J							TION BY OCD
COPY OF THIS FO	RM MUST BE O	N LOCATION DL	RING TANK CI	EANING, REM	IOVAL OF SEDIME	NT OIL OR	San	ia Pe

MISCELLANEOUS HYDROCARBONS, AND MUST BE PRESENTED WITH TANK BOTTOMS, SEDIMENT OIL

+ Submit 5 copies to Appropriate District Office **DISTRICT I** P.O.Box 1980, Hobbs, NM 88241-1980 DISTRICT II

P.O. Drawer DD, Artesia, NM 88211-0719

1000 Rio Brazos Rd, Aztec, NM 87410

DISTRICT III

State of New Mexico Energy, Minerals and Natural Resources Department

Form C-117 A Revised 4-1-91

Transporter (2)

OIL CONSERVATION DIVISION

2040 Pacheco St.

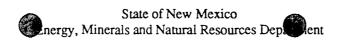
Santa Fe, NM 87505 PERMIT NO. 4-22597

TANK CLEAR	NING, SEDIMENT OIL REMOVAL, TRANSPORTATION OF MISC	CELLANE	EOUS HYDR	ROCARBONS AND) DISPOSAL PE	RMIT
Operator or Owner	Rice Operating	Address 1	22 W.	Taylor Hob	obs, NM 8	8240
Lease or Facility Name	EME SWD Well K-33		Location	S33 T19S	R37E	
	BE PERFORMED: XX Tank Cleaning Sediment Oil Removal Transpo		Miscellaneou	U.L S is Hydrocarbons	Sec Twp Rge.	
•	Date Work to be Performed February 23, 2000					
	TANK CLEANING DATA Tank Number N/A		Volume_	500BBL		
	Tank Type Redwood SEDIMENT OIL OR MISCELLANEOUS HYDROCARBON	DATA	Volume l	Below Load Line	33 BBLS	
,	Sediment Oil from: Pit Cellar Other					
	MISCELLANEOUS OIL Tank Bottoms From: Pipeline Station Crude Terminal	☐ Refi	inery [Other*		
	Catchings From: Gasoline Plant Gathering Lines Salt	Water Dis	posal System	Other*		
	Pipeline Break Oil or Spill					
	*Other (Explain)					
						
	DESTINATION: Estimated Volume 100 Destination (Name and Location of treating plant or other facility)	_Bbls. Sunda		t volume of good oil (Not required prior to Diervices		_Bbls.
	OF SEDIMENT OIL BY: Burning	Pit Dis	sposal [Use on Roads or fi	rewalls	Other
	Location of Destruction					
	Justification of Destruction			· · · · · · · · · · · · · · · · · · ·		
	<u>ON</u> : (APPLICATION MAY BE MADE BY EITHER OF THE FOLLOW ritify that the information above is true and complete to the best of my know.		belief.			
	Owner	Transp	oner Mac	laskey Oi	lfield Sv	cs.
	Ву	Addres	ss P.O.	Box 580 H	obbs, NM	88241
	Tide	Signati	ure 1	zing & L	sel-	
	Date	Title_	Sales	Rep	Date2/2	2/00
OIL CONSERVA Approved By	ATION DIVISION Jarie Felenson Title CLERK	K SPE	ECIALIS	5 T Date	FEB 22	
MISCELLANEOUS H	ORM MUST BE ON LOCATION DURING TANK CLEANING, REMOVE HYDROCARBONS, AND MUST BE PRESENTED WITH TANK BOTTO US HYDROCARBONS AT THE TREATING PLANT TO WHICH IT IS I	OMS, SED	IMENT OIL		Santa Fe File Operator	(0CD

- Submit 5 copies to Appropriate District Office <u>DISTRICT I</u> P.O.Box 1980, Hobbs, NM 88241-1980 **DISTRICT II** P.O. Drawer DD, Artesia, NM 88211-0719

1000 Rio Brazos Rd, Aztec, NM 87410

DISTRICT III



Form C-117 A Revised 4-1-91

OIL CONSERVATION DIVISION

2040 Pacheco St. Santa Fe,

NM 87505

TANK CLEANING, SEDIMENT OIL REMOVAL, TRANSPORTATION OF MISCELLANEOUS HYDROCARBONS AND DISPOSAL PERMIT

Operator or Owner	Rice Operating	Address_122 W. Taylor	Hobbs, NM 88240
Lease or Facility Nam	ne EME System I-l	Location S1	T20S R36E
	O BE PERFORMED:		U.L Sec Twp Rge.
	Operator or Owner Representative authorizing work Mr. St	an Barr	
	Date Work to be Performed February 10, 200		
	TANK CLEANING DATA Tank Number	Volume	
	Tank Type Redwood SEDIMENT OIL OR MISCELLANEOUS HYDROCARI	Volume Below Load L	ine
	Sediment Oil from: Pit Cellar Other		
	MISCELLANEOUS OIL Tank Bottoms From: Pipeline Station Crude Termin	nal Refinery Dther*	
	Catchings From: Gasoline Plant Gathering Lines	Salt Water Disposal System	Other*
	Pipeline Break Oil or Spill		
	*Other (Explain)		
VOLUME AND	DESTINATION: Estimated Volume 260 Destination (Name and Location of treating plant or other facility)		ood oilBbls. exior to Division approval)
DESTRUCTIO	N OF SEDIMENT OIL BY: Burning (Explain)	Pit Disposal Use on Ro	ads or firewalls Other
	Location of Destruction		
	Justification of Destruction		
	ON: (APPLICATION MAY BE MADE BY EITHER OF THE FOI tertify that the infomation above is true and complete to the best of my		
	Owner	Transporter Maclaskey	Oilfield Svcs.
	Ву	Address P.O. Box 58	30 Hobbs, NM 88241
	Title	_ Signature	<u>*</u>
	Date	Sales Rep	Date 2/10/00
	Taxi + Ilbrion Title CLE	RK SPECIALIST	FEB 1 1 2000
MISCELLANEOUS	ORM MUST BE ON LOCATION DURING TANK CLEANING, REI HYDROCARBONS, AND MUST BE PRESENTED WITH TANK B DUS HYDROCARBONS AT THE TREATING PLANT TO WHICH I	OTTOMS, SEDIMENT OIL	Santa Pe File Operator Transporter (2)

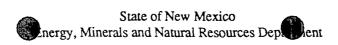
- Submit 5 copies to Appropriate District Office

DISTRICT I
P.O.Box 1980, Hobbs, NM 88241-1980

DISTRICT II
P.O. Drawer DD, Artesia, NM 88211-0719

1000 Rio Brazos Rd, Aztec, NM 87410

DISTRICT III



Form C-117 A Revised 4-1-91

OIL CONSERVATION DIVISION

2040 Pacheco St.

Santa Fe, NM 87505

PERMIT NO. # 2255 7

Operator
Transporter (2)

TANK CLEAN	NING, SEDIMENT OIL REMOVAL, TRANSPORTATION	OF MISCELLANEOUS HYDROCARBON	IS AND DISPOSAL PERMIT
Operator or Owner	RICE OPERATING	Address 122 W. TAYLOR	HDBBS. NM 88240
Lease or Facility Name	EME I-1	Location S1	TZOS R36E
OPERATION TO	BE PERFORMED:		U.L Sec Twp Rge.
	Tank Cleaning Sediment Oil Removal		ons
•	Operator or Owner Representative authorizing work 574	BARR	· · · · · · · · · · · · · · · · · · ·
1	Date Work to be Performed FEBRUARY 8,	2000	
	TANK CLEANING DATA Tank Number U/A	Volume 90	OASL
	Tank Type <u>REA w 00/)</u> SEDIMENT OIL OR MISCELLANEOUS HYDROC	Volume Below Load I	ine
;	Sediment Oil from: Pit Cellar O	ther	
	MISCELLANEOUS OIL Tank Bottoms From: Pipeline Station Crude	Terminal Refinery Dther*	
(Catchings From: Gasoline Plant Gathering Lines	X Salt Water Disposal System	Other*
1	Pipeline Break Oil or Spill		
,	*Other (Explain)		

VOLUME AND		Bbls. Field test volume of g	ood oil Bbls.
	•	(Not required	prior to Division approval)
	Destination (Name and Location of treating plant or other facil		.KVICES
	Smiles EAST OF EUNICE D. M.		
	OF SEDIMENT OIL BY: Burning (Explain)	g Pit Disposal Use on Ro	ads or firewalls Other
1	Location of Destruction		
:	Justification of Destruction		
	N: (APPLICATION MAY BE MADE BY EITHER OF THE		
•	Owner	Transporter_MACLASKE	YOILFIELD SVCS.
1	Ву	Address <u>P.O. BOX 580</u>	HOBBS NM 88241
•	Tide	Signature Houry	D. Reco
]	Date	Title SALES REP	Date Z-8-00
OIL CONSERVA	ATION DIVISION		
γ	7 / / /	THE COTOM LOT	FEB 0 8 2000
Approved By / /	Tile Tile	FRK SPECIALIST D	DISTRIBUTION BY OCD
	RMMUST BE ON LOCATION DURING TANK CLEANING LYDROCARBONS, AND MUST BE PRESENTED WITH TA		Santa Fo

OR MISCELLANEOUS HYDROCARBONS AT THE TREATING PLANT TO WHICH IT IS DELIVERED.

Submit 5 copies to Appropriate District Office
DISTRICT1
P.O.Box 1980, Hobbs, NM 88241-1980

P.O. Drawer DD, Artesia, NM 88211-0719

1000 Rio Brazos Rd, Azzec, NM 87410

DISTRICTI

DISTRICTION

go Corr

State of New Mexico Energy, Minerals and Natural Resources Department

Form C-117 A Revised 4-1-91

1 Transporter (2)

OIL CONSERVATION DIVISION

P.O. Box 2088

Santa Fe, New Mexico 87504-2088

PERMIT NO. 4, 2258 7

TANK CLE	ANING, SEDIMENT OIL REMOVAL, TRANSPORTATION	OF MISCELLANEOUS HYDROCARBONS AND DIS	POSAL PERMIT
Operator or Owner_	Chevron	Address Eunice W. M.	· .
Lease or Facility Nar	Monument 36 State	Location <u>536 - 7185 - 1</u>	
OPERATION T	O BE PERFORMED: Tank Cleaning Sediment Oil Removal [U.L Sec Transportation of Miscellaneous Hydrocarbons	Γwp Rge.
e e	Operator or Owner Representative authorizing work	ve Gombar	
	Date Work to be Performed 2-16-2000		
	TANK CLEANING DATA Tank Number 2	Volume 500 RBLS	
	Tank Type Welded SEDIMENT OIL OR MISCELLANEOUS HYDROG		
•	Sediment Oil from: Pit Cellar 🔀 O	ther	
	MISCELLANEOUS OIL. Tank Bottoms From: Pipeline Station Crude	Terminal Refinery 🛭 Other	
	Catchings From: Gasoline Plant Gathering Lines	Salt Water Disposal System 🔀 Other	
	Pipeline Break Oil or Spill		
	*Other (Explain) Koutine C	leaning	
	Destination (Name and Location of treating plant or other facilities	ity) Choc required prior to Division a	
<u>JESTRUCTIO</u>	N OF SEDIMENT OIL BY: Burning (Explain)	g Pit Disposal Use on Roads or firewall:	S Other
·	Location of Destruction		
	Justification of Destruction		
I hereby e	CN: (APPLICATION MAY BE MADE BY EITHER OF THE errify that the information above is true and complete to the best of Owner Chevron By Dave Gombal Title Company Representative Date Feb 16-2000	I my knowledge and belief. Transponer POO Trucking Address 3221 West Co Rd Signature Randy David Title Supervisor David	106hs NN 11 2-16-2008
IL CONSERY	ATION DIVISION CL	ERK SPECIALIST FEB 1	7 2000
SCELLANEOUS !	DRMMUST BE ON LOCATION DURING TANK CLEANING HYDROCARBONS, AND MUST BE PRESENTED WITH TAN US HYDROCARBONS AT THE TREATING PLANT TO WILL	REMOVAL OF SEDIMENT OIL OR K BOTTOMS, SEDIMENT OIL CHIT IS DELIVERED.	Samia Fe File Overage:

- Submit 5 expire to Appropriate District Office DISTRICT I P.O.Box 1980, Hobbs, NM 88241-1980 DISTRICT II P.O. Drawer DD, Artesia, NM 88211-0719

1000 Rio Brazos Rd, Azuec, NM \$7410

DISTRICTIO

State of New Mexico
Eigy, Minerals and Natural Resources Department

Form C-117 A ~ Revised 4-1-91

Transporter (2)

OIL CONSERVATION DIVISION

P.O. Box 2088

Santa Fe, New Mexico 87504-2088

niens om sto	4	112	-/-/
PERMIT NO.	Π-	113	کک

	Lynx Petroleum	Clnslt.			
Lease or Facility Nan	B. LEE State		Loca	uion S7 T18s R	
OPERATION TO	O BE PERFORMED:			U.L.	- Sec Twp Rgs.
		ment Oil Removal	Transportation of Miss	cellaneous Hydrocarbons	
	Operator or Owner Representative author	orizing work Don	Harmon		
	Date Work to be Performed	2-3-00			
	TANK CLEANING DATA Tank	: Number		Volume	
	Tank SEDIMENT OIL OR MISCELL	Typo ANEOUS HYDROC		Volume Below Load Line_	
	Sediment Oil from: Pit	Cellar O	her		٠.,
	MISCELLANEOUS OIL Tank Bottoms From: Pipel	line Station Crude T	cminal Refinery	Other*	
	Catchings From: Gasoline Plant	Oathering Lines	Salt Water Disposa	l System 🔲 Othe	up b
	Pipeline Break Oil or Spill				•
	*Other (Explain)				
	• ,				
VOLUME ANI	DESTINATION: Entire Destination (Name and Location of tree \$29 T21s R38		Paraho	(Not required prior to	ail 100% BS&WBbis.
		· · · · · · · · · · · · · · · · · · ·			
DESTRUCTIO	N OF SEDIMENT OIL BY: (Explain)	☐ Burning	Pit Disposa	Use on Roads o	firewalls Other
DESTRUCTIO	N OF SEDIMENT OIL BY:		-		r firewalls Other
DESTRUCTIO	N OF SEDIMENT OIL BY: (Explain)		-		r firewalls Other
ERTIFICATI	N OF SEDIMENT OIL BY: (Explain) Location of Destruction	de by either of the	POLLOWING)		r firewalls Dune:
ERTIFICATION	N OF SEDIMENT OIL BY: (Explain) Location of Destruction Justification of Destruction ON: (APPLICATION MAY BE MAI	DR BY EITHER OF THE	FOLLOWING) my knowledge and belief	: Gandy Corpor	ation
CERTIFICATION	N OF SEDIMENT OIL BY: (Explain) Location of Destruction Justification of Destruction ON: (APPLICATION MAY BE MAI strify that the infomation above is true as Owner Lynx Petroleu	DR BY EITHER OF THE	FOLLOWING) my knowledge and belief		ation
CERTIFICATION	N OF SEDIMENT OIL BY: (Explain) Location of Destruction Justification of Destruction ON: (APPLICATION MAY BE MAI strify that the information above is true as	DR BY EITHER OF THE	FOLLOWING) my knowledge and belief Transposter Address_B	Gandy Corpor	ation
CERTIFICATION	N OF SEDIMENT OIL BY: (Explain) Location of Destruction Justification of Destruction ON: (APPLICATION MAY BE MAI strify that the infomation above is true as Owner Lynx Petroleu By	DR BY EITHER OF THE	FOLLOWING) my knowledge and belief Transponer Address Signamre	: Gandy Corpor	ation ,N.M. 88267 Blytke
CERTIFICATION I hereby o	N OF SEDIMENT OIL BY: (Explain) Location of Destruction Justification of Destruction ON: (APPLICATION MAY BE MAI entify that the information above is true as Owner Lynx Petroleu By Title Date	DR BY EITHER OF THE	FOLLOWING) my knowledge and belief Transponer Address Signamre	Gandy Corpor ox 827 Tatum	ation ,N.M. 88267 Blythe
ERTIFICATION Interests of the conservation of	N OF SEDIMENT OIL BY: (Explain) Location of Destruction Justification of Destruction ON: (APPLICATION MAY BE MAI entify that the information above is true as Owner Lynx Petroleu By Title	DR BY EITHER OF THE	FOLLOWING) my knowledge and belief Transponer Address Signamre	Gandy Corpor ox 827 Tatum Lee Roy ld Superviso	ation , N.M. 88267 Blythe r Date
CERTIFICATION I hereby o	N OF SEDIMENT OIL BY: (Explain) Location of Destruction Justification of Destruction ON: (APPLICATION MAY BE MAI trify that the infomation above is true as Owner Lynx Petroleu By Title Date ATTON DIVISION	DR BY EITHER OF THE	FOLLOWING) my knowledge and belief Transponer Address Signamre	Gandy Corpor ox 827 Tatum	ation , N.M. 88267 Blythe r Date
ERTIFICATION I bereby of the CONSERV	N OF SEDIMENT OIL BY: (Explain) Location of Destruction Justification of Destruction ON: (APPLICATION MAY BE MAI trify that the infomation above is true as Owner Lynx Petroleu By Title Date ATTON DIVISION	DE BY EITHER OF THE and complete to the best of the Consit. Title	FOLLOWING) my knowledge and belief Transporter Address Signamre Title Fie Leck Special REMOVAL OF SEDIME	Gandy Corpor ox 827 Tatum Lee Roy ld Superviso Let Date INTOIL OR	ation , N.M. 88267 Blythe r Date 2/16/00

Submit 5 copies to Appropriate District Office

DISTRICT I
P.O.Box 1980, Hobbs, NM 88241-1980

P.O. Drawer DD, Artesia, NM 88211-0719

1000 Rio Brazos Rd, Aztec, NM 87410

DISTRICT II

DISTRICT III

State of New Mexico Energy, Minerals and Natural Resources Department

Form C-117 A Revised 4-1-91

Operator
Transporter (2)

OIL CONSERVATION DIVISION

2040 Pacheco St.

Santa Fe, NM 87505

PERMIT NO. <u>H</u>-22533

TANK CLEANING, SEDIMENT OIL REMOVAL, TRANSPORTATION OF MISCELLANEOUS HYDROCARBONS AND DISPOSAL PERMIT
Operator or Owner ALLIANCE CORP. Address P.O. BOX 1378 HOBBS, NM 88241
Lease or Facility Name STATE AJ Location S33 T18S R36E
U.L Sec Twp Rge. OPERATION TO BE PERFORMED: Tank Cleaning Sediment Oil Removal Transportation of Miscellaneous Hydrocarbons
Operator or Owner Representative authorizing work ROBERT LASTON
Date Work to be Performed JAN 28-2000
TANK CLEANING DATA Tank Number Volume 500 BB L5
Tank Type <u>STEEL WELDED</u> Volume Below Load Line SEDIMENT OIL OR MISCELLANEOUS HYDROCARBON DATA
Sediment Oil from: Pit Cellar Other
MISCELLANEOUS OIL Tank Bottoms From: Pipeline Station Crude Terminal Refinery Other*
Catchings From: Gasoline Plant Gathering Lines Salt Water Disposal System Other*
Pipeline Break Oil or Spill
*Other(Explain)
VOLUME AND DESTINATION: Estimated Volume 40 Bbls. Field test volume of good oil Bbls. (Not required prior to Division approval) Destination (Name and Location of treating plant or other facility) SUNDANCE SERVICES
DESTRUCTION OF SEDIMENT OIL BY: Burning Pit Disposal Use on Roads or firewalls Other (Explain)
Location of Destruction
Justification of Destruction
CERTIFICATION: (APPLICATION MAY BE MADE BY EITHER OF THE FOLLOWING) I hereby certify that the information above is true and complete to the best of my knowledge and belief.
OwnerTransporter_MACLASKEY_OILF/ELDSVCS
By
TitleSignature
Date
OIL CONSERVATION DIVISION Approved By Tank Title Purplement Date JAN 28 2000
Approved By Distribution By OCD DISTRIBUTION BY OCD
A COPY OF THIS FORM MUST BE ON LOCATION DURING TANK CLEANING, REMOVAL OF SEDIMENT OIL OR MISCELLANEOUS HYDROCARBONS, AND MUST BE PRESENTED WITH TANK BOTTOMS, SEDIMENT OIL OR MISCELLANEOUS HYDROCARBONS AT THE TREATING PLANT TO WHICH IT IS DELIVERED.

P.O. Drawer DD, Artesia, NM 88211-0719

1000 Rio Brazos Rd, Aztec, NM 87410

DISTRICT II

DISTRICT III

OR MISCELLANEOUS HYDROCARBONS AT THE TREATING PLANT TO WHICH IT IS DELIVERED.

State of New Mexico Energy, Minerals and Natural Resources Department

Form C-117 A Revised 4-1-91

Operator
Transporter (2)

OIL CONSERVATION DIVISION

2040 Pacheco St.

Santa Fe,

NM 87505

PERMIT NO. 4 - 2253 |

	ANING, SEDIMENT OIL REMOVAL, TRANSPORTATION OF MISCEL	1660 LINCOLN-SUITEZZOO
Operator or Owner_1	BONNEVILLE FUELS CORP. Adda	ress DENUER. CO 80264
Lease or Facility Nam	BERRY HOBBS	Location SITTIL R36E
OPERATION TO	O BE PERFORMED:	U.L Sec Twp Rge.
	<u></u>	tion of Miscellaneous Hydrocarbons
	Operator or Owner Representative authorizing work RICKY ANGL	LIANO
	Date Work to be Performed JANUARY 31 - 2000	D
	TANK CLEANING DATA Tank Number 28	Volume 400 BBLS
	Tank Type STEEL WELDED SEDIMENT OIL OR MISCELLANEOUS HYDROCARBON DA	
	Sediment Oil from: Pit Cellar Other	
	MISCELLANEOUS OIL Tank Bottoms From: Pipeline Station Crude Terminal	Refinery Other*
	Catchings From: Gasoline Plant Gathering Lines Galt Wa	ter Disposal System Other*
	Pipeline Break Oil or Spill	
	*Other (Explain)	
VOLUME AND	DESTINATION: Estimated Volume 30 Bt	ols. Field test volume of good oilBbls.
	Destination (Name and Location of treating plant or other facility)	(Not required prior to Division approval) SUNDANCE SERVICES
	Desimation (Name and Decador of desiming plant of other facility)	
DESTRUCTION	N OF SEDIMENT OIL BY: Burning Capplain)	Pit Disposal Use on Roads or firewalls Other
	Location of Destruction	
	Justification of Destruction	
	ON: (APPLICATION MAY BE MADE BY EITHER OF THE FOLLOWIN certify that the information above is true and complete to the best of my knowledge.	
	Owner	Transporter MACLASKEY OILFIELD SVCS
	Ву	Address BOX 580 HOBBS-NM 88240
	Title	Signature M (Day 1) 10 4 14 180
	Date	Title SALES REP Date 1-27-00
OH CONCEDI	VATION DIVISION	
T/	0 ((1.00
Approved By Y	Celle Words Title Seniorth	DISTRIBUTION BY OCD
	FORM MUST BE ON LOCATION DURING TANK CLEANING, REMOVAL HYDROCARBONS, AND MUST BE PRESENTED WITH TANK BOTTOM	OF SEDIMENT OIL OR Santa Fo

- Submit 5 copies to Appropriate District Office **DISTRICT I**

P.O.Box 1980, Hobbs, NM 88241-1980

1000 Rio Brazos Rd, Aztec, NM 87410

DISTRICT II

DISTRICT III

P.O. Drawer DD, Artesia, NM 88211-0719

State of New Mexico Energy, Minerals and Natural Resources Department

Form C-117 A Revised 4-1-91

Operator Transporter (2)

OIL CONSERVATION DIVISION

2040 Pacheco St. Santa Fe, NM 87505

PERMIT NO. # - 22529

TANK CLEANING, SEDIMENT OIL REMOVAL, TRANSPORTATION OF MISCE	
Operator or Owner_FAGADAU ENERGY CORP. Add	4849 GREENVILLE AUE STE 1600 Hress DALLAS-TX 75206
Lease or Facility Name ARCO A	Location 518 T17 R39
OPERATION TO BE PERFORMED:	U.L Sec Twp Rge.
	ation of Miscellaneous Hydrocarbons
Operator or Owner Representative authorizing work RICKY AN	IGUIANO
Date Work to be Performed JANUARY ZLo - 27 Z	00
TANK CLEANING DATA Tank Number T-Z	Volume 500 BBLS
Tank Type STEEL WELD (SEDIMENT OIL OR MISCELLANEOUS HYDROCARBON D	
Sediment Oil from: Pit Cellar Other	
MISCELLANEOUS OIL Tank Bottoms From: Pipeline Station Crude Terminal	Refinery Other*
Catchings From: Gasoline Plant Gathering Lines Salt W	ater Disposal System Other*
Pipeline Break Oil or Spill	
*Other (Explain)	
VOLUME AND DESTINATION: Estimated Volume 100 E	Bbls. Field test volume of good oilBbls.
Destination (Name and Location of treating plant or other facility)	(Not required prior to Division approval) SUNDANCE
DESTRUCTION OF SEDIMENT OIL BY: Burning (Explain)	Pit Disposal Use on Roads or firewalls Other
Location of Destruction	
Justification of Destruction	
CERTIFICATION: (APPLICATION MAY BE MADE BY EITHER OF THE FOLLOWING I hereby certify that the infomation above is true and complete to the best of my knowled	
Owner	Transporter MACLASKEY OILFIELD SVCS.
Ву	Address BOX 580 HOBBS-NM 88241
Title	Signature Robert Lauton
Date	Title SALES REP Date 1-26-00
OIL CONSERVATION DIVISION	
Approved By Maldy Moussan Title Sendon	(1) of Department 1-22-00
Approved by / CX AT / OTTAL	DISTRIBUTION BY OCD
A COPY OF THIS FORM MUST BE ON LOCATION DURING TANK CLEANING, REMOVAL MISCELLANEOUS HYDROCARBONS. AND MUST BE PRESENTED WITH TANK BOTTOM	

OR MISCELLANEOUS HYDROCARBONS AT THE TREATING PLANT TO WHICH IT IS DELIVERED.

Submit 5 copies to Appropriate District Office

DISTRICT I

P.O.Box 1980, Hobbs, NM 88241-1980

P.O. Drawer DD, Artesia, NM 88211-0719

1000 Rio Brazos Rd, Aztec, NM 87410

DISTRICT II

DISTRICT III

OR MISCELLANEOUS HYDROCARBONS AT THE TREATING PLANT TO WHICH IT IS DELIVERED.

State of New Mexico Energy, Minerals and Natural Resources Department

Form C-117 A Revised 4-1-91

OIL CONSERVATION DIVISION

2040 Pacheco St.

Santa Fe, NM 87505

PERMIT NO. H-22528

Operator
Transporter (2)

TANK CLEA	ANING, SEDIMENT OIL REMOVAL, TRANSPORTATION OF M	ISCELLAI		
Operator or Owner	BONNEVILLE FLELS CORP.	Address_	1660 LINCOLN -S DENUER-CO 802	
Lease or Facility Nam	BERRY HOBBS		Location SIT TIL	R36E
OPERATION TO	O BE PERFORMED:		U.L Se	ec Twp Rge.
		sportation	of Miscellaneous Hydrocarbons	
	Operator or Owner Representative authorizing work RICKY	ANG	UIANO	
	Date Work to be Performed JANUARY Zb - Z	7-20	00	
	TANK CLEANING DATA Tank Number 27		Volume 400 BR)LS
	Tank Type STEEL WELD SEDIMENT OIL OR MISCELLANEOUS HYDROCARBO		Volume Below Load Line	
	Sediment Oil from: Pit Cellar Other			
	MISCELLANEOUS OIL Tank Bottoms From: Pipeline Station Crude Terminal	ı 🗆 R	efinery	
	Catchings From: Gasoline Plant Gathering Lines S	Salt Water D	Disposal System Other*	
	Pipeline Break Oil or Spill			
	*Other (Explain)	·		
<u>VOLUME AND</u>	DESTINATION: Estimated Volume 60 Destination (Name and Location of treating plant or other facility)	Bbls.	Field test volume of good oil	Bbls.
DESTRUCTION	N OF SEDIMENT OIL BY: Burning (Explain)	Pit I	Disposal Use on Roads or fir	ewalls Other
	Location of Destruction			
	Justification of Destruction			
	ON: (APPLICATION MAY BE MADE BY EITHER OF THE FOLL certify that the infomation above is true and complete to the best of my kn	-	d belief.	
	Owner	Tran	sporter MACLASKEY O	ILFIELD SVCS.
	Ву	Add	ress <u>80X 580 HOBBS</u>	-NM 88Z41
	Title	Sign	ature Robert Layton	
	Date	Title	SALESREP	Date1 - 26-00
OIL CONSERV	ATION DIVISION			
<u> </u>	Telde Morgan Title Sin	(۱)	or lycesson Date /	-29-10
Approved By/	Title Torre	W - V	Date_/	DISTRIBUTION BY OCD
	ORM MUST BE ON LOCATION DURING TANK CLEANING, REMO			Santa Fe

Submit 5 copies to Appropriate District Office
DISTRICT

P.O.Box 1980, Hobbs, NM 88241-1980

P.O. Drawer DD, Ariesia, NM 88211-0719

DISTRICT III
1000 Rio Brazos Rd, Azzec, NM 87410

State of New Mexico Energy, Minerals and Natural Resources Department

Form C-117 A Revised 4-1-91

1 Transporter (2)

OIL CONSERVATION DIVISION

P.O. Box 2088

Santa Fe, New Mexico 87504-2088

PERMIT NO. 4-22527

TANK CLEA		OIL HEMOVA	L, TRANSPORTA				IS AND DISPOS	IAL PERMIT
Lease or Facility Nam	Bridges.	ST WF" C	Consplidate	d Brig	Locati	on <u> </u>	175 - R3	1 E
OPERATION TO	,	ED:	liment Oil Removal			llaneous Hydrocurbo	U.L Scc Twp.	- Rge.
	Operator or Owner I	-	horizing work	Mike G	omez		·	
			nk Number_ <u>886</u>	084	v	olume)	
	SEDIMENT OF		nk Ty r <u>Welde</u> LANEOUS HY I		<u> </u>	olume Below Load L	ine <u>33</u>	
	Sediment Oil from:	Pit	Cellar 🔀	Other				
	MISCELLANE Tank Bozoms From		eline Station 🔲 C	rude Terminal	Refinery	⊠ Other		
	Catchings From: [Gasoline Plant	Gathering Li	nes 🔲 Salt	Water Disposal S	System 🔲	Other*	
	Pipeline Break Oil Other (Explain)		g bottom	s off	Tank,	·		
<u>VOLUME AND</u>			reating plant or other	GD (20ility)	Bbis. Fi	eid test volume of go Non required p	ood oil nim to Division spprovs	Bbls.
DESTRUCTION	N OF SEDIMEN (Explain)	TOILBY:	В	uming [Pit Disposal	Use on Roz	ds or firewalls	Other
	Location of Destruc	ion			· · · · · · · · · · · · · · · · · · ·	-		·
	Justification of Dest							·.
		ion above is true	and complete to the		edge and belief.	Pool T	ruckino	
	By Mike	Gomez				21 West		Hobbs N.O
•	Title Co	Represen	rtative		Signature	landy !	Davis	
:	Date	- 2000		····	Tide Supe	ervisor	Date_	1-27-2000
pproved By COPY OF THIS FO	heryl 7	eny	Tith		L OF SERVICEN	CACULIST Dan	,	-2000 FION BY OCD
SCELLANEOUS H	YDROCARBONS.	AND MUST BE	PRESENTED WITH	I TANK BOTTO	MS, SEDIMENT	OIL	l File	

- Submit 5 copies to Appropriate District Office DISTRICT I P.O.Box 1980, Hobbs, NM 88241-1980

DISTRICT II
P.O. Drawer DD, Ameria, NM 88211-0719

DISTRICT III 1000 Rio Brazos Rd, Azisc, NM 87410

State of New Mexico nergy, Minerals and Natural Resources Department

Form C-117 A Revised 4-1-91

| Transporter (2)

OIL CONSERVATION DIVISION

P.O. Box 2088

Santa Fe, New Mexico 87504-2088

TANK CLEANING, SEDIMENT OIL REMOVAL, TRANSPORTATION OF I	MISCELLANEOUS HYDROCARBONS AND DISPOSAL PERMIT
Operator or Owner PHILLIPS PETRO CO.	Address 3.0. Box 66 LOVINGTON, NM 8876
ease or Facility Name HOBBS LSE	Location 56°C 18 TZOS R 37 E
DPERATION TO BE PERFORMED:	U.L See Twp Rge.
	ansportation of Miscellaneous Hydrocarbons
Operator or Owner Representative authorizing work 101	JULOR
Date Work to be Performed TANUARY 19, 2000	
TANK CLEANING DATA Tank Number 3	Volume
Tank Type	Volume Below Load Line
Sesiment Oil from: Pit Cellar Cother	
MISCELLANEOUS OIL. Tank Bozioms From: Pipeline Station Crude Termin	al X Refinery Other
Catchings From: Gasoline Flant Gathering Lines G	Salt Water Disposal System Other
Pipeline Break Oil or Spill	
*Other (Explain)	
OLUME AND DESTINATION: Estimated Volume 50	Bbls. Field test volume of good oilBbls.
Descination (Name and Location of treating plant or other facility)	
	· · · · · · · · · · · · · · · · · · ·
DESTRUCTION OF SEDIMENT OIL BY: Burning (Explain)	Pit Disposal Use on Roads or firewalls Other
Location of Destruction	
Justification of Destruction	
ERTIFICATION: (APPLICATION MAY BE MADE BY EITHER OF THE FOLL	
I hereby certify that the information above is true and complete to the best of my knowner PHILIPS PETRO CO.	Transporter 700 Company Texas, L+D
By Jon TAYLOL	Address 3221 N. COUNTY Pd. 16003, NM
THE COMPANY REPETENTATIVE	Simmure Randy David
Date 1-17-00	Title Supervisor Date 1-17-80
	3.00
IL CONSERVATION DIVISION CLEB	K SPECIALIST Date JAN 18 2000
proved By / Meg Ellerson Title	Date Date Date Date
COPY OF THIS FORM MUST BE ON LOCATION DURING TANK CLEANING, REM	
SCELLANEOUS HYDROCARBONS, AND MUST BE PRESENTED WITH TANK BO' MISCELLANEOUS HYDROCARBONS AT THE TREATING PLANT TO WHICH IT	

- Submit 5 copies to Appropriate District Office DISTRICT P.O.Box 1980, Hobbs, NM 88241-1980

State of New Mexico ergy. Minerals and Natural Resources Department

Form C-117 A Revised 4-1-91

DISTRICTI P.O. Drawer DD, Artesia, NM 88211-0719

P.O. Box 2088 Santa Fe, New Mexico 87504-2088

OIL CONSERVATION DIVISION

DISTRICTI 1000 Rio Brazos Rd, Azisc, NM 87410

TANK CLEANING, SEDIMENT OIL REMOVAL, TRANSPORTATION OF MISCEL	LLANEOUS HYDROCARBONS AND DISPOSAL FERMIT
Operator or Owner PHILLIPS Petro CoAdding	09288 WN not wind 99 x60 .0.4
Lease or Facility Name_Hobbs Lse	Location SEC 18 T205 R 37E
OPERATION TO BE PERFORMED:	U.L Sca Twp Rgc.
	tion of Miscellaneous Hydrocarbons
Operator or Owner Representative authorizing work DOW THORK	Ş
Date Work to be Performed JAWWARY 13, 2000	
TANK CLEANING DATA Tank Number /	Volume_300 BBL
SEPTIMENT OIL OR MISCELLANEOUS HYDROCARBON DA	Volume Below Load Line
Seciment Oil from: Pit Cellar Other	
MISCELLANEOUS OIL Tank Bottom: Pipeline Station Crude Terminal	Refinery Duber*
Catchings From: Gasoline Plant Gathering Lines Salt Wa	ter Disposal System Diher
Pipeline Break Oil or Spill	
*Other (Explain)	
VOLUME AND DESTINATION: Estimated Volume 50 Bb	
Descination (Name and Location of treating plant or other facility) $\leq \omega N$	(Not required prior to Division approval) A ANO (5
DESTRUCTION OF SEDIMENT OIL BY: Burning [1 (Explain)	Pit Disposal Use on Roads or firewalls Other
Location of Destruction	
Justification of Destruction	
ERTIFICATION: (APPLICATION MAY BE MADE BY EITHER OF THE FOLLOWING I hereby certify that the information above is true and complete to the best of my knowledge	
Owner PHILLIPS Petro Co.	Transponer Pos / Company Texas Lto
By DON THORP	Address 3221 W. County Rd. Holbs, NM
Tille Company Repersentative	ingrature Kandy Davis
Date 1-13-00	Title Supervisor Date 1-13-00
IL CONSERVATION DIVISION	ABI 4 OFFICE
EDITOVED BY Mary tellson Title CLERK SPI	ECIALIST Date

COPY OF THIS FORM MUST BE ON LOCATION DURING TANK CLEANING, REMOVAL OF SEDIMENT OIL OR ISCELLANEOUS HYDROCARBONS, AND MUST BE PRESENTED WITH TANK BOTTOMS, SEDIMENT OIL RESCELLANEOUS HYDROCARBONS AT THE TREATING PLANT TO WHICH IT IS DELIVERED.

DISTRIBUTION BY OCD | Same Fe t File 1 Operator 1 Transporter (2) + Submit 5 appine to Appropriate Distales Office DISTRICT I

P.O.Bax 1980, Hobbs, NM 88241-1980

State of New Mexico gy, Minerals and Natural Resources Departm

Form C-117 A " Revised 4-1-91

DISTRICT II P.O. Drawer DD, Artesia, NM 88211-0719

OIL CONSERVATION DIVISION P.O. Box 2088 Santa Fe, New Mexico 87504-2088

DISTRICTIII 1000 Rio Brazos Rd, Aziec, NM 87410

		-				<u> </u>		<u> </u>	l.Tex.
cility Name	S. Vacuum I	Jnit			_Location	S35			
пои то	BE PERFORMED:						U.L.	- Sec T	wp Rge.
	X Tank Cleaning	Sediment O	il Removal 🔲	Transportation of	Miscellane	ous Hydrox	carbons		
•	Operator or Owner Represe	ntative authorizing	work Danny	7					
;	Date Work to be Performed_	1-2	9-00						
	TANK CLEANING D	ATA Tank Numb	er		Volum	e			
		Tank Type_			Volum	e Below L	oed Line_		
į	SEDIMENT OIL OR	MISCELLANE	OUS HYDROC	ARBON DATA					
;	Sediment Oil from:	Pii 🗍	Cellar 🗌 Od	her				•	
	MISCELLANEOUS C				.e r	٦ ^.			
	Tank Bottoms From:		ntion Crude To		-	_] Out	•		
	Catchings From: Gas		Oathering Lines	Salt Water D	isposal System	n 🗌	Othe	.	
	Pipeline Break Oil or Spill	L							
	*Other (Explain)								
	DESTINATION: Destination (Name and Lo		Jolume 25	Dara	Field to bo Inc	(Not me	of good o		BS&W Bb
UCTION	Destination (Name and Lo	ocation of treating p		y) Para		(Not see		Division sp	provel)
UCTION	Destination (Name and Lo S29 T2	cation of treating p	plant or other facilit	y) Para	bo Inc	(Not may	wired prior to	Division sp	provel)
UCTION	Destination (Name and Lo S29 T2: OF SEDIMENT O	cation of treating p	plant or other facilit	y) Para	bo Inc	(Not may	wired prior to	Division sp	provel)
UCTION	Destination (Name and Lo S29 T2. OF SEDIMENT OF (Explain) Location of Destruction Justification of Destruction N: (APPLICATION M.)	cation of treating p 1s R38e ILBY:	Burning EITHER OF THE	Para Pul	bo Inc	· Use or	n Roads of	Division sp	provel)
UCTION	Destination (Name and Lo S29 T2: OF SEDIMENT Of (Explain) Location of Destruction Justification of Destruction N: (APPLICATION M. tify that the infomation ab	IL BY: AY BE MADE BY ove is true and com	Burning EITHER OF THE	Para Pic Pic Pollowing) my knowledge and	verba	Not used	n Roads or	Division up	provel)
UCTION ICATIO	Destination (Name and Lo S29 T2: OF SEDIMENT Of (Explain) Location of Destruction Justification of Destruction N: (APPLICATION M. tify that the infomation ab	cation of treating p 1s R38e ILBY:	Burning EITHER OF THE	Para Pit D Pollowing) my knowledge and	verba	. Use or	n Roads or	firewalls Hill	; [] (
UCTION ICATIO	Destination (Name and Lo S29 T2: OF SEDIMENT Of (Explain) Location of Destruction Justification of Destruction N: (APPLICATION M. tify that the infomation ab	ILBY: AY BE MADE BY ove is true and com	Burning EITHER OF THE	Para Pit D Pollowing) my knowledge and	verba	1 - Bu	n Roads of	firewalls Hill ation	provel)
ICATION I hereby cer	Destination (Name and Lo S29 T2: OF SEDIMENT OF (Explain) Location of Destruction Justification of Destruction N: (APPLICATION Matify that the infomation abover Palad:	ILBY: AY BE MADE BY ove is true and com	Burning EITHER OF THE	Para Pit D Pollowing) my knowledge and Addr	verba	1 - Bu	n Roads or	firewalls Hill ation	; [] (
UCTION ICATIO I hereby car	Destination (Name and Lo S29 T2: OF SEDIMENT OF (Explain) Location of Destruction Justification of Destruction N: (APPLICATION Matify that the infomation abover Palad:	ILBY: AYBE MADE BY ove is true and comin	Burning EITHER OF THE	Pollowing) Pollowing) my knowledge and Addr	verba	Not see	n Roads or	r firewalls Hill ation , N.M	n . 88267
ICATION I hereby cer	Destination (Name and Lo S29 T2. OF SEDIMENT OF (Explain) Location of Destruction Justification of Destruction N: (APPLICATION Marify that the infomation abover Palad:	ILBY: AYBE MADE BY ove is true and comin	Burning EITHER OF THE uplete to the best of	Para Pu D Pu D Pollowing) my knowledge and Addr Signa Title	verba verba belief. Gan Box Field	l - Budy Co	n Roads or	Firewalls Hill ation , N.M	n . 88267
ICATION I hereby cer	Destination (Name and Lo S29 T2. OF SEDIMENT OF (Explain) Location of Destruction N: (APPLICATION Marify that the infomation abover Palad:	Is R38e IL BY: AY BE MADE BY ove is true and comin Energy	Burning EITHER OF THE aplete to the best of	Pollowing) Pollowing) my knowledge and Addr	verba verba belief. Gan Box Field	l - Budy Co	n Roads or	Firewalls Hill ation , N.M Blyt	n . 88267
ICATION I hereby cer	Destination (Name and Lo S29 T2. OF SEDIMENT OF (Explain) Location of Destruction Justification of Destruction N: (APPLICATION Marify that the infomation abover Palad:	ILBY: AYBE MADE BY ove is true and comin	Burning EITHER OF THE uplete to the best of	Para Pu D Pu D Pollowing) my knowledge and Addr Signa Title	verba verba belief. Gan Box Field	l - Budy Co	n Roads or	firewalls Hill ation N.M Slyl	n . 88267
ICATIO I hereby car I	Destination (Name and Lo S29 T2: OF SEDIMENT OF (Explain) Location of Destruction N: (APPLICATION M. rify that the infomation abover Palad: By Title Date TION DIVISION	Its R38e ILBY: AYBE MADE BY over is true and commin Energy	Burning EITHER OF THE aplete to the best of	Para Pic	verba verba belief. poner Gan Ess Box Field PECIAL	l- Budy Co	n Roads or	firewalls Hill ation N.M Slyl	n . 88267
ICATION ICATIO I hereby car I THIS FOR NEOUS HY	Destination (Name and Lo S29 T2. OF SEDIMENT OF (Explain) Location of Destruction Justification of Destruction N: (APPLICATION Marify that the infomation abover Palad:	IL BY: AY BE MADE BY over is true and commin Energy TION DURING TATUST BE PRESENTED.	Burning Burning EITHER OF THE relate to the best of	Para Pic	verba verba belief. poner Gan Box Field PECIAL DIMENTOIL	l - Bu dy Co 827 1 Super	n Roads or	Division to	n . 88267

+ Submit Surpine to Appropriate District Office

DISTRICT I P.O.Box 1980, Hobbs, NM 88241-1980 State of New Mexico
Emergy, Minerals and Natural Resources Departm

Form C-117 A = Revised 4-1-91

Transporter (2)

P.O.Box 1980, Hobbs, NM 88241-1980

<u>DISTRICT II</u>

P.O. Drawer DD, Artesia, NM 88211-0719

1000 Rio Brazos Rd, Aziec, NM \$7410

DISTRICT III

OIL CONSERVATION DIVISION

P.O. Box 2088 Santa Fe, New Mexico 87504-2088

PERMIT NO. H_22483

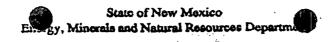
TANK CLE	ANING, SEDIMENT	OIL REMOVAL, TRAI	nsportation of M	ISCELLANEOUS HYDROCARBON Tex.:79701	
tot or Owner_	Fasken Oil	& Ranch		Address 303 Wall St.1	800 Midland
or Facility Nat	we Warren S	St.	······································		7s R37e
ERATION T	O BE PERFORM		il Removal Tra	asponetion of Miscellaneous Hydrocarbo	U.L Sec Twp Rge.
	Operator or Owner R	depresentative authorizing			
	Date Work to be Perf	omed 1-10-	-00		
	TANK CLEAN	NG DATA Tank Numb	ST	Volume	
	SEDIMENT OI	Tank Type_ LOR MISCELLANE	OUS HYDROCARB		ine
	Sediment Oil from:	Pit 🗍	Cellar Other		
	MISCELLANEO Tank Bottoma From		tion 🔲 Crude Termin	N Relimeny Cher	
	Catchings From: [Gasoline Plant 🔲 🤇	Osthering Lines 🔲	Salt Water Disposal System	Other*
	Pipeline Break Oil	or Spill 🔲			•
	*Other(Explain)				
		and Location of treating p	lant or other facility)	Parabo Inc.	orior to Division approval)
TRUCTIO	N OF SEDIMEN (Explain)	NT OIL BY:	☐ Burning	Pit Disposal Use on Ros	nds or firewalls Od
	Location of Destruc	tion			
	Justification of Dest	ruction			
RITFICATI I hereby (certify that the infoma-	ON MAY BE MADE BY tion above is true and com	plete to the best of my kr	owledge and belief.	
	Owner_ Faske	en Oil & Rand	ch	Transporter Gandy Corp	
	Ву			Address Box 827 Tat	um, N.M. 88267
	Tule		•	Signamure Lee Roy	Blythe
	Data	-		Tide Field Supervi	sor Date
20	ATION DIVIS	7 _	CI EI	RK SPECIALIST	JAN 13 2000
ved By	your +	elleson	Title_ ULL1	Da Da	DISTRIBUTION BY OCD
ام معتون م	OBM MIRET DE ON	CONTON DIPERC **	NV CI BANNICI DUM	NALOE CEDIMENTOT OF	Santa Fe
			uv pedvilla, krima	OVAL OF SEDIMENT OIL OR	
ELLANEOUS	HYDROCARBONS, .	and must be presen	TED WITH TANK BOT	TOMS, SEDIMENT OIL	File

نوت 5 مند

DISTRICT P.O.Box 1980, Hobbs, NM 88241-1980

DISTRICT II
P.O. Drawer DD, Artesia, NM 88211-0719

DISTRICT III 1000 Rio Brazos Rd, Azuec, NM 87410



Form C-117 A ** Revised 4-1-91

Transporter (2)

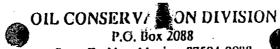
OIL CONSERVATION DIVISION

P.O. Box 2088 Santa Fe, New Mexico 87504-2088

PERMIT NO. 4-22503

rOwner	Primero Opr.			ddress_Box_14			
icility Name	: Plains Radi	o St. # 1		Location_	523 T17s	R35e Sec Two.	
TION TO	BE PERFORMED:				U.L	Sec 1 wp.	- Kge.
		Sediment Oil Remo	wai Transpo	rtation of Miscellane	ous Hydrocarbons		
	Operator or Owner Representa	tive authorizing work	Sam Norve	11			
	Date Work to be Performed						
	TANK CLEANING DAT	CA Tank Number		Volum	C		
		Tank Type			e Below Load Line		
	SEDIMENT OIL OR M	ISCELLANEOUS F	TYDROCARBON		6 2 CO		
	Sediment Oil from:] Pit [] Cellar	Other				
	MISCELLANEOUS OII	L			_		
			Crude Terminal	Refinery	Other*		
	Catchings From: Gasolis	ne Plant 🔲 Gatherir	ng Lines 🔲 Suk '	Water Disposal Systo	nn. 🗌 Oules	er*	
	Pipeline Break Oil or Spill					•	
	Mark and Grantain						
	"Uner(Exhaur)						
1E AND	*Other (Explain) DESTINATION: Destination (Name and Local	Estimated Volume	1		est volume of good (
1E AND	DESTINATION: Destination (Name and Local S29 T21s	Estimated Volume tion of treating plant or on R38e	100	Bbb. Field w	est volume of good ((Not sequired prior to	o Divistaa approve	, the state of the
IE AND	DESTINATION: Destination (Name and Local	Estimated Volume tion of treating plant or on R38e	100 other facility)	Bbls. Field to	est volume of good (o Divistaa approve	
IE AND	DESTINATION: Destination (Name and Local S29 T21s	Estimated Volume tion of treating plant or on R38e	100 other facility)	Bbls. Field to Parabo Inc	(Not required prior e	o Divistaa approve	, the state of the
IE AND	DESTINATION: Destination (Name and Local S29 T21s OF SEDIMENT OIL (Explain)	Estimated Volume tion of treating plant or on R38e	100 other facility)	Bbls. Field to Parabo Inc	(Not required prior e	o Divistaa approve	, the state of the
1E AND	DESTINATION: Destination (Name and Local S29 T21s OF SEDIMENT OIL (Explain) Location of Destruction Justification of Destruction	Estimated Volume		Bbls. Field to Parabo Inc Pir Disposal	est volume of good of (Not sequired prior to	o Divistaa approve	, the state of the
IE AND	DESTINATION: Destination (Name and Local S29 T21s OF SEDIMENT OIL (Explain) Location of Destruction	Estimated Volume tion of treating plant or of R38e BY:	100 ather facility) Burning	Bbls. Field to Parabo Inc Pir Disposal [NG) verbedge and belief.	Not required prior to	o Division approve	, the state of the
ICATION I heartby can	DESTINATION: Destination (Name and Local S29 T21s OF SEDIMENT OIL (Explain) Location of Destruction Justification of Destruction N: (APPLICATION MAY	Estimated Volume tion of treating plant or o R38e BY:	100 ather facility) Burning	Bbls. Field to Parabo Inc Pir Disposal [NG) verbedge and belief.	est volume of good of (Not sequired prior to	o Division approve	, the state of the
IE AND UCTION ICATIO	DESTINATION: Destination (Name and Local S29 T21s OF SEDIMENT OIL (Explain) Location of Destruction Justification of Destruction N: (APPLICATION MAY rify that the infomation above	Estimated Volume tion of treating plant or o R38e BY:	100 ather facility) Burning	Bbls. Field to Parabo Inc Pit Disposal ING) verbedge and belief. Transporter Gan	Not required prior to	or firewalls	الا 0
IE AND UCTION ICATIO	DESTINATION: Destination (Name and Local S29 T21s OF SEDIMENT OIL (Explain) Location of Destruction Justification of Destruction N: (APPLICATION MAY rify that the infomation above	Estimated Volume tion of treating plant or o R38e BY:	100 ather facility) Burning	Bbls. Field to Parabo Inc Pit Disposal ING) verbedge and belief. Transporter Gan Address Box	Use on Roads of dy Corpor	or firewalls	الا 0
IE AND UCTION ICATIO	DESTINATION: Destination (Name and Local S29 T21s OF SEDIMENT OIL (Explain) Location of Destruction Justification of Destruction N: (APPLICATION MAY rify that the infomation above Owner Primero By Tale	Estimated Volume tion of treating plant or o R38e BY:	100 ather facility) Burning	Pir Disposal Pir Disposal ING) verbedge and belief. Transponer Gan Address Box Signature	Use on Roads of Al-Karen dy Corpor 827 Tatun	cation of N.M.	الا 0
IE AND UCTION ICATIO	DESTINATION: Destination (Name and Local S29 T21s OF SEDIMENT OIL (Explain) Location of Destruction Justification of Destruction N: (APPLICATION MAY rify that the infomation above Owner Primero	Estimated Volume tion of treating plant or o R38e BY:	100 ather facility) Burning	Pir Disposal Pir Disposal ING) verbedge and belief. Transponer Gan Address Box Signature	Use on Roads of dy Corpor	ration n, N.M.	الا 0
IE AND UCTION ICATIO	DESTINATION: Destination (Name and Local S29 T21s OF SEDIMENT OIL (Explain) Location of Destruction Justification of Destruction N: (APPLICATION MAY rify that the infomation above Owner Primero By Tale	Estimated Volume tion of treating plant or o R38e BY:		Pir Disposal Pir Disposal ING) verbedge and belief. Transporter Gan Address Box Signamre Co	Use on Roads of Roads of Use on Roads of Ray Corpor 827 Tatum Ray Superviso	cation n, N.M. Cly the	الا 88267
IE AND UCTION ICATIO	DESTINATION: Destination (Name and Local S29 T21s OF SEDIMENT OIL (Explain) Location of Destruction Justification of Destruction N: (APPLICATION MAY rify that the infomation above Owner Primero By Title Data	Estimated Volume tion of treating plant or of R38e BY:		Pir Disposal Pir Disposal ING) verbedge and belief. Transponer Gan Address Box Signature	Use on Roads of Roads of Use on Roads of Ray Corpor 827 Tatum Ray Superviso	cation n, N.M. Cly the	الا 0
ICATION ICATION I herreby can INSERVA	DESTINATION: Destination (Name and Local S29 T21s OF SEDIMENT OIL (Explain) Location of Destruction Justification of Destruction N: (APPLICATION MAY rify that the infomation above Owner Primero By Title Data	Estimated Volume tion of treating plant or o R38e BY:		Pir Disposal Pir Disposal ING) verbedge and belief. Transporter Gan Address Box Signamre Co	Use on Roads of Roads of Use on Roads of Roads of	ration n, N.M. Regeles JAN 1	الا 88267

DISTRICT II P.O. Drawer DD, Antesia, NM 88211-0719 DISTRICTIII 1000 Rlo Brazos Rd, Aztec, NM 87410



Santa Fe, New Mexico 87504-2088

PERMIT NO.

TANK CLEAR	NING, SEDIMENT OIL REMOVAL, TRANSPORTATION OF I	MISCELLANEOUS HYDROCARU	ONS AND DISPOSAL PERMIT MIDLANT TX
Operator or Owner	Pogo Producino		79702-7340
Lease or Facility Name	· Mobile Fed BTRY .	Location S:29	T. 235 R. 31E
•	BE PERFORMED: Tank Cleaning Sediment Oil Removal Tr Operator or Owner Representative authorizing work CLAY C	ransportation of Miscellaneous Hydroca	U.L., - Sec, - Twp Rge.
		S O O GROO	
	TANK CLEANING DATA Tank Number 68170		>
	Tank Type STEEL SEDIMENT OIL OR MISCELLANEOUS HYDROCARD	Volume Below Los	d Line
	Sediment Oil from: Pit Cellar A Other		
ì	MISCELLANEOUS OIL Tank Bottoms From: Pipeline Station Crude Termin	nal 🗌 Refinery 🔯 Other	•
	Catchings From: Gasoline Plant Gathering Lines G	Salt Water Disposal System	Other*
1	Pipeline Break Oil or Spill		
•	*Other (lixplain)		
•			
YOLUME AND I	DESTINATION: Estimated Volume 120 Destination (Name and Location of treating plant or other facility)	(Mot poqui	F good oilBbls. ed price to Division approval)
	OF SEDIMENT OIL BY: Burning (Explain)	Pit Disposal Use on I	Roads or finewalls Other
	Location of Destruction		
Ji	ustification of Destruction		
I hereby cent	N: (APPLICATION MAY BE MADE BY EITHER OF THE FOLI	nowledge and belief.	
)wner		CARISBA-1 7 N.M. 88320
]y		V.m. 08220
_	Nde	Signature Signature Title Desparcher	- Land -
D	Date	Title Pistalcher	Date 1-14-00
Approved By	Setty Rolling Tide Te	•	Date JAN 1 9 2000
AISCELLANEOUS II	RM MUST BE ON LOCATION DURING TANK CLEANING, REM YDROCARBONS, AND MUST BE PRESENTED WITH TANK BO IS HYDROCARBONS AT THE TREATING PLANT TO WHICH IT	TTOMS, SEDIMENT OIL	Sonta Fe File Operator

DISTRICTI

P.O.Box 1980, Hobbs, NM 88241-1980

State of New Mexico Ericity, Minerals and Natural Resources Departm

Form C-117 A ** Revised 4-1-91

DISTRICT II P.O. Drawer DD, Anesia, NM 88211-0719 OIL CONSERVATION DIVISION

DISTRICTIII 1000 Rio Brazos Rd, Azaec, NM 87410

P.O. Box 2088

Santa Fe, New Mexico 87504-2088

TANK CLEANING	A, SEDIMENT OIL REMOVAL, TR	ANSPORTATION OF	MISCELLANEOUS H	YDROCARBONS A	ND DISPOSAL PERMIT
nuor or Owner Ris	sing Star		Address408	Wall Midla	nd,Tex.79701
se or Facility Name	St. E Dinkard B	attery	Location	S31 T17s	R35e
ERATION TO BE	PERFORMED:	Oil Removal	Transportation of Miscelle		- Sec Twp Rge.
•	stor or Owner Representative authorizin		·		
Date	Work to be Performed 1-27	2-00			
TAI	K CLEANING DATA Tank Num	aber	Vol	umė	
SEI	Tank Type DIMENT OIL OR MISCELLAN	EOUS HYDROCAR		ume Below Load Line_	
Tank Case Pipel	nings From: Gasoline Plant ine Break Oil or Spill		_		,.
	S29 T21s R38e		Parabo In		
	lain)	Burning	Pit Disposal	Use on Roads of	firewalls Od
Loca	tion of Destruction				
Justi	ication of Destruction				
I hereby certify a	(APPLICATION MAY BE MADE B' hat the information above is true and co		knowledge and belief.	rbal Buddy andy Corpor	
	***************************************				,N.M. 88267
By Title			•		2 0 0
			Signature Signature	d Superviso	
Date			ine		T Date
CONSERVATION Wed By	MOIVISION MIN TELESSON	Title CLI	ERK SPECIAL	_IST Date	JAN 26 2000
PY OF THIS FORM A	IUST BE ON LOCATION DURING TO OCARBONS, AND MUST BE PRESE DROCARBONS AT THE TREATING	IANK CLEANING, RE ENTED WITH TANK B	OTTOMS, SEDIMENT	OILOR	DISTRIBUTION BY OCD

+ Submit 5 copies to Appropriate District Office DISTRICTI P.O.Box 1980, Hobbs, NM 88241-1980

P.O. Drawer DD, Artesia, NM 88211-0719

DISTRICTI

DISTRICT III

State of New Mexico Energy, Minerals and Natural Resources Department

OIL CONSERVATION DIVISION

2040 Pacheco St.

Santa Fe, NM 87505

Form C-117 A Revised 4-1-91 Cancelle

PERMIT NO. 224

1000 Rio Brazos Rd, Aztec, NM 87410 TANK CLEANING, SEDIMENT OIL REMOVAL, TRANSPORTATION OF MISCELLANEOUS HYDROCARBONS AND DISPOSAL PERMIT

Operator or Owner RICE	OPERATING	Address	122,W.T	AYLOR H	HOBBS 1	04588 MV
ease or Facility Name EME	ESYSTEM L-ZI		Location	SZI	TZIS	R36E
OPERATION TO BE PERFOI	_	nsportation o	f Miscellaneous F		- Sec Twp	Rge.
Operator or Own	ner Representative authorizing work 5TAN	1 BAR	R			
Date Work to be F	Performed 1-4-2000					
TANK CLEA	NING DATA Tank Number N/A		Volume	500 BE	BLS	
SEDIMENT	Tank Type_FRAC_TANK OIL OR MISCELLANEOUS HYDROCARBO		Volume Bel	ow Load Line_	NIA	·····
Sediment Oil fro	om: Pit Cellar Other				\	
MISCELLAN Tank Bottoms F		1	finery 🗌	Other*	2	,
Catchings From:	: Gasoline Plant Gathering Lines S	Salt Water Di	sposal System	C dupe	r +	
Pipeline Break (Oil or Spill		C R	C Coling		
*Other (Explain))		$\frac{\sqrt{y}}{\sqrt{y}}$			
VOLUME AND DESTINAT Destination (Na	ION: Estimated Volume 130 ame and Location of treating plant or other facility)	Bbls.		Olume of good of (Not required prior to CE SE	Division approval	
DESTRUCTION OF SEDIM (Explain)	IENT OIL BY: Burning	Pit D	isposal [Use on Roads o	r firewalls	Other
Location of Des	struction					
Justification of I	Destruction		 		<u> </u>	
	CATION MAY BE MADE BY EITHER OF THE FOLL commation above is true and complete to the best of my kn		i belief.			·
Owner		Trans	sporter MAC	LASKEY	OLLFIE	LDSVCS.
Ву		Addr	ess P.O.BC	0x580 H	OBBS	MM 88241
Title		Signa	myre Acc	my Dil	ell.	
Date		Title	Sales	Rep	Date	0005-4-1
OIL CONSERVATION DIV	NOIST					4
Annual By WINTED	CLEF	RK SPE	CIALIST	Date	JAN 0	4 2000

A COPY OF THIS FORM MUST BE ON LOCATION DURING TANK CLEANING, REMOVAL OF SEDIMENT OIL OR MISCELLANEOUS HYDROCARBONS, AND MUST BE PRESENTED WITH TANK BOTTOMS, SEDIMENT OIL OR MISCELLANEOUS HYDROCARBONS AT THE TREATING PLANT TO WHICH IT IS DELIVERED.

DISTRIBUTION BY OCD Santa Pe File Operator Transporter (2) - Submit 5 copies to Appropriate District Office **DISTRICT I** P.O.Box 1980, Hobbs, NM 88241-1980 DISTRICT II

DISTRICT III

P.O. Drawer DD, Artesia, NM 88211-0719

1000 Rio Brazos Rd, Aztec, NM 87410

OR MISCELLANEOUS HYDROCARBONS AT THE TREATING PLANT TO WHICH IT IS DELIVERED.

State of New Mexico Energy, Minerals and Natural Resources Department

Form C-117 A Revised 4-1-91

OIL CONSERVATION DIVISION

2040 Pacheco St.

NM 87505 Santa Fe,

PERMIT NO.14-92455

Operator Transporter (2)

TANK CLEA	NING, SEDIMENT OIL REMOVAL, TRANSPORTATION OF MISCELLANEOUS HYDROCARBONS AND DISPOSAL PERMIT
Operator or Owner	Rice Operating Address 122 W Taylor
Lease or Facility Name	101
OPERATION TO	U.L Sec Twp Rge.
	Tank Cleaning Sediment Oil Removal Transportation of Miscellaneous Hydrocarbons
	Operator or Owner Representative authorizing work 5 coff Curtis
	Date Work to be Performed 12-99-49
	TANK CLEANING DATA Tank Number
	Tank Type Volume Below Load Line SEDIMENT OIL OR MISCELLANEOUS HYDROCARBON DATA
	Sediment Oil from: Pit Cellar Other
	MISCELL'ANEOUS OIL Tank Bottoms From: Pipeline Station Crude Terminal Refinery Other*
	Catchings From: Gasoline Plant Gathering Lines Salt Water Disposal System Other*
	Pipeline Break Oil or Spill
	*Other (Explain)
	,
VOLUME AND	DESTINATION: Estimated Volume 240 Bbls. Field test volume of good oilBbls.
	Destination (Name and Location of treating plant or other facility) Syndamics Services, Zac. Eurose
	OF SEDIMENT OIL BY: Burning Pit Disposal Use on Roads or firewalls Other (Explain)
,	Location of Destruction
	Justification of Destruction
	N: (APPLICATION MAY BE MADE BY EITHER OF THE FOLLOWING) rufy that the infomation above is true and complete to the best of my knowledge and belief.
	Owner Rice Operating Transporter Dirt Works Services By Scatt Clurt's Address PO BOX PS Brobbs
	Title Projects Manga ex Signature Almne 1270 00
,	Date 12-29-1
OIL CONSERV	ATION DIVISION
Approved By	Title CLERK SPECIALIST Date DISTRIBUTION BY OCD
A COPY OF THIS FO MISCELLANEOUS I	DRM MUST BE ON LOCATION DURING TANK CLEANING, REMOVAL OF SEDIMENT OIL OR HYDROCARBONS, AND MUST BE PRESENTED WITH TANK BOTTOMS, SEDIMENT OIL File

DISTRICT II

P.O.Box 1980, Hobbs, NM 88241-1980

State of New Mexico Energy, Minerals and Natural Resources Department

Form C-117 A Revised 4-1-91

Transporter (2)

OIL CONSERVATION DIVISION

2040 Pacheco St.

Santa Fe, NM 87505 PERMIT NO. 21466

DISTRICT III 1000 Rio Brazos Rd, Aztec, NM 87410

P.O. Drawer DD, Artesia, NM 88211-0719

TANK CLEANING, SEDIMENT OIL REMOVAL, TRANSPORTATION OF MISCELLANEOUS HYDROCARBONS AND DISPOSAL PERMIT

Operator or Owner RICE OPERATING Address 122 W. TAYLOR HOBBS NM 88240
Lease or Facility Name EME SYSTEM L-ZI Location SZI TZIS R36E
U.L Sec Twp Rge. OPERATION TO BE PERFORMED:
Tank Cleaning Sediment Oil Removal Transportation of Miscellaneous Hydrocarbons
Operator or Owner Representative authorizing work <u>STAN BARR</u>
Date Work to be Performed 1-4-Zooo
TANK CLEANING DATA Tank Number N/A Volume 500 BBLS
Tank Type FRAC TANK Volume Below Load Line NIA SEDIMENT OIL OR MISCELLANEOUS HYDROCARBON DATA
Sediment Oil from: Pit Cellar Other
MISCELLANEOUS OIL Tank Bottoms From: Pipeline Station Crude Terminal Refinery Other*
Catchings From: Gasoline Plant Gathering Lines Salt Water Disposal System Other*
Pipeline Break Oil or Spill
*Other(Explain)
VOLUME AND DESTINATION: Estimated Volume 130 Bbls. Field test volume of good oilBbls. (Not required prior to Division approval) Destination (Name and Location of treating plant or other facility) SUNDANCE SERUICES
DESTRUCTION OF SEDIMENT OIL BY: (Explain) Burning
Location of Destruction
Justification of Destruction
CERTIFICATION: (APPLICATION MAY BE MADE BY EITHER OF THE FOLLOWING) I hereby certify that the information above is true and complete to the best of my knowledge and belief.
OwnerTransporter_MACLASKEY DILFIELDSVCS.
By Address P.O. Box 580, HOBBS, NM 88241
TitleSignature Signature
Date
OIL CONSERVATION DIVISION
CLERK SPECIALIST JAN 0 4 2000
Approved By // Due CIALIS Date DISTRUBUTION BY OCD
A COPY OF THIS FORM MUST BE ON LOCATION DURING TANK CLEANING, REMOVAL OF SEDIMENT OIL OR
MISCELLANEOUS HYDROCARBONS, AND MUST BE PRESENTED WITH TANK BOTTOMS, SEDIMENT OIL OR MISCELLANEOUS HYDROCARBONS AT THE TREATING PLANT TO WHICH IT IS DELIVERED. Operator

--- Submit 5 copies to Appropriate District Office <u>DISTRICT I</u>

10 DISTRICT II

P.O. Drawer DD, Artesia, NM 88211-0719

DISTRICT III
1000 Rio Brazos Rd. Aztec. NM 87410

State of New Mexico Energy, Minerals and Natural Resources Department

Form C-117 A Revised 4-1-91

Transporter (2)

OIL CONSERVATION DIVISION

2040 Pacheco St.

Santa Fe NM 87505 4-291145

1000 100 1314203	S. Ku, Azzec, NWI 87410 Salita	are, Mi o	7505	PERMIT	'NO. //- 2	<u> </u>
TANK CL	EANING, SEDIMENT OIL REMOVAL, TRANSPOR	ITATION OF MISCEL	LANEOUS HYD	ROCARBONS A	ND DISPOSAL I	PERMIT
Operator or Owner	Bice Operating	Addn	ess 122 V	V Fails	ly.	<u>, </u>
	ame B-12		Location	12 - 2	2~37	
	TO BE PERFORMED:			U.L.	- Sec Twp Rg	B. (
OLLIGITION	Tank Cleaning Sediment Oil Remove	al Transportati	on of Miscellaneo	us Hydrocarbons		
	Operator or Owner Representative authorizing work	Dunie A	phrema	rez		
	Date Work to be Performed 12-18-99		<u></u>			
	TANK CLEANING DATA Tank Number	· · · · · · · · · · · · · · · · · · ·	Volume		·	
·	Tank Type SEDIMENT OIL OR MISCELLANEOUS HY	YDROCARBON DA	Volume IA	Below Load Line_		
	Sediment Oil from: Pit Cellar	Other				•
	MISCELLANEOUS OIL Tank Bottoms From: Pipeline Station	Crude Terminal	Refinery [Other*		
	Catchings From: Gasoline Plant Gathering	Lines 🔀 Salt Wate	er Disposal System	Othe	r *	
•	Pipeline Break Oil or Spill					
•.	*Other (Explain)					
•			`			
D'BETT LICTIC	Destination (Name and Location of treating plant or oth	——————————————————————————————————————		er NICES		3 Unice
<u> DESTRUCTIO</u>	ON OF SEDIMENT OIL BY: (Explain)	Burning P	it Disposal	Use on Roads or	firewalls	Other
	Location of Destruction					
	Justification of Destruction				· · · · · · · · · · · · · · · · · · ·	
	ION: (APPLICATION MAY BE MADE BY EITHER certify that the infomation above is true and complete to the			,	. ,	
	owner Rice Operating	Т	ransporter Di	rt We	rks S.	ervict
i de la companya de l	By Panie Armendare	<u> </u>	$\frac{P(0)}{I}$	30x 43	J, Hobb	5, IVM \$5
+4	Tide Par Man	s	ignature <i>(levi</i>	K Lynn	? ,	
	Date 12-28-99	1	itle Dyj V	ey	Date	7 9 -49
OIL CONSER	VATION DIVISION					
A simply ad advide	Morie Peterson	Title CLERK S	PECIALIS	T Date	JAN 05	2000
Approved asy					DISTRIBUTION	BYOCD
A COPY OF THIS	FORM MUST BE ON LOCATION DURING TANK CLI S HYDROCARBONS, AND MUST BE PRESENTED WI	EANING, REMOVAL C	F SEDIMENT OF	L OR	Santa Fe	<u>, </u>
VIISCELLANEOU: OR MISCELLANE	S HYDROCARBONS, AND MUST BE PRESENTED WI EOUS HYDROCARBONS AT THE TREATING PLANT	TO WHICH IT IS DELI	VERED.		Operator	

DISTRICT II
P.O. Drawer DD, Anesia, NM 88211-0719

DISTRICT III 1000 Rio Brazos Rd, Aziec, NM 87410

State of New Mexico Energy, Minerals and Natural Resources Department

OIL CONSERVATION DIVISION

2040 Pacheco St. Santa Fe, NM 87505

Revised 4-1-91

Operator
Transporter (2)

Form C-117 A

PERMIT NO. 11-22122

TANK CLEA	ANING, SEDIMENT OIL REMOVAL, TRANSPORTATION OF MISC	ELLANEOUS HYDROCARBONS AI	ND DISPOSAL PERMIT
Operator or Owner	Bice Operating	ddress	
Lease or Facility Nam	_ 1	Location Sec. 25	J 185, R137
OPERATION TO	O BE PERFORMED: Tank Cleaning Sediment Oil Removal Transpo Operator or Owner Representative authorizing work 12-16-9	rtation of Miscellaneous Hydrocarbons	Sec Twp Rge.
·	Date Work to be Performed		4.
	TANK CLEANING DATA Tank Number	Volume	
	Tank Type	Volume Below Load Line	·
	Sediment Oil from: Pit Cellar Other		
	MISCELLANEOUS OIL Tank Bottoms From: Pipeline Station Crude Terminal	Refinery Dther*	
	Catchings From: Gasoline Plant Gathering Lines Salt V	Water Disposal System Other	*
	Pipeline Break Oil or Spill		, ,
	*Other(Explain)		
	,		
DESTRUCTION	Destination (Name and Location of treating plant or other facility)	Pit Disposal Use on Roads or	es, Inc. Eunice 1
	(Explain)		
	Location of Destruction		
	ON: (APPLICATION MAY BE MADE BY EITHER OF THE FOLLOW) certify that the infomation above is true and complete to the best of my knowledge.	edge and belief.	/. / 70
	Owner Rice Operating	Transporter Div T Wor	AS Servees. In
fer fer	Tide & Projects Manger	Signature Association Control Occidents	Date 12-/699
	Date 125.76 - 9-7	Title / / / / C	M. A.
OIL CONSERY Approved By	Marie Peterson Title CLERK	SPECIALIST Date_	JAN 03 2000
A COPY OF THIS FO	FORM MUST BE ON LOCATION DURING TANK CLEANING, REMOVA HYDROCARBONS, AND MUST BE PRESENTED WITH TANK BOITO DUS HYDROCARBONS AT THE TREATING PLANT TO WHICH IT IS D	AL OF SEDIMENT OIL OR MS, SEDIMENT OIL	Santa Fo File Operator

- Submit 5 copies to Appropriate District Office DISTRICT I
P.O.Box 1980, Hobbs, NM 88241-1980

State of New Mexico
Energy, Minerals and Natural Resources Department

Form C-117 A Revised 4-1-91

DISTRICT II
P.O. Drawer DD, Ariesia, NM 88211-0719
DISTRICT III

1000 Rio Brazos Rd, Aztec, NM 87410

OIL CONSERVATION DIVISION

2040 Pacheco St.

Santa Fe,

NM 87505

Ξ.Ψ

PERMIT NO. H - 22421

Operator
Transporter (2)

•	Rice Operating	Address	22	W	laxl	e y	
Lease or Facility N	raGi'		ocation	580	129/7	T185/	R38E
-	TO BE PERFORMED:				U.L. Sec.	- Twp Rge.	
OFERATION	Tank Cleaning Sediment Oil Remov	val Transportation of M	Miscellaneou	s Hydrocs	rbons		•
	Operator or Owner Representative authorizing work	12-15-99			·		
	Date Work to be Performed						
	TANK CLEANING DATA Tank Number		Volume				
	Tank TypeSEDIMENT OIL OR MISCELLANEOUS H	YDROCARBON DATA	Volume	Below Los	d Line		· · · · · · · · · · · · · · · · · · ·
	Sediment Oil from: Pit Cellar	Other					
	MISCELLANEOUS OIL Tank Bottoms From: Pipeline Station	Crude Terminal 🔲 Refine	ery [Other	*		, ·
	Catchings From: Gasoline Plant Gathering	g Lines 🛮 🗷 Salt Water Dispo	osal System		Other*		
	Pipeline Break Oil or Spill						
	*Other (Explain)						
	Destination (Name and Location of treating plant or of	ther facility) Sunda	ne	765	rice	<u> </u>	Lunice
DESTRUCTION	Destination (Name and Location of treating plant or of ON OF SEDIMENT OIL BY:	ther facility) Sunda Burning Pit Disp			Roads or firew		Other Other
DESTRUCTION	ON OF SEDIMENT OIL BY: (Explain)						
DESTRUCTI	ON OF SEDIMENT OIL BY: (Explain) Location of Destruction		osal [Use on			
<u>CERTIFICAT</u>	ON OF SEDIMENT OIL BY: (Explain) Location of Destruction Justification of Destruction FION: (APPLICATION MAY BE MADE BY EITHER	Burning Pit Disp	osal [Use on			
CERTIFICAT	ON OF SEDIMENT OIL BY: (Explain) Location of Destruction Justification of Destruction	Burning Pit Disport Pit Dispor	osal [Use on	Roads or firew	alls [Other ices, In
CERTIFICAT	ON OF SEDIMENT OIL BY: (Explain) Location of Destruction Justification of Destruction FION: (APPLICATION MAY BE MADE BY EITHER yearsify with at the information above is true and complete to Owner Rive Por A Complete	Burning Pit Disp R OF THE FOLLOWING) the best of my knowledge and be Transpo	osal []	Use on	Roads or firew	alls [Other ices, In
CERTIFICATION I hereby	ON OF SEDIMENT OIL BY: (Explain) Location of Destruction Justification of Destruction FION: (APPLICATION MAY BE MADE BY EITHER APPLICATION MAY BY EITHER A	Burning Pit Disp R OF THE FOLLOWING) the best of my knowledge and be Transpo	osal []	Use on	Roads or firew	alls [Other ices, In
CERTIFICATI I hereby	ON OF SEDIMENT OIL BY: (Explain) Location of Destruction Justification of Destruction FION: (APPLICATION MAY BE MADE BY EITHER yearifyshat the information above is true and complete to Owner Rive Programme Progra	Burning Pit Disp R OF THE FOLLOWING) the best of my knowledge and be Transpo	osal []	Use on	Roads or firew	Serv. Hobbs	Other Coes, In NM 1599
CERTIFICATI I hereby	ON OF SEDIMENT OIL BY: (Explain) Location of Destruction Justification of Destruction FION: (APPLICATION MAY BE MADE BY EITHER yearsify with at the information above is true and complete to Owner Rive Por A Complete	Burning Pit Disp R OF THE FOLLOWING) the best of my knowledge and be Transpo	clief. P.O. Priy	Use on Box	Roads or firew.	Serv. Hobbs	Other 1 ces, In 1 s 9 9 2000

OR MISCELLANEOUS HYDROCARBONS AT THE TREATING PLANT TO WHICH IT IS DELIVERED.

+ Submit 5 copies to Appropriate District Office
DISTRICT I

P.O.Box 1980, Hobbs, NM 88241-1980

DISTRICT II

P.O. Drawer DD, Artesia, NM 88211-0719

DISTRICT III
1000 Rio Brazos Rd, Aztec, NM 87410

State of New Mexico
Energy, Minerals and Natural Resources Department

Form C-117 A Revised 4-1-91

Transporter (2)

OIL CONSERVATION DIVISION

2040 Pacheco St.

Santa Fe, N

NM 87505

PERMIT NO. 1-22426

TANK CLEA	ANING, SEDIMENT OIL REMOVAL, TRANSPORTATION OF MISCELLANEOUS HYDROCARBONS AND DISPOSAL PERMIT
Operator or Owner	Rice Operting Address 122 W Talox
Lease or Facility Nam	$\sigma \sim C$
OPERATION TO	U.L Sec Twp Rge. D BE PERFORMED: Tank Cleaning Sediment Oil Removal Transportation of Miscellaneous Hydrocarbons Operator or Owner Representative authorizing work
	Date Work to be Performed 12-18-99
	TANK CLEANING DATA Tank Number
	Tank TypeVolume Below Load Line SEDIMENT OIL OR MISCELLANEOUS HYDROCARBON DATA
	Sediment Oil from: Pit Cellar Other
	MISCELLANEOUS OIL Tank Bottoms From: Pipeline Station Crude Terminal Refinery Other*
	Catchings From: Gasoline Plant Gathering Lines Salt Water Disposal System Other*
	Pipeline Break Oil or Spill
	*Other (Explain)
DESTRUCTION	Destination (Name and Location of treating plant or other facility) SUNGANCE SEVVICES, The JEANICE NOF SEDIMENT OIL BY: Burning Pit Disposal Use on Roads or firewalls Other
	(Explain) Location of Destruction
	Justification of Destruction
	ON: (APPLICATION MAY BE MADE BY EITHER OF THE FOLLOWING) cruify that the infomation above is true and complete to the best of my knowledge and belief.
Thereby ec	Owner Rice goerating Transporter Dirt Works Services
	By Scot + Curtis Address P.O. Box 430, Hobbs, NM
	Title Project Signature Was Last Date 12-18-99 Title Drive Date 12-19-99
OIL CONSERV	CLERK SPECIALIST
Approved By	1 itte Date
MISCELLANEOUS I	DRM MUST BE ON LOCATION DURING TANK CLEANING, REMOVAL OF SEDIMENT OIL OR HYDROCARBONS, AND MUST BE PRESENTED WITH TANK BOTTOMS, SEDIMENT OIL US HYDROCARBONS AT THE TREATING PLANT TO WHICH IT IS DELIVERED.