
Release Date: Actober 29, 1987

By DRC

Sirgo-Collier, Inc. P. O. Box 3531, Midland, Texas 79702 (915) 685-0878



State of New Mexico Energy and Minerals Department Oil Conservation Division Post Office Box 2088 Santa Fe, New Mexico 87501

NSL - 2435-RULE-104 FE West Doekahide Queen Sand Unit Well No. 94

Dallartido Queen and Pool 40 Aore dad. Swift NE/4 Sectur 31

Re: Unorthodox Location WDQSU 399-94 2370' FNL 2430' FEL Section 31 T24S, R38E, Lea County, New Mexico

Gentlemen:

This letter shall serve as our request to have the unorthodox location described above approved by your office.

On the attached plat, you will note our location lies within the unit boundaries of the West Dollarhide Queen Sand Unit. We are requesting approval of this location because it will allow us to establish a more efficient waterflood pattern within the unit.

Should you have additional questions, please call.

Sincerely,

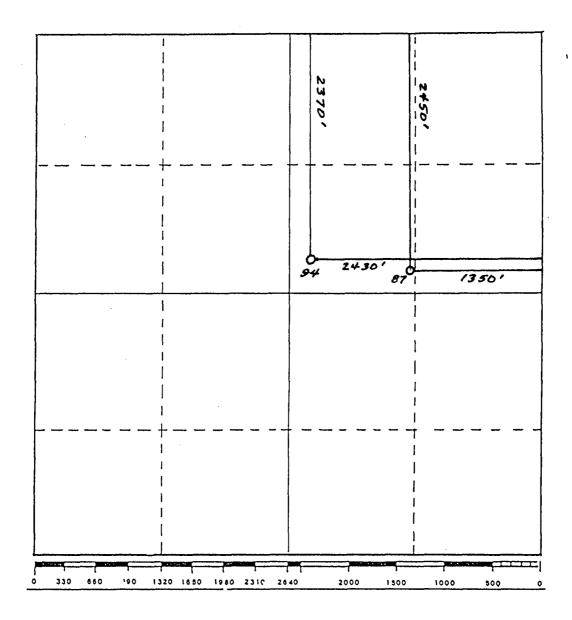
amy L. whitley

Amy L. Whitley

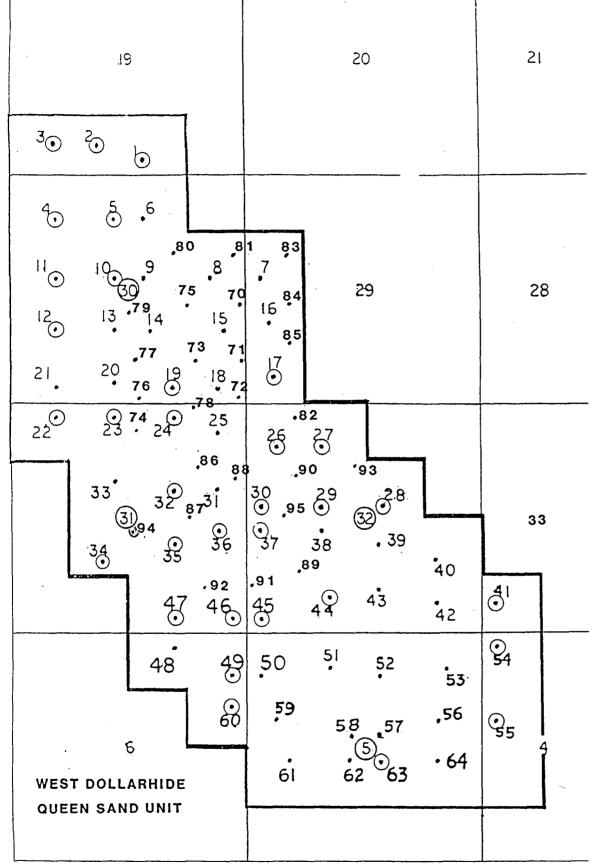
attachments

cc: OCD - Hobbs Jerry Sexton

## WELL LOCATION PLAT




Operator: <u>SIRGO-COLLIER, INC.</u> Lease: <u>West Dollarhide Queen Sand Unit</u> Unit Letter: <u>G</u> Section: <u>31</u> Township: <u>24-S</u> Range: <u>38-E</u> County: <u>Lea</u> Locations: <u>#87: 2450' FNL 1350' FEL, #94: 2370' FNL 2430' FEL</u>



Plat of Unit wells by Unit well number.

a+ ·



POST OFFICE BOX 1980 HOBBS, NEW MEXICO 88241-1980 (505) 393-6161

OIL CONSERVATION DIVISION P. O. BOX 2088 SANTA FE, NEW MEXICO 87501

RE:	Proposed: MC
	DHC
	NSL X
	NSP
	SWD
	WFX
	ΡΜΧ

Gentlemen:

I have examined the application for the:

West Dollarhide Queen Sand Umit # 94-G Lease & Well No. Unit S-T-R 31-24-38 Operator

and my recommendations are as follows:

Yoxins very truly, Jerry Sexton

Supervisor, District 1

/ed